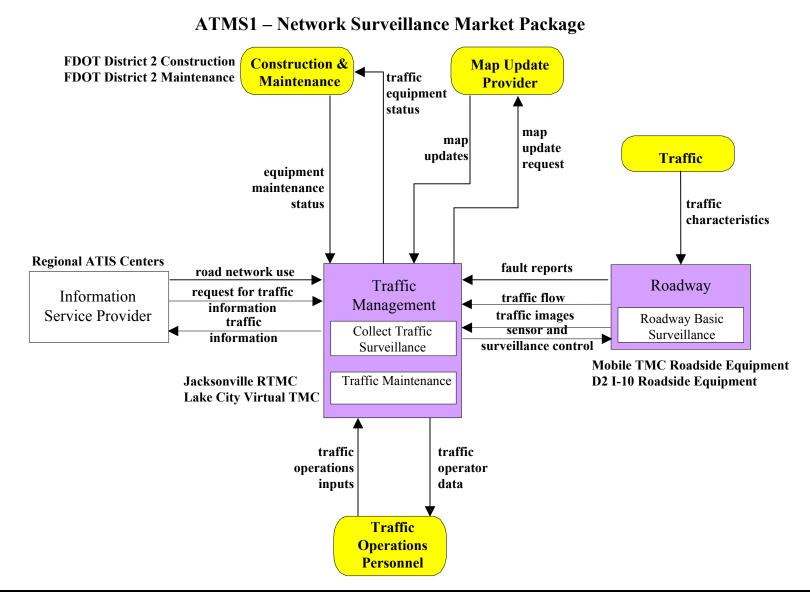
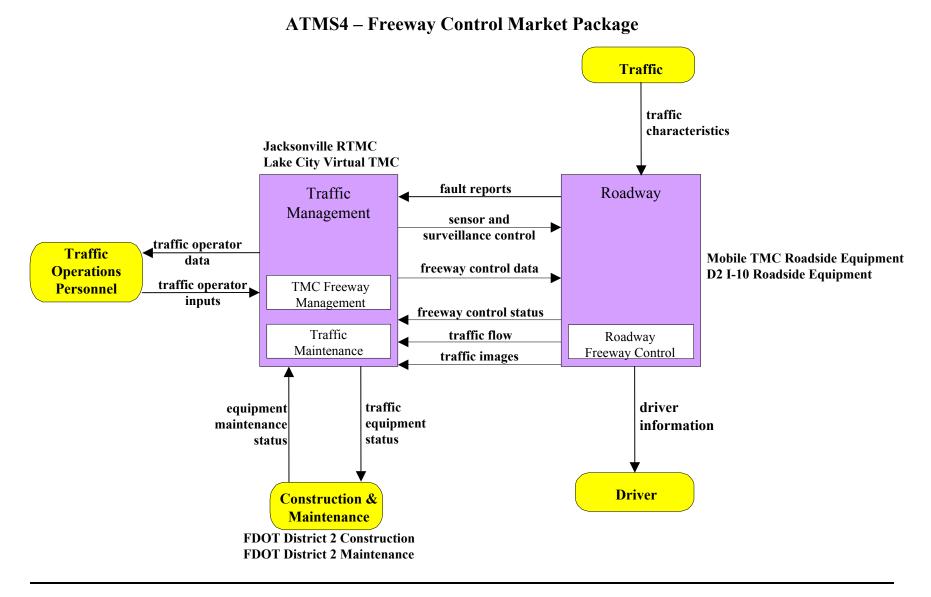
Ilorida's Intelligent Transportation Systems Plan: Saving Time, Lives, and Mone
Appendix C
FDOT District Selected Market Packages for the FIHS Limited-Access Corridors

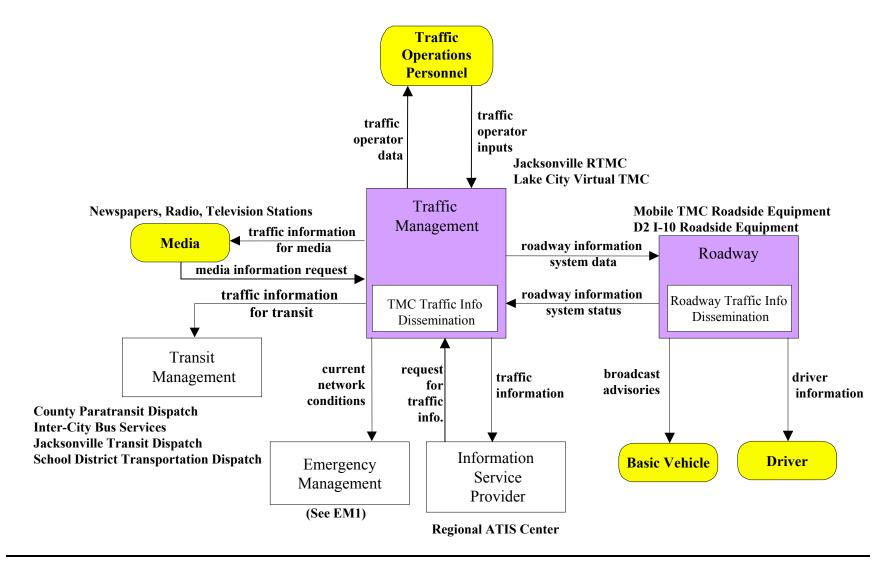


C-1

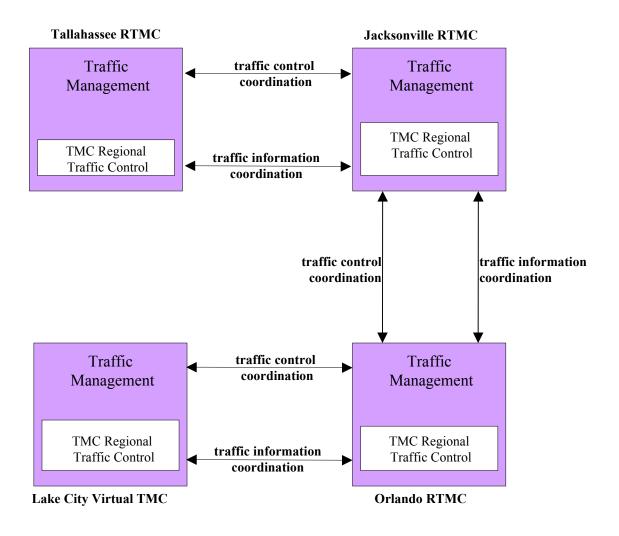


C-2

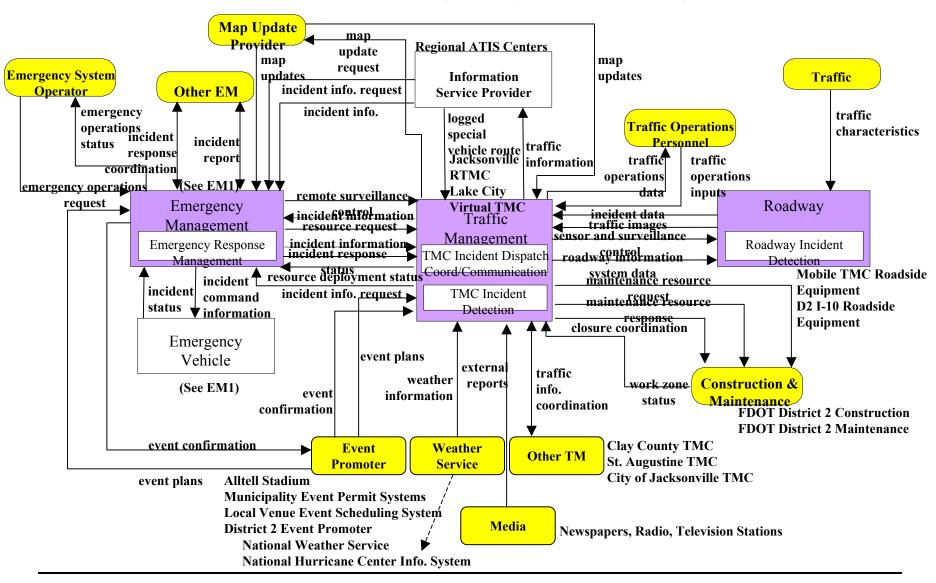
ATMS6 – Traffic Information Dissemination Market Package



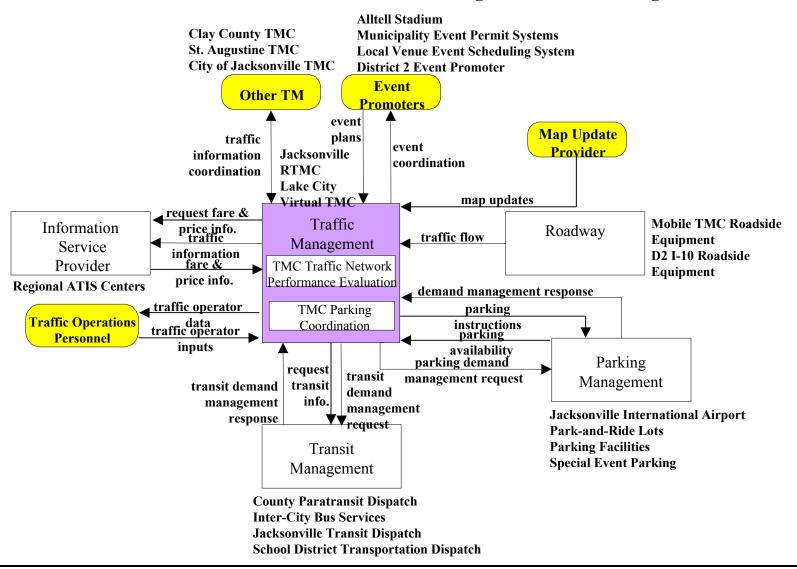
ATMS7 – Regional Traffic Control Market Package



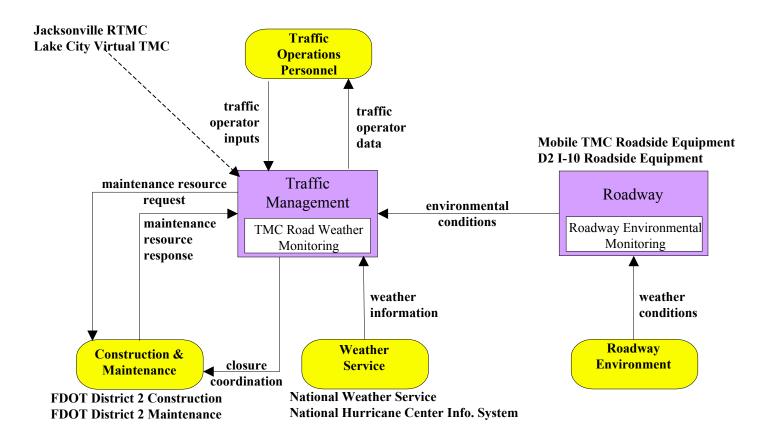
ATMS8 – Incident Management System Market Package



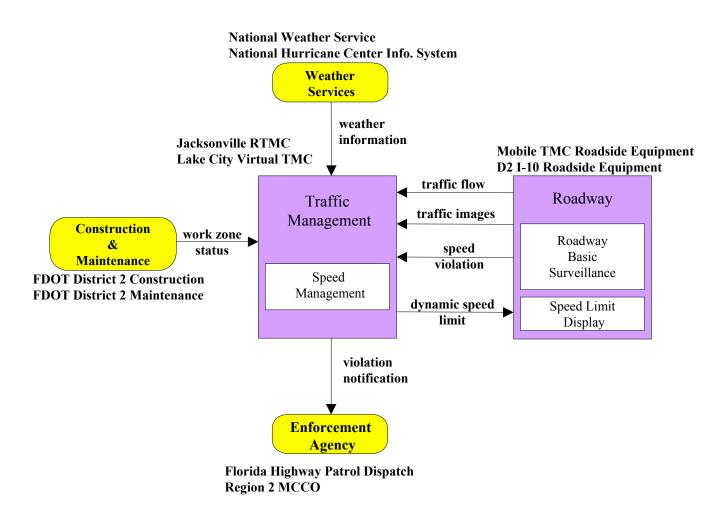
ATMS9 - Traffic Forecast and Demand Management Market Package



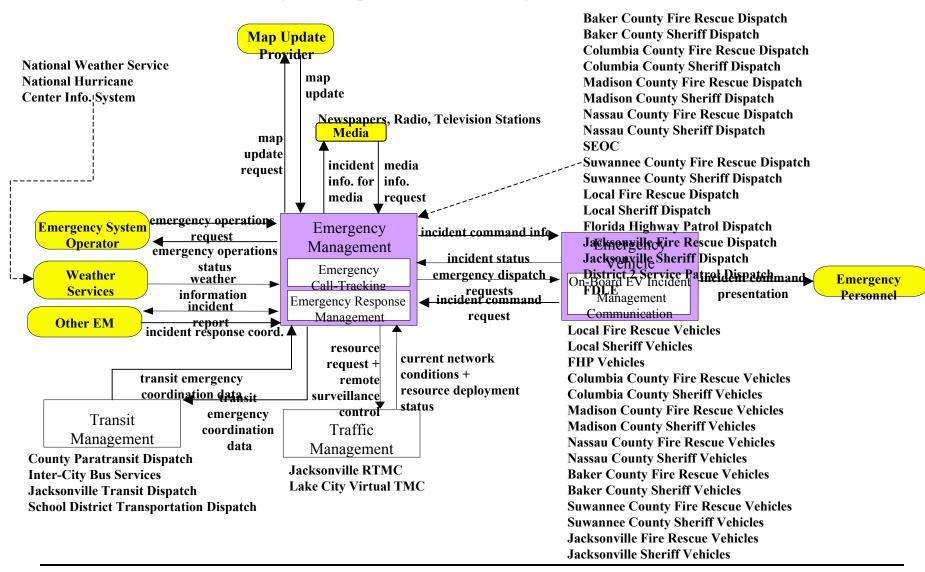
ATMS18 Road Weather Information System Market Package

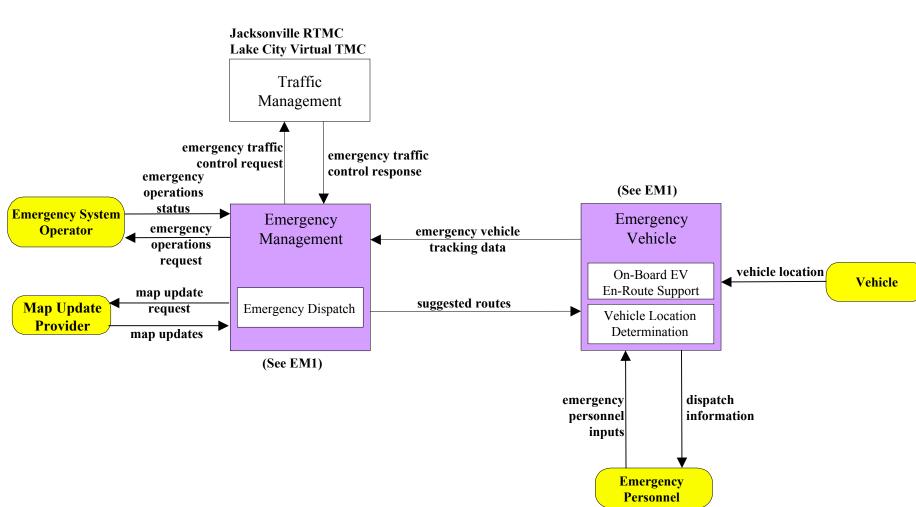


ATMS20 - Speed Management Market Package

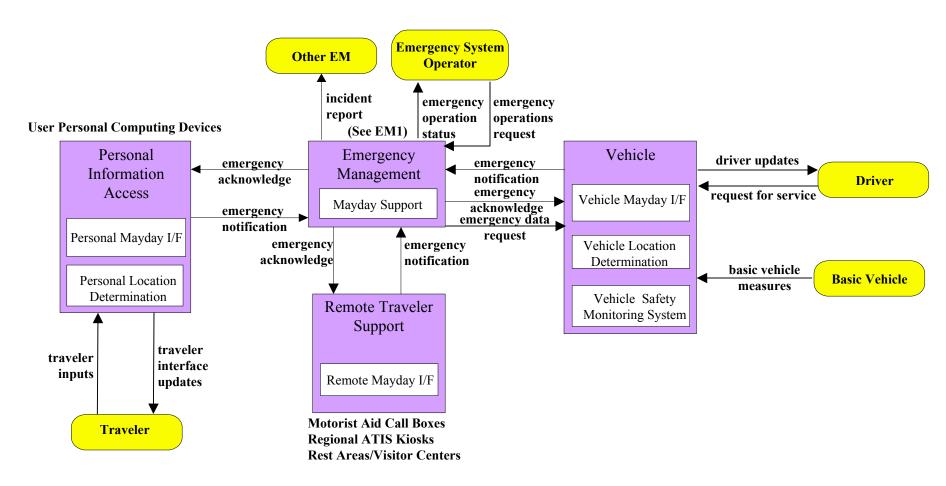


EM1 – Emergency Response Market Package for Service Patrol Providers

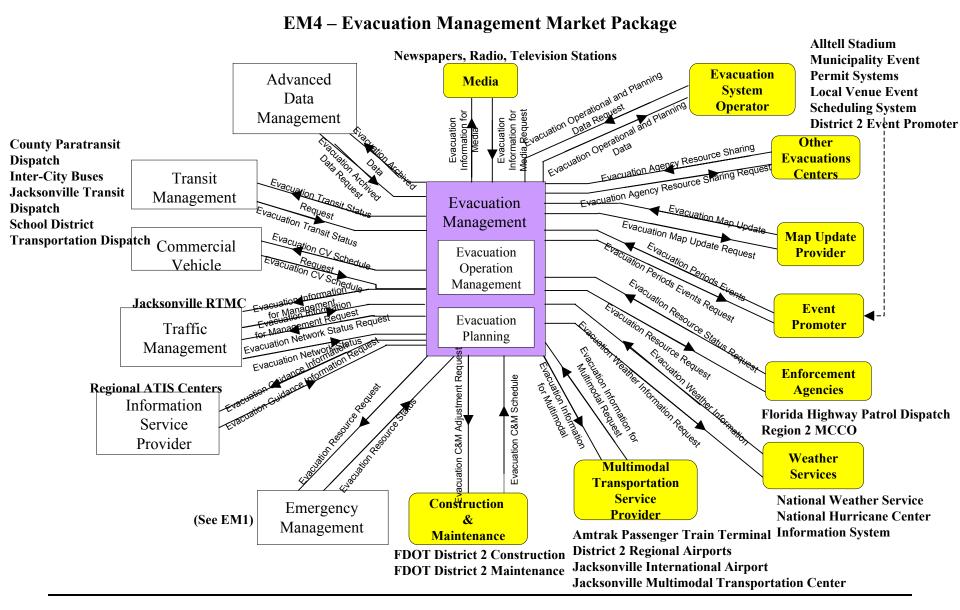




EM2 – Emergency Routing Market Package



EM3 – Mayday Support Market Package



FDOT District 3 Construction Construction & Map Update **FDOT District 3 Maintenance** traffic Maintenance **Provider** equipment status map map update updates Traffic request equipment maintenance traffic status characteristics **Regional ATIS Centers** fault reports road network use Traffic Roadway request for traffic Information traffic flow Management information Service Provider traffic images Roadway Basic traffic Collect Traffic sensor and Surveillance information surveillance control Surveillance **Mobile TMC Roadside Equipment** Traffic Maintenance **District 3 I-10 Roadside Equipment (East)** Tallahassee RTMC **District 3 I-10 Roadside Equipment (West)** Pensacola Satellite TMC **District 3 I-110 Roadside Equipment** traffic traffic operator operator inputs data Traffic **Operations**

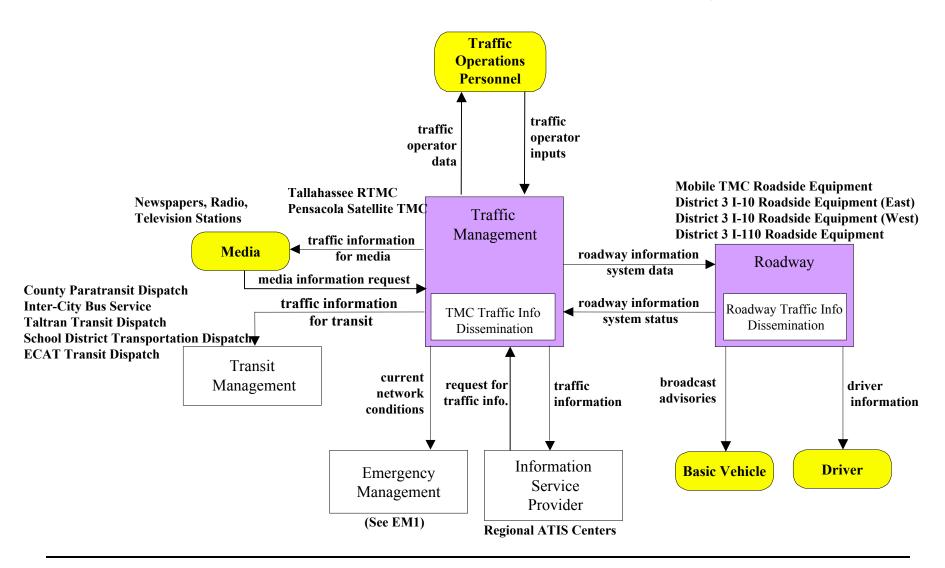
Personnel

ATMS1 – Network Surveillance Market Package

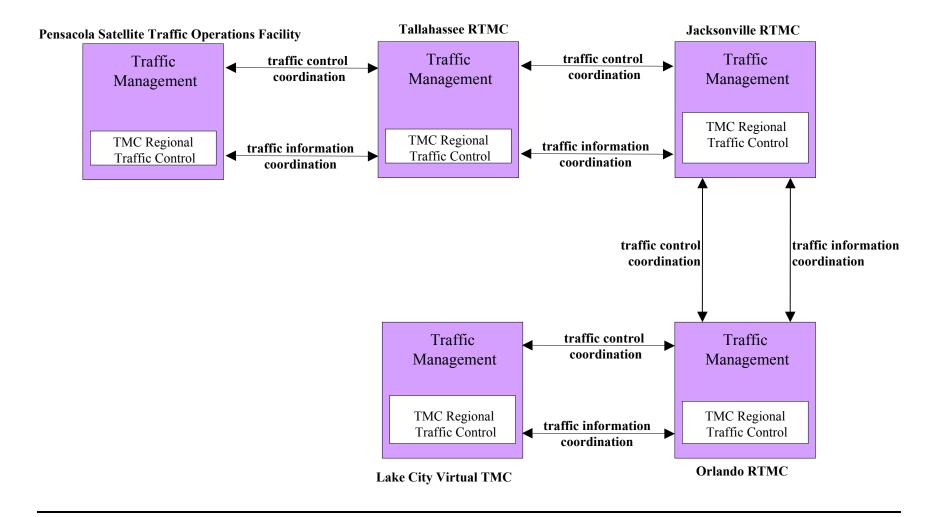
ATMS4 – Freeway Control Market Package Traffic traffic characteristics Tallahassee RTMC Pensacola Satellite TMC fault reports Traffic Roadway sensor and Management surveillance control traffic operator **Mobile TMC Roadside Equipment** Traffic freeway control data data District 3 I-10 Roadside Equipment (East) **Operations District 3 I-10 Roadside Equipment (West)** traffic operator Personnel TMC Freeway **District 3 I-110 Roadside Equipment** freeway control status inputs Management traffic flow Traffic Roadway traffic images Maintenance Freeway Control traffic driver equipment equipment maintenance information status status Driver **Construction &** Maintenance **FDOT District 3 Construction FDOT District 3 Maintenance**

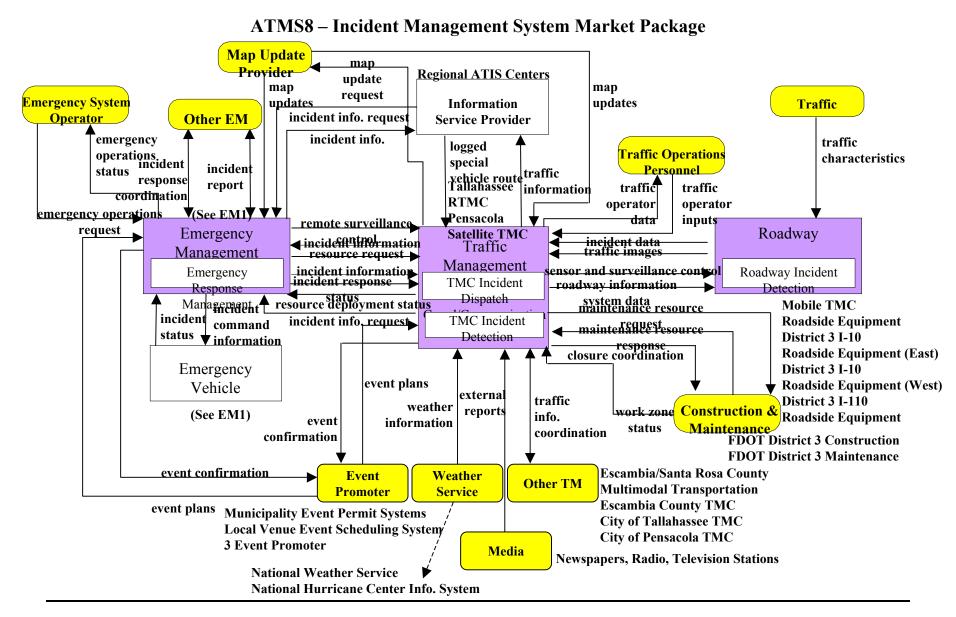
C-14

ATMS6 – Traffic Information Dissemination Market Package

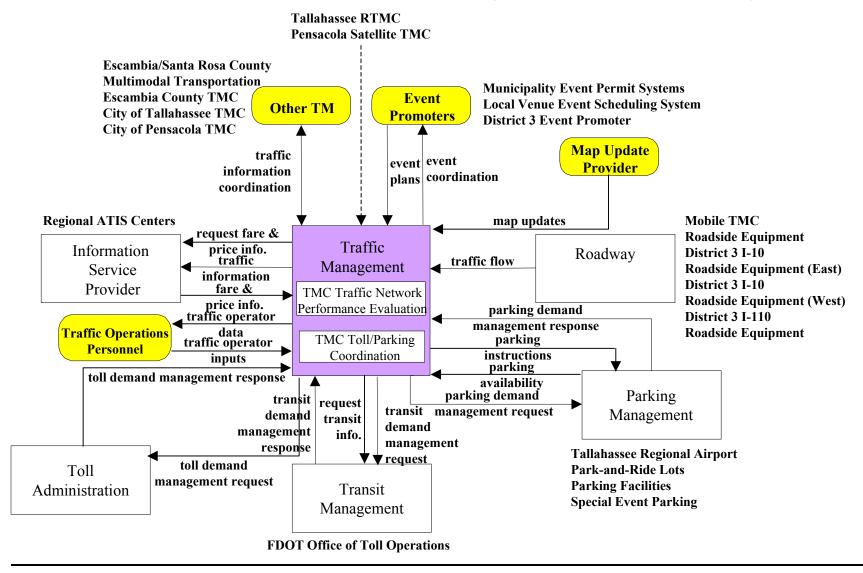


ATMS7 – Regional Traffic Control Market Package

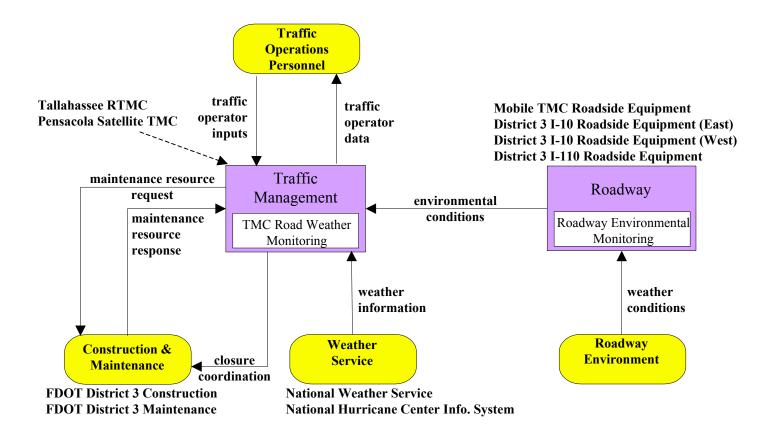




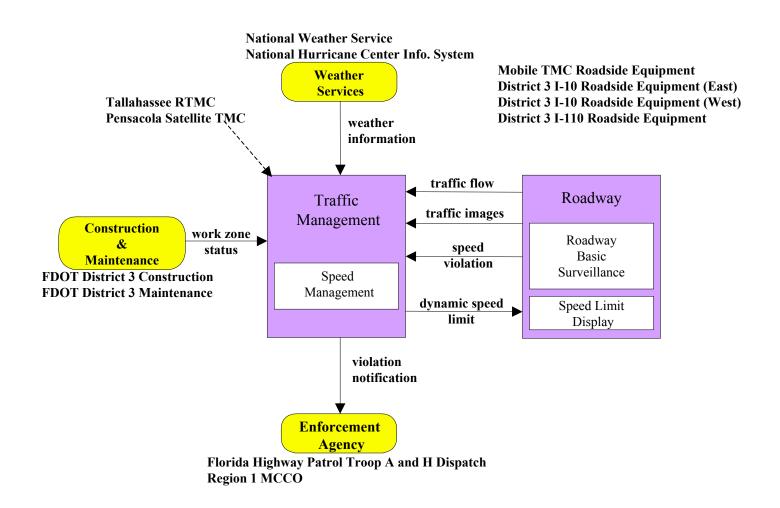
ATMS9 - Traffic Forecast and Demand Management (ATMS9) Market Package



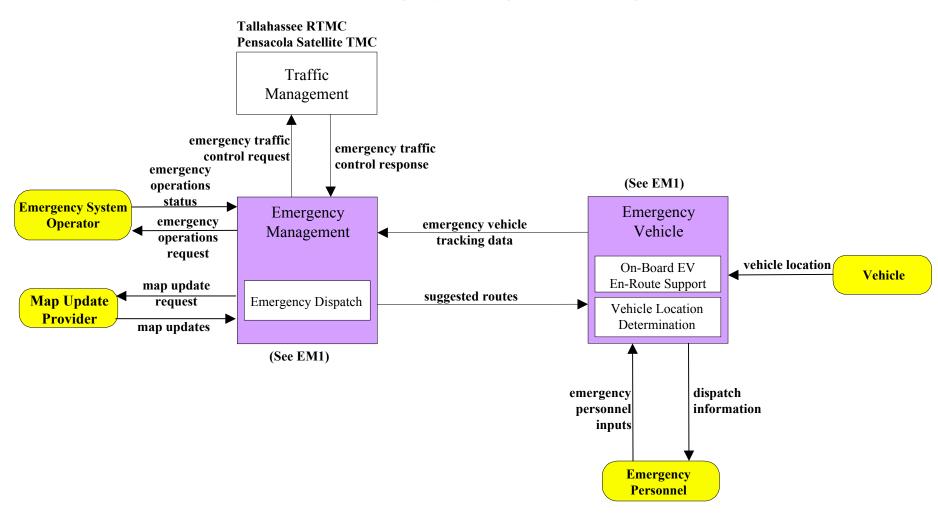
ATMS18 – Road Weather Information System Market Package



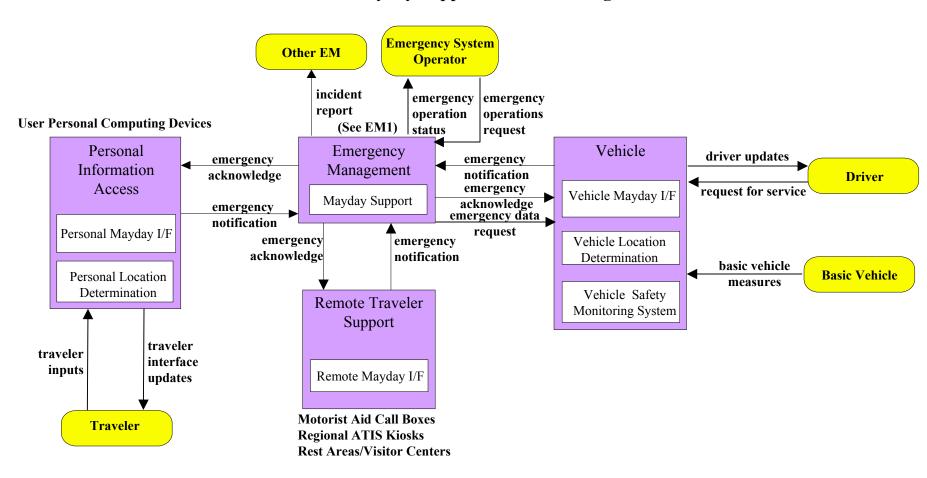
ATMS20 - Speed Management Market Package



EM1 – Emergency Response Market Package Map Update Proxider **Jackson County Fire Rescue Dispatch Escambia County Fire Rescue Dispatch National Weather Service Jackson County Sheriff Dispatch Escambia County Sheriff Dispatch** map National Hurricane **Jefferson County Fire Rescue Dispatch Leon County Fire Rescue Dispatch** update Center Info. System **Jefferson County Sheriff Dispatch Leon County Sheriff Dispatch** Newspapers, Radio, **Holmes County Fire Rescue Dispatch Gadsden County Fire Rescue Dispatch** Television Stations Media **Holmes County Sheriff Dispatch Gadsden County Sheriff Dispatch** map **Okaloosa County Fire Rescue Dispatch Local Fire Dispatch** update **Okaloosa County Sheriff Dispatch** media **Local Sheriff Dispatch** incident request info. Santa Rosa County Fire Rescue Dispatch info. for SEOC Santa Rosa County Sheriff Dispatch media request -FDLE District 3 Service Patrol Dispatch --Walton County Fire Rescue Dispatch emergency operations **Emergency System** Emergency Walton County Sheriff Dispatch incid Gounty Emergency Operations Center request Florida Highway Patrol Erockgenov H Washington County Fire Rescue Dispatch **Operator** Management emergency operations Washington County Sheriff Dispatch incident status Vehicle status Emergency emergency dispatch Weather incident command On-Board EV Incident **Emergency** weather Call-Tracking requests incident command Services information presentation Management Personnel **Emergency Response** incident Communication Management request report incident response coord. ▲ Other EM resource current network request + conditions + transit emergency remote **Jackson County Fire Rescue Vehicles** resource deployment data transit surveillance Escambia County Fire Rescue Vehiclesackson County Sheriff Vehicles status control emergency **Transit Escambia County Sheriff Vehicles** FHP Vehicles Traffic coordination **Leon County Fire Rescue Vehicles Walton County Fire Rescue Vehicles** Management data Management **Walton County Sheriff Vehicles Leon County Sheriff Vehicles County Paratransit Dispatch** Gadsden County Fire Rescue Vehicles Jefferson County Fire Rescue Vehicles Tallahassee RTMC **Inter-City Bus Services Gadsden County Sheriff Vehicles Jefferson County Sheriff Vehicles** Pensacola Satellite TMC **Jacksonville Transit Dispatch** Okaloosa County Fire Rescue Vehicles Local Fire Vehicles **School District Transportation Dispatch Okaloosa County Sheriff Vehicles Local Sheriff Vehicles** Santa Rosa County Fire Rescue Vehicles **District 3 Service Patrol Vehicles** Holmes County Fire Rescue Vehicles Santa Rosa County Sheriff Vehicles **Washington County Fore Rescue Vehicles Holmes County Sheriff Vehicles Washington County Sheriff Vehicles**



EM2 – Emergency Routing Market Package



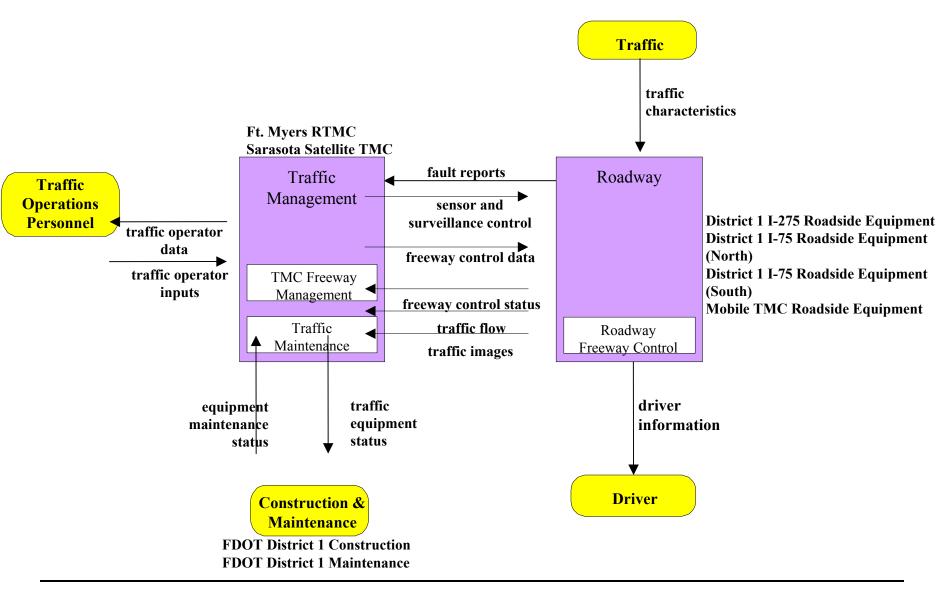
EM3 – Mayday Support Market Package

EM4 – Evacuation Management Market Package Evacuation Operational and Planning Data Regularst Pla Newspapers, Television, Radio Stations **Evacuation** Advanced System Data **County Paratransit Dispatch Operator** Management **Inter-City Bus Service Taltran Transit Dispatch** Evacuation Agency Resource Sharing Other **School District Transportation Dispatch Evacuations** Evacuation Agency Resource Snaring Request **ECAT Transit Dispatch** Centers Transit Evacuation Transit Status Management Evacuation Evacuation Transit Status Evacuation Map Update Evacuation Map Update Request Management Map Update Tractiation Periods Events Request Commercial Evacuation Provider Vehicle Operation Management Tallahassee RTMC **Municipality Event** Pensacola Satellite TMC **Event Permit Systems** Evacuation Network Status Request Evacuation Promoter **Local Venue Event** Traffic Planning **Scheduling System** Replace Request Florida Highway - Weat' Management acuation C&M Adjustment Request 3 Event Promoter **Enforcement** To the last of the Evacuation C&M Schedule **Regional ATIS Centers Agencies** Information Erschalter Tol kallserfe Florida Highway Patrol Troop A and H Dispato Service Provider Multimodal Services Toll **Transportation National Weather Service** Service Administration Construction Emergency National Hurricane Center Info. System Provider **FDOT Office of Toll Operations** Management **Amtrak Passenger Train Terminal** Maintenance **District 3 Regional Airports FDOT District 3 Construction** (See EM1) Pensacola Regional Airport **FDOT District 3 Maintenance Tallahassee Regional Airport**

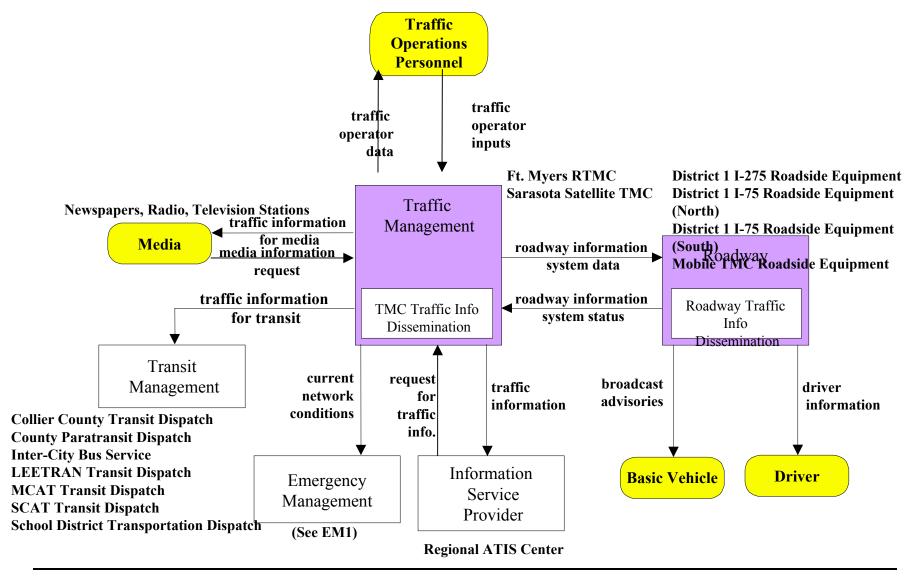
C-24

ATMS1 – Network Surveillance Market Package FDOT District 1 Construction Construction Map Update FDOT District 1 Maintenance traffic Maintenance **Provider** equipment status map map update updates Traffic request equipment maintenance traffic status characteristics **Regional ATIS Centers** fault reports road network use Traffic Roadway request for traffic Information traffic flow Management traffic images Sensor and Surveillance control (North) information Service Provider Roadway Basic traffic nent Collect Traffic Surveillance information ent Surveillance **District 1 I-75 Roadside Equipment** Traffic Ft. Myers RTMC (South) Sarasota Satellite TMC Maintenance **Mobile TMC Roadside Equipment** traffic traffic operations operator inputs data Traffic **Operations Personnel**

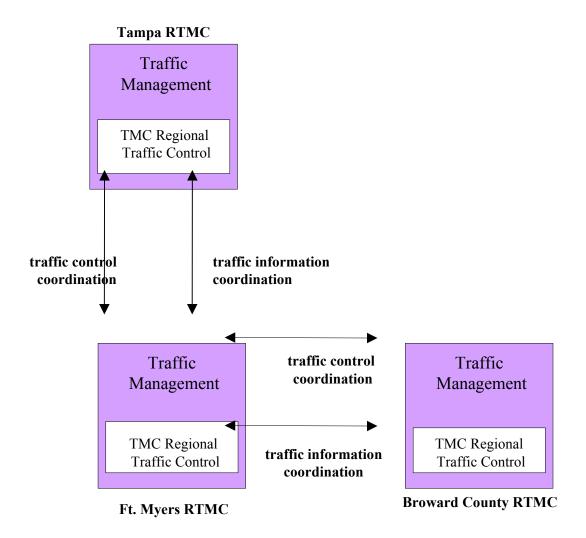
ATMS4 – Freeway Control Market Package

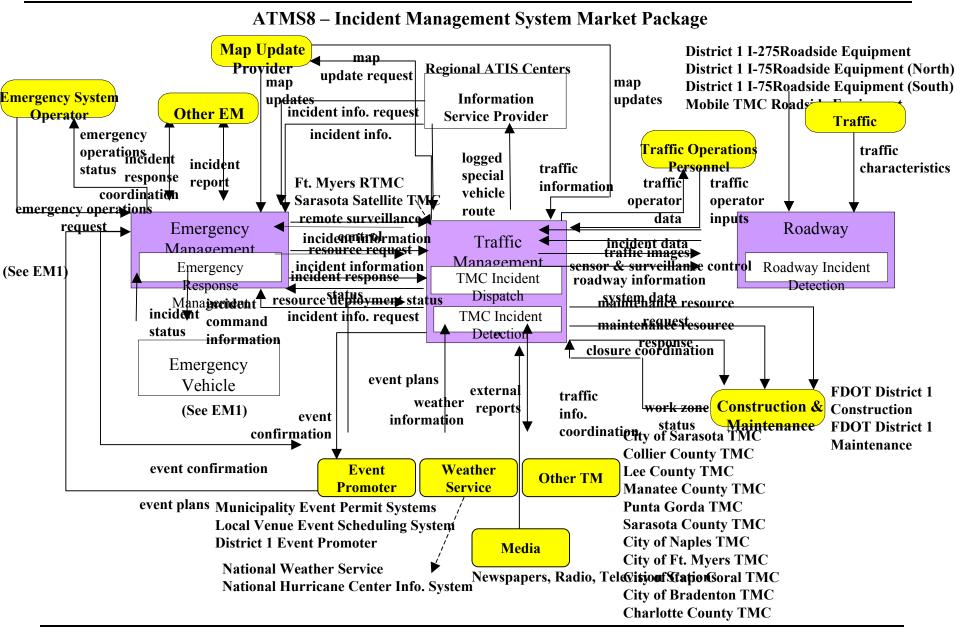


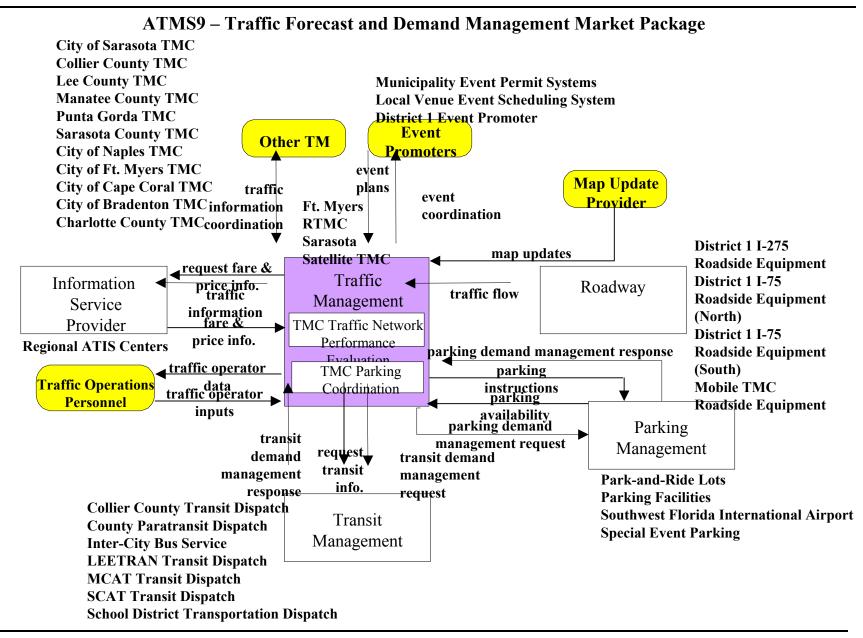
ATMS6 – Traffic Information Dissemination Market Package



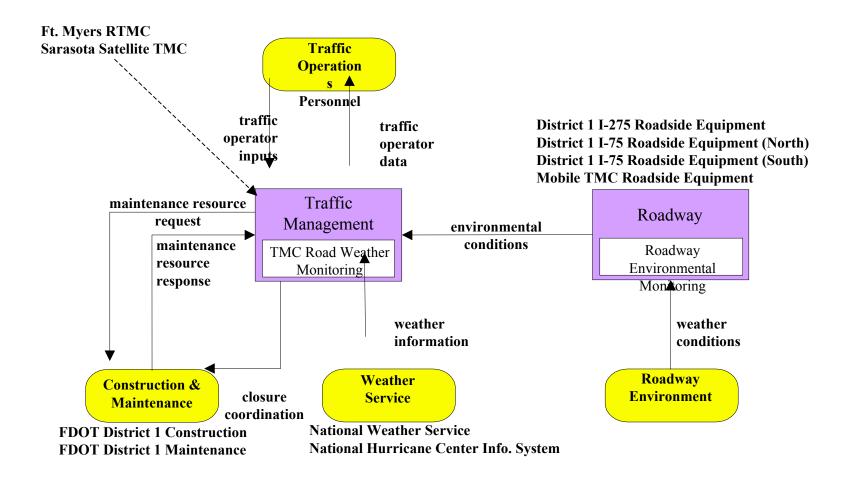
ATMS7 – Regional Traffic Control Market Package



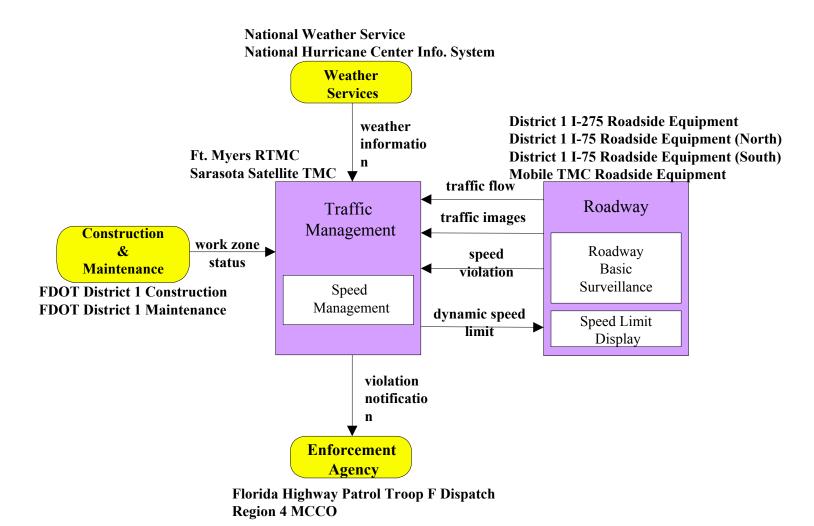


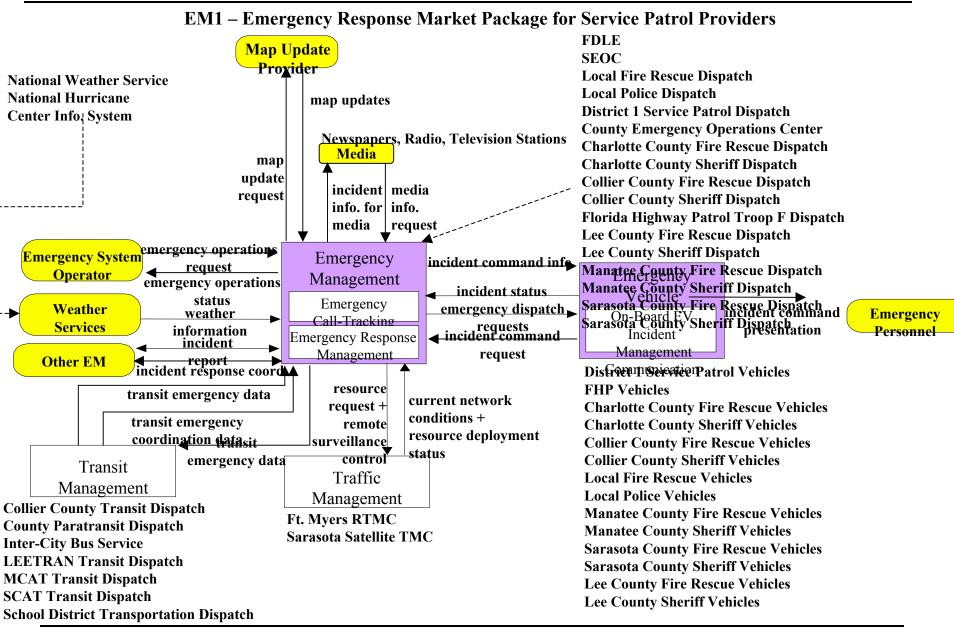


ATMS18 – Road Weather Information System Market Package

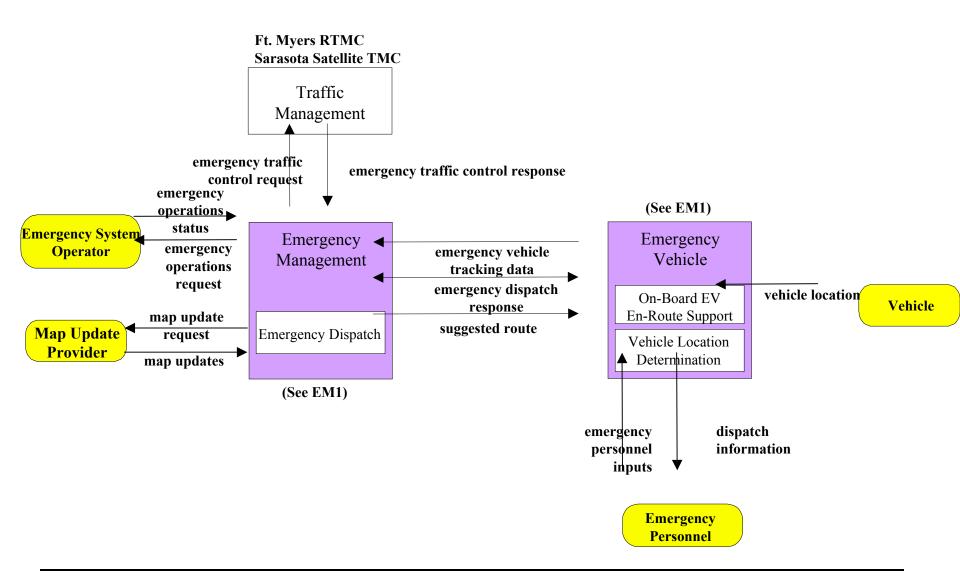


ATMS20 – Speed Management Market Package

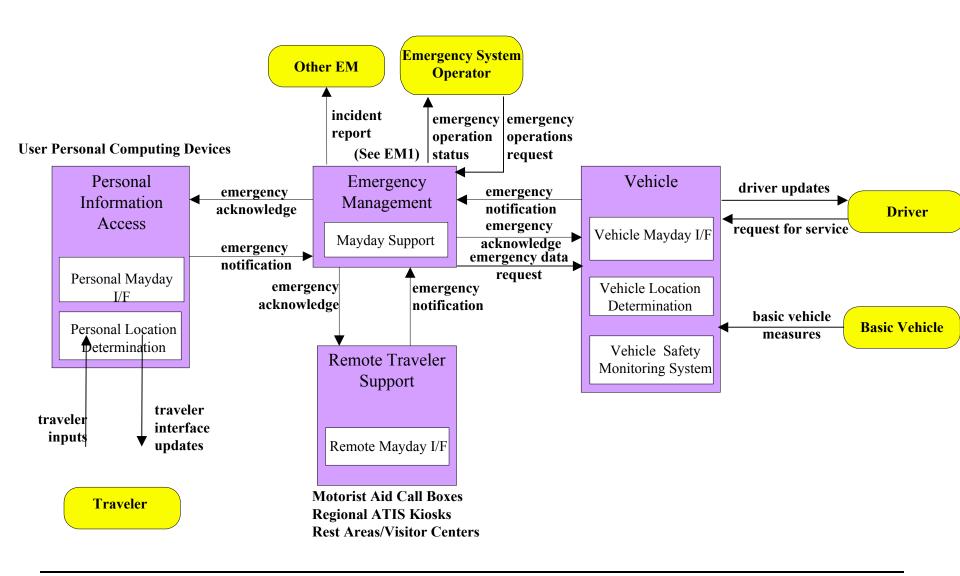


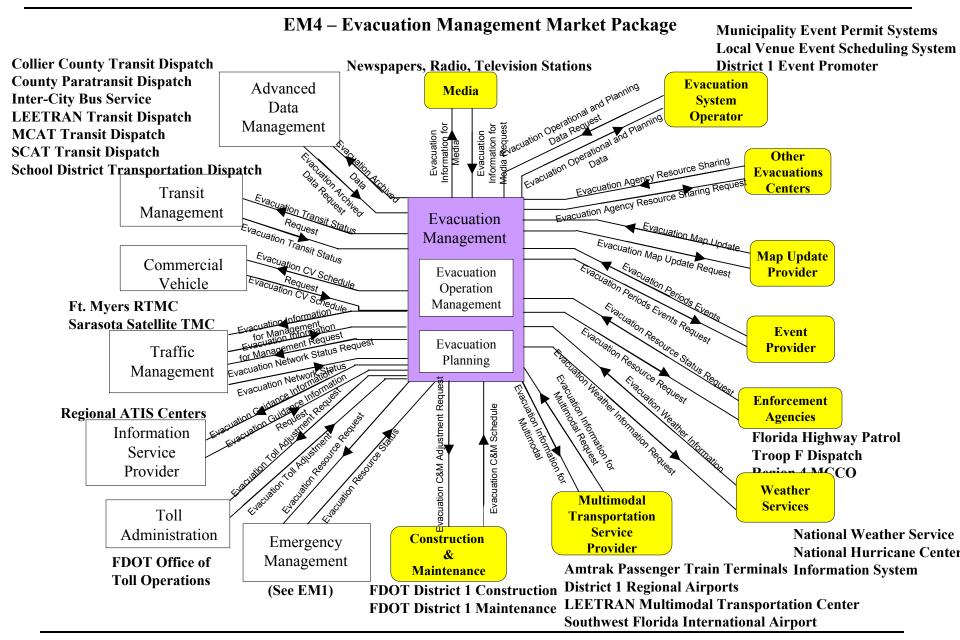


EM2 – Emergency Routing Market Package

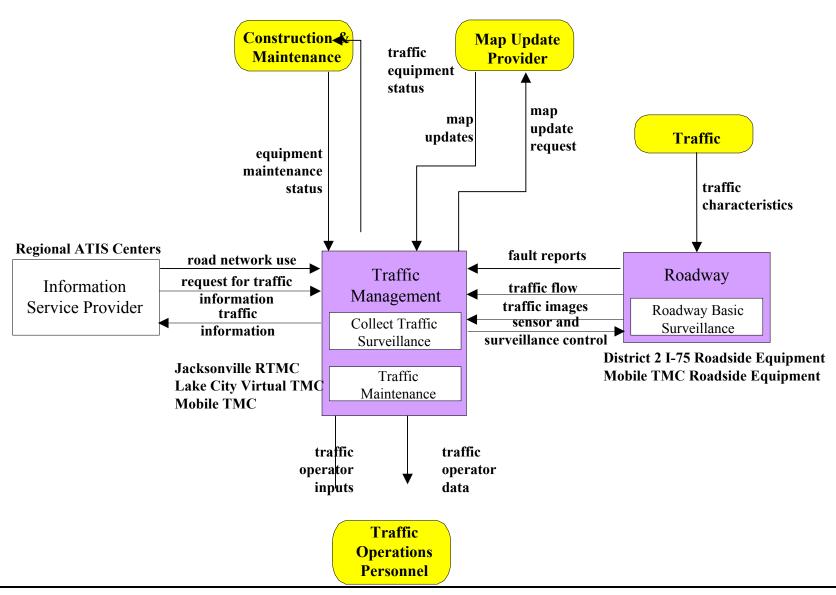


EM3 – Mayday Support Market Package

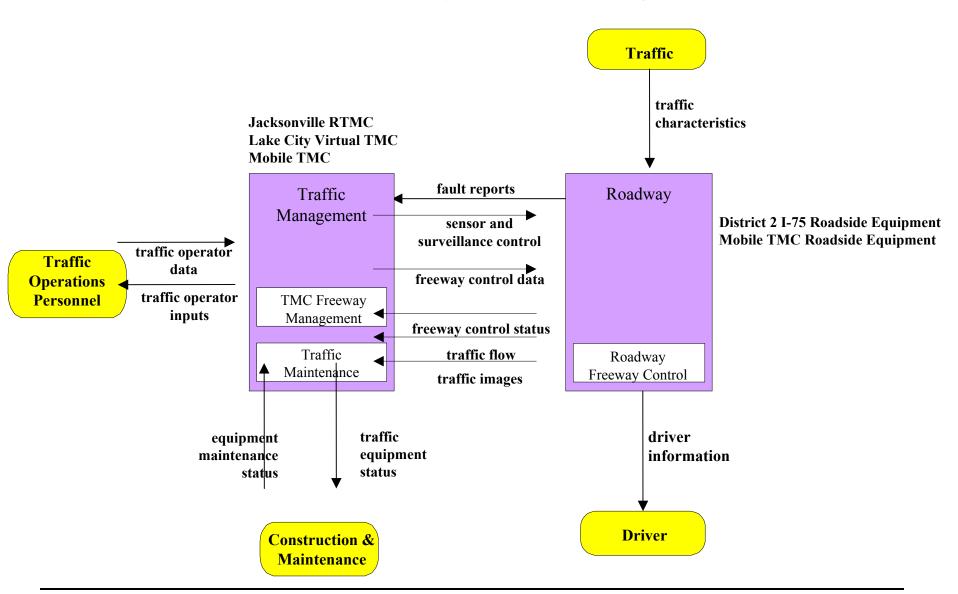




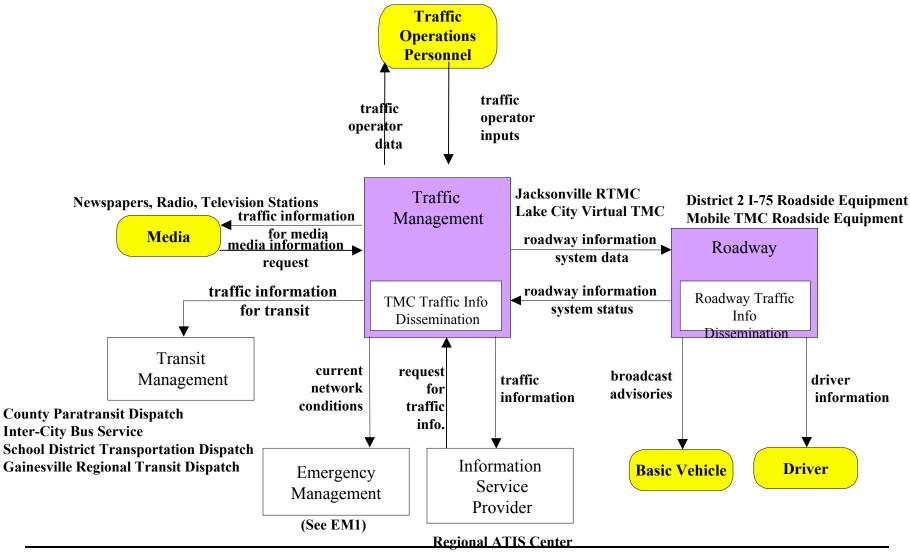
ATMS1 – Network Surveillance Market Package



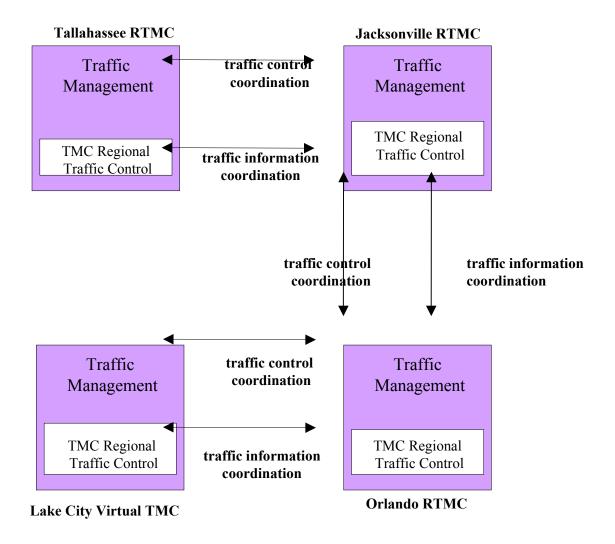
ATMS4 – Freeway Control Market Package

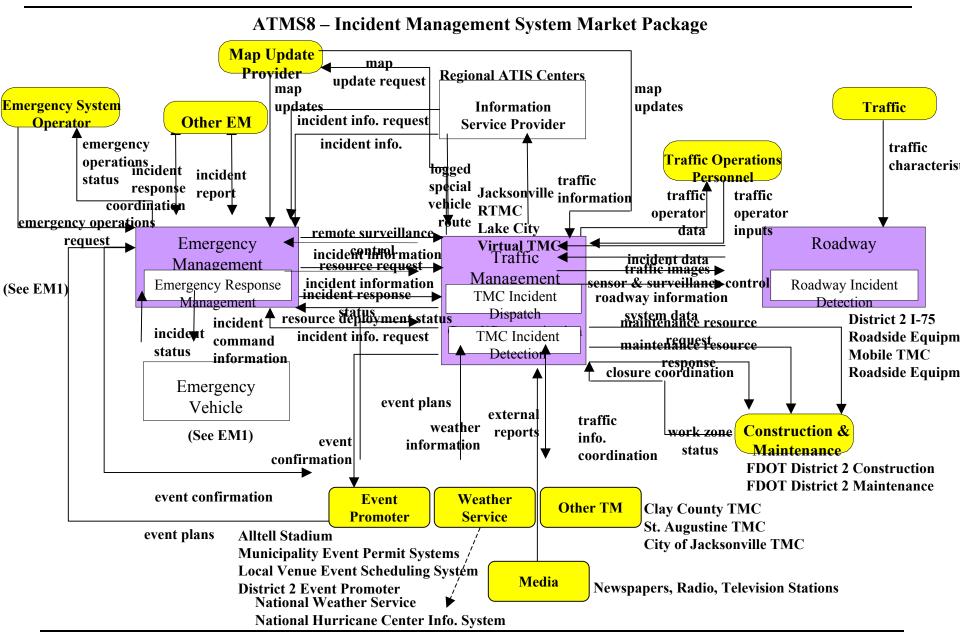


ATMS6 – Traffic Information Dissemination Market Package

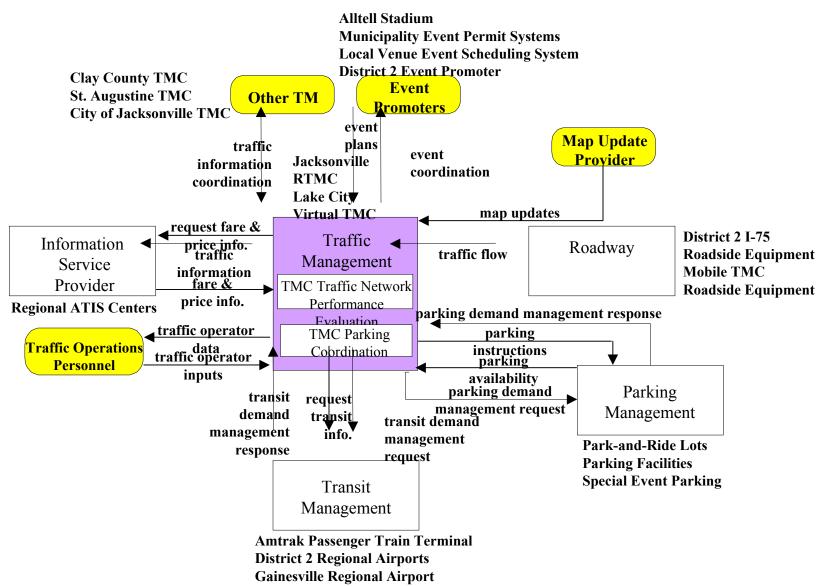


ATMS7 – Regional Traffic Control Market Package

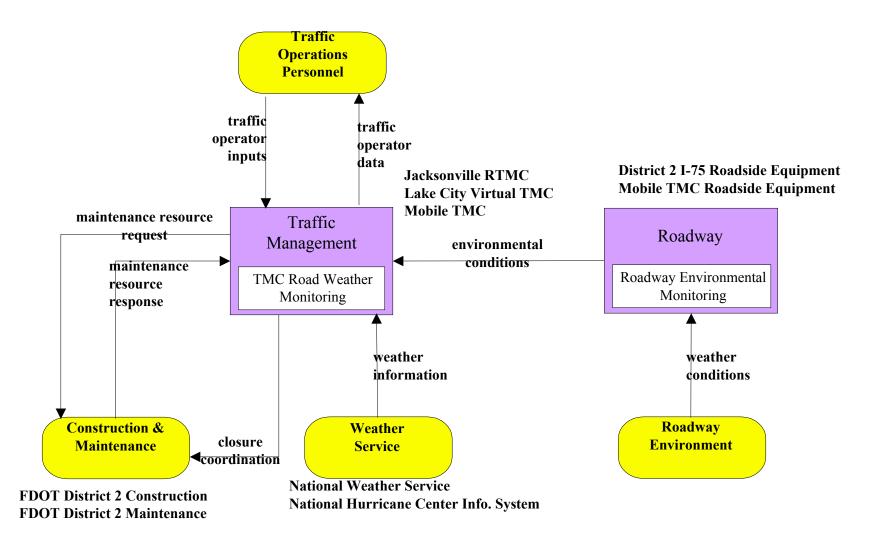




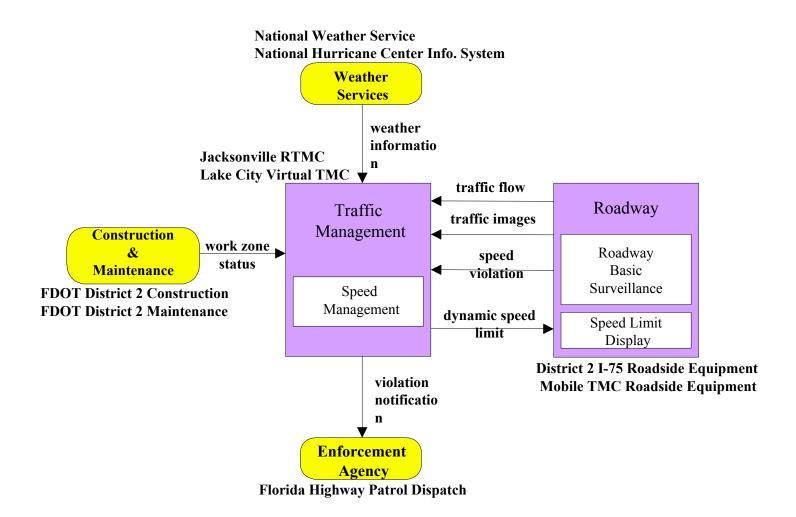
ATMS9 - Traffic Forecast and Demand Management Market Package

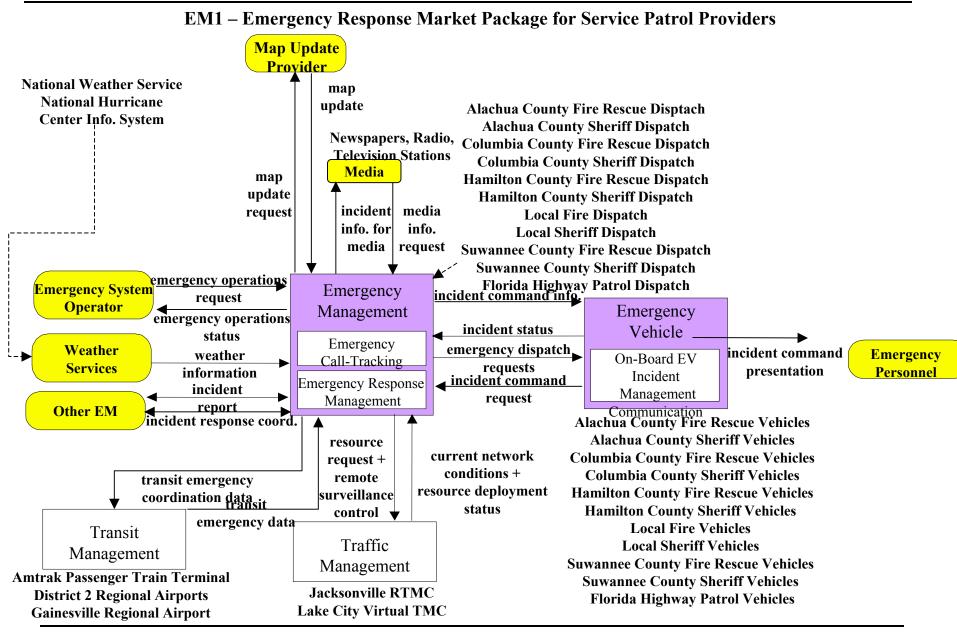


Road Weather Information System (ATMS18) Market Package

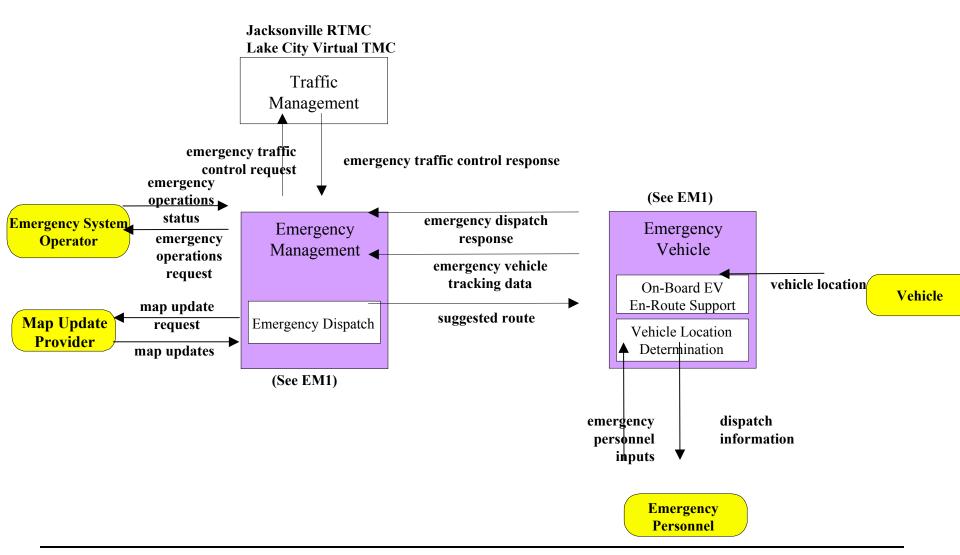


ATMS20 – Speed Management Market Package

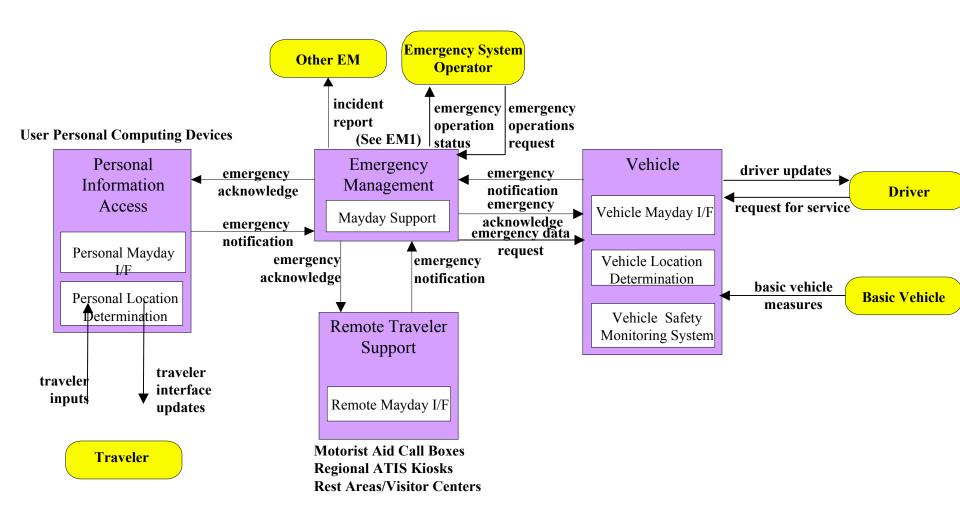


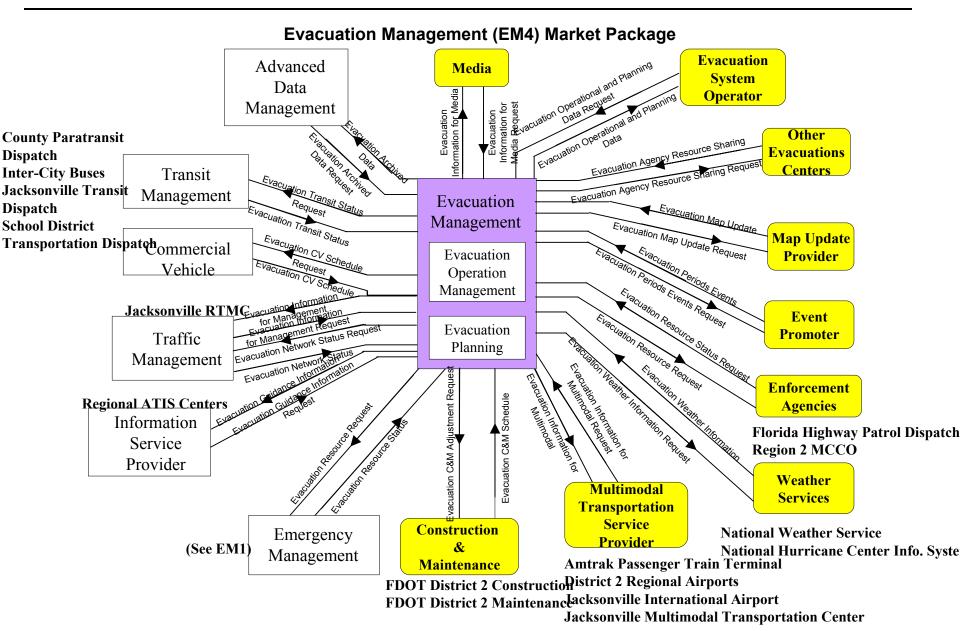


Emergency Routing (EM2) Market Package

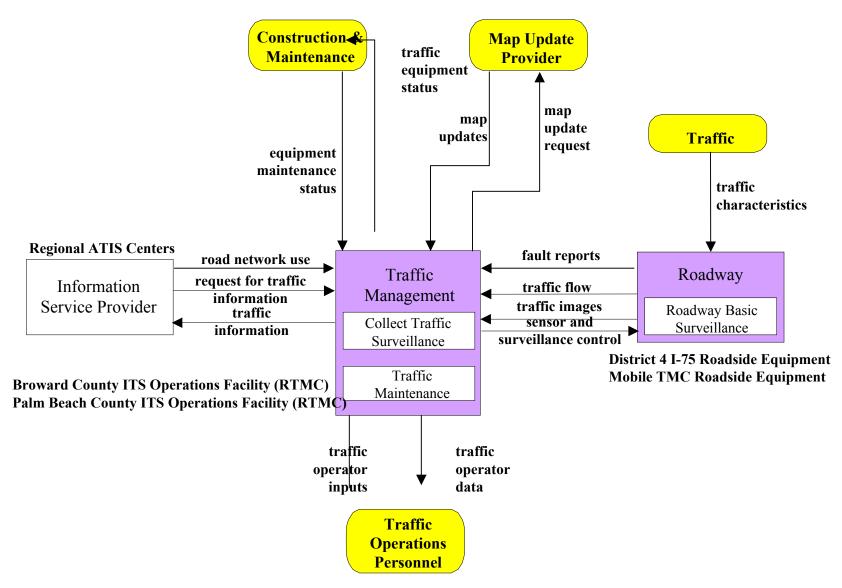


EM3 – Mayday Support Market Package

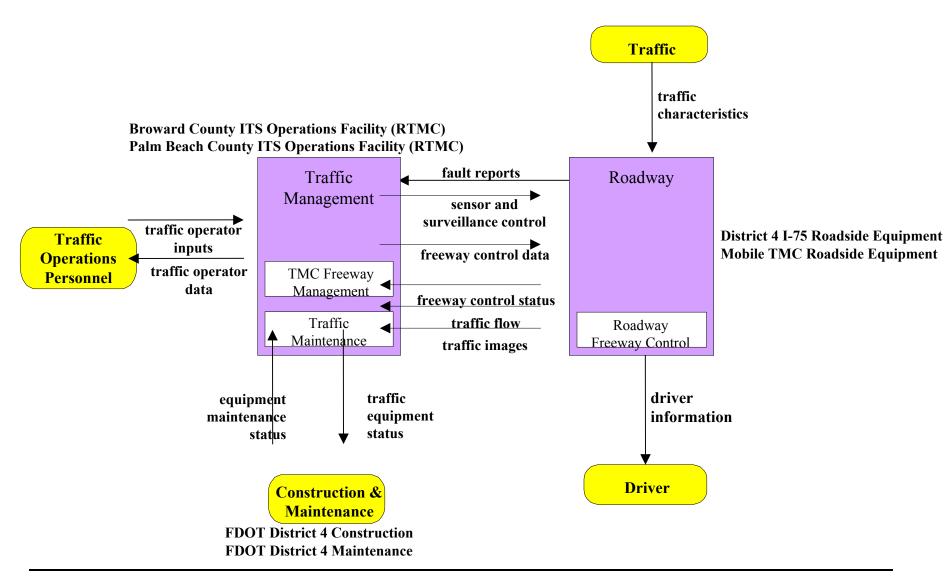




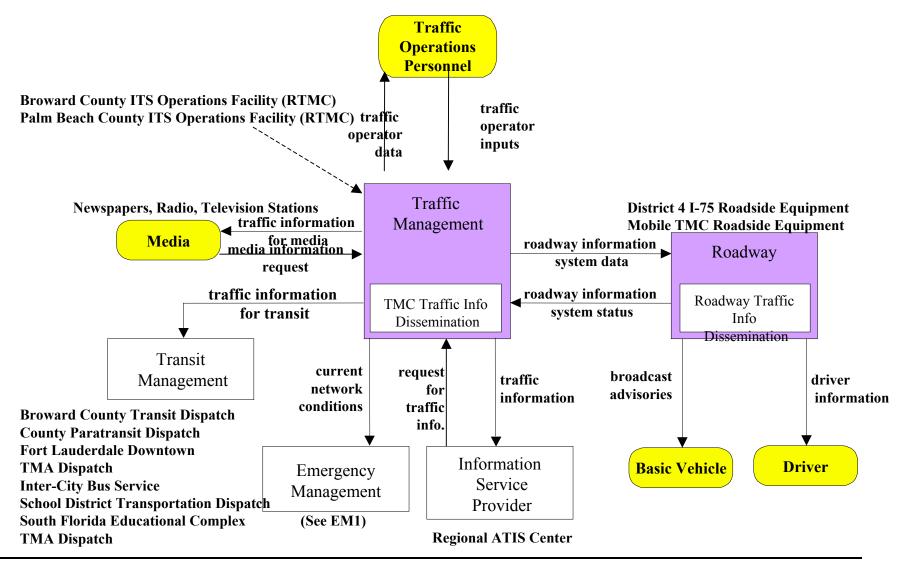
ATMS1 – Network Surveillance (ATMS1) Market Package



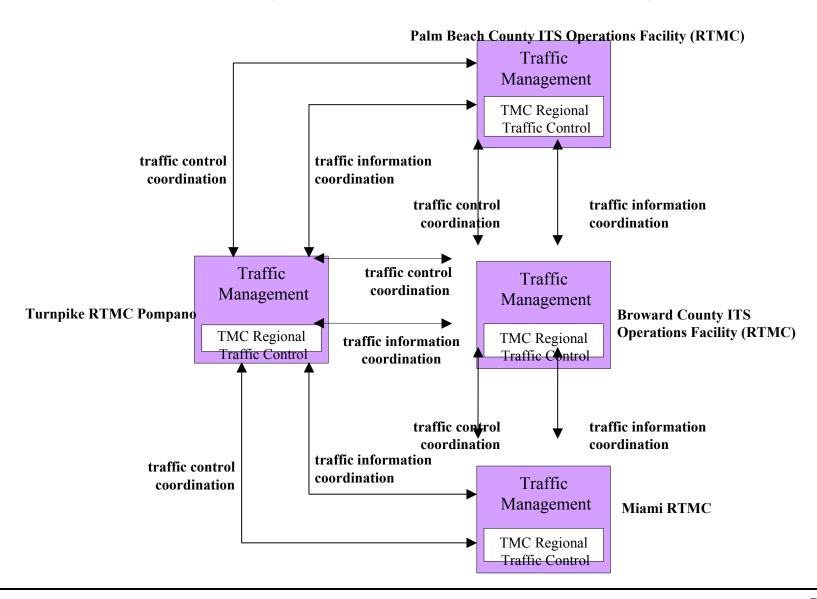
ATMS4 – Freeway Control Market Package

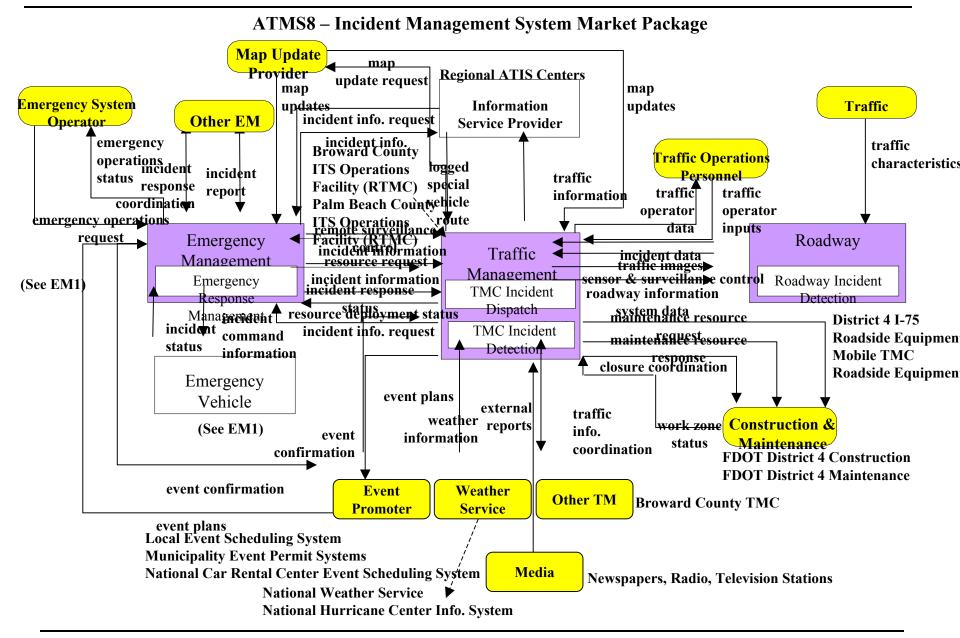


ATMS6 – Traffic Information Dissemination Market Package

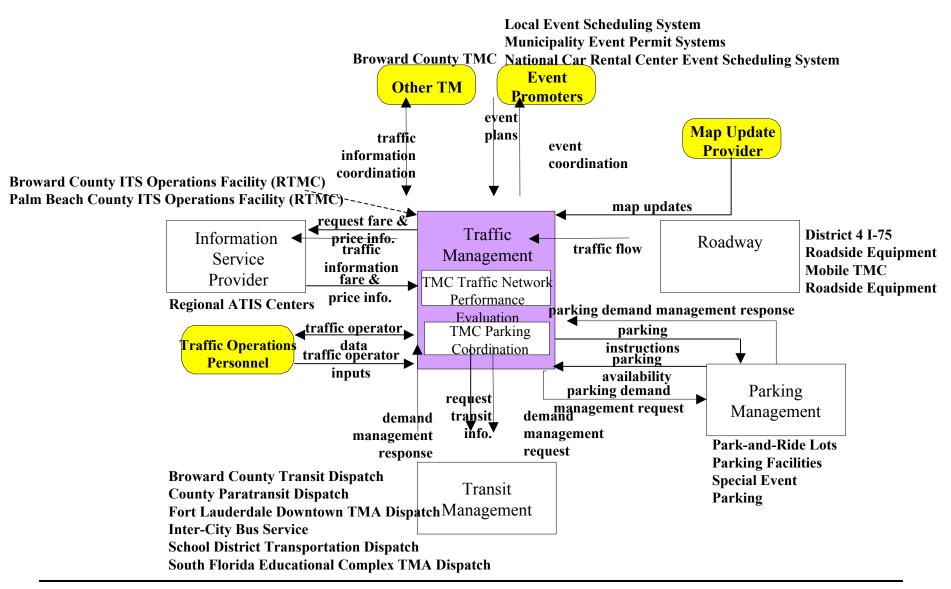


ATMS7 – Regional Traffic Control (ATMS7) Market Package

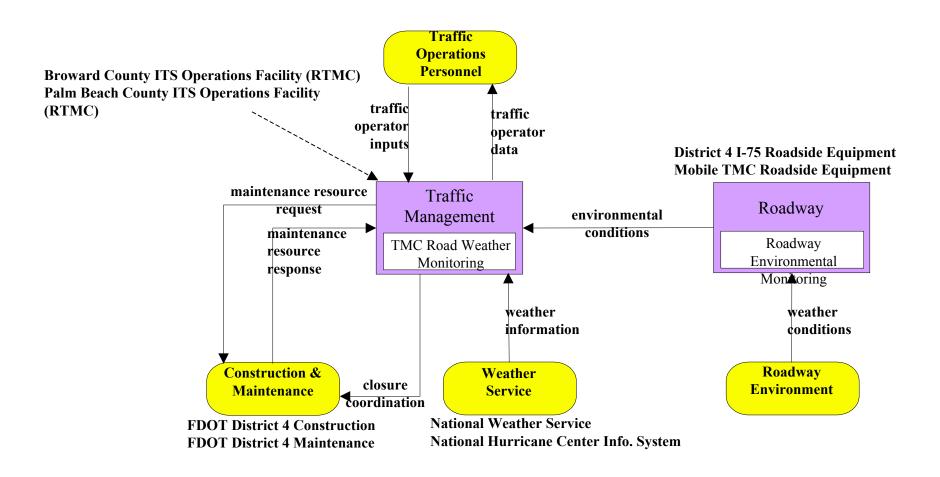




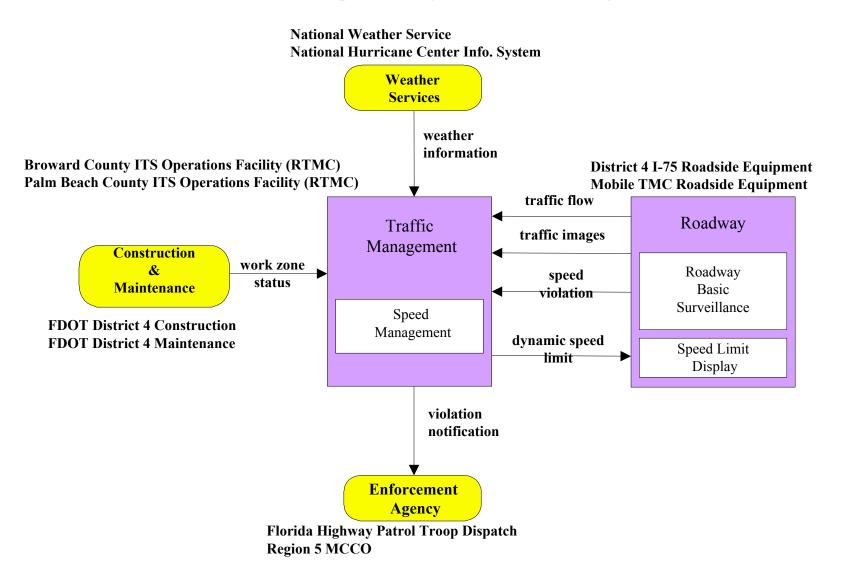
ATMS9 – Traffic Forecast and Demand Management Market Package

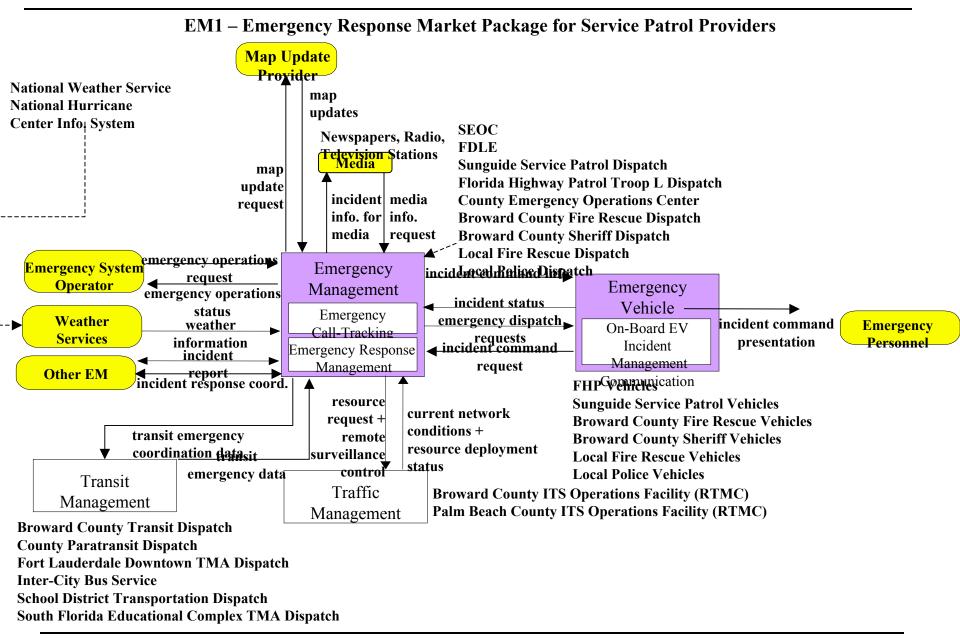


ATMS18 – Road Weather Information System Market Package

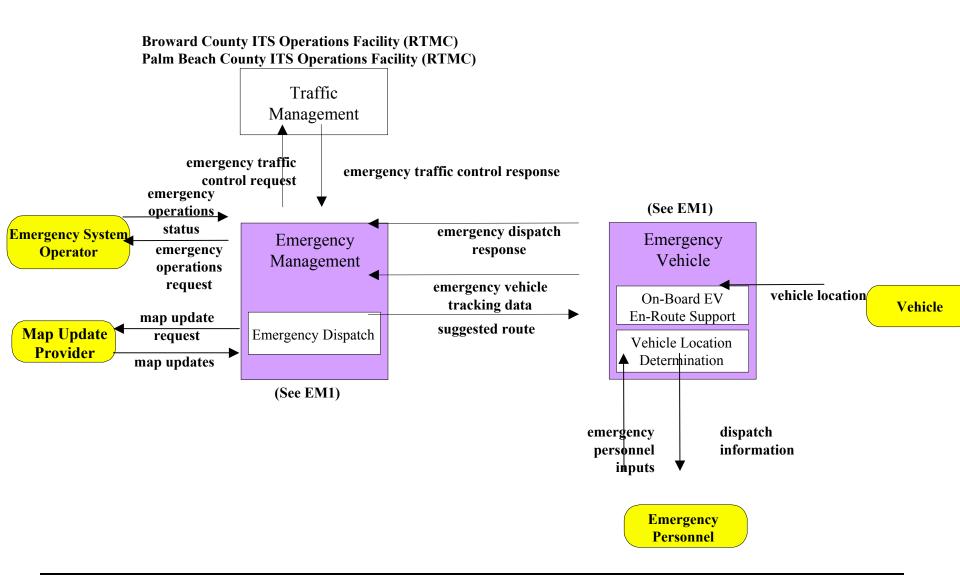


ATMS20 – Speed Management Market Package

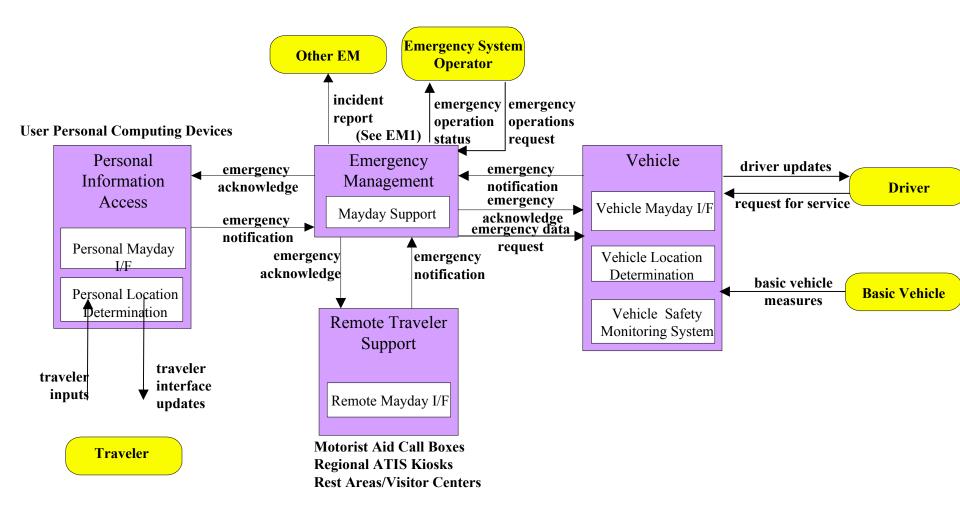


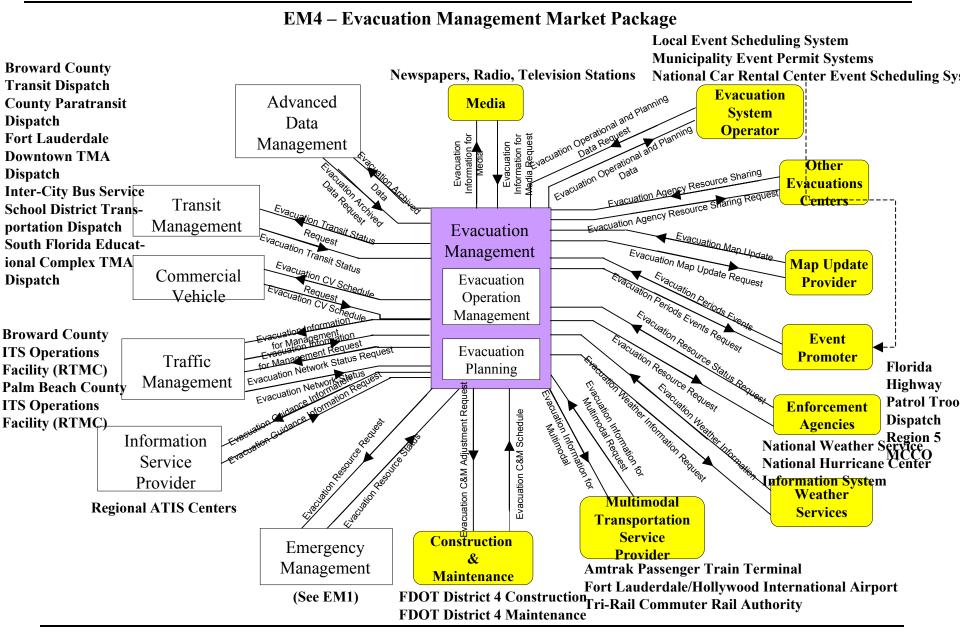


EM2 – Emergency Routing Market Package

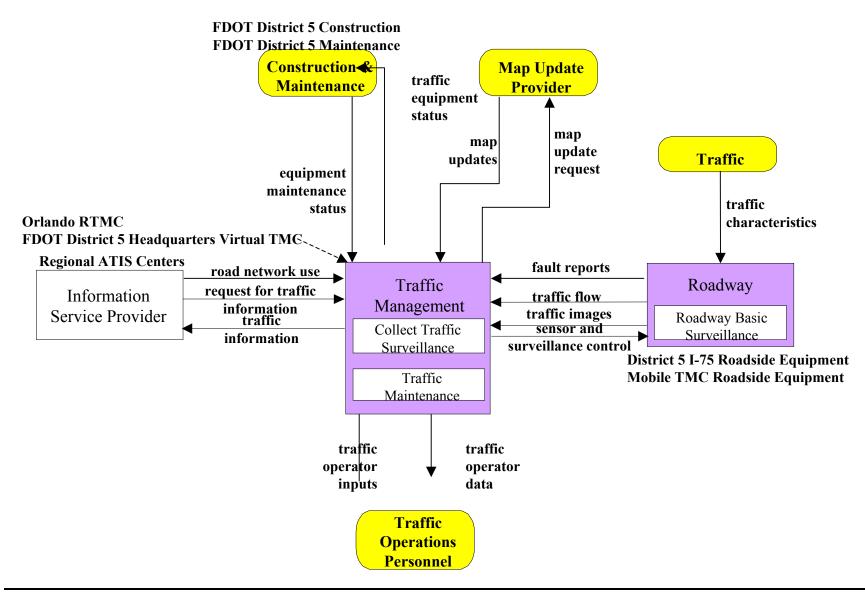


EM3 – Mayday Support Market Package

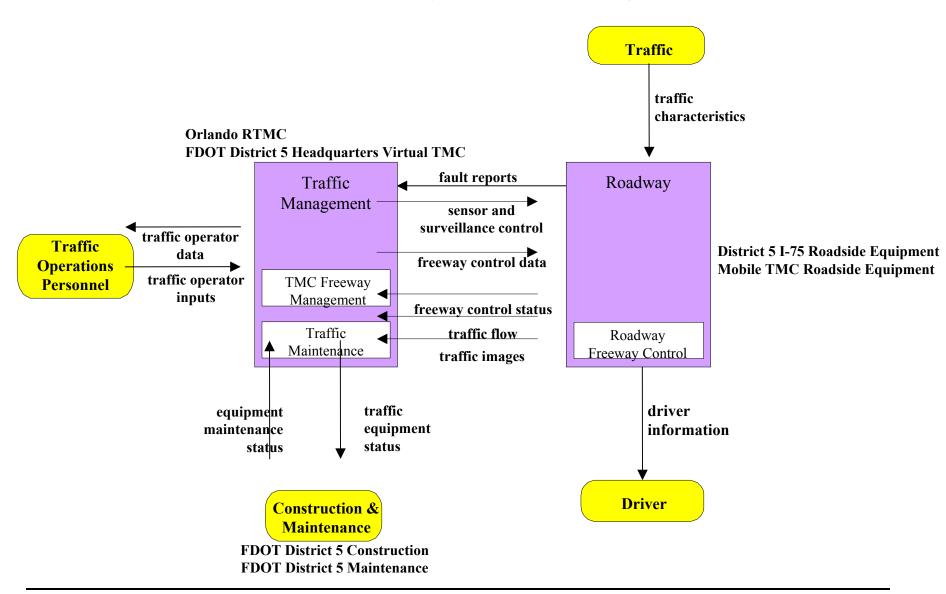




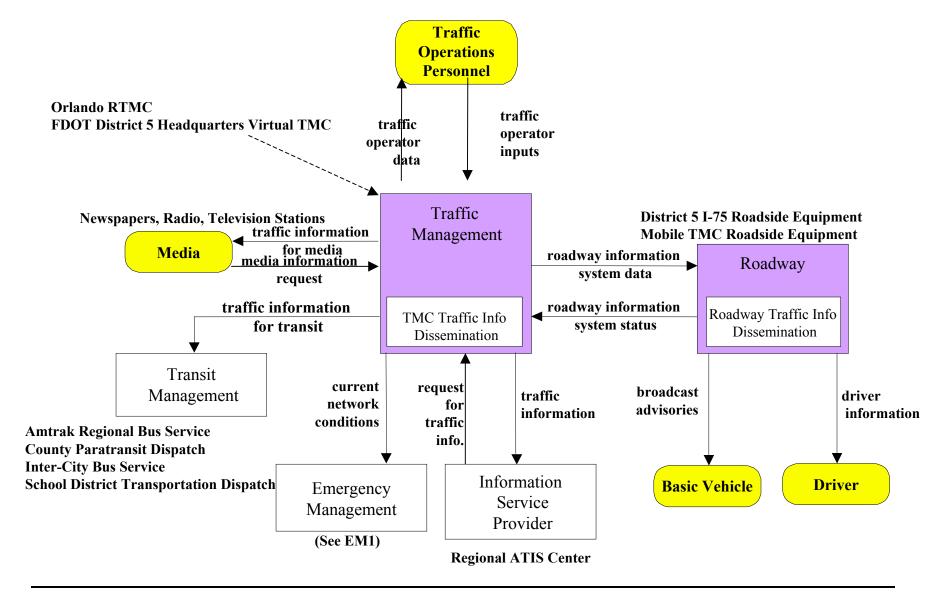
ATMS1 – Network Surveillance Market Package



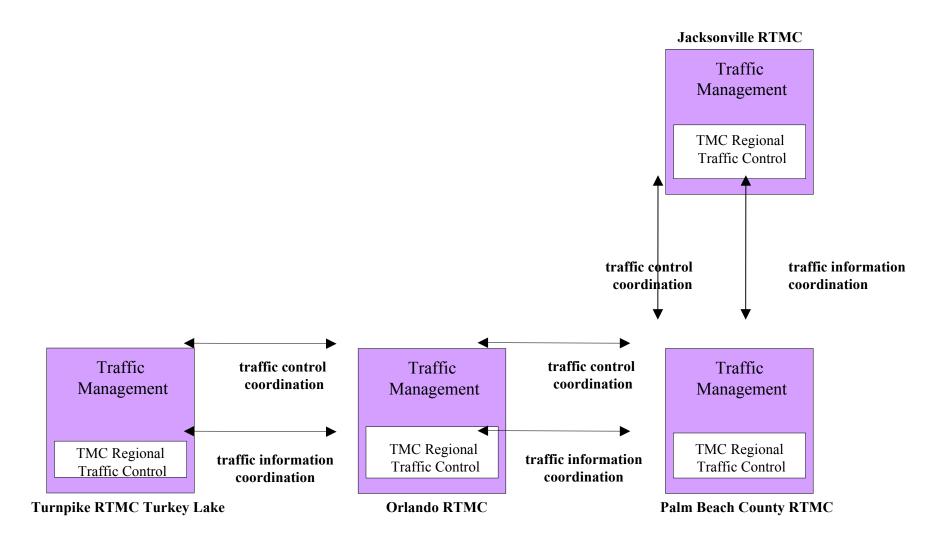
ATMS4 – Freeway Control Market Package

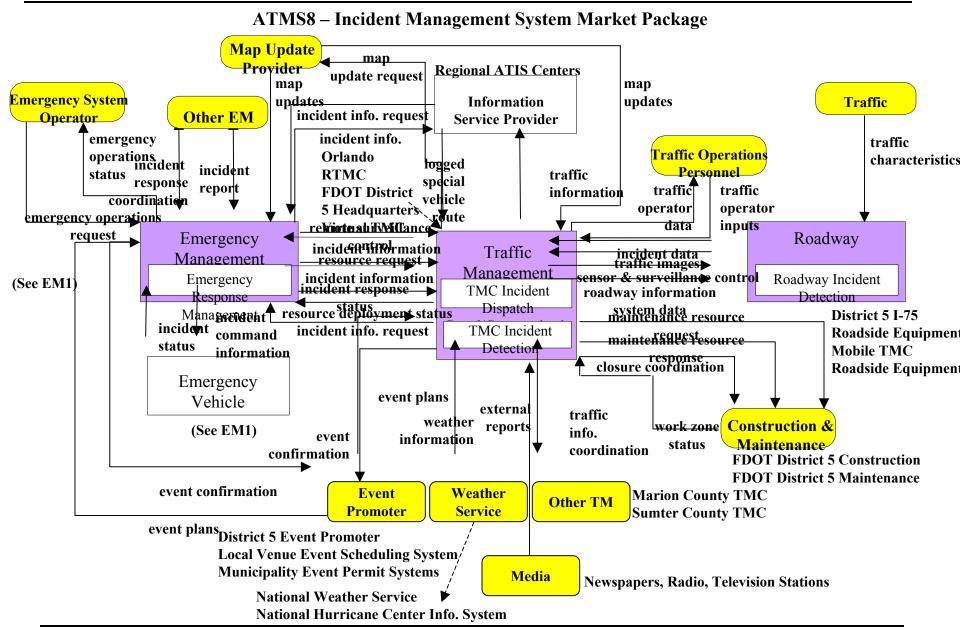


ATMS6 – Traffic Information Dissemination Market Package



ATMS7 – Regional Traffic Control Market Package





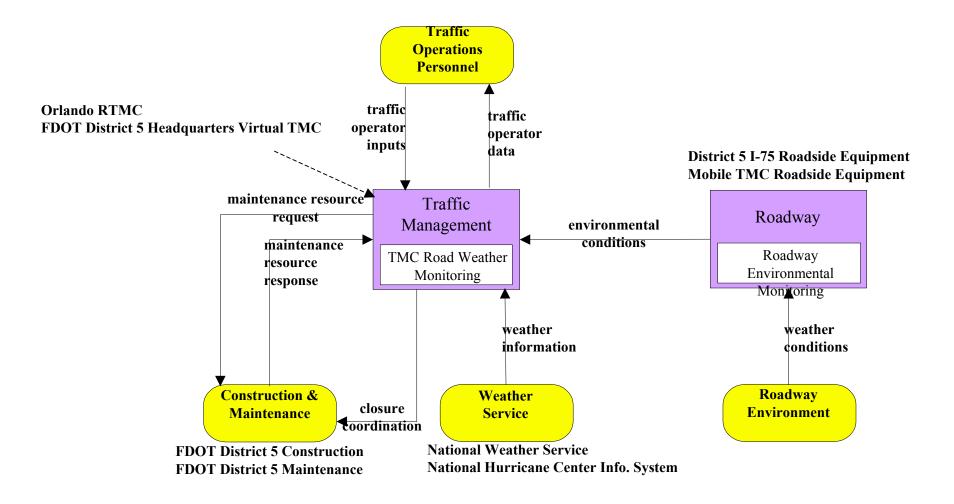
ATMS9 - Traffic Forecast and Demand Management Market Package **District 5 Event Promoter Local Venue Event Scheduling System Municipality Event Permit Systems** Event **Marion County TM Other TM Rromoters Sumter County TMO** event Map Update plans traffic **Orlando RTMC** event **Proyider** information **FDOT District 5** coordination coordination Headquarters Virtual TMC--map updates request fare & Traffic Information price info. traffic District 5 I-75 Roadway traffic flow Management **Roadside Equipment** Service information **Mobile TMC** Provider fare & TMC Traffic Network **Roadside Equipment** price info. Performance **Regional ATIS Centers** parking demand management response Evaluation traffic operator TMC Parking parking Traffic Operations data instructions parking Cobrdination traffic operator **Personnel** inputs availability parking demand **Parking** transit request management request Management demand transit transit demand management info. management Park-and-Ride Lots response request **Parking Facilities Special Event Parking Transit** Management

Amtrak Regional Bus Service County Paratransit Dispatch Inter-City Bus Service

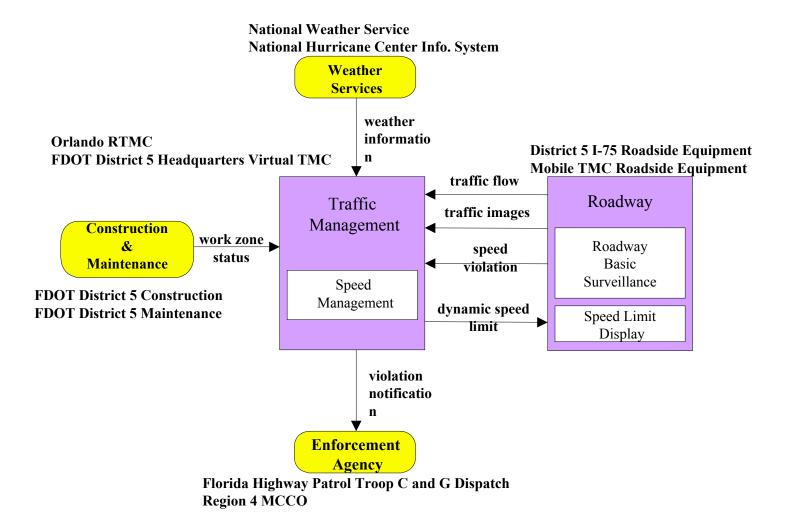
School District Transportation Dispatch

C-66

ATMS18 – Road Weather Information System Market Package

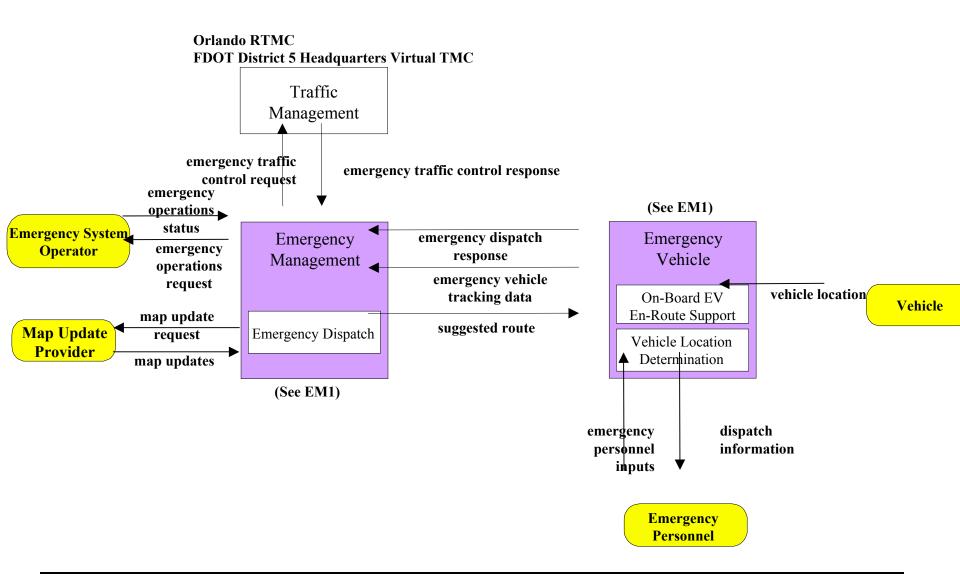


ATMS20 – Speed Management Market Package

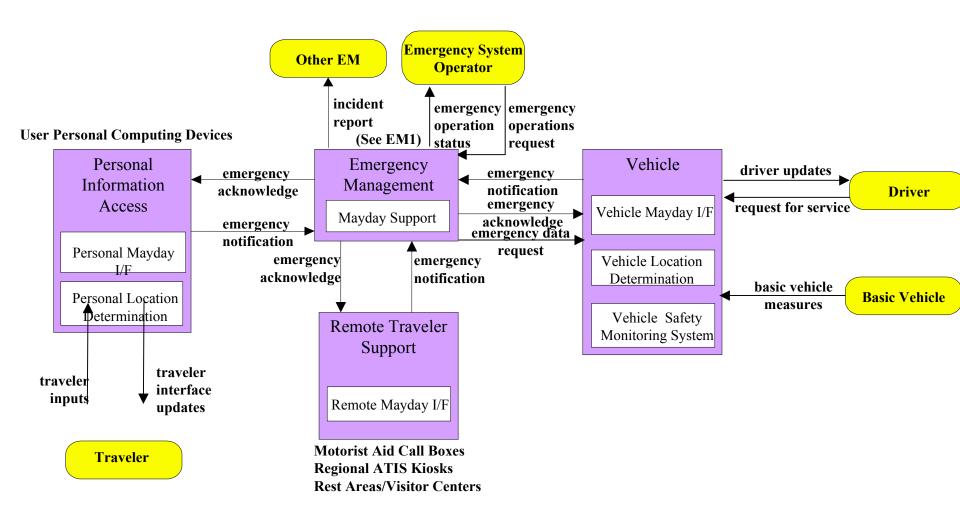


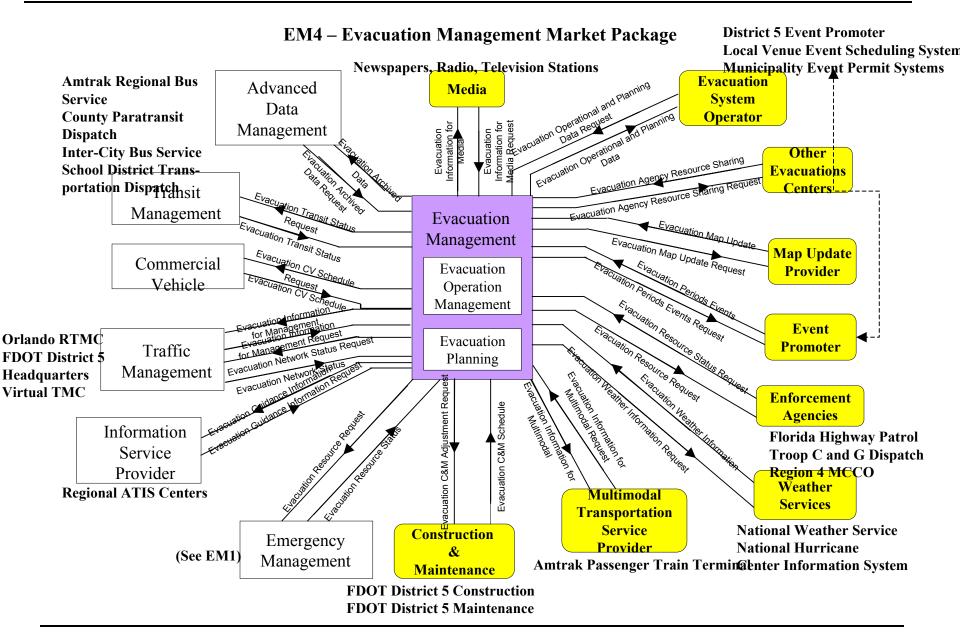
EM1 – Emergency Response Market Package for Service Patrol Providers Map Update **Proyider National Weather Service** map **FDLE National Hurricane** updates **SEOC** Center Info. System **County Emergency Operations Center** Newspapers, Radio, **District 5 Service Patrol Dispatch** Television Stations Florida Highway Patrol Troop C and G Dispatch Media map **Local Fire Rescue Dispatch** update **Local Police Dispatch** incident media request **Marion County Fire Rescue Dispatch** info. for info. **Marion County Sheriff Dispatch** media request **Sumter County Fire Rescue Dispatch Sumter County Sheriff Dispatch** emergency operations **Emergency System** Emergency incident command info. request **Operator** Emergency Management emergency operations incident status Vehicle. status Emergency Weather emergency dispatch_ incident command **Emergency** weather On-Board EV Call-Tracking requests incident command **Services** presentation information Personnel Incident Emergency incident Management request Response report Other EM Communication FHP Vehicles incident response coord. ▲ Management ▲ **District 5 Service Patrol Vehicles** resource current network request + **Local Fire Rescue Vehicles** conditions + transit emergency **Local Police Vehicles** remote resource deployment coordination datasit surveillance **Marion County Fire Rescue Vehicles** status **Marion County Sheriff Vehicles** contro emergency data **Transit Sumter County Fire Rescue Vehicles** Traffic Management **Sumter County Sheriff Vehicles** Management **Amtrak Regional Bus Service Orlando RTMC County Paratransit Dispatch FDOT District 5 Headquarters Virtual TMC Inter-City Bus Service School District Transportation Dispatch**

EM2 – Emergency Routing Market Package

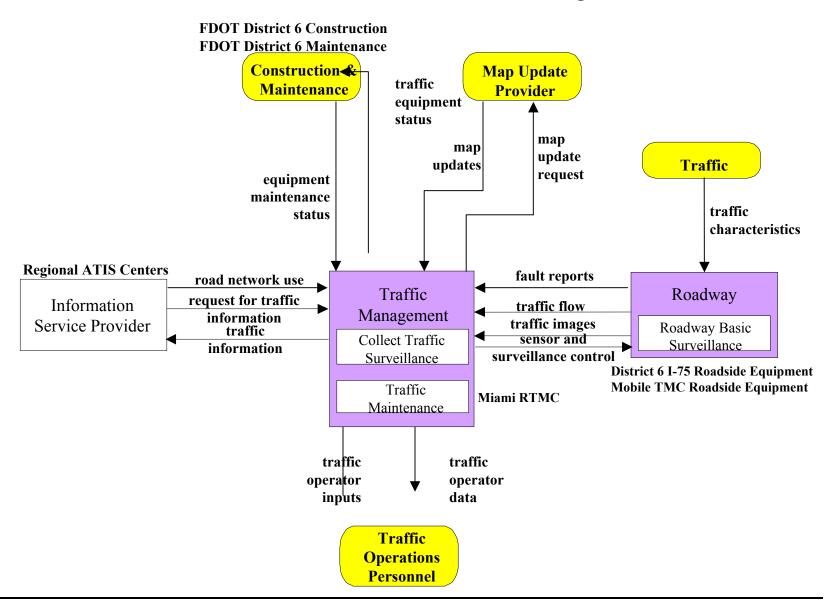


EM3 – Mayday Support (EM3) Market Package

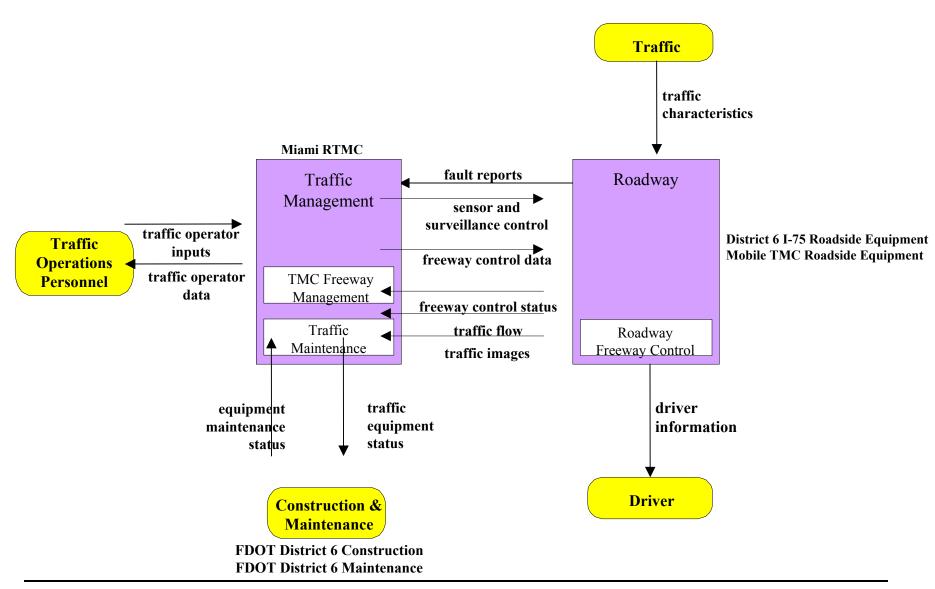




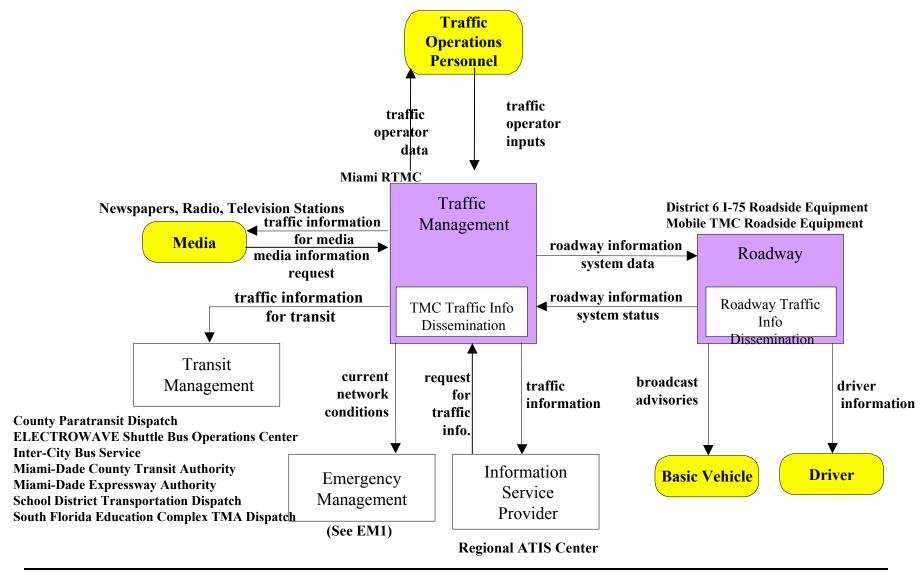
ATMS1 – Network Surveillance Market Package



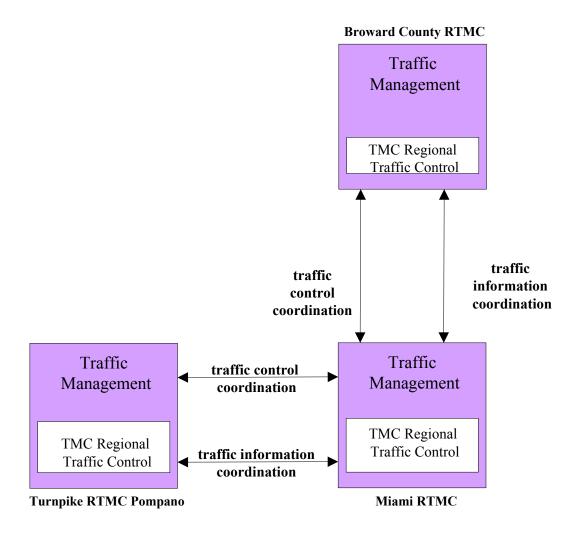
ATMS4 – Freeway Control Market Package



ATMS6 – Traffic Information Dissemination Market Package

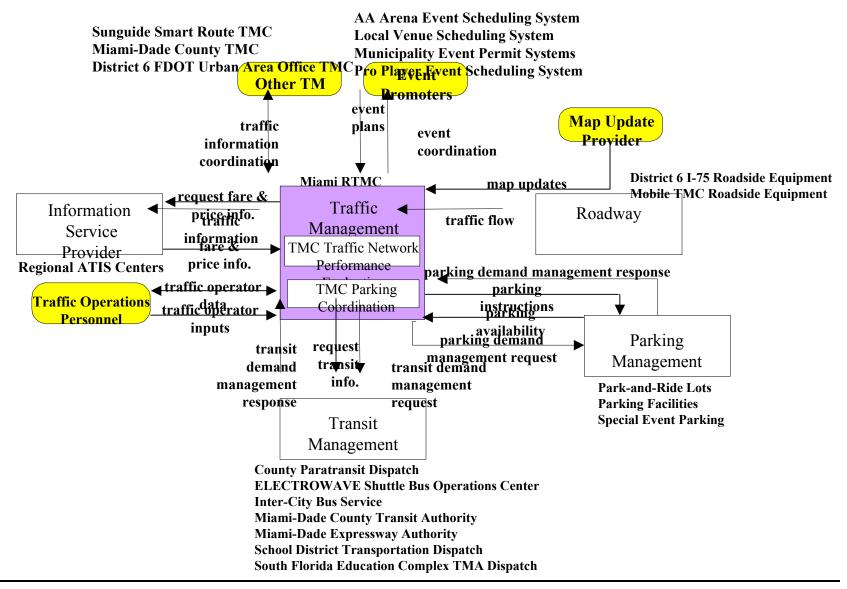


ATMS7 – Regional Traffic Control Market Package

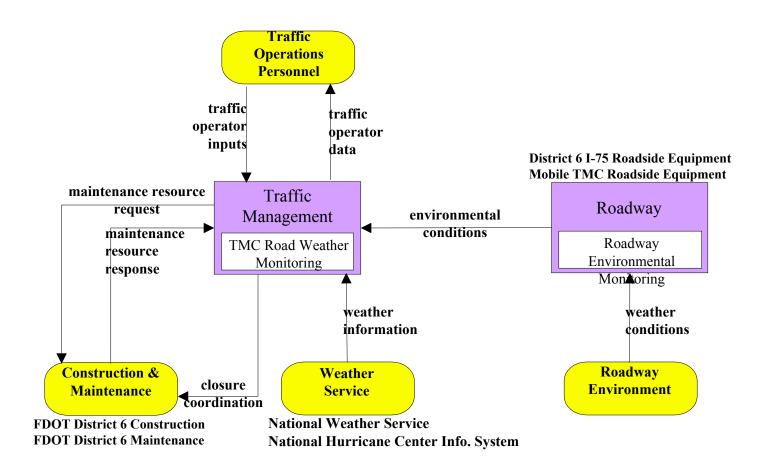


Incident Management System (ATMS8) Market Package Map Update Provider **Regional ATIS Centers** update request map map Emergency System **Traffic** undates **Information** updates incident info. request Operator Other EM **Service Provider** emergency incident info. traffic Traffic Operations operations incident characteristics logged incident Personnel traffic status special response report traffic traffic information coordination vehicle operator operator emergency operations route Miami RTMC remote surveillance data inputs Roadway request . Emergency incide with formation Traffic incident data traffic images▶ Management resource request Management incident information incident response sensor & surveillan⊳e control Roadway Incident Emergency (See EM1) TMC Incident roadway information Detection Response Dispatch resource deployment status system data District 6 I-75 Management L incident incident info. request **Roadside Equipment** TMC Incident command maintersquestesource **Mobile TMC** status Detection information closure coordination **Roadside Equipment** Emergency event plans Vehicle external traffic weather **Construction &** work zone reports (See EM1) info. event information Maintenance FDOT District 6 Construction status coordination confirmation **FDOT District 6 Maintenance** event confirmation **Event** Weather **Sunguide Smart Route TMC** Other TM **Promoter** Service **Miami-Dade County TMC** District 6 FDOT Urban Area Office TMC event plansAA Arena Event Scheduling System **Local Venue Scheduling System Municipality Event Permit Systems** Media Newspapers, Radio, Television Stations Pro Player Event Scheduling System National Weather Service National Hurricane Center Info. System

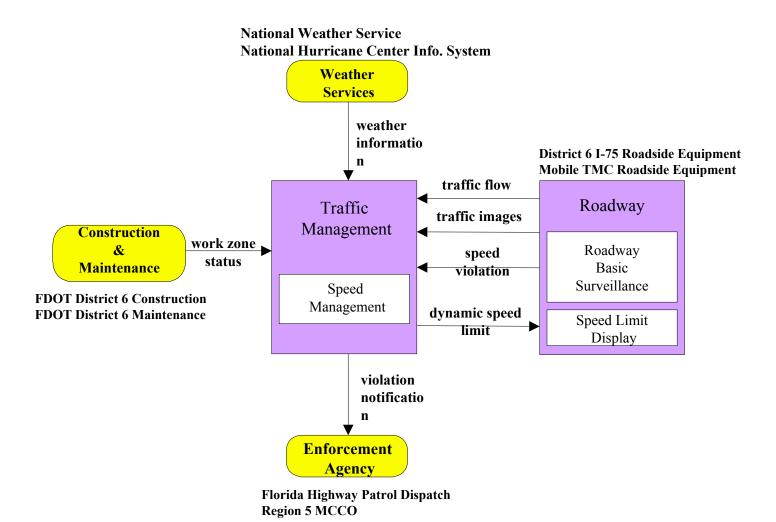
ATMS9 - Traffic Forecast and Demand Management Market Package

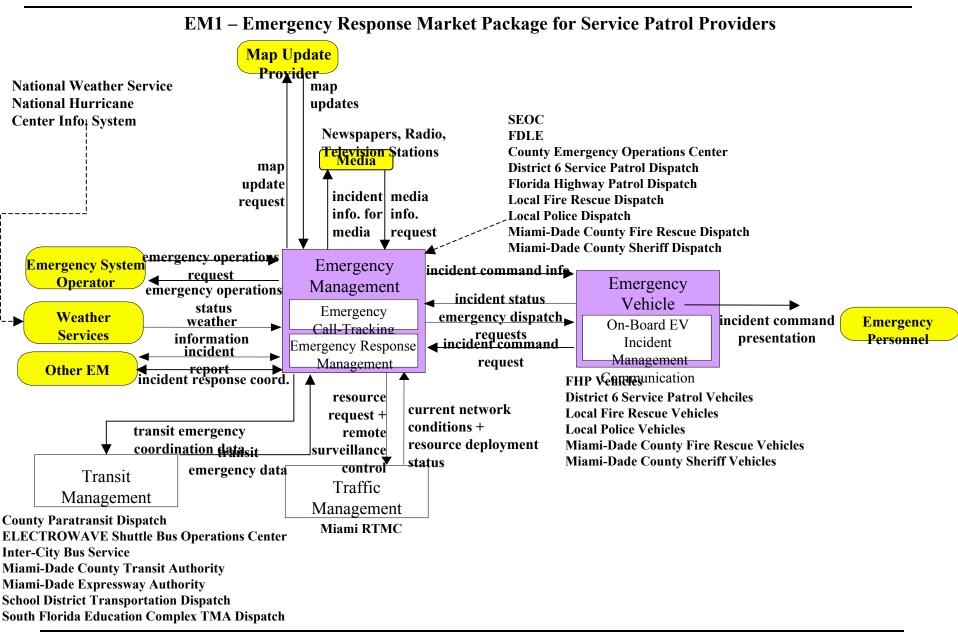


ATMS18 – Road Weather Information System Market Package

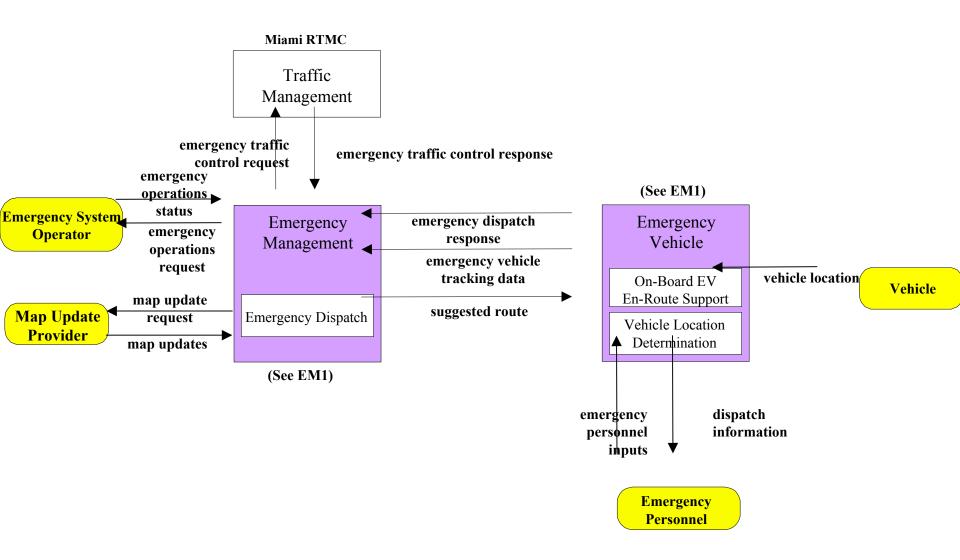


ATMS20 – Speed Management Market Package




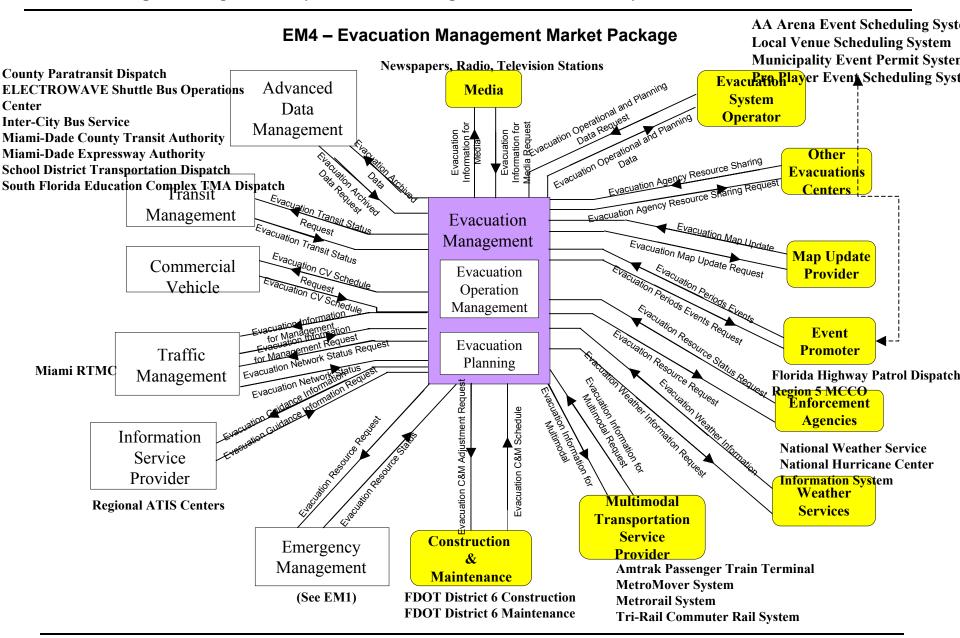


EM2 – Emergency Routing Market Package

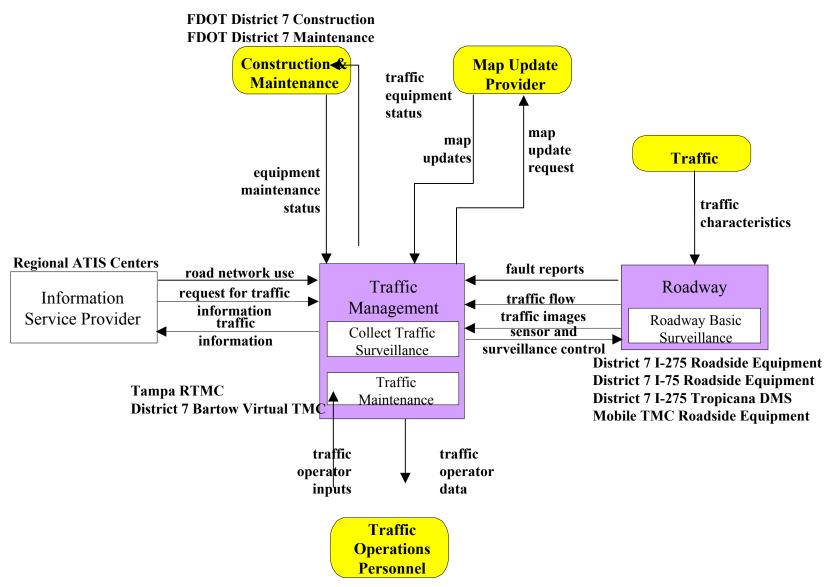


EM3 – Mayday Support Market Package

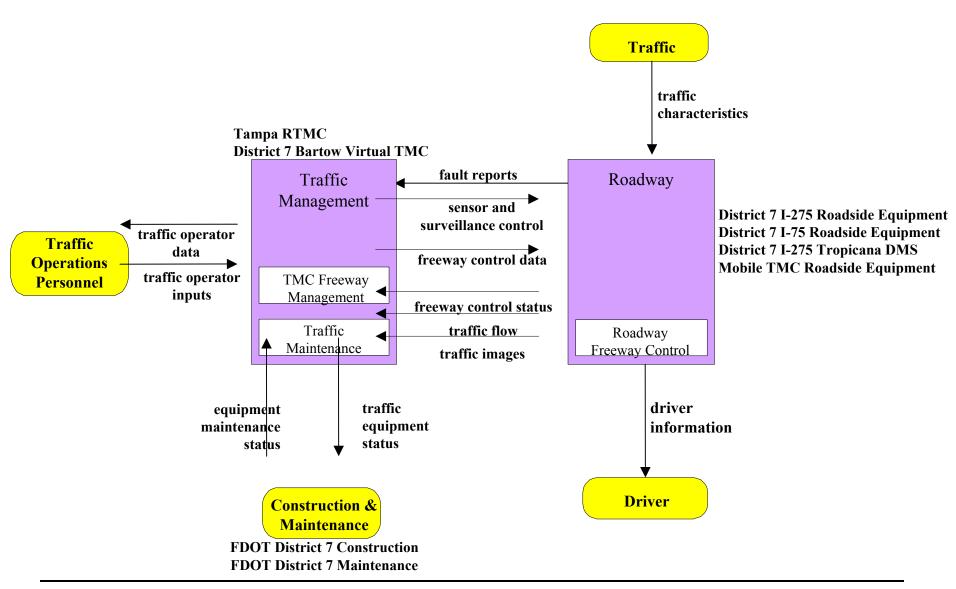




ATMS1 – Network Surveillance Market Package



ATMS4 – Freeway Control Market Package

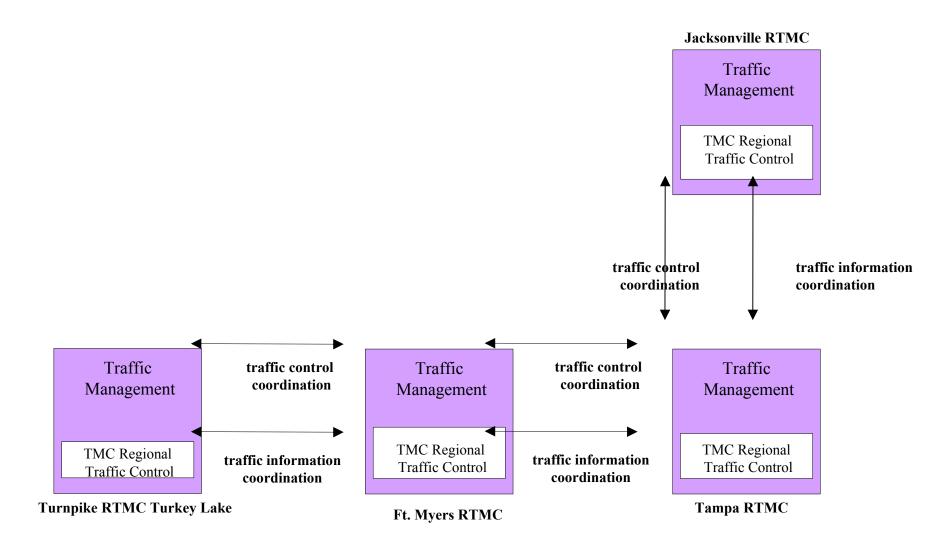


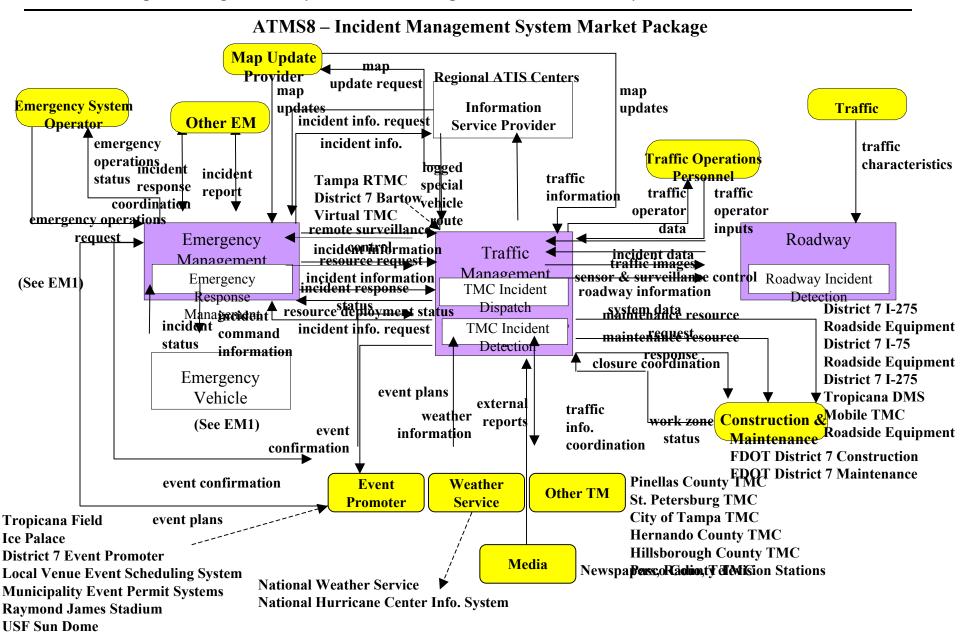
ATMS6 - Traffic Information Dissemination Market Package Traffic **Operations** Personnel traffic traffic Tampa RTMC operator operator **District 7 Bartow Virtual TMC** inputs data District 7 I-275 Roadside Equipment **District 7 I-75 Roadside Equipment** Traffic Newspapers, Radio, Television Stations **District 7 I-275 Tropicana DMS** Management **Mobile TMC Roadside Equipment** traffic information Media roadway information for media Roadway media information system data request traffic information roadway information Roadway Traffic TMC Traffic Info for transit system status Info Dissemination Dissemination **Transit** current request broadcast Management traffic driver network for advisories information information conditions traffic **Pinellas Suncoast Transit Authority** info. **Transit Management Center Amtrak Regional Bus Service** Information **HARTline Transit Management Center Basic Vehicle** Driver Emergency **Inter-City Bus Service** Service Management **TransHernando Transit Management Center** Provider (See EM1)

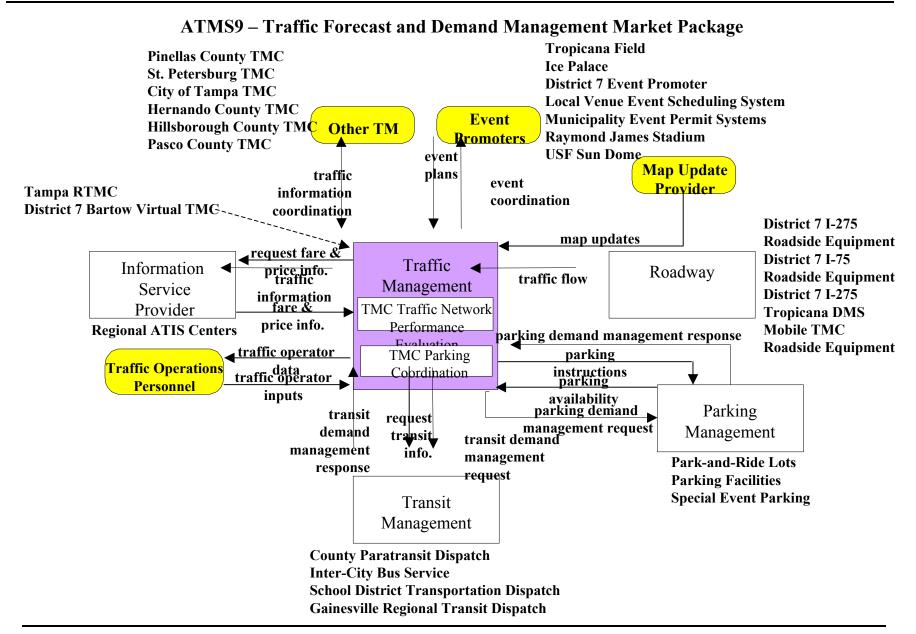
Regional ATIS Center

C-87

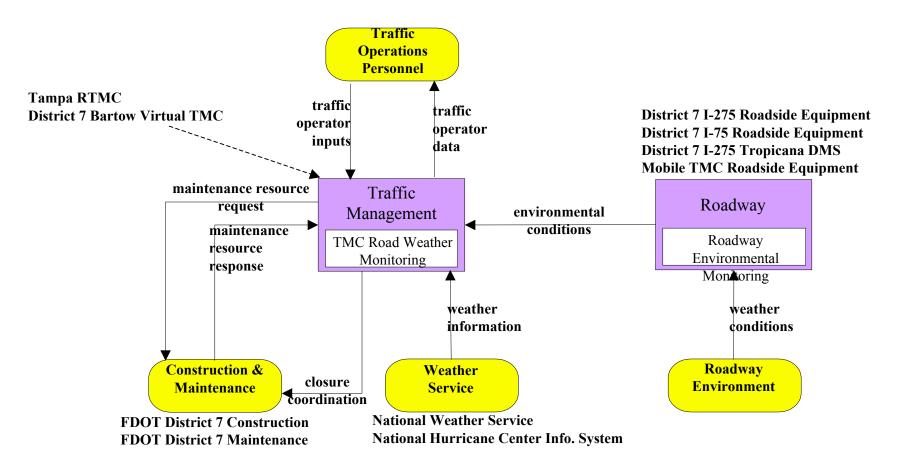
ATMS7 – Regional Traffic Control Market Package



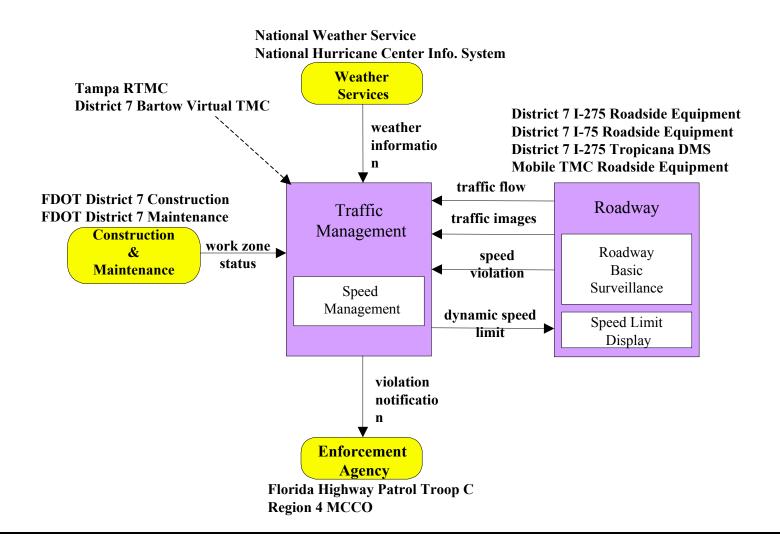


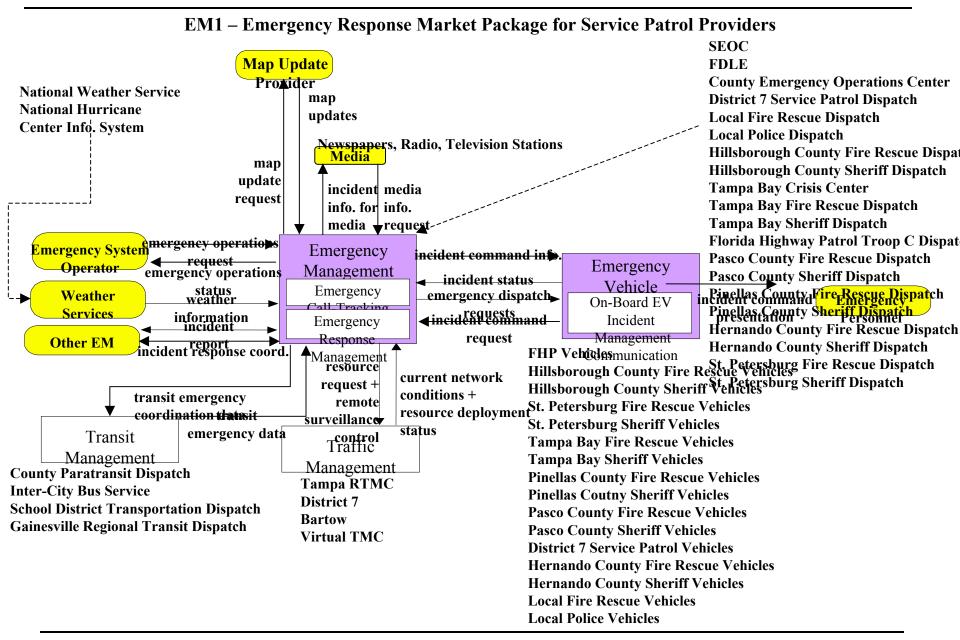


ATMS18 – Road Weather Information System Market Package

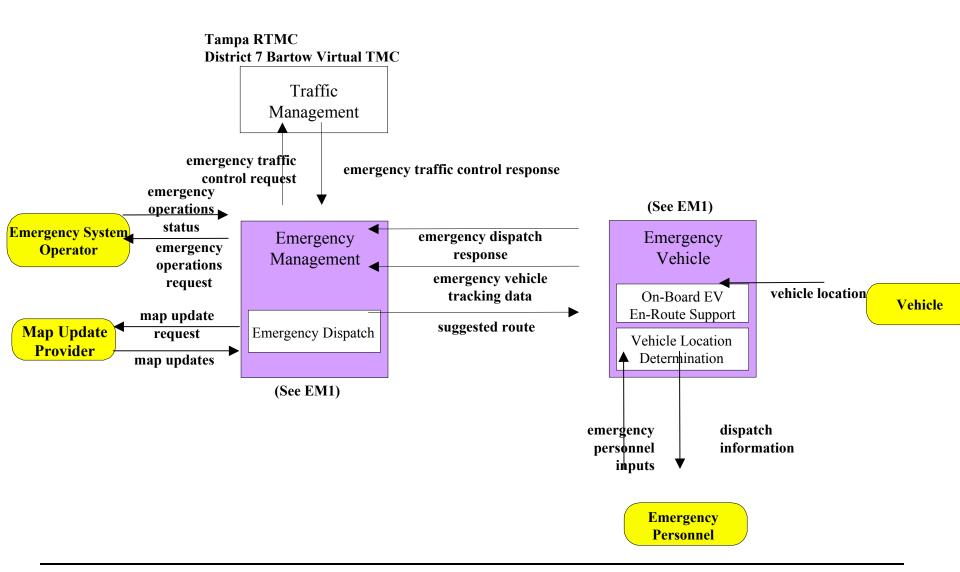


Speed Management (ATMS20) Market Package

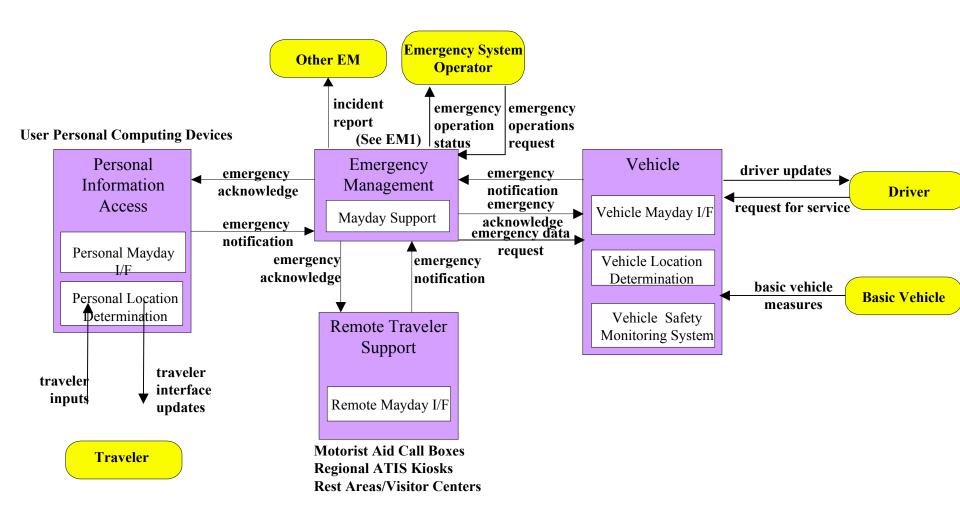


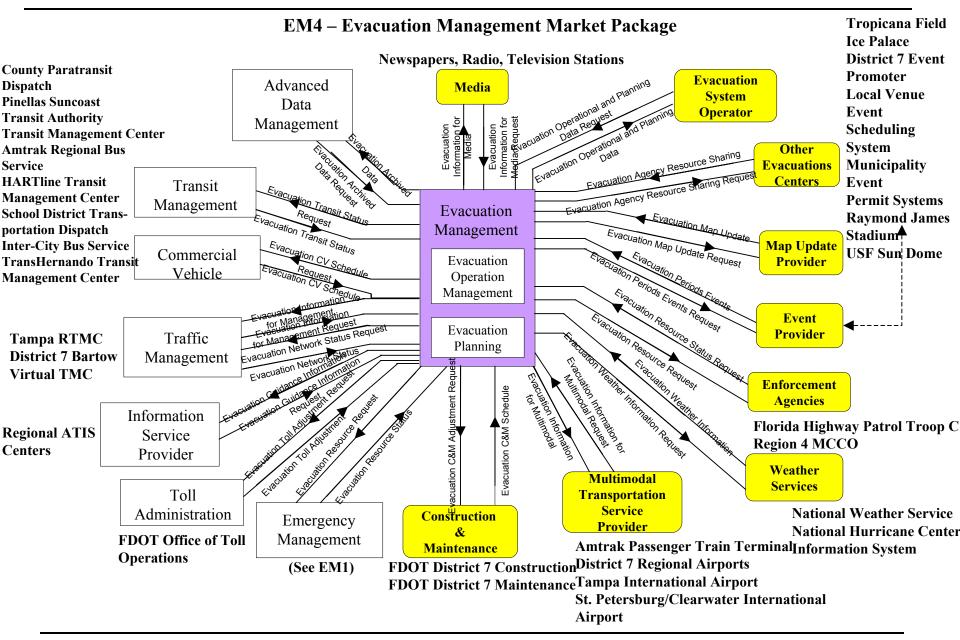


EM2 – Emergency Routing Market Package

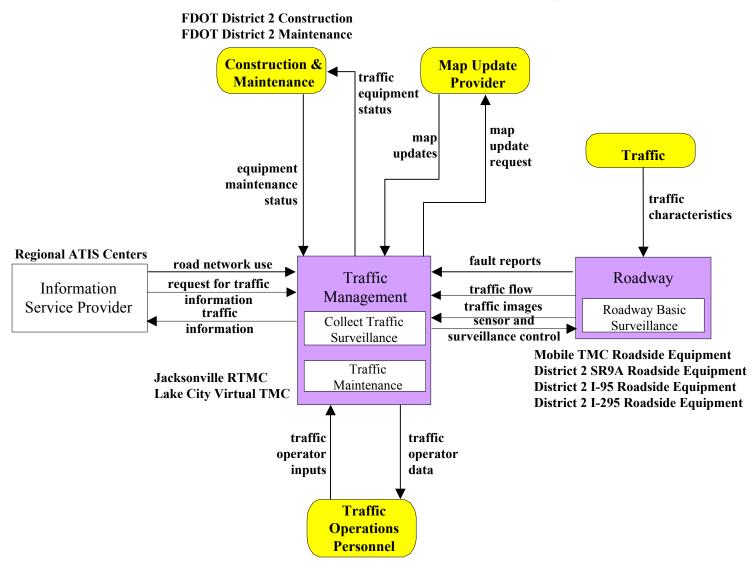


EM3 – Mayday Support Market Package

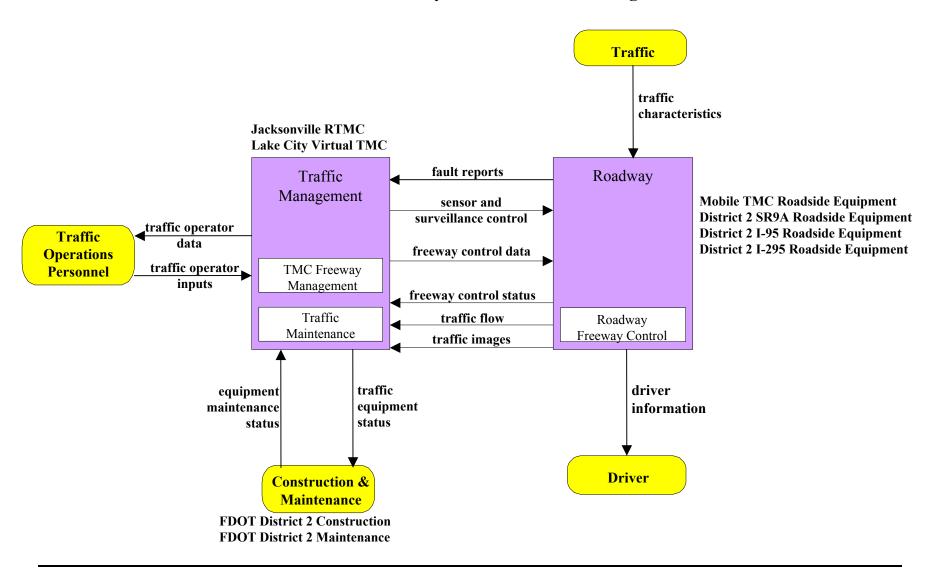




ATMS1 – Network Surveillance Market Package



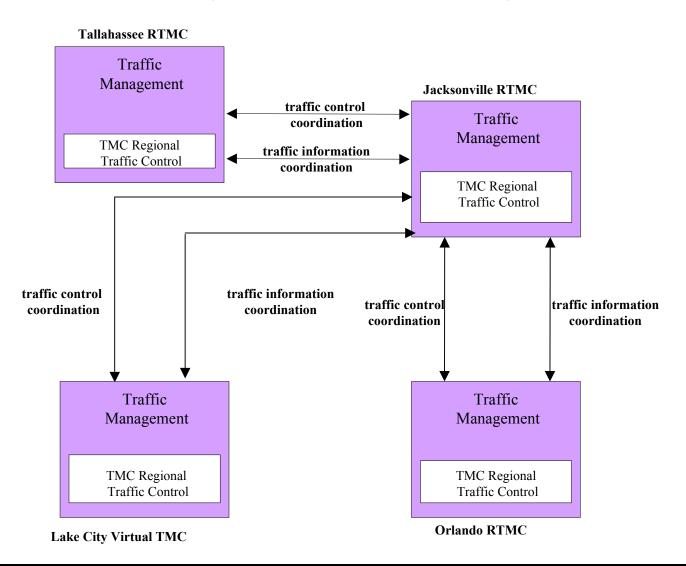
ATMS4 – Freeway Control Market Package

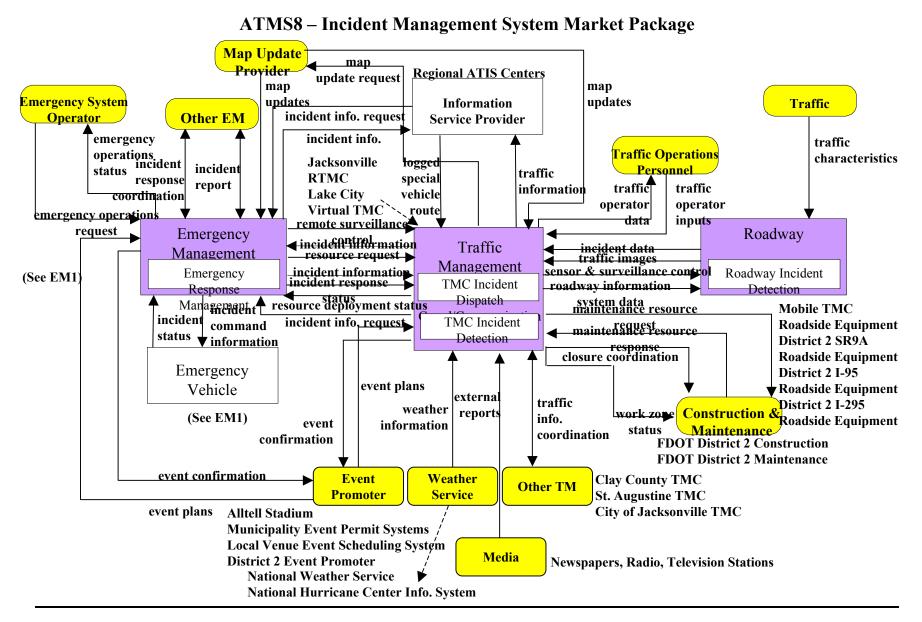


Traffic Operations Personnel traffic traffic operator operator inputs data Jacksonville RTMC Lake City Virtual TMC **Mobile TMC Roadside Equipment District 2 SR9A Roadside Equipment** Traffic **District 2 I-95 Roadside Equipment** Newspapers, Radio, Television Stations District 2 I-295 Roadside Equipment Management traffic information Media roadway information for media Roadway media information system data request traffic information roadway information Roadway Traffic Info TMC Traffic Info system status for transit Dissemination Dissemination **Transit** current request broadcast traffic Management driver network for advisories information information conditions traffic **County Paratransit Dispatch** info. **Inter-City Bus Services** Jacksonville Transit Dispatch Information **School District Transportation Dispatch Basic Vehicle** Driver Emergency Service Management Provider (See EM1) **Regional ATIS Center**

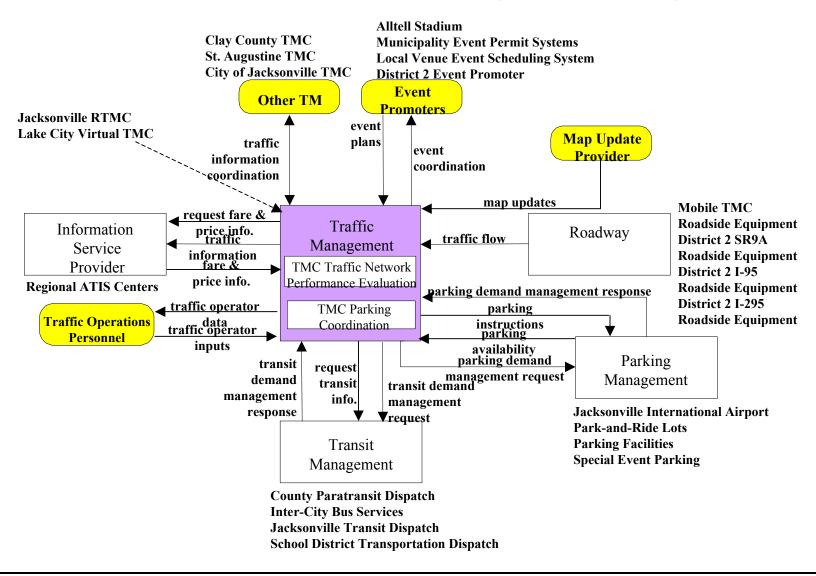
ATMS6 – Traffic Information Dissemination Market Package

ATMS7 – Regional Traffic Control Market Package

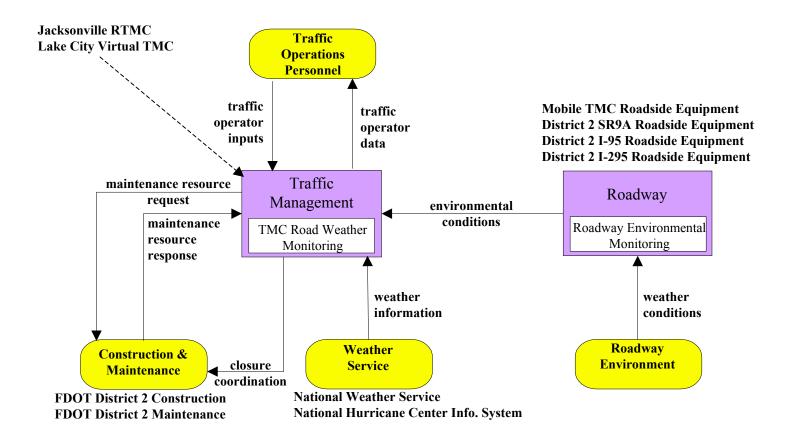




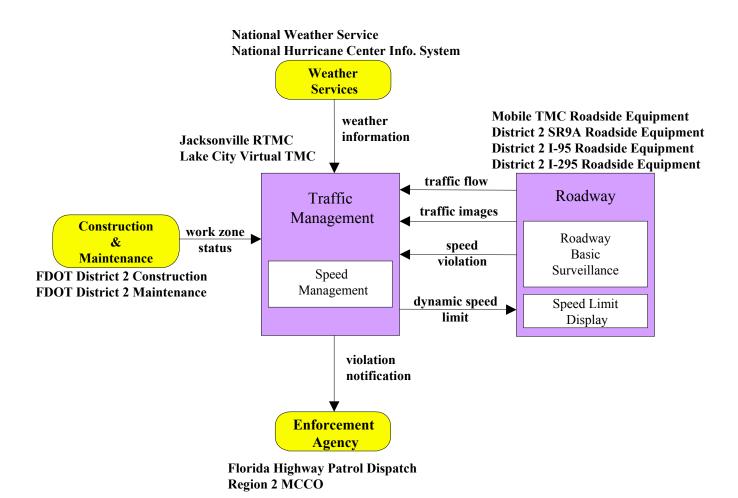
ATMS9 - Traffic Forecast and Demand Management Market Package



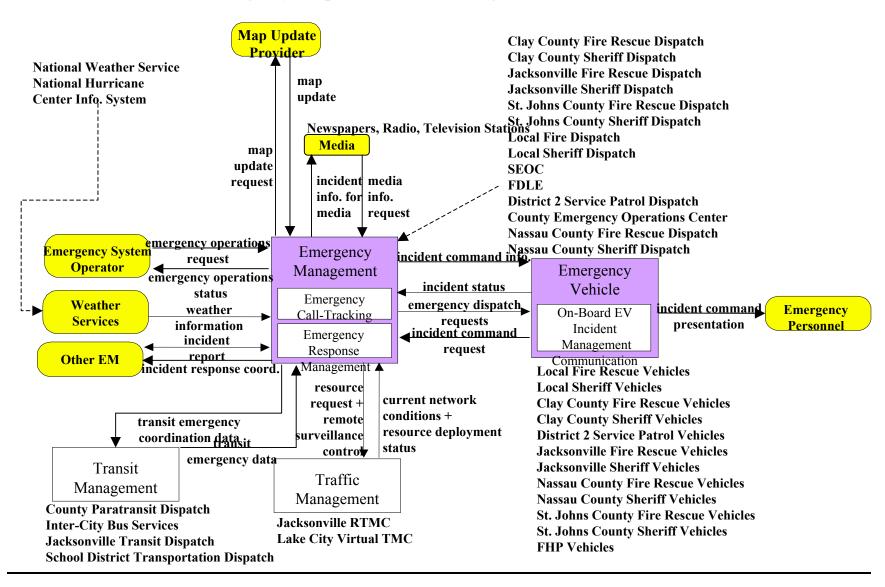
ATMS18 – Road Weather Information System Market Package



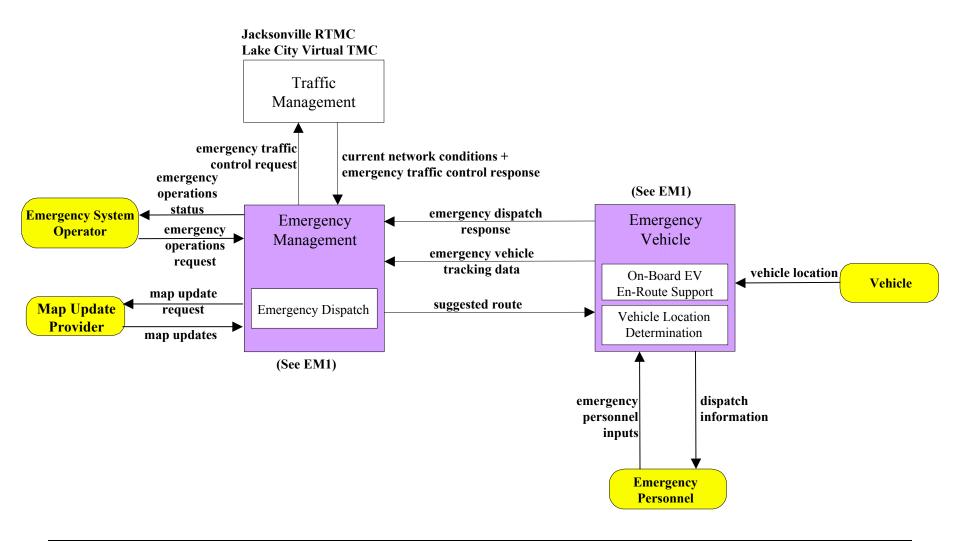
ATMS20 - Speed Management Market Package



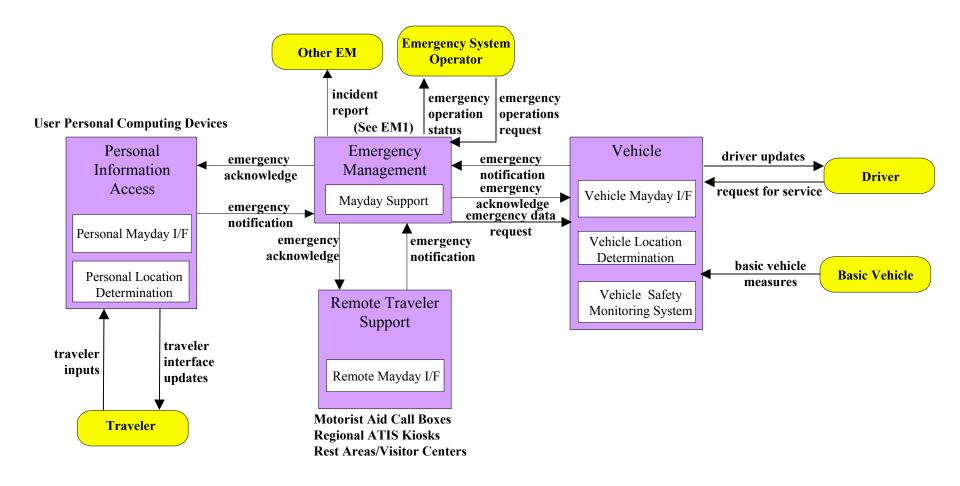
EM1 – Emergency Response Market Package for Service Patrol Providers

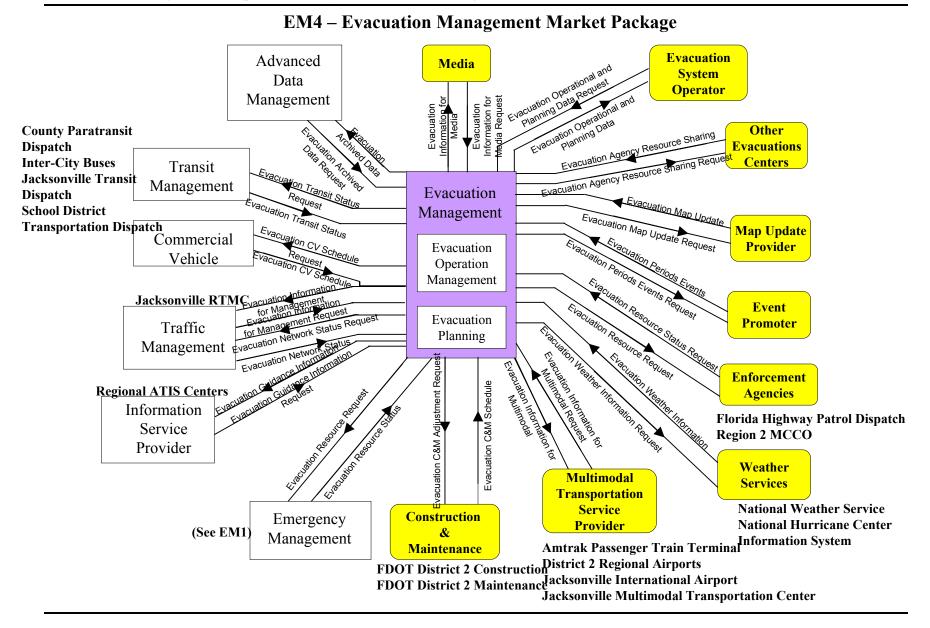


EM2 – Emergency Routing Market Package

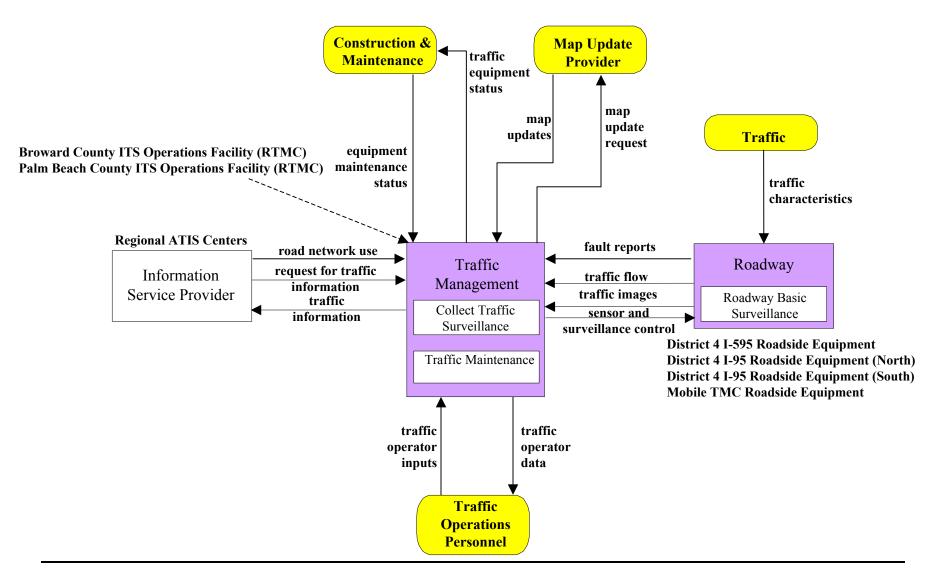


EM3 – Mayday Support Market Package

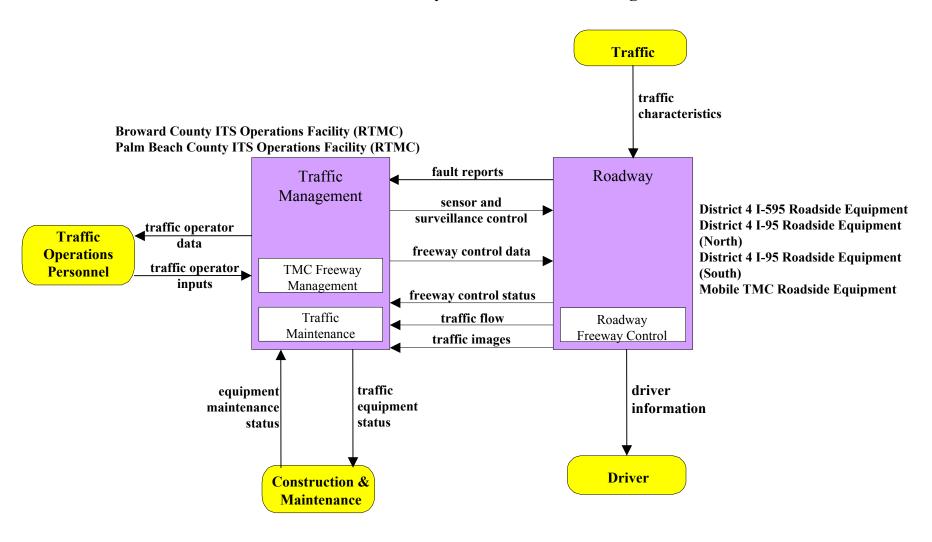




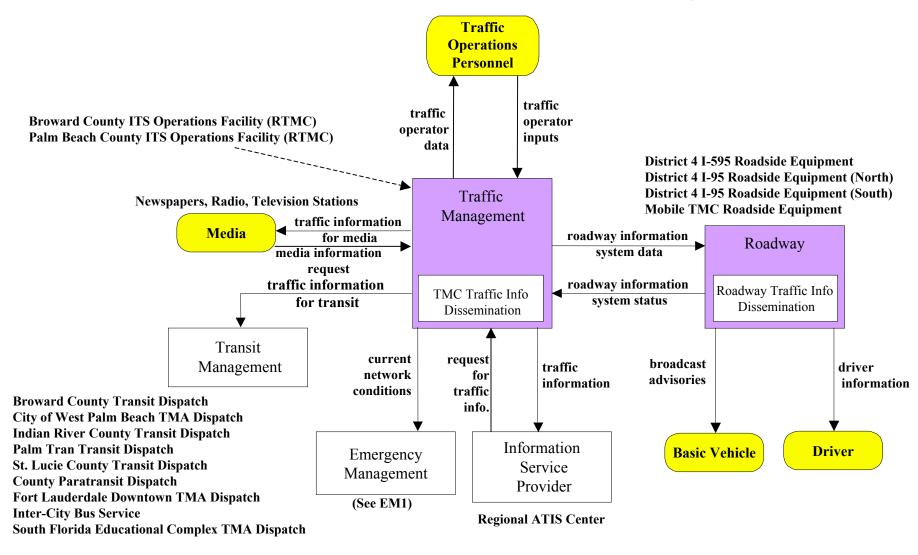
ATMS1 - Network Surveillance Market Package



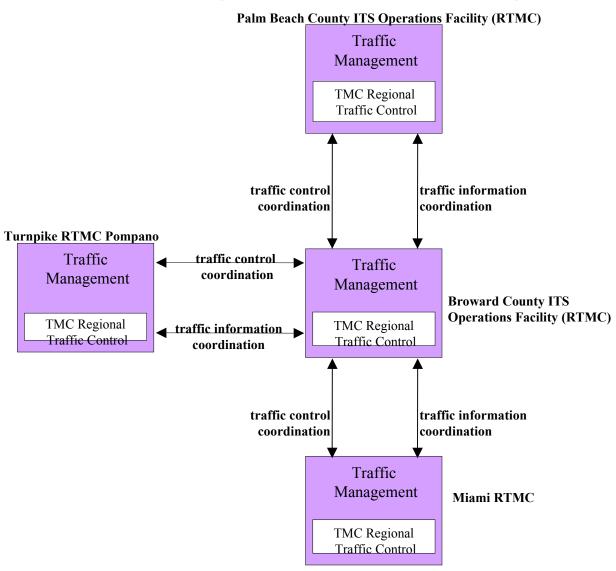
ATMS4 – Freeway Control Market Package



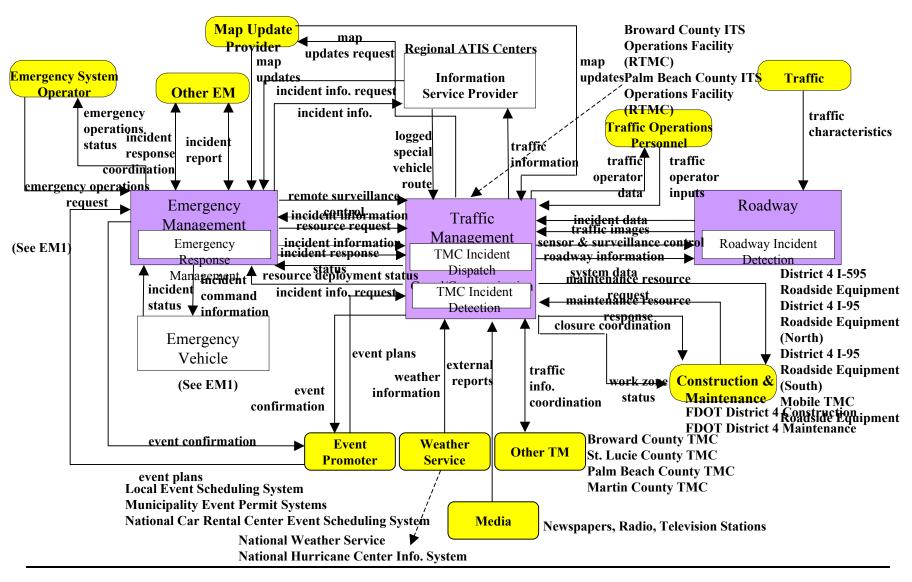
ATMS6 - Traffic Information Dissemination Market Package



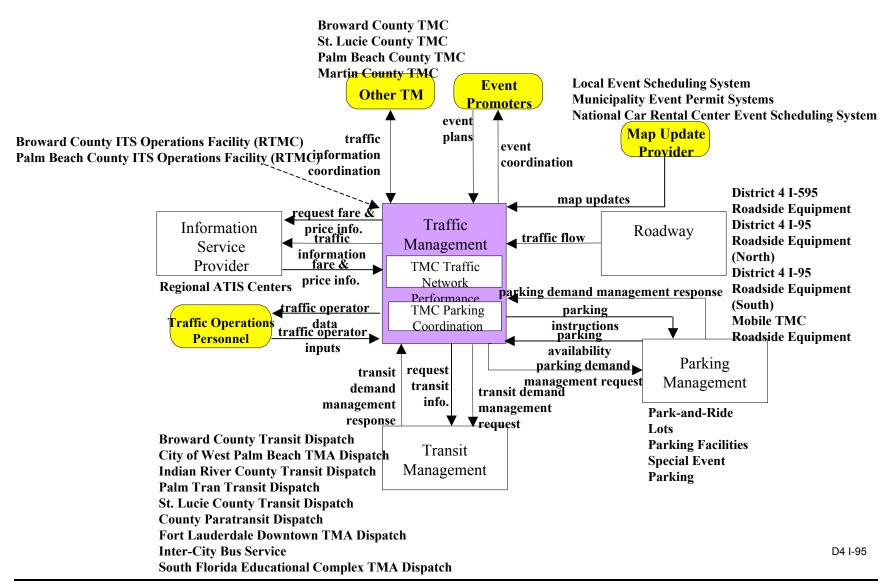
ATMS7 – Regional Traffic Control Market Package



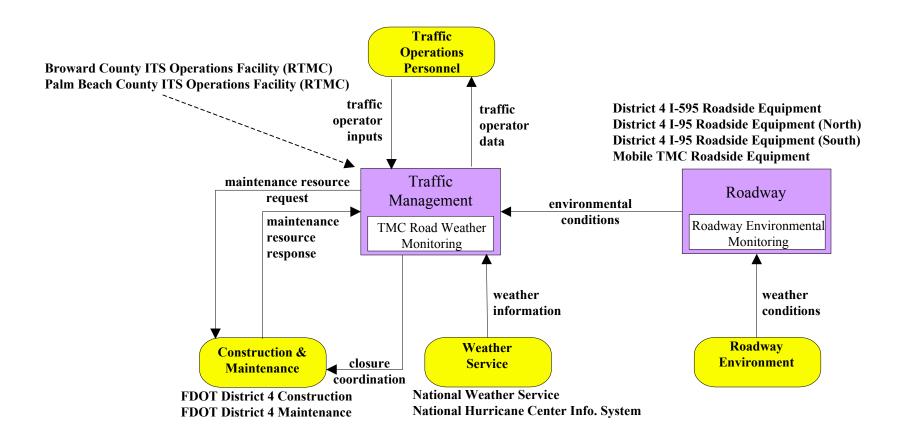
ATMS8 – Incident Management System Market Package



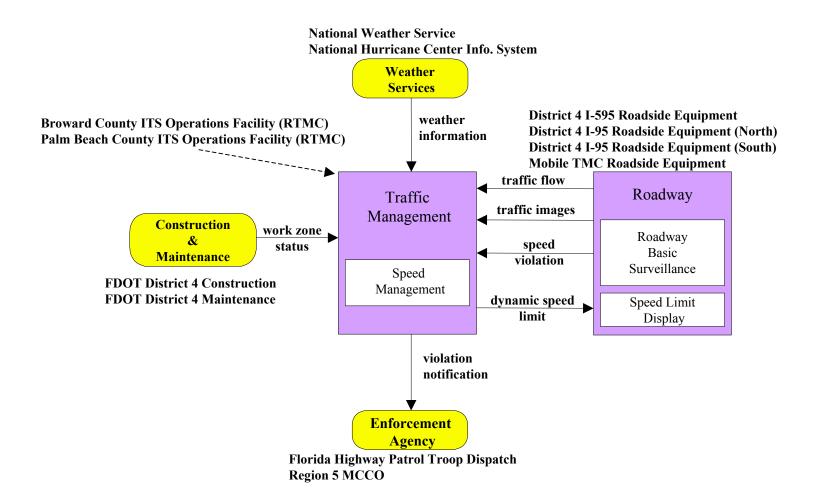
ATMS9 - Traffic Forecast and Demand Management Market Package



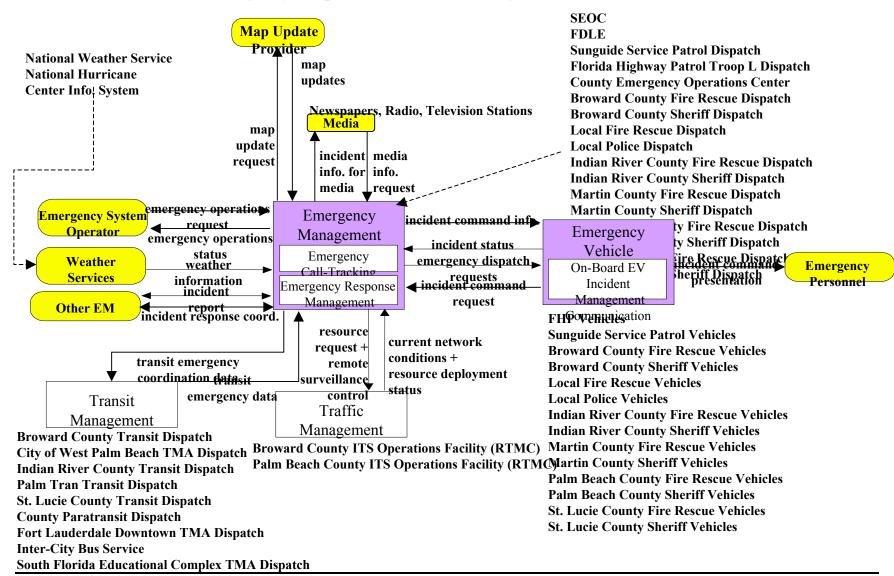
ATMS18 - Road Weather Information System Market Package



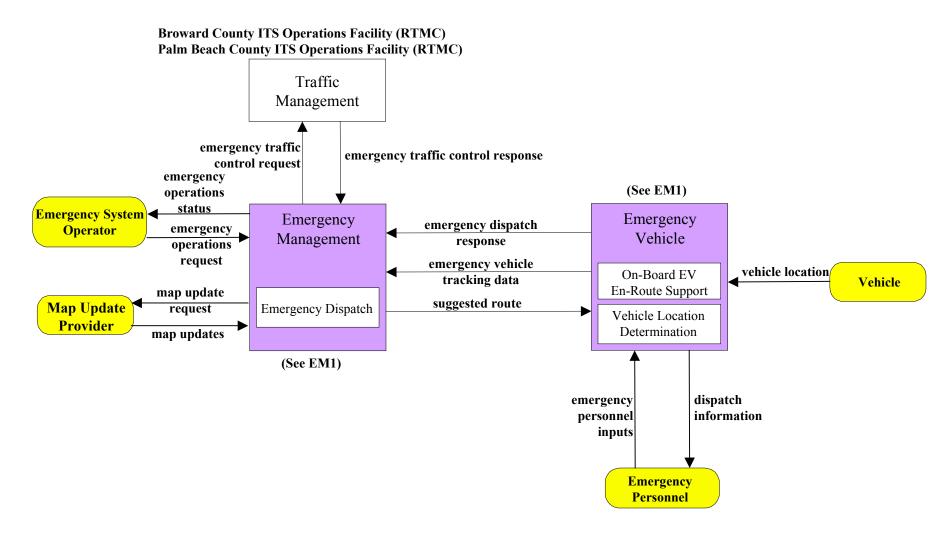
ATMS20 – Speed Management Market Package

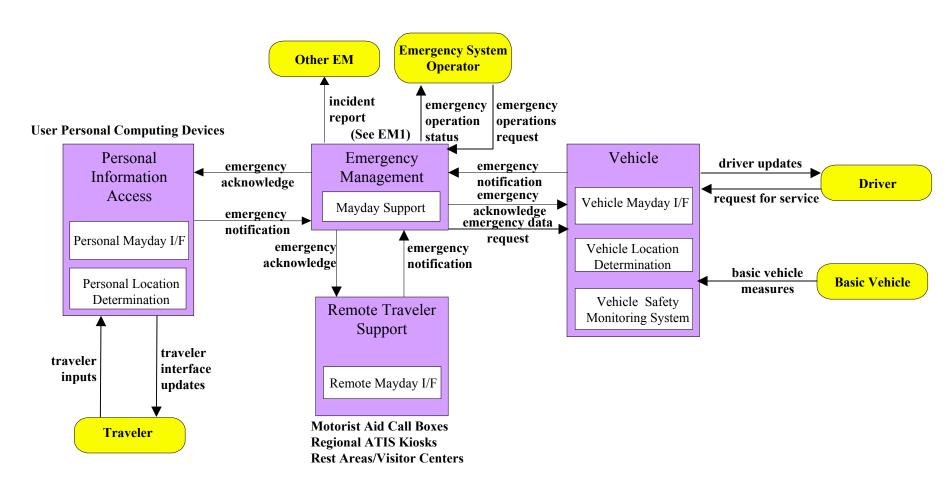


EM1 – Emergency Response () Market Package for Service Patrol Providers



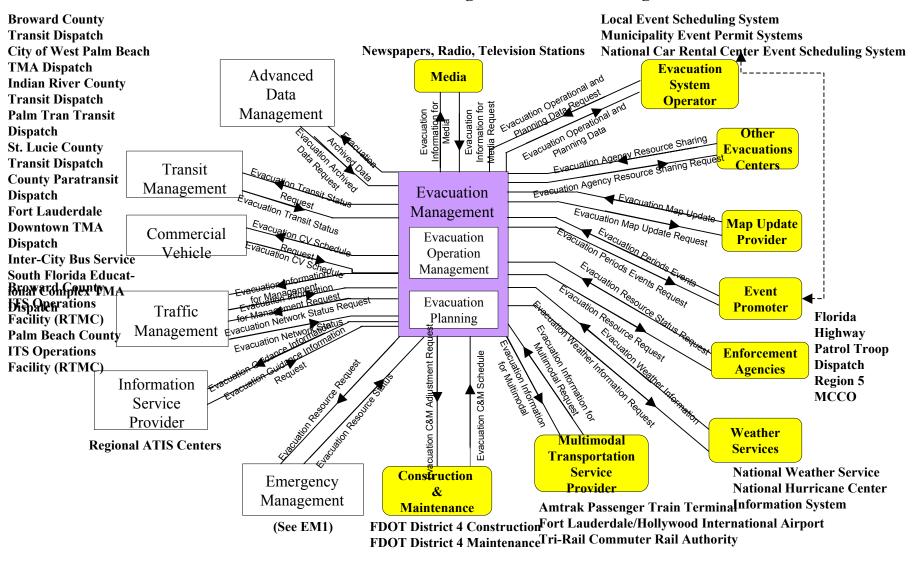
EM2 – Emergency Routing Market Package

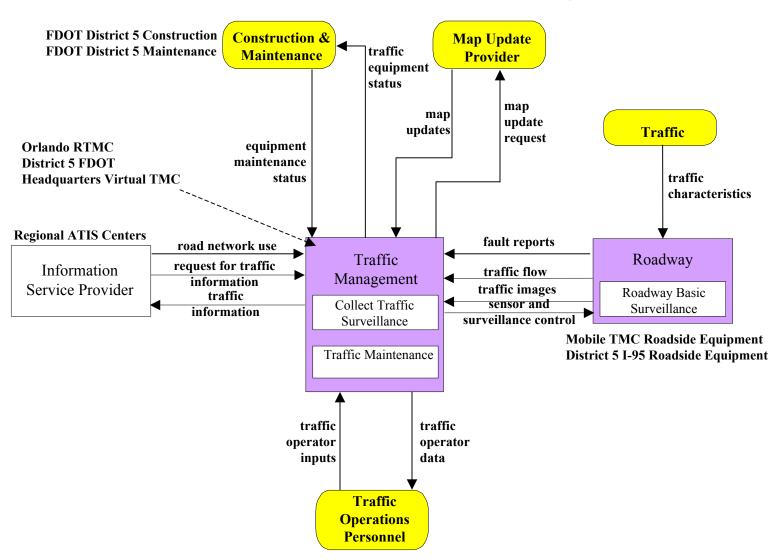




EM3 – Mayday Support Market Package

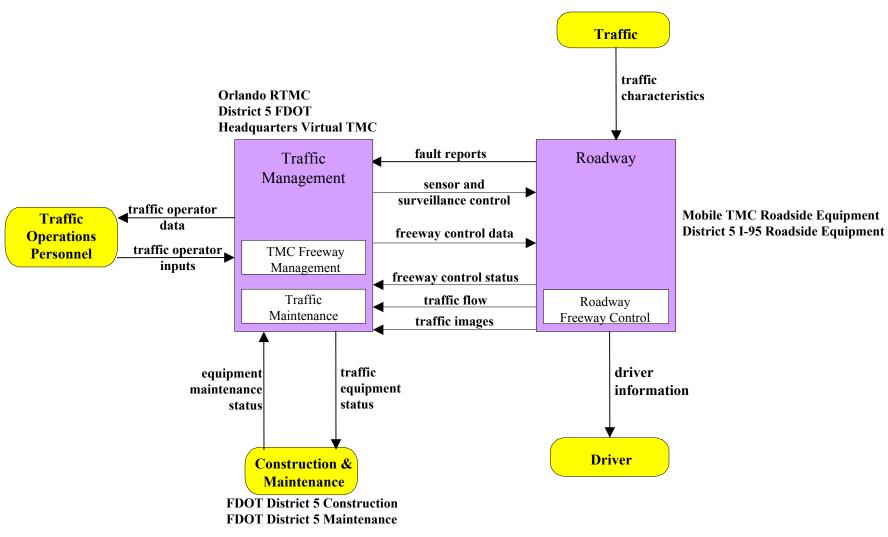
EM4 – Evacuation Management Market Package



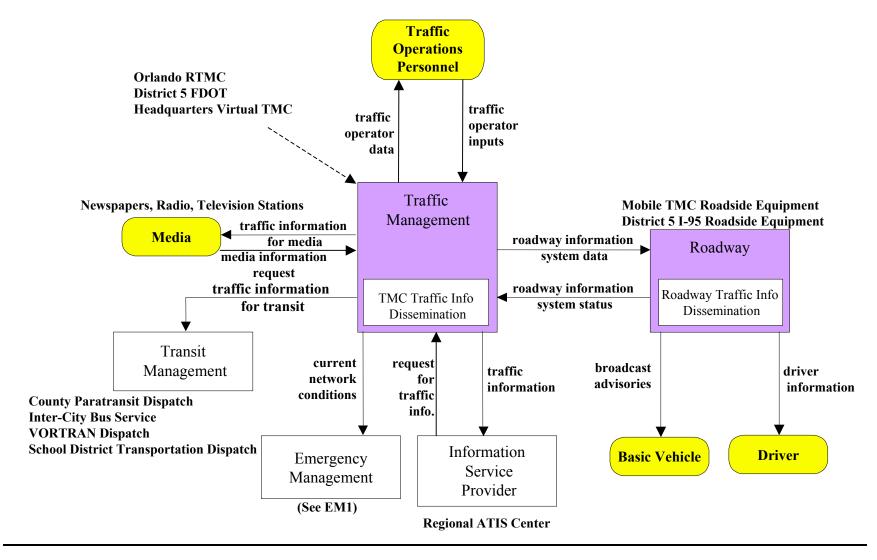


ATMS1 – Network Surveillance Market Package

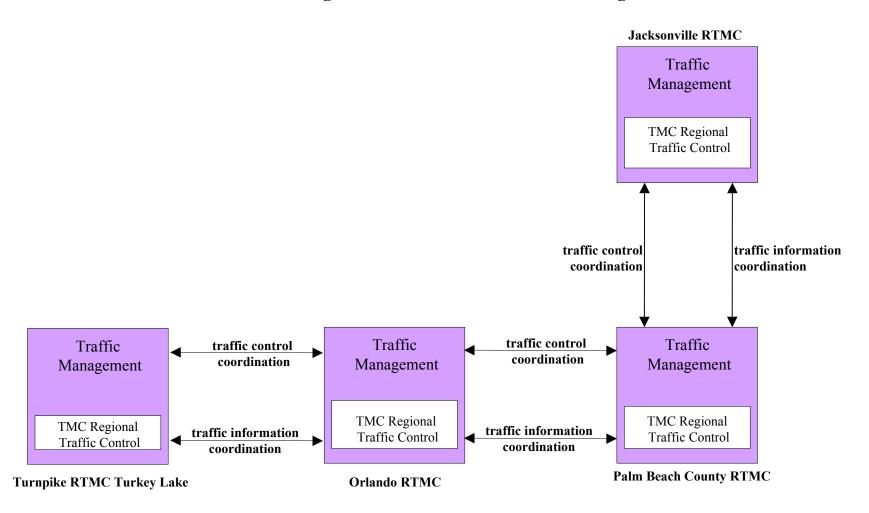
ATMS4 – Freeway Control Market Package

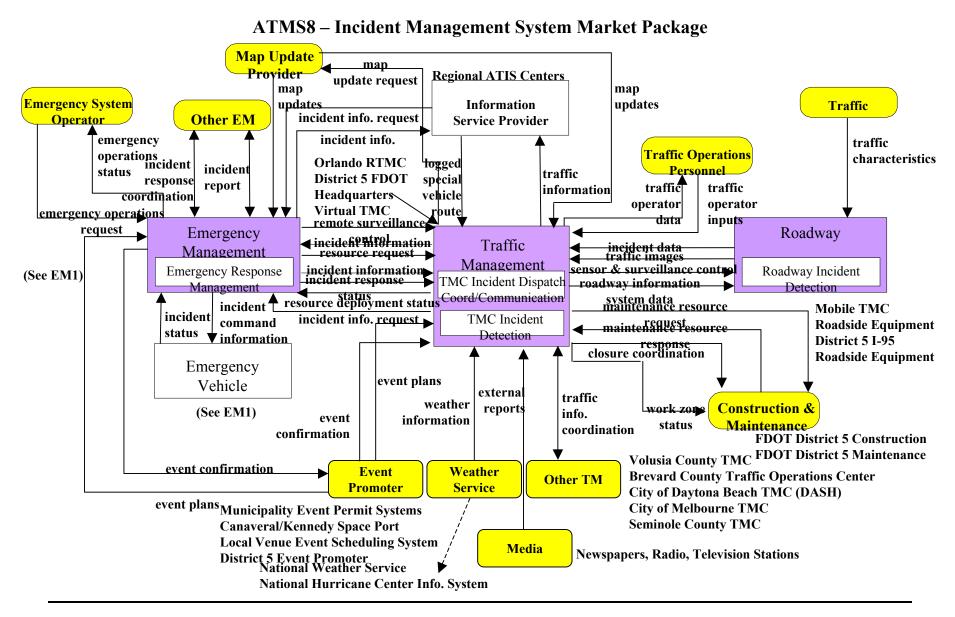


ATMS6 – Traffic Information Dissemination Market Package



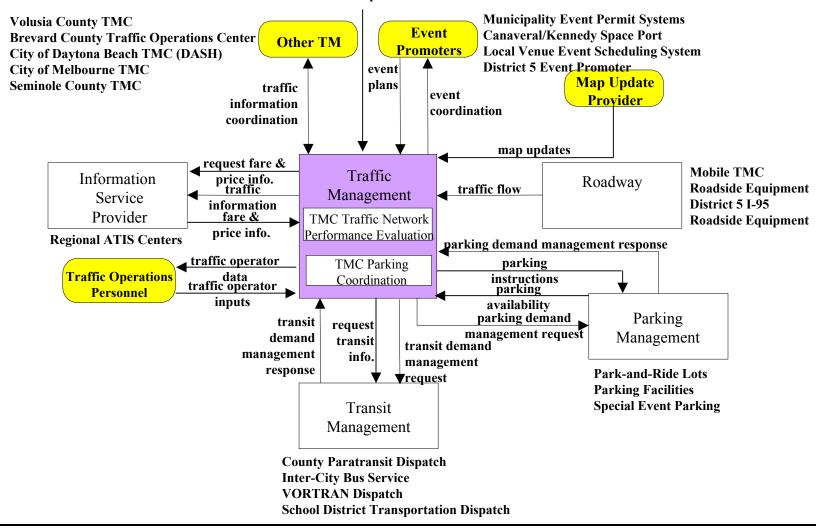
ATMS7 – Regional Traffic Control Market Package





ATMS9 - Traffic Forecast and Demand Management Market Package

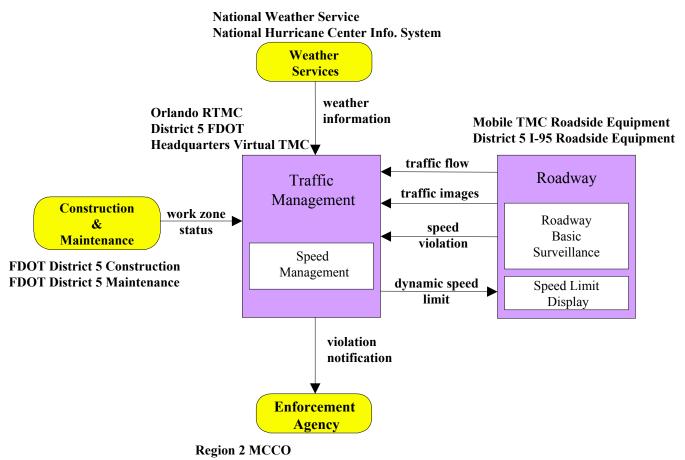
Orlando RTMC District 5 FDOT Headquarters Virtual TMC



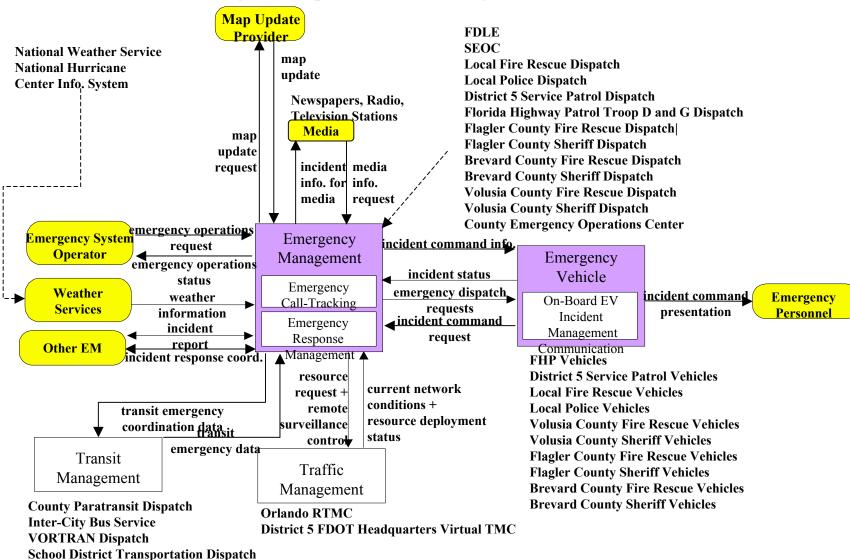
Traffic **Operations** Personnel **Orlando RTMC District 5 FDOT Headquarters Virtual TMC** traffic traffic operator operator inputs data **Mobile TMC Roadside Equipment** District 5 I-95 Roadside Equipment Traffic maintenance resource Roadway request Management environmental conditions maintenance Roadway Environmental TMC Road Weather resource Monitoring Monitoring response weather weather information conditions Roadway Weather **Construction & Environment** closure Service Maintenance coordination **FDOT District 5 Construction National Weather Service FDOT District 5 Maintenance** National Hurricane Center Info. System

ATMS18 – Road Weather Information System Market Package

ATMS20 - Speed Management Market Package

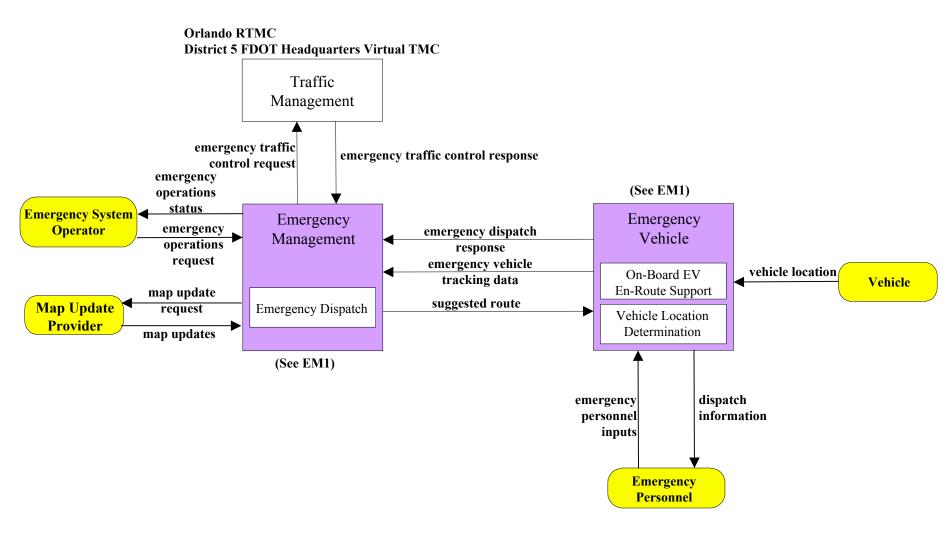


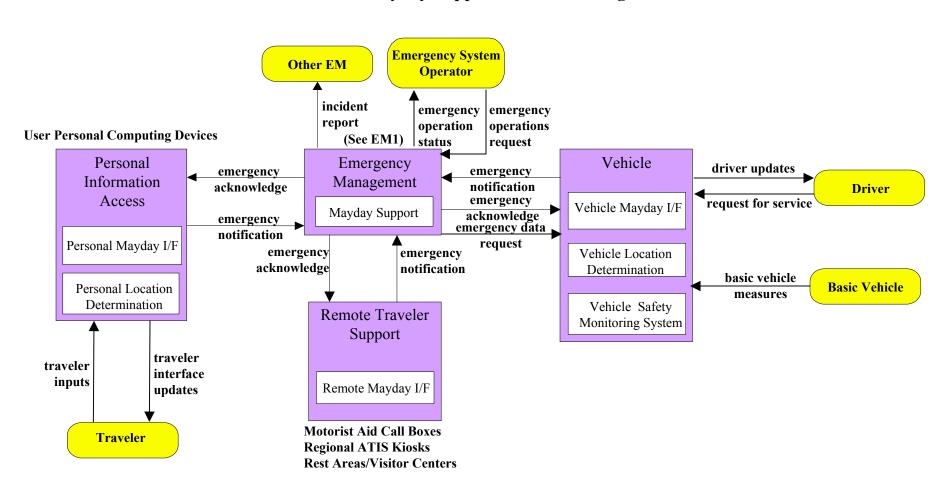
Florida Highway Patrol Troop D and G Dispatch



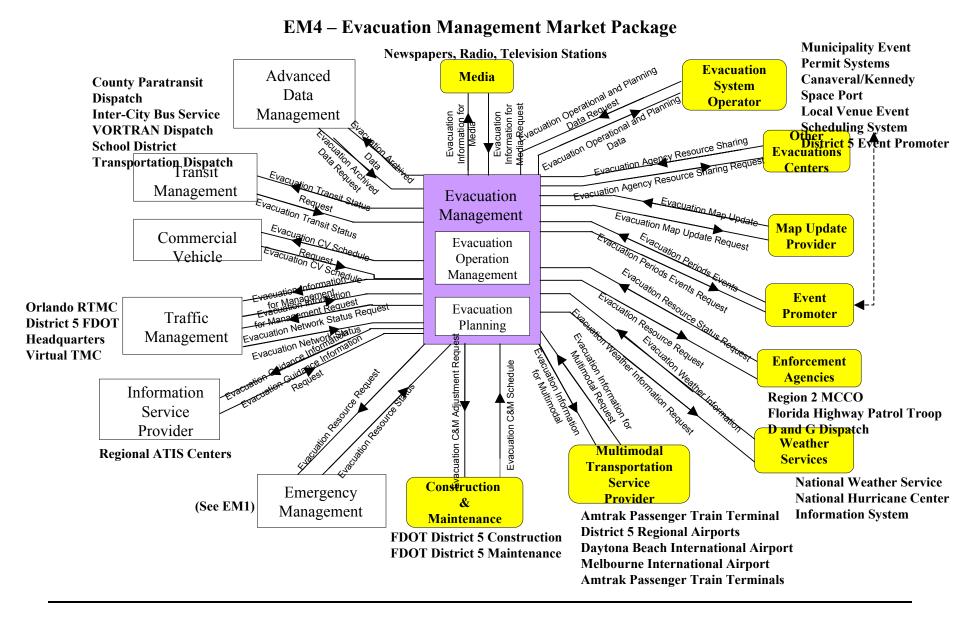
EM1 – Emergency Response Market Package for Service Patrol Providers

EM2 – Emergency Routing Market Package

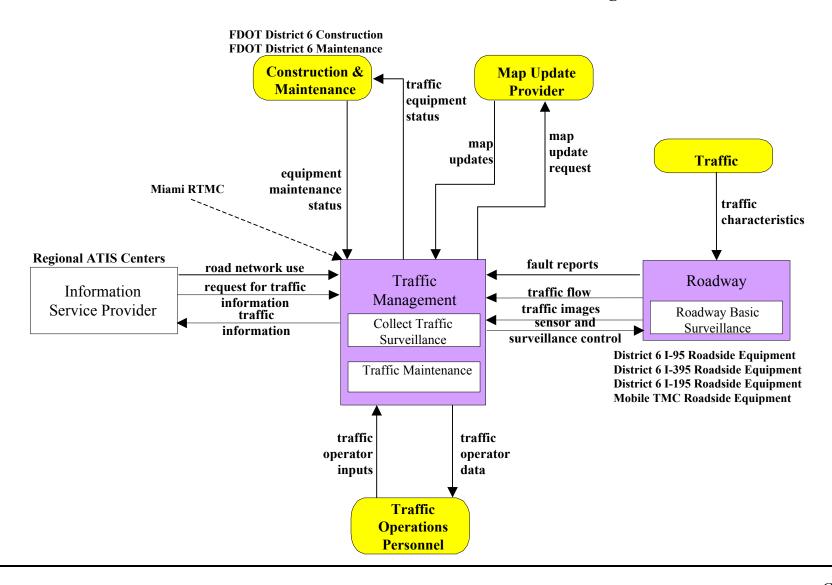




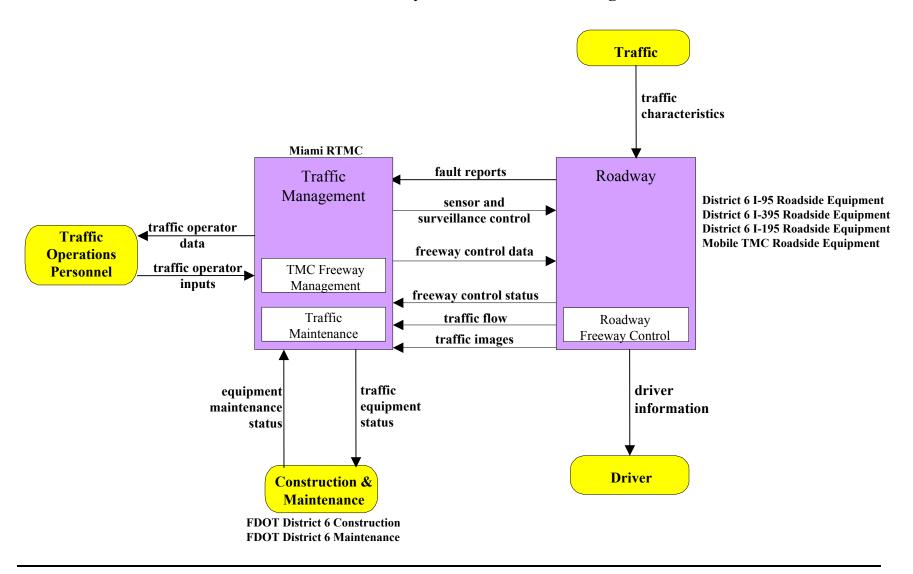
EM3 – Mayday Support Market Package



ATMS1 – Network Surveillance Market Package



ATMS4 – Freeway Control Market Package



Traffic Operations Personnel traffic traffic operator operator inputs data District 6 I-95 Roadside Equipment District 6 I-395 Roadside Equipment Traffic Newspapers, Radio, Television Stations District 6 I-195 Roadside Equipment Miami RTMC Management **Mobile TMC Roadside Equipment** traffic information Media roadway information for media Roadway media information system data request traffic information roadway information Roadway Traffic Info TMC Traffic Info system status for transit Dissemination Dissemination **Transit** current request broadcast traffic Management driver network for advisories information information conditions traffic **County Paratransit Dispatch** info. **Inter-City Bus Service Miami-Dade County Transit Authority** Miami-Dade Expressway Authority (MDX) Information **Basic Vehicle Driver** Emergency **School District Transportation Dispatch** Service **South Florida Education Complex TMA Dispatch** Management Provider (See EM1) **Regional ATIS Center**

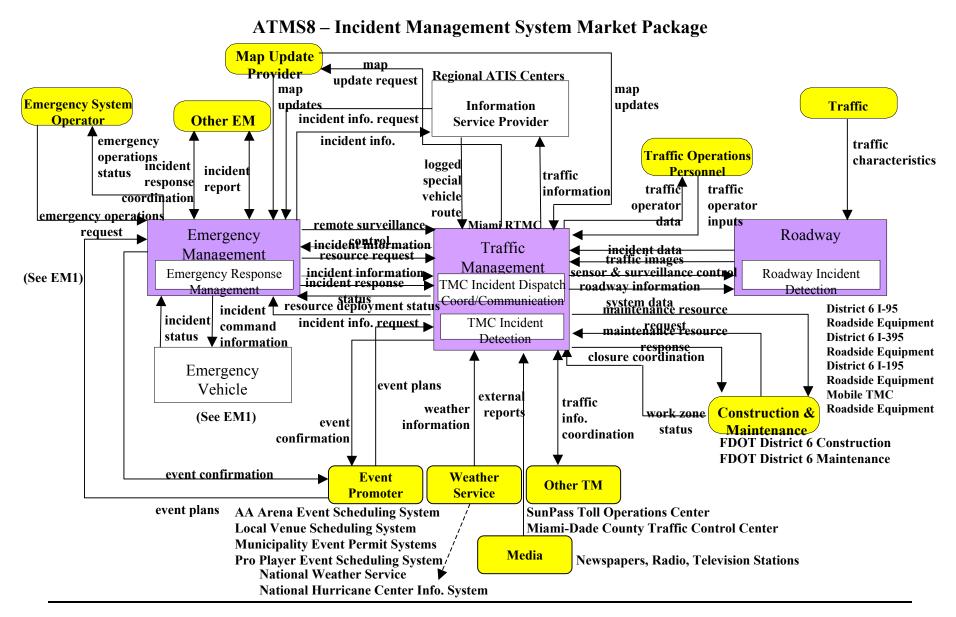
ATMS6 – Traffic Information Dissemination Market Package

Turnpike RTMC Pompano

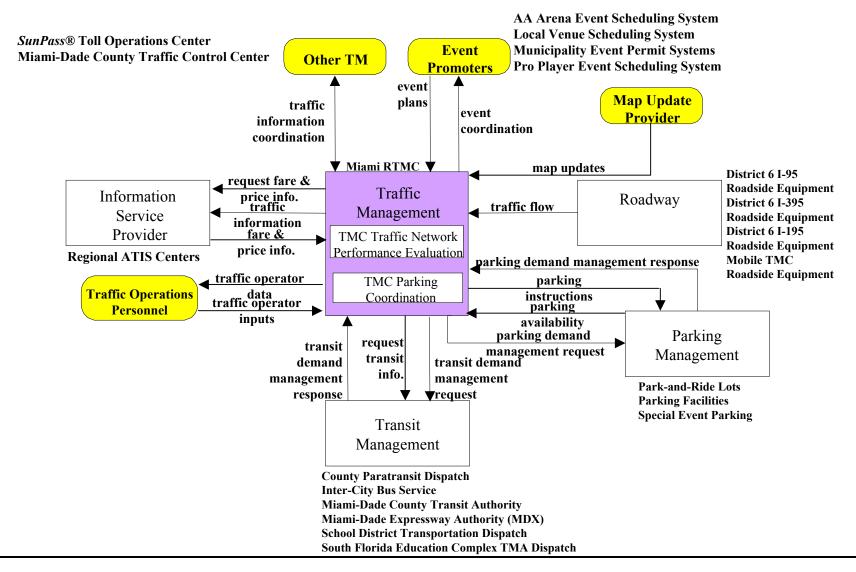
Broward County RTMC Traffic Management TMC Regional Traffic Control traffic control traffic information coordination coordination traffic information traffic control coordination coordination Traffic Traffic traffic control Management Management coordination TMC Regional TMC Regional Traffic Control traffic information Traffic Control coordination

Miami RTMC

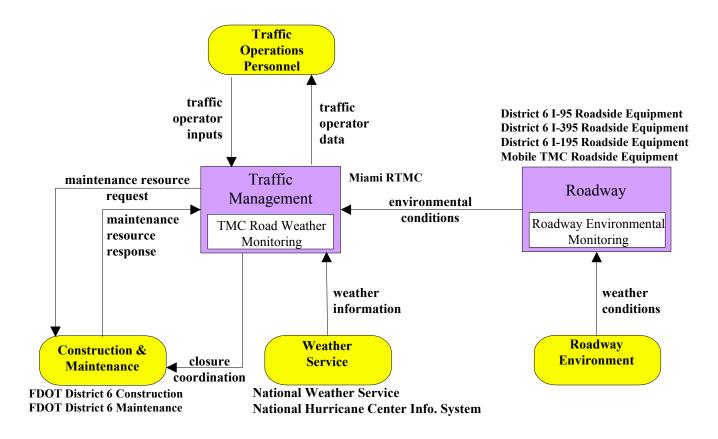
ATMS7 – Regional Traffic Control Market Package



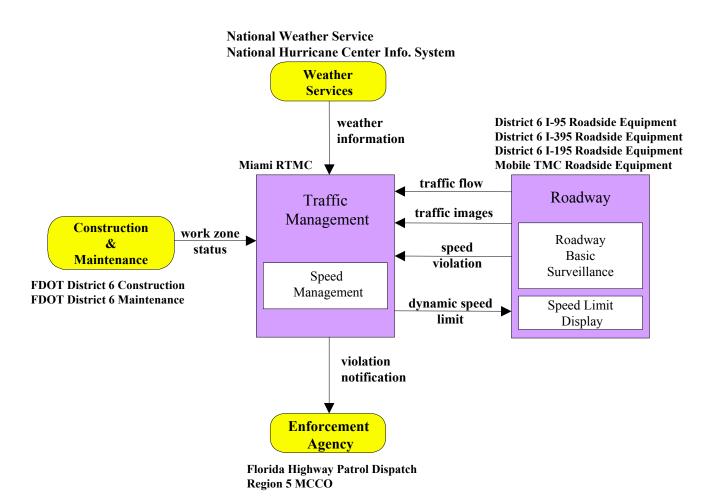
ATMS9 - Traffic Forecast and Demand Management Market Package



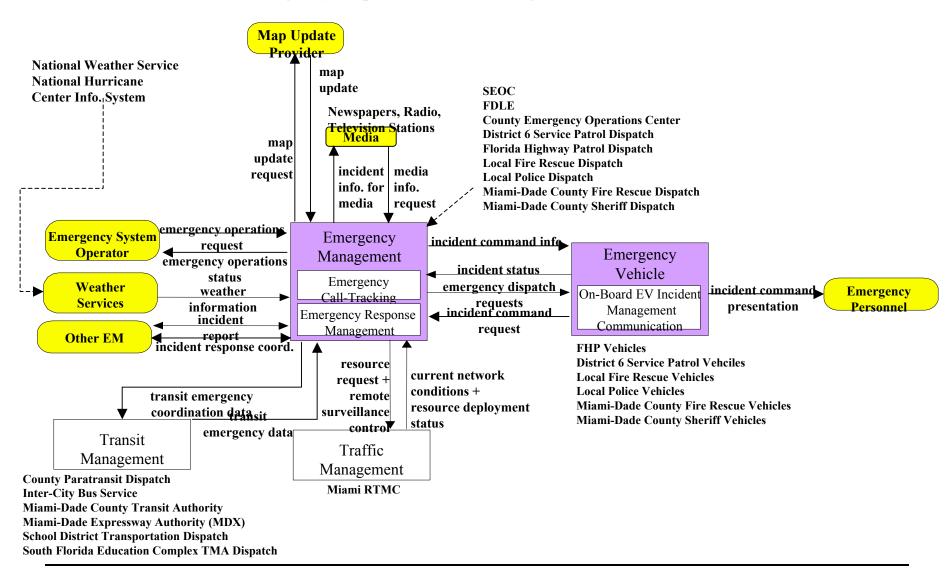
ATMS18 – Road Weather Information System () Market Package

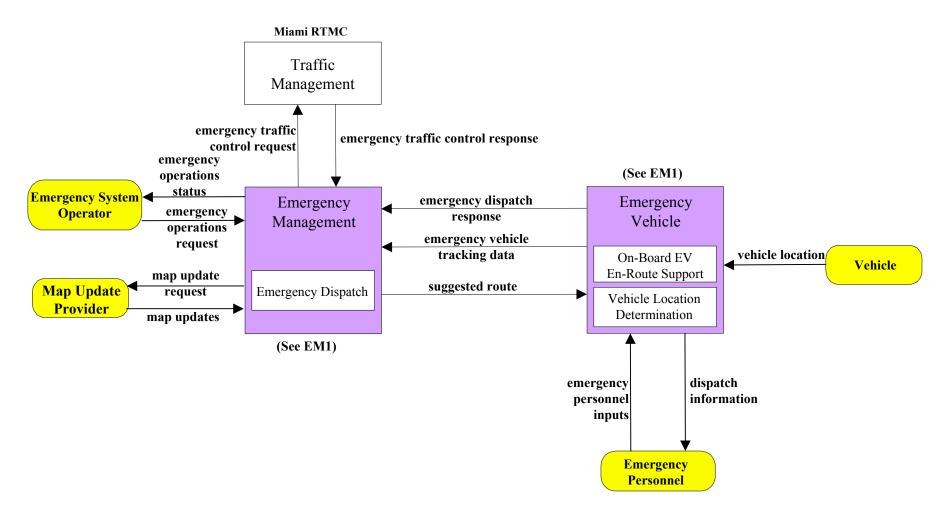


ATMS20 - Speed Management Market Package

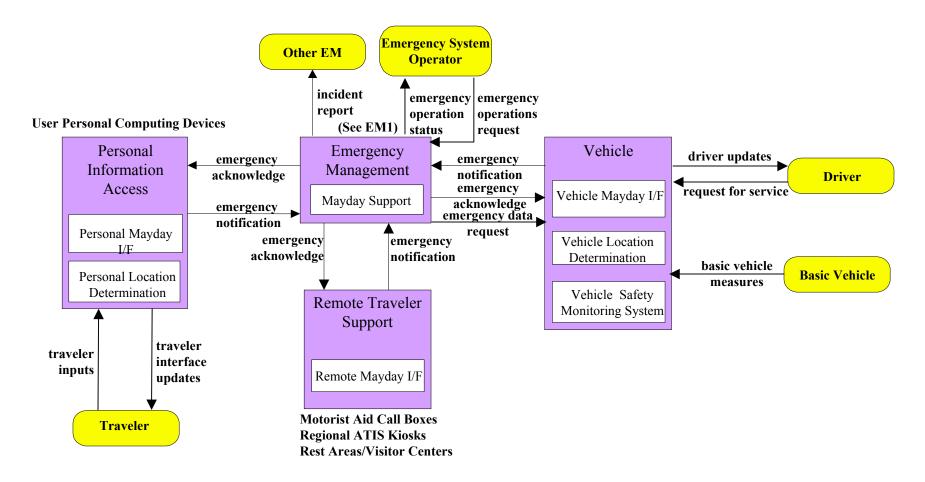


EM1 – Emergency Response Market Package for Service Patrol Providers

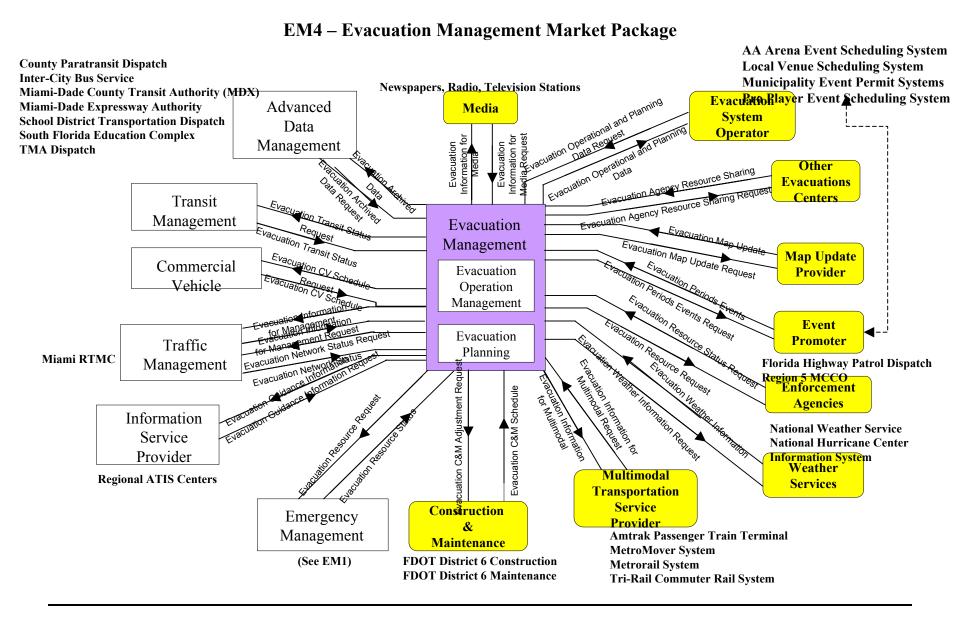


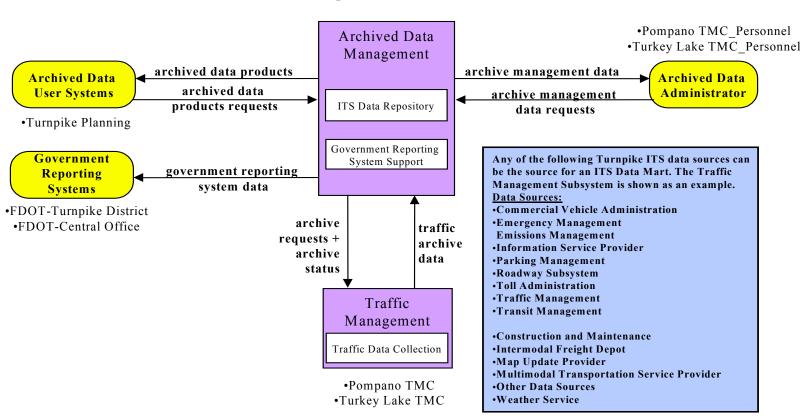


EM2 – Emergency Routing Market Package



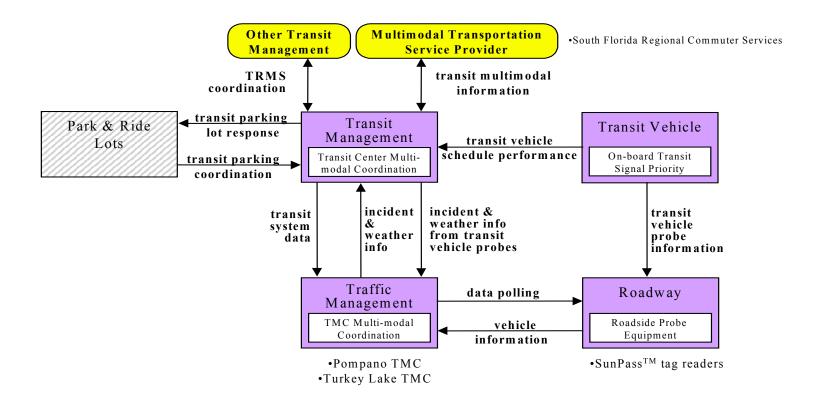
EM3 – Mayday Support Market Package



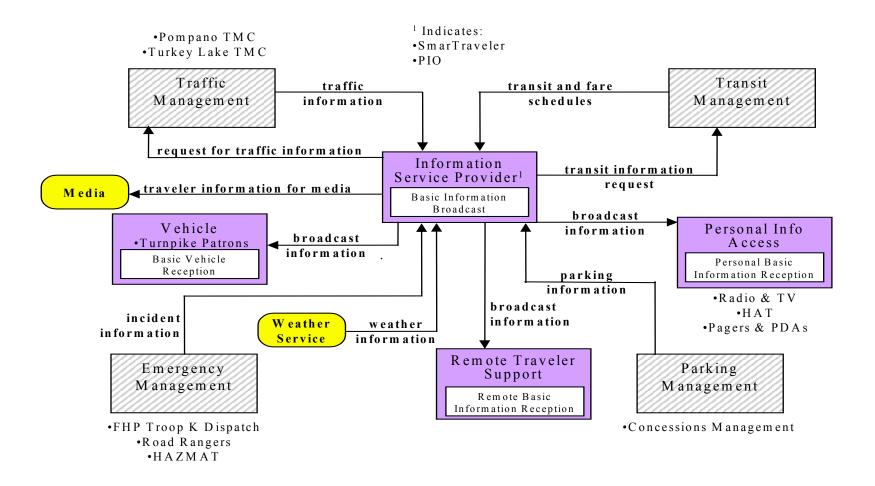


AD1 - Turnpike District ITS Data Mart

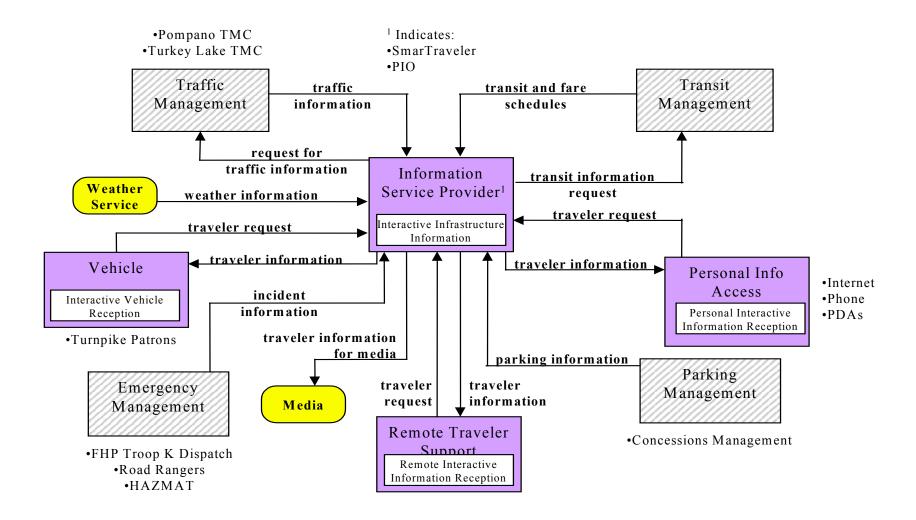
APTS7 - Turnpike District Multi-Modal Coordination



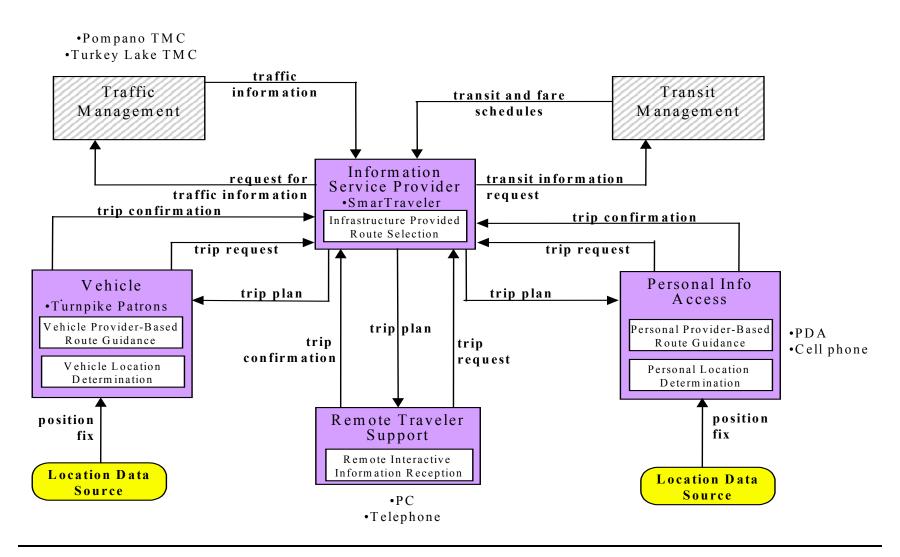
ATIS1 - Turnpike District Broadcast Traveler Information



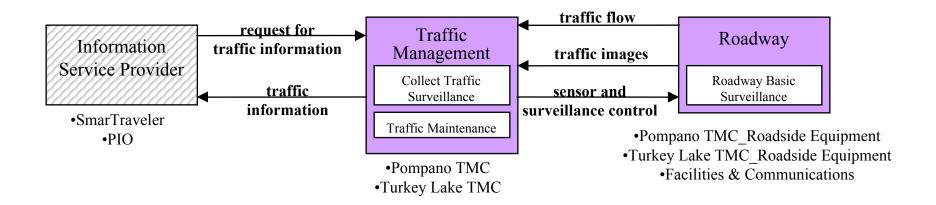
ATIS2 - Turnpike District Interactive Traveler Information



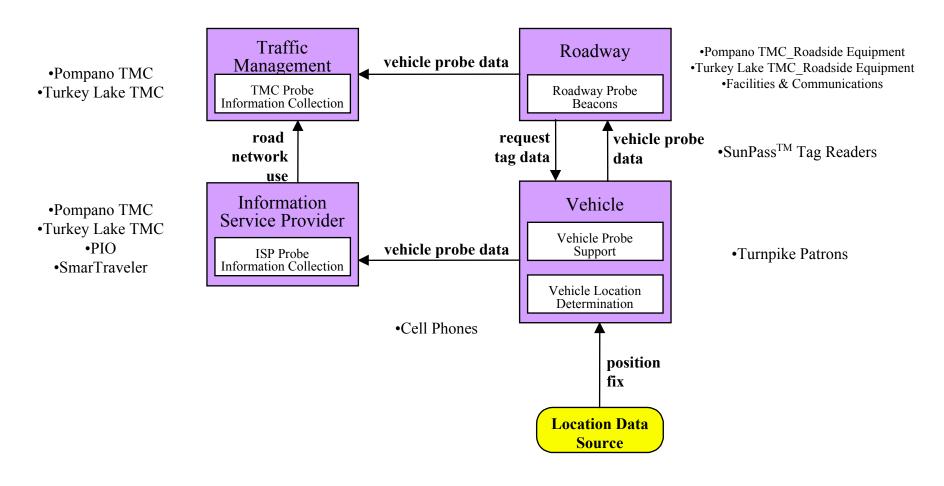
ATIS5 - Turnpike District ISP Based Route Guidance



ATMS01 – Turnpike District Network Surveillance



ATMS02 – Turnpike District Probe Surveillance

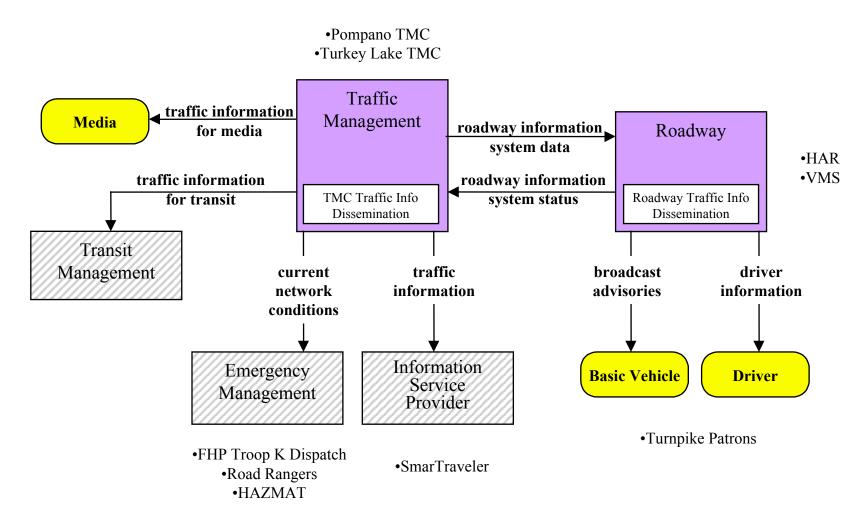


ATMS04 - Turnpike District Tollway Control

sensor and

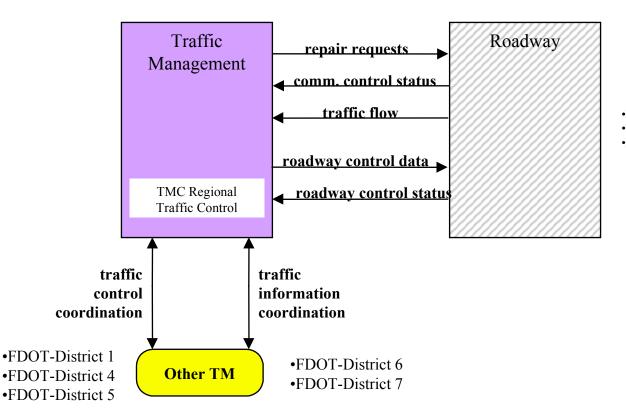
surveillance control Roadway Traffic Management tollway control data •Pompano TMC Roadside Equipment •Pompano TMC •Turkey Lake TMC Roadside Equipment **₄**tollway control status TMC Tollway •Facilities & Communications •Turkey Lake TMC Management traffic flow Turnpike Tollway Maintenance Control traffic images driver information **Driver**

ATMS06 Turnpike District Traffic Information Dissemination



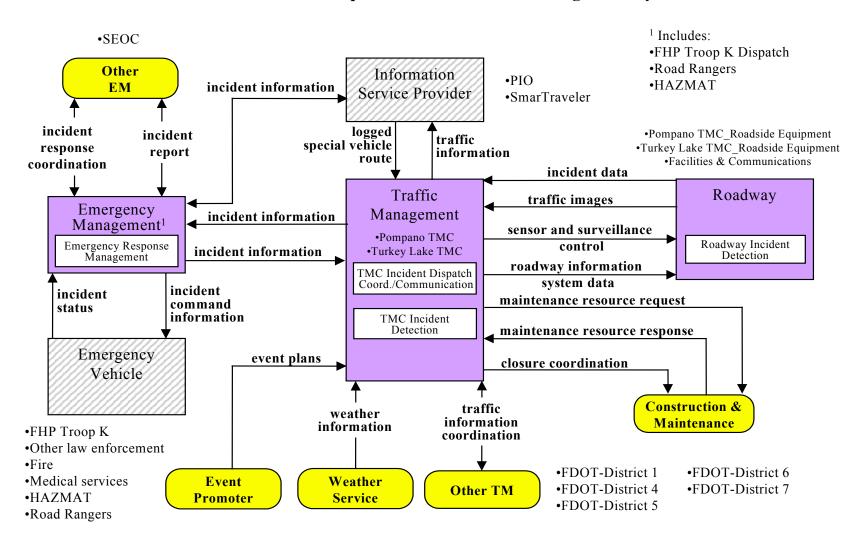
ATMS07 – Turnpike District Regional Traffic Control

- •Pompano TMC
- •Turkey Lake TMC

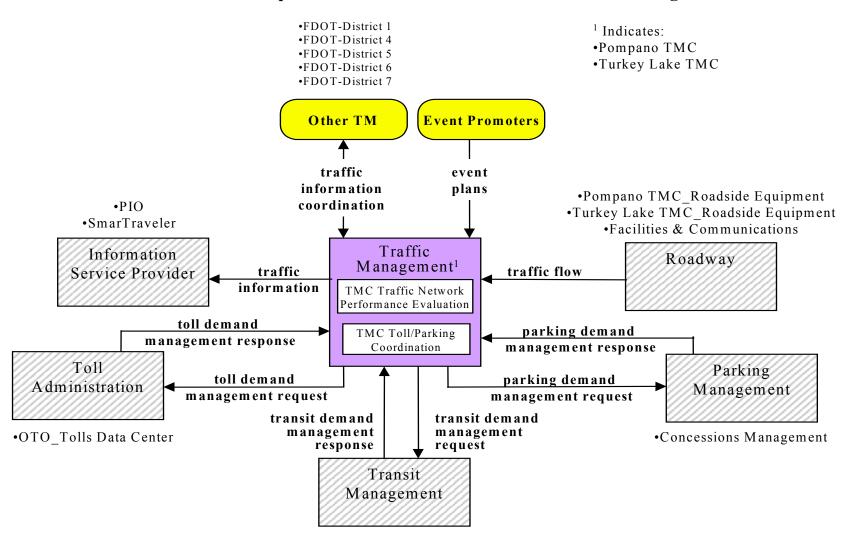


- •Pompano TMC Roadside Equipment
- •Turkey Lake TMC Roadside Equipment
- •Facilities & Communications

ATMS08 – Turnpike District Incident Management System

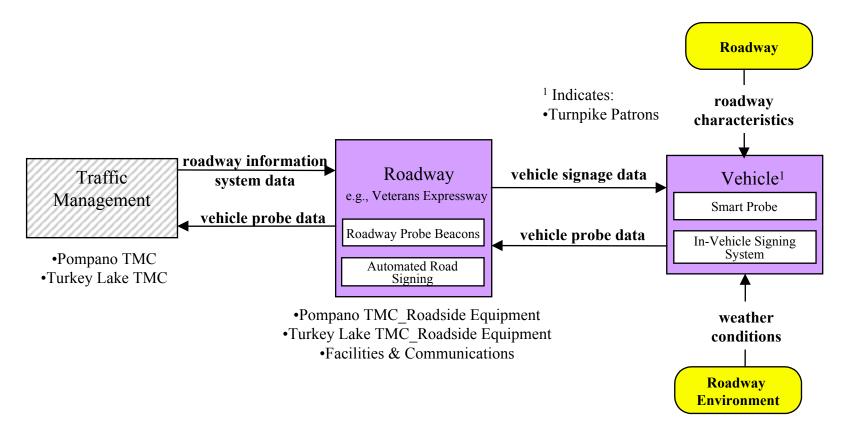


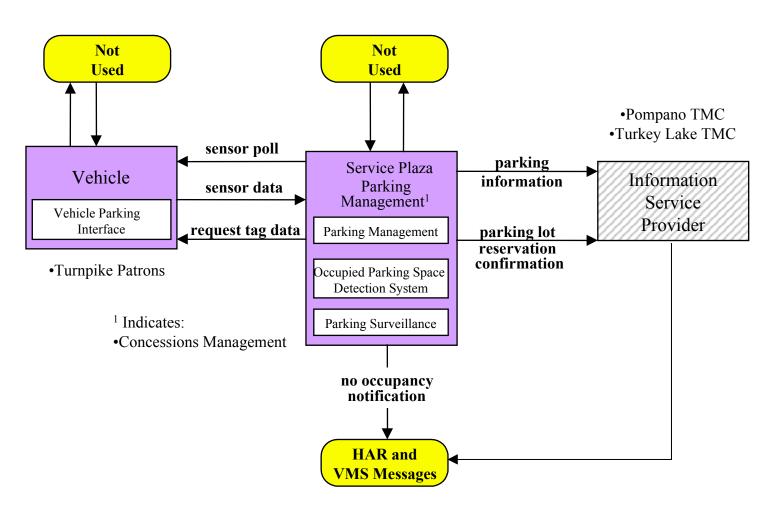
ATMS09 - Turnpike District Traffic Forecast and Demand Management



ATMS10 - Turnpike District's SunPass® Electronic Toll Collection **Financial Enforcement Institution Agency** transaction payment violation status request notification Toll **Toll Collection** Administration toll instructions •OTO TDC Roadside Equipment •OTO Tolls Data Center Toll Toll Plaza toll transactions Administrator **Toll Collection SunPass**TM **SunPass**TM toll toll data tag data tag update data request Information Vehicle Service Provider •Turnpike Patrons Vehicle Toll **Interface** •Pompano TMC request for •Turkey Lake TMC payment payment •PIO •SmarTraveler **Payment Instrument**

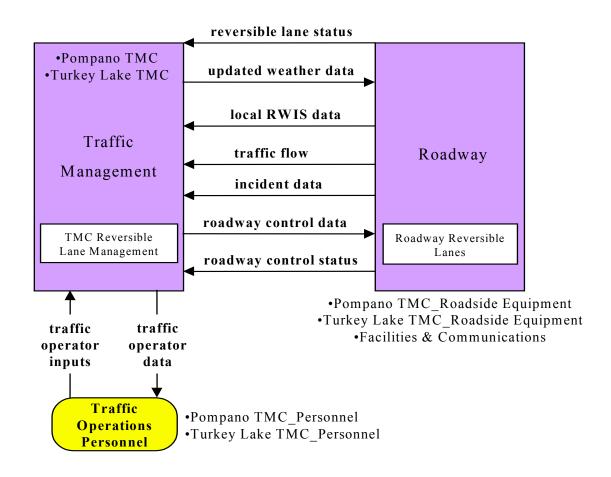
ATMS12 – Turnpike District Virtual TMC and Smart Probe Data



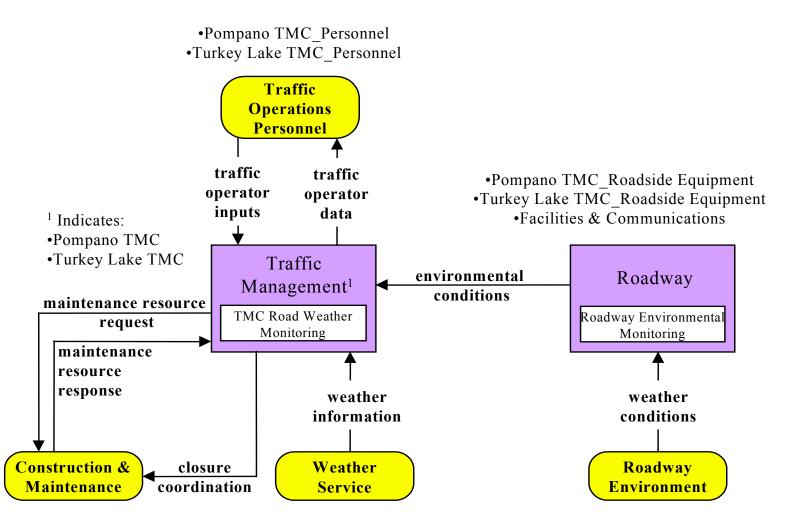


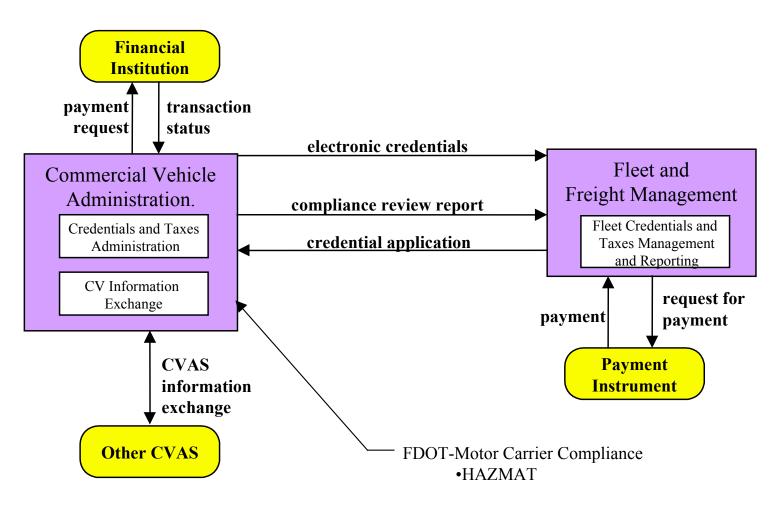
ATMS16 – Turnpike District Service Plaza Parking Management

ATMS17 - Turnpike District Reversible Lane Management During Hurricane Evacuations

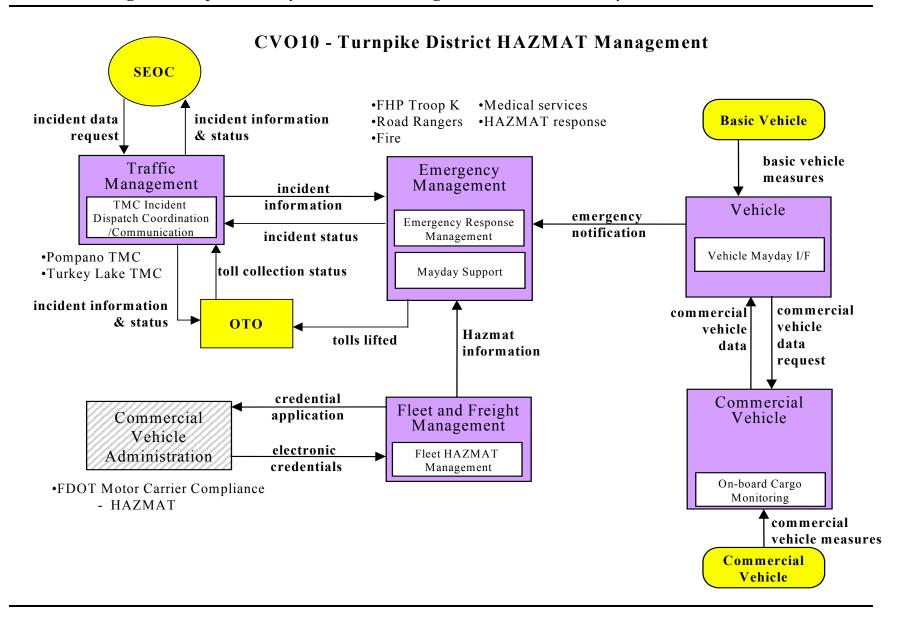


ATMS18 – Turnpike District Road Weather Information System





CVO04 – Turnpike District CV Administrative Processes



EM1 - Turnpike District Emergency Response

