904 Landscape Opportunity Plan

904.1 General

This chapter provides the criteria and requirements for development of Landscape Opportunity Plan. These sheets are used for coordination purposes between projects, and between the various disciplines of a project. Do not place the Landscape Opportunity Plan sheets within the Contract Plans Set. Signing and sealing the Landscape Opportunity Plan is not required.

A Landscape Opportunity Plan is prepared when landscape is not part of a roadway construction project, but landscaping will be installed:

- (1) Within a subsequent stand-alone landscape project.
- (2) As part of a simultaneous JPA or LAP project.
- (3) Within a future safety or roundabout project.

A Landscape Opportunity Plan is typically prepared during the roadway concept plan development, but when developed during the design phase should be preliminary by Phase II submittal, complete at Phase III, and final at Phase IV. Coordinate with other disciplines (e.g., Roadway, Utility, Drainage, Signage, ITS, R/W) when developing the Landscape Opportunity Plan.

Submit the completed Landscape Opportunity Plan to the Department Project Manager and District Landscape Architect. Place the completed Landscape Opportunity Plan in Project Suite Enterprise Edition (PSEE) within the Design Development Documentation Module (see *FDM 111.7*).

See *Exhibit 904-1* for an example of a Landscape Opportunity Plan sheet.

904.2 Landscape Opportunity Plan Development

A Landscape Opportunity Plan identifies areas within the upcoming roadway project that should be set-aside or prepared for the future landscape project. Common areas are:

- areas requested by a municipality
- median plantings or other safety enhancements
- high-visibility areas or embankments, or areas adjacent to barriers or sound walls

- scenic highways or areas programmed for Highway Beautification Grants
- areas indicated in the District's Landscape Branding Document

904.3 Landscape Opportunity Plan Sheet

The Landscape Opportunity Plan sheet provides a plan view of the project illustrating the intent of the future landscape project. This sheet is typically produced on large format sheets (24"x36", 36"x48" or 36"x72"). Use landscape orientation regardless of sheet size selected. Use standard symbols contained in the *CADD Manual*.

The standard horizontal scale is 1" = 100', however an alternate scale may be approved by the Project Manager.

Provide a legend, notes, and details as needed.

904.4 Required Information

Display aerial photography or available topographic surveys as gray scaled in the background. Information from a prior construction project may also be used. Display and label elements that are relevant to the future landscape design, including:

- Proposed improvements and existing elements to remain
- Existing vegetation or areas to remain undisturbed
- Wetland jurisdictional lines
- Drainage retention areas
- Utilities
- Outdoor advertising view zones

The Landscape Opportunity Plan provides requirements for the development of roadway design to support a future landscape design. Locations of landscape opportunity planting areas are typically illustrated in a bubble format which identifies various vegetation groupings in a hatched or colorized manner (e.g., "trees/palms/shrubs", "shrubs only", "buffer plantings").

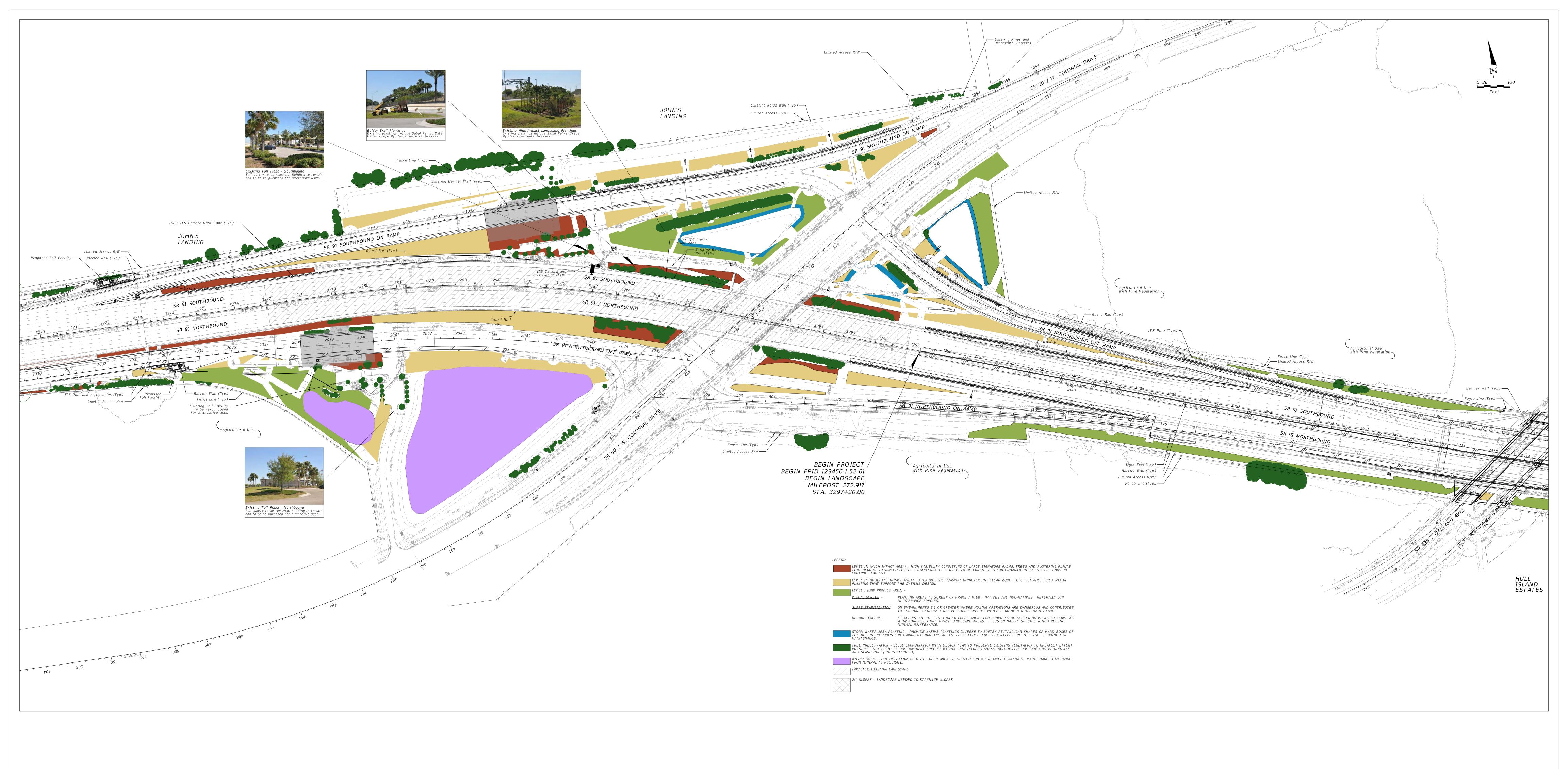
The Landscape Opportunity Plan should also identify or designate the following:

(1) Essential elements of landscape design intent.

- (2) Anticipated location of irrigation sleeves. See *FDM 271.3* for irrigation sleeve requirements.
- (3) Preservation areas. Preserve existing trees and vegetation, and natural vistas to the greatest extent possible.
- (4) Areas requiring soil amendments. Assure landscape areas will have soil suitable for plants viability.
- (5) Areas to be set aside to accommodate future plantings considering visibility, clear zone and site distance requirements, and maintenance. Provide adequate space (both above and below ground) for plant growth. Delineate areas in bubble format and indicate as high, medium, or low priority, such as:
 - (a) Areas with trees and shrubs for screening distracting views
 - (b) Trees to frame desirable views
 - (c) Trees and ground cover areas for stabilization of embankments
 - (d) Trees to shade sidewalks
 - (e) Shrubs for pedestrian channelization
- (6) Use of Select Clearing and Grubbing to preserve the existing and future landscape planting areas and to relocate trees.
- (7) Display applicable clear zone, horizontal clearance, setback dimensions on the plans which reflect AASHTO, FDOT, and Department guidelines for landscape installation and maintenance operations.
- (8) Indicate potential areas for wildflower plantings.
- (9) Objectionable and desired views.
- (10) Location of Outdoor Advertising sign faces and view zones within project limits; see *FDM* 276.

904.5 Optional Summary of Analysis

At the Districts discretion, provide a Summary of Analysis in a graphic and written format.



PLANT TYPE	Mainline Travel Lane	Multi-lane Ramp	Auxiliary Lanes & Single Lane Ramp	Side Road Travel Lane	Back of Guardrail	M.S.E And Noise Walls	R/W Fence	Drainage Structures	Dry Stormwater Facilities	Wetlands, Open Water Bodies and Wet Stormwater	Miscellaneous Underground Utilities	Overhead Wires	Gas	Light and Signage Poles	ITS Poles	ITS Duct. Conduit Bank and Lighting
	(No Guardrail)	(No Curb and No Guardrail)	(No Curb and No Guardrail)	(With "F" Curb)		(7)				Facilities (From seasonal high water line)		(4)		(5) (6)	(5)	Conduit
CANOPY TREES	36'	18' (1A)	10' (1A)	6'	10' (2)	10'	10'	15'	0'	15'	10'	medium-20' large-30'	20'	20'	25'	7'
		24' (1B) 30' (1C)	14' (1B) 18' (1C)													
		36' (1D)	24' (1D)													
PALMS & NARROW TREES	36'	18' (1A)	10' (1A)	6'	6'	6' (3)	6' (3)	10'		15'	5'	10' or max. palm frond length + 3' 8' around transformers				
		24' (1B)	14' (1B)										10'	20'	5'	
			\ /											10	20	
		30' (1C) 36' (1D)	18' (1C) 24' (1D)	0									15			
SHRUBS & ORNAMENTAL GRASSES	20'	4'	4'	4'	6'	4' (3)	4' (3)	5'		15'	N/A	N/A	N/A	4'	6'	N/A

SETBACK NOTES: (1A) LESS THAN 45 MPH SPEED LIMIT.

(1B) 45-50 MPH SPEED LIMIT.

(1C) 55 MPH SPEED LIMIT. (1D) GREATER THAN 55 MPH SPEED LIMIT. (2) DISTANCES MAY BE GREATER DEPENDING ON THE MAINTAINED TREE SPECIES CANOPY WIDTH AND HEIGHT. VERIFY DIMENSIONS AS APPLICABLE.

(3) DEPENDENT ON AVAILABLE LANDSCAPE AREA. (4) COMPLY WITH UTILITY COMPANY GUIDELINES AS APPLICABLE PERTAINING TO UNDERGROUND AND OVERHEAD UTILITIES AND TRANSFORMER SETBACKS.

(5) DIMENSIONS SHOWN ARE FROM LIGHT AND SIGN STRUCTURES. NO TREES OR PALMS WILL BLOCK LINES OF SIGHT. (6) SIGNAGE SETBACKS TO ADDRESS OUT FROM FACE(S) ONLY. ITS SETBACK TO ADDRESS VIEW TO ROADWAY ONLY. (7) FOR MSE WALLS, NO LANDSCAPE WILL BE INSTALLED ON THE FILL SIDE OF MSE WALLS WHERE STRAPS ARE PLACED. VERIFY ALL STRAP LOCATIONS. SETBACKS SHOWN ARE TO END OF STRAPS.

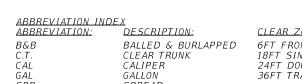
GENERAL NOTES:

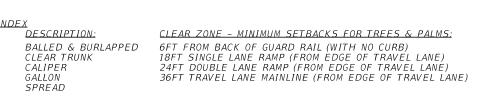
- 1. THE PD&E STUDY ENDING AT MP 273 (S.R. 91 S.R. 50 INTERCHANGE) MAY AFFECT DESIGN CONSIDERATIONS DELINEATED ON THE LANDSCAPE OPPORTUNITY PLANS.
- 2. THE LANDSCAPE OPPORTUNITY PLANS PROVIDE UTILITY INFORMATION, FINAL ROADWAY ALIGNMENTS, GUARD RAILS, BARRIER WALL AND OTHER IMPROVEMENTS THAT ARE SUBJECT TO CHANGE. THE OFFSETS SHOWN ON THE PLANS MAY REQUIRE CHANGE TO REFLECT THE FINAL DESIGN.
- 3. MAINTAIN THE PRESERVATION AND PLANTING AREAS SHOWN IN THE LANDSCAPE OPPORTUNITY PLANS TO THE GREATEST EXTENT POSSIBLE.
- 4. FINAL DESIGN MUST COMPLY WITH THE FDOT DESIGN MANUAL, FDOT STANDARD PLANS, APPLICABLE STANDARD SPECIFICATIONS, AND THE SETBACK GUIDELINES.
- 5. PRESERVE AND PROTECT EXISTING TRESS AND VEGETATION ALONG THE PROJECT CORRIDOR THAT IS NOT IN CONFLICT WITH PROPOSED IMPROVEMENTS. COORDINATE THE LOCATIONS OF EXISTING AND PROPOSED UTILITIES THROUGHOUT THE ROADWAY DESIGN DEVELOPMENT.
- 6. UPDATE LANDSCAPE OPPORTUNITY PLANS DURING FINAL DESIGN AS NEEDED. 7. NO PROPOSED PLANTINGS ARE TO BE LOCATED WITHIN FEDERAL OR STATE JURISDICTIONAL WETLANDS OR OTHER SURFACE WATERS OPEN WATER BODIES

THE DESIGN OF HIGH WATER OR DITCHES

THE BOTTOM OF STORM WATER MANAGEMENT FACILITIES. 8. NO FACULTATIVE WET OR OBLIGATE SPECIES ARE TO BE PLANTED WITHIN 25' OF WETLAND OR OTHER SURFACE WATERS.

POTENTIAL PLANT PA	LETTE						
BOTANICAL NAME	COMMON NAME	LEVEL I	LEVEL II	LEVEL III	GANTRY	STORM WATER	USES
CANOPY TREES							
Acer rubrum	Red Maple	Х	Х			Х	Storm water area, visual screen
Pinus elliottii	Slash Pine	Х			Х		Reforestation, visual screen
Pinus taeda	Loblolly Pine	Х			Х		Reforestation, visual screen
Quercus virginiana	Live Oak	Х	Х			Х	Reforestation, visual screen
Taxodium distichum	Bald Cypress					Х	Storm water area, visual screen
Ulmus alata	Winged Elm	Х				Х	Visual screen
TREES - SMALL							
Ilex opaca	American Holly	Х	Х		Х		Visual screen
Juniperus silicicola	Southern Red Cedar	Х			Х		Visual screen
Lagerstroemia indica 'Muskogee'	Lavender Crape Myrtle		Х	Х	Х		Accent color
Lagerstroemia indica 'Natchez'	White Crape Myrtle		X	Х	Х		Accent color
Lagerstroemia indica 'Tuskegee'	Red Crape Myrtle		Х	Х	Х		Accent color
Magnolia grandiflora	Southern Magnolia	Х	X	Х	X		Dense color and texture
Myrica cerifera	Wax Myrtle	Х	X		Х		Visual screen
Myrcianthes fragrans	Simpson's Stopper	Х	Х		Х		Visual screen
Prunus umbellata / angustifolia	Chickasaw Plum	Х	Х	Х	Х		Accent color
PALMS							
x Butiagrus nabonnandii 'Beauty Agrus'	Mule Palm		Х	Х			High impact accent
Sabal causiarum	Puerto Rican Hat Palm			Х			High impact accent
Sabal palmetto	Cabbage Palm	Х	Х	Х	Х		Continuity
Phoenix dactylifera 'Medjool'	Medjool Date Palm			Х			High impact accent
Phoenix sylverstris	Sylvester Date Palm			Х			High impact accent
PALMS - SMALL							
Butia capitata	Pindo Palm		X	Х	Х		High impact
Chamaerops humilis	European Fan Palm		X	Х			Visual screen accent
Livistona chinensis	Chinese Fan Palm			Х			Visual screen accent
Phoenix roebelenii	Pygmy Date Palm		X	Х	X		Visual screen accent
SHRUBS							
Ilex vomitoria	Yaupon Holly	Х	Х		Х		Visual screen
Viburnum obovatum	Walter's Viburnum	Х	Х		Х		Reforestation, visual screen
SHRUBS - SMALL							
Muhlenbergia capillaris	Muhly Grass	Х	Х	Х	Х		Visual screen, slope stabilization, massing effect
Serenoa repens	Saw Palmetto	Х	Х	Х	Х		Visual screen, slope stabilization, massing effect
Serenoa repens 'Silver'	Silver Saw Palmetto	Х	Х	Х	Х		Visual screen, slope stabilization, massing effect
Spartina bakeri	Cord Grass	Х	X	Х	Х		Visual screen, slope stabilization, massing effect
Zamia pumila	Coontie Palm	Х	X	Х	X		Visual screen, slope stabilization, massing effect







STATE OF FLORIDA ARTURITO T. GOMEZ, L.A. LICENSE NUMBER: 99999 LAND DESIGN, LLC. 345 IVY LANE ORLANDO, FL 32801 DEPARTMENT OF TRANSPORTATION ROAD NO. COUNTY FINANCIAL PROJECT ID SR 91 ORANGE 123456-1-52-01

LANDSCAPE OPPORTUNITY