

- Welcome
- The Statewide Freight Plan
- Regional Perspectives
- Live Polling
- Panel Discussion
- Concluding Remarks

AGENDA

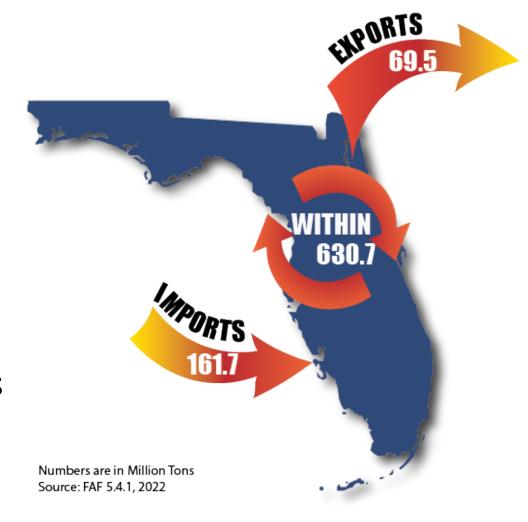


THE STATEWIDE FREIGHT PLAN



The Importance of Freight

- Freight impacts your everyday life
- Florida's freight system is critical to the economic vitality of the state
- As the third most populous state in the U.S., Florida consumes a significant amount of goods and commodities
- Florida is strategically positioned as a regional and national gateway







Why Plan for Freight?

Purpose

- Identify freight mobility issues and needs
- Develop policies, programs and projects
- Support economic development and commercial trade
- Fulfill federal regulations

Characteristics

- Multimodal all freight modes
- Intermodal connectivity
- Understandable & pragmatic
- Implementable plan
- Supports on-going planning
- Prioritization: Highest needs matched with project selection

Cohesion

- Supports LRTP
- Aligns with modal plans: Rail, Highway, Maritime, Space and Air
- Supports federal freight goals
- Provides support & guidance for local freight planning/District plans





What is the FMTP?

- A comprehensive plan that focuses on the movement of goods in, out, and around Florida
- Identifies freight transportation facilities critical to the state's economic growth and guides multimodal freight investments in the state
- Required to receive funding under the National Highway Freight Program







A Brief History

2013/14

2012

MAP-21 established national freight policy and goals and a formal national freight network. Florida's House Bill 599 directed the State to create a freight plan.

Florida published its first Statewide Freight Plan



2015

The FAST Act created a National Multimodal Freight Network and dedicated freight funding through the National Highway Freight Program. 2017

A freight office was established within FDOT.

2020

Florida published its second FMTP.



2021

The IIJA was passed, creating the opportunity for substantial investments in freight infrastructure.



2023

FDOT is working on Florida's third Statewide Freight Plan.



Where Does It Fit?

Florida Transportation Plan (FTP)

Overarching statewide plan guiding Florida's transportation future

Florida Transportation Asset Management Plan (TAMP)

Statewide Rest Area Long Range Plan Strategic Highway Safety Plan (SHSP) Strategic Intermodal System (SIS) Plans Freight Mobility & Trade Plan (FMTP)

ITS Strategic Plan

Florida's Connected and Automated Vehicles (CAV) Business Plan

FDOT Office Plans

Modal Plans Seaport & Waterways System Plan

Rail System Plan

Motor Carrier System Plan Florida Aviation System Plan (FASP) Florida Spaceport System Plan (FSSP)

District Plans

External Plans

Chamber of Commerce Trade & Logistics Study 3.0

Florida Strategic Plan for Economic Development





Who Benefits, and How?


General Public	to understand freight's contribution to every day life		
Local Government	to measure progress using plan metrics, leverage grants, apply for funding		
Elected Officials (Local/Legislature)	to understand treight's role in economy manufacturing jobs		
Local Chambers of Commerce			
Manufacturers	to see freight infrastructure availability, logistics efficiency, what places are pro- business		
News Outlets and Trade/Business Media	to witness freight's role in daily life and the economy		





National Highway Freight Program (NHFP)

- The FMTP helps to determine which projects submitted from around the state will receive funding from the NHFP
- Expected funding amount per FY is ~\$65M
 - Totals finalized in yearly approval process
- This does not increase with the IIJA



Title:

SR 400 (I-4) 1 Mile of SR 434 to E of SR 15/600 (US17/92) 242592-4 (I-4 Beyond the Ultimate)

NHFP Funds: \$15,000,000



Title:

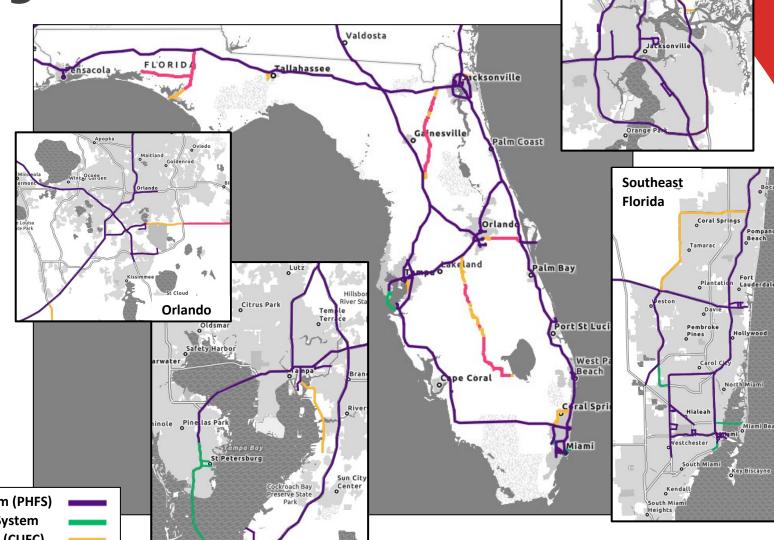
I-4 Truck Parking Facility 448698-1-52-01

NHFP Funds: \$1,311,404



Relation to the Freight Network

- The National Highway
 Freight Network (NHFN)
 helps strategically direct
 resources toward improved
 system performance for
 efficient movement of
 freight on highways
- Projects submitted for NHFP funding must be on the NHFN or prove that they benefit the NHFN



Tampa



Primary Highway Freight System (PHFS)
Non-Primary Highway Freight System
Critical Urban Freight Corridors (CUFC)
Critical Rural Freight Corridors (CRFC)



Jacksonville

The 2020 FMTP

8 Technical Memorandums

- TM 1: Policies & Strategies
- TM 2: Systems & Assets
- TM 3: Conditions & Performance
- TM 4: Trends
 - Scenario Planning
- TM 5: Needs & Issues
 - SWOT Analysis
- TM 6: Prioritization & Selection
- TM 7: Investment & Improvement
 - Funding
- TM 8: Implementation



10 Chapter Visual Plan

- Chapter 1: Approach
- Chapter 2: Outreach
- Chapter 3: Assets & Conditions
- Chapter 4: Trends
- Chapter 5: Issues & Needs
- Chapter 6: Scenario Planning
- Chapter 7: Prioritization
- Chapter 8: Investment
- Chapter 9: Recommendations
- Chapter 10: Implementation



Updated annually



2020 Objectives



- Leverage multisource data and technology to improve freight system safety and security
- 2 Create a more resilient multimodal freight system
- Ensure the Florida freight system is in a state of good repair
- Drive innovation to reduce congestion, bottlenecks and improve travel time reliability
- Remove institutional, policy and funding bottlenecks to improve operational efficiencies and reduce costs in supply chains
- 6 Improve last mile connectivity for all freight modes
- Continue to forge partnerships between the public and private sectors to improve trade and logistics
- 8 Capitalize on emerging freight trends to promote economic development
- 9 Increase freight-related regional and local transportation planning and land use coordination
- Promote and support the shift to alternatively fueled freight vehicles



Changes Since Last Plan

- Modal Development Office transition
- The COVID-19 pandemic and the challenges with the global supply chain
- New federal requirements & funding through the IIJA
- A new group of FLFAC members
- A new Florida Transportation Plan
- New FDOT focus areas



BIL Changes to Freight Planning



Increases investment in multimodal freight infrastructure

- More formula dollars
- New and enhanced competitive programs



Strengthens policy and programming that guide investments

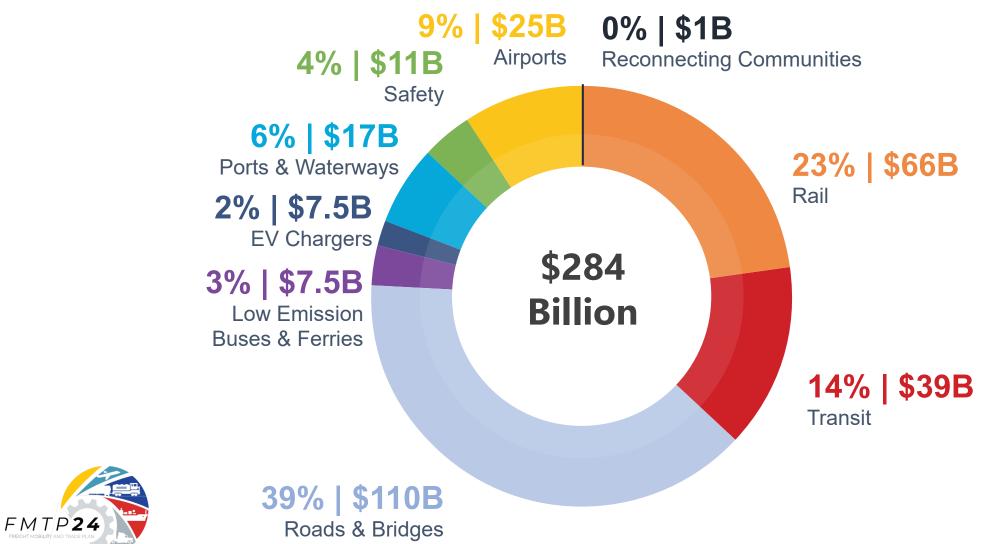
- Expanded eligibility
- Increases critical freight corridors



Establishes Office of Multimodal Freight Infrastructure and Policy within USDOT



New Transportation Investments (Nationally)



Freight Funding Opportunities in IIJA

PROGRAMS	ТҮРЕ	FUNDED AMOUNT
National Highway Freight Program	Formula	\$7.2 Billion
National Infrastructure Project Assistance Program ("Mega-projects") (NEW)	Competitive	\$5 Billion
INFRA Program	Competitive	\$8 Billion
RAISE Program	Competitive	\$7.5 Billion
Reduction of Truck Emissions at Port Facilities Program (NEW)	Competitive	\$400 Million



New State Freight Plan Requirements

- Must be updated every four years instead of five
- Must include:
 - Supply chain cargo flows
 - Inventory of commercial ports
 - Impacts of e-commerce on freight infrastructure
 - Consideration of military freight
 - Assessment of truck parking facilities in the state
 - Strategies and goals to decrease:
 - The severity of impacts of extreme weather and natural disasters on freight mobility
 - The impacts of freight movement on local air pollution
 - The impacts of freight movement on flooding and stormwater runoff
 - The impacts of freight movement on wildlife habitat loss




FMTP24 Plan Themes

 Make data available and interactive **Innovative Leverage industry best practices & FDOT efforts** Incorporate new office branding with a fresh look Visual Build on modular approach to remain concise & digestible Capture the true freight needs of the state **Strategic** Align projects with funding (both discretionary & grant programs) Focus areas: Supply chain Relevant Resiliency • E-commerce Truck parking



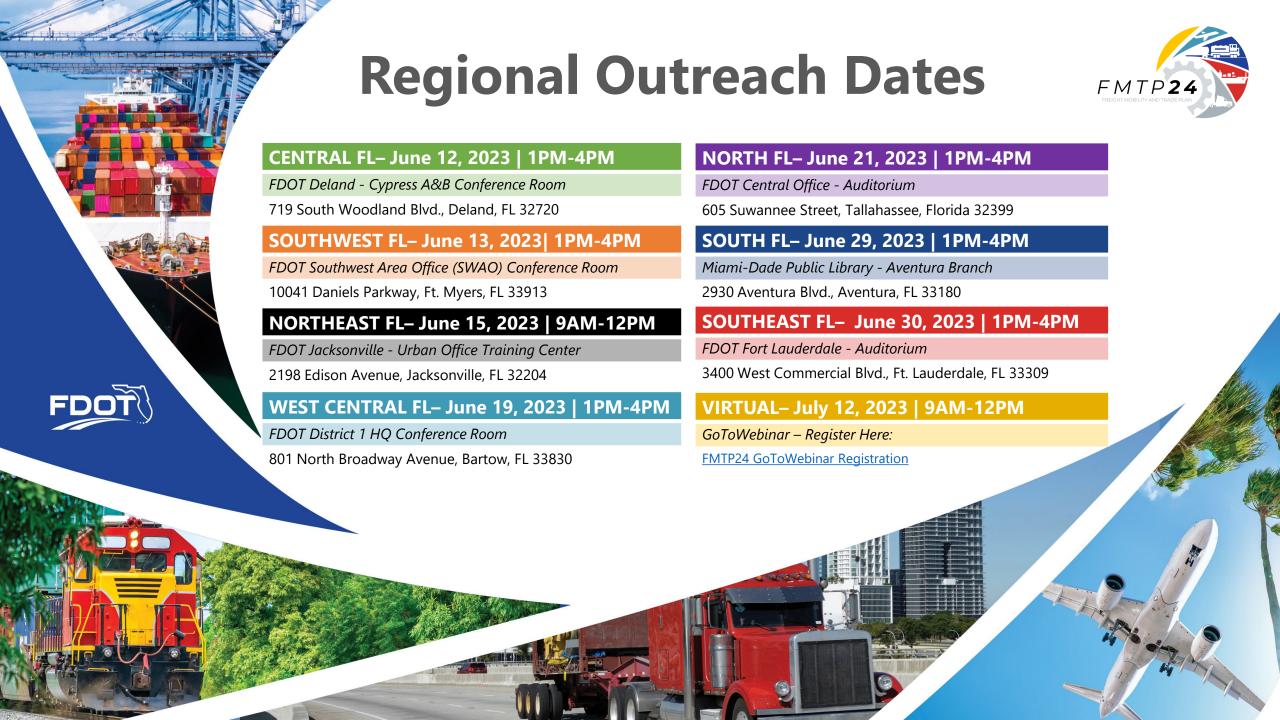
FDOT Focus Areas

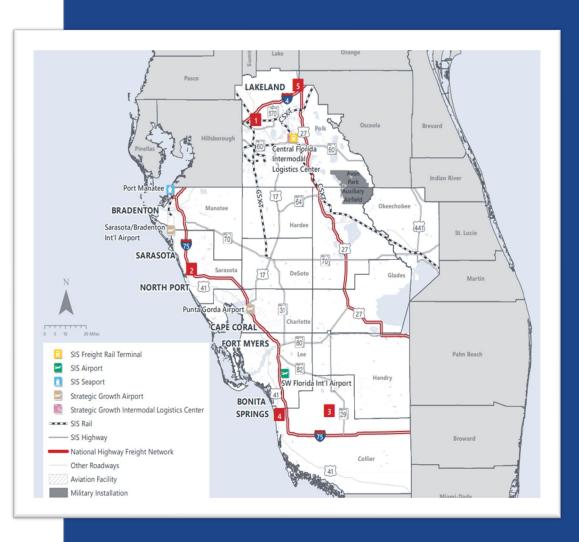




REGIONAL PERSPECTIVES







DISTRICT ONE



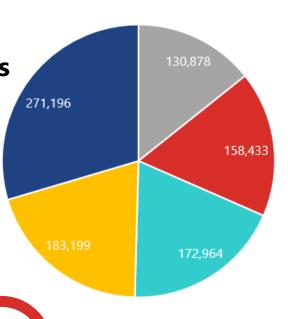
3.1 million residents



12,000 square miles

Top 5 Employment Industries

- Construction
- Arts & Entertainment
- Professional & Scientific
- Retail
- Education & Health Care





Exports 65.7M

DISTRICT TWO



JACKSONVILLE INT'L AIRPORT 88K

Tons of Cargo



JAXPORT

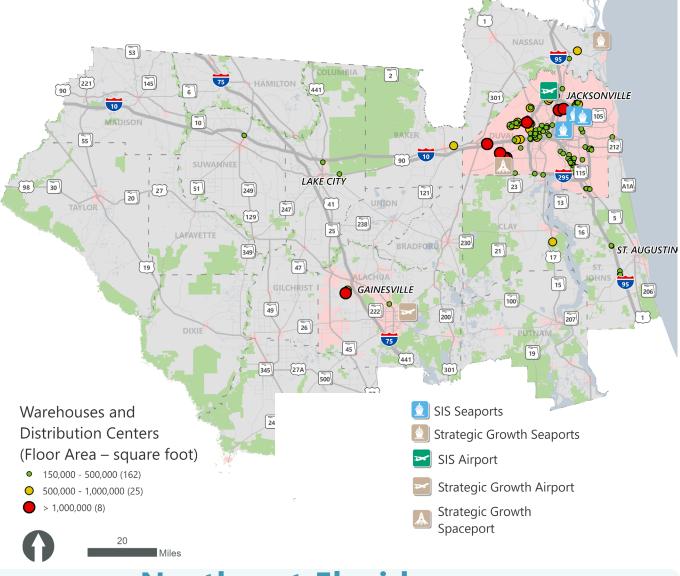
18MTons of Cargo



STATE HIGHWAY SYSTEM

2,576

Miles



Northeast Florida......
Gateway to the State

DISTRICT THREE

















FMTP**24**





































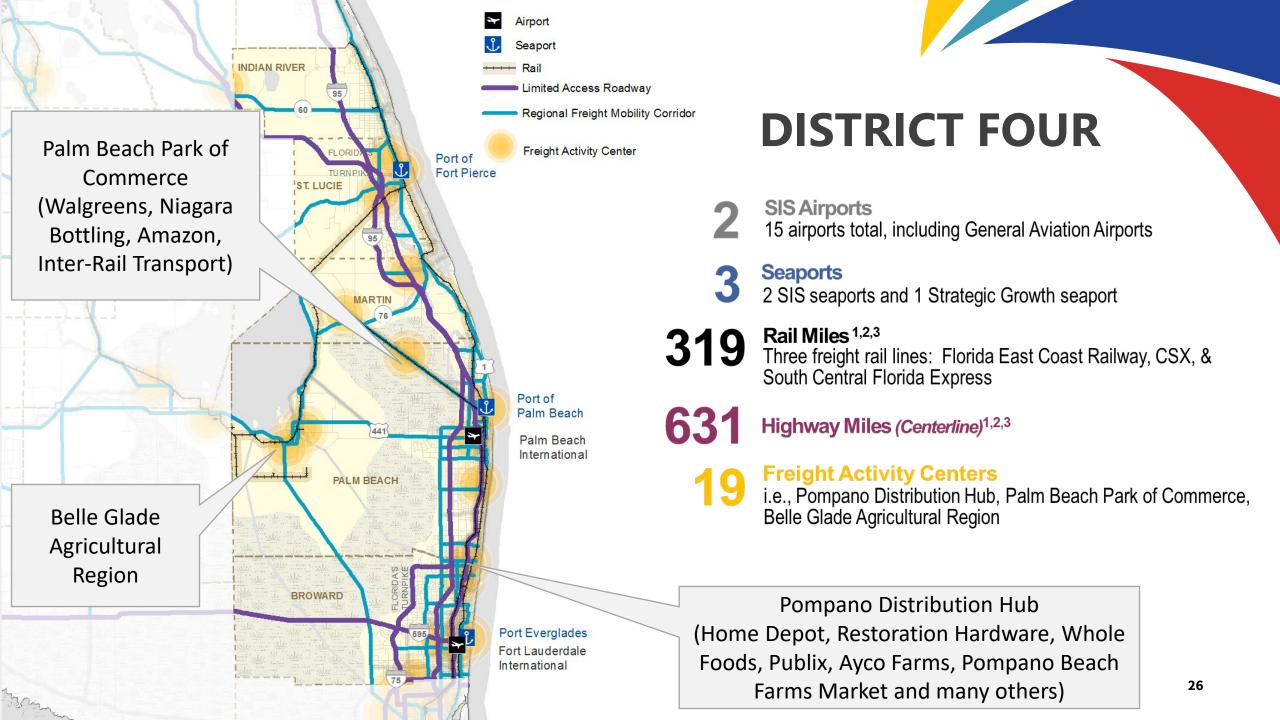












District Four Freight Improvement Database

Purpose:

- Inventory, organize and prioritize "freight hot spot" locations, in a searchable database, as identified by truck drivers
- Database used to implement stand-alone projects and/or integrate with other maintenance, planning, and design initiatives to support freight



QR to submit freight hot spots in FID online survey





DISTRICT FIVE



251K

TONS OF CARGO



57~

ANNUAL AVERAGE LAUNCHES



7M

TONS OF CARGO

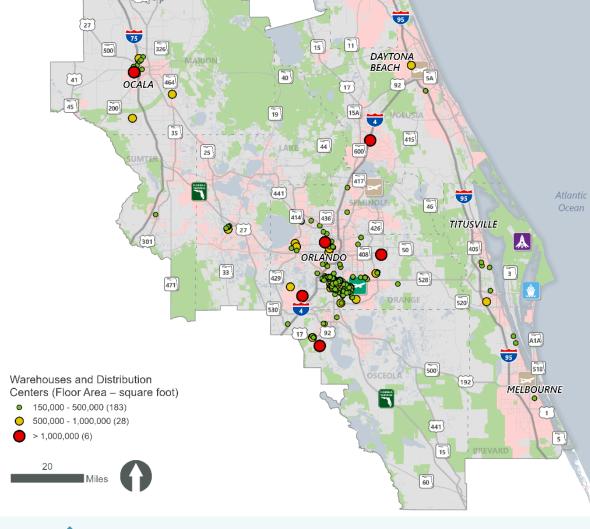


E-commerce

20+

FACILITIES

DISTRICT FIVE FREIGHT AREAS





DISTRICT SIX

- Miami-Dade and Monroe Counties are home to 8% of Florida's population
- In 2022, Miami International Airport (MIA)
 was the #8 Airport in the world
 handling International Freight
- PortMiami is the "Cruise Capital of the World"™ with more than 4M passengers served in 2018





Miami-Dade

Monroe

DISTRICT SEVEN

1,077 Miles on the State Highway System

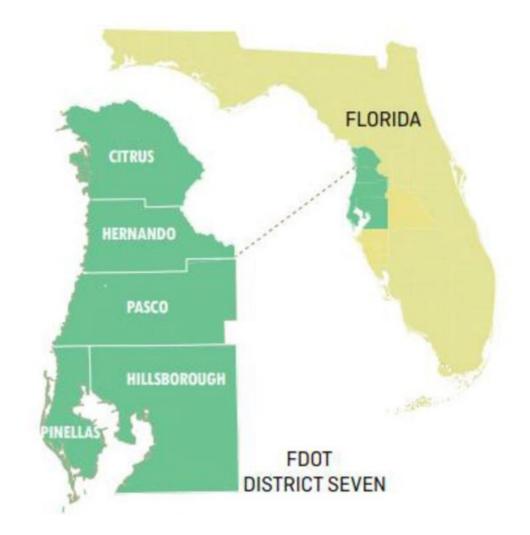
43.5M Daily Vehicle Miles Traveled

2 Seaports

11 Public Use Airports

2 Freight Rail Lines

Numerous Pipelines





Live Polling









Go to www.menti.com

Code **7552 8500**





PANEL DISCUSSION









CONCLUDING REMARKS



FMTP Stakeholders/Outreach

	Florida Freight Advisory Committee (FLFAC)	Project Advisory Committee (PAC)	Regional Freight Forums	Public Comment
WHO	A representative cross- section of public and private sector freight stakeholders	Members from relevant FDOT Offices and District Freight Coordinators (DFCs)	Members of the public and freight stakeholders	Members of the public and freight stakeholders
WHAT	Advise on freight-related priorities, issues, projects, and funding needs; Promote the sharing of information between the private/public sectors	Provide project oversight and guidance; Share best practices and lessons learned	Help identify statewide or District- specific freight trends, challenges, needs, and solutions	Ensure the plan appropriately captures public input



Next Steps

May 2023

FMTP Kickoff

June 2023

Regional Freight Forums

October 2023

PAC 3 Meeting

February 2024

Submit to FHWA for approval



2023

PAC 1 Meeting



PAC 2 Meeting & FLFAC Meeting

December 2023

PAC 4 Meeting & FLFAC Meeting





Other Ways to Provide Input

- Post-meeting online survey/comment form
- Reach out to your District Freight Coordinator





Freight Coordinators

District 1 | Bartow

Amanda Tyner

Amanda.Tyner@dot.state.fl.us

District 2 | Lake City

Hunter Livingston

Hunter.Livingston@dot.state.fl.us

District 3 | Chipley

Ray Corbitt

Ray.Corbitt@dot.state.fl.us

District 4 | Ft. Lauderdale

Justin Stroh

Justin.Stroh@dot.state.fl.us

District 5 | DeLand

Sarah Van Gundy

Sarah.VanGundy@dot.state.fl.us

District 6 | Miami

Daniel Lameck

Daniel.Lameck@dot.state.fl.us

District 7 | Tampa

Mike Brown

Michael.Brown@dot.state.fl.us







THANK YOU

Holly Cohen

Freight and Rail Planning
Administrator
850.414.4954
Holly.Cohen@dot.state.fl.us

Eugene Jules

Freight and Rail Planner – RXR Opening/Closure Program 850.414.4528 eugene.jules@dot.state.fl.us

FREIGHT@dot.state.fl.us

