STATE OF FLORIDA DEPARTMENT OF TRANSPORTATION

CONCEPTUAL PLANS

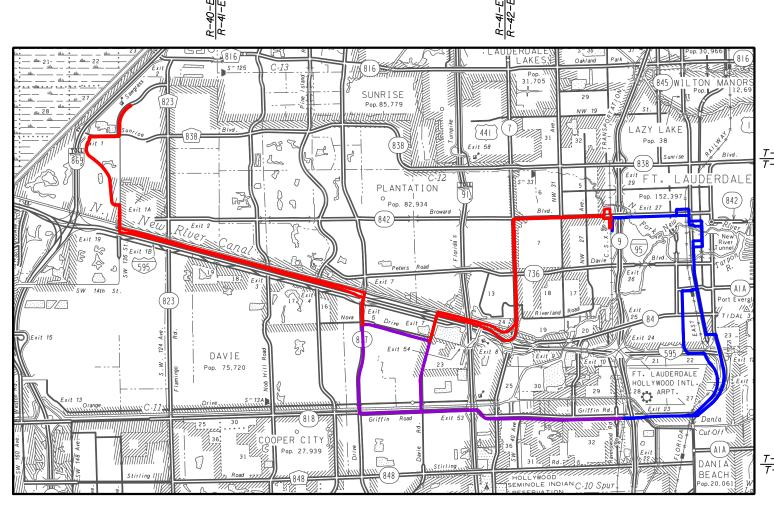
FINANCIAL PROJECT ID 4111892-22-02

BROWARD COUNTY

CENTRAL BROWARD EAST-WEST TRANSIT
LOCALLY PREFERRED ALTERNATIVE SELECTION REPORT

INDEX OF PLANS

SHEET NO. SHEET DESCRIPTION KEY SHEET K-I TO K-12 KEY MAPS I-I TO I-I2 SEGMENT I 2A-I TO 2A-I6 SEGMENT 2A 2B-I TO 2B-27 SEGMENT 2B 2C-I TO 2C-I5 SEGMENT 2C 3-I TO 3-I2 SEGMENT 3 4-I TO 4-5 SEGMENT 4 5A-I TO 5A-I3 SEGMENT 5A 5B-I TO 5B-I4 SEGMENT 5B 6A-I TO 6A-I5 SEGMENT 6A 6B-I TO 6B-2 SEGMENT 6B 7-I TO 7-II SEGMENT 7 T-I TO T-II TYPICAL SECTIONS



DELANDIO DEL

PLANS PREPARED BY:

Jacobs Engineering Group Inc.

800 Fairway Drive Suite 190 Deerfield Beach, FL. 3344I Telephone (954) 246–1234 Certificate of Authorization No. 2822 Vendor Identification No. F954081636 Contract No.

NOTE: THE SCALE OF THESE PLANS MAY HAVE CHANGED DUE TO REPRODUCTION.

LEGEND

PREMIUM BUS ALIGNMENT

STREETCAR ALIGNMENT

PREMIUM BUS OR
STREETCAR ALIGNMENT

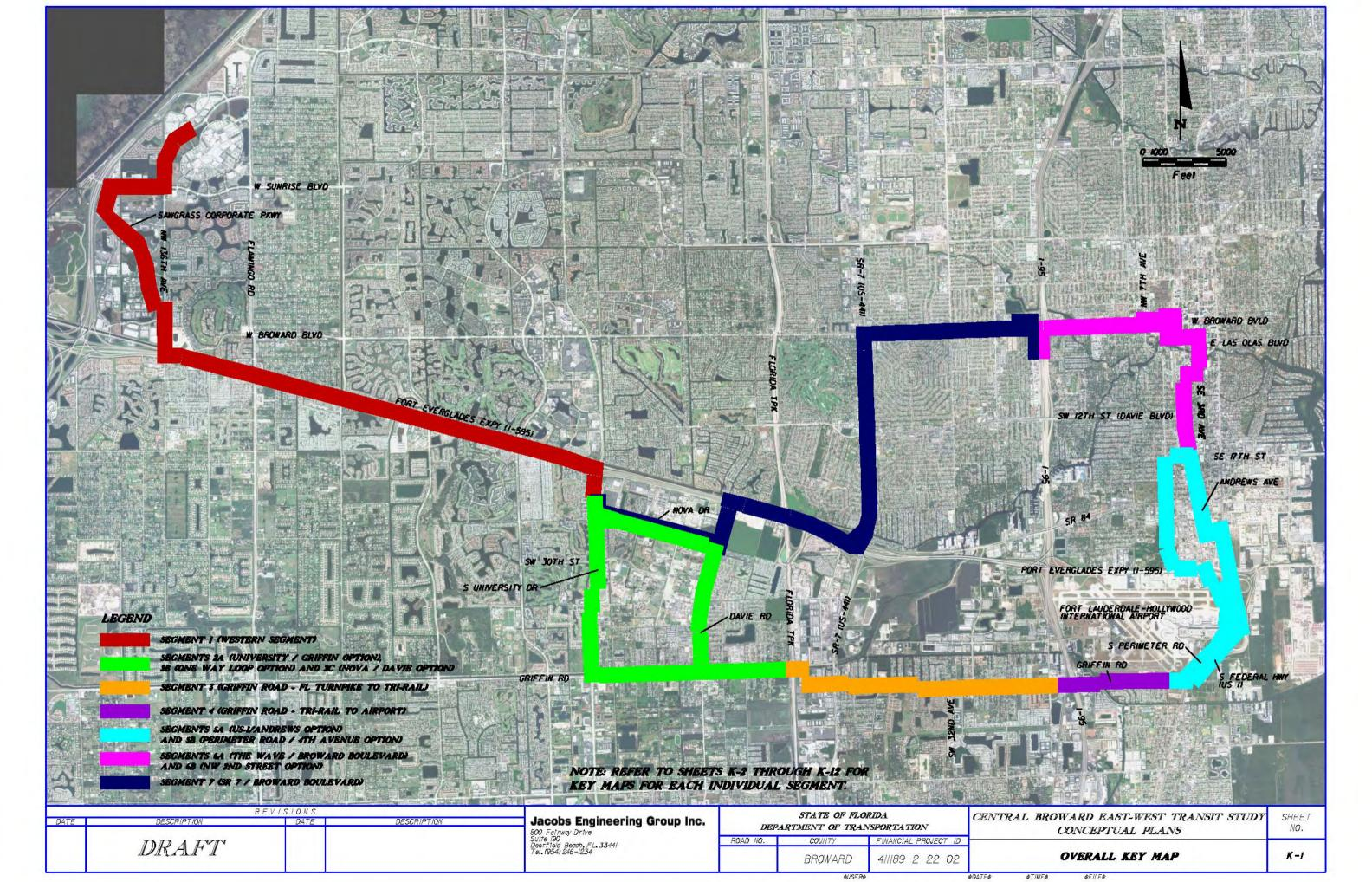
PROJECT LENGTH IS BASED ON & OF CONSTRUCTION

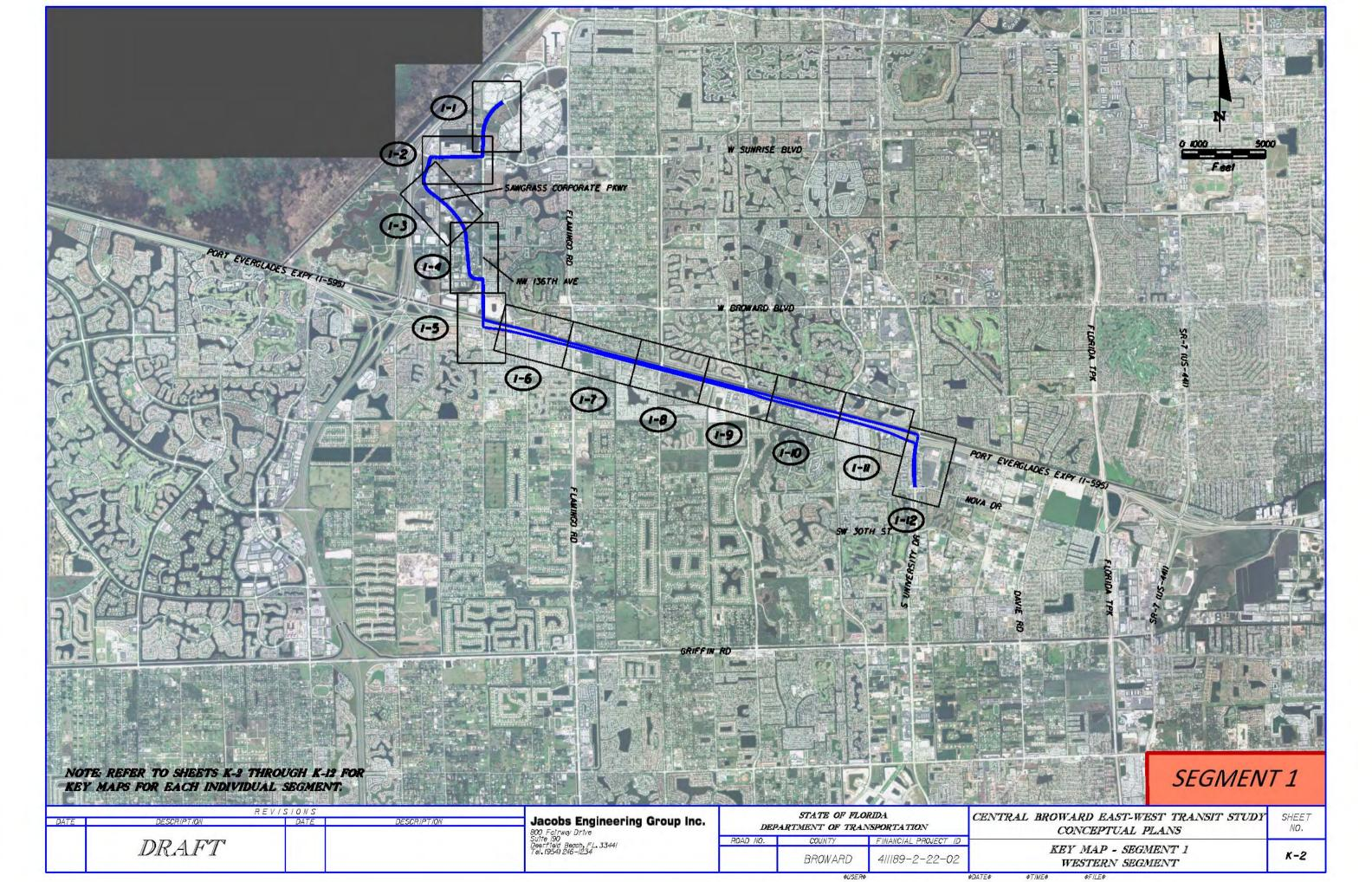
LENGTH OF PROJECT		
	LINEAR FEET	MILES
ROADWAY		
BRIDGES		
NET LENGTH OF PROJECT		
EXCEPTIONS		
GROSS LENGTH OF PROJECT		

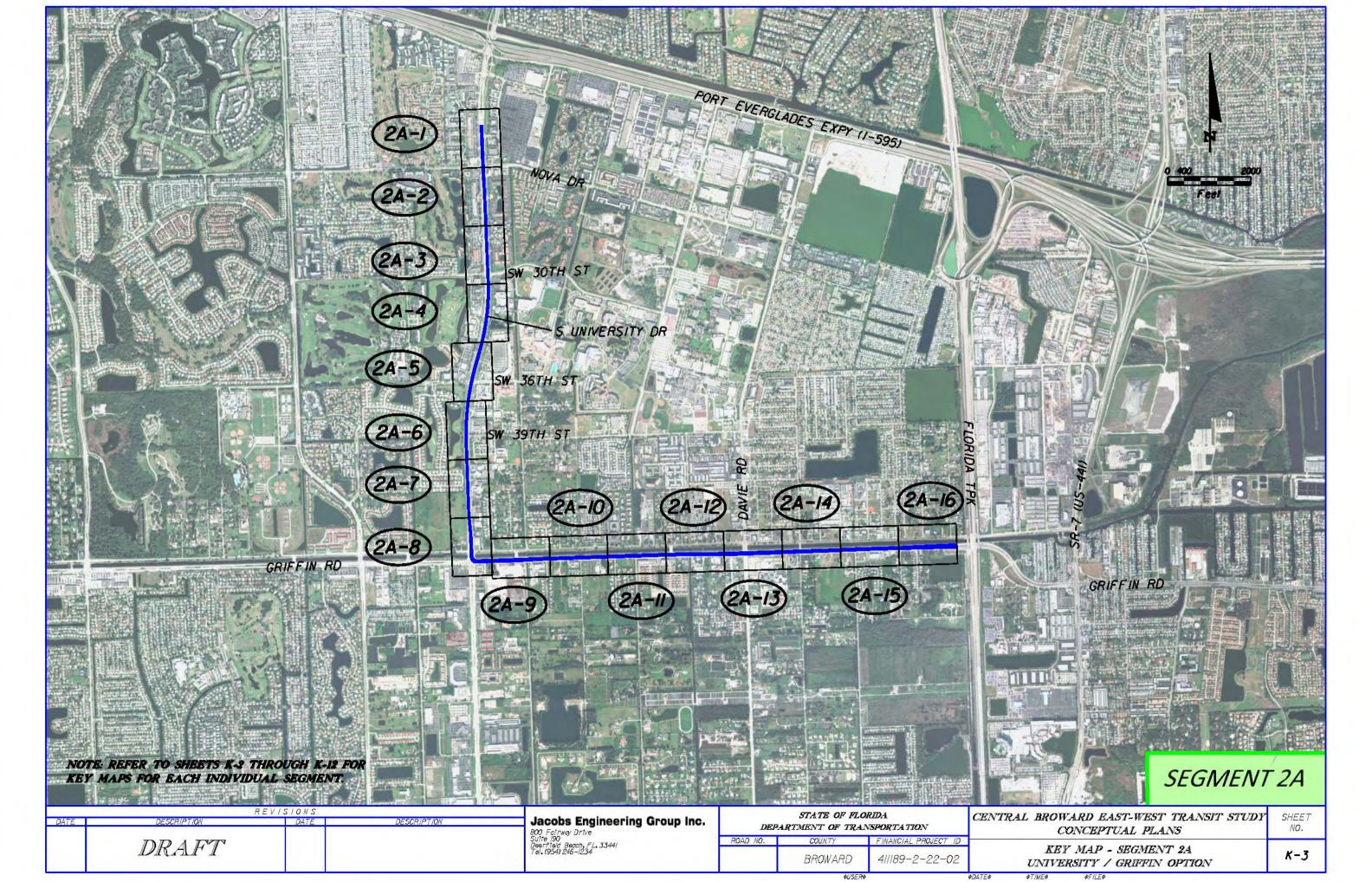
FDOT PROJECT MANAGER: KHALILAH FFRENCH, PE

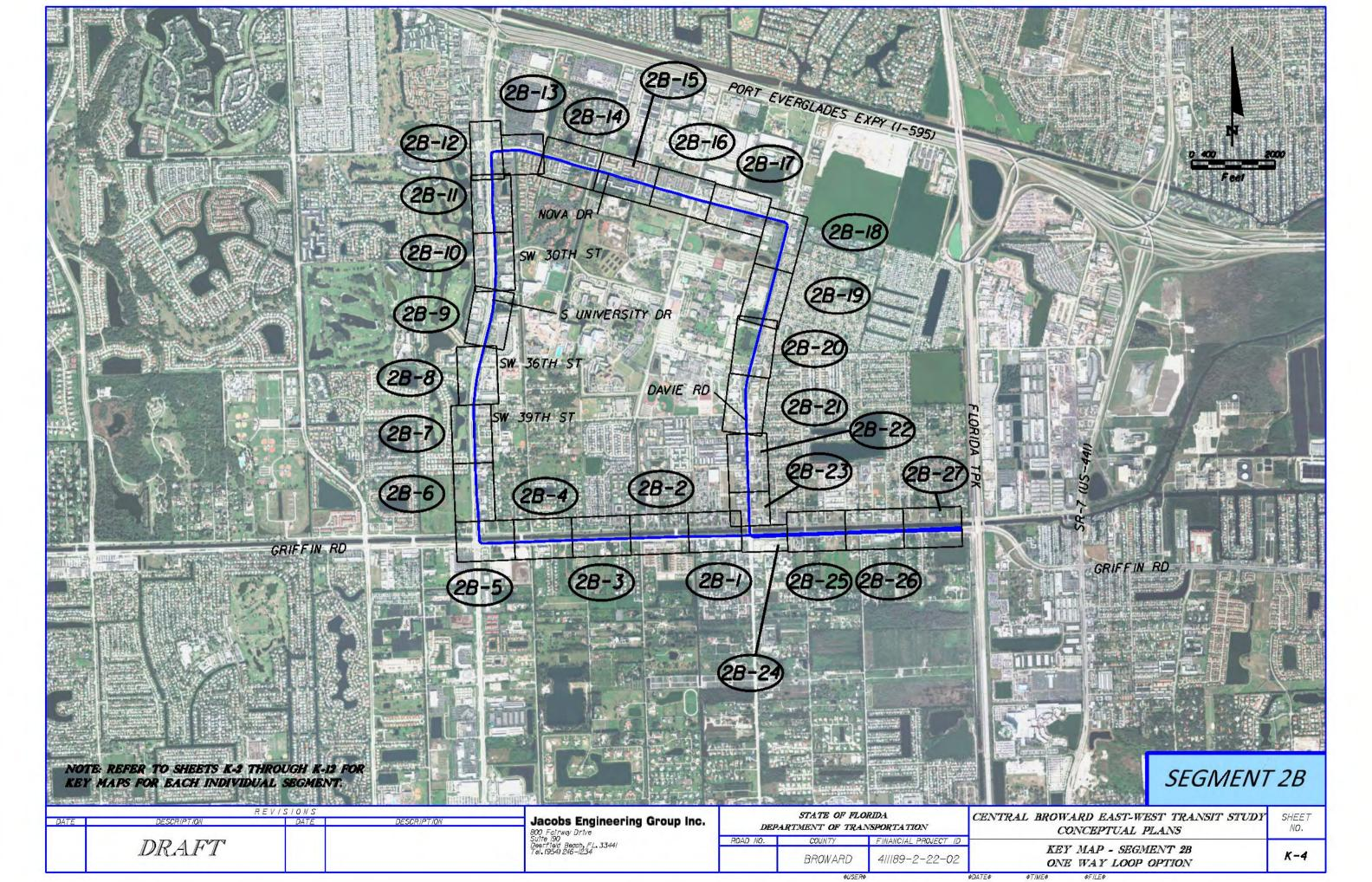
FISCAL SHEET NO.

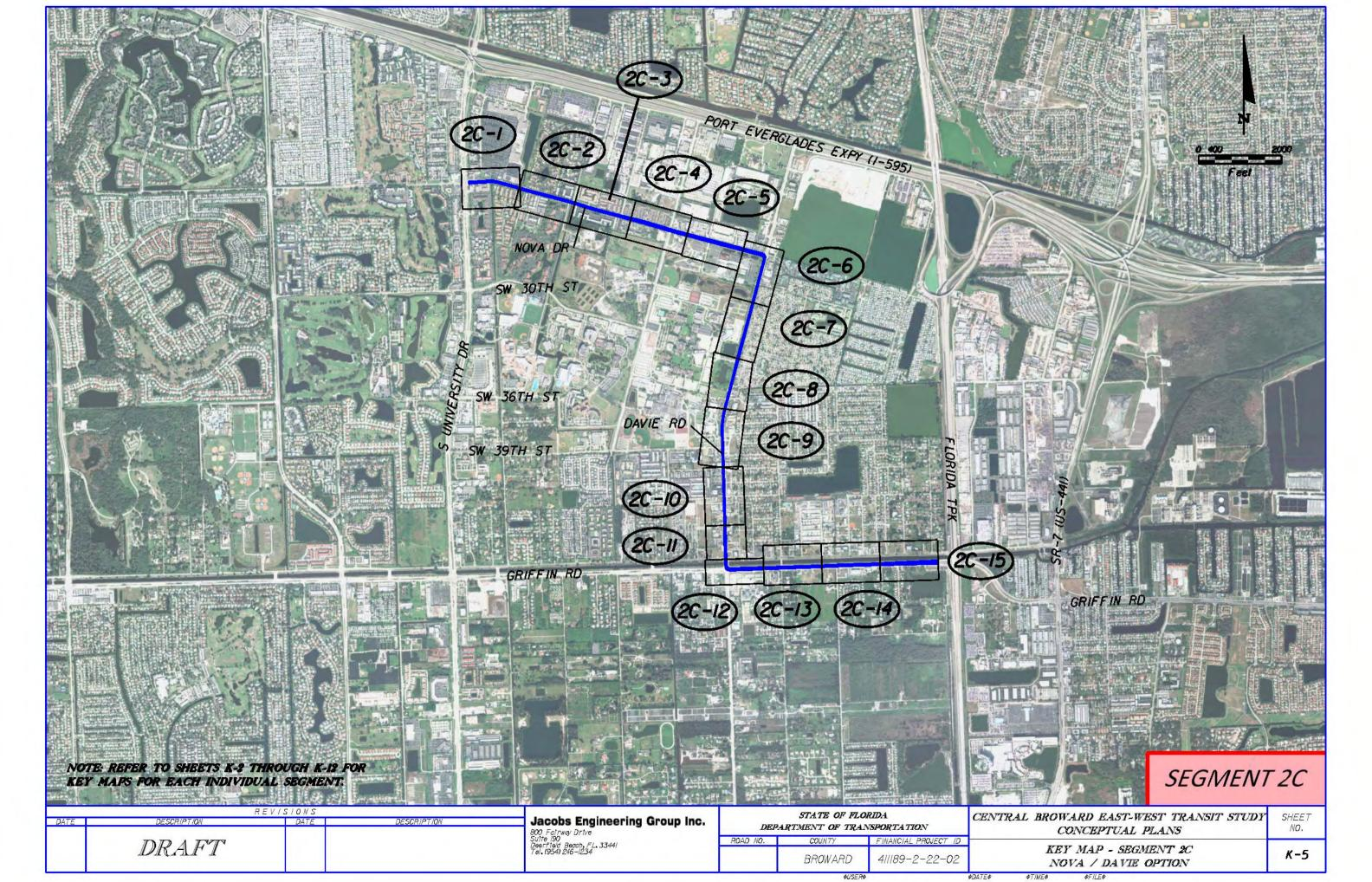
PENSACOLA

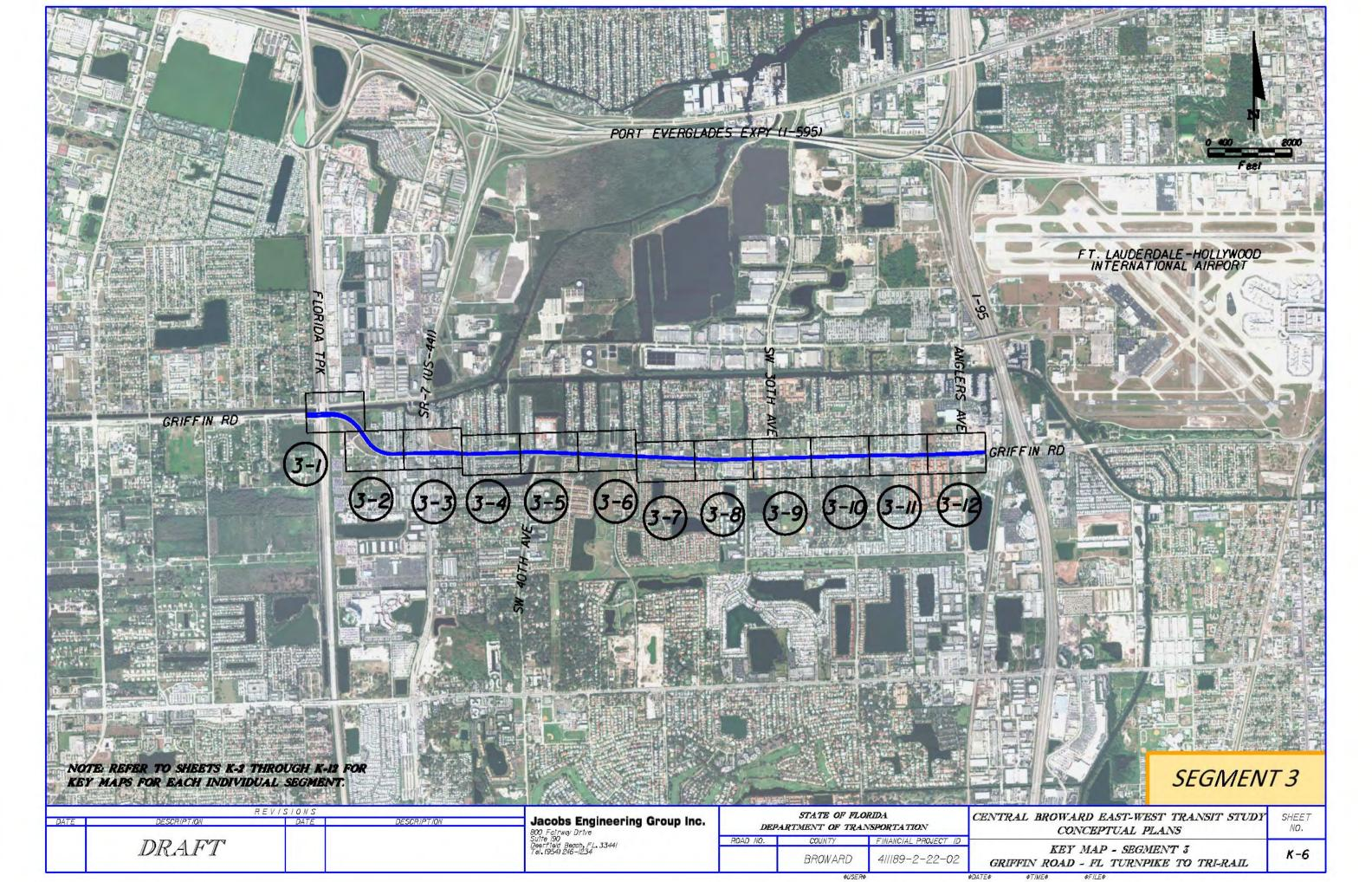


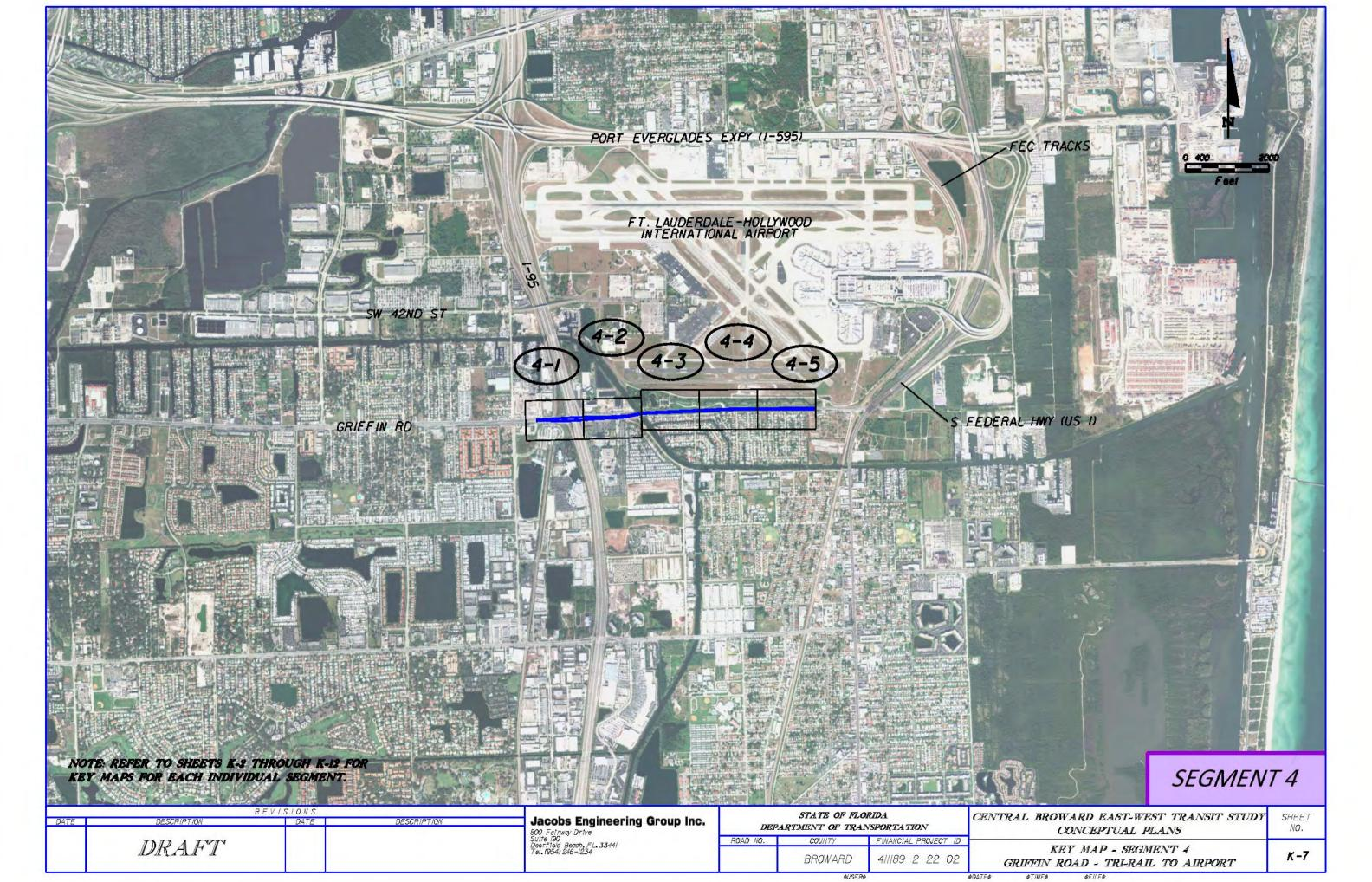


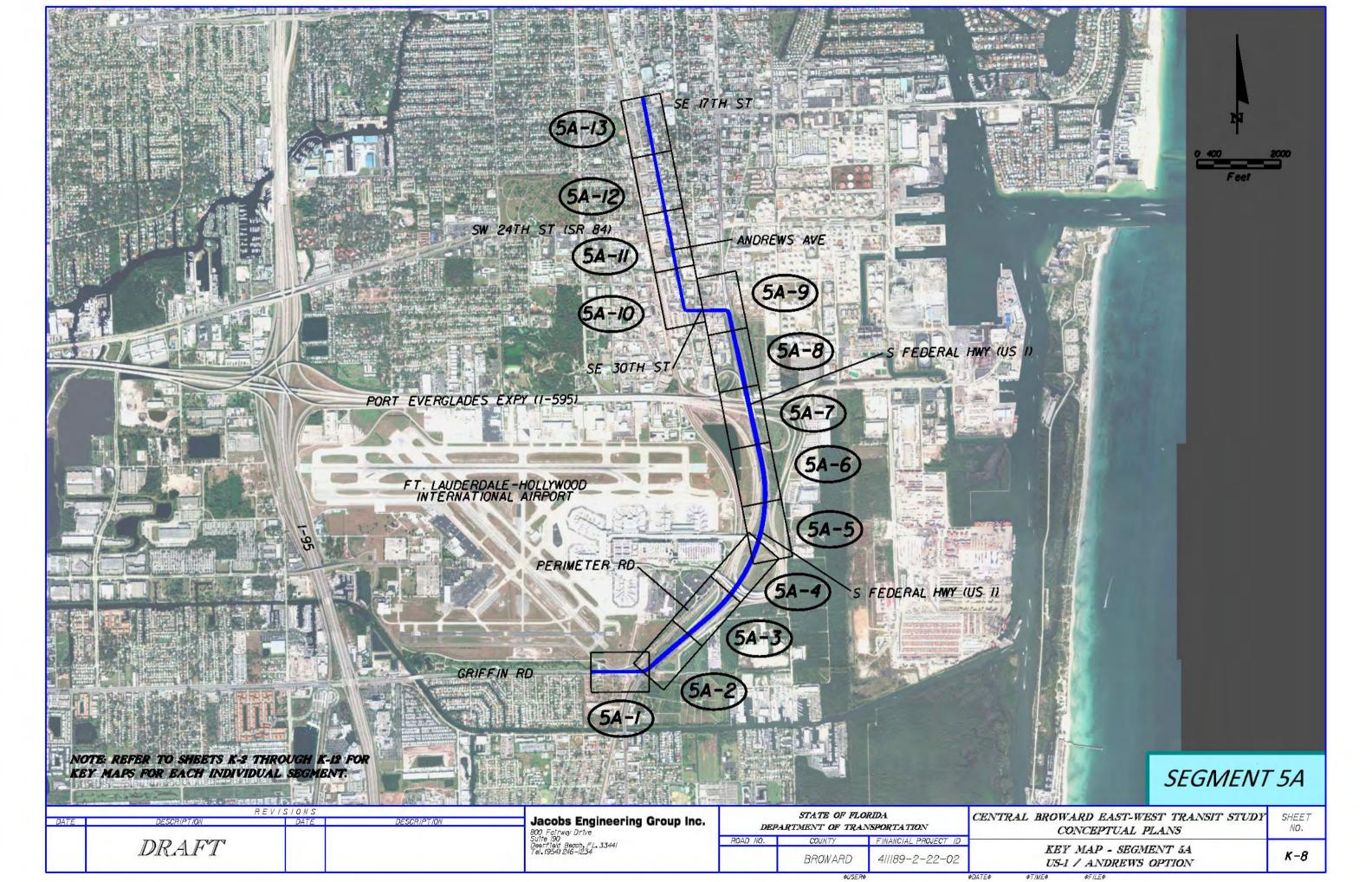


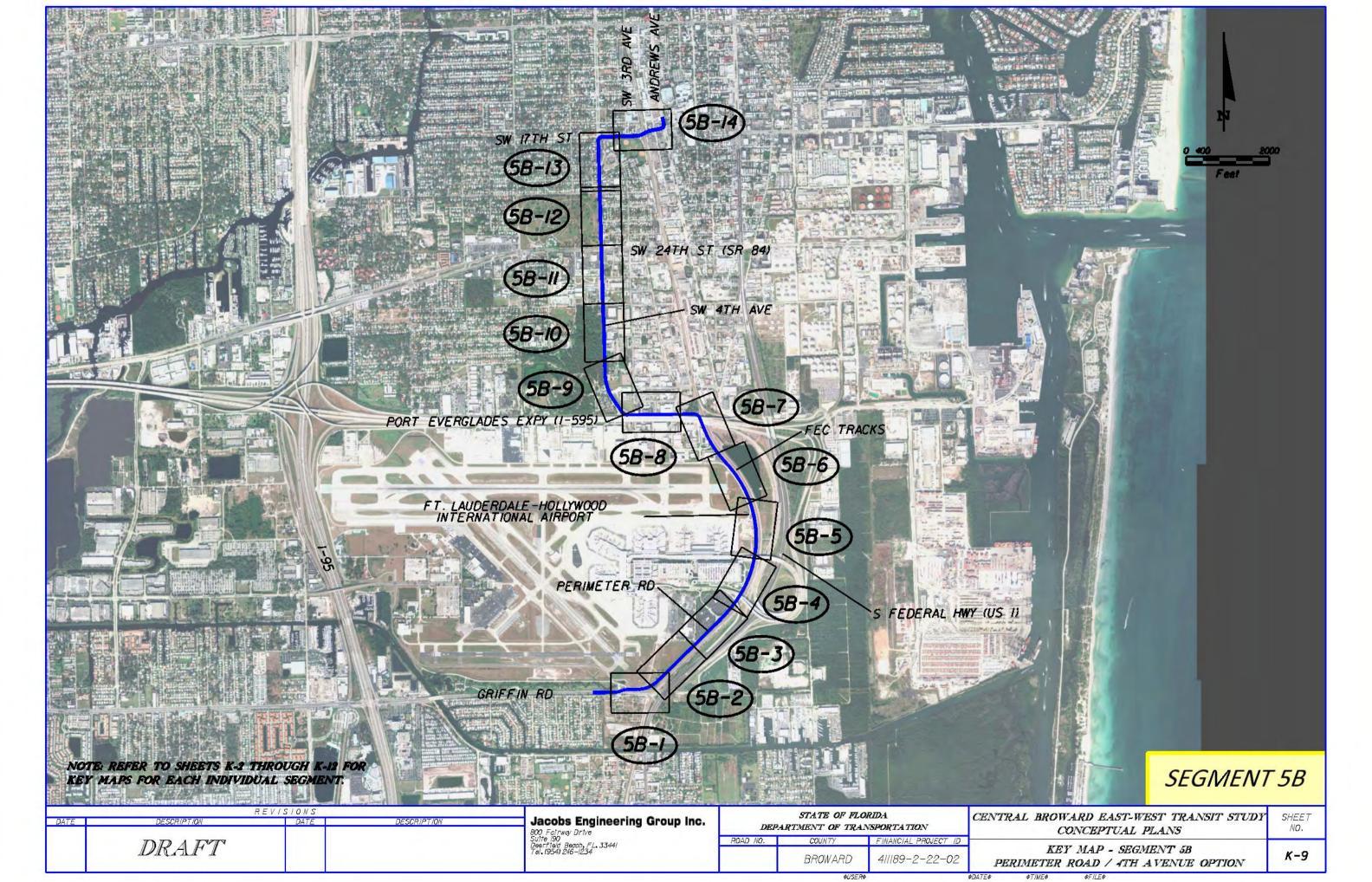


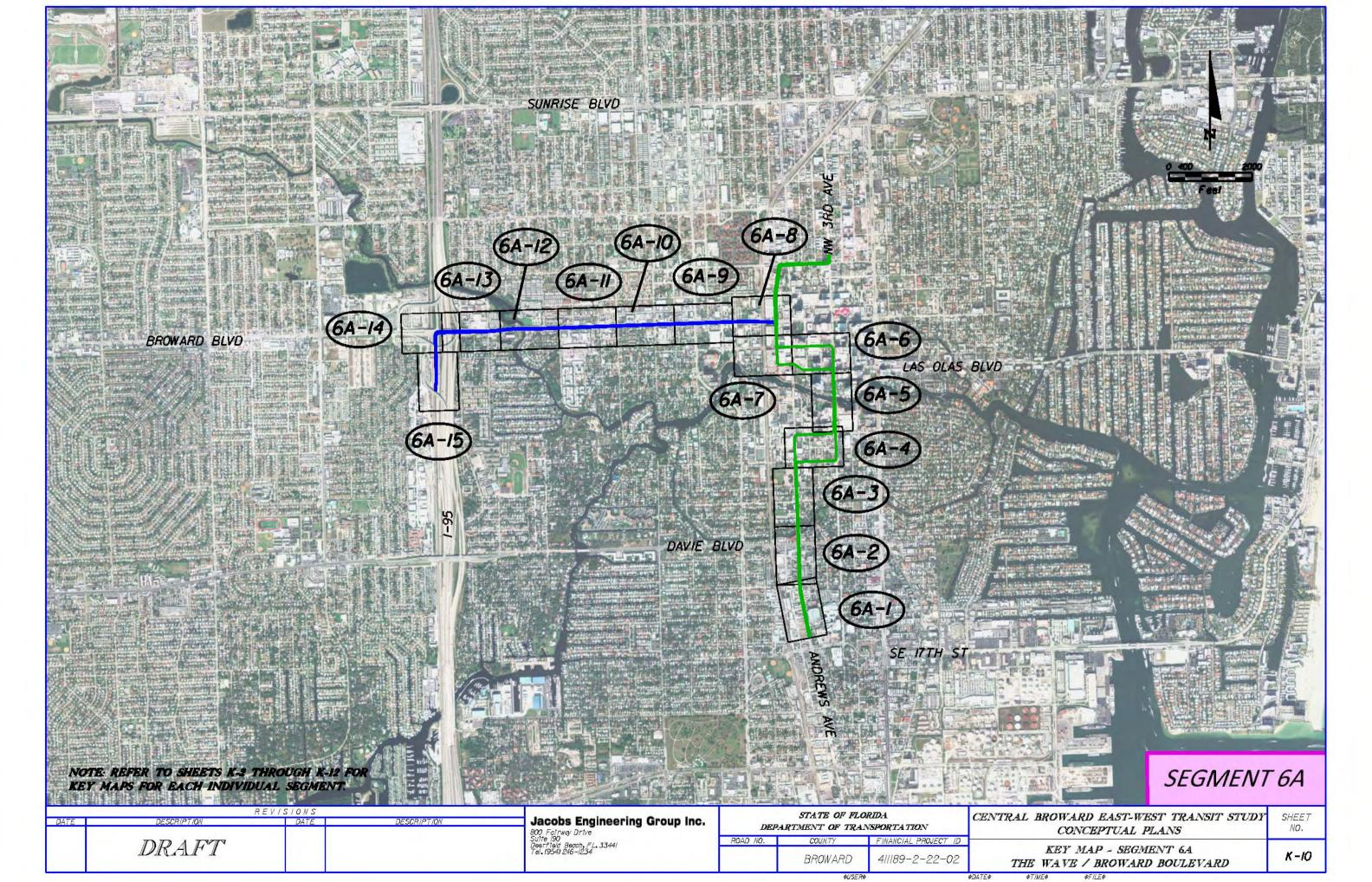


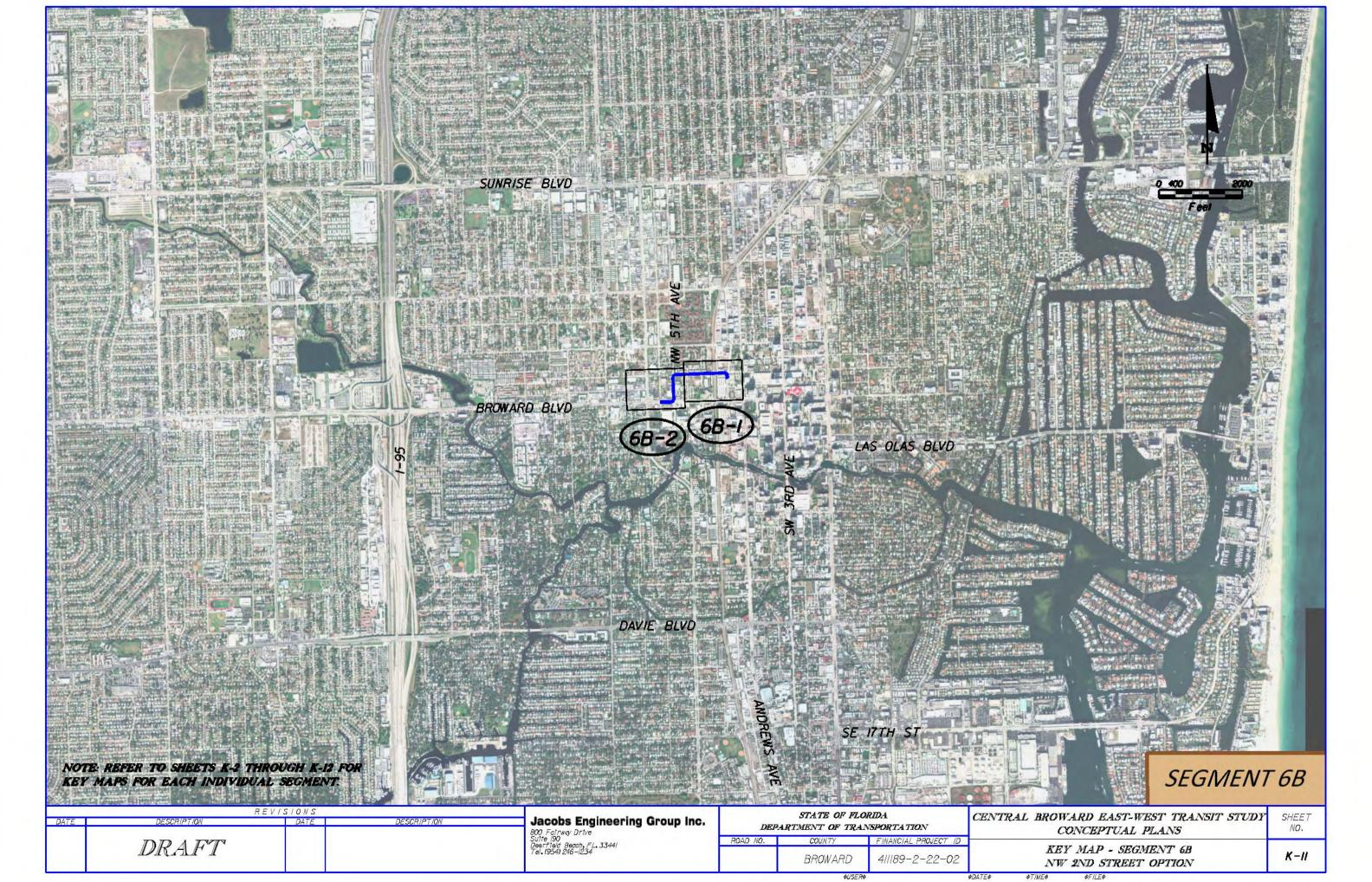


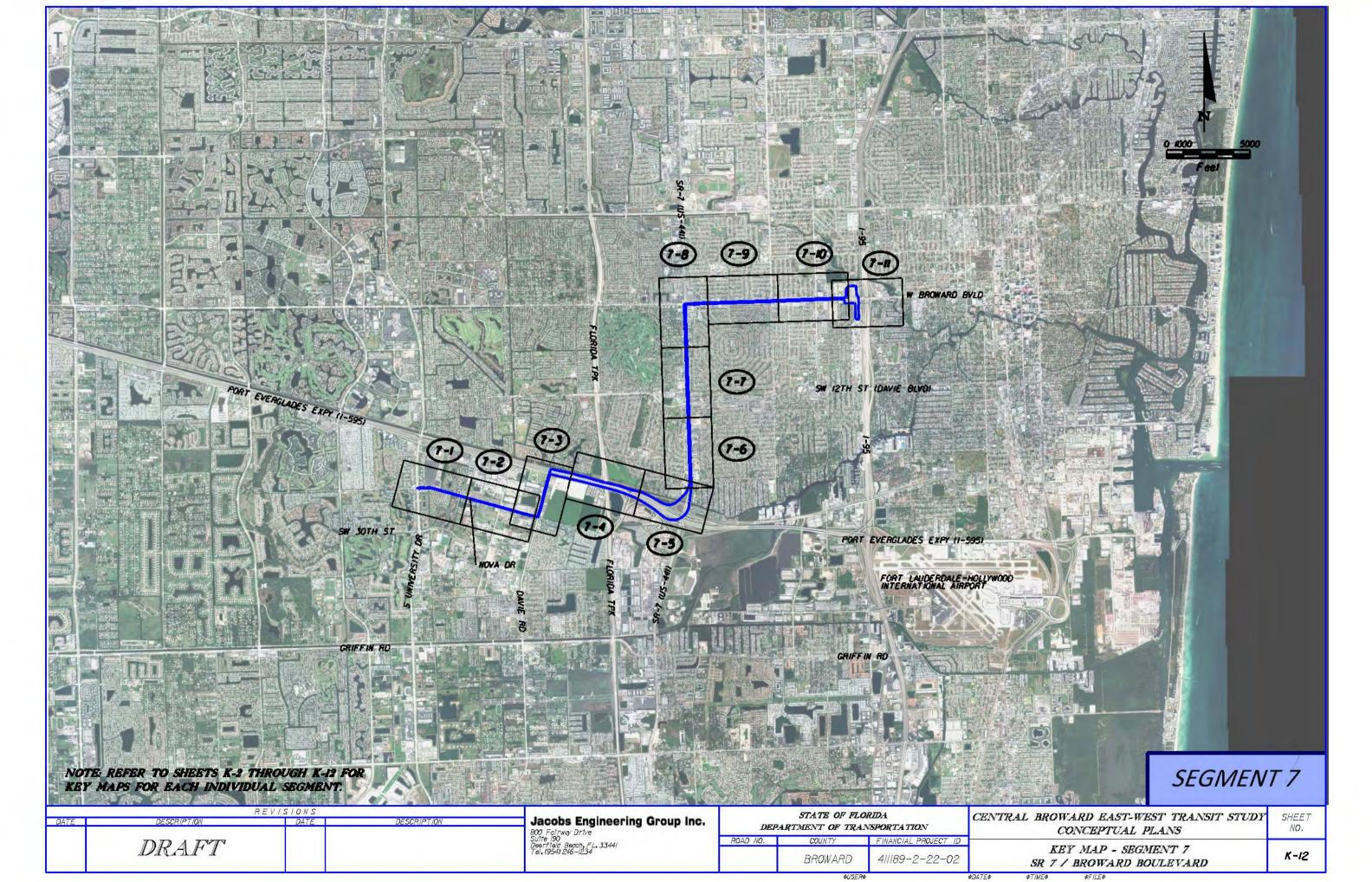


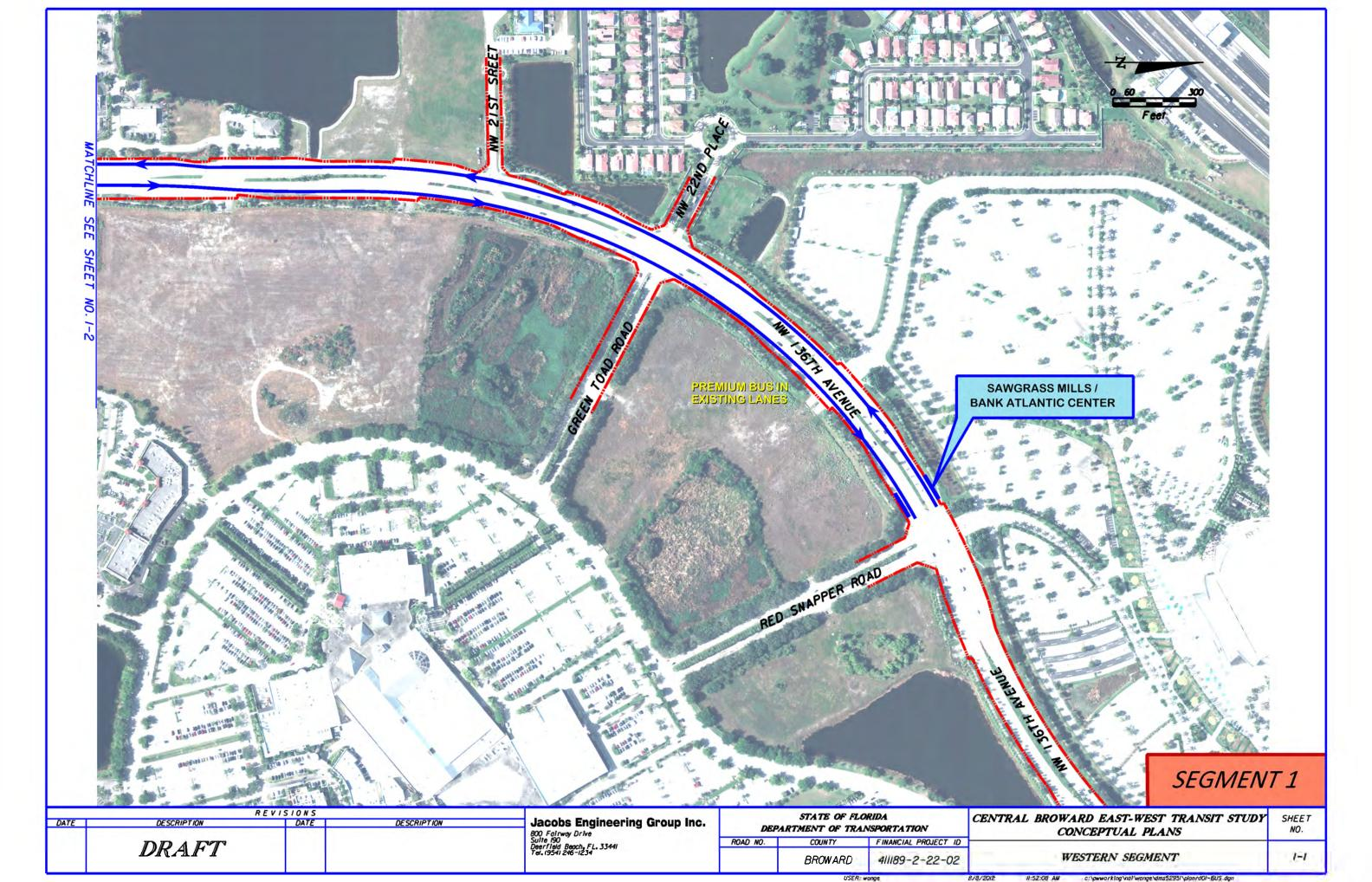


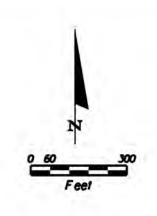


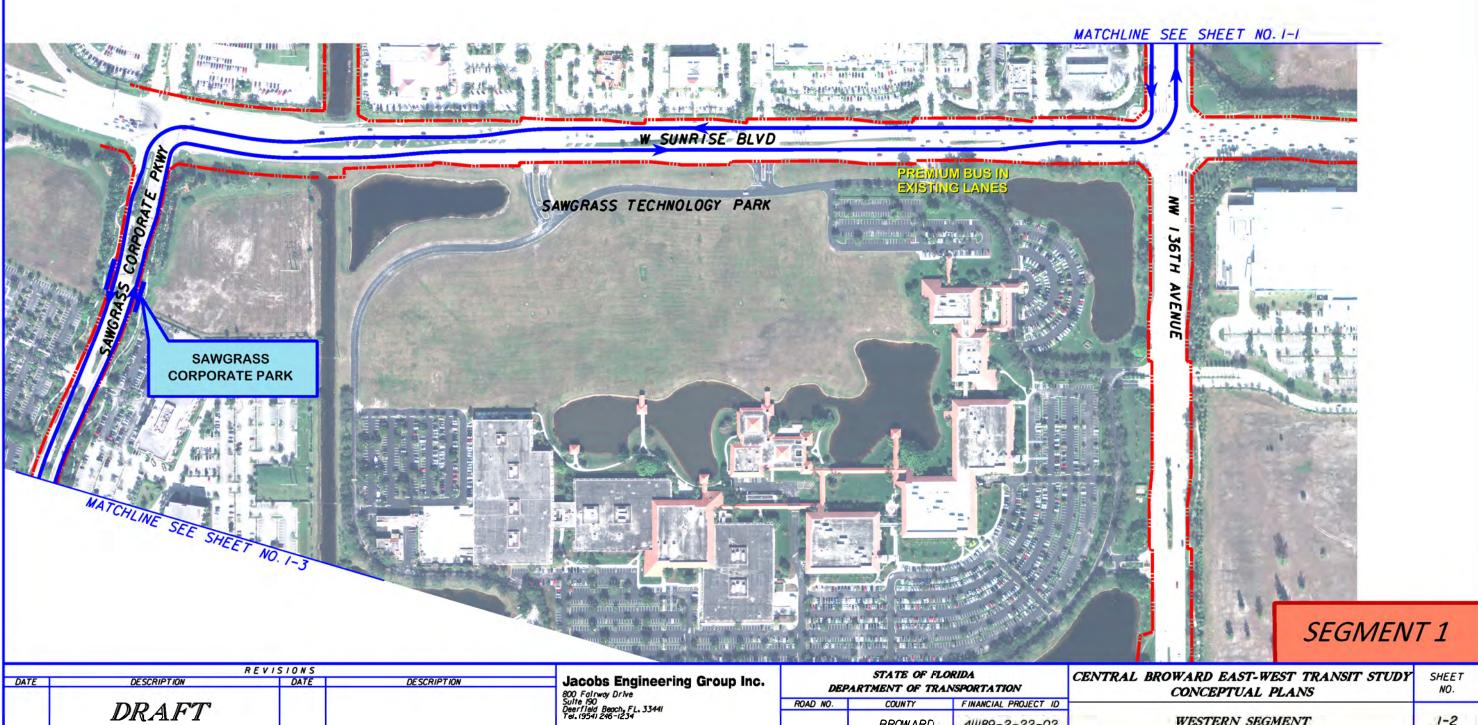












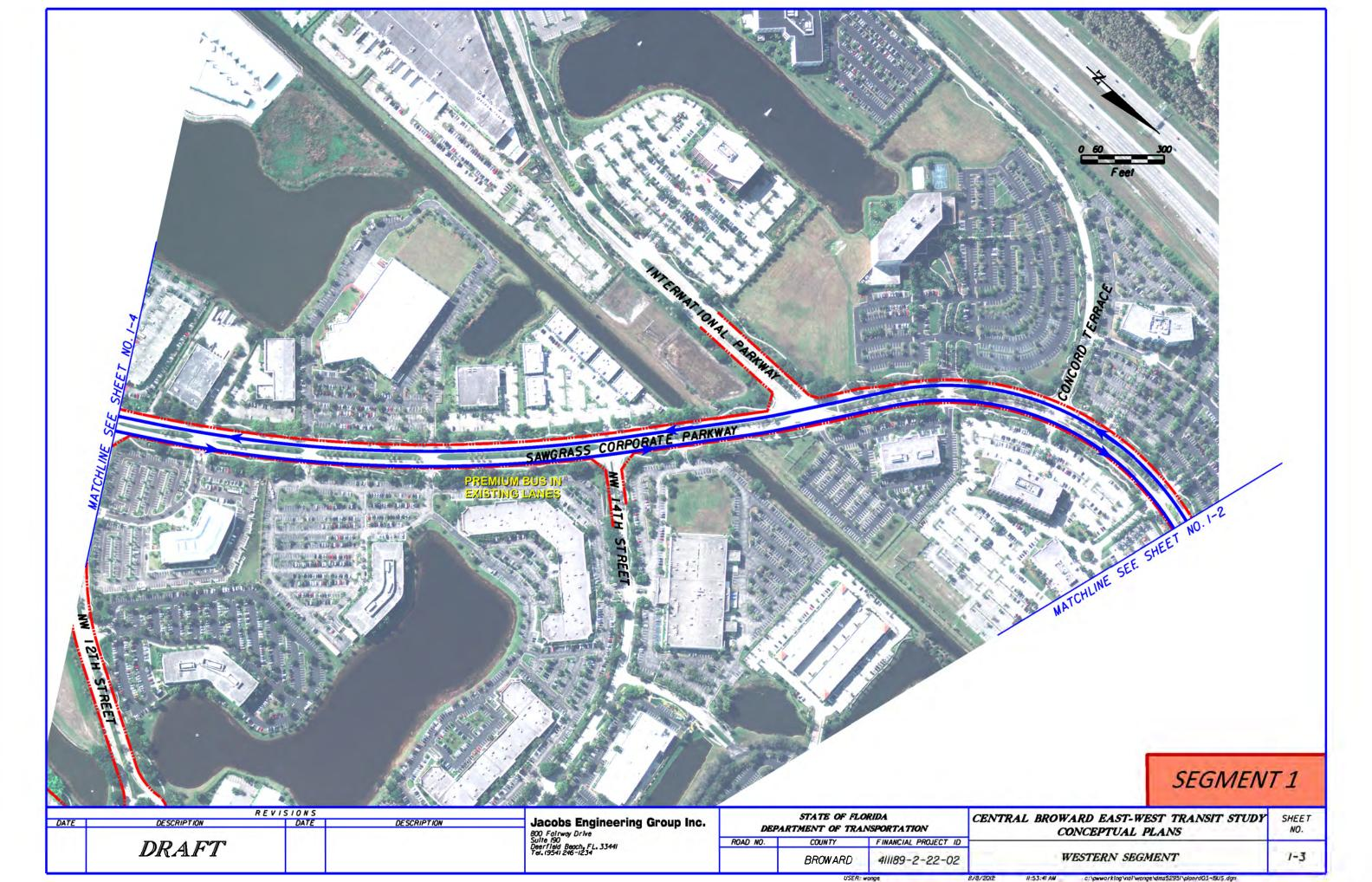
DRAFT

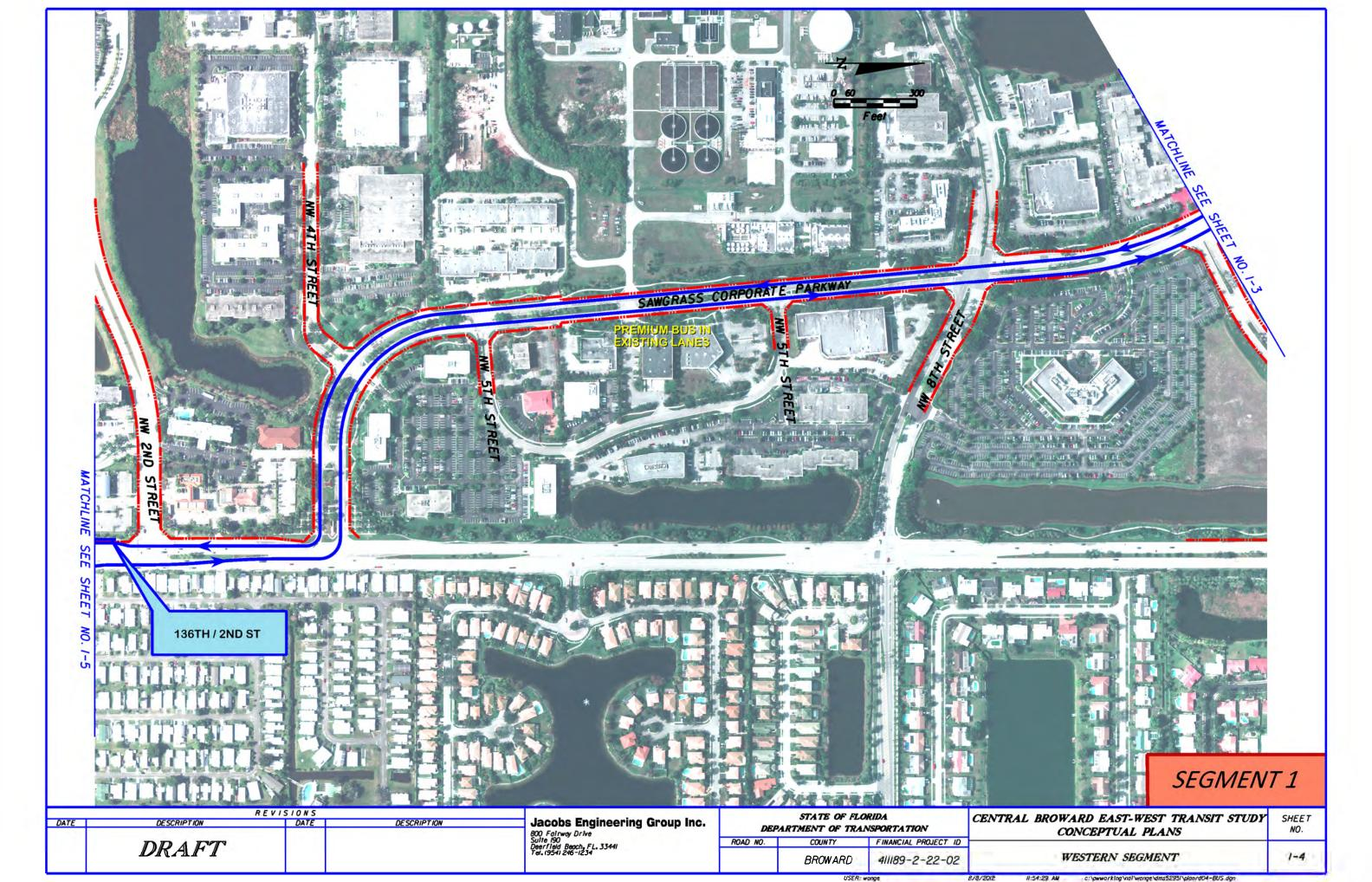
COUNTY

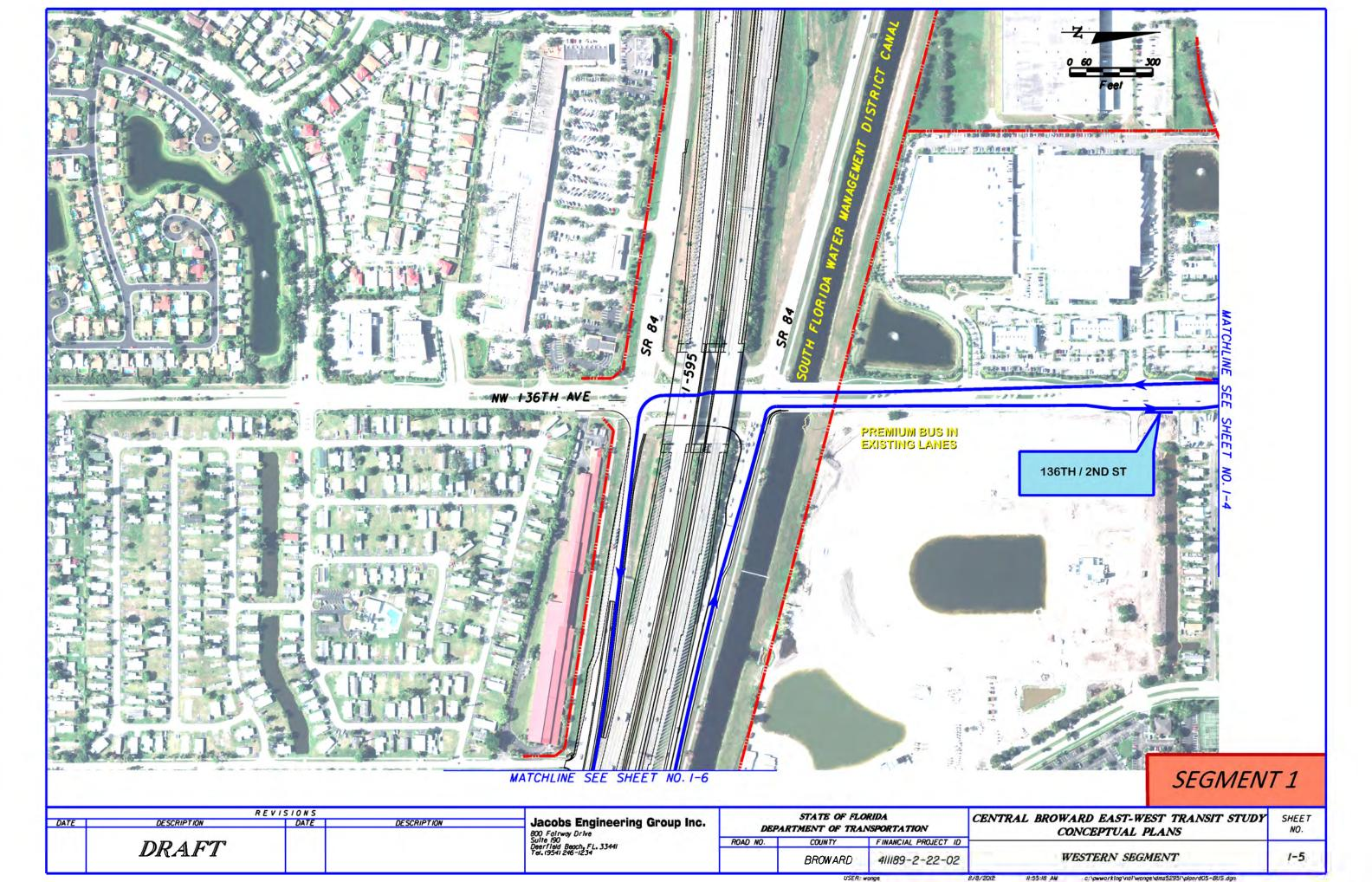
BROWARD

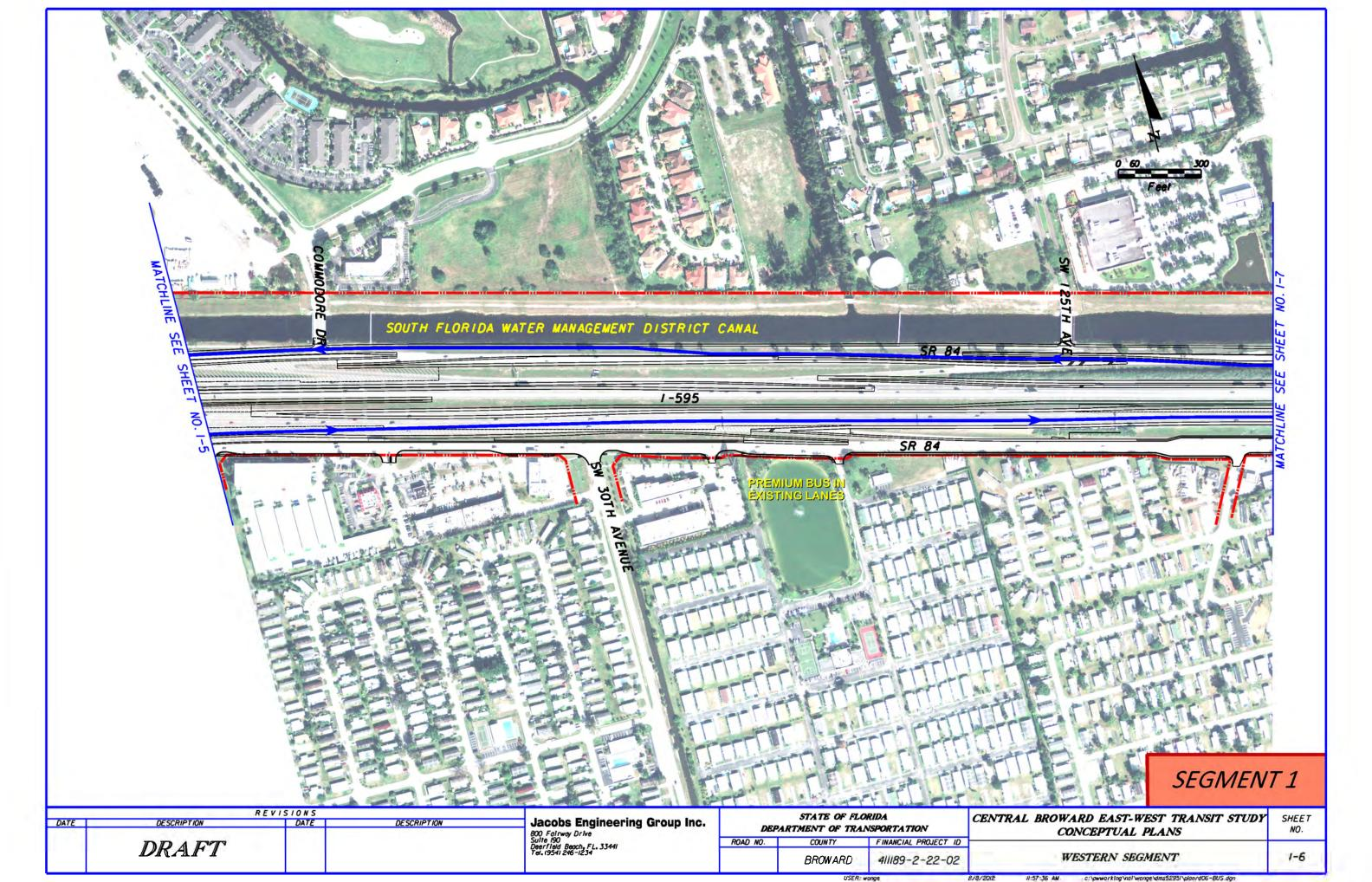
ROAD NO.

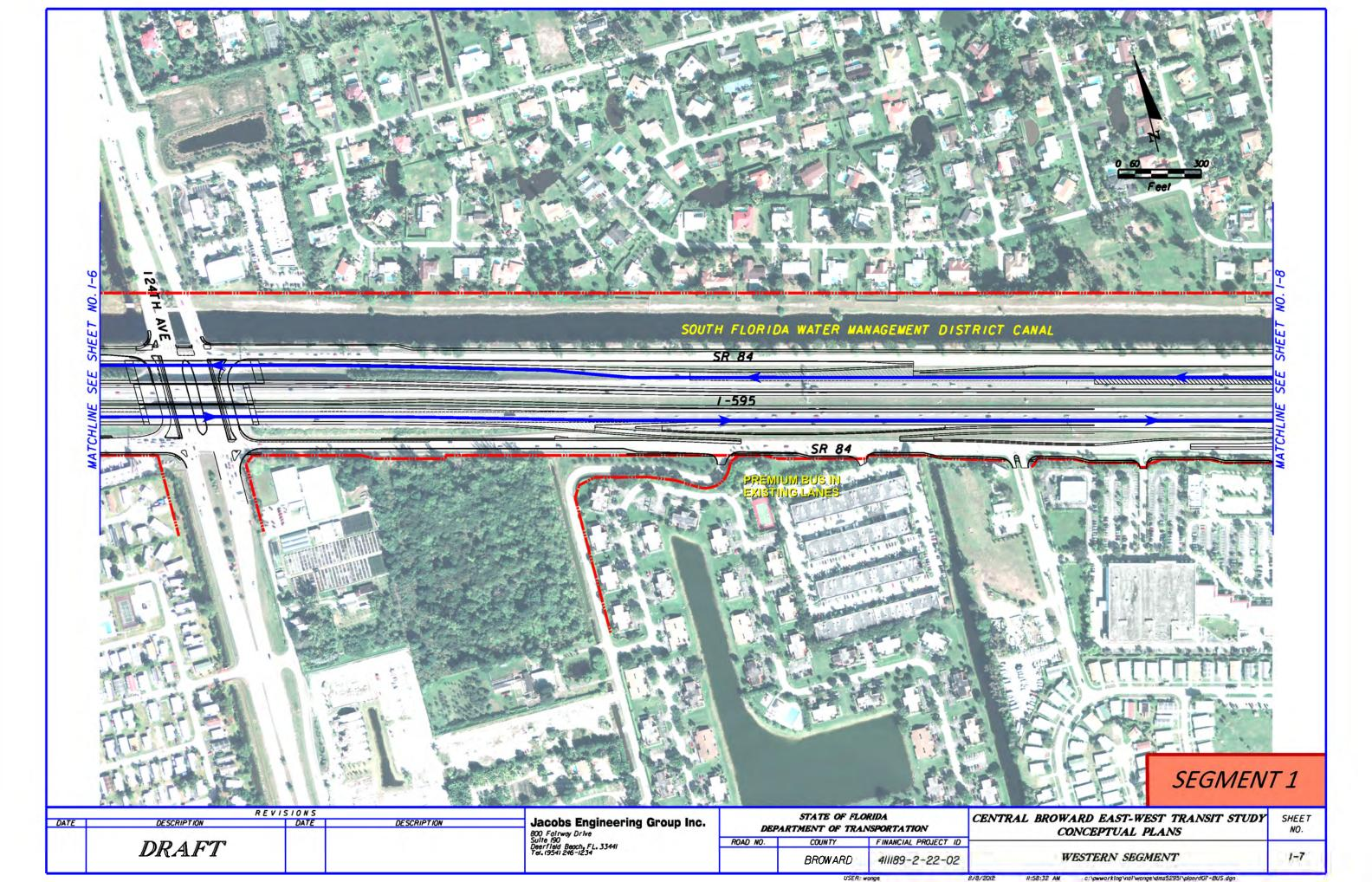
1-2

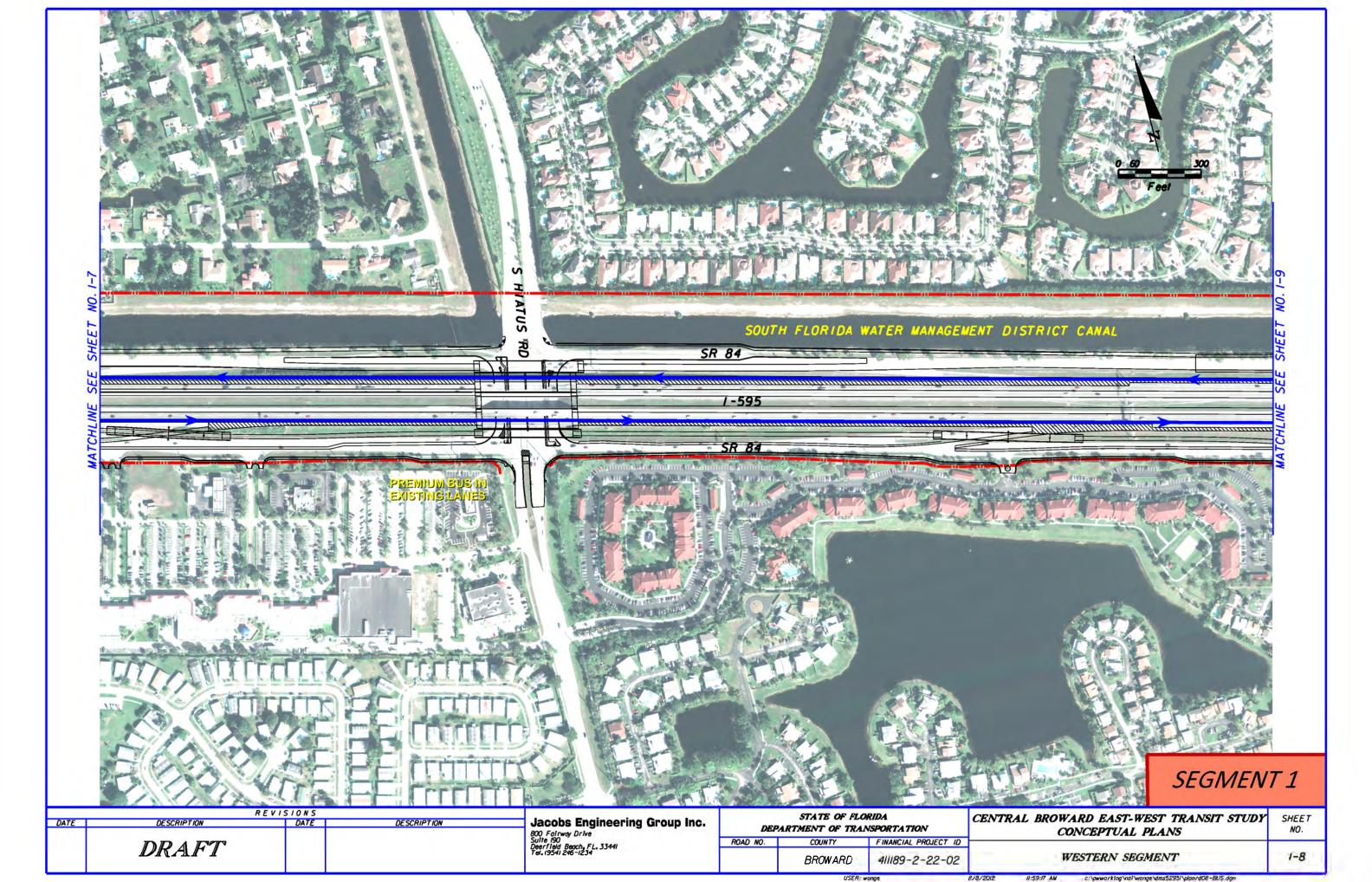


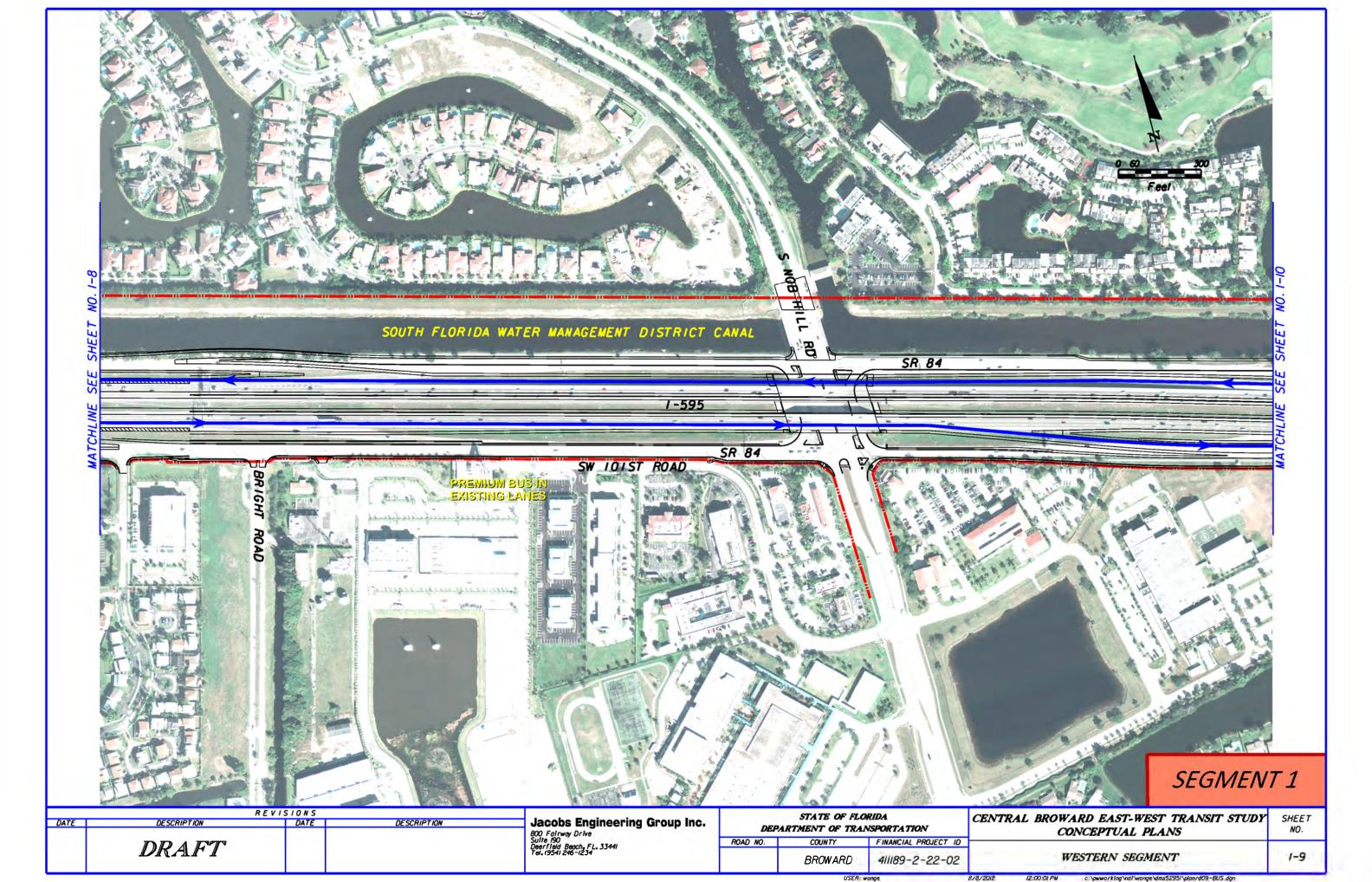


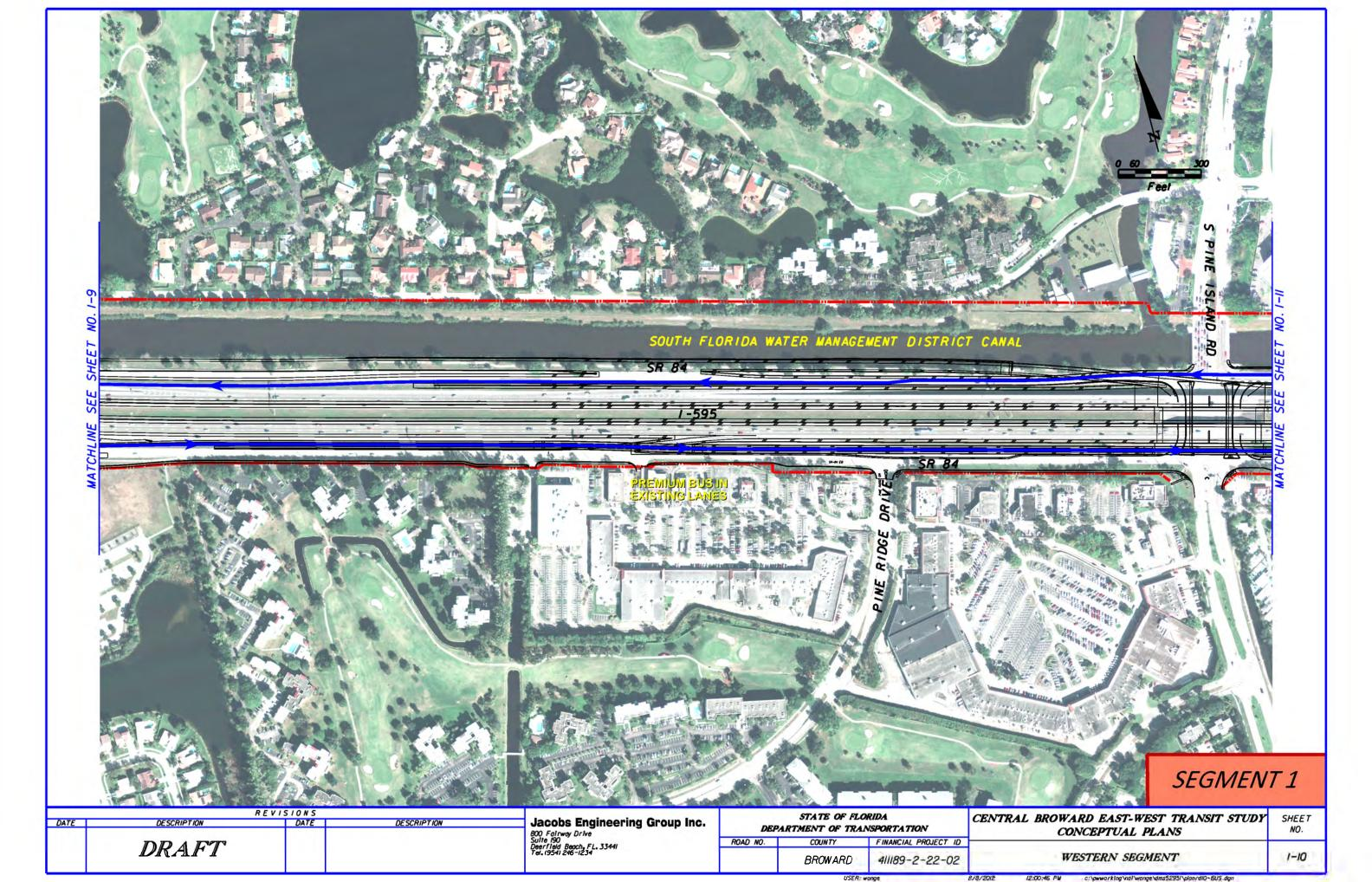


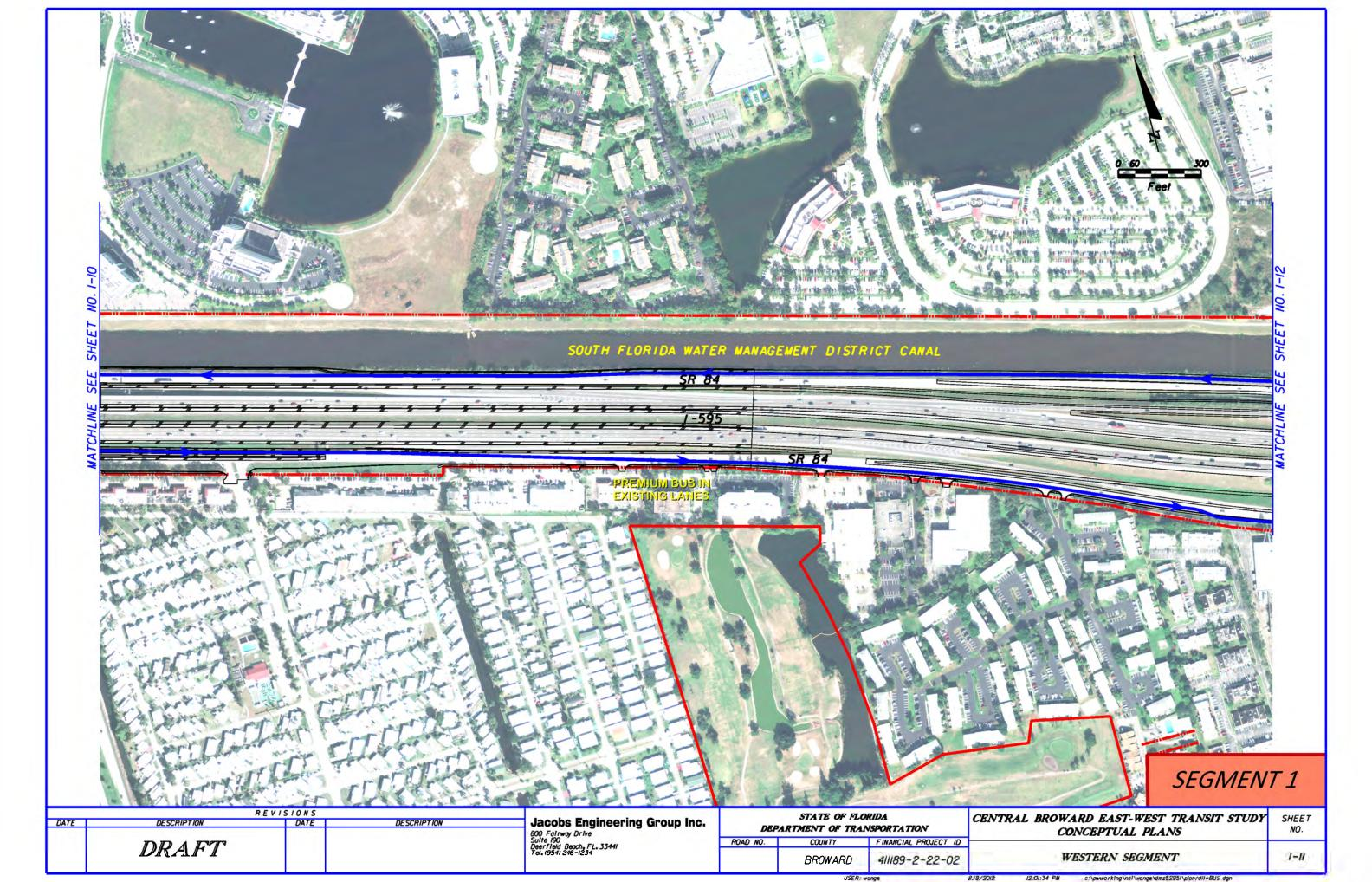


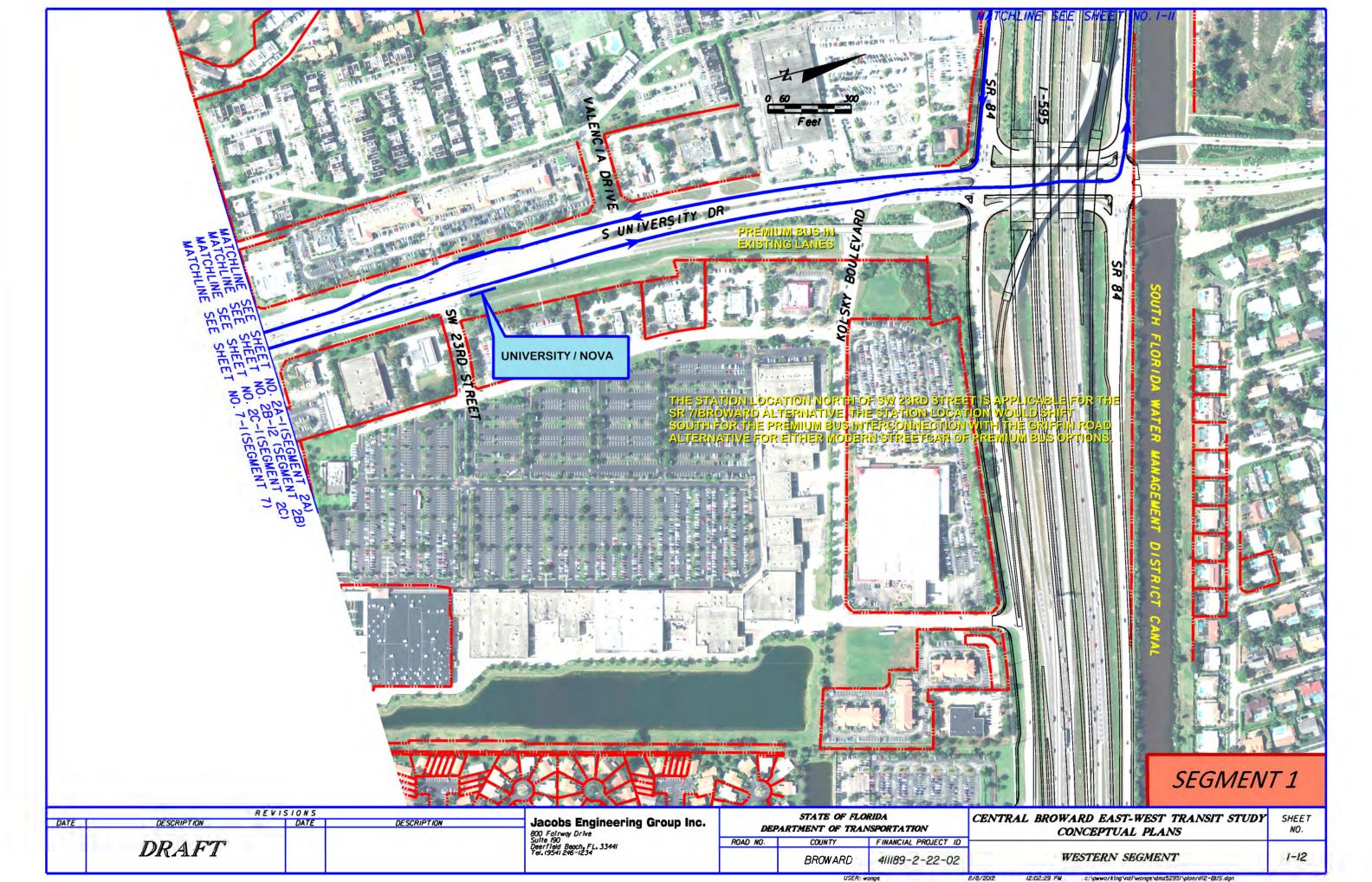


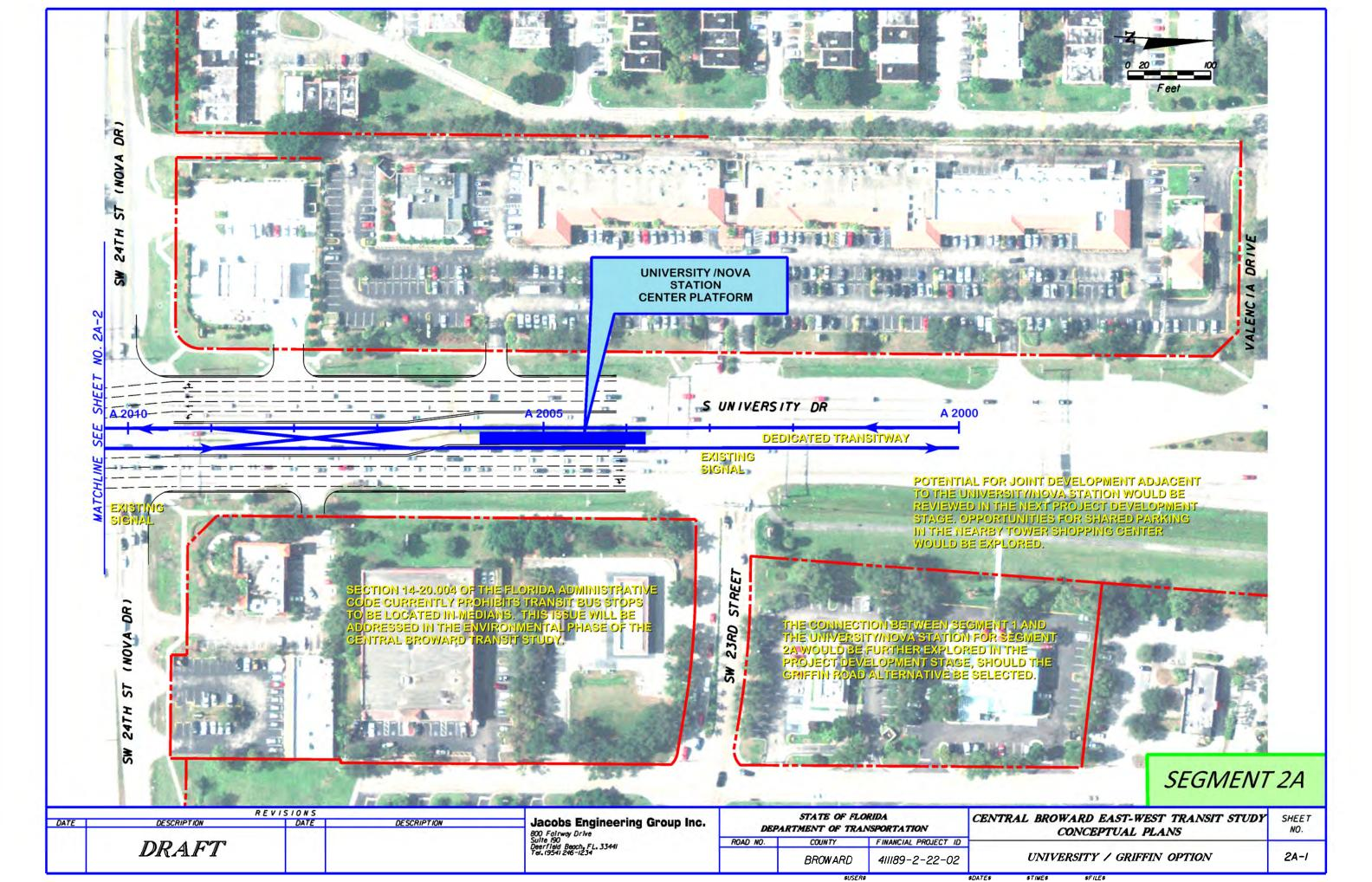


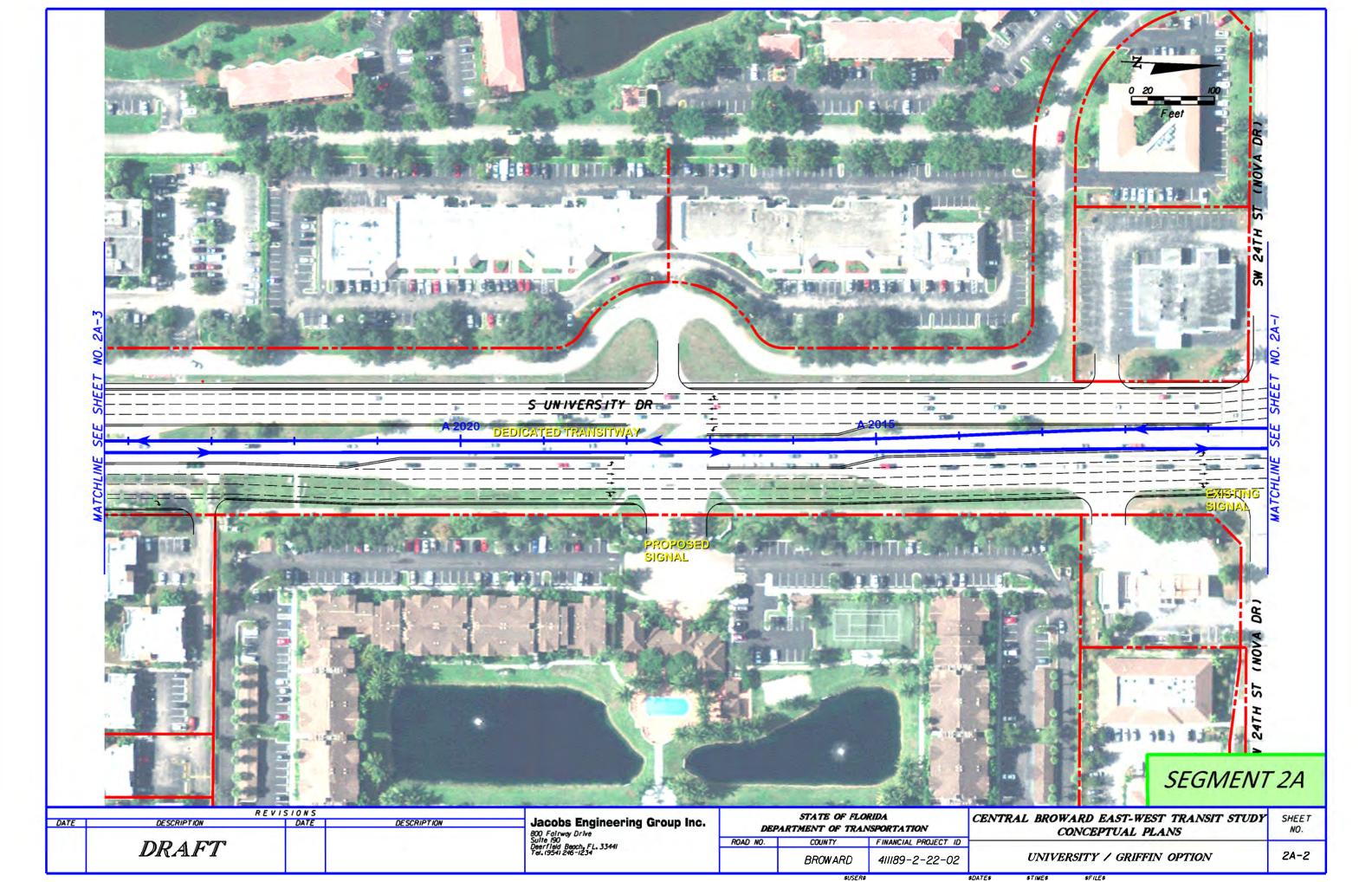


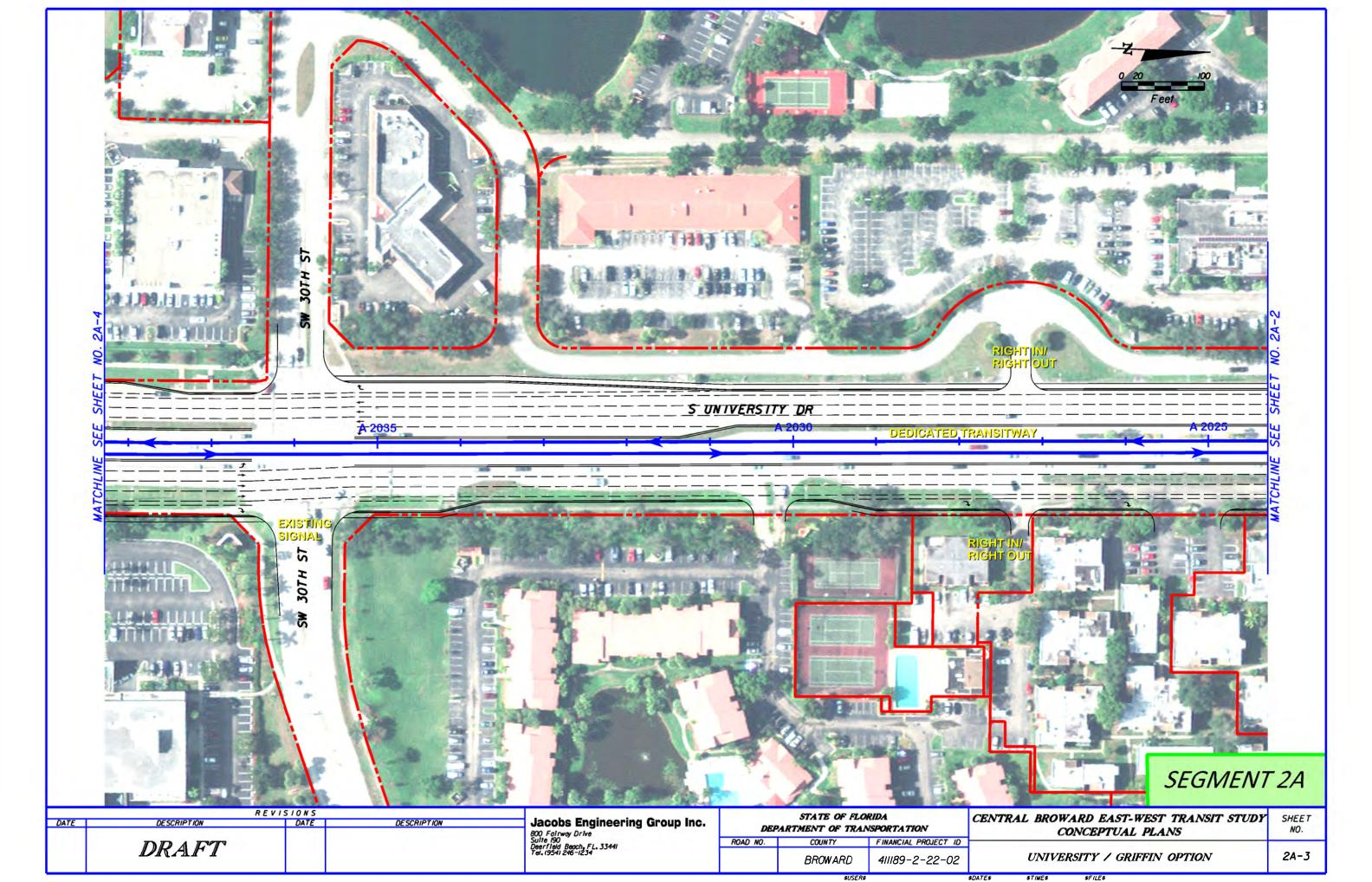


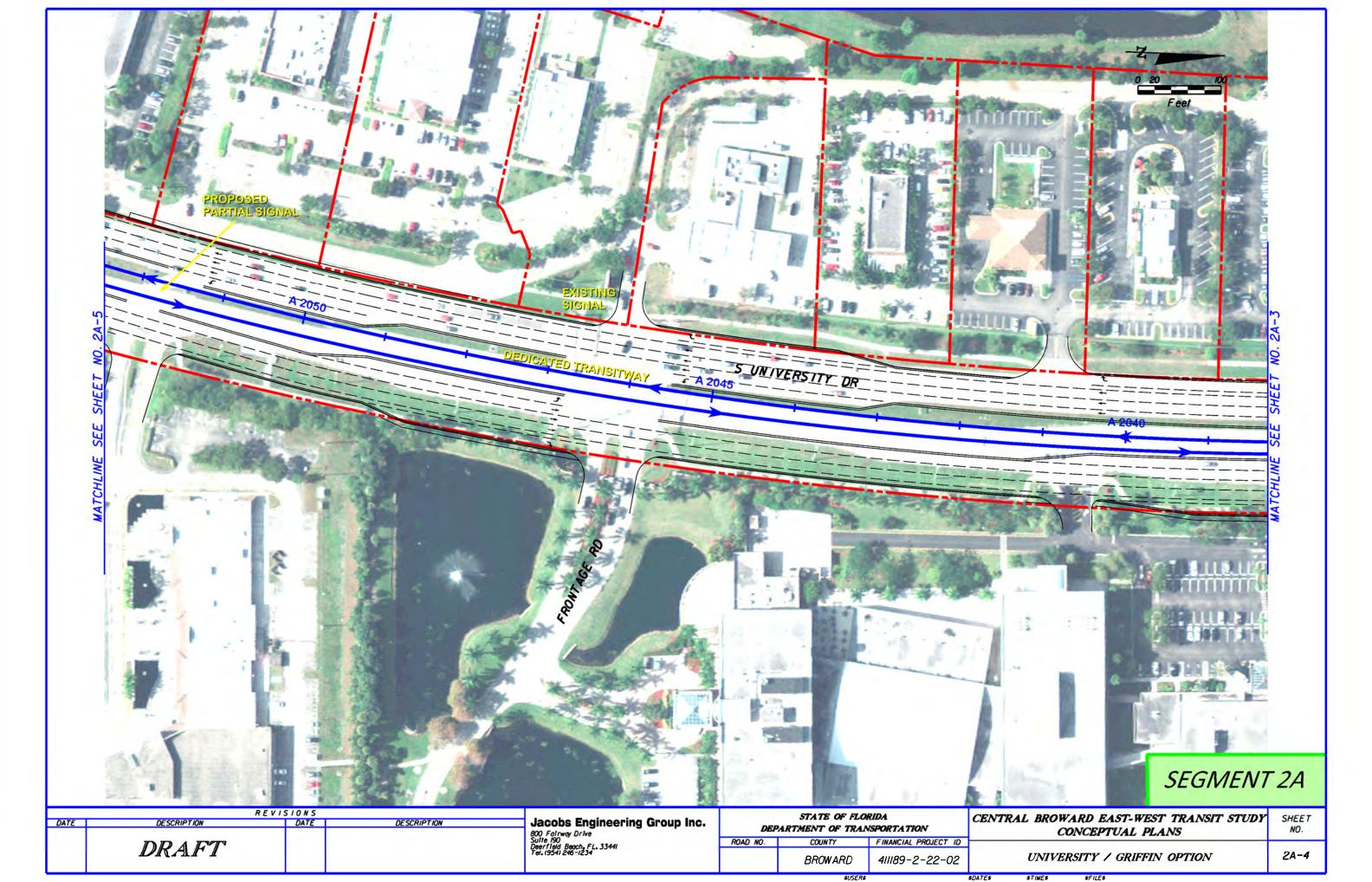


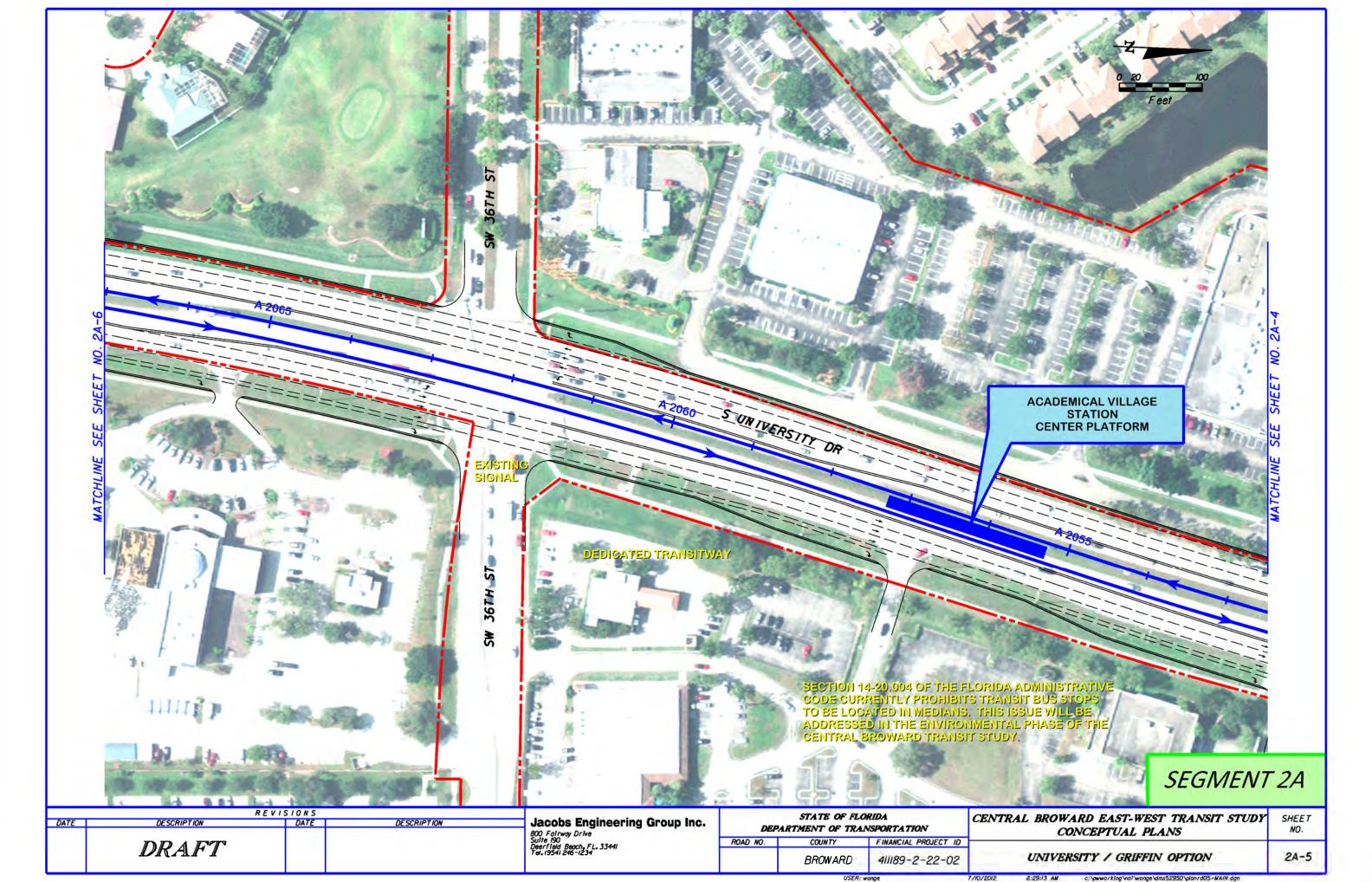


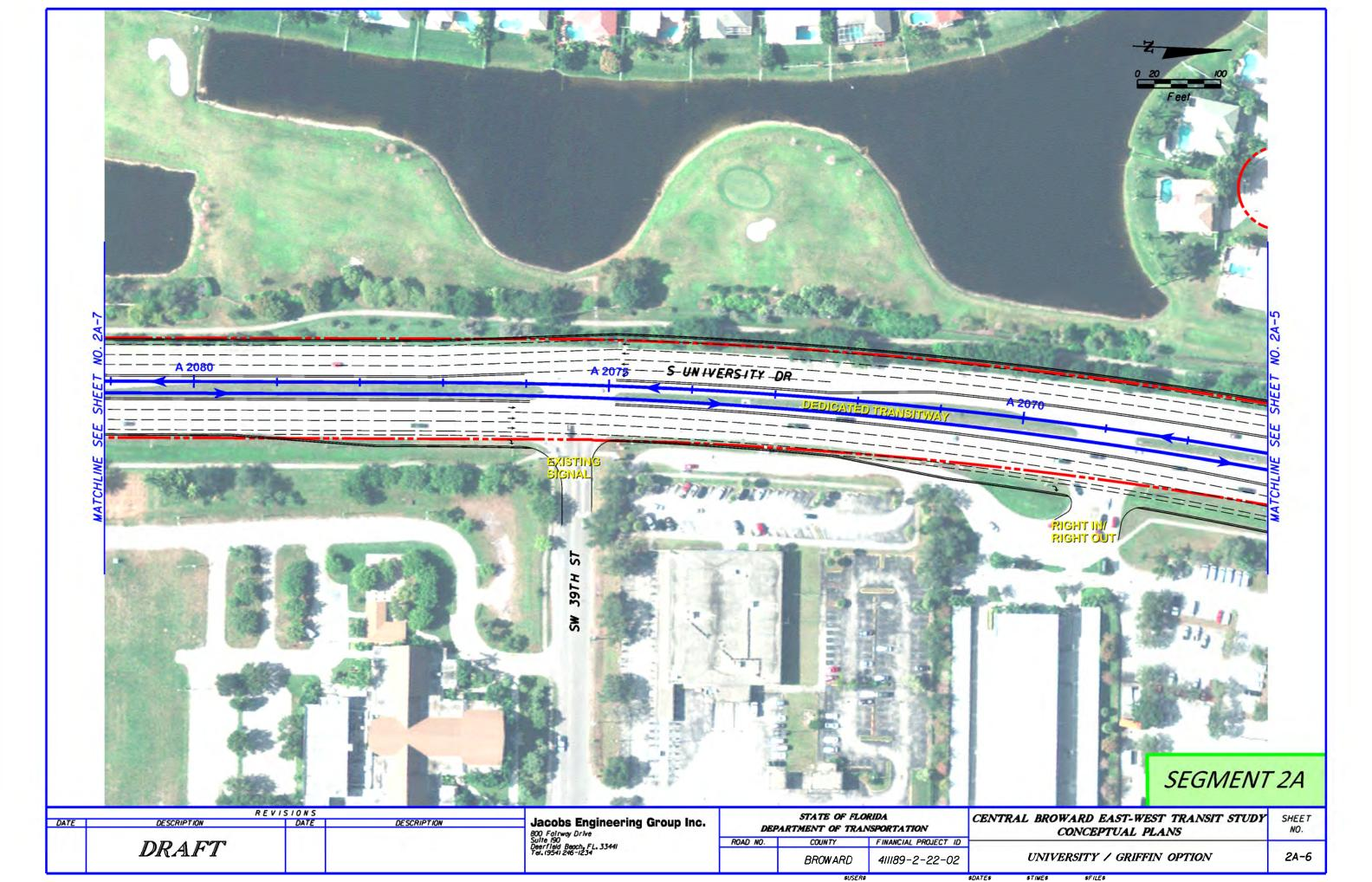


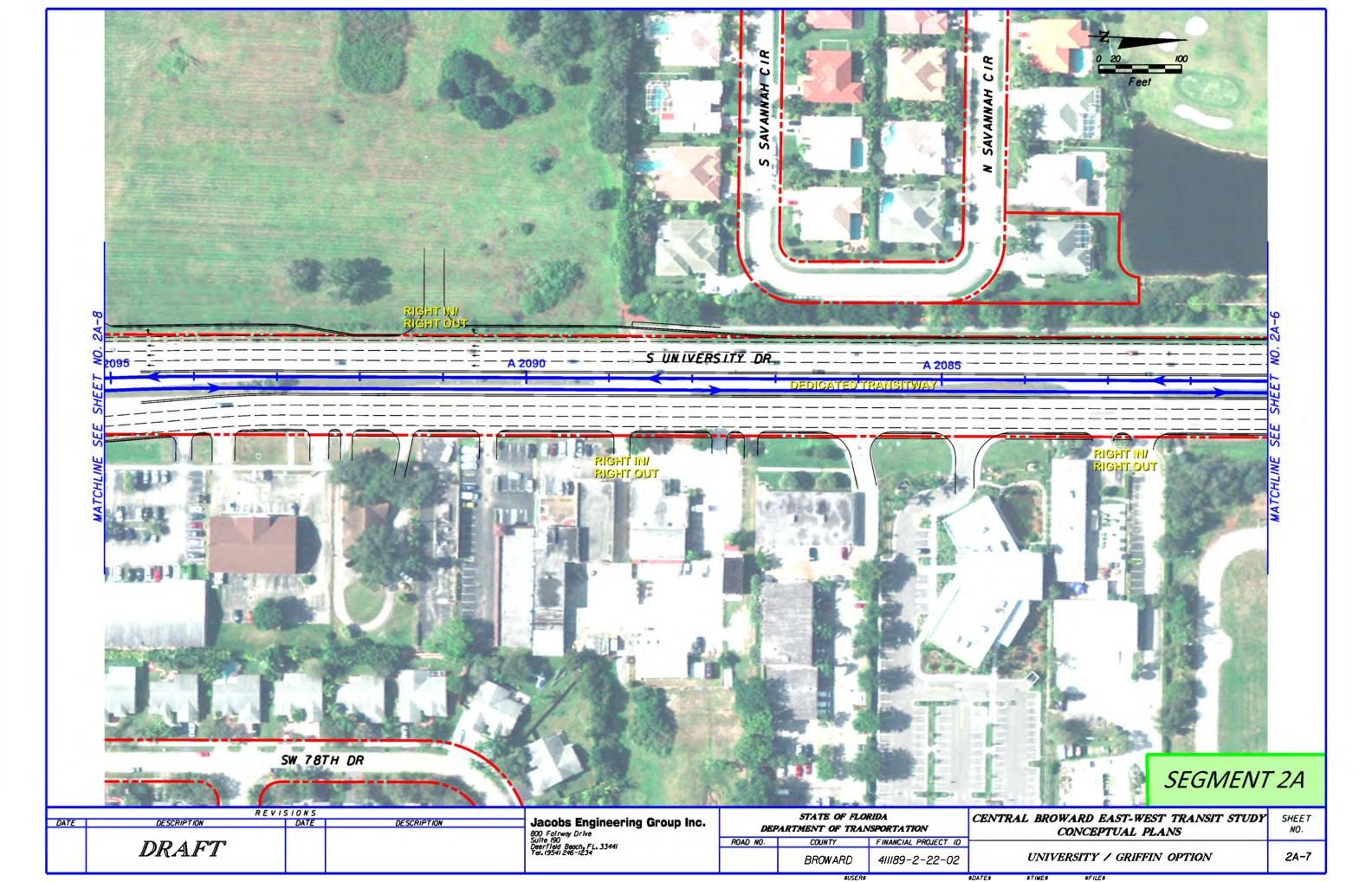


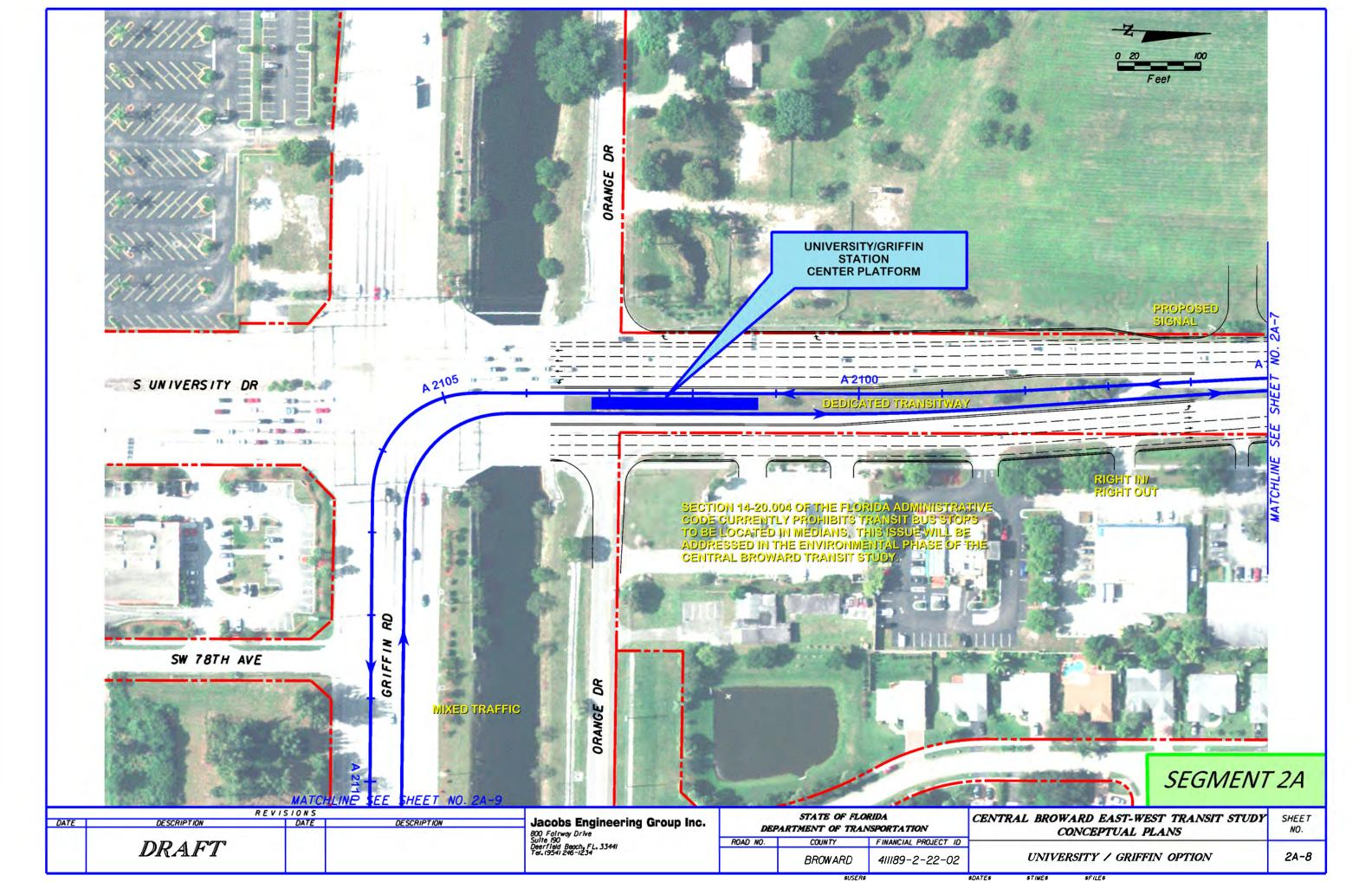


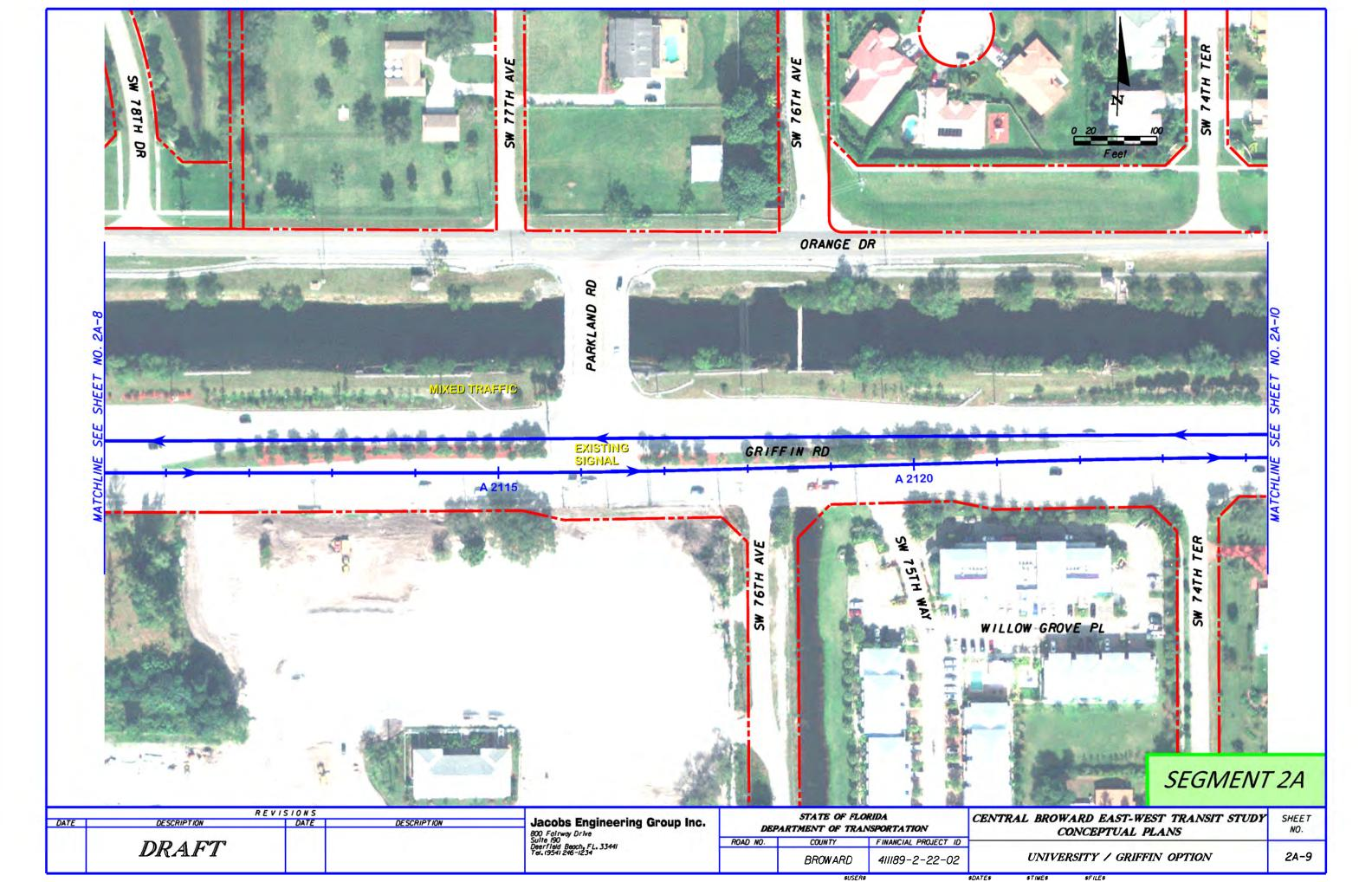


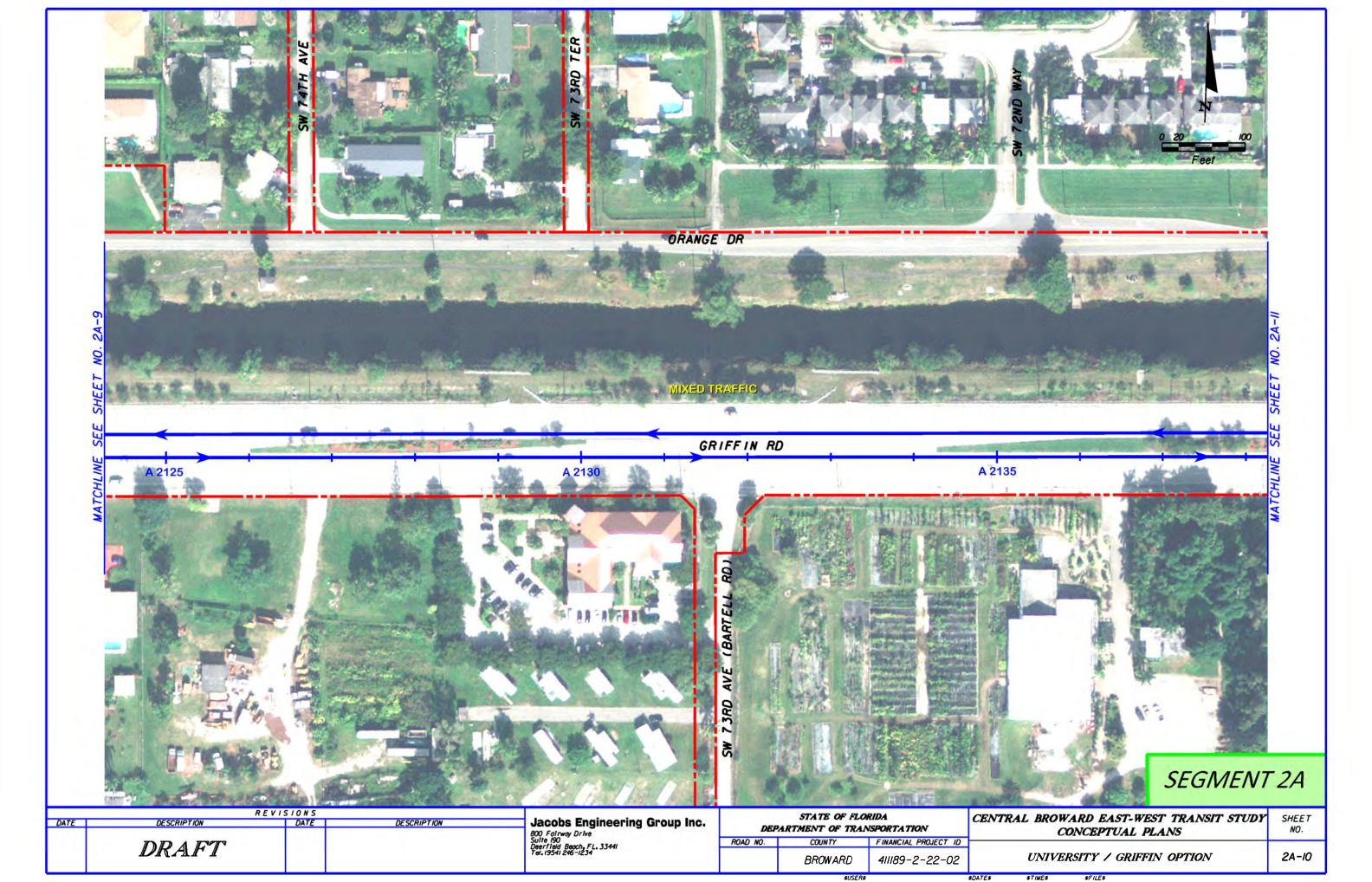


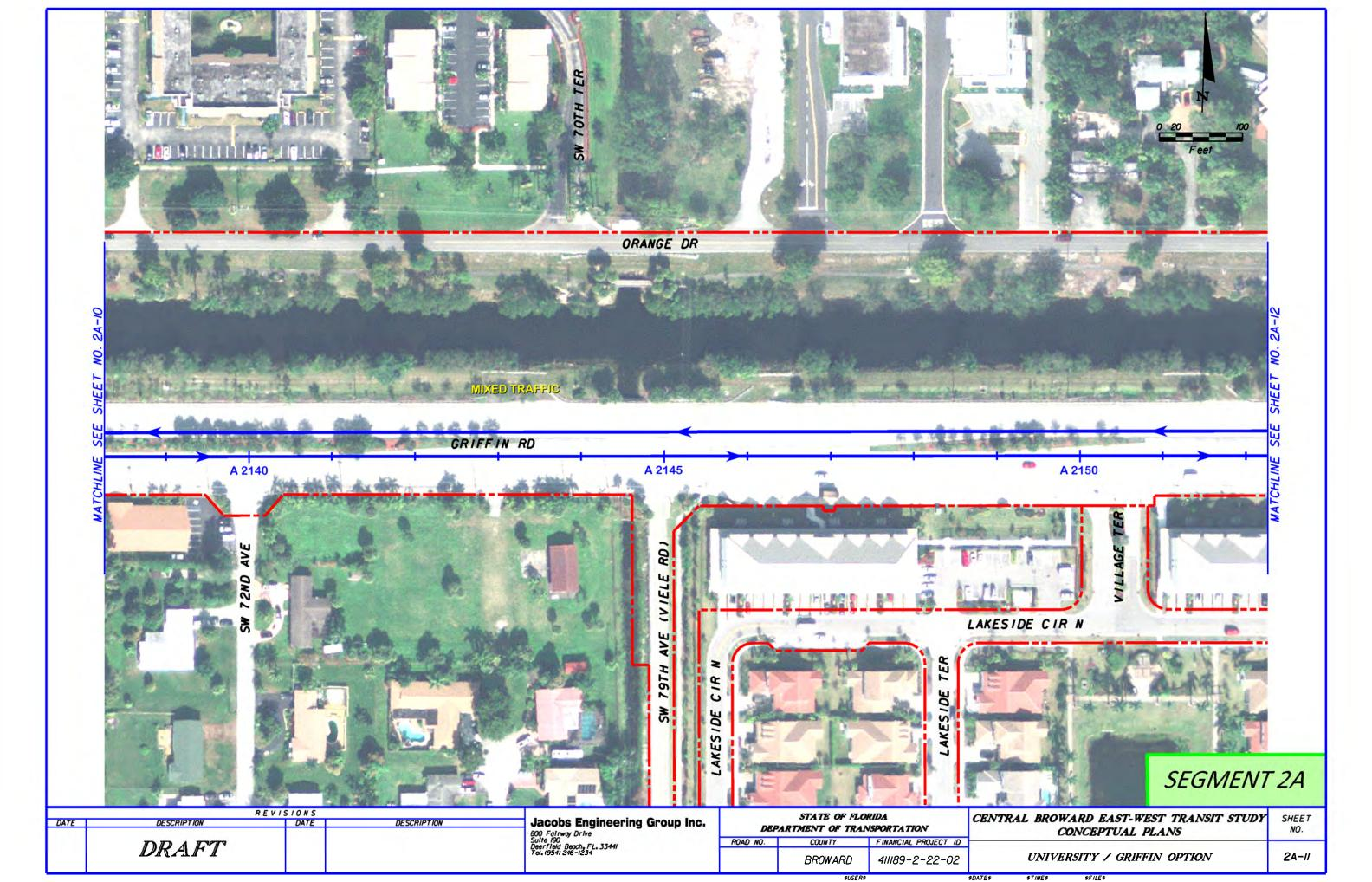


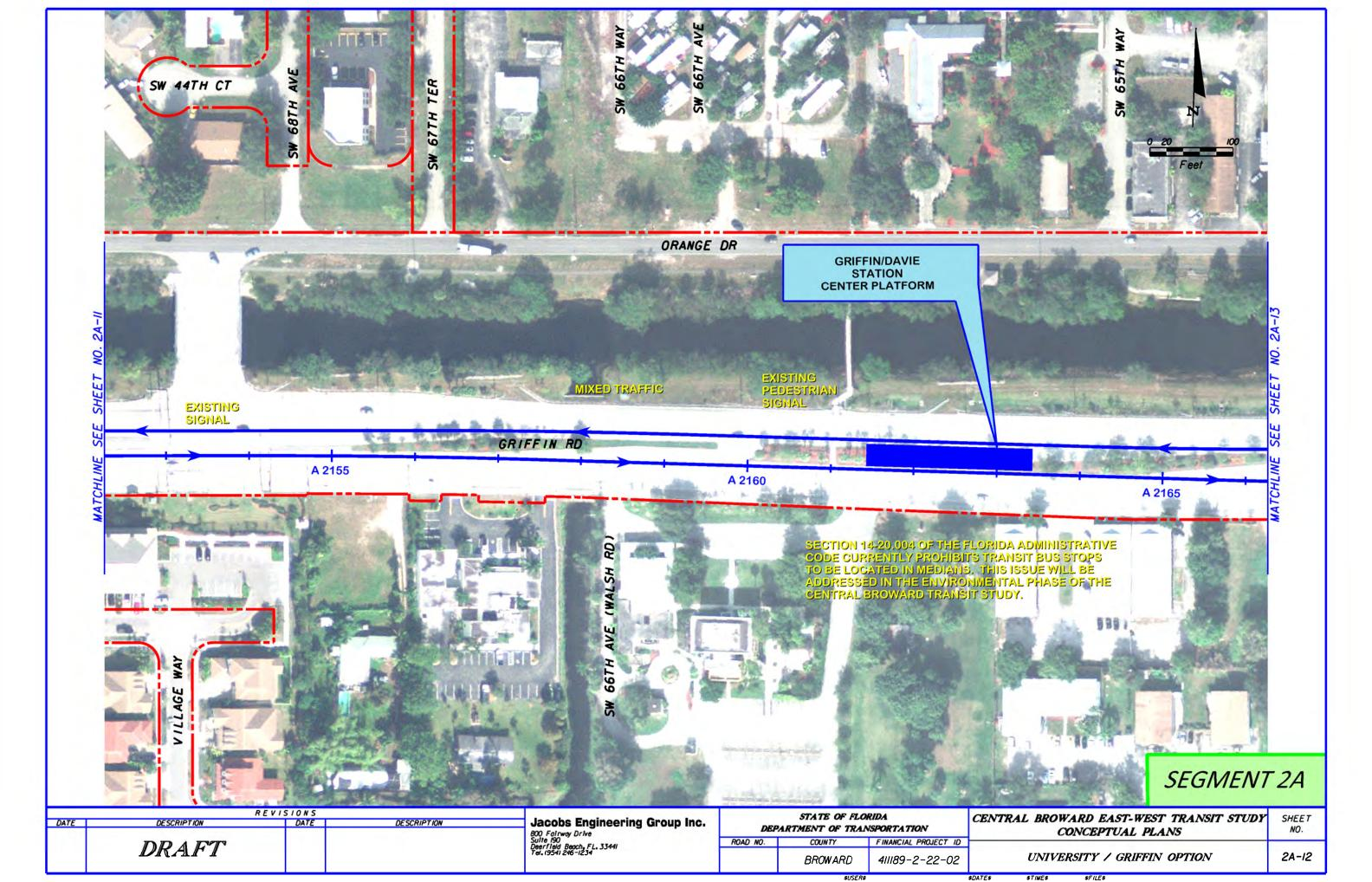


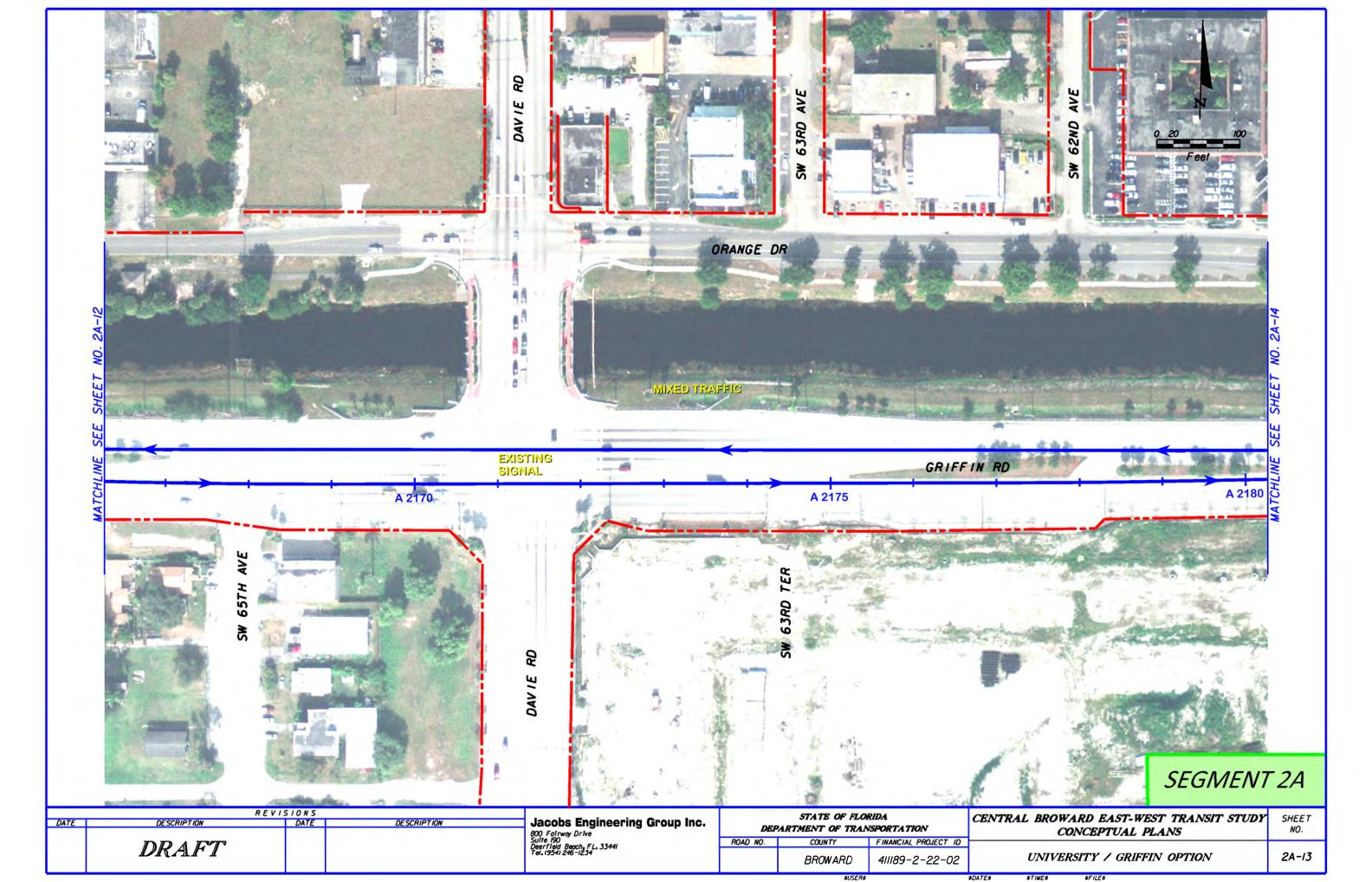


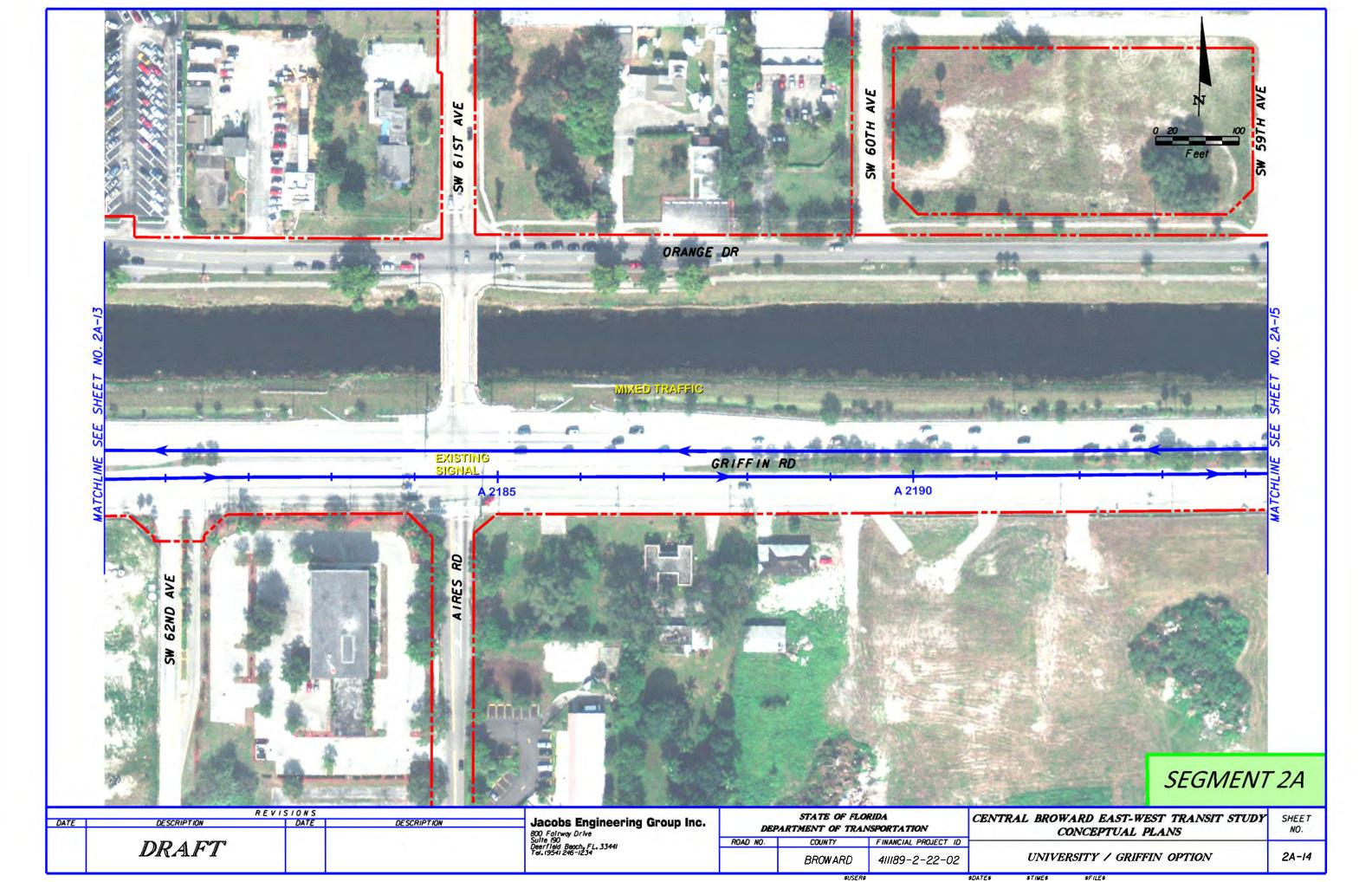


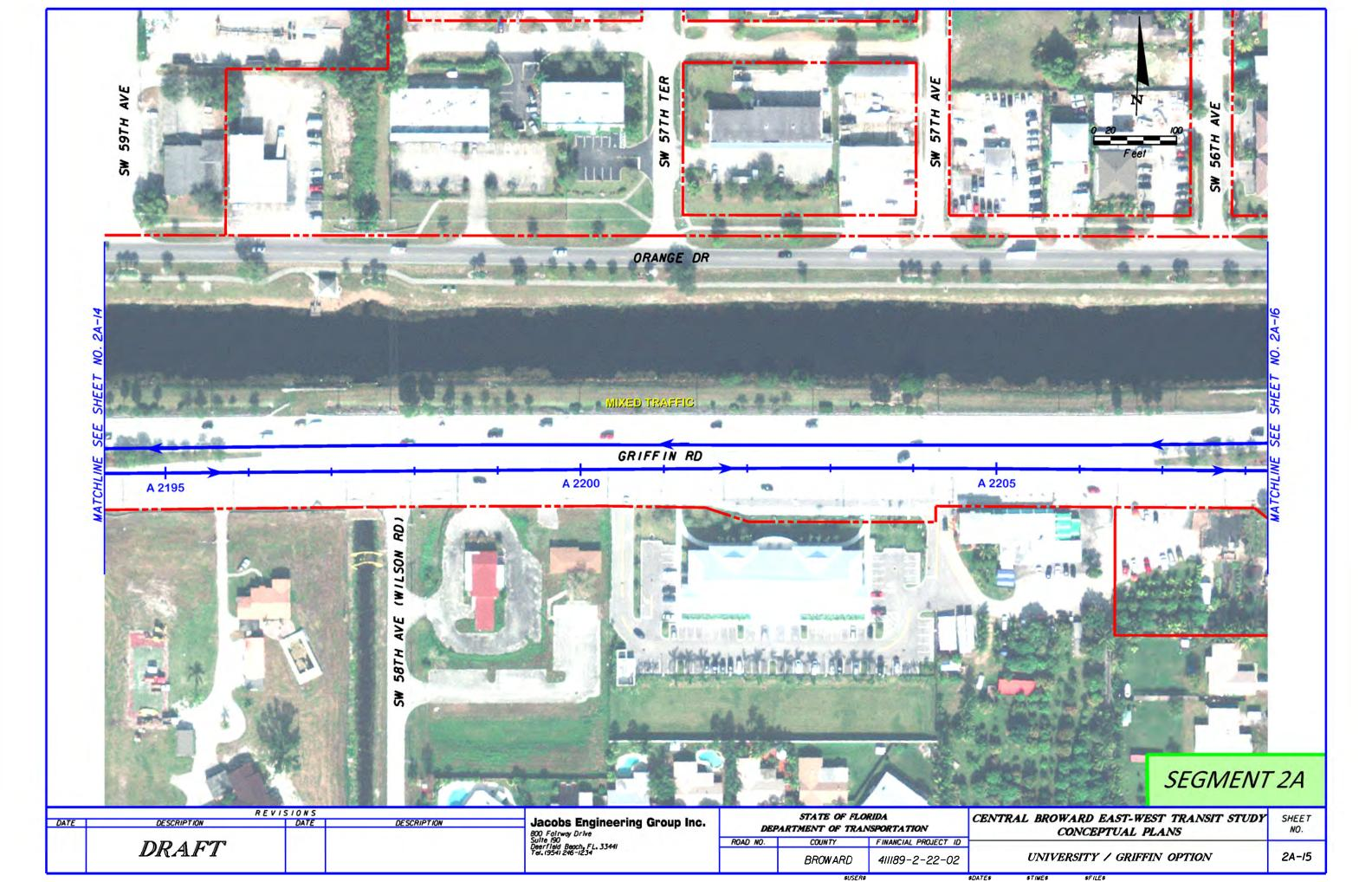


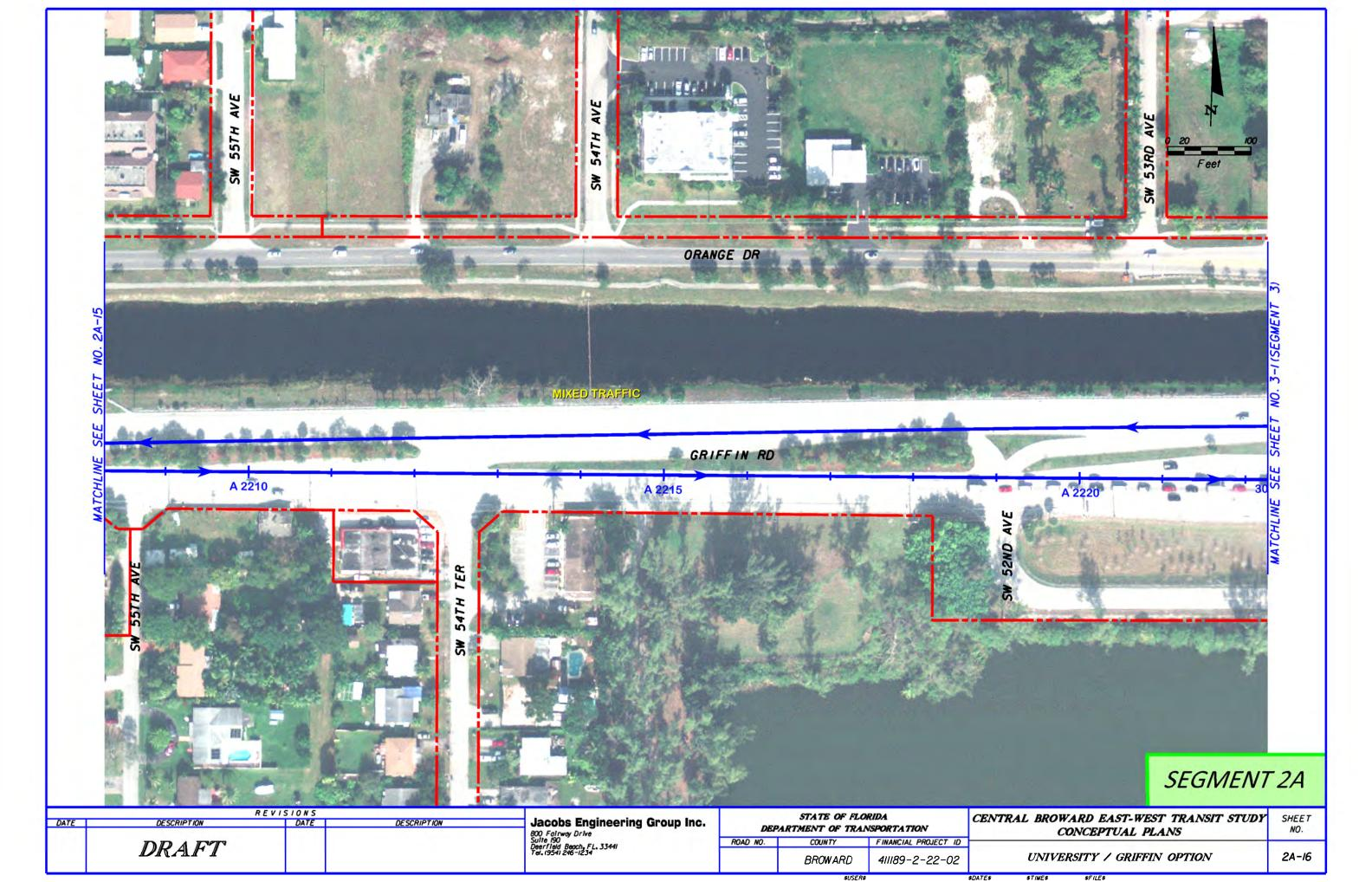


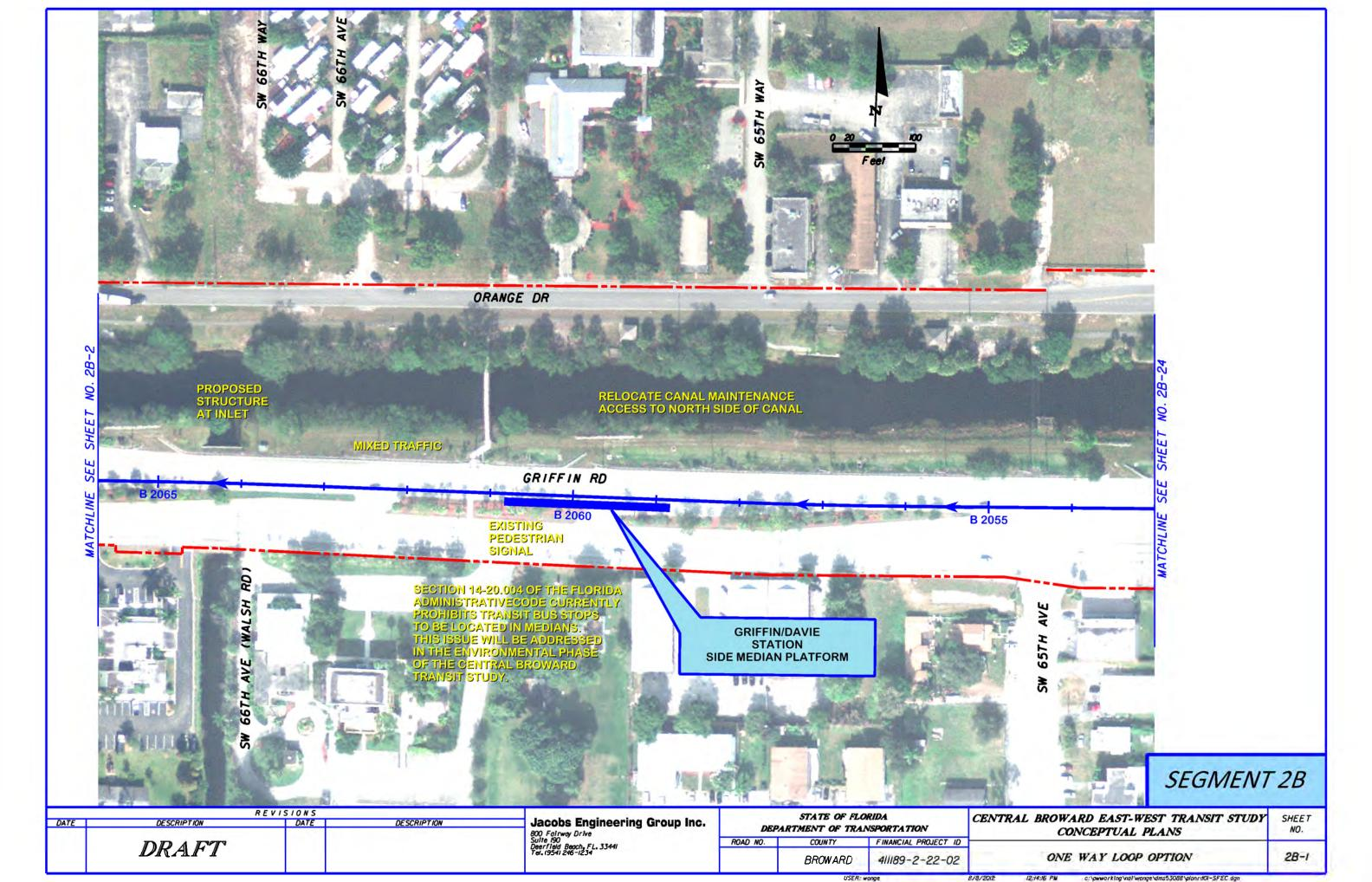


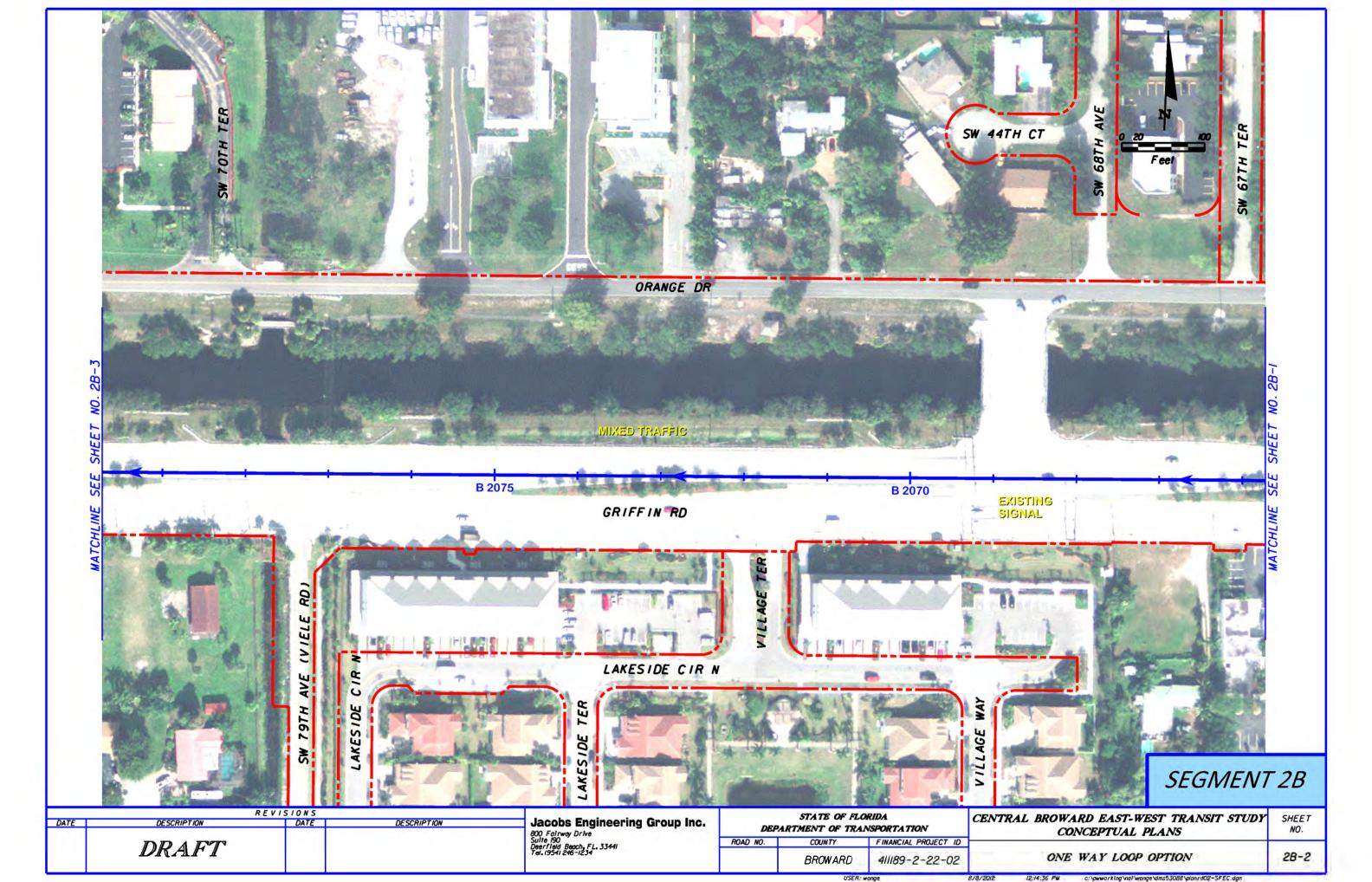


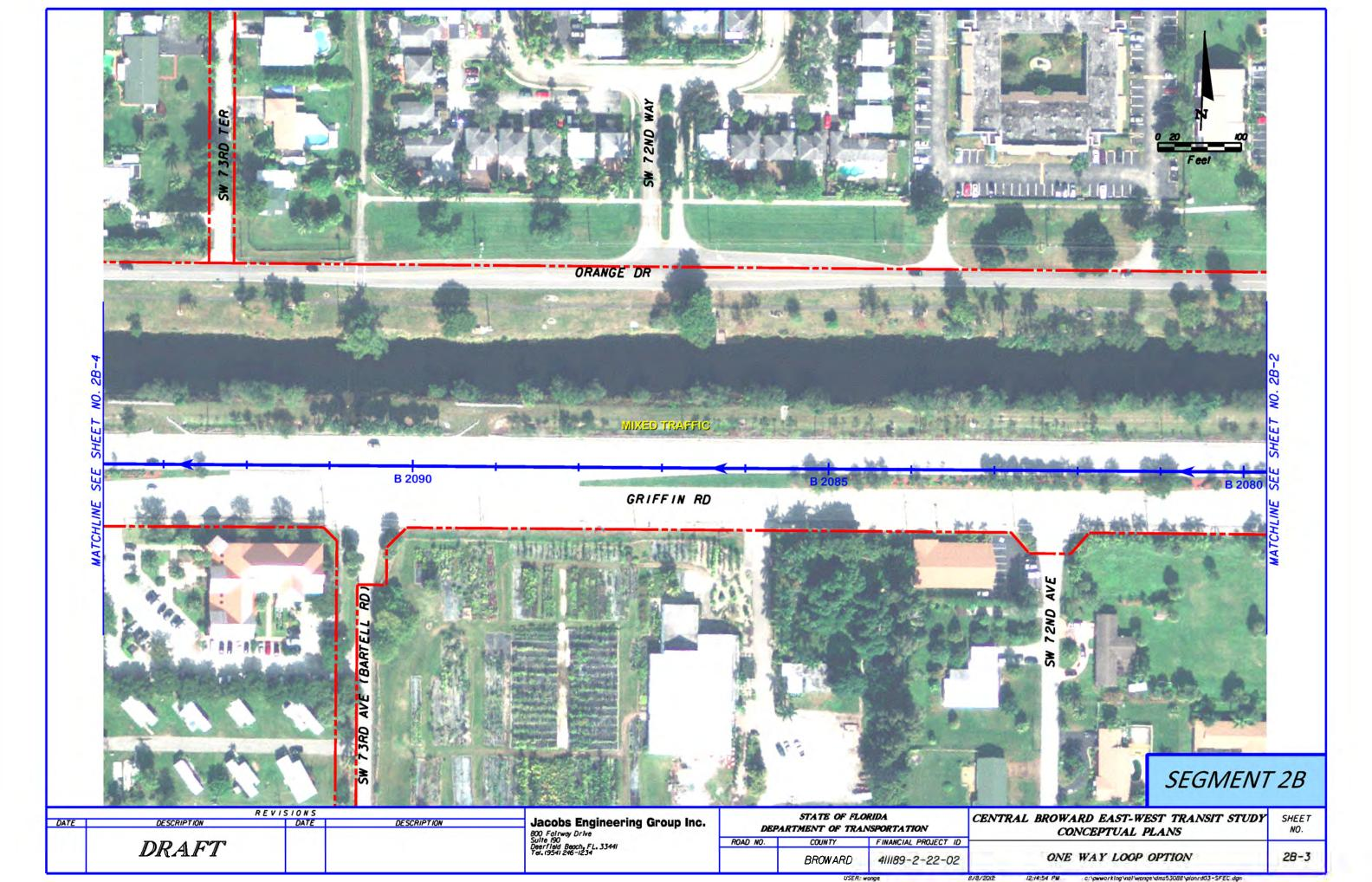


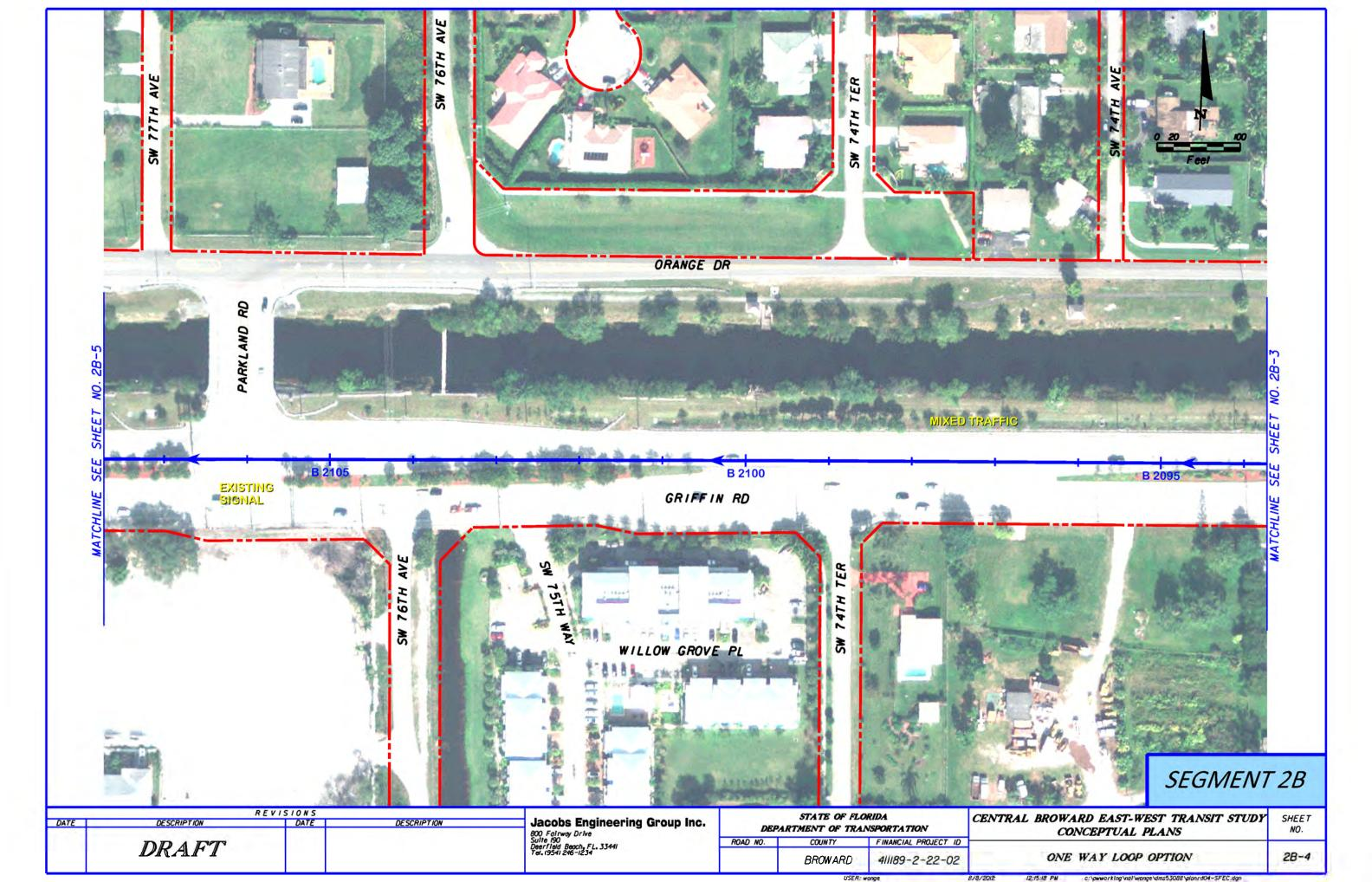


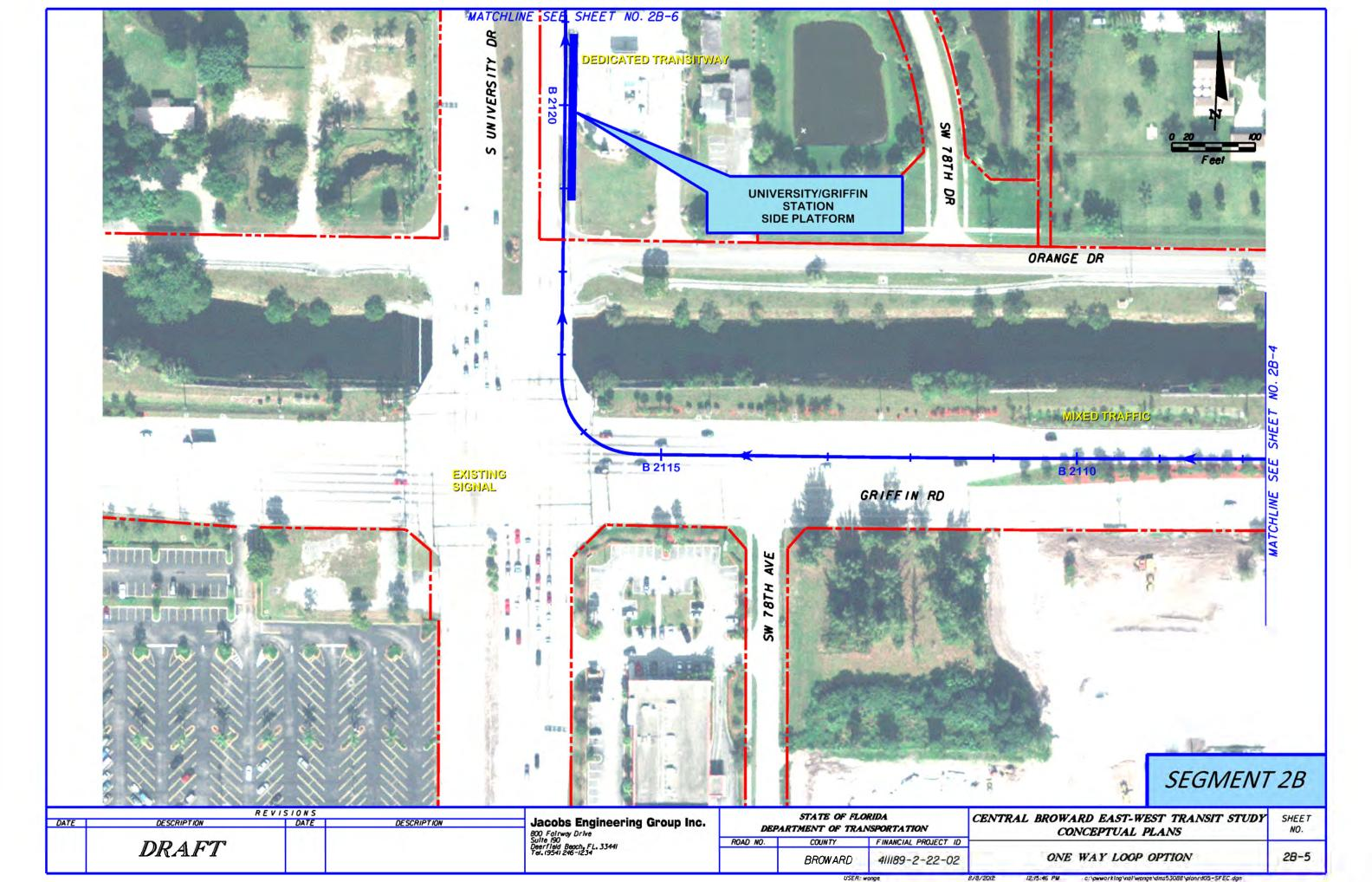


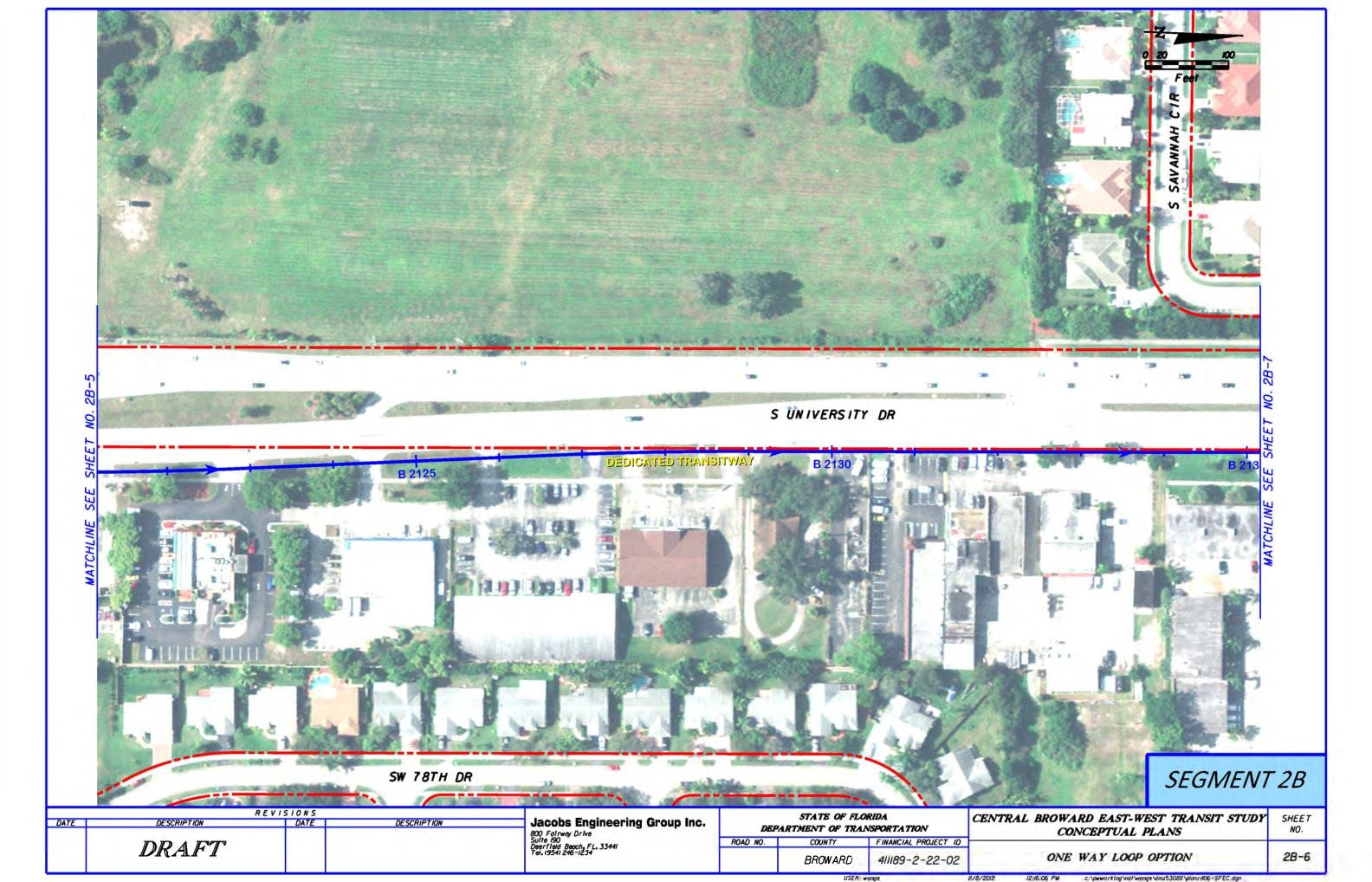


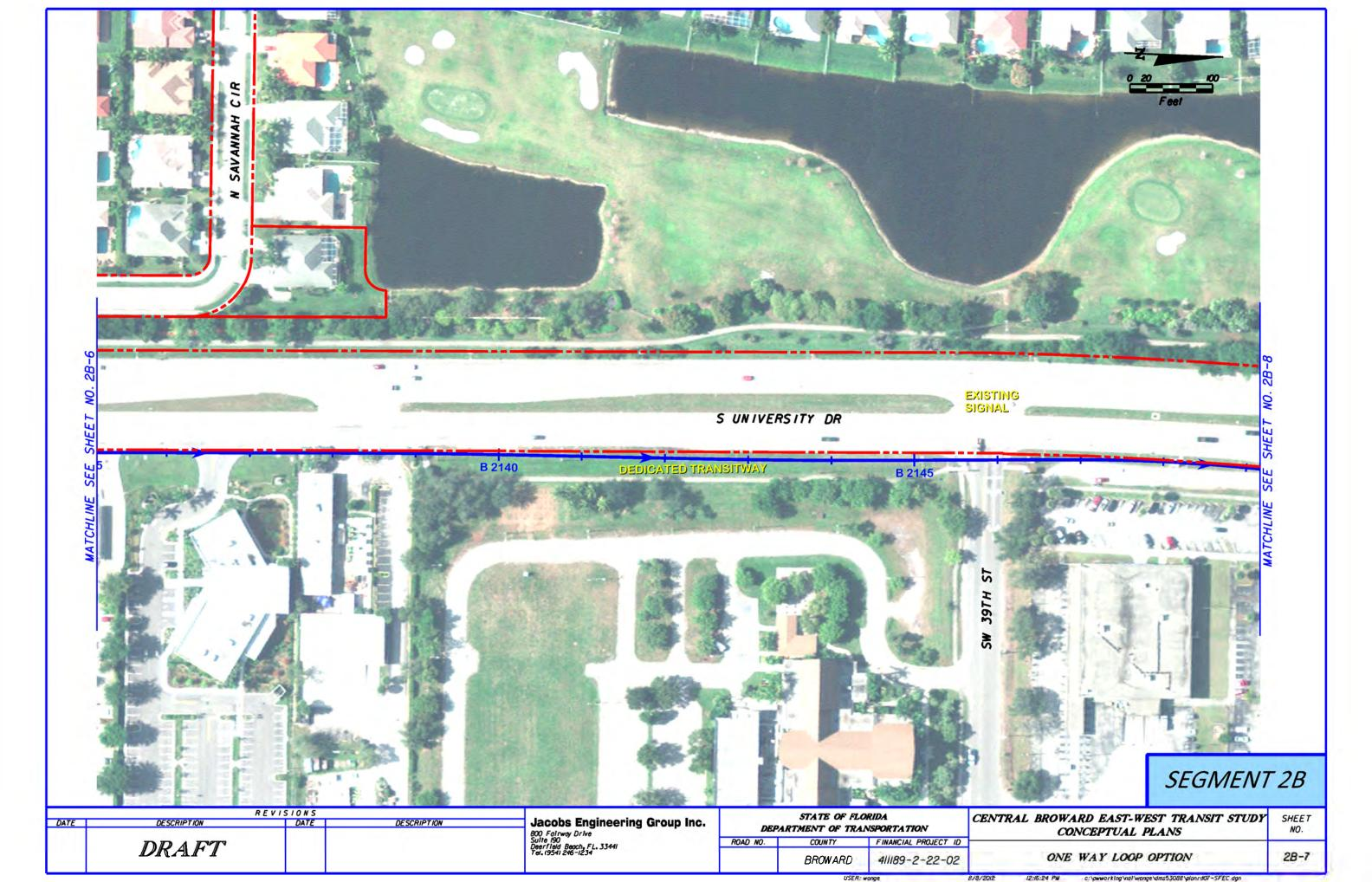


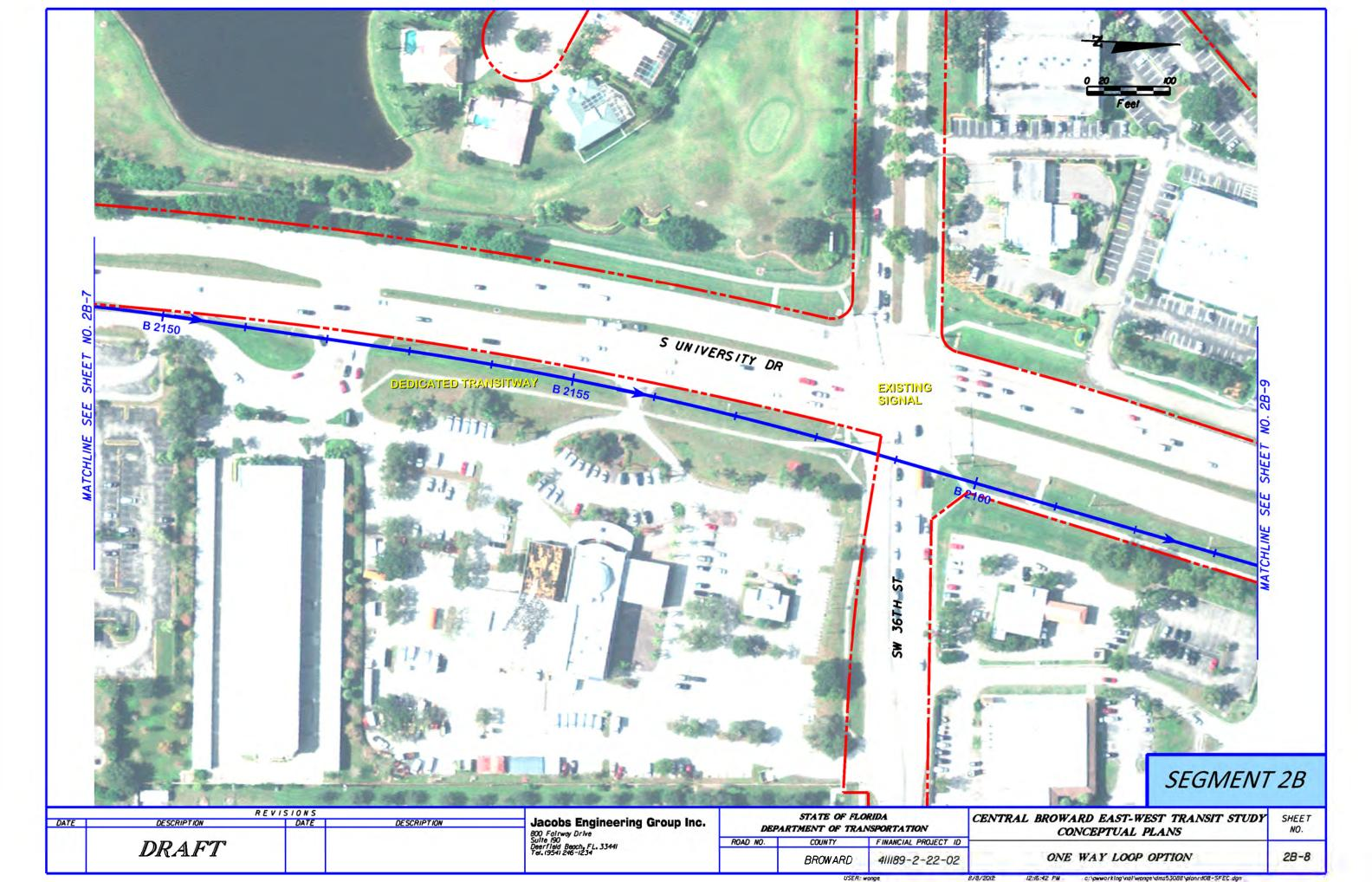


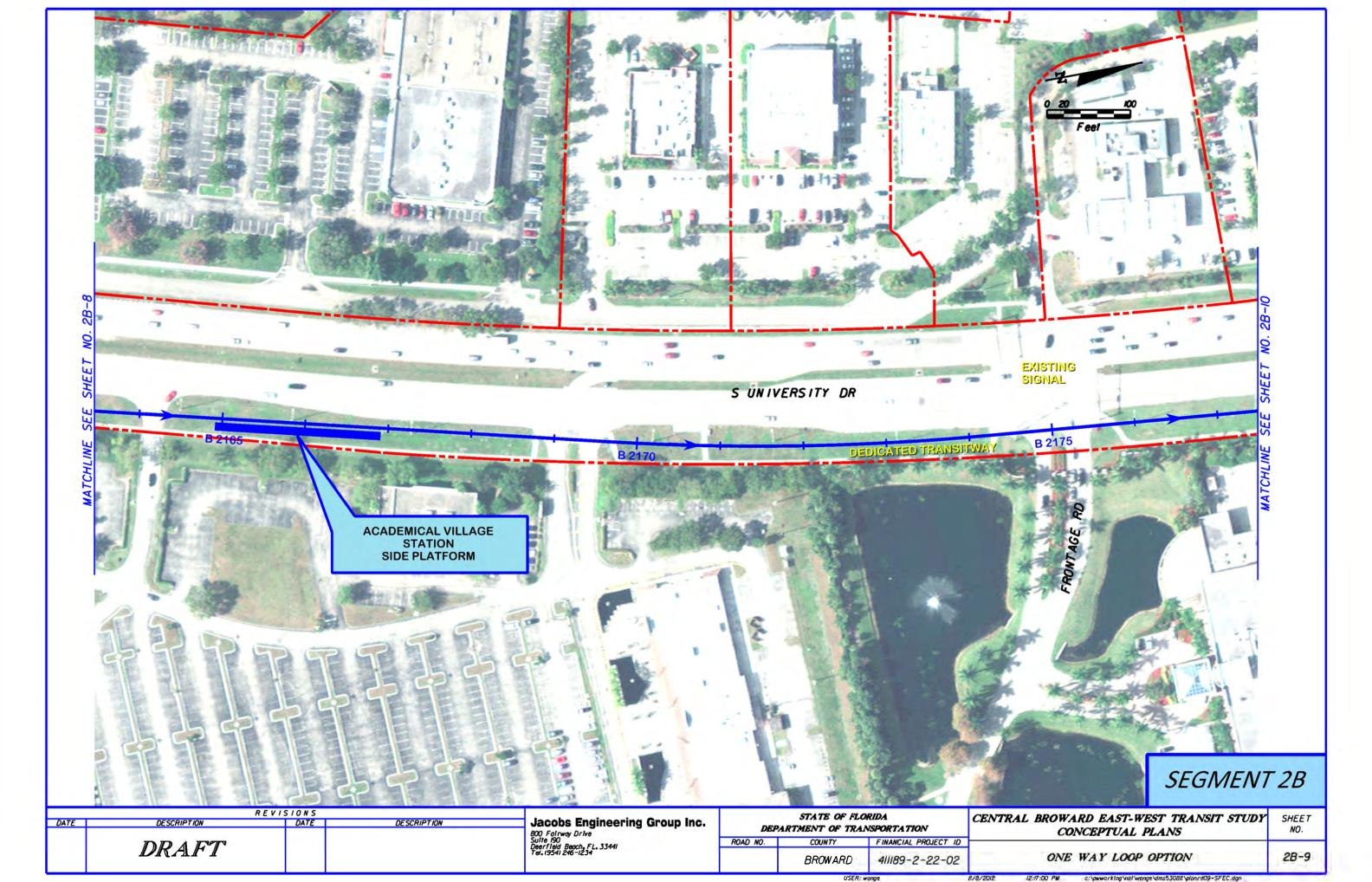


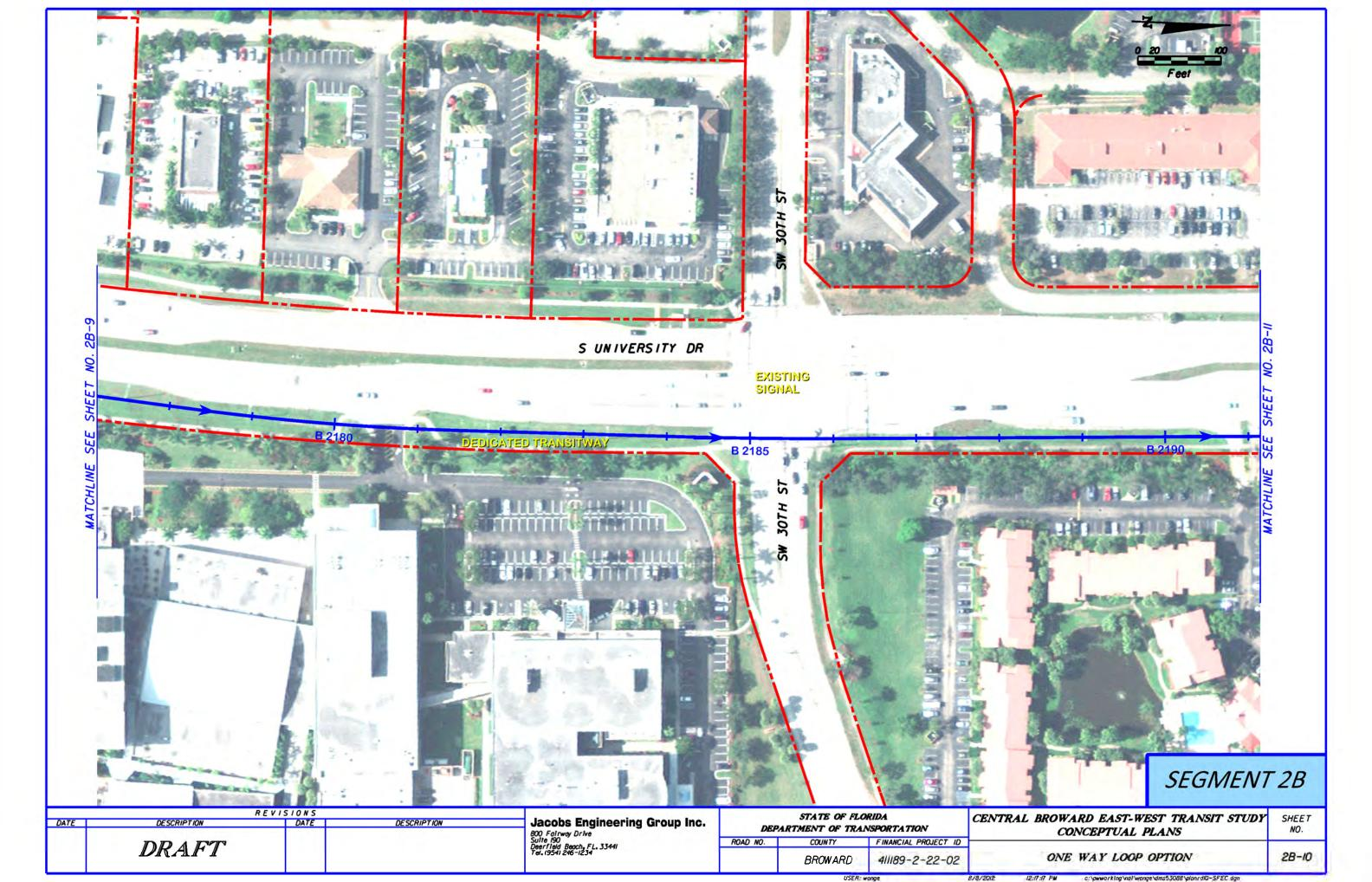


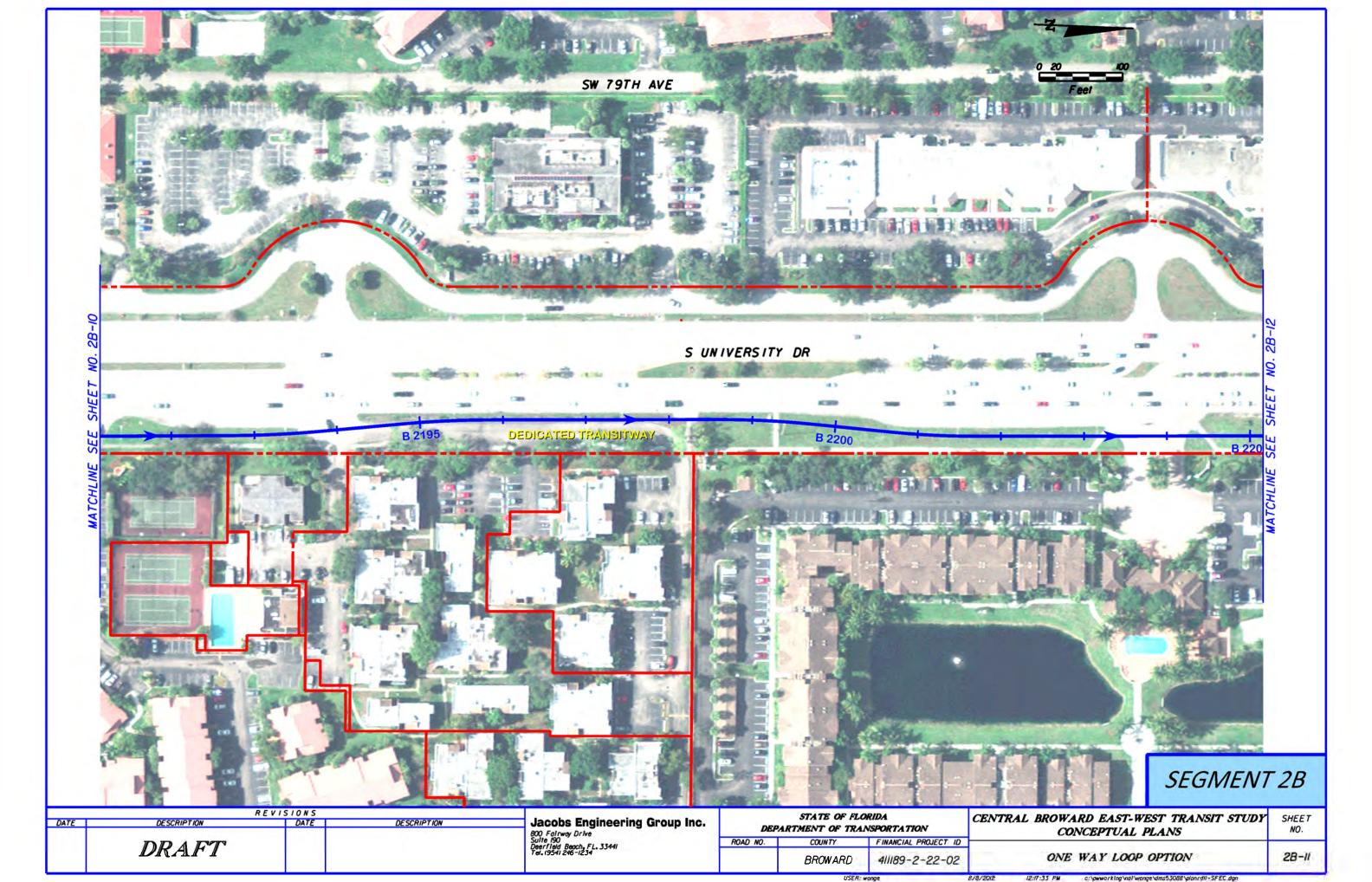


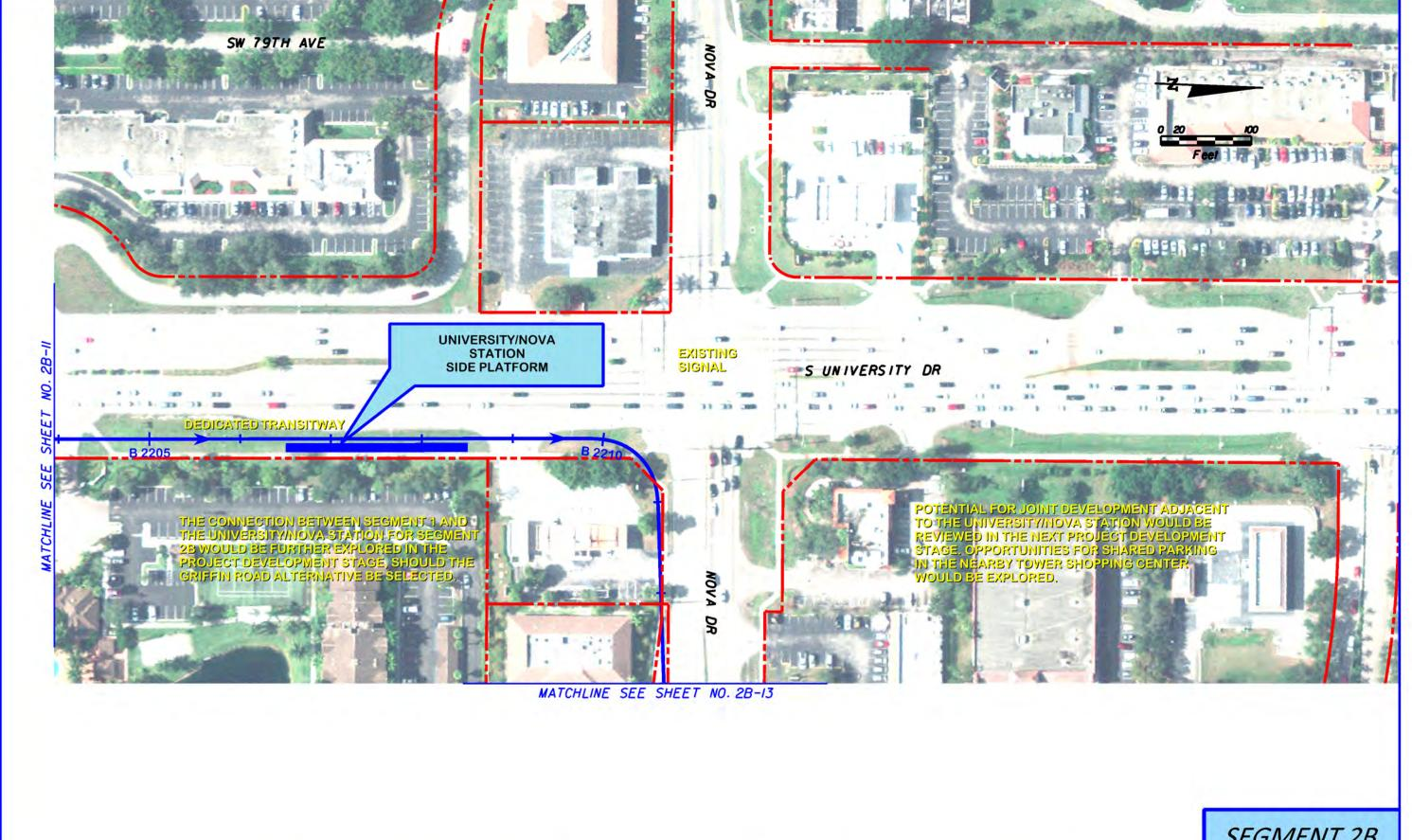






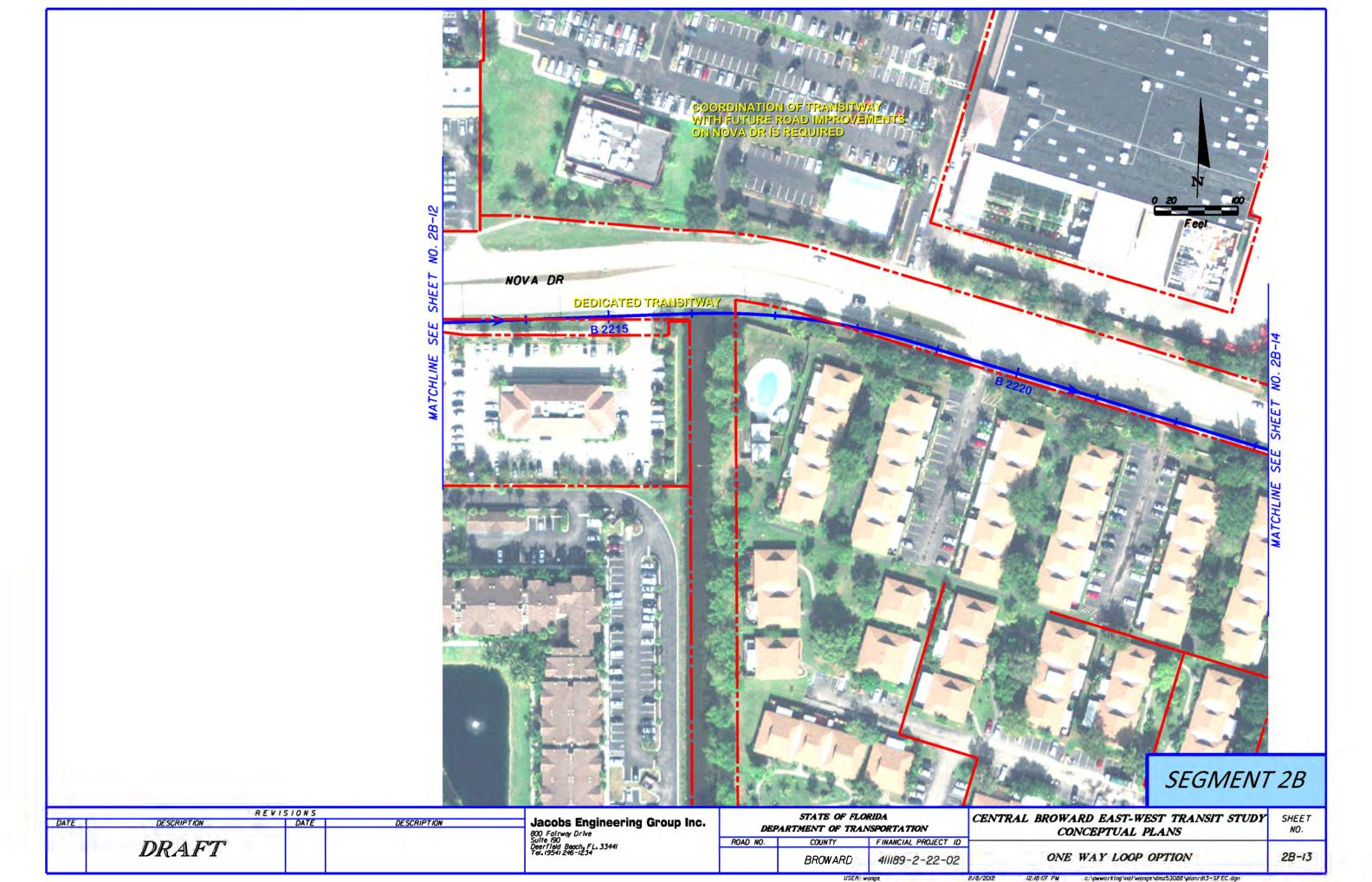


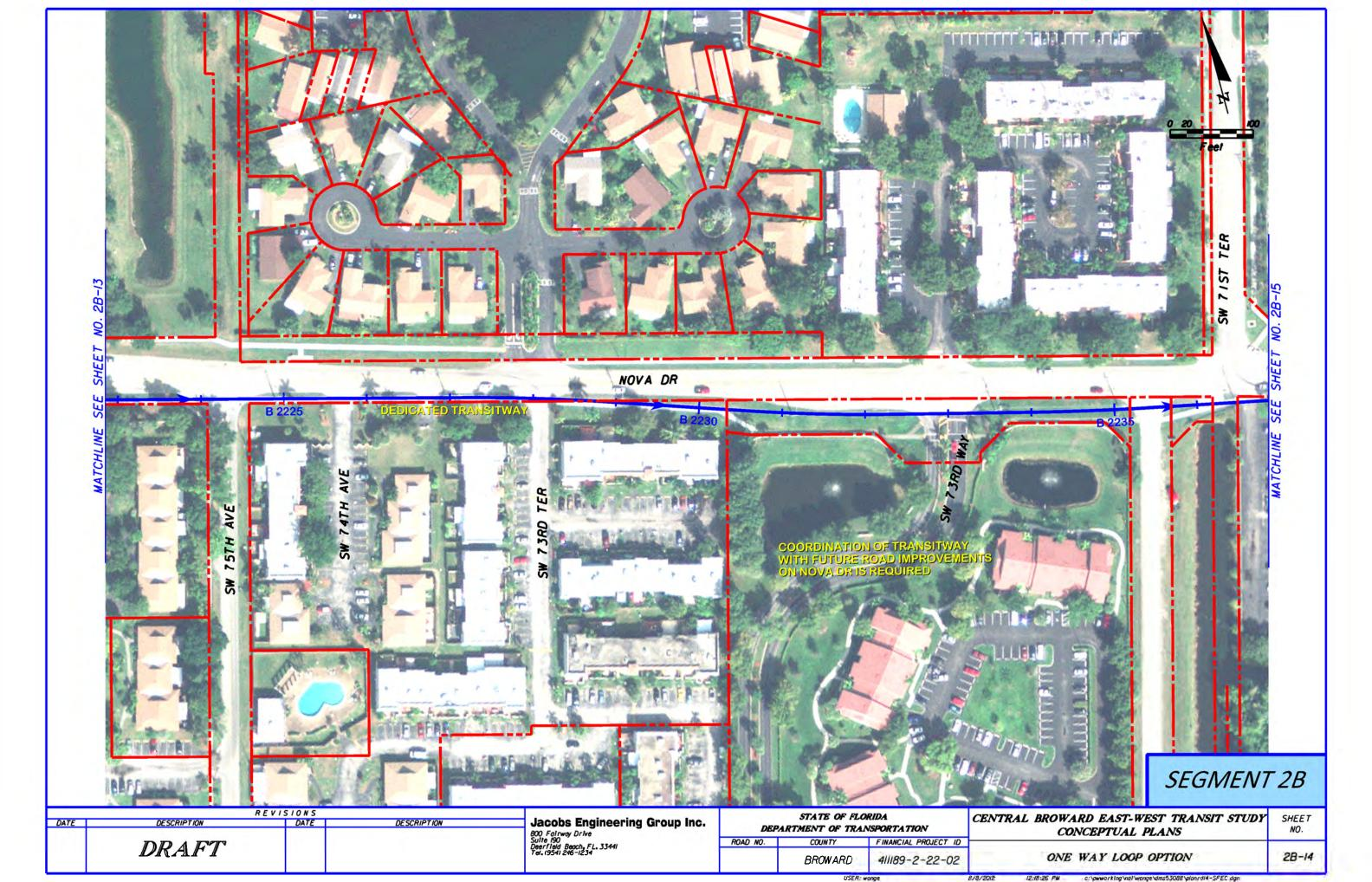


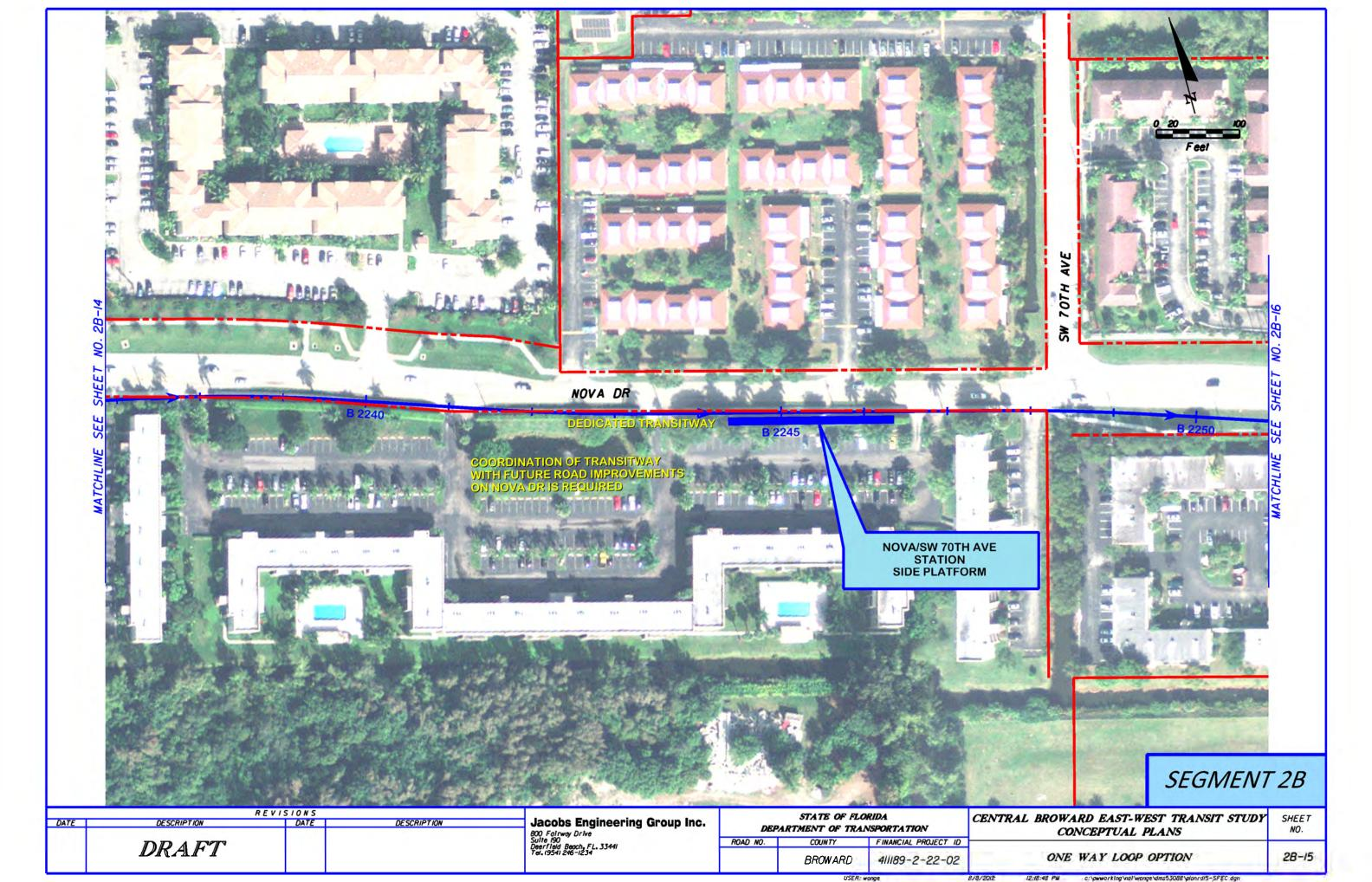


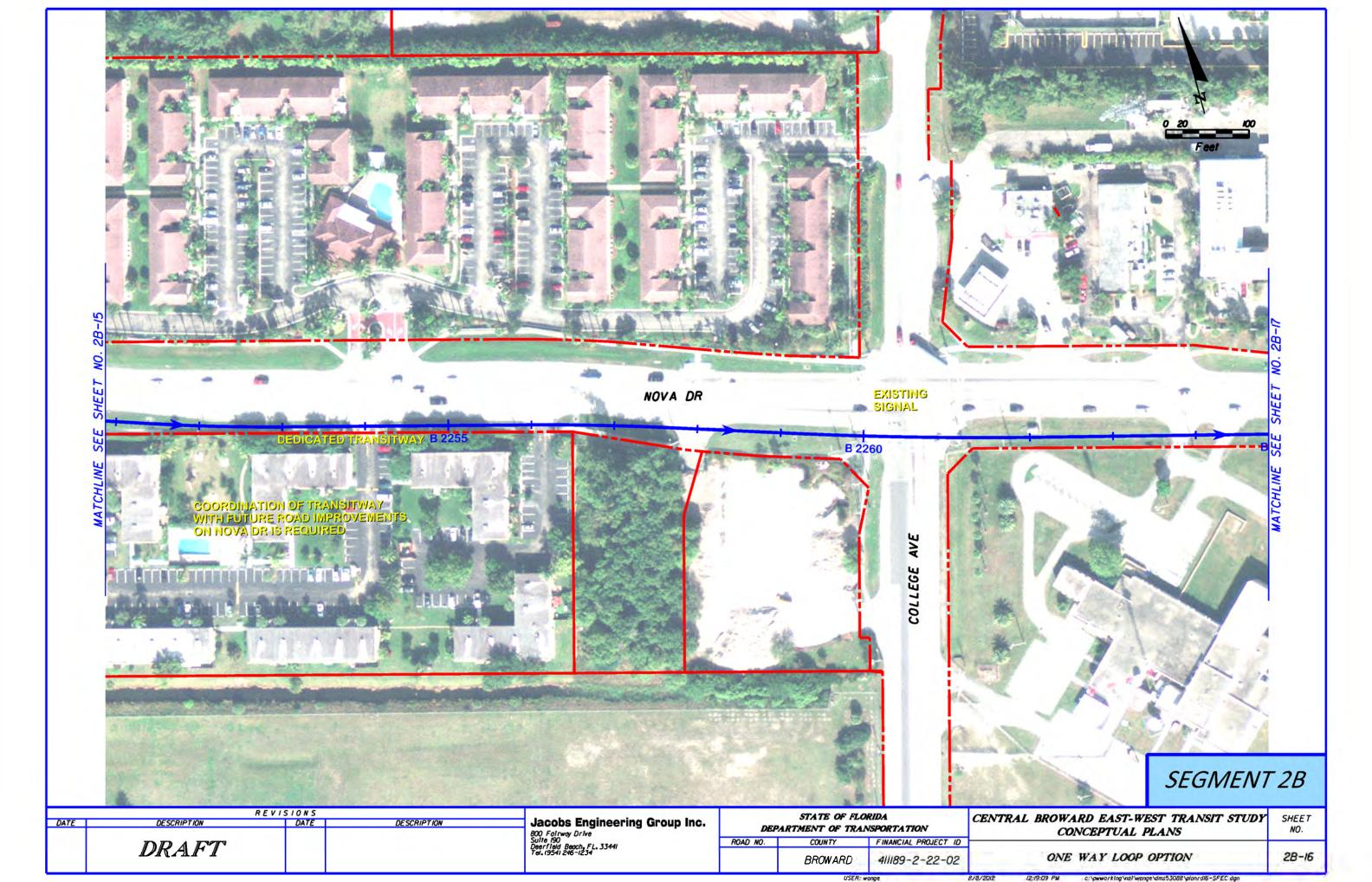
SEGMENT 2B

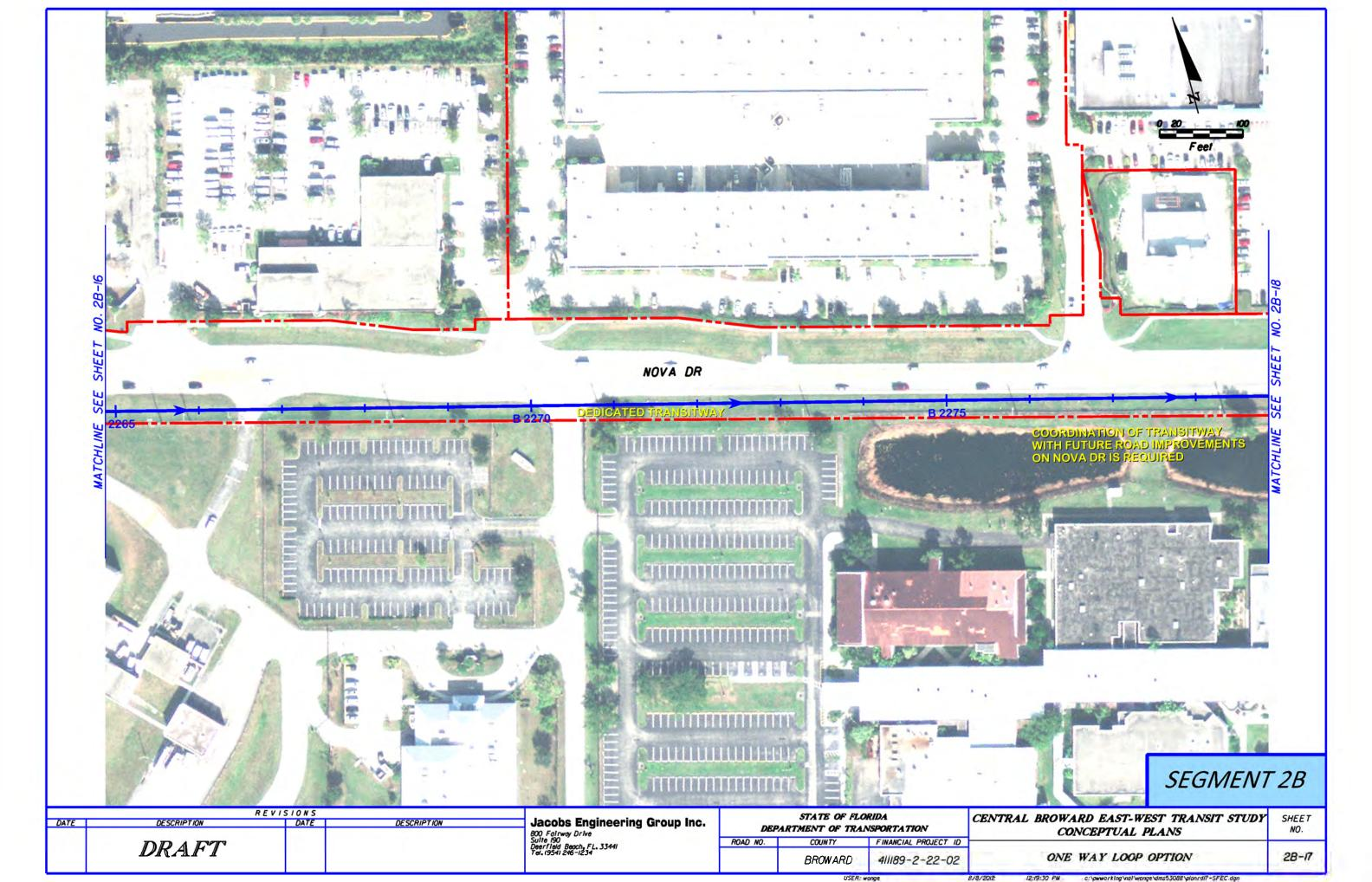
DATE	TE	R E V I S I O N S DESCRIPTION DATE DESCRIPTION			Jacobs Engineering Group Inc.	STATE OF FLORIDA DEPARTMENT OF TRANSPORTATION			CENTRAL BROWARD EAST-WEST TRANSIT STUDY CONCEPTUAL PLANS	SHEET NO.
		DRAFT			Suite 190 Deerfield Beach, FL, 3344I Tel. (954) 246-1234	ROAD NO. CO	COUNTY	FINANCIAL PROJECT ID	ONE WAY LOOP OPTION	28-12
T							BROWARD	411189-2-22-02		

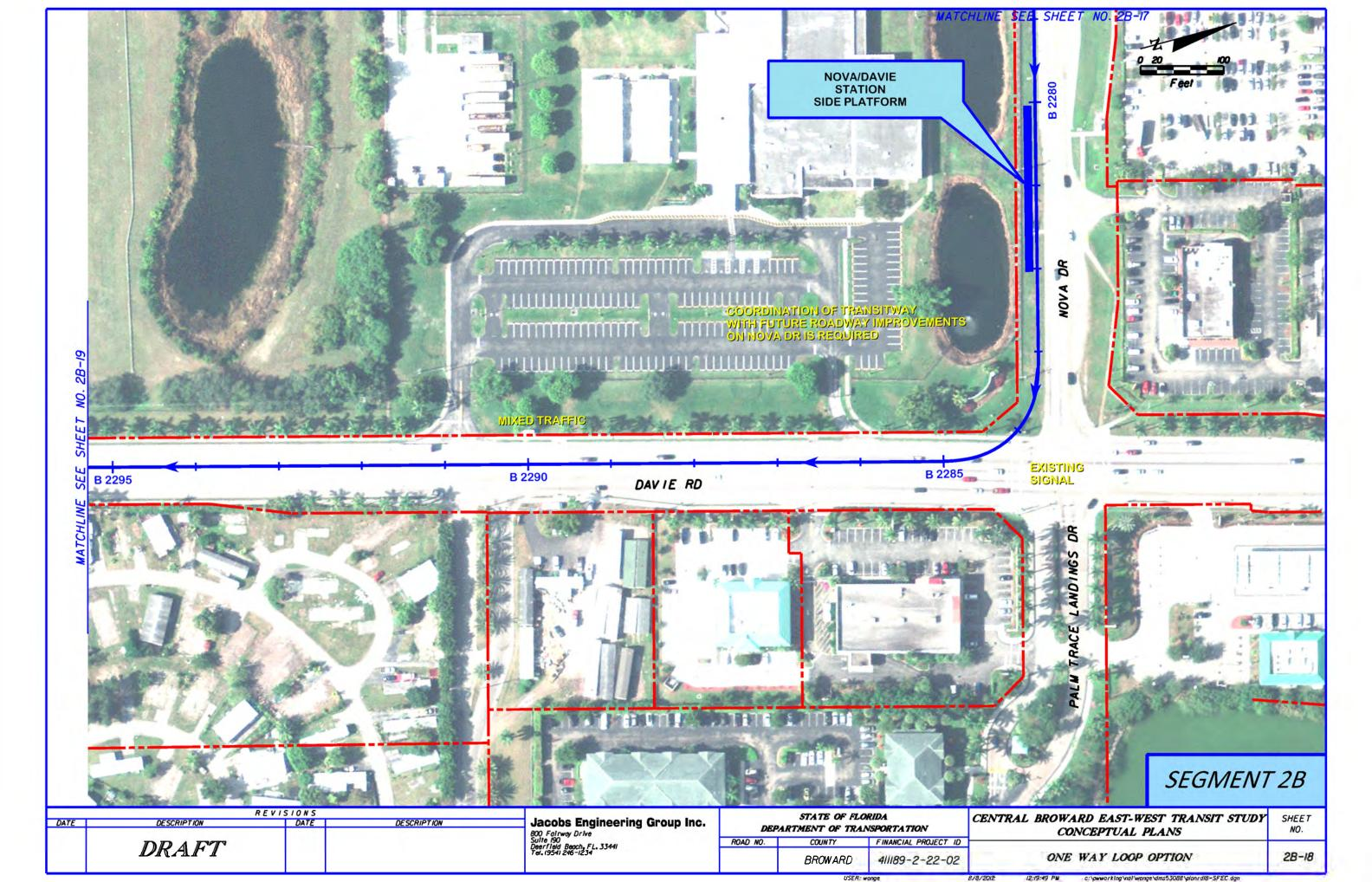


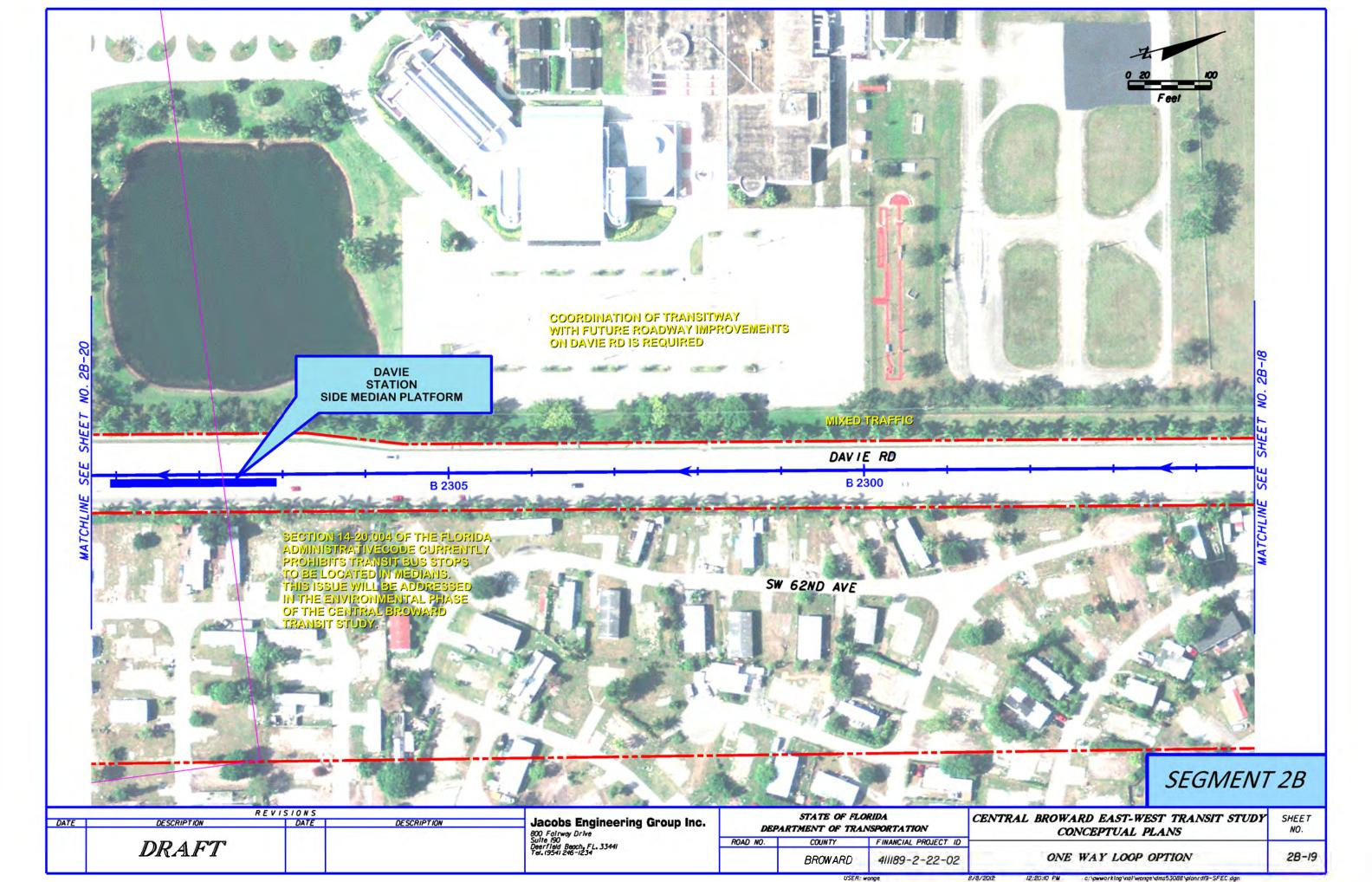


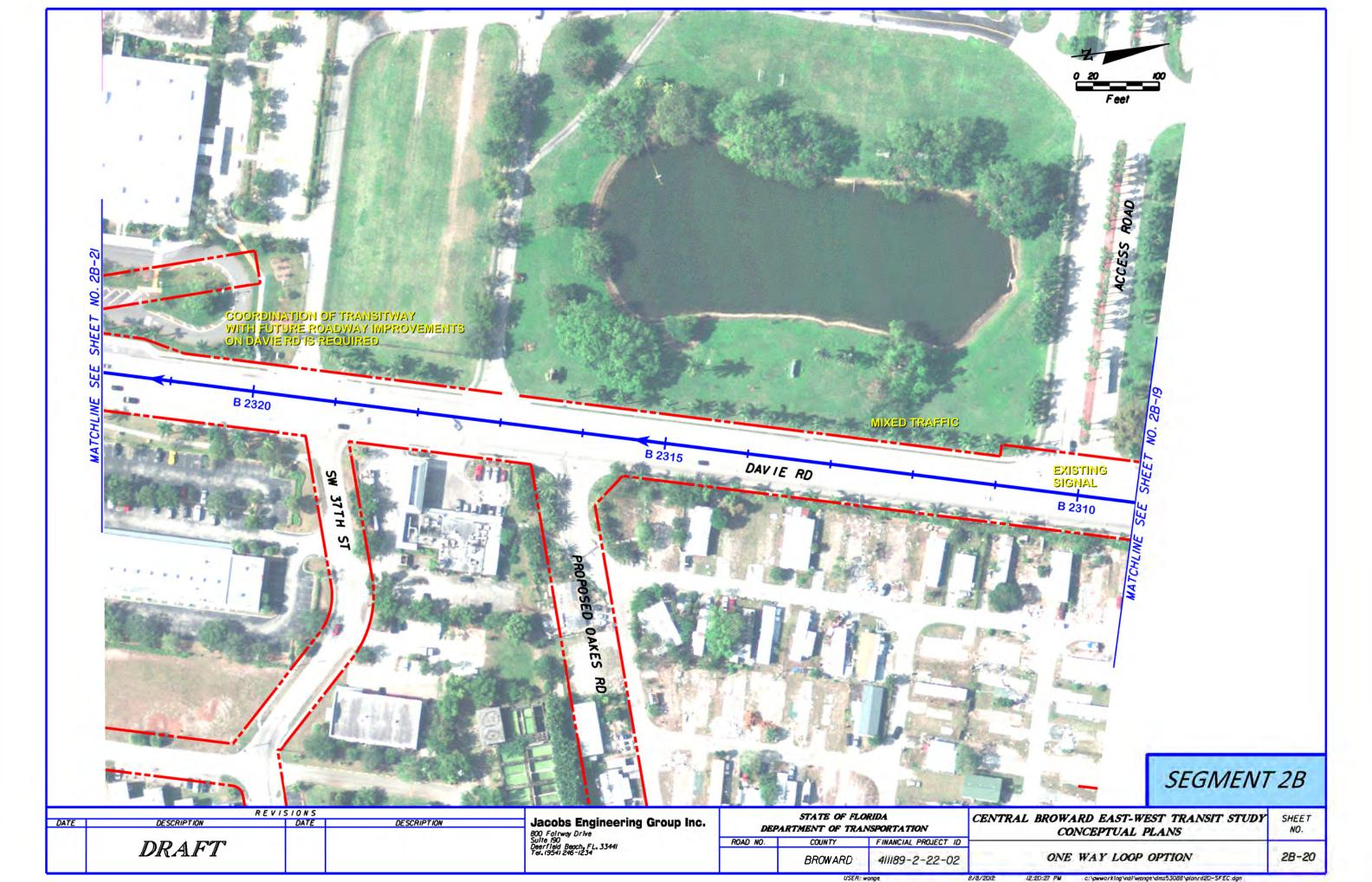


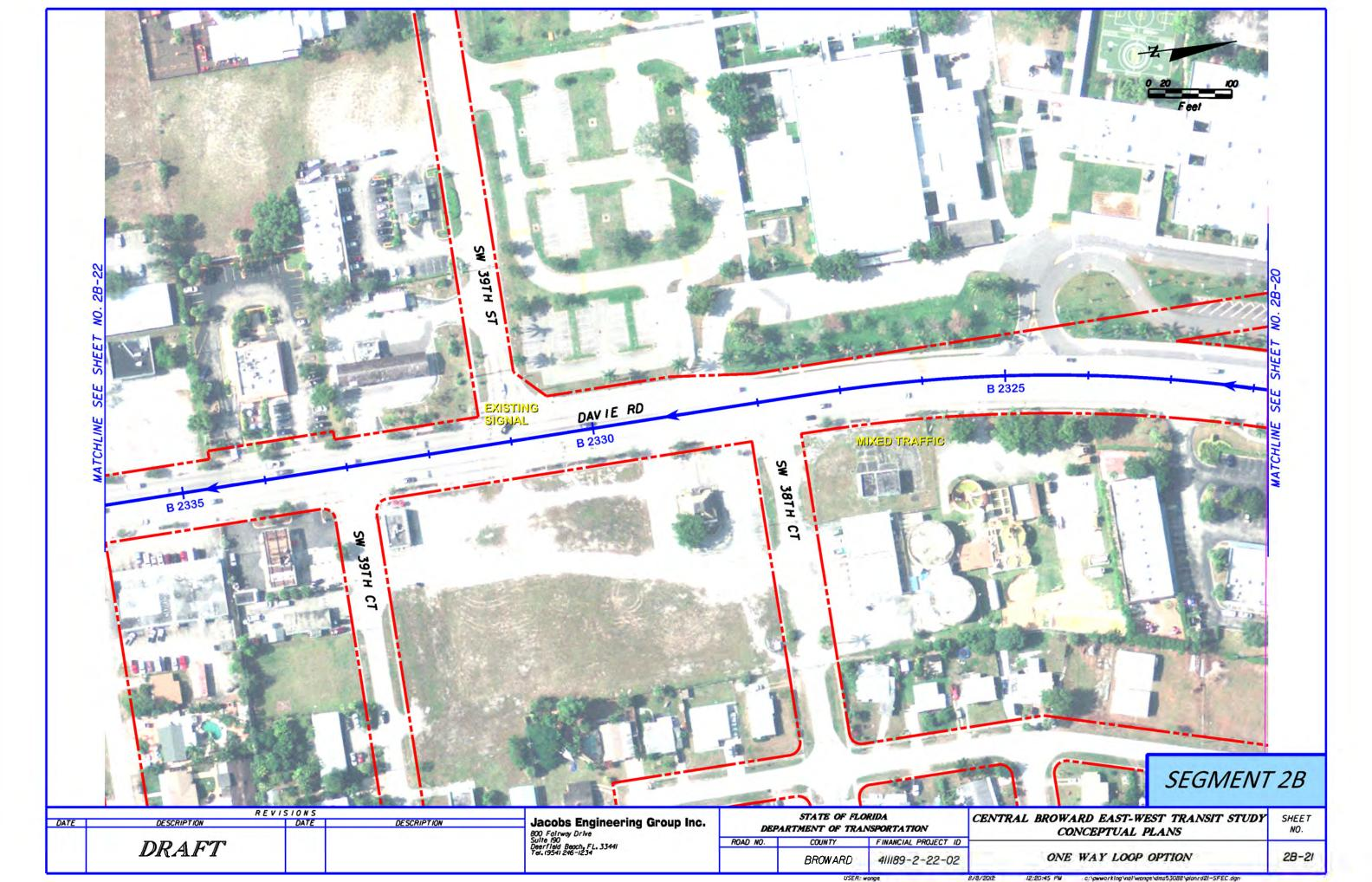


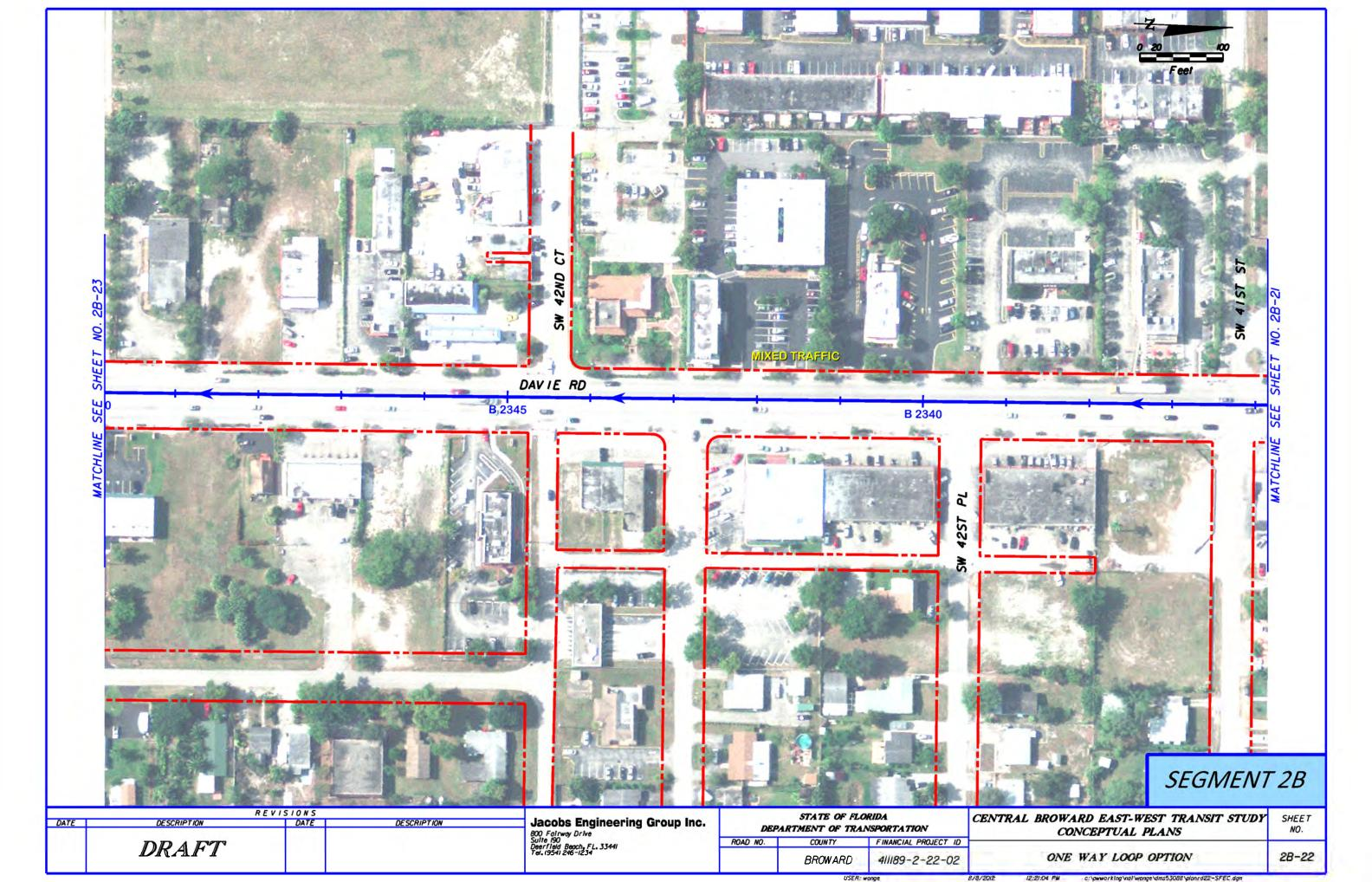


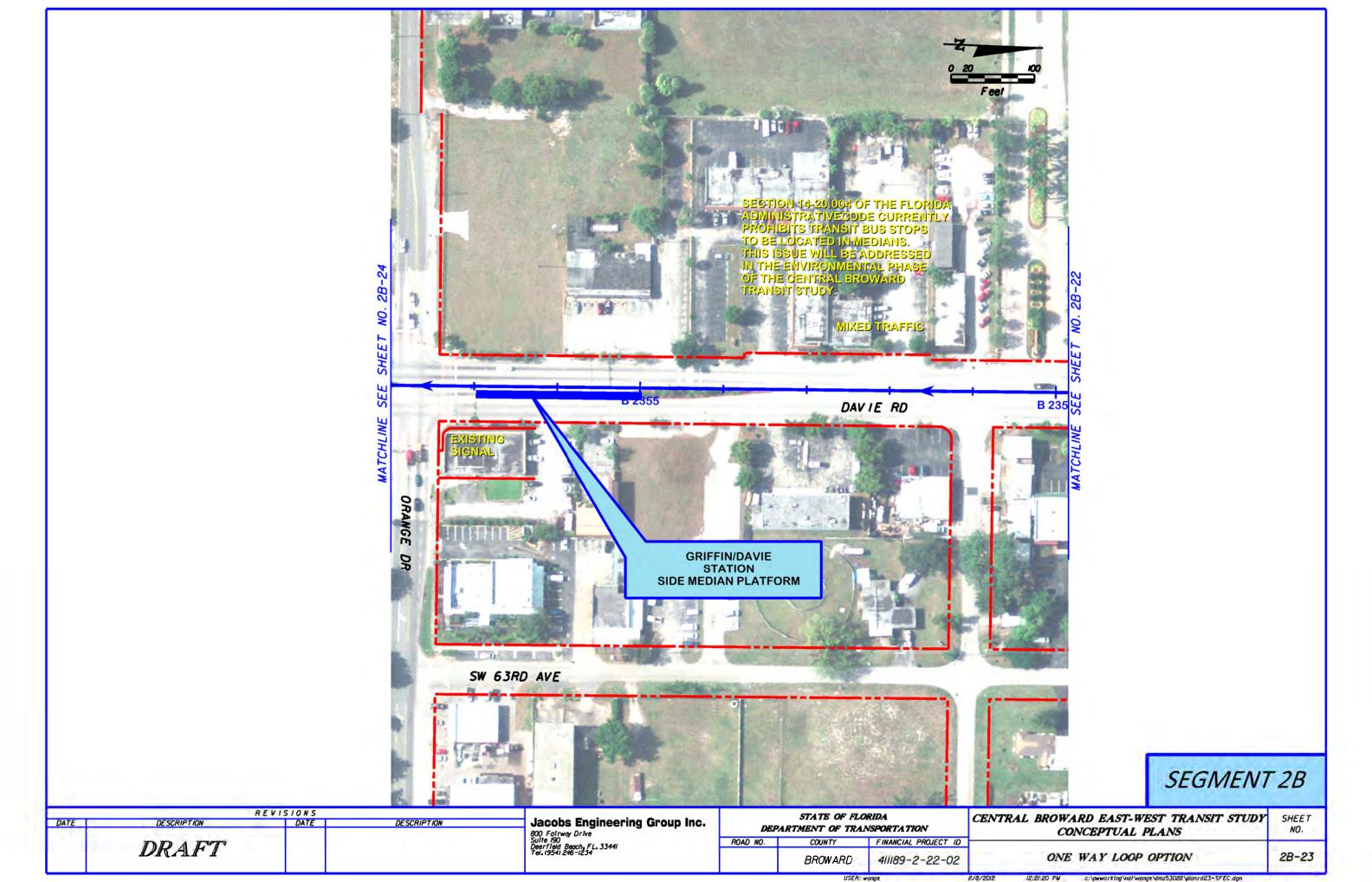


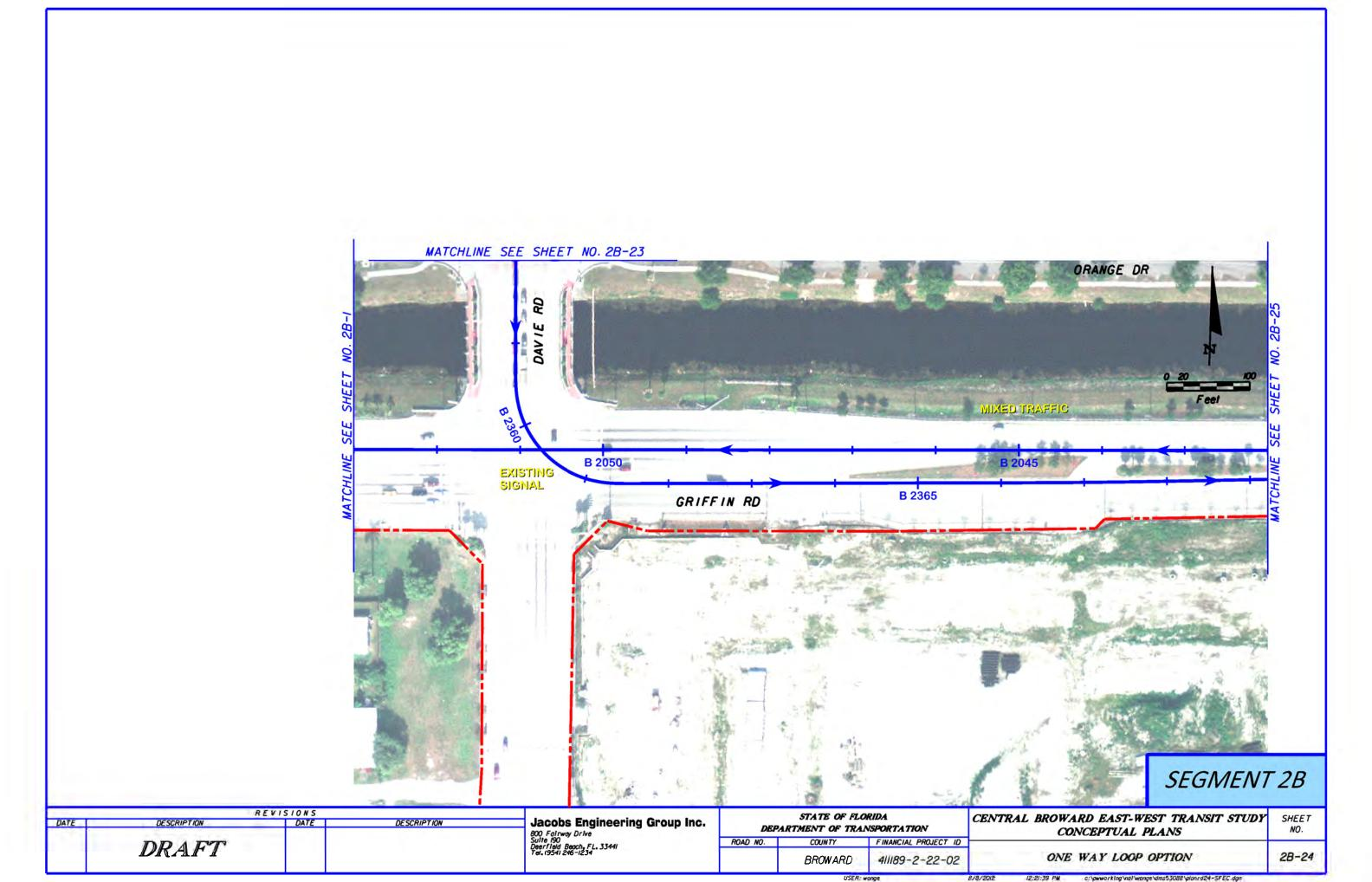


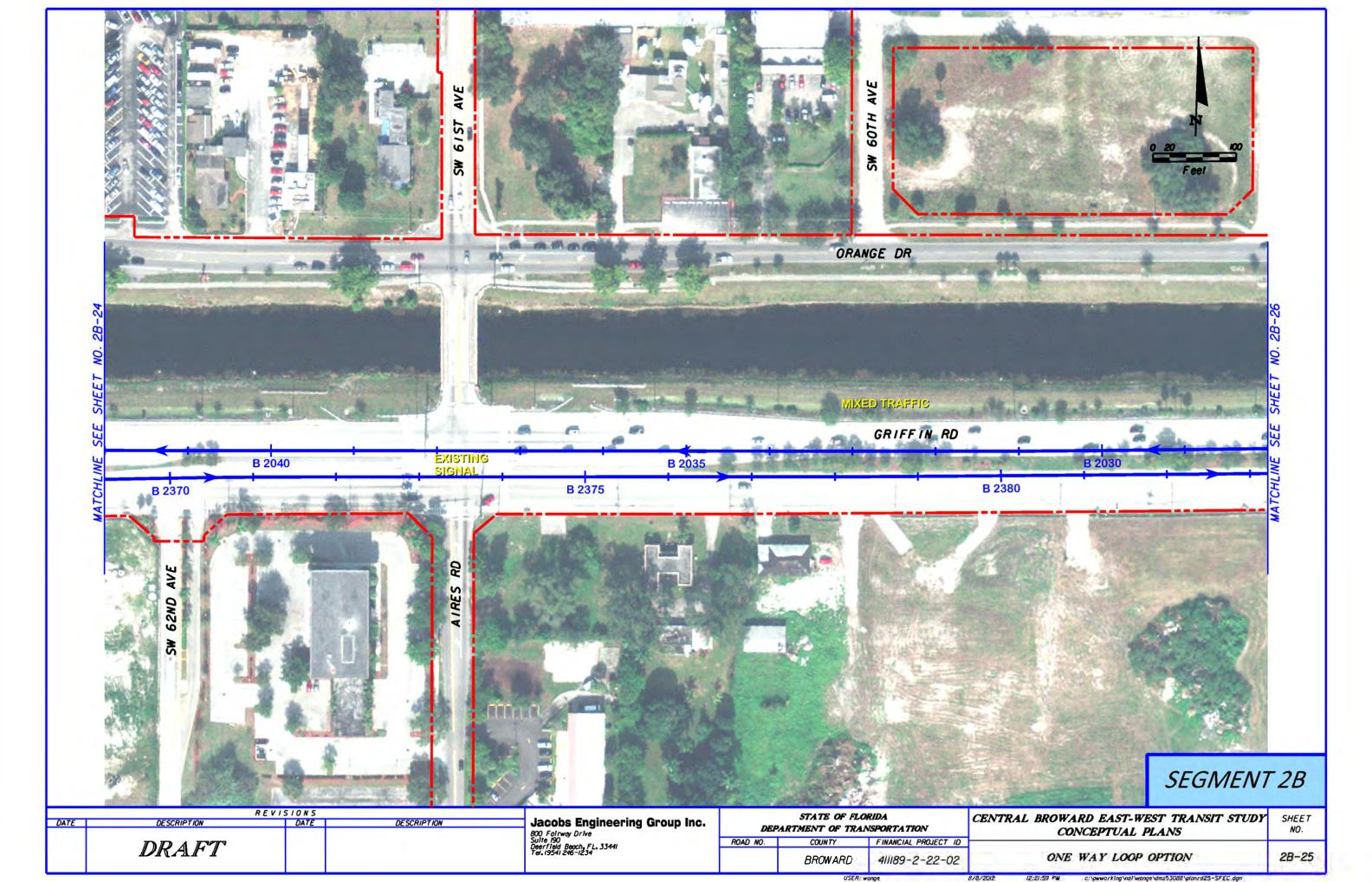


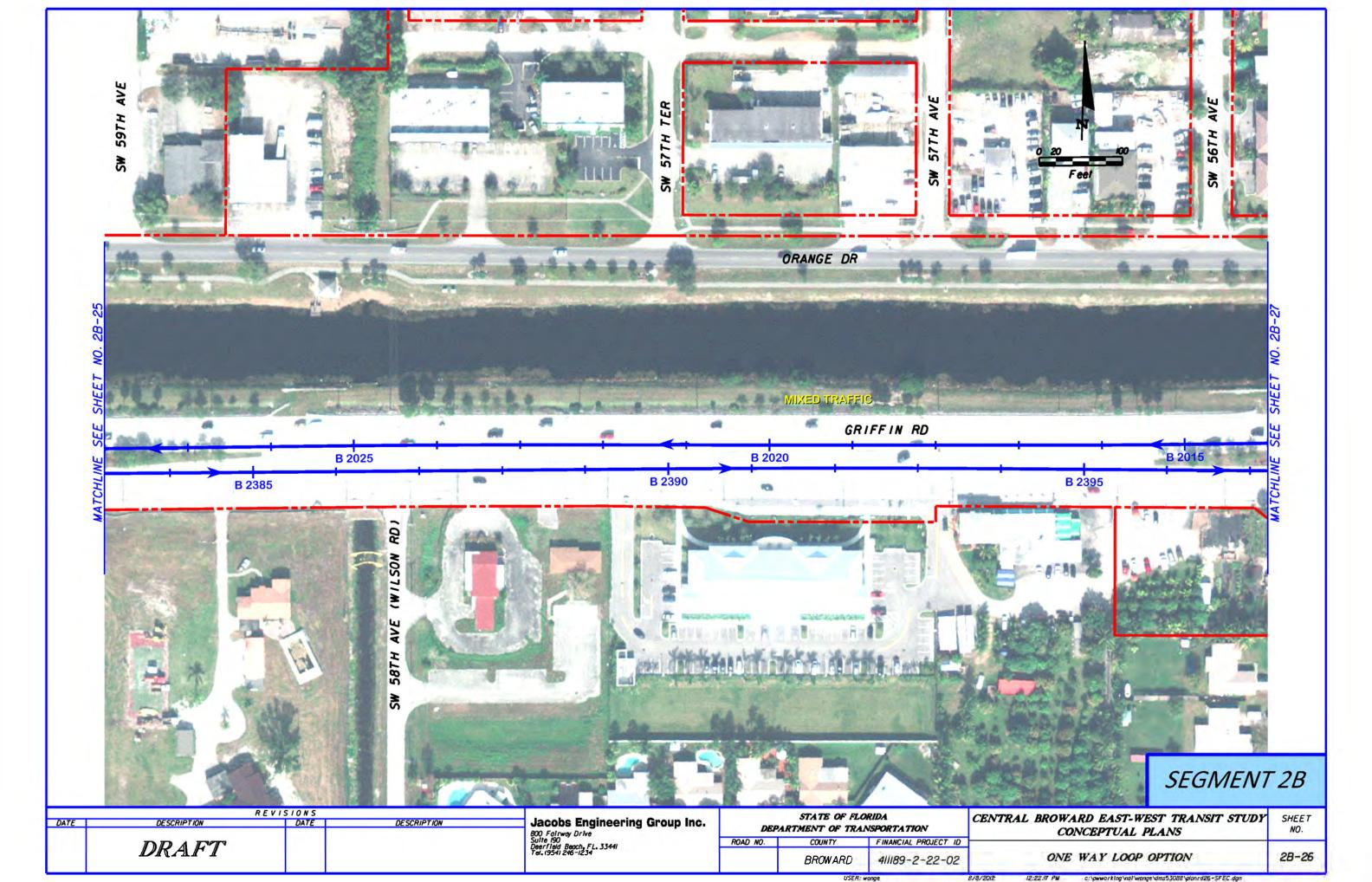


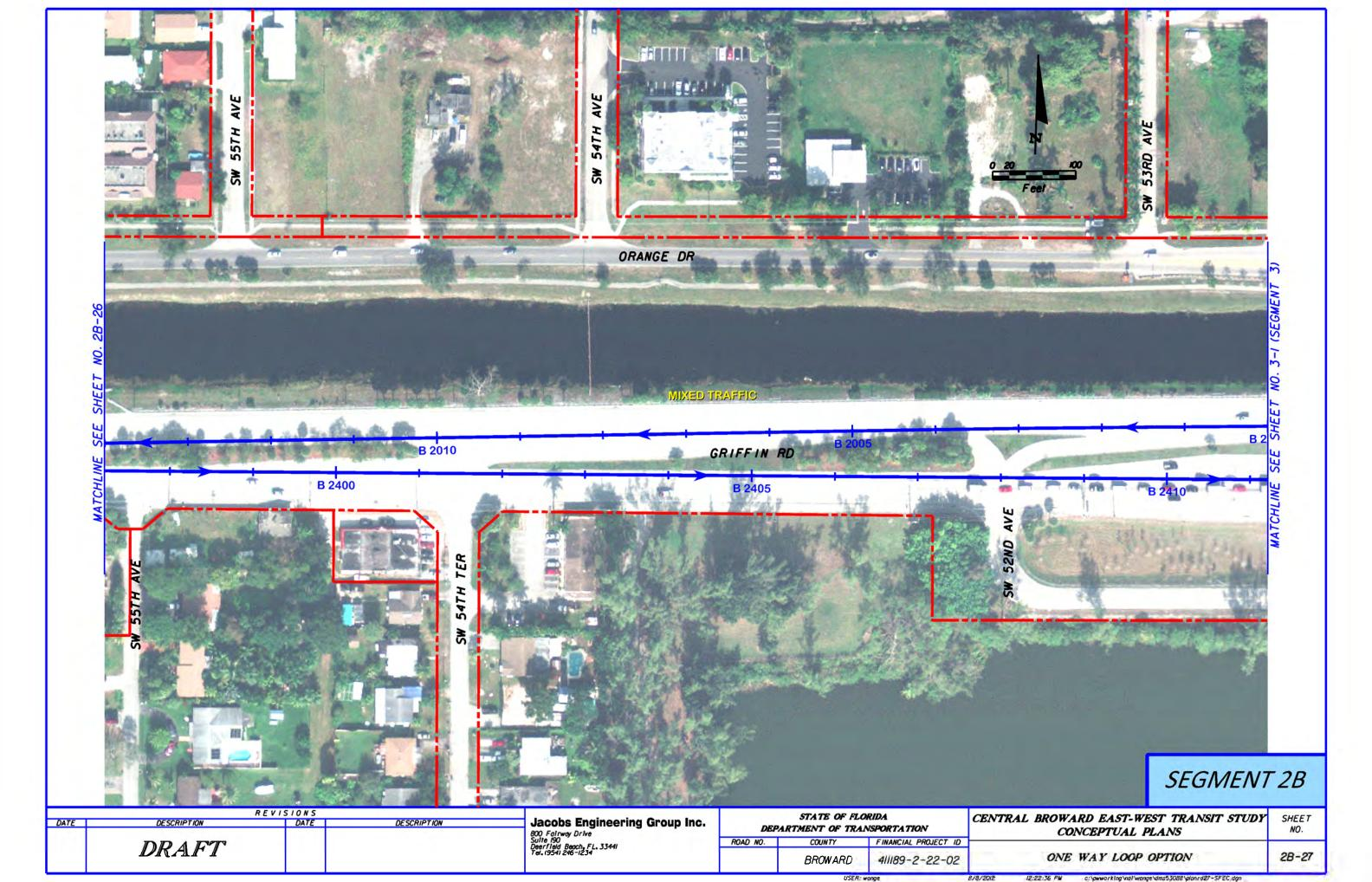


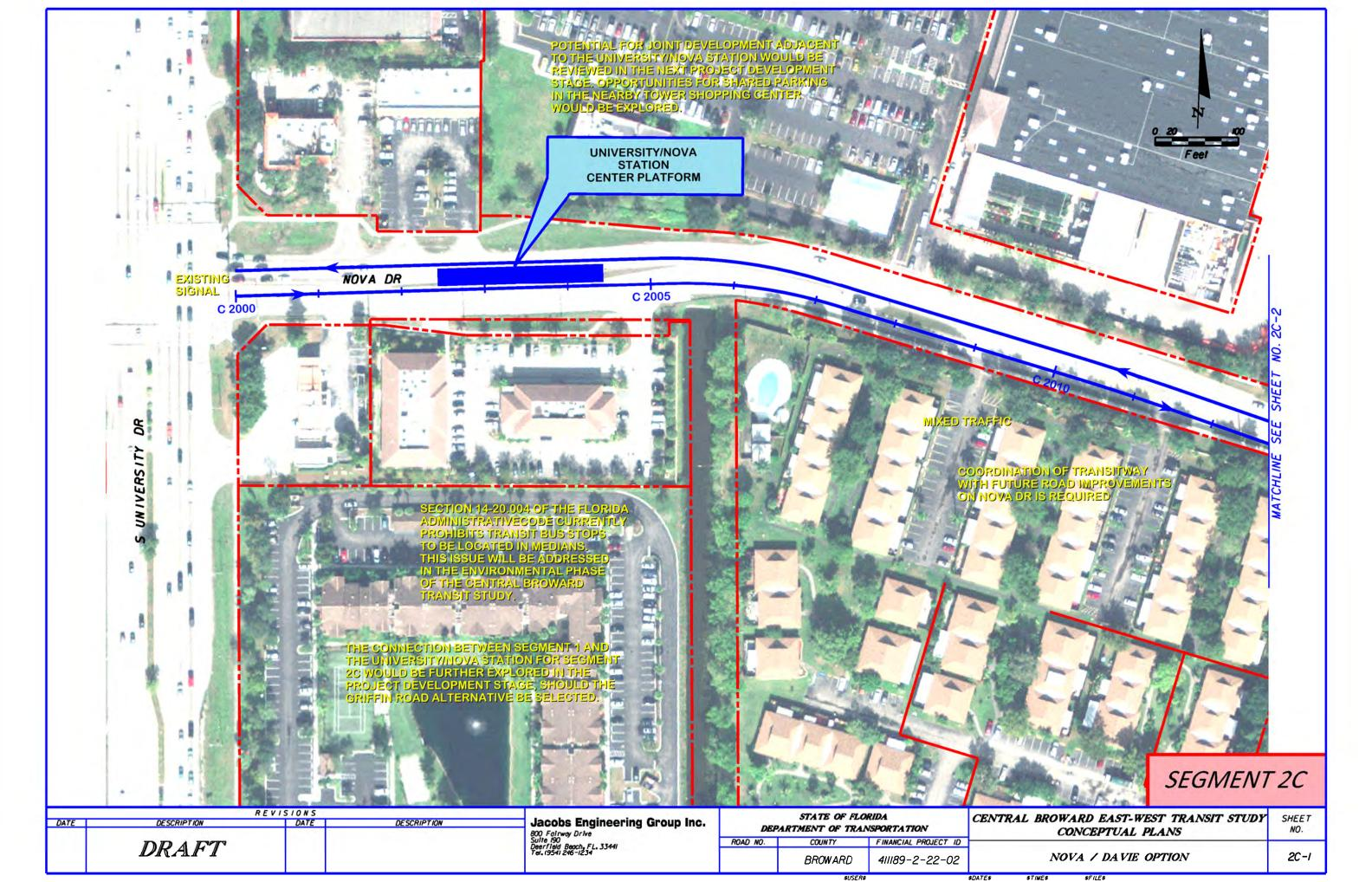


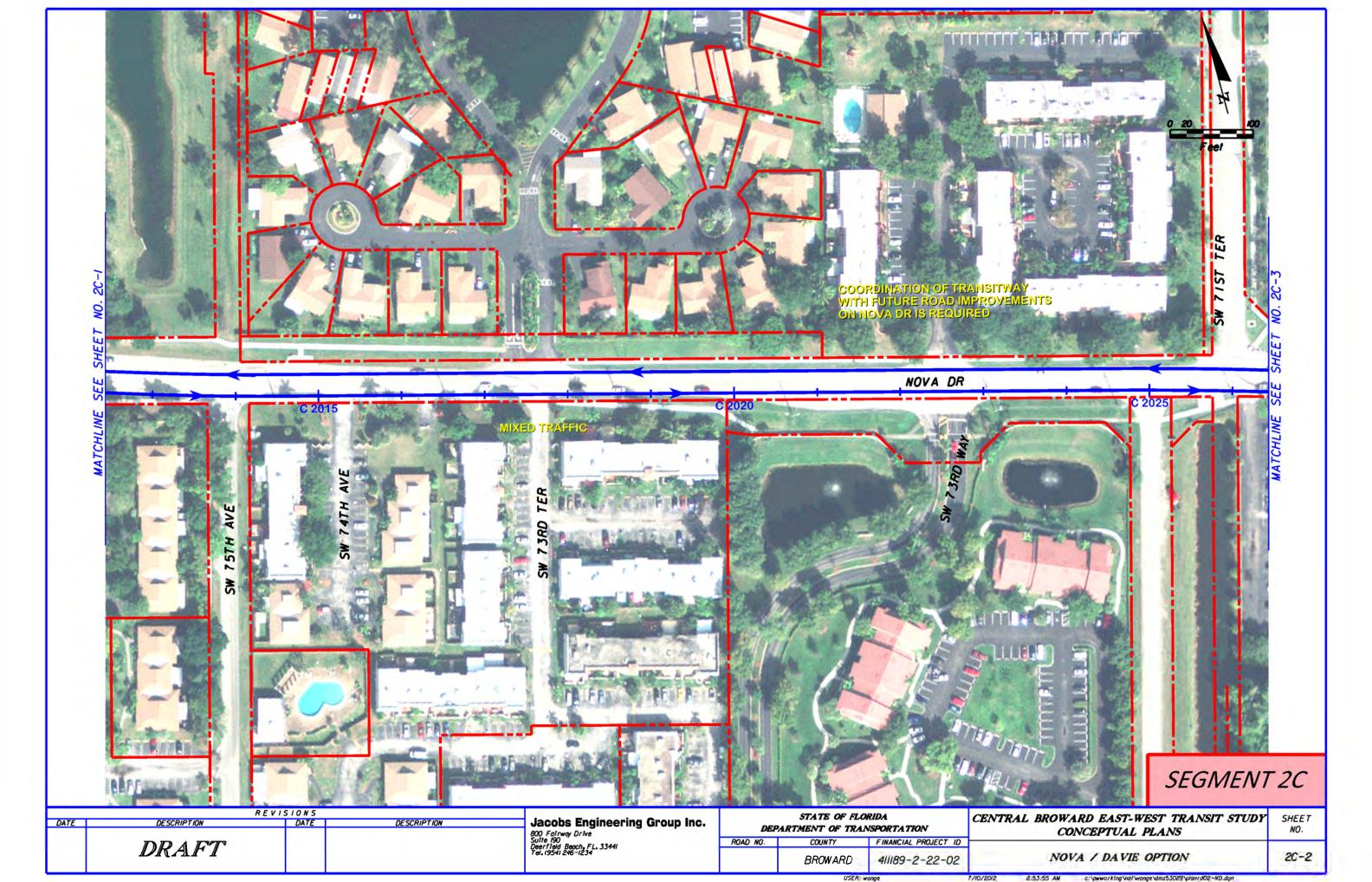


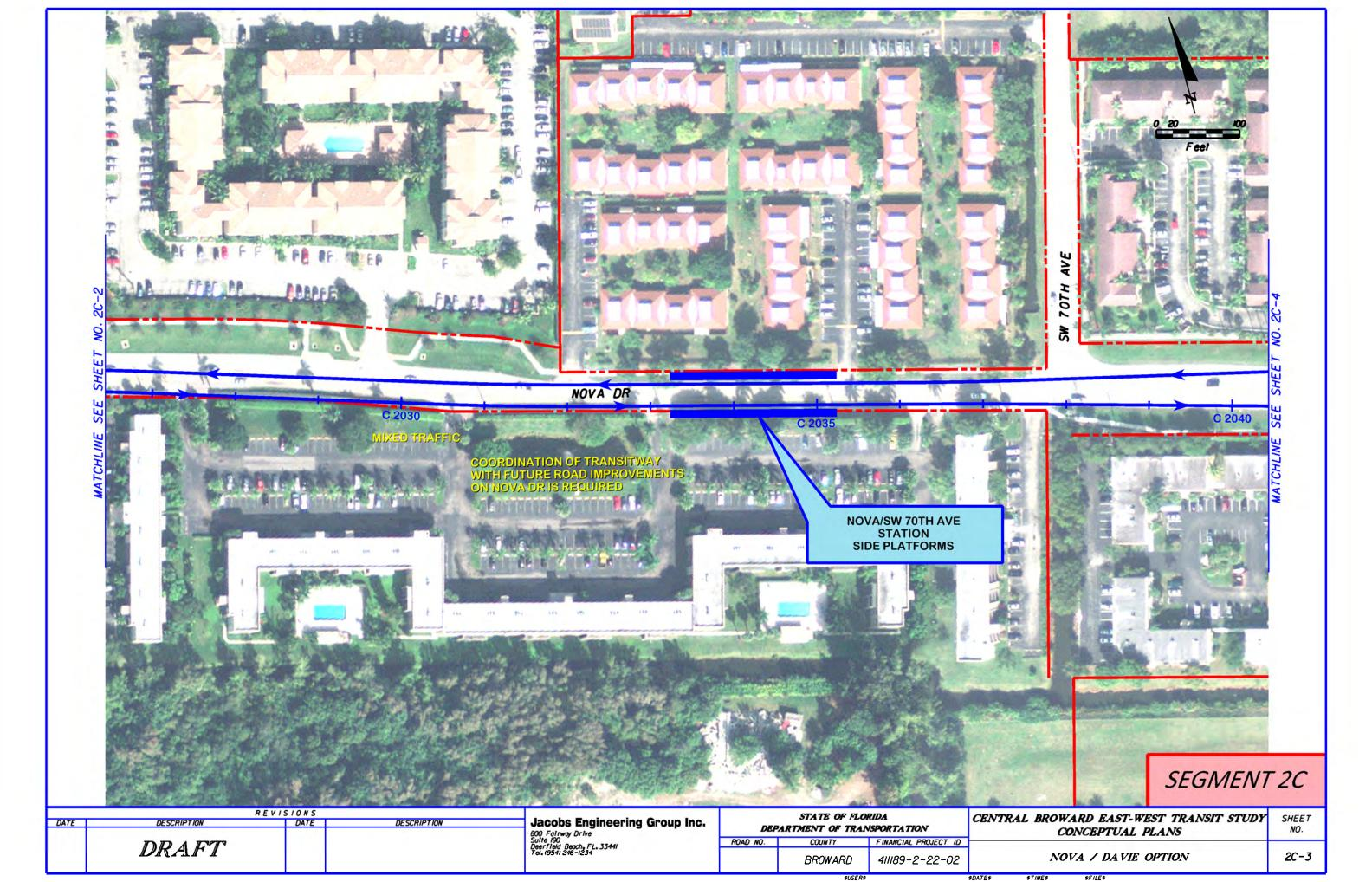


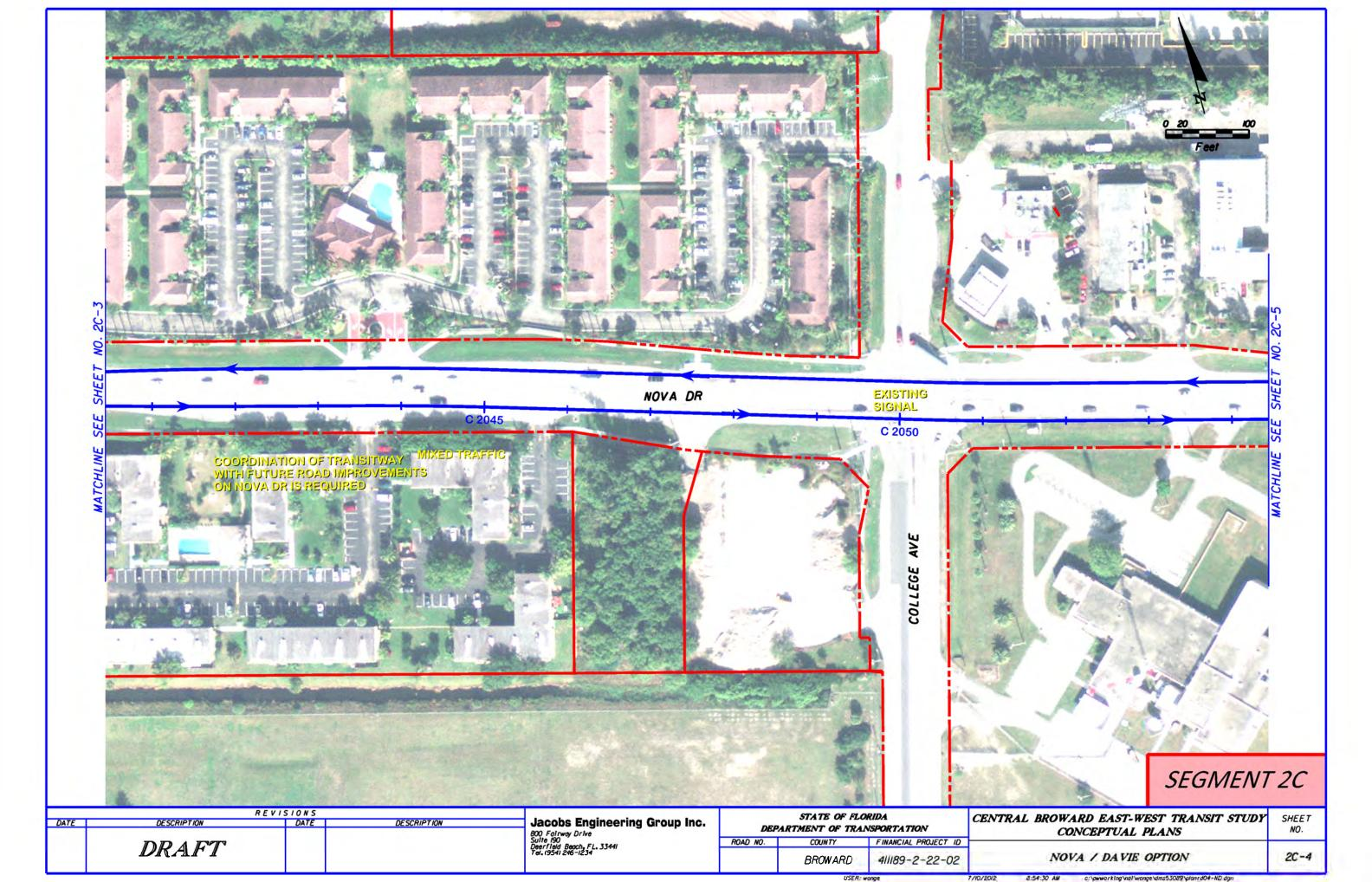


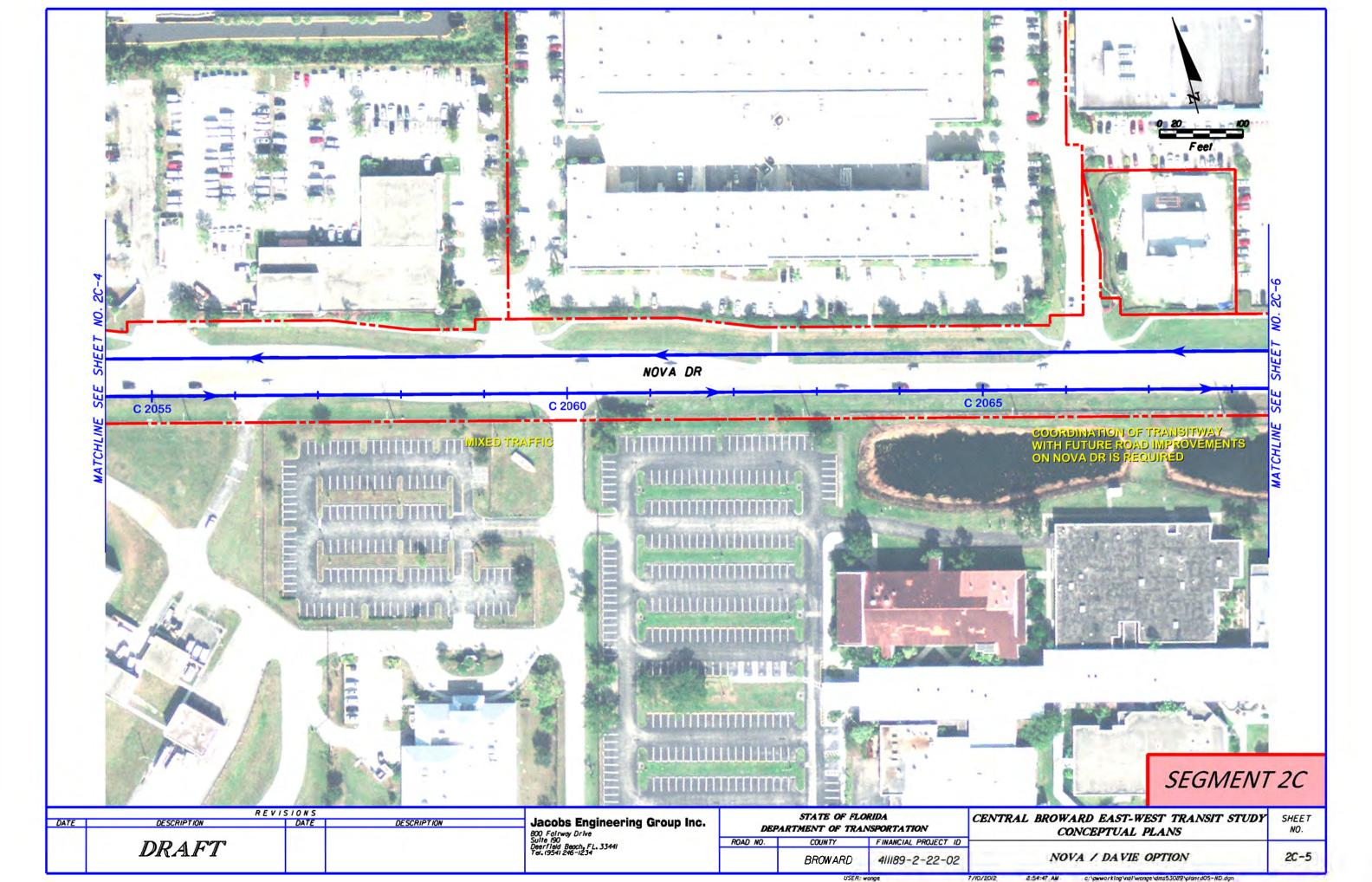


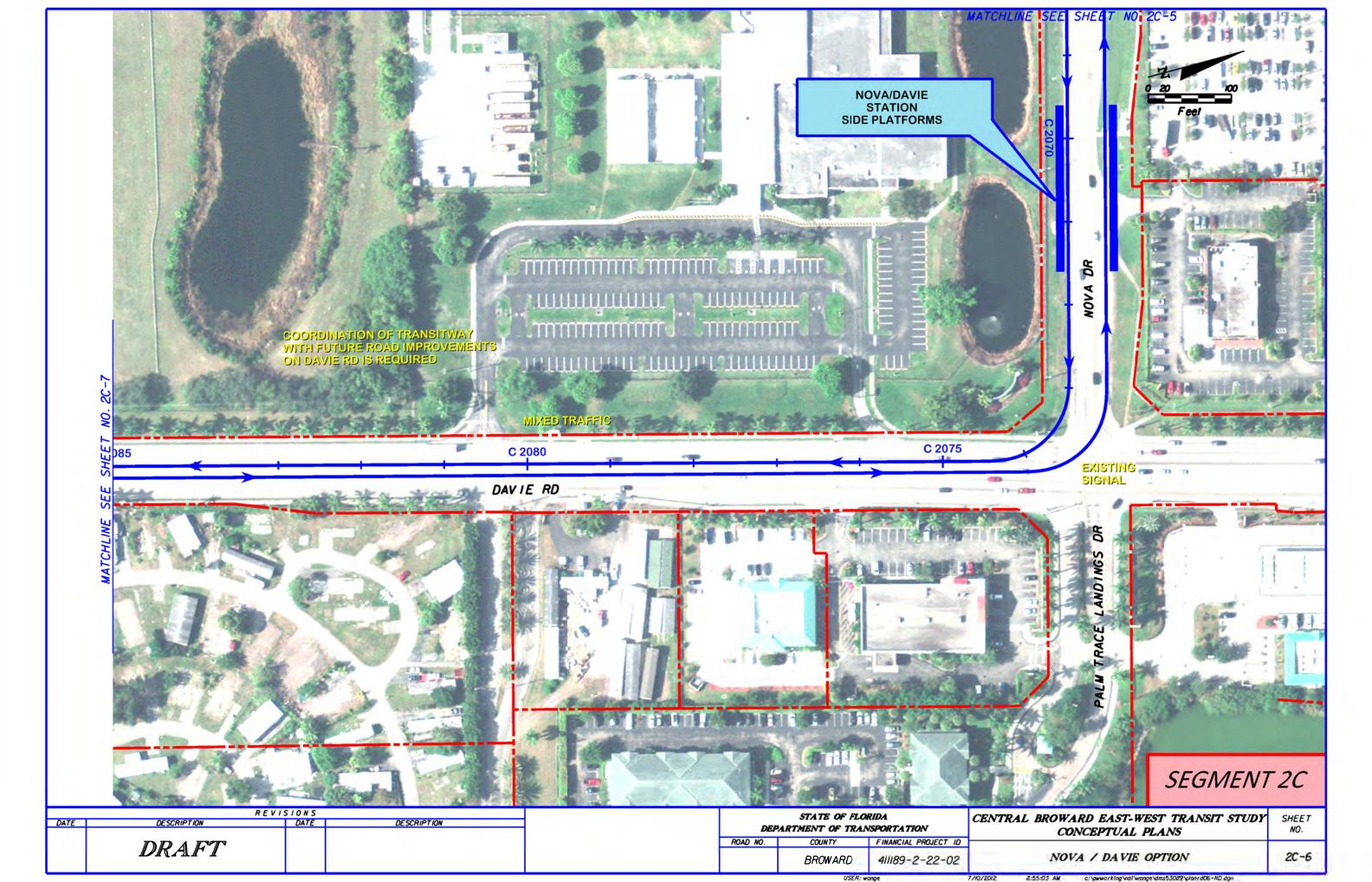


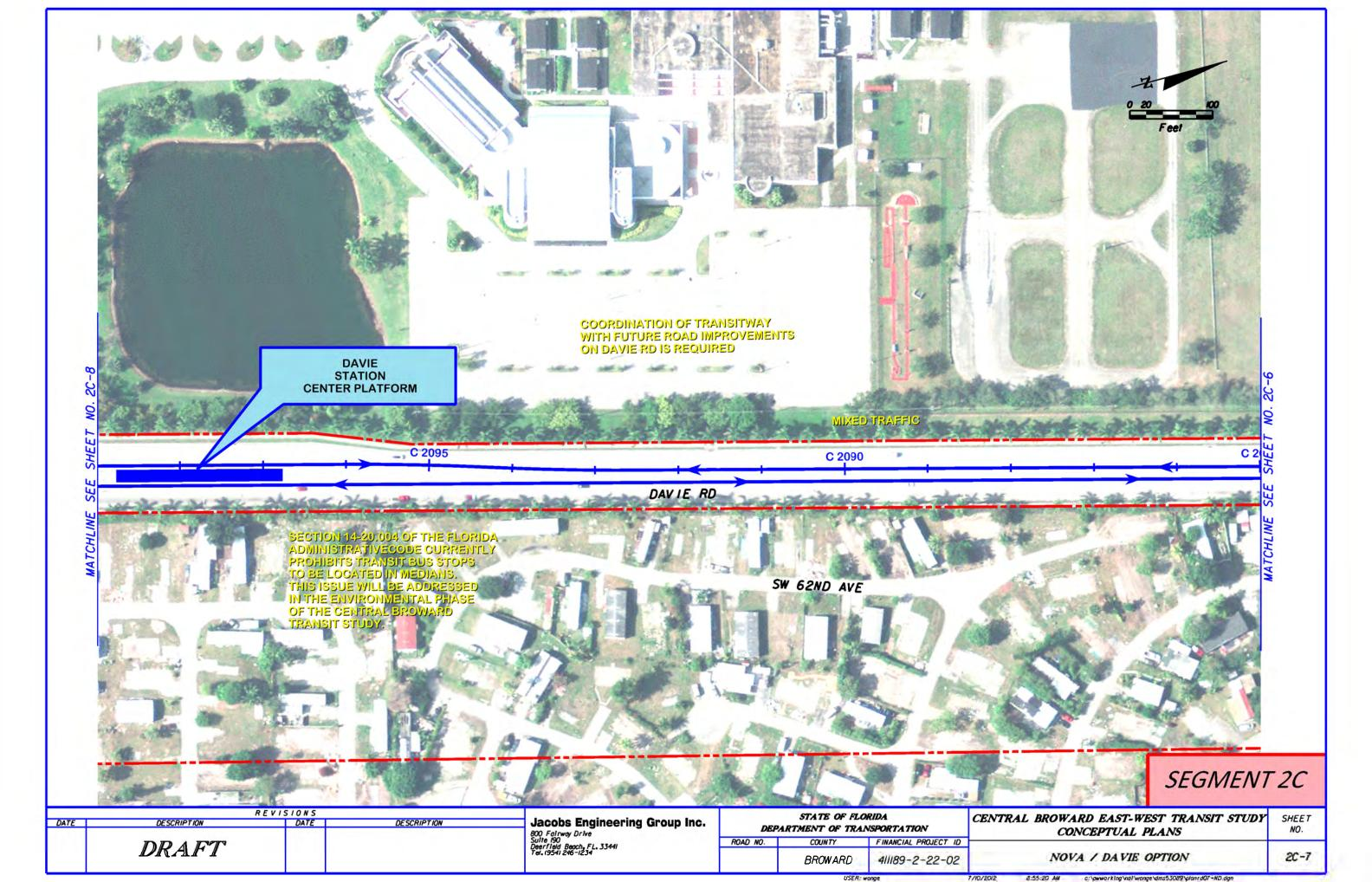


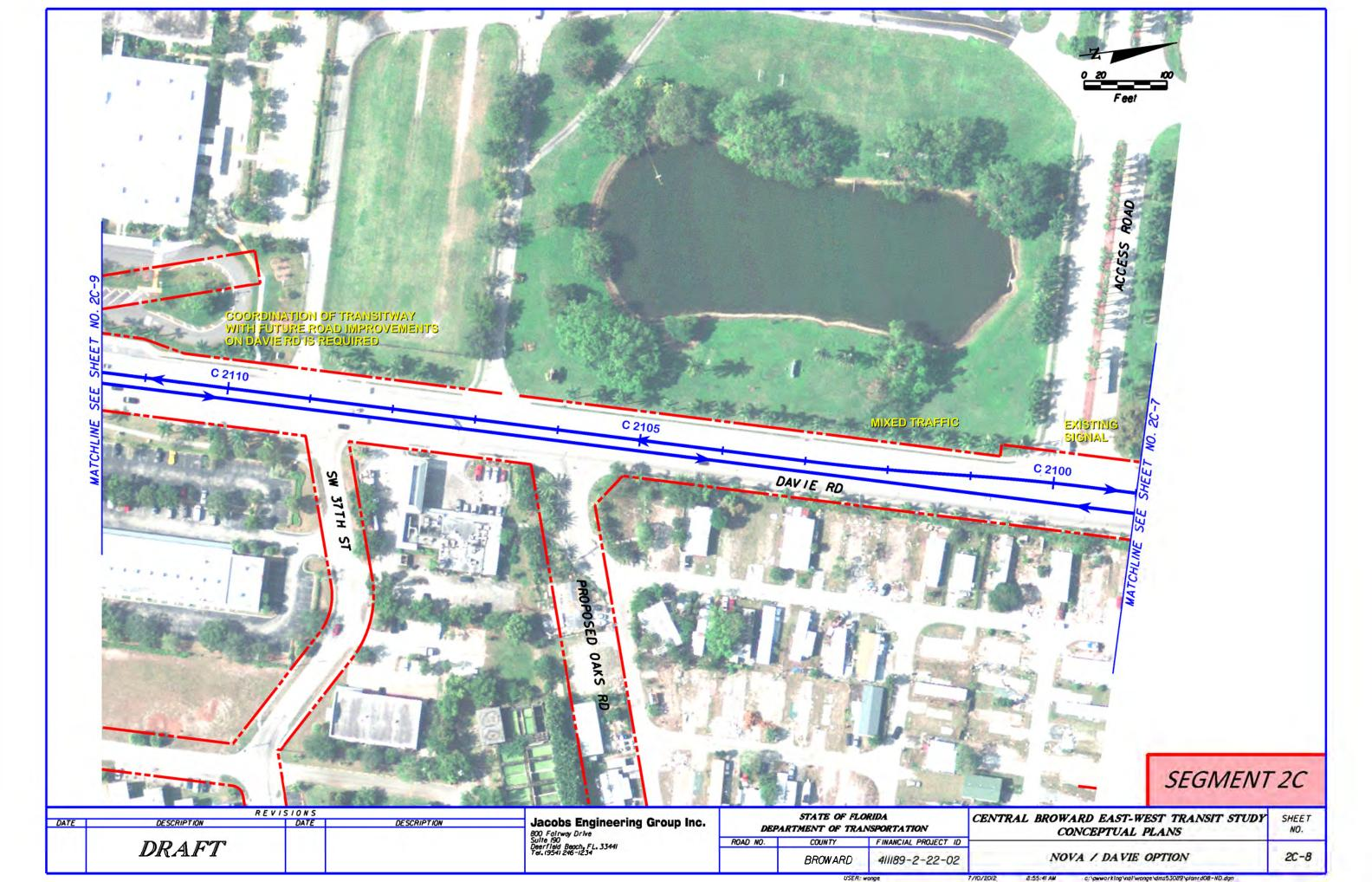


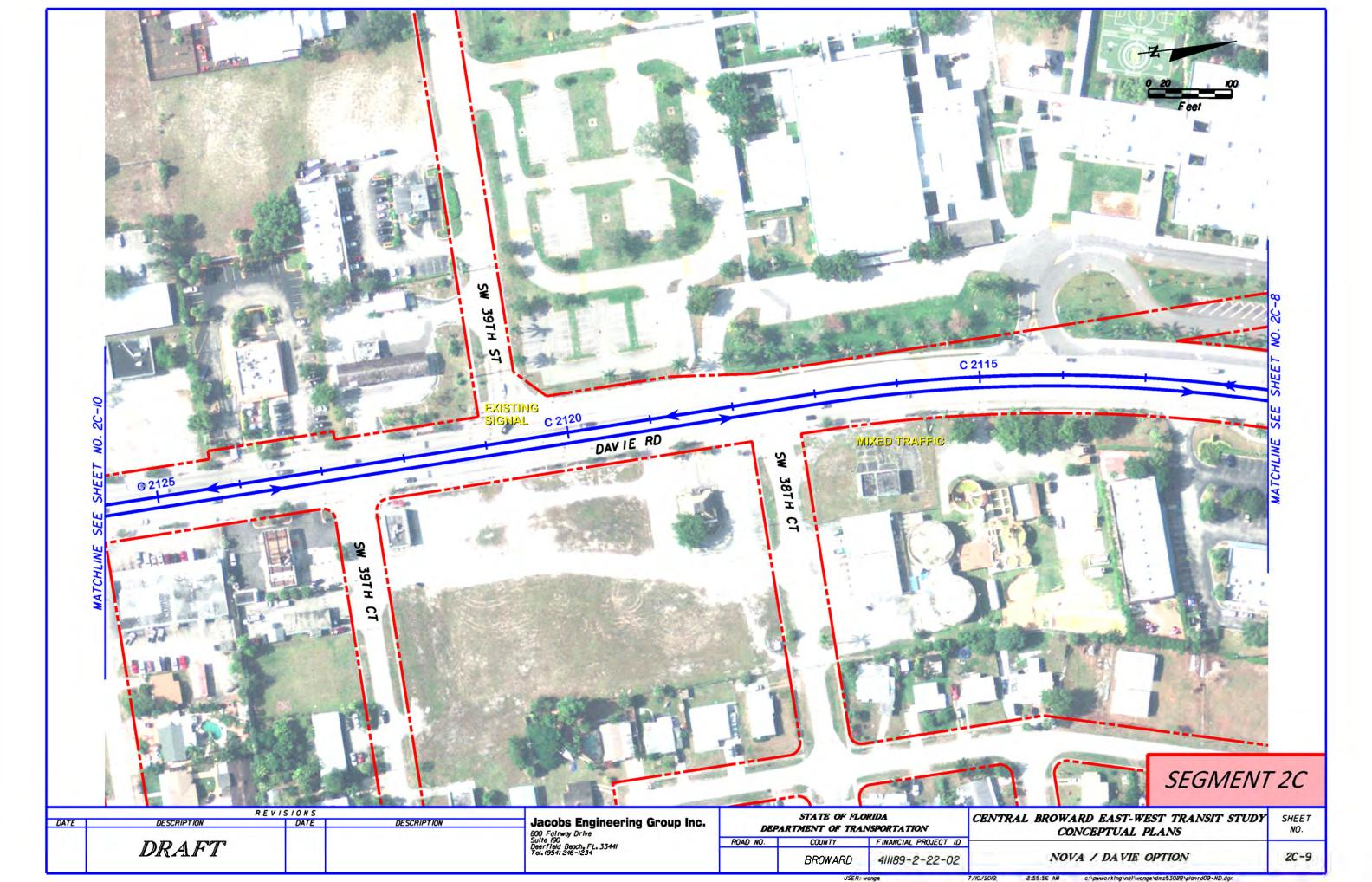


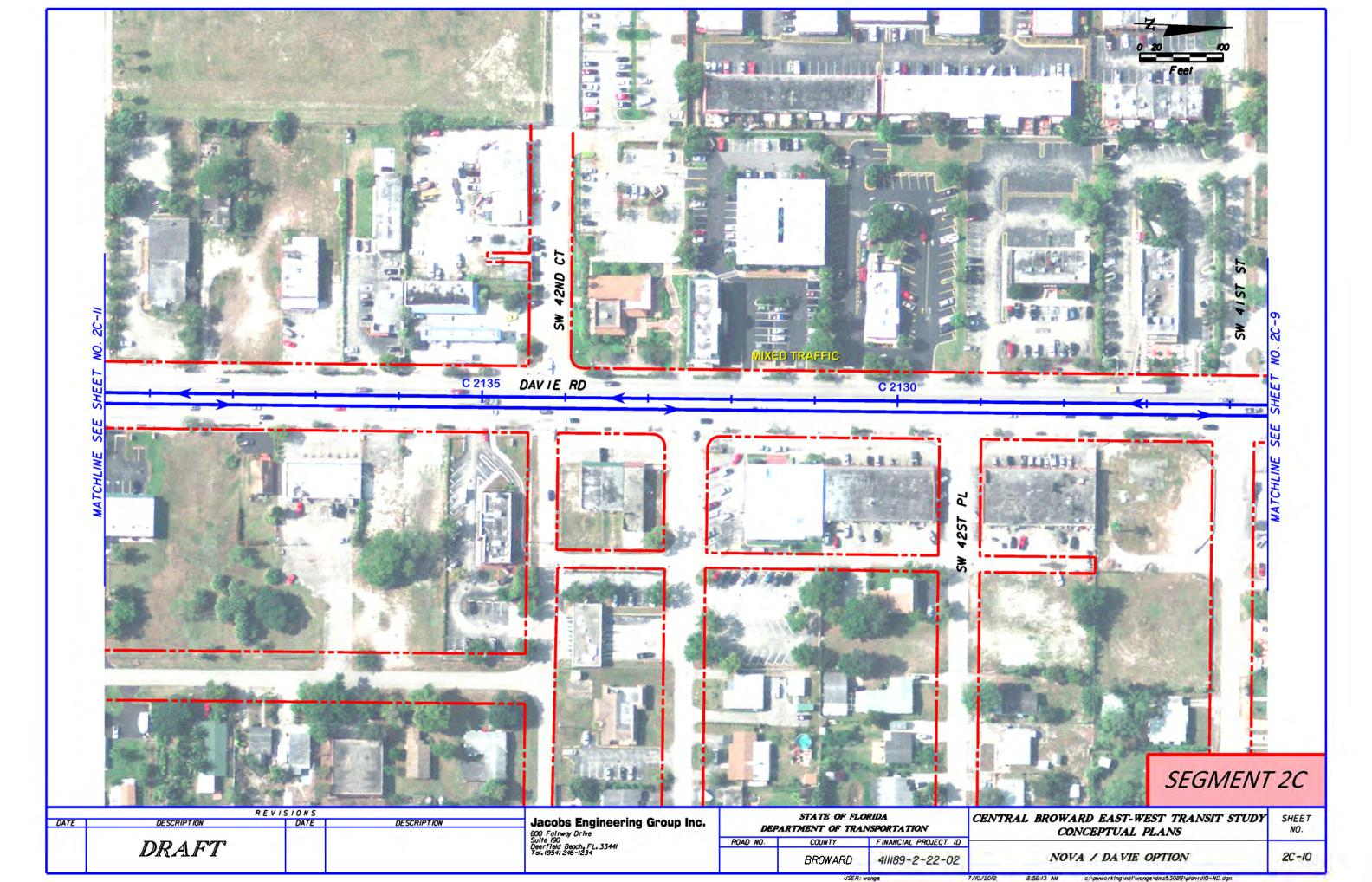


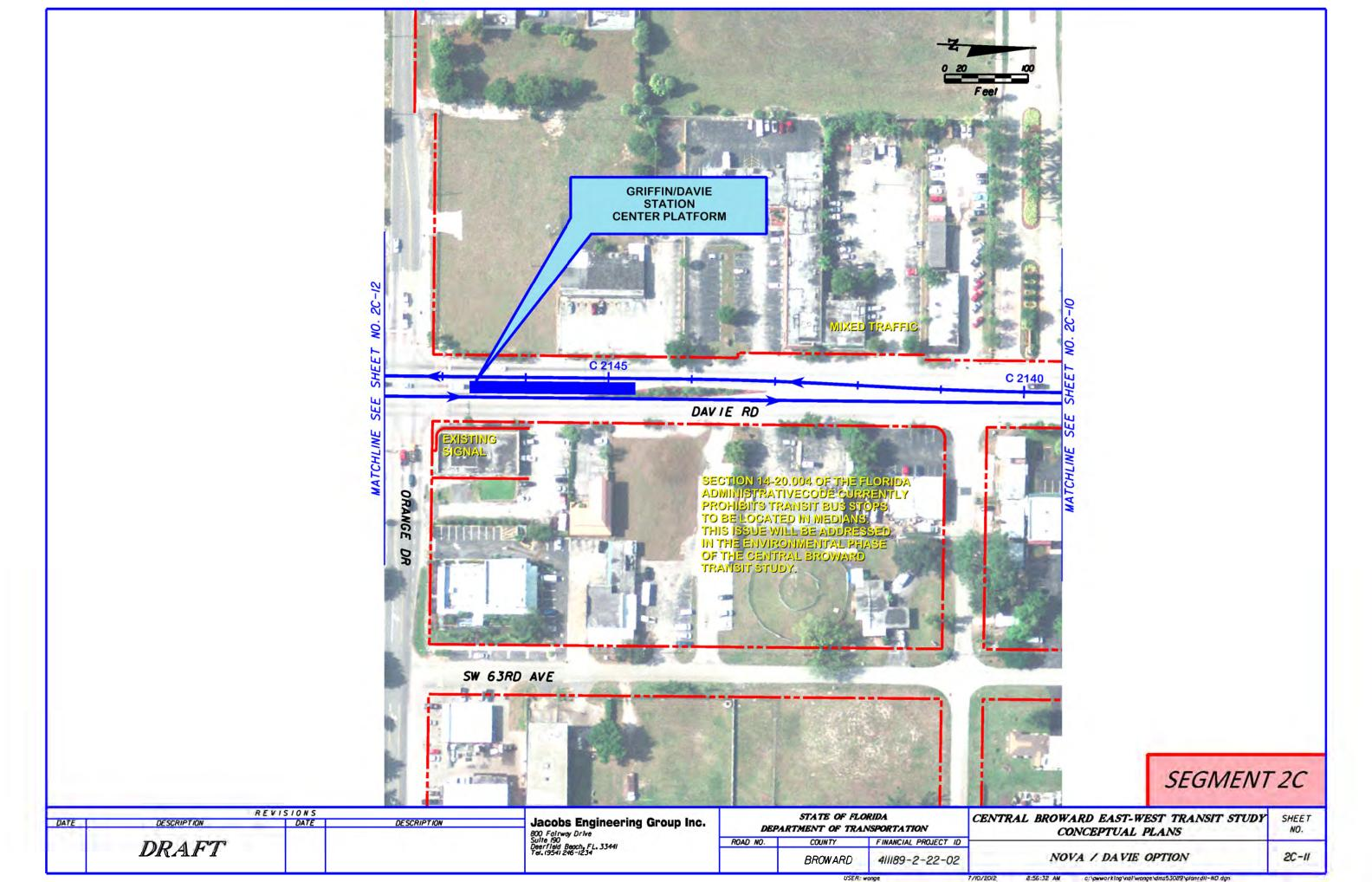


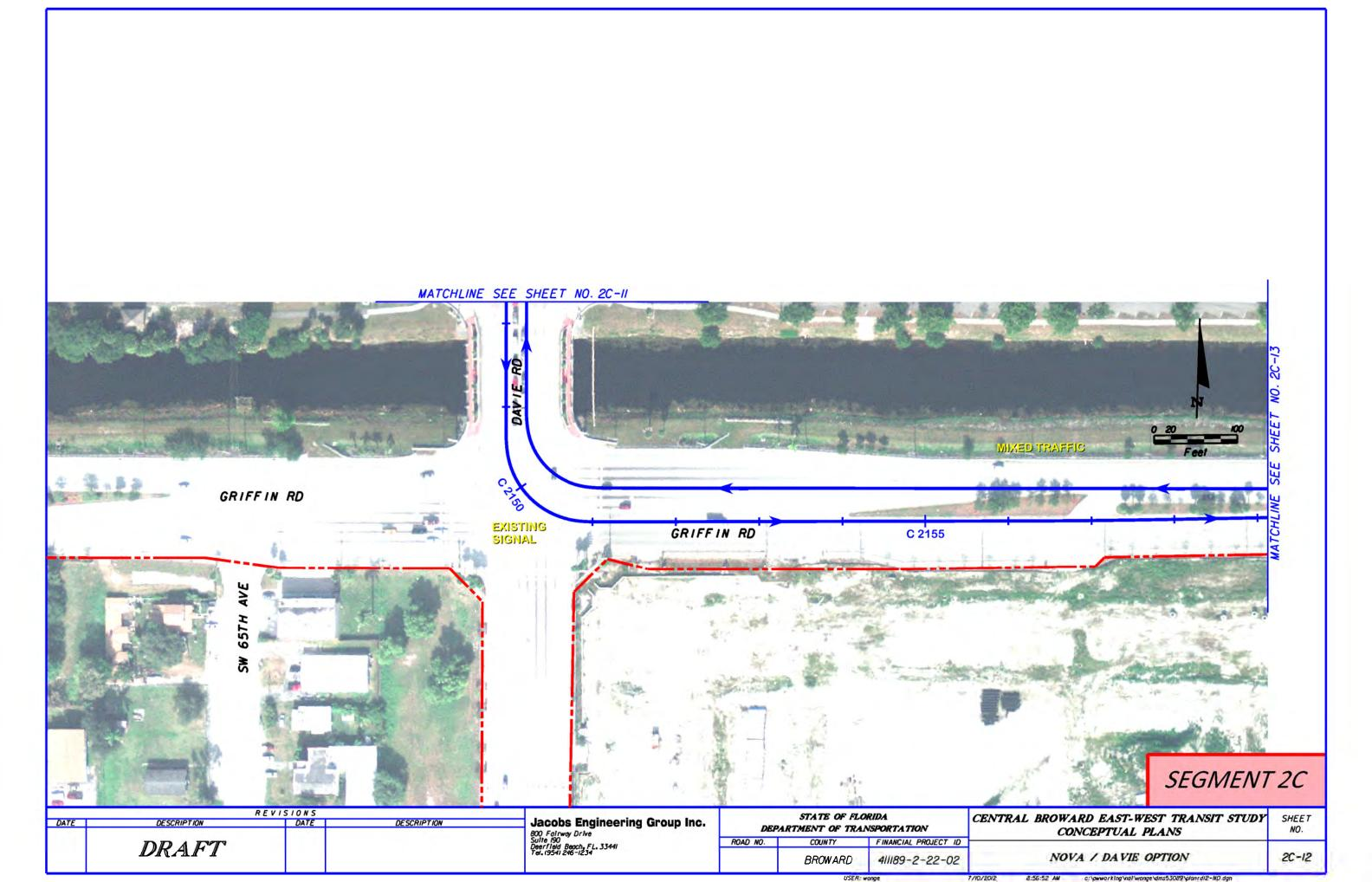


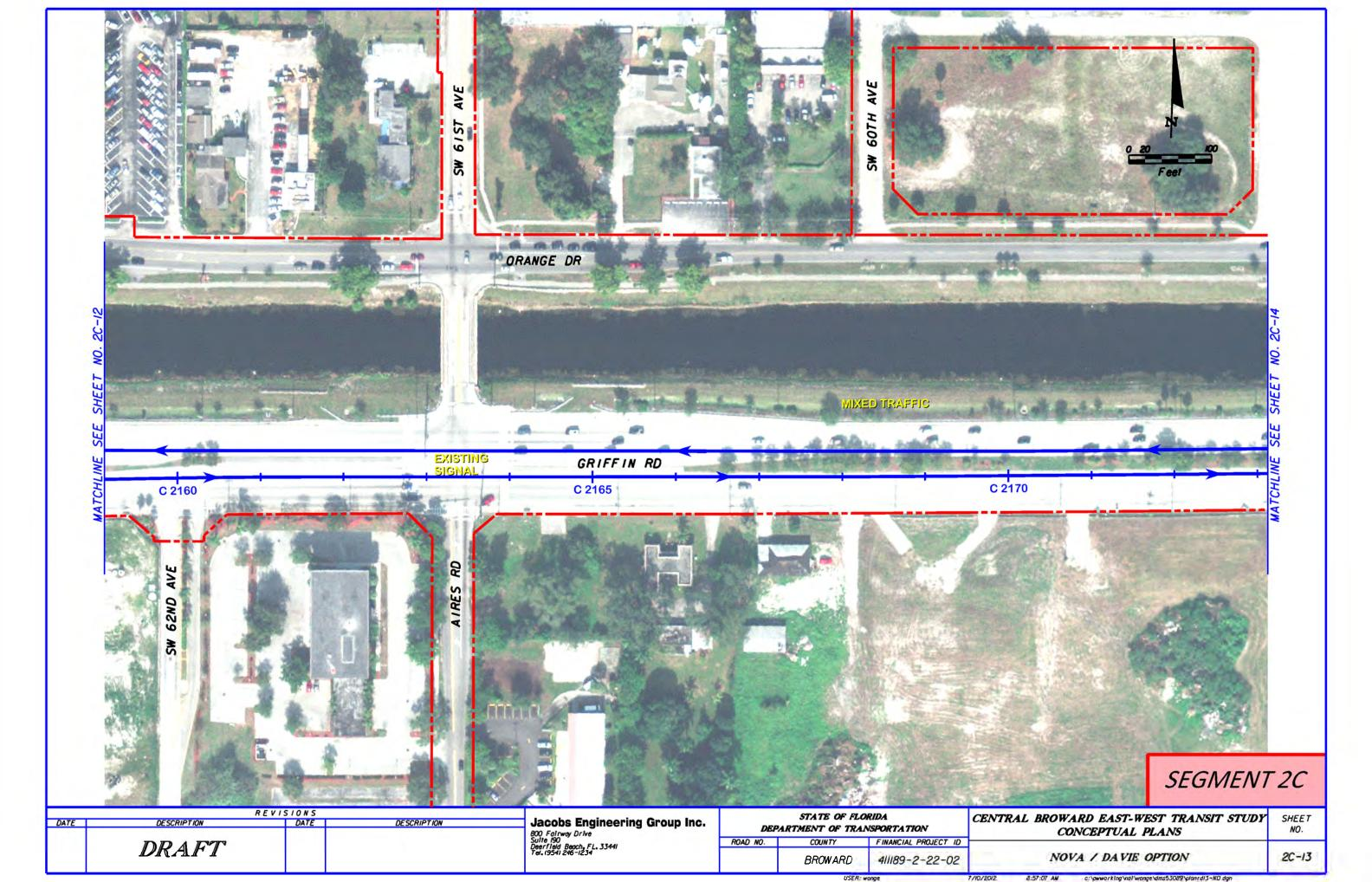


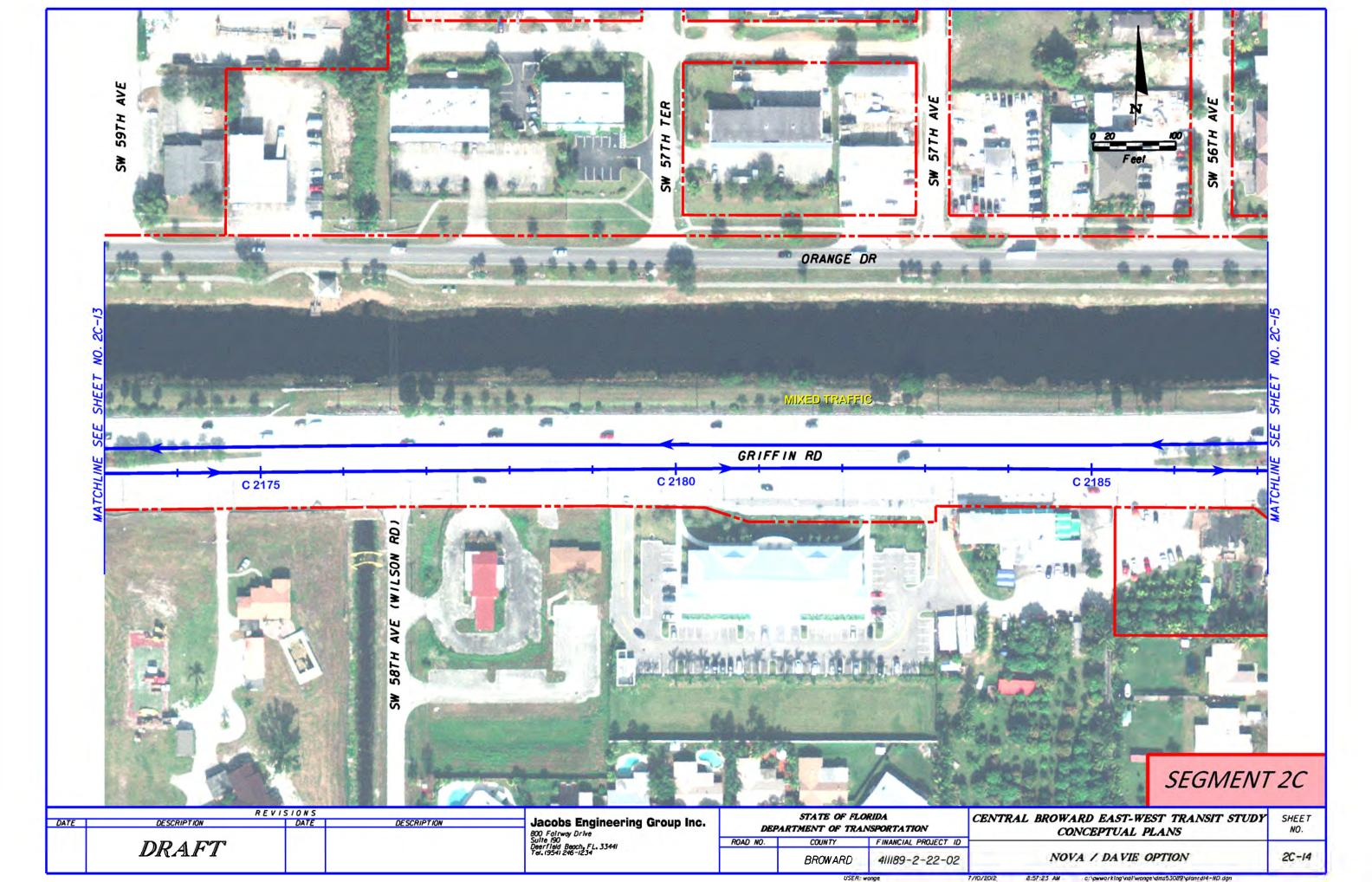


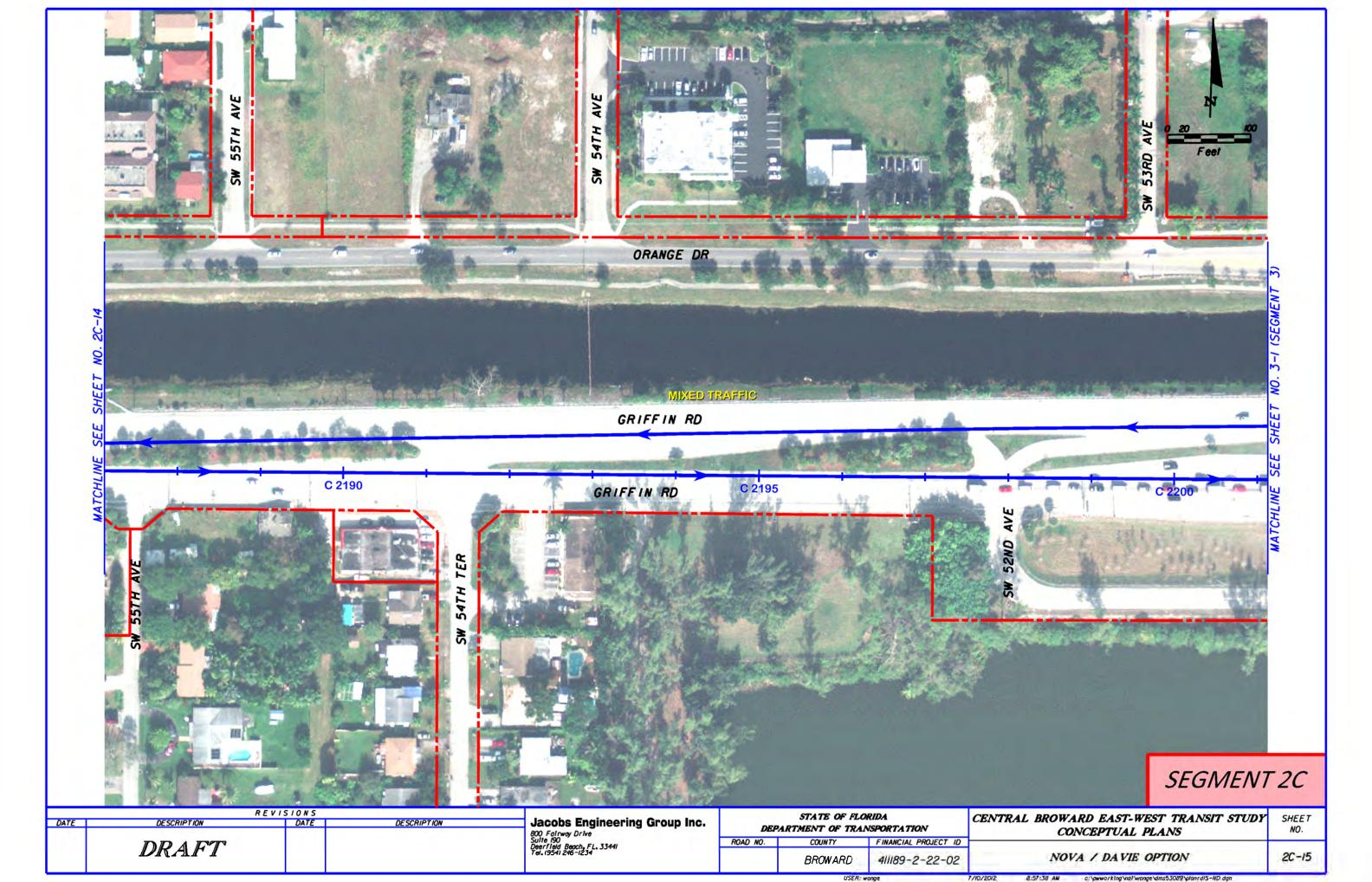


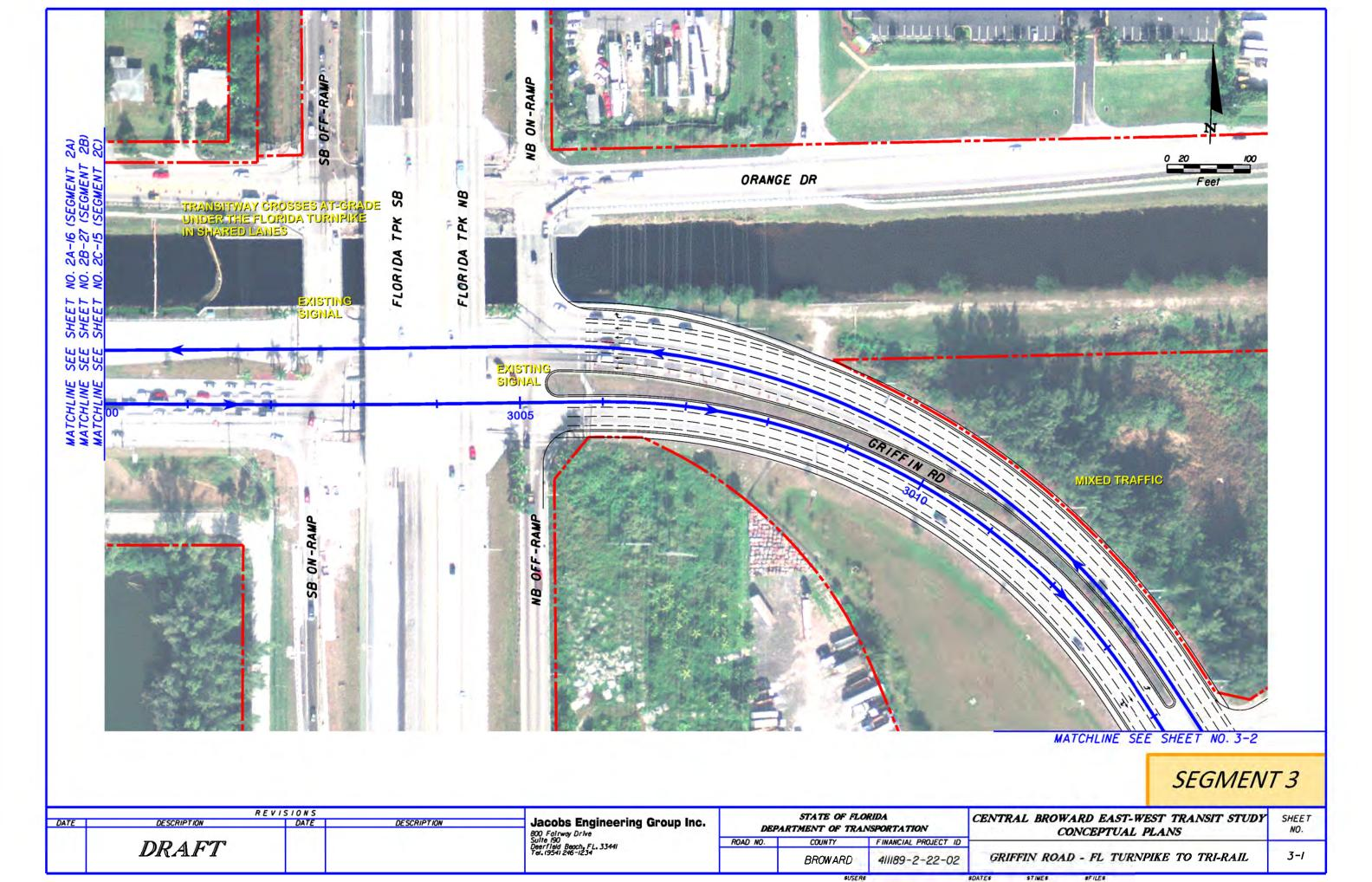


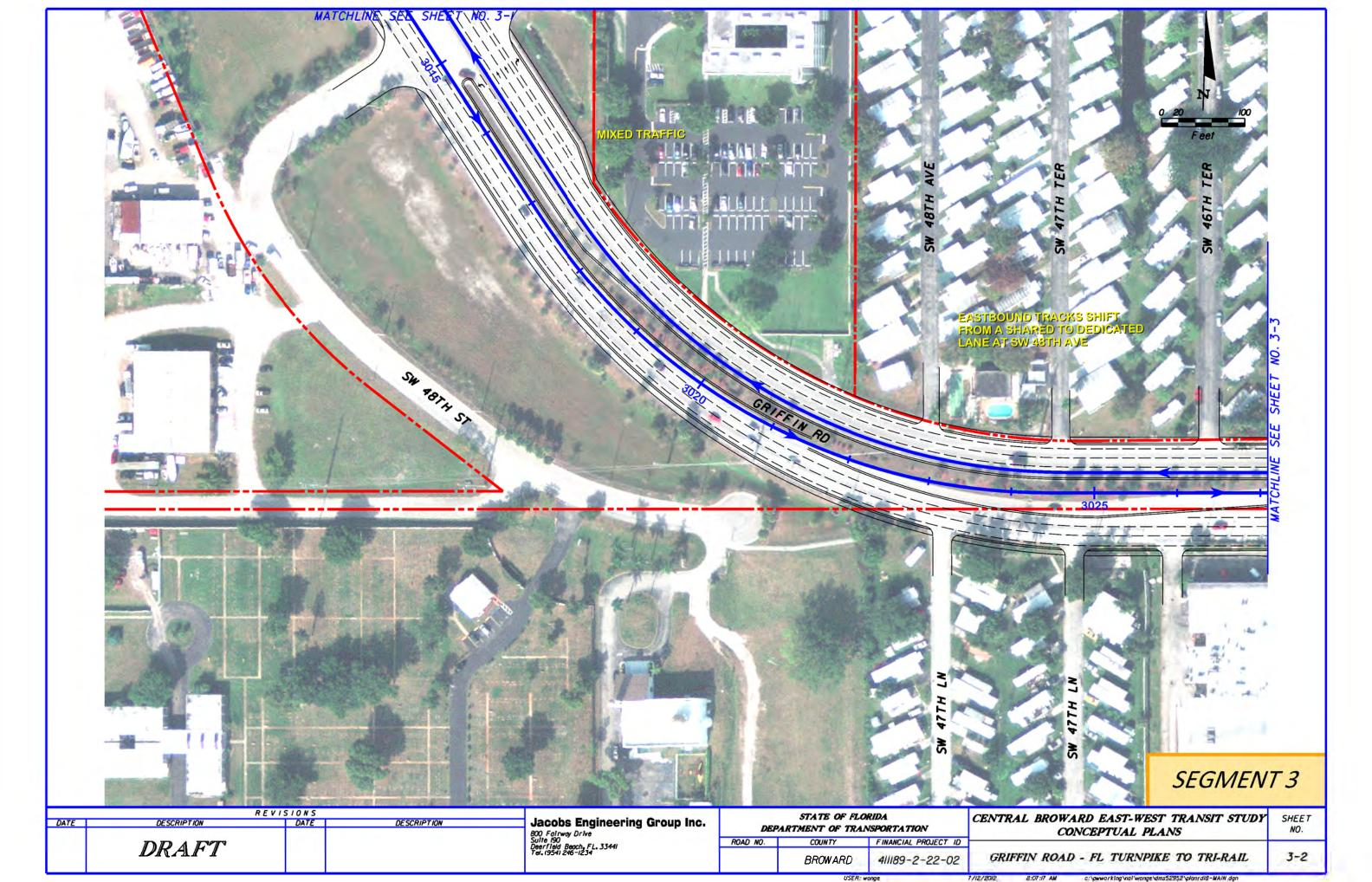


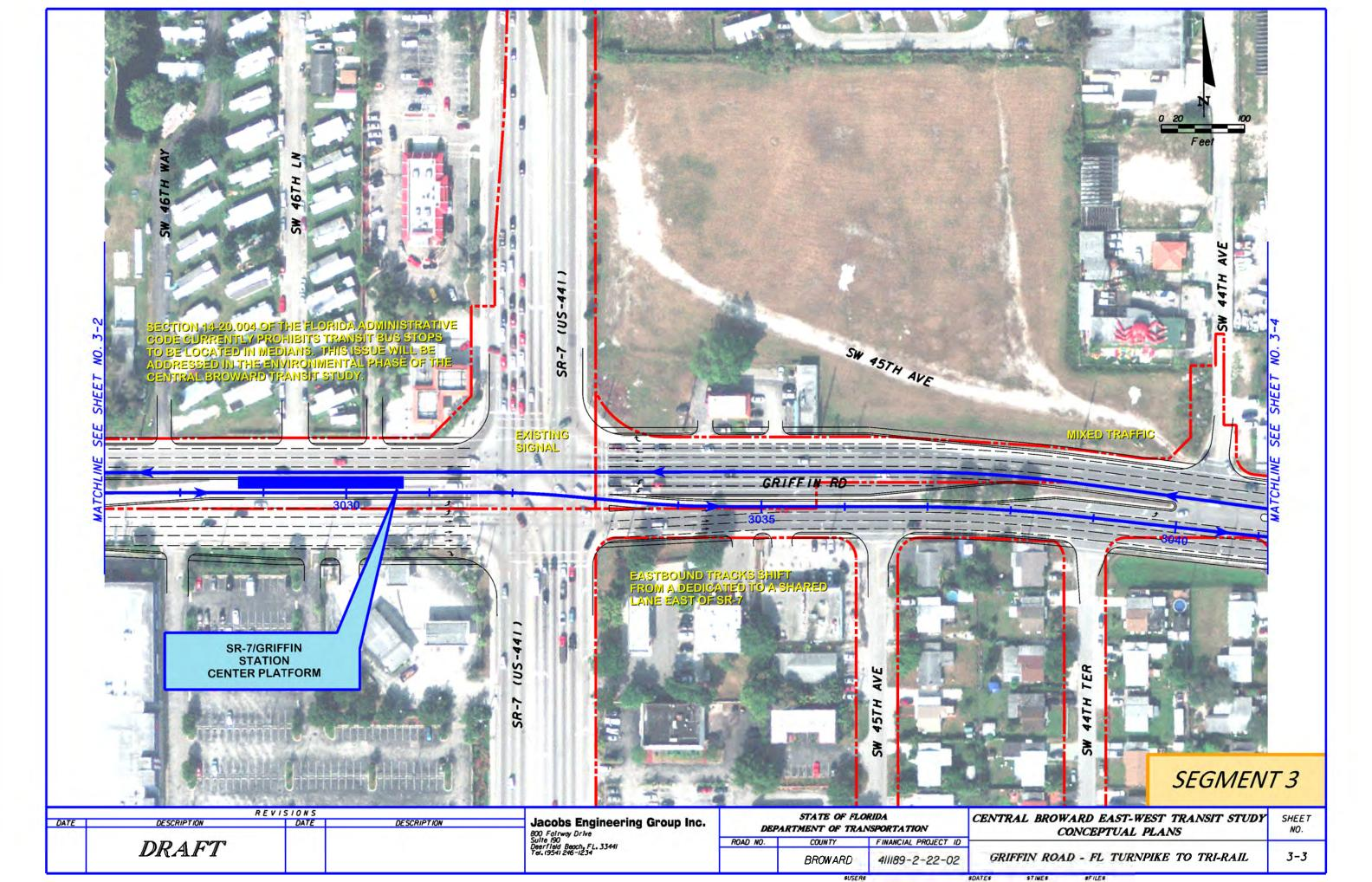


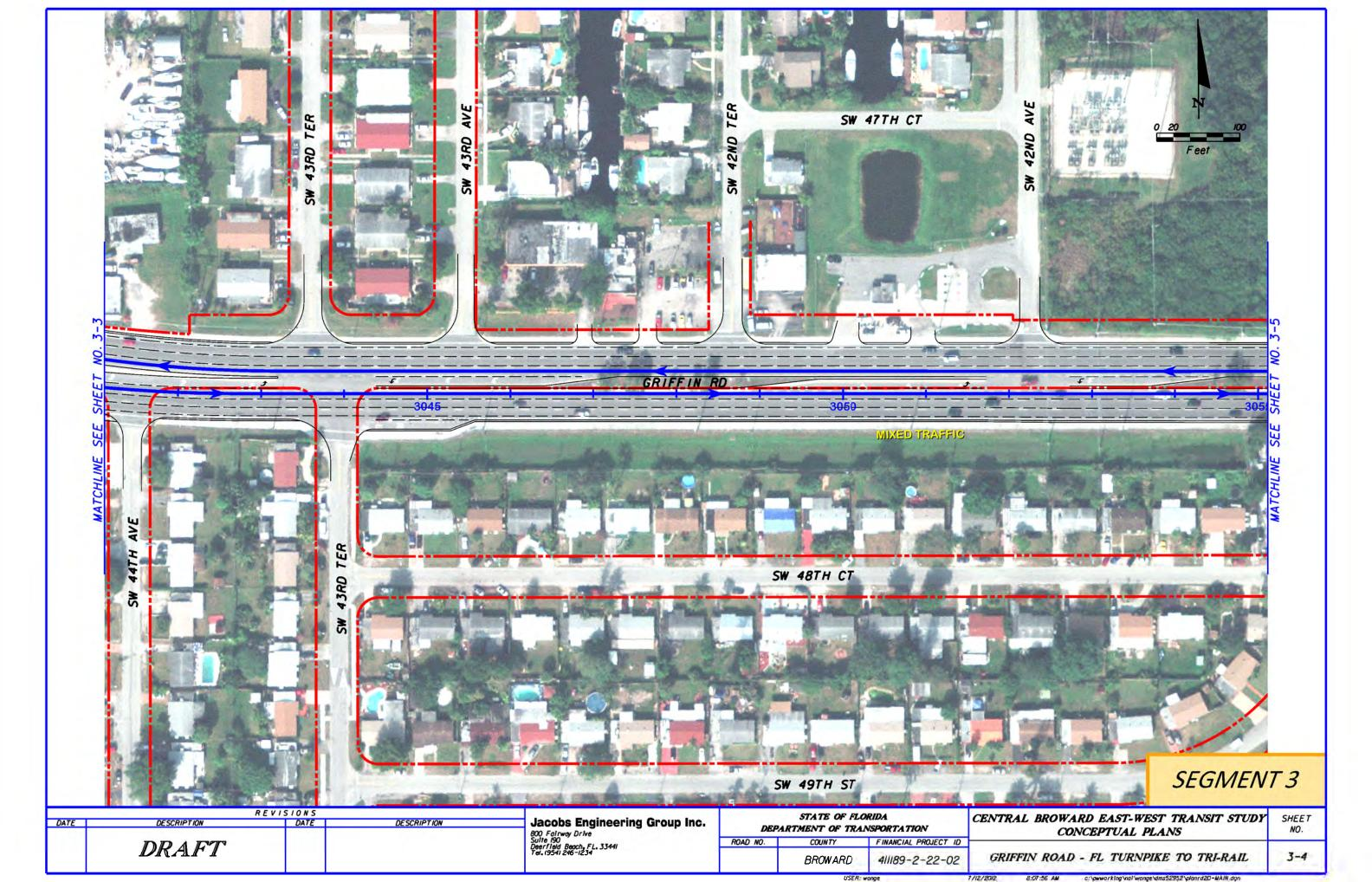


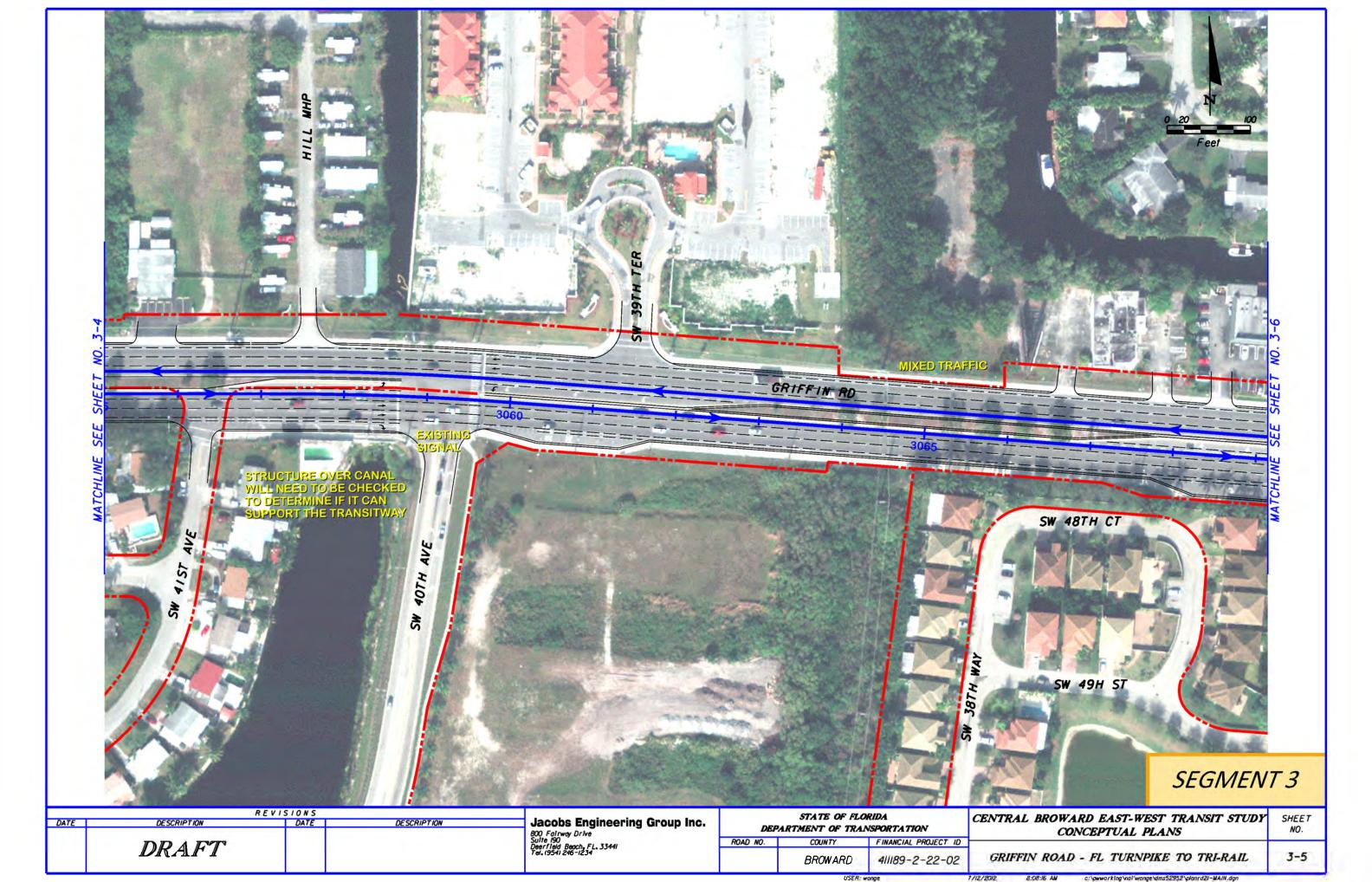


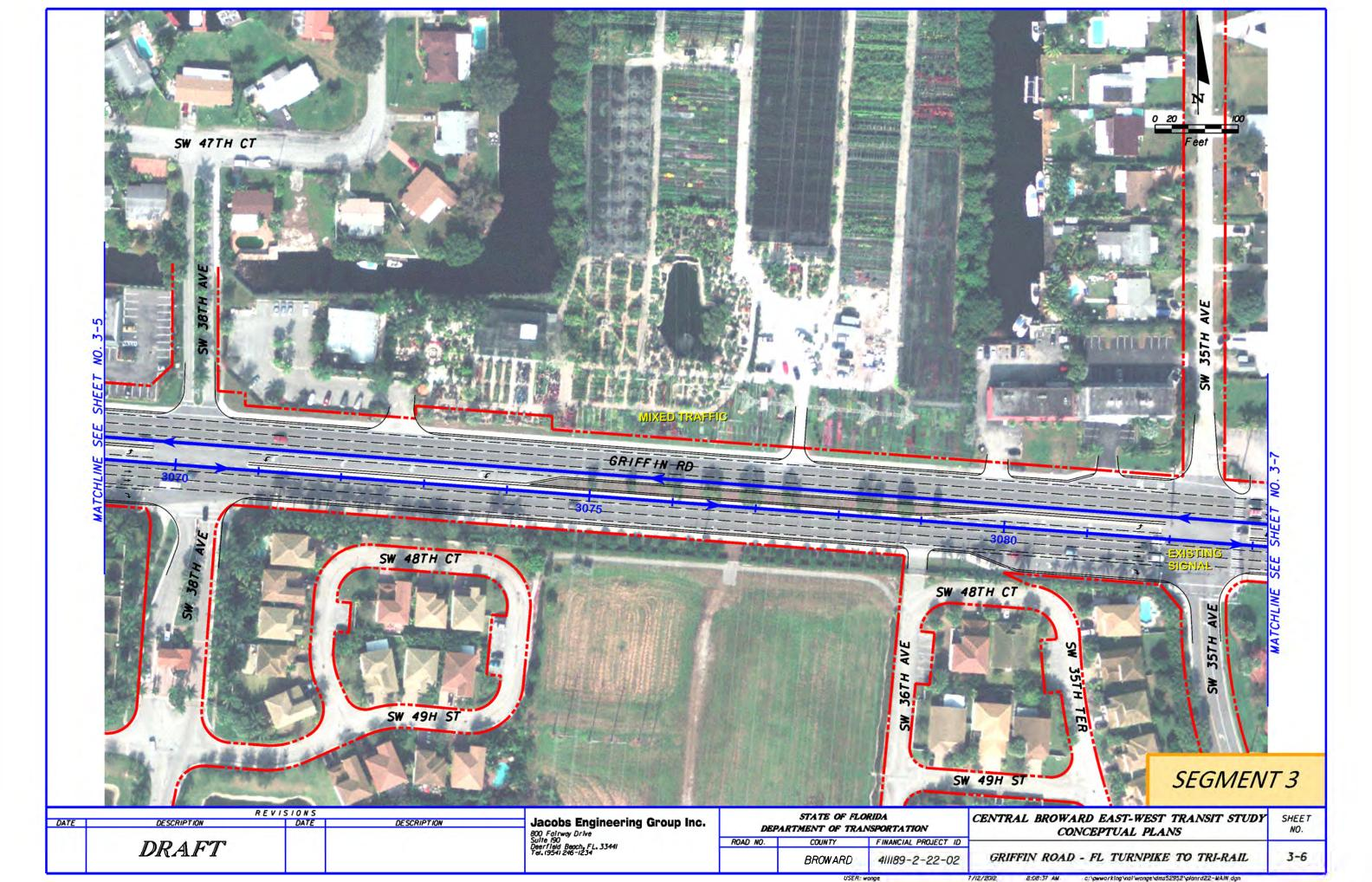


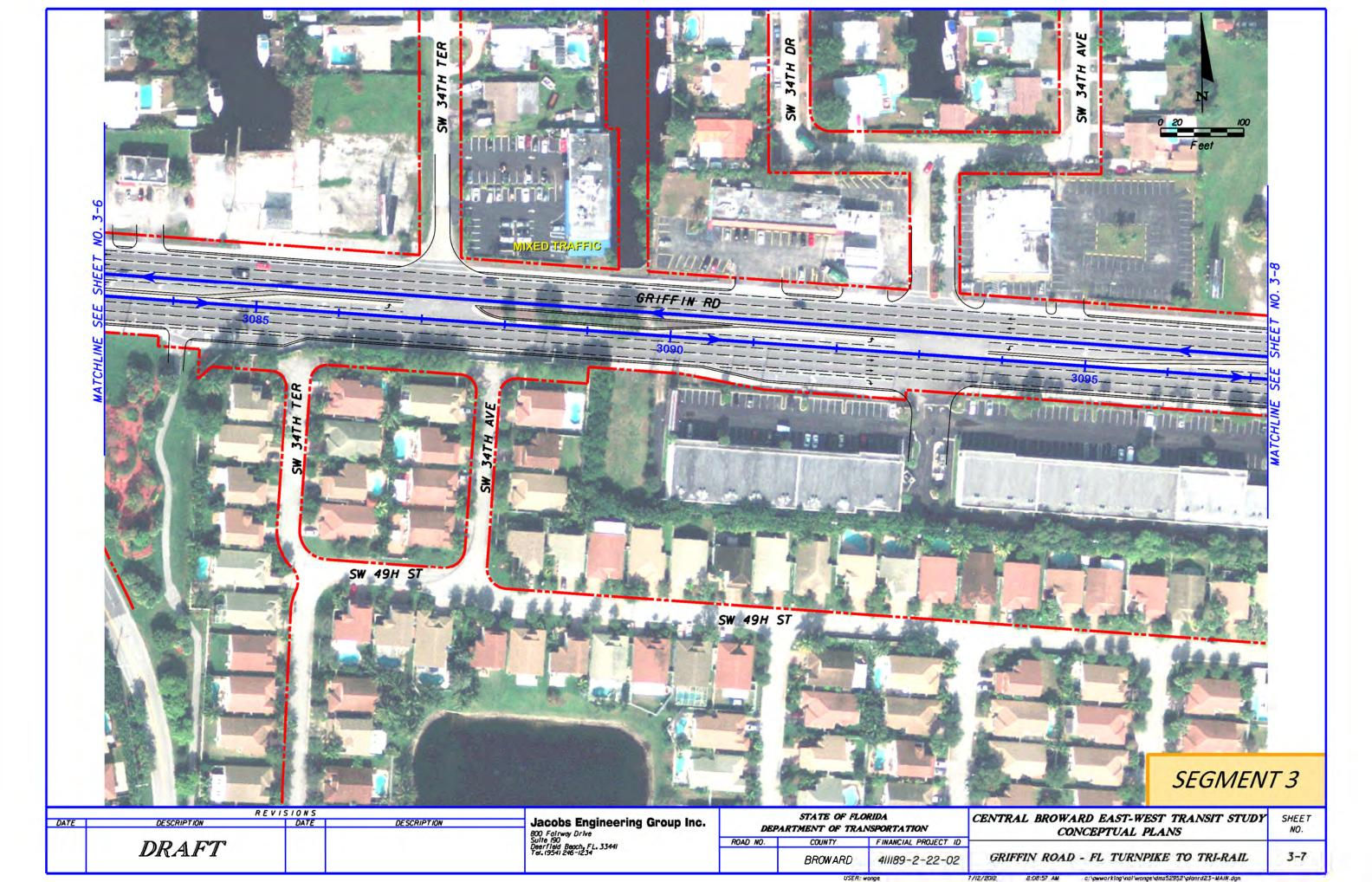


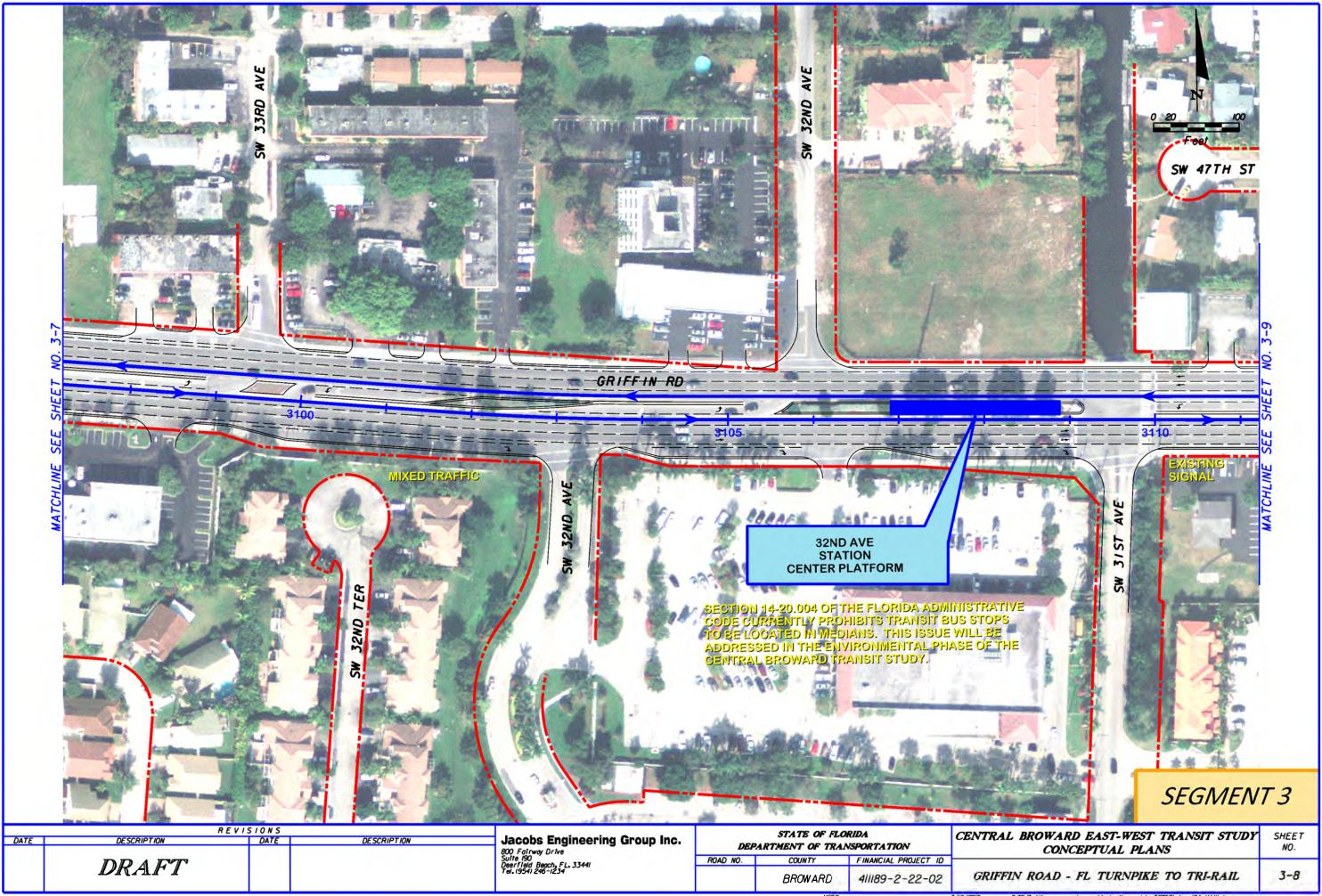


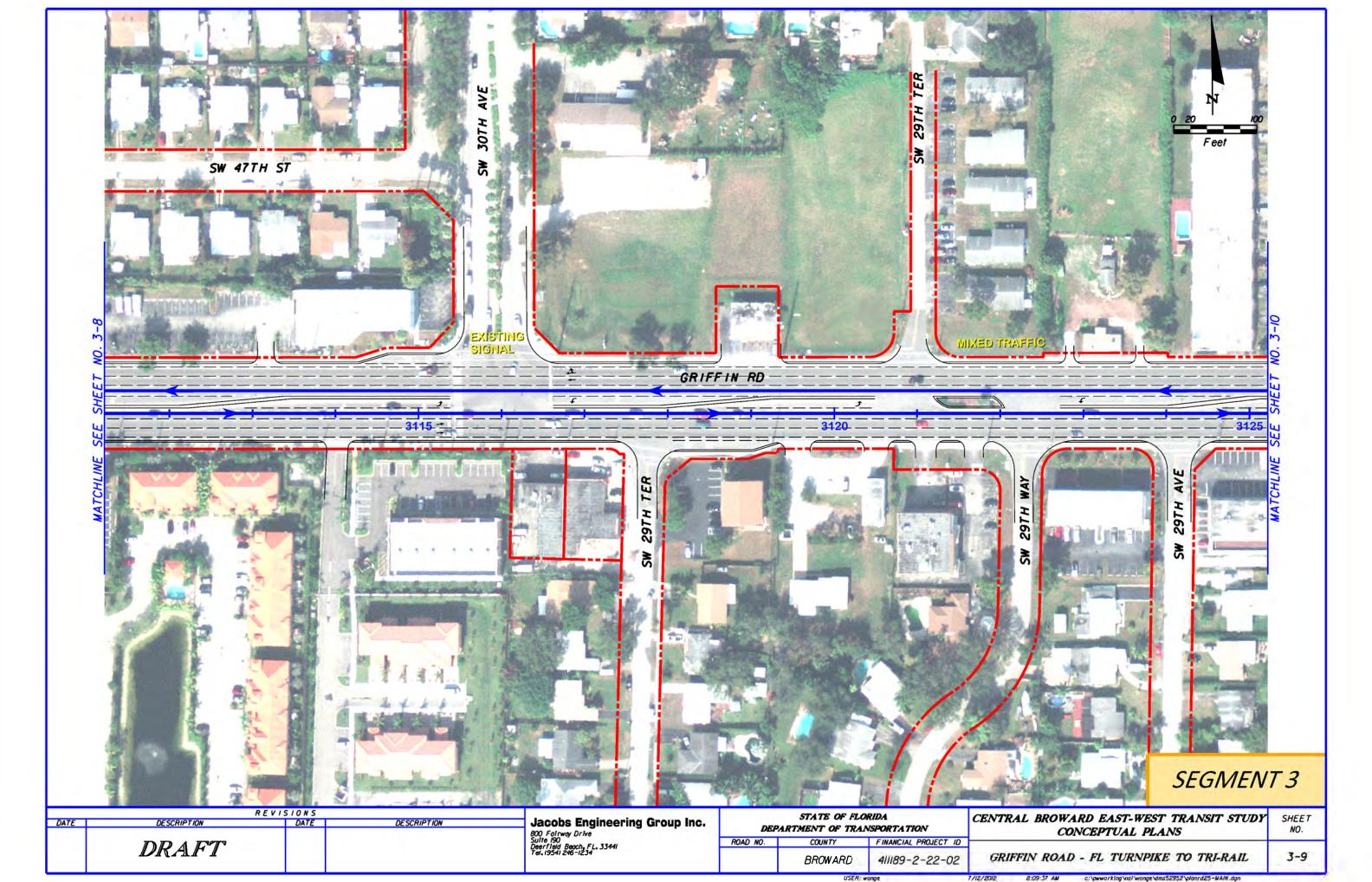


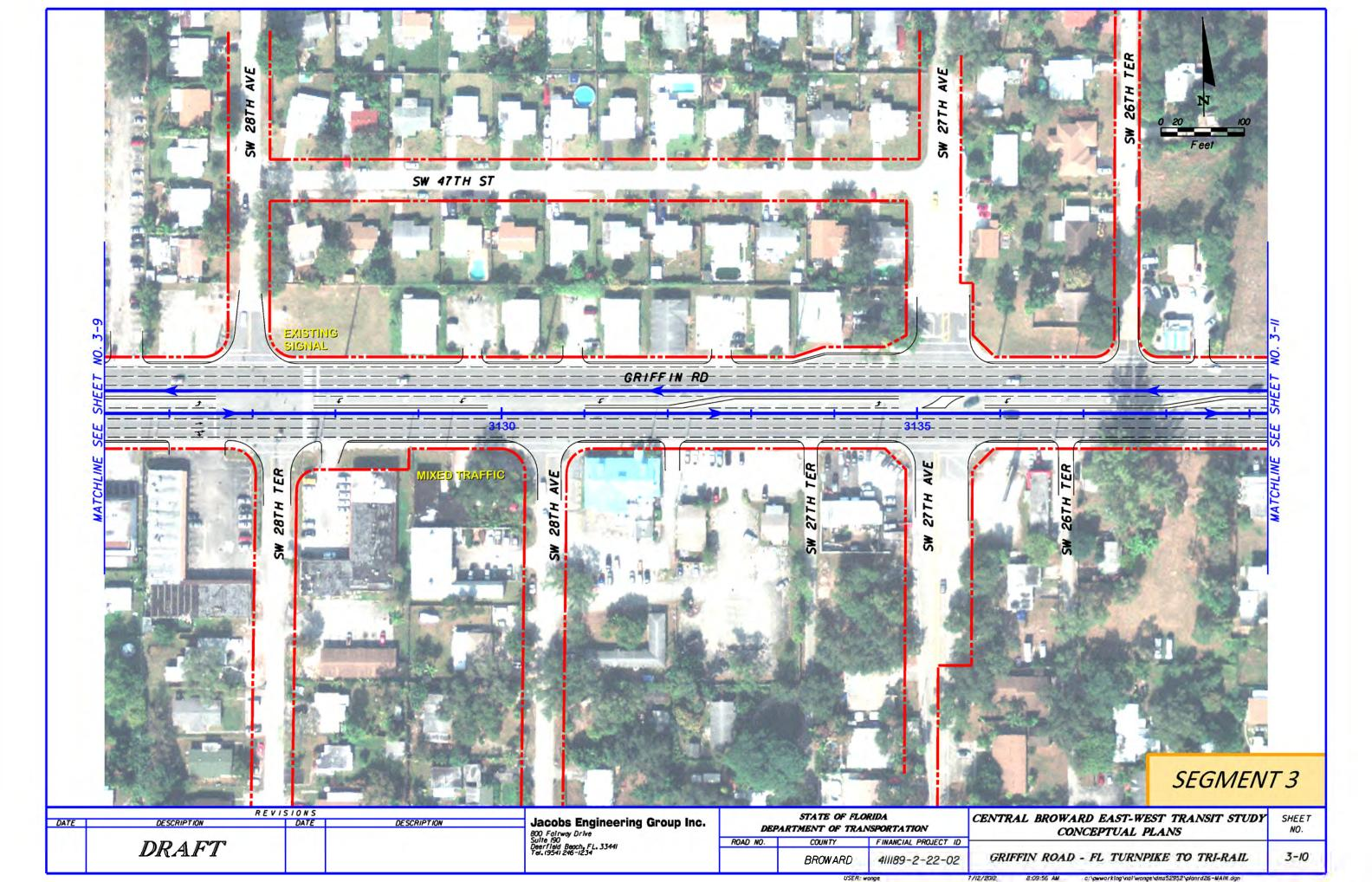


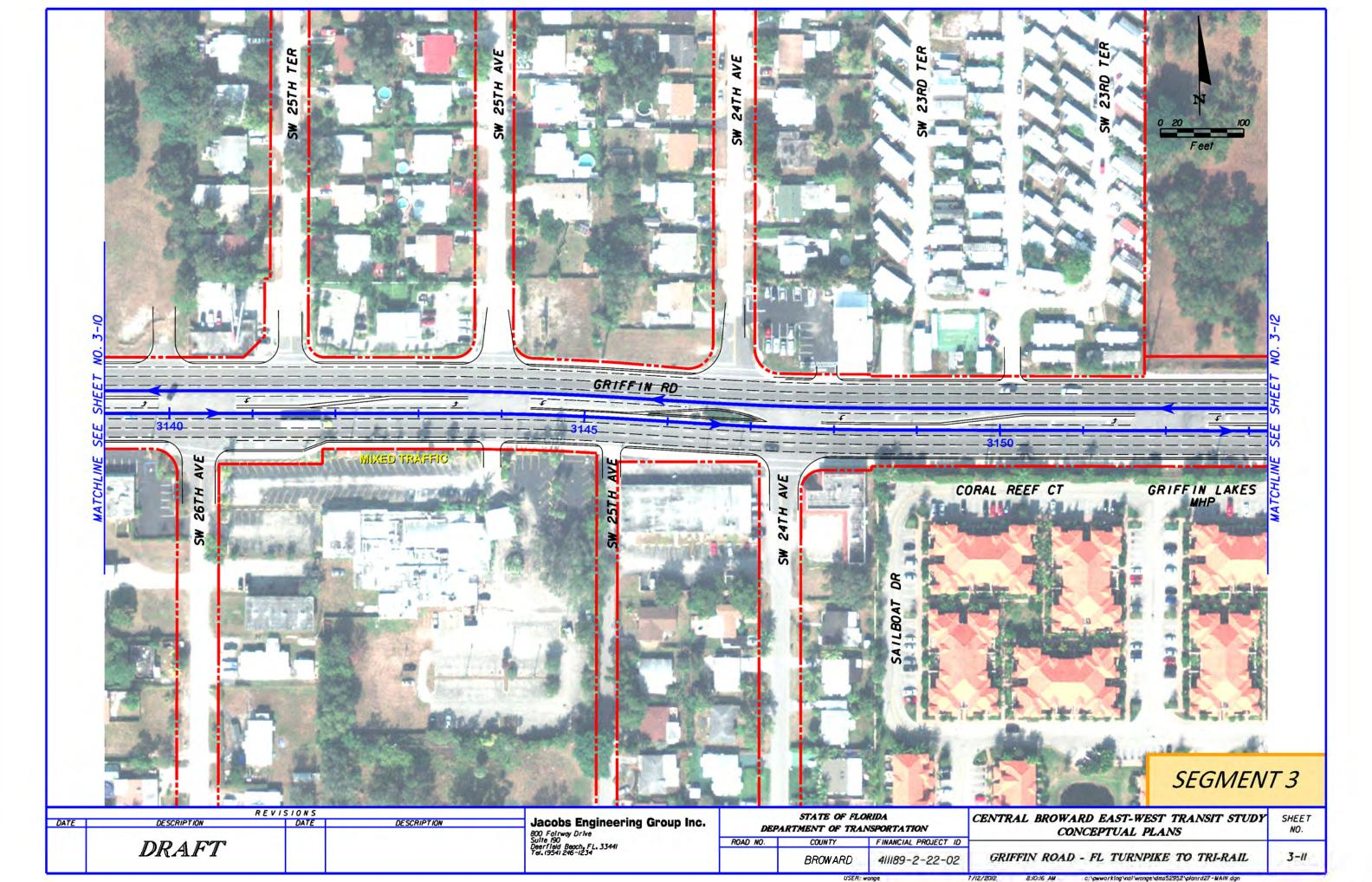


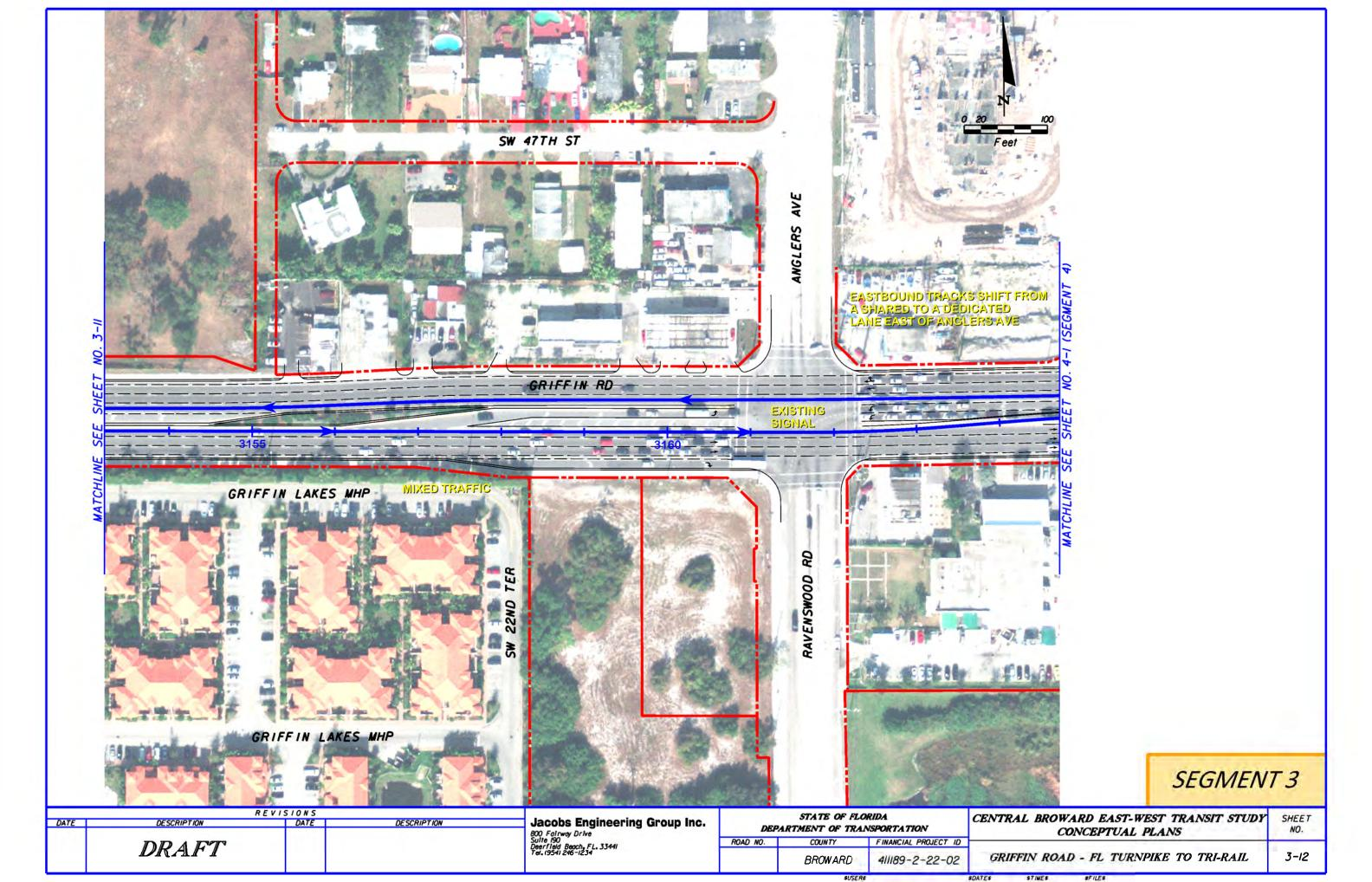


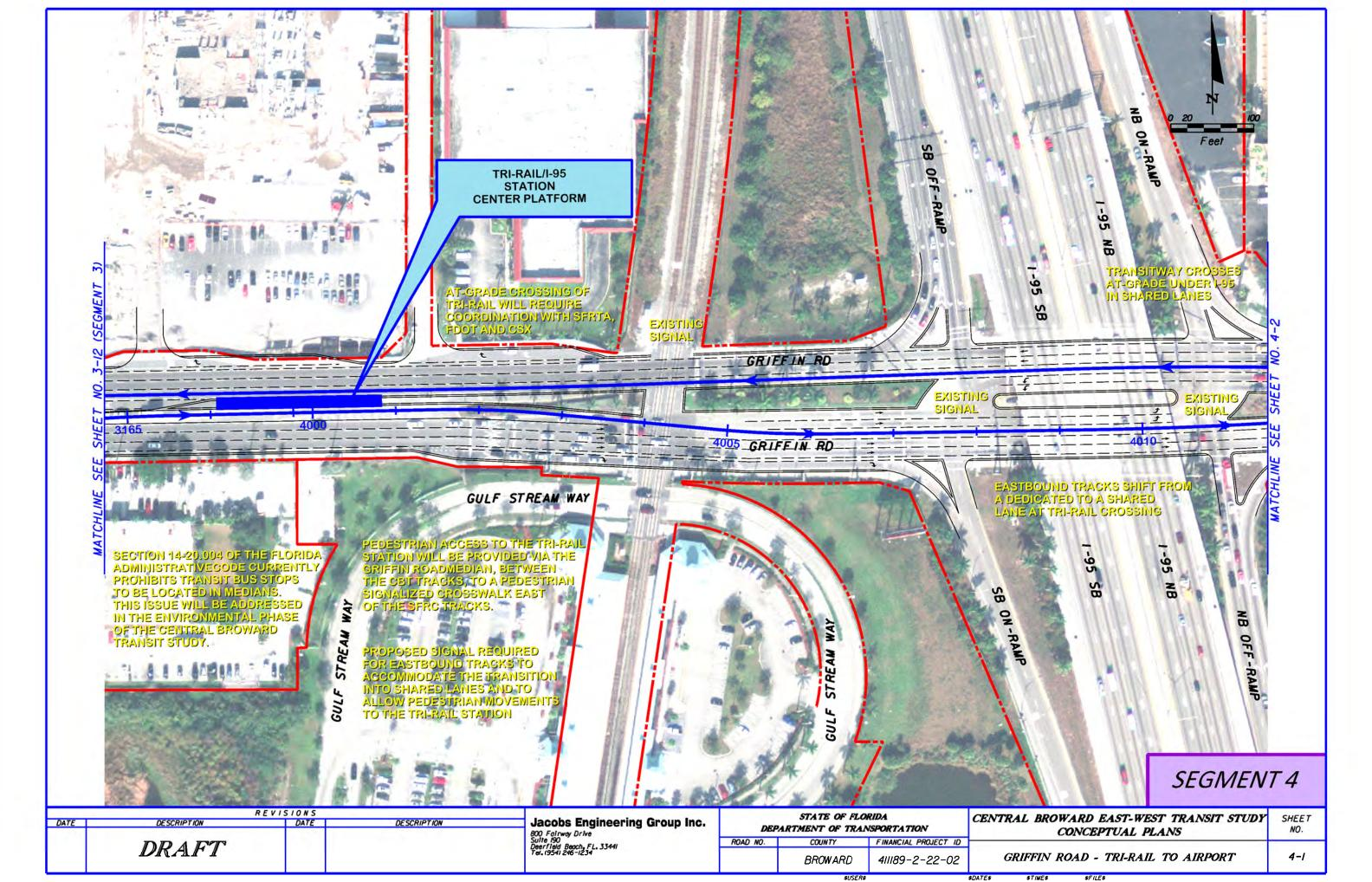


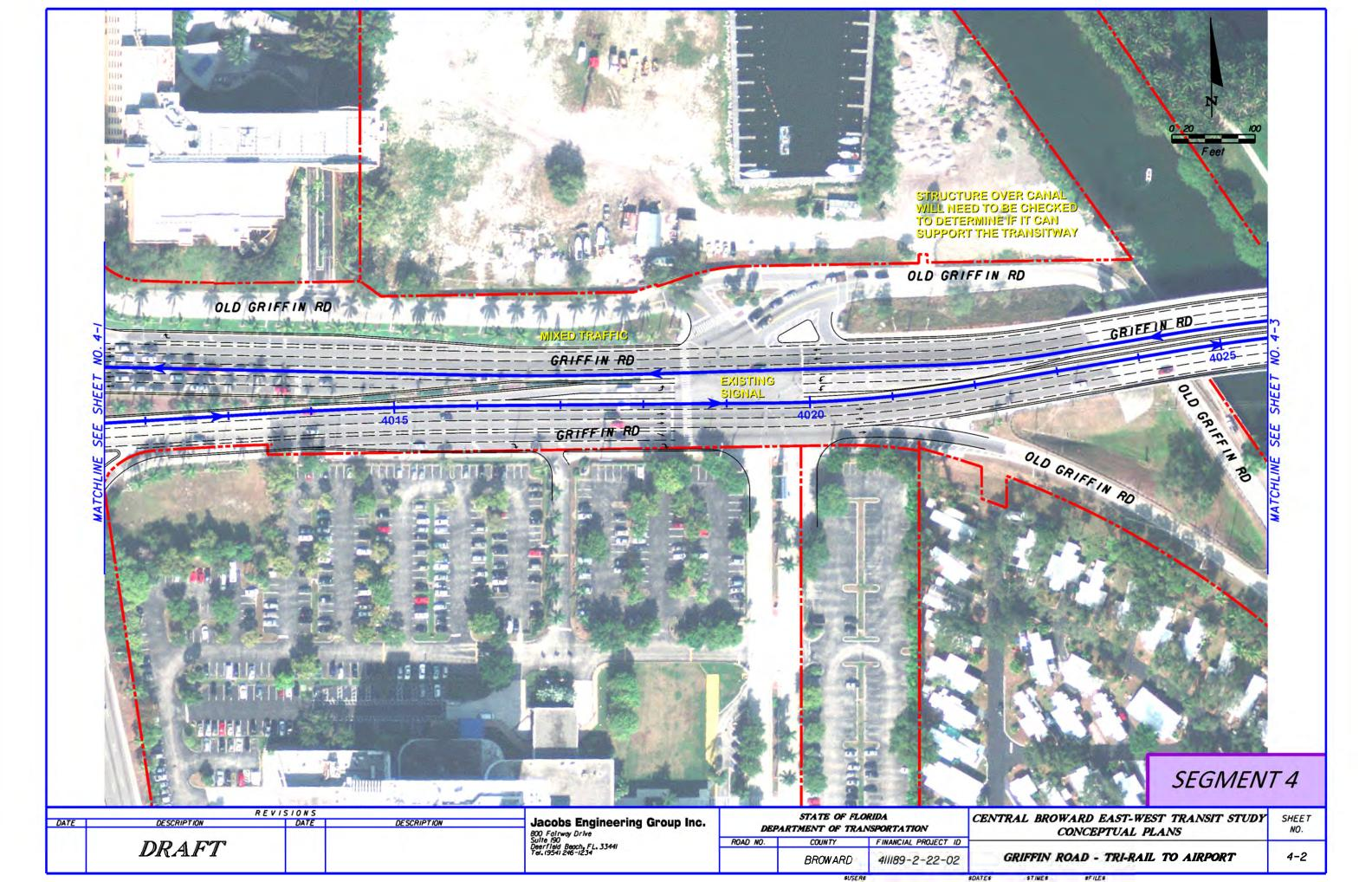


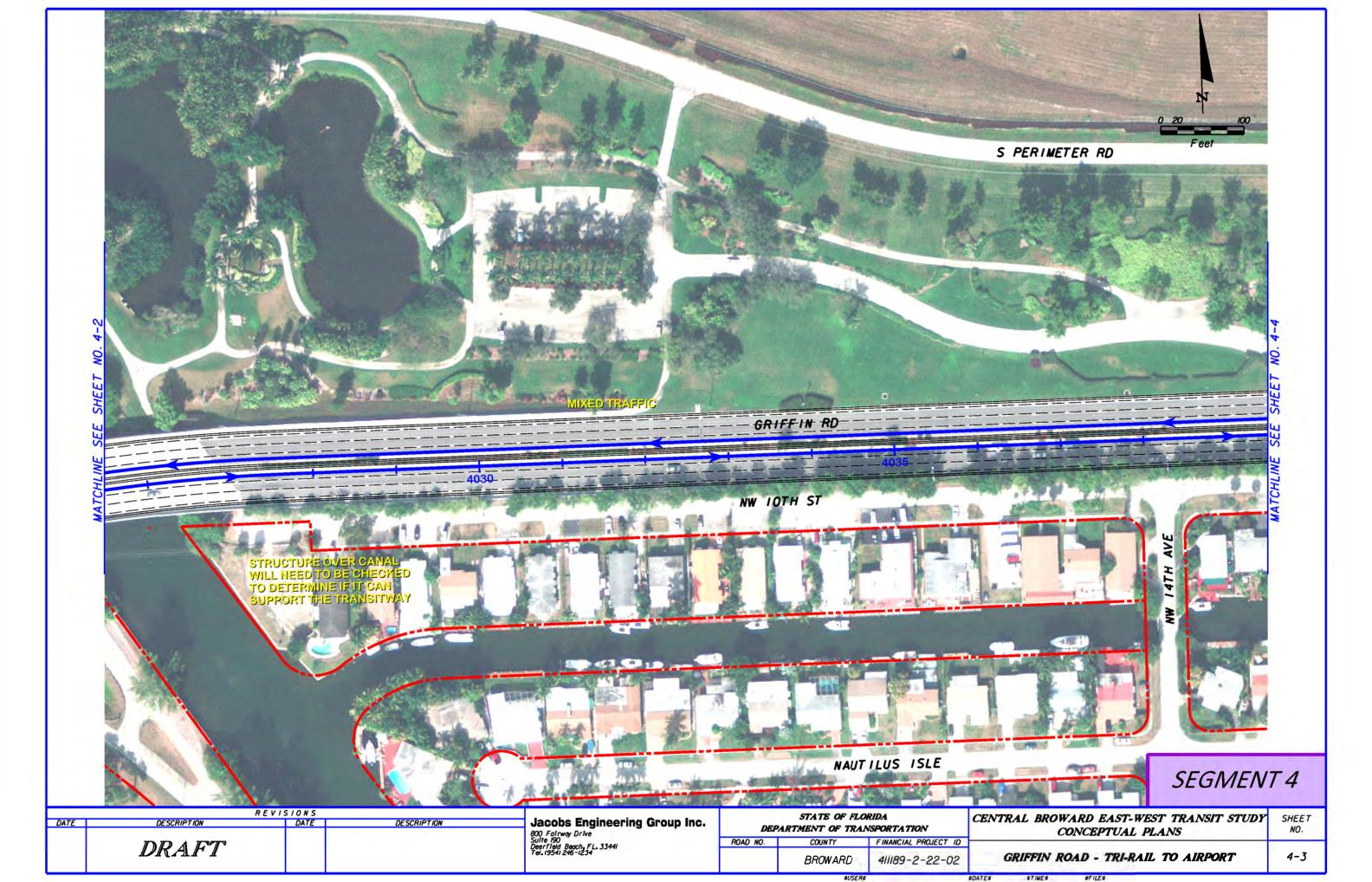


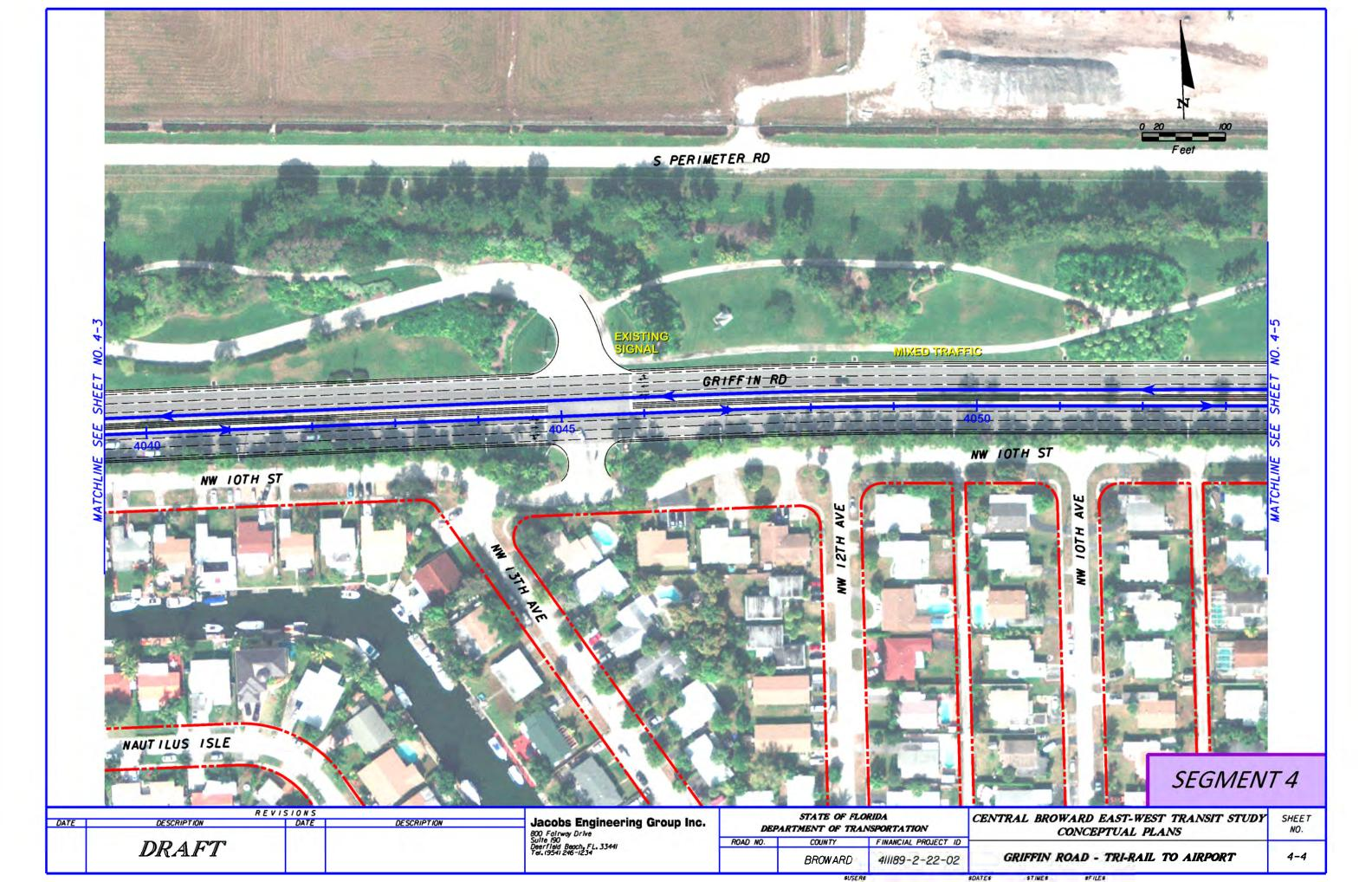


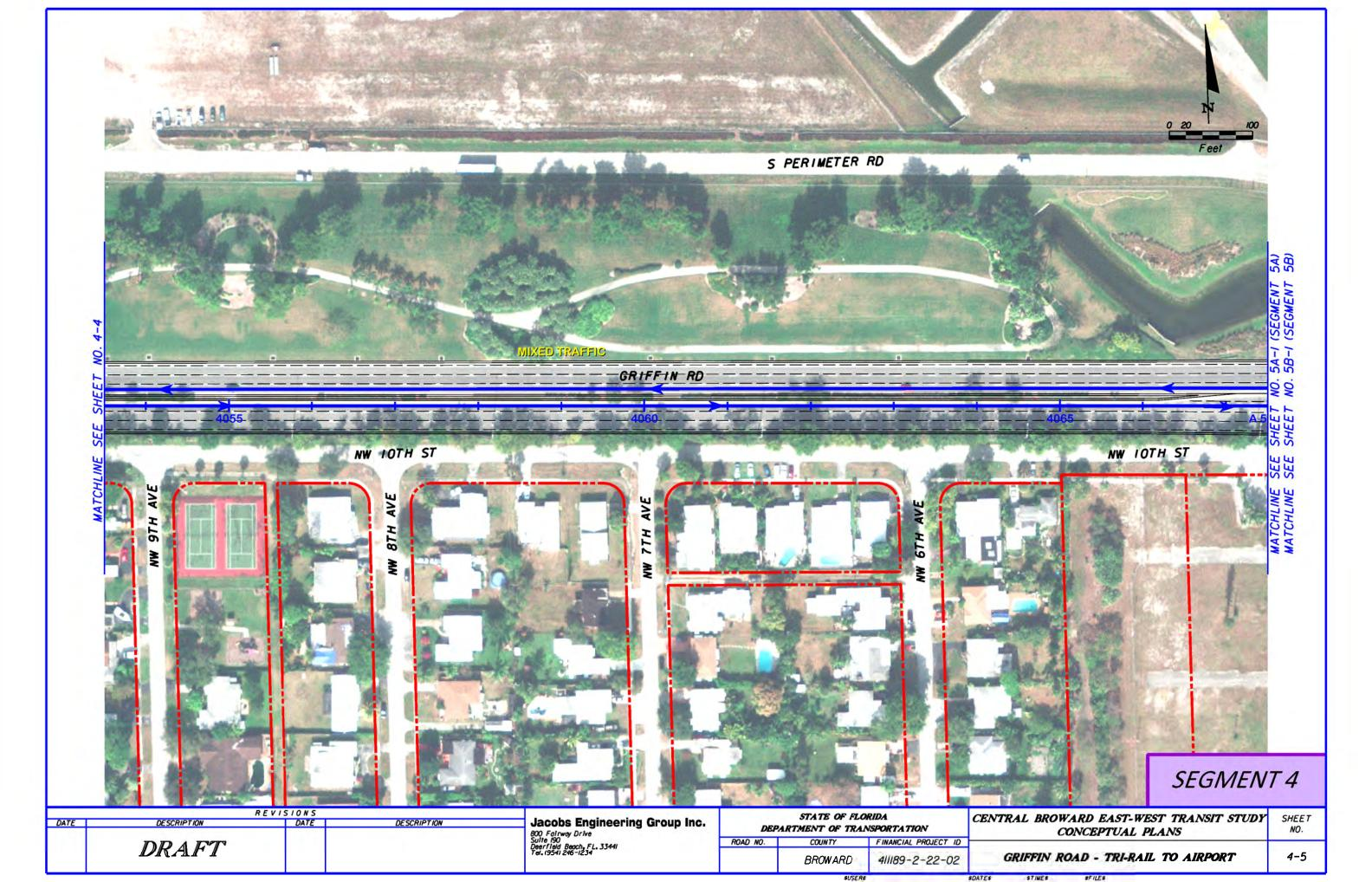


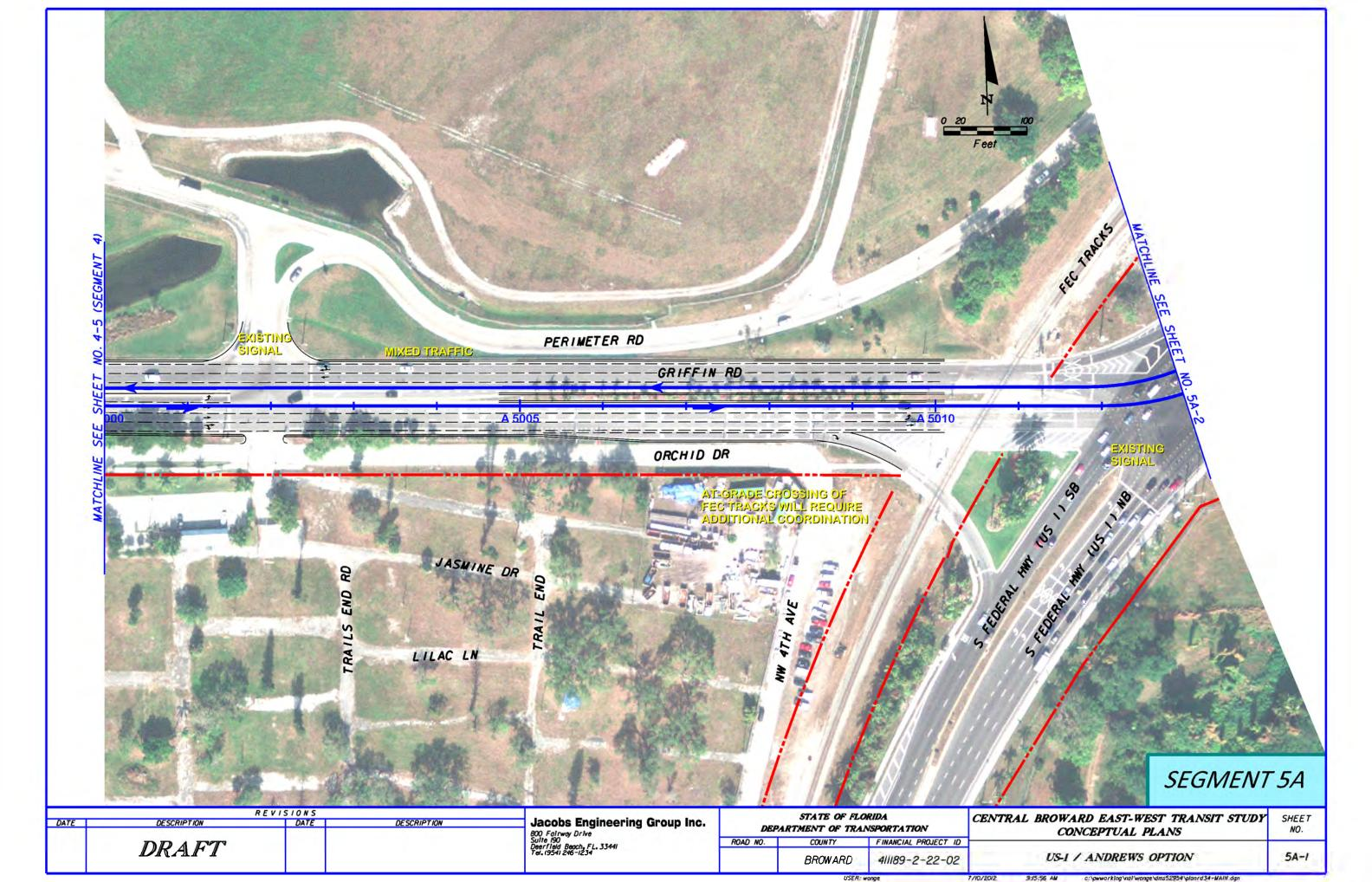


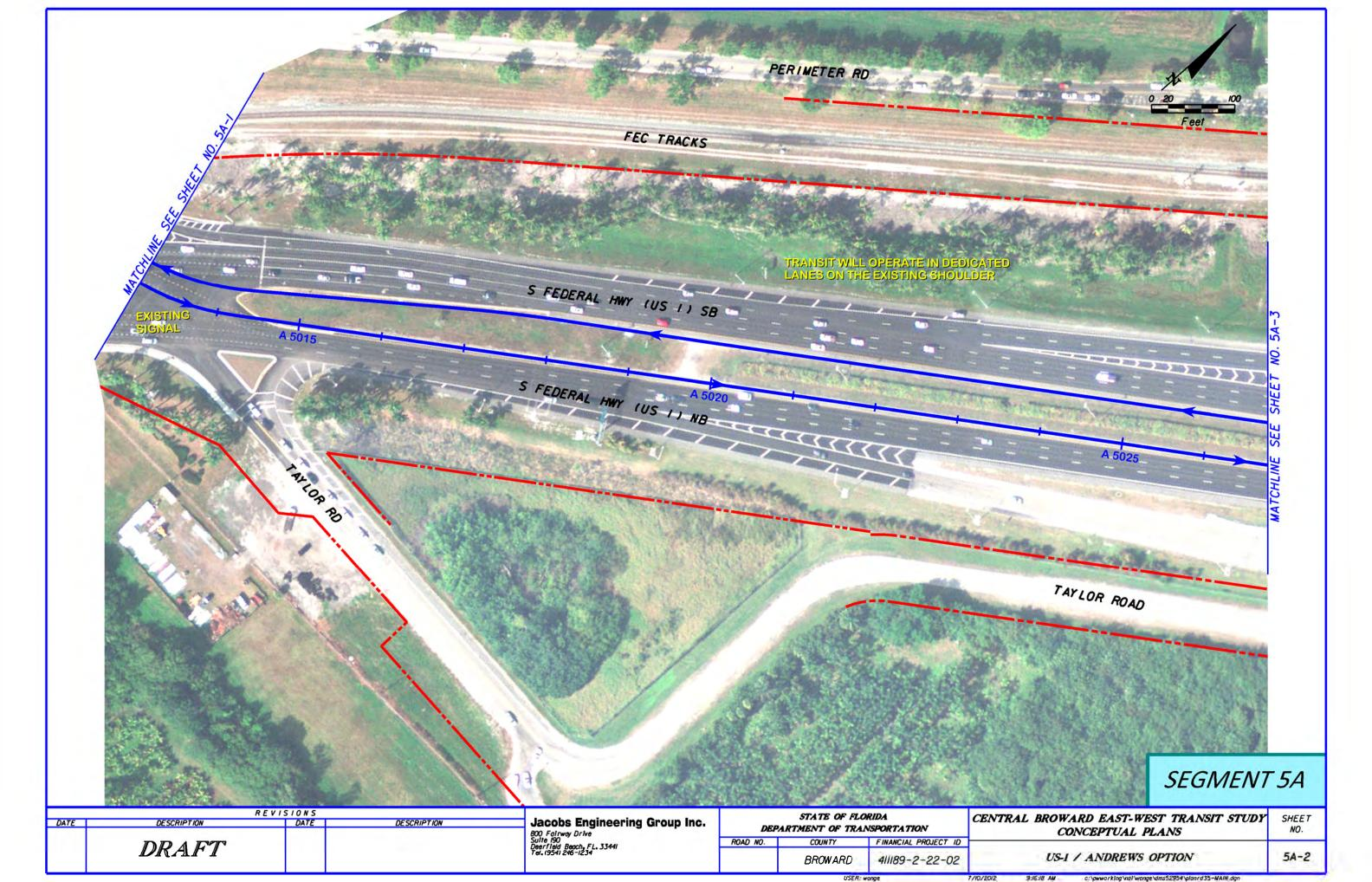


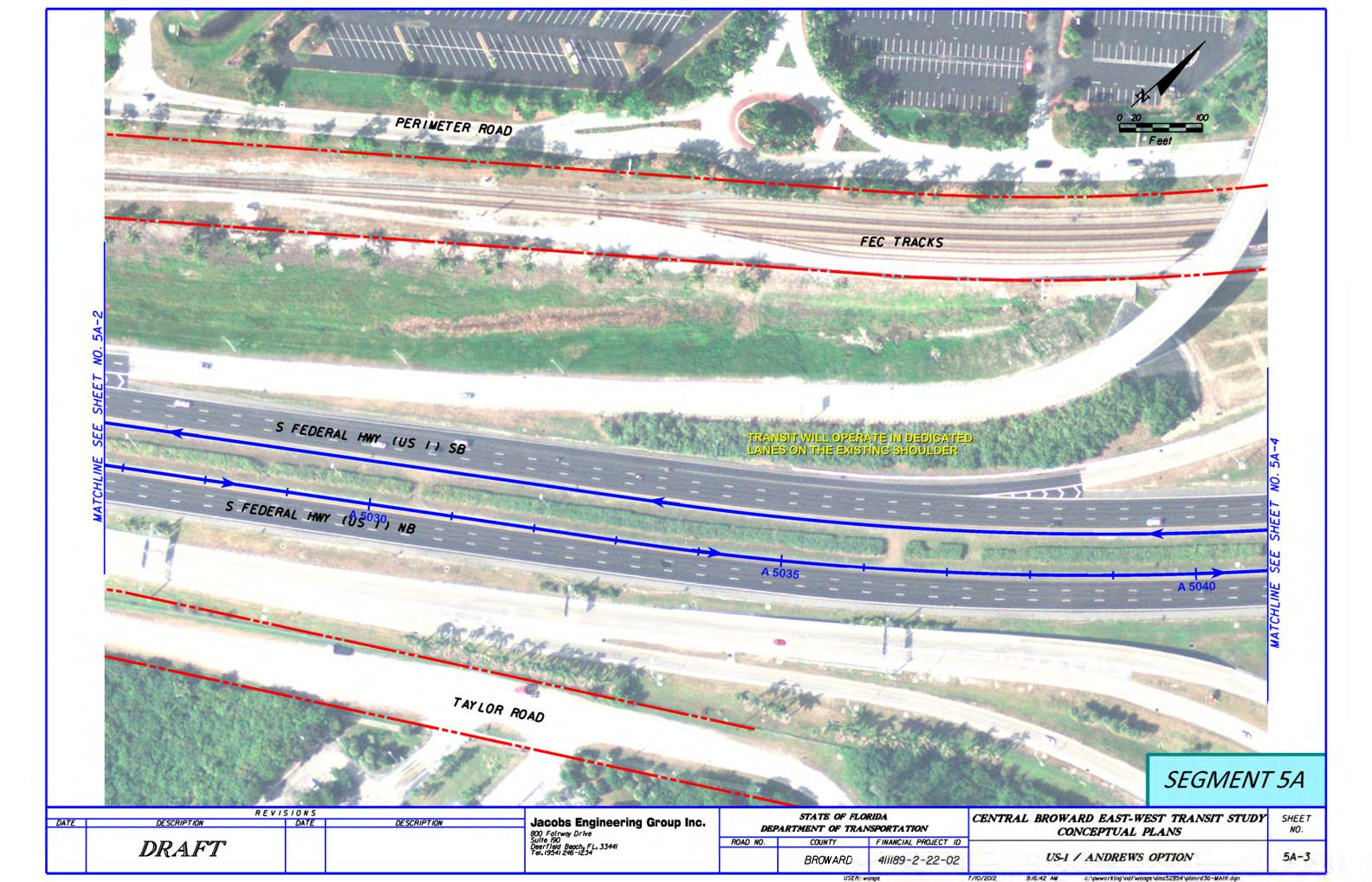


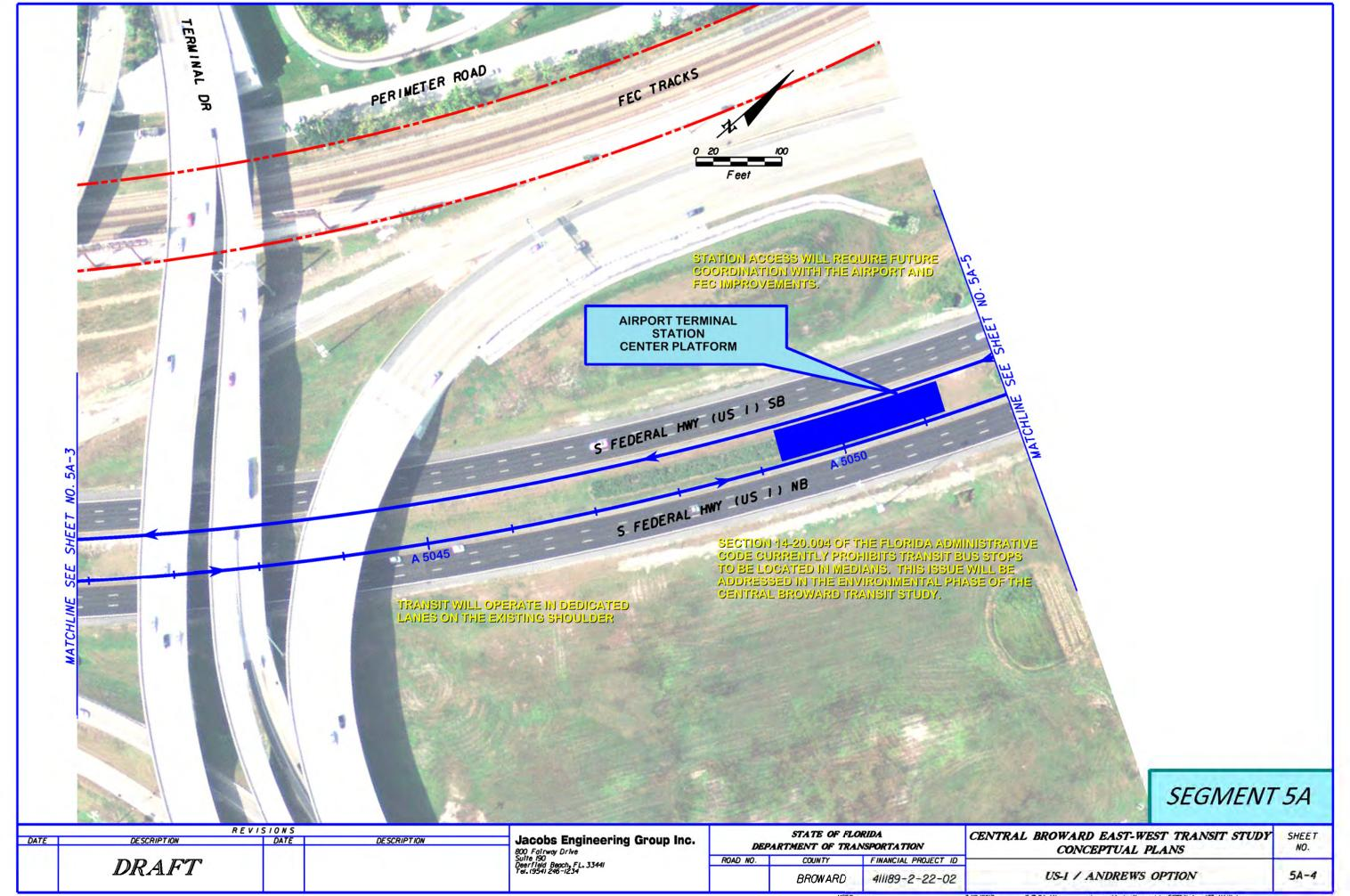


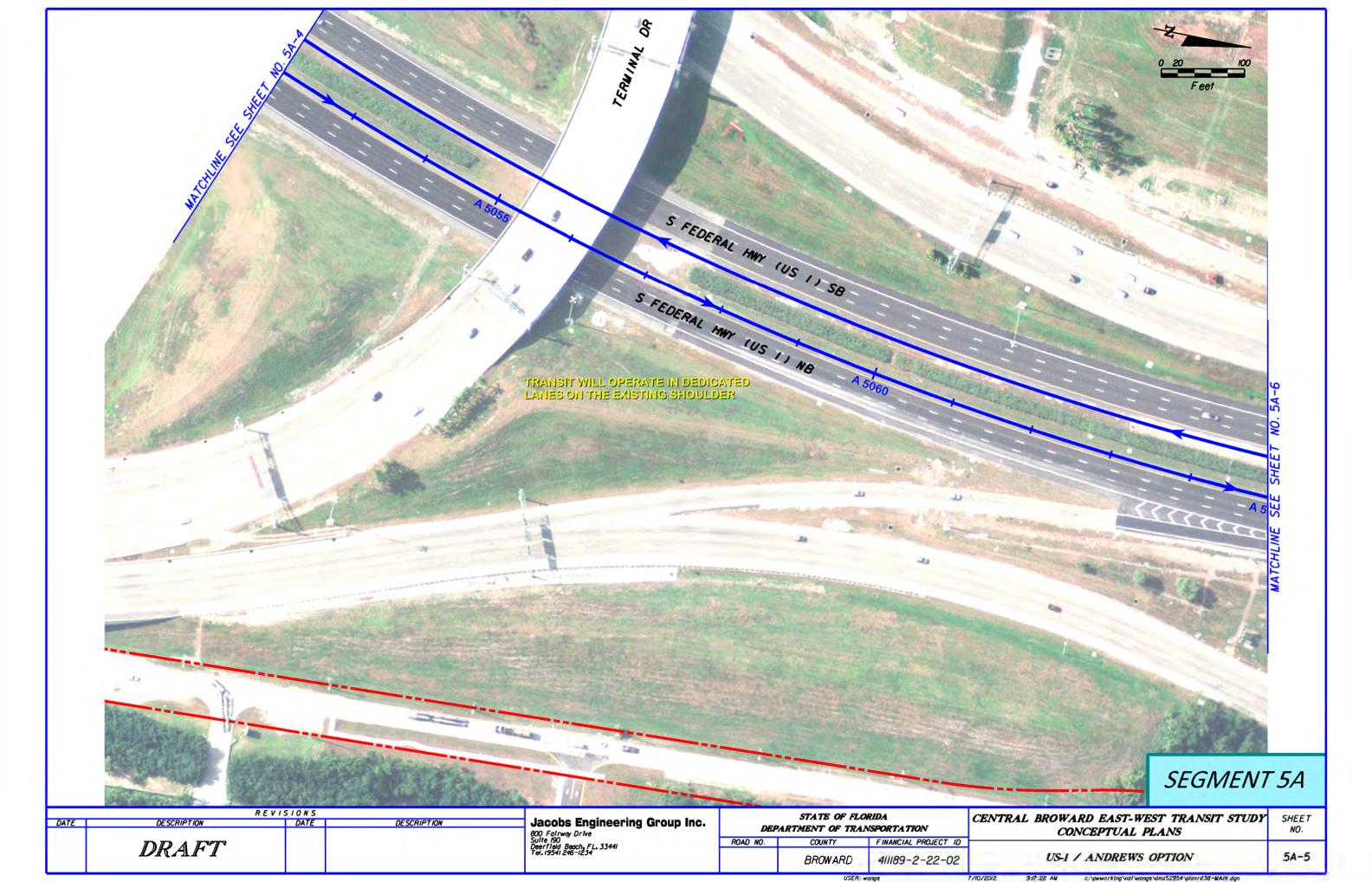





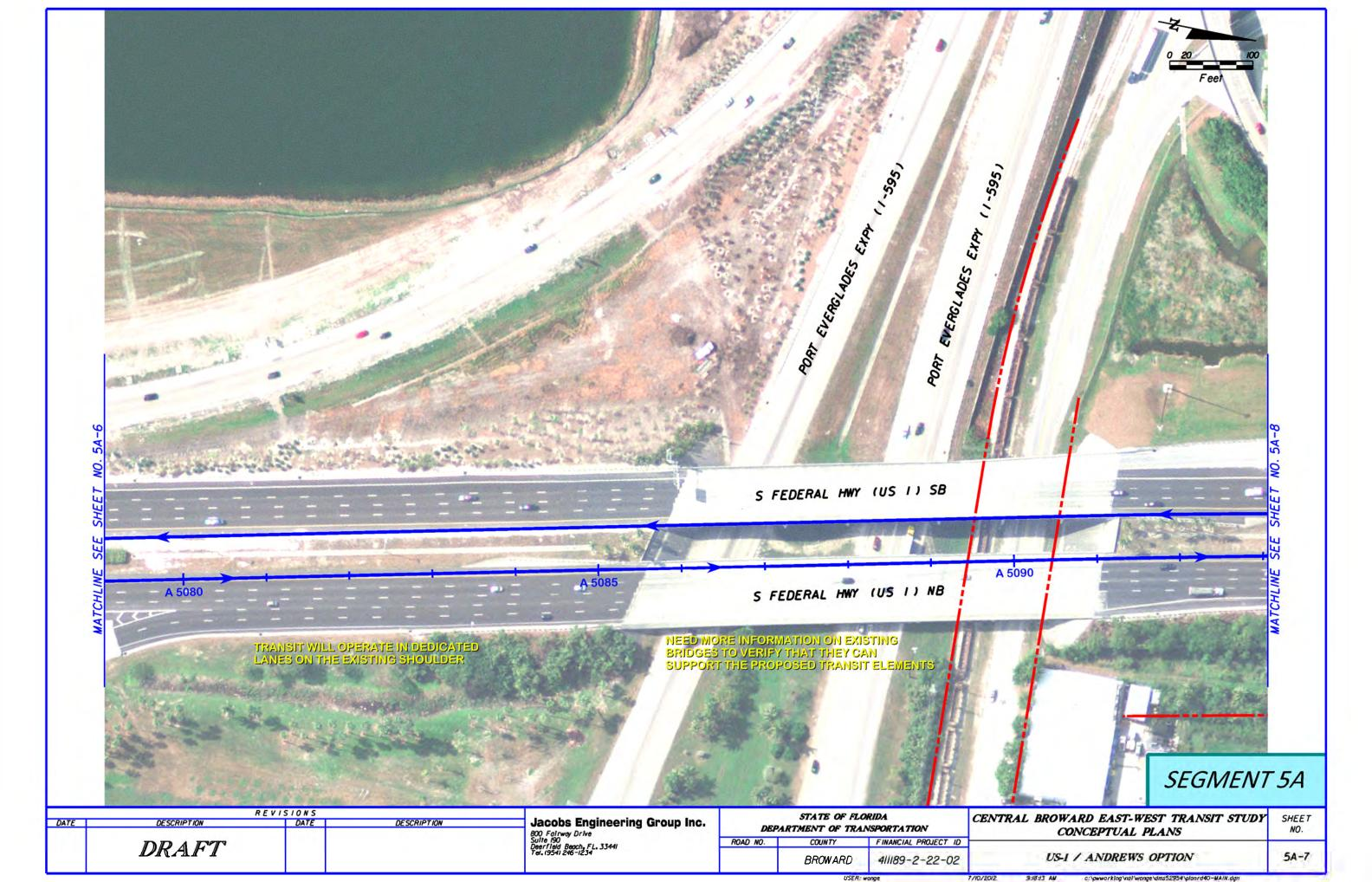


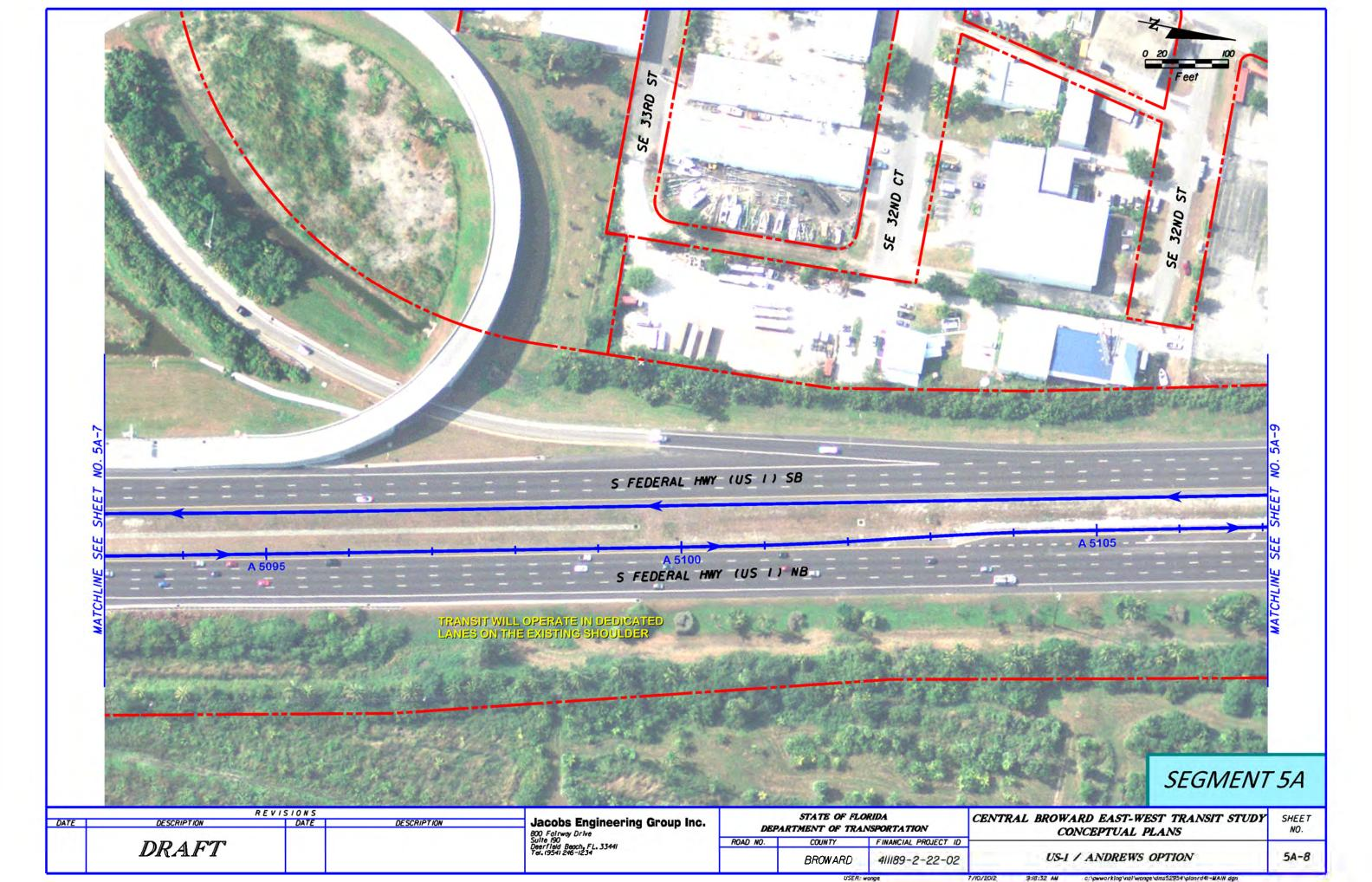


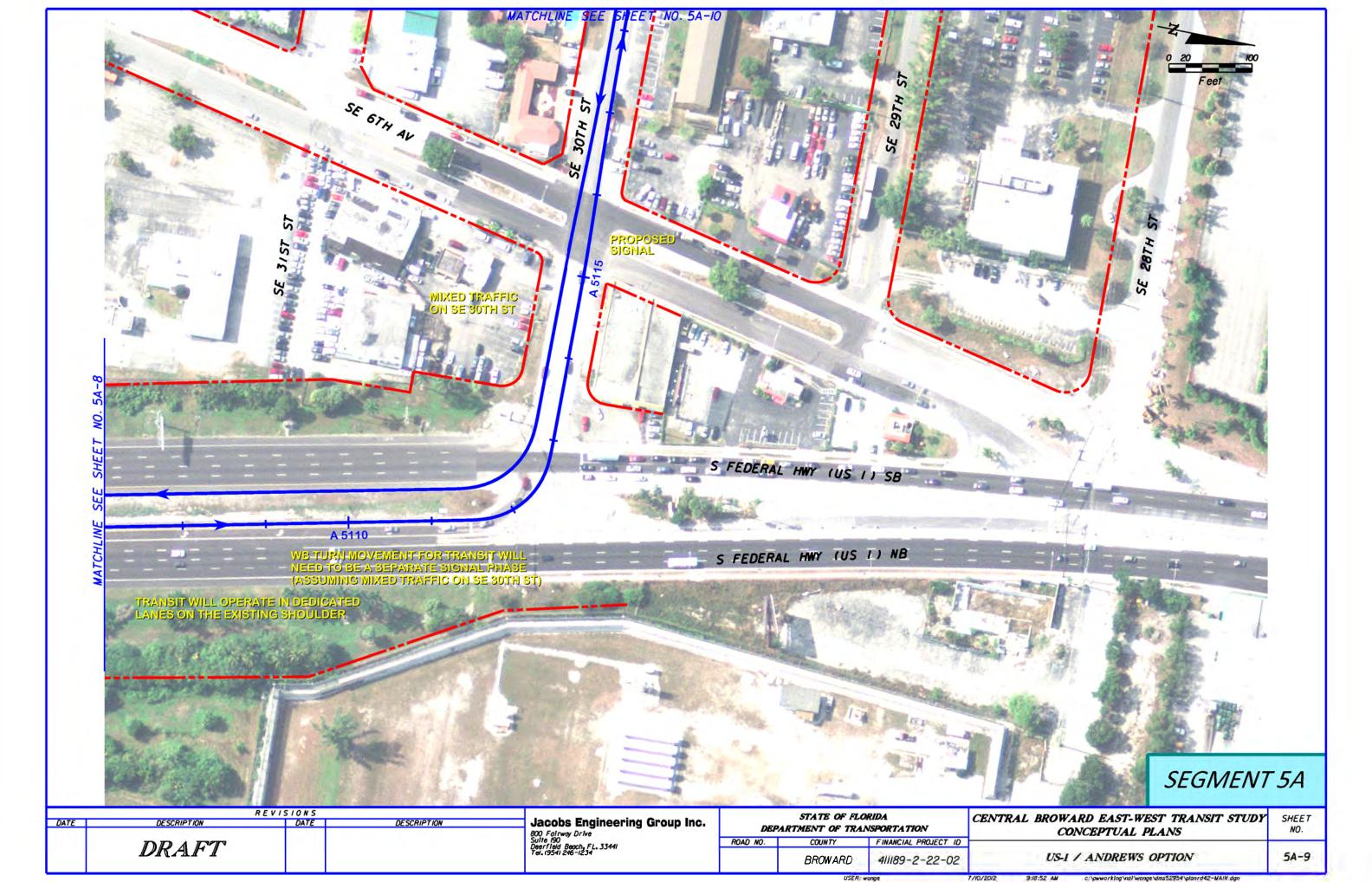


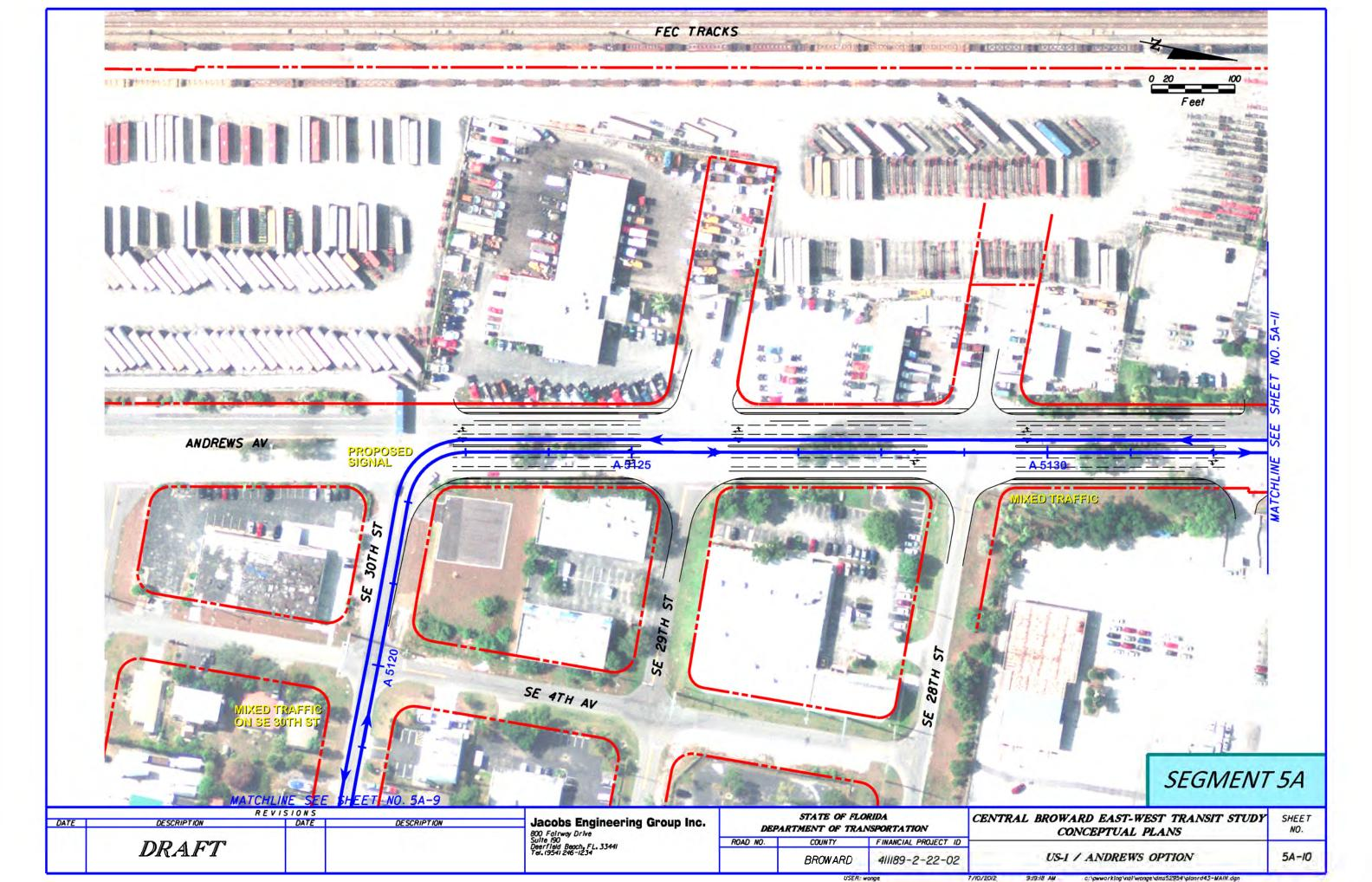


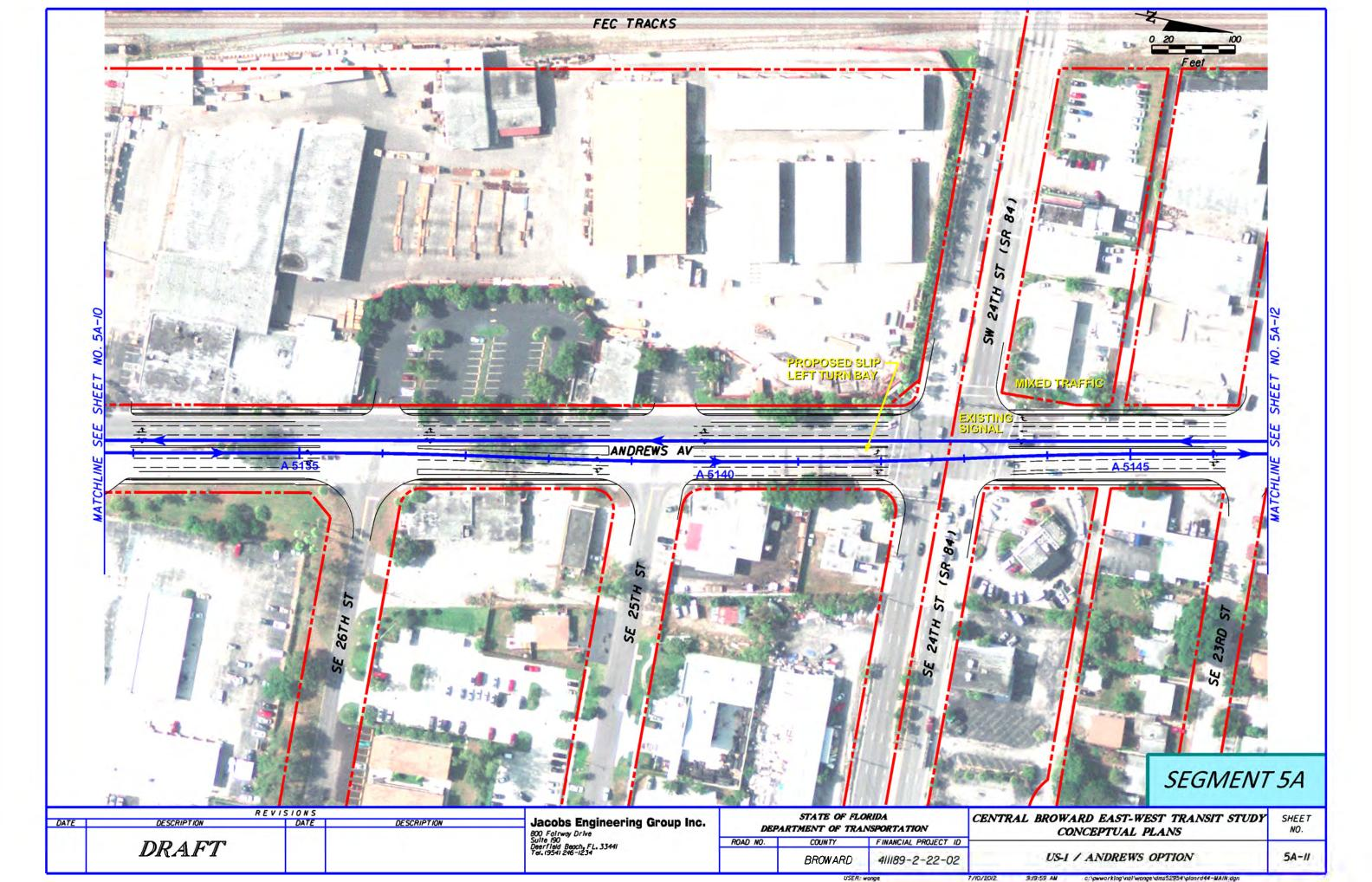


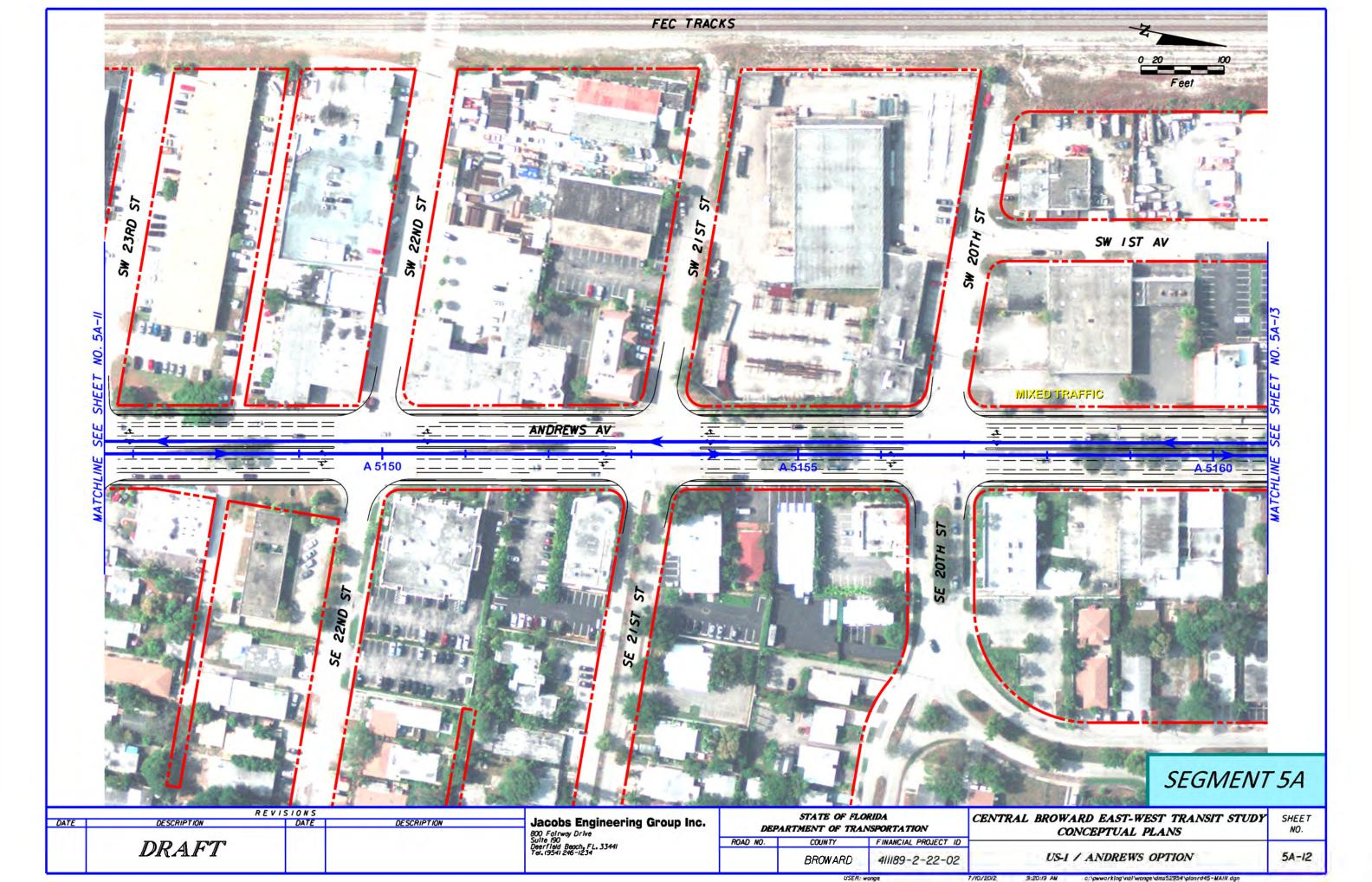


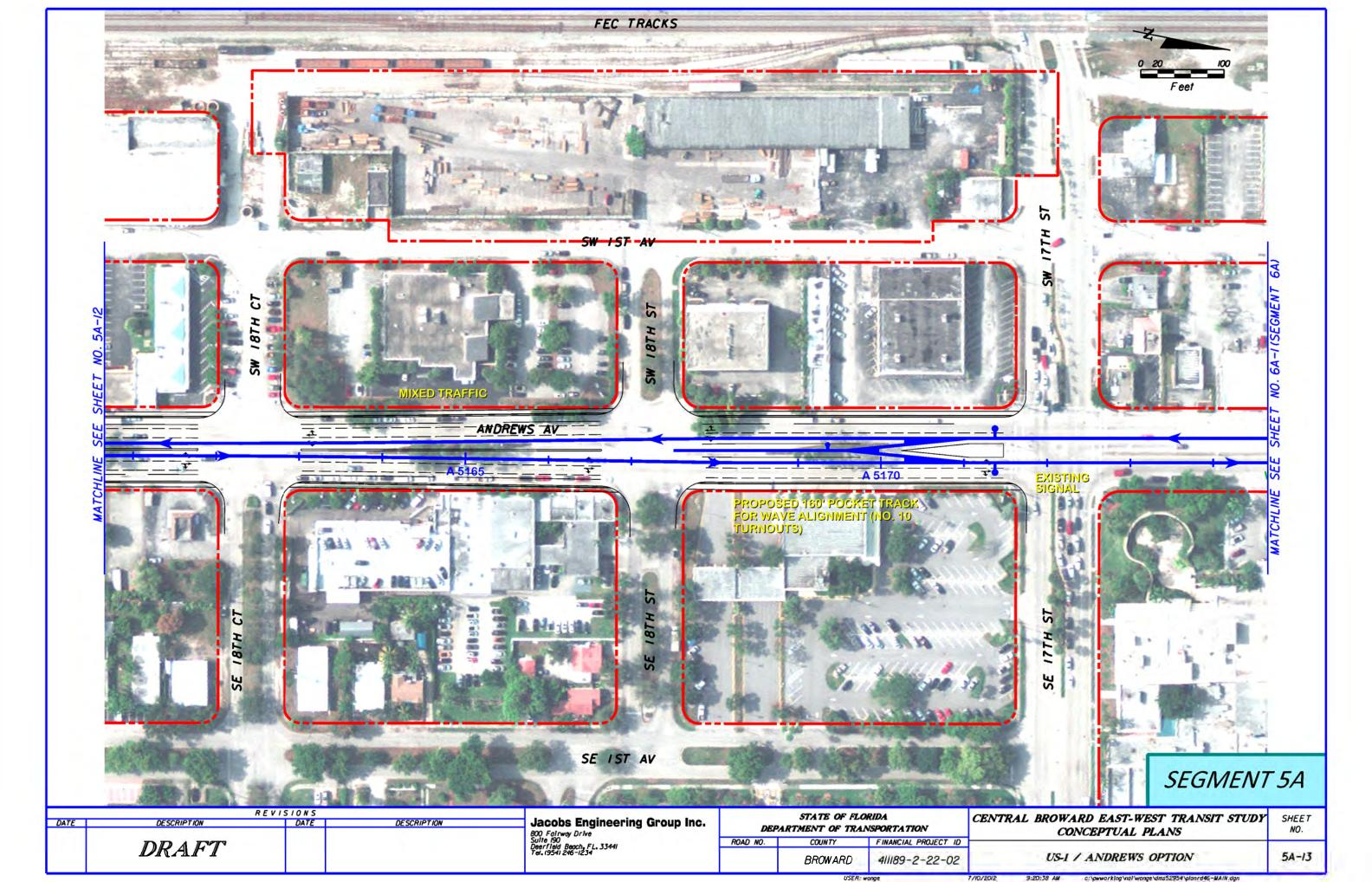


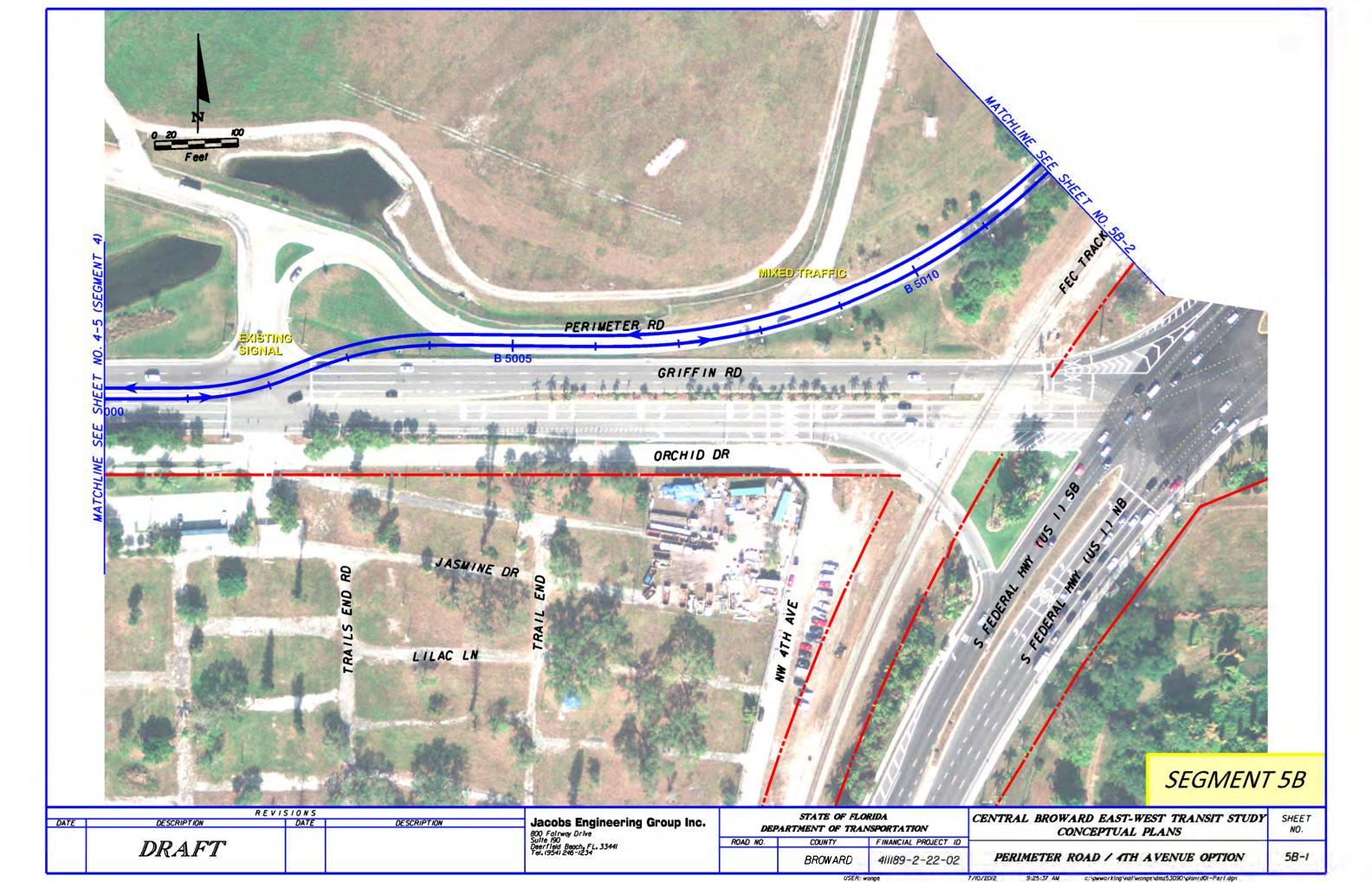


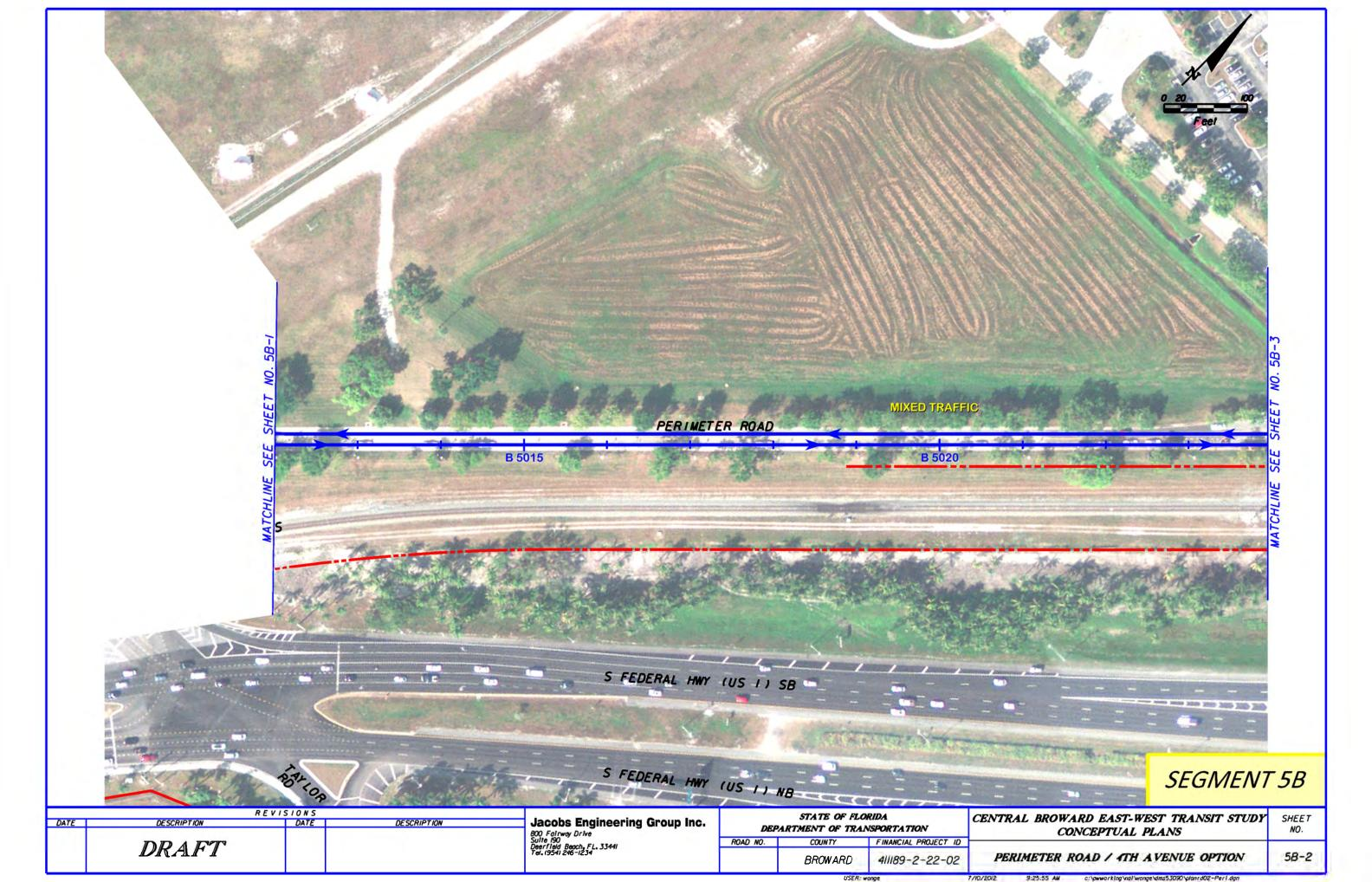


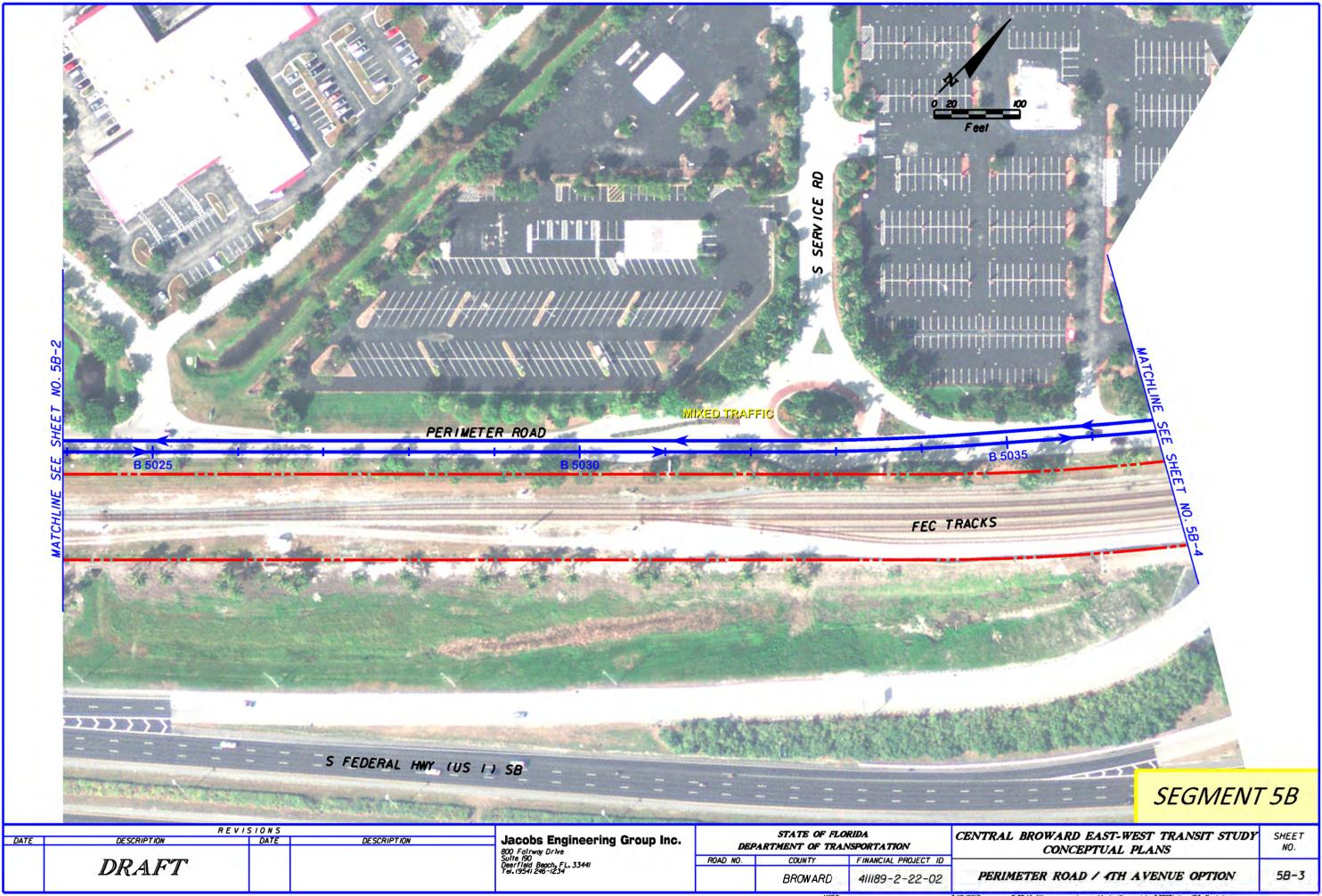


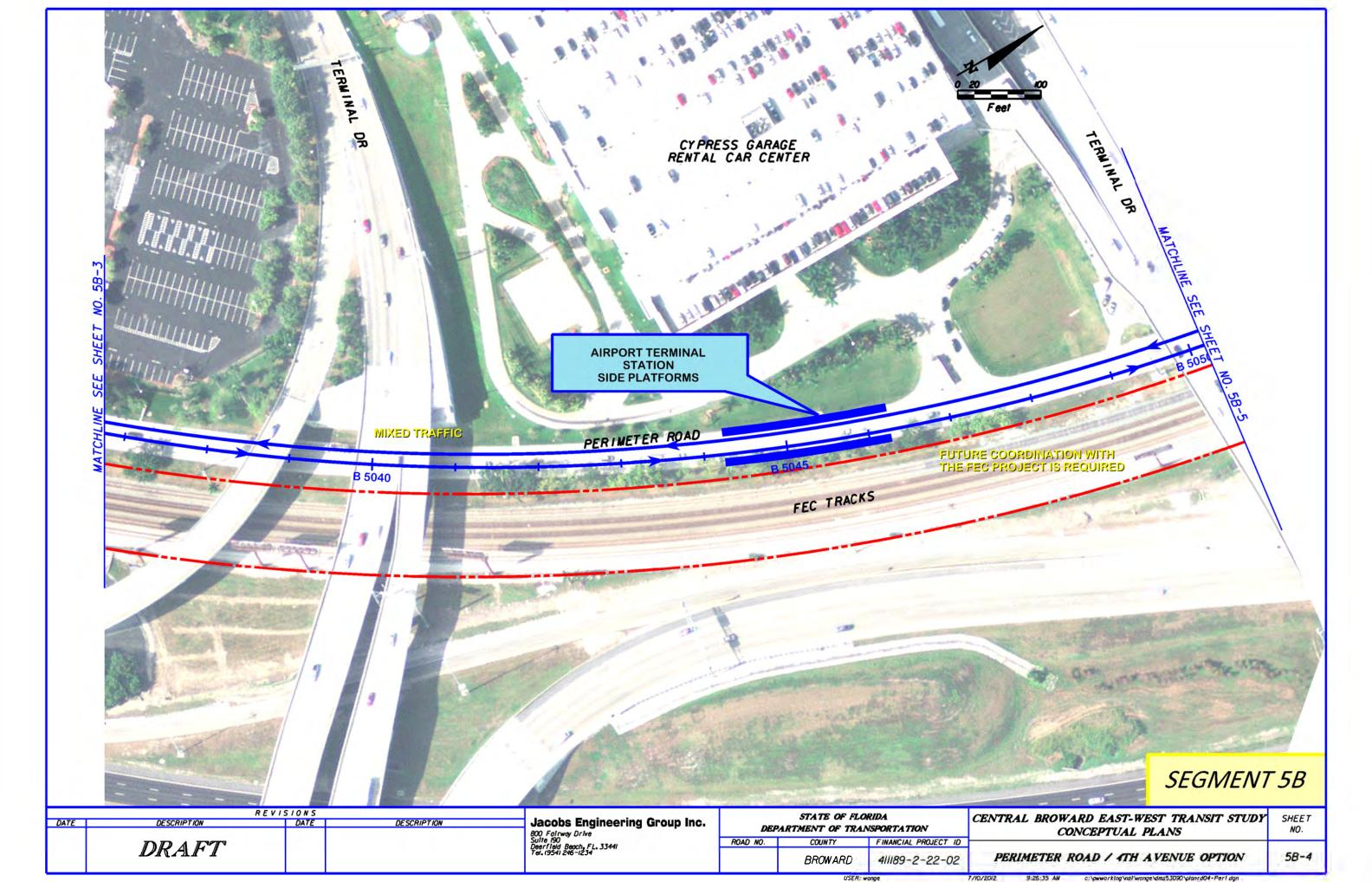


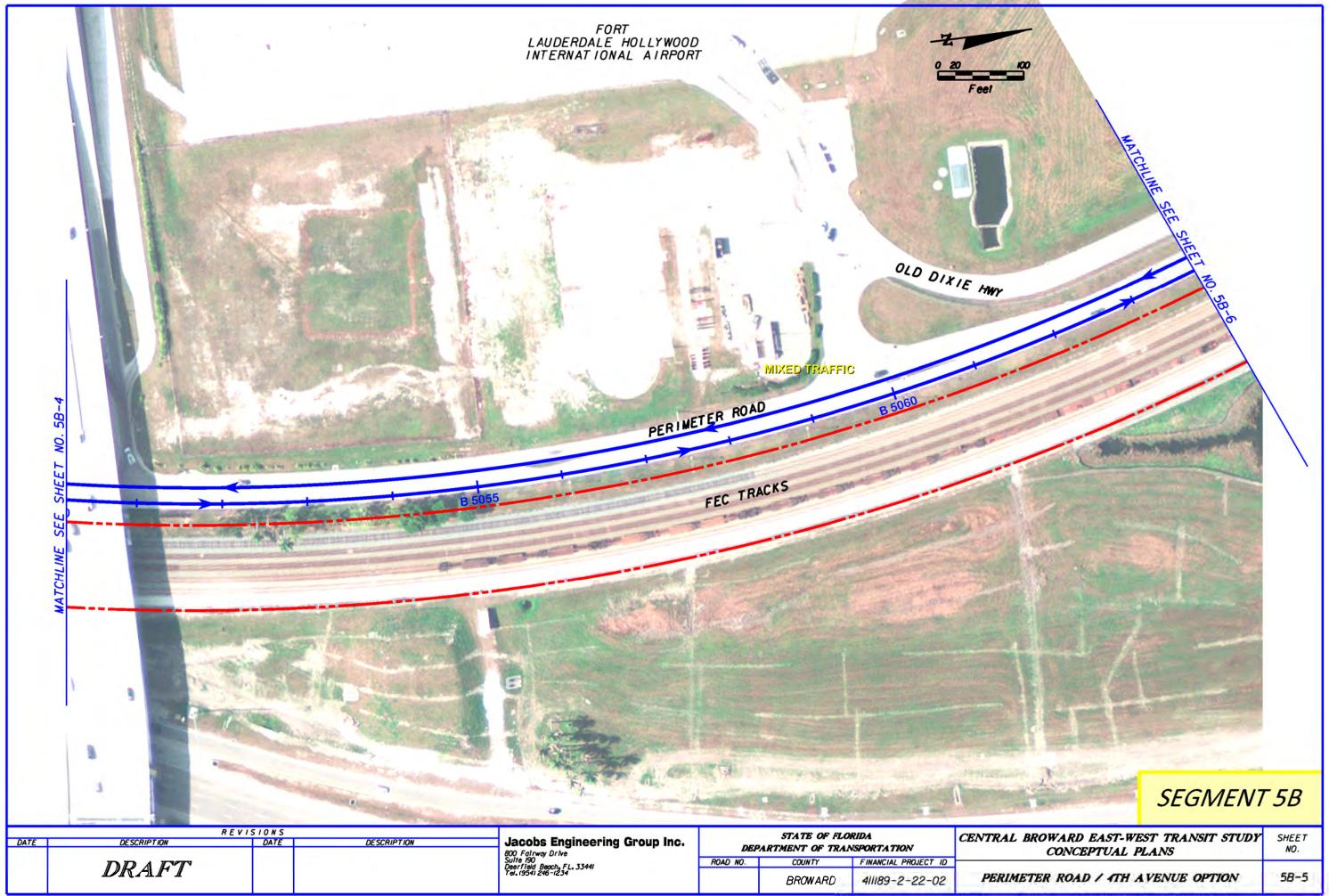


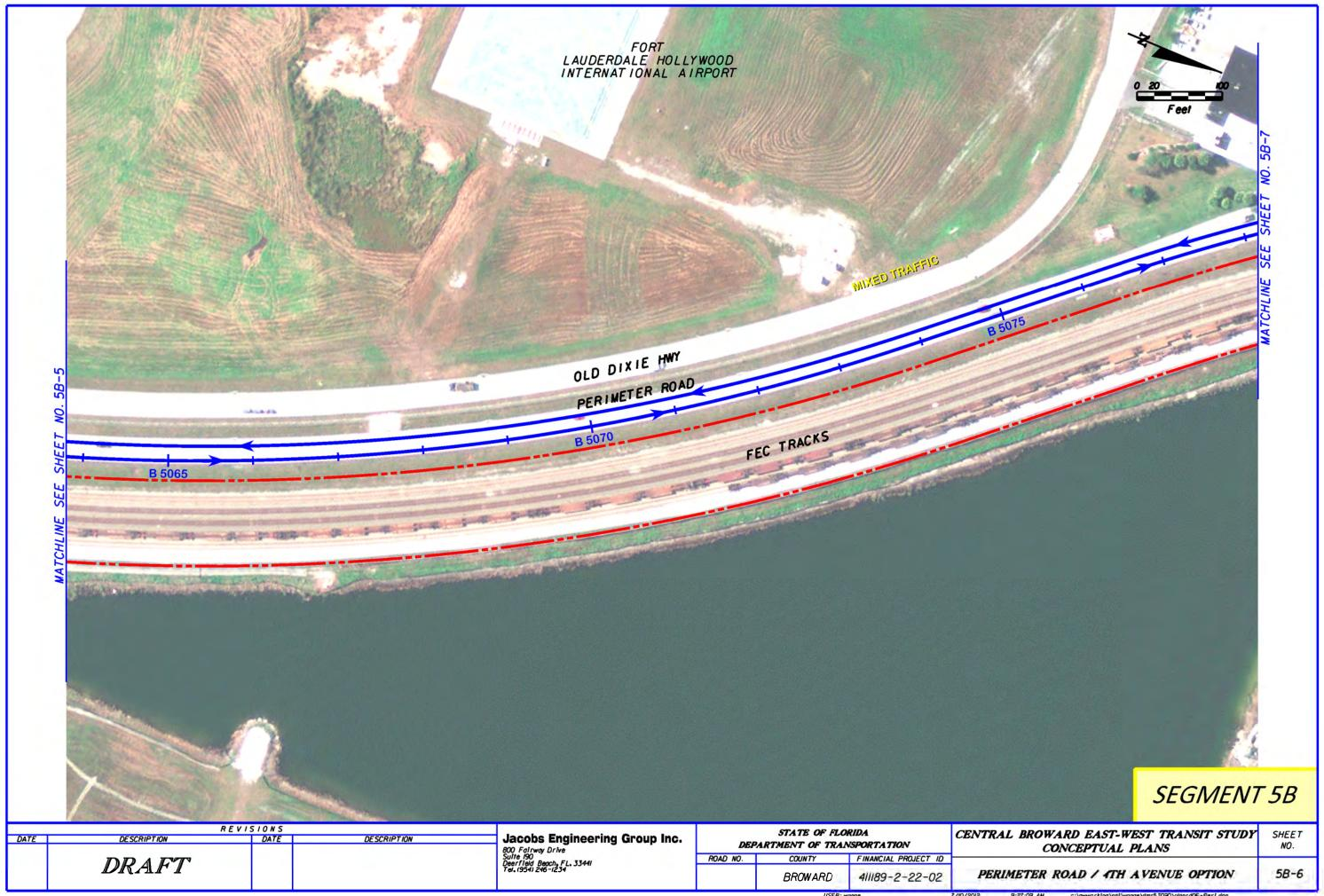


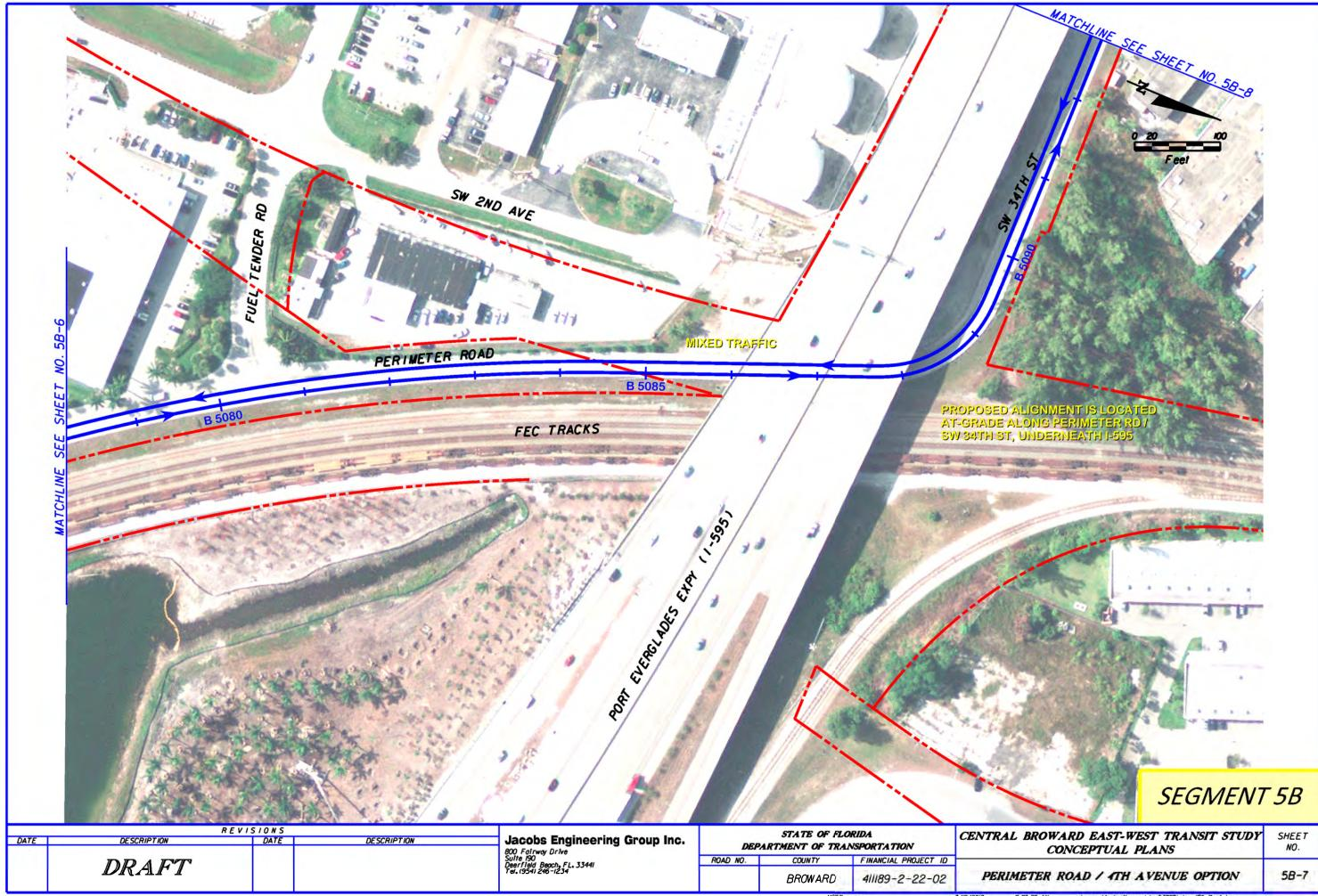


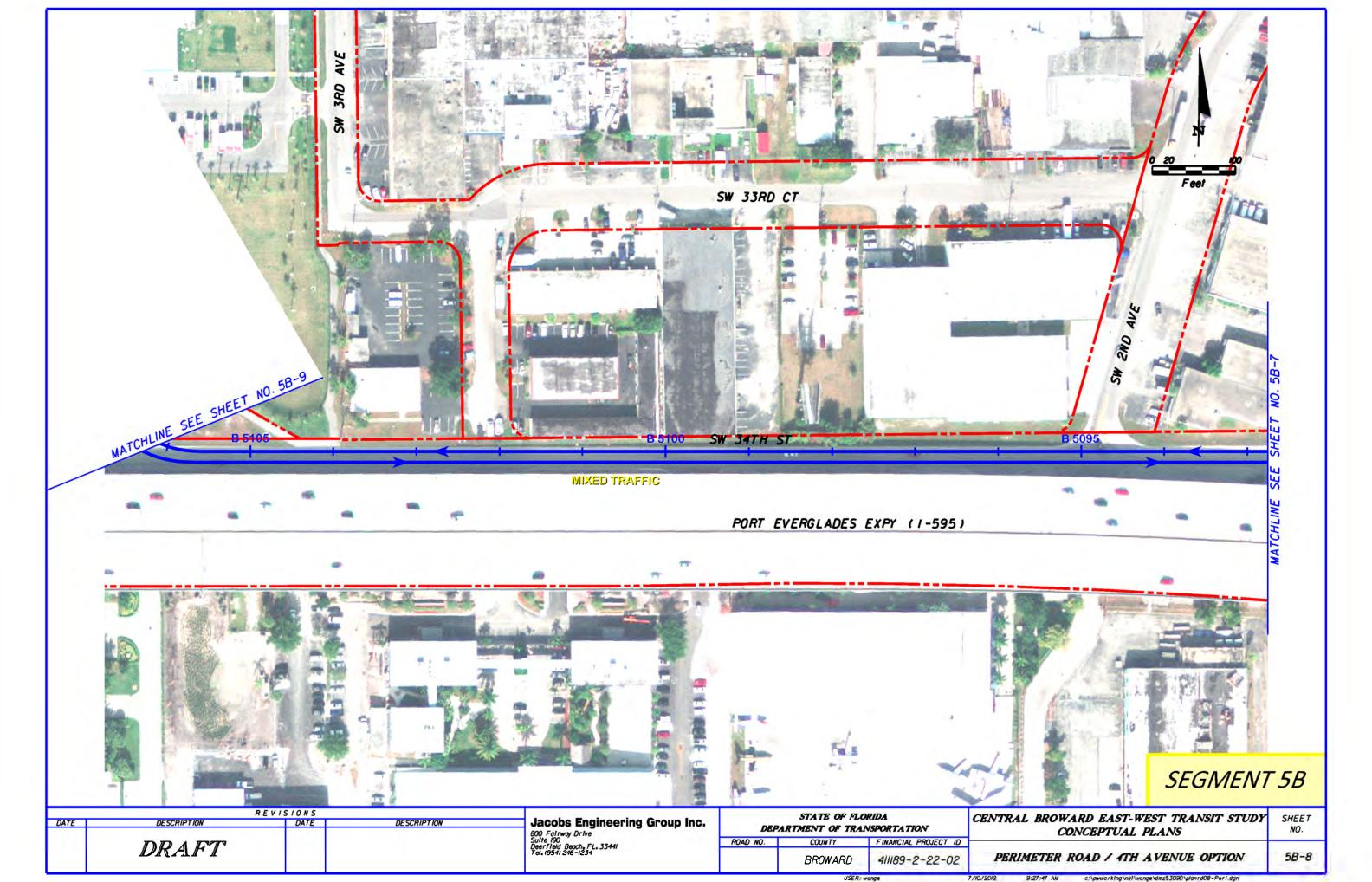


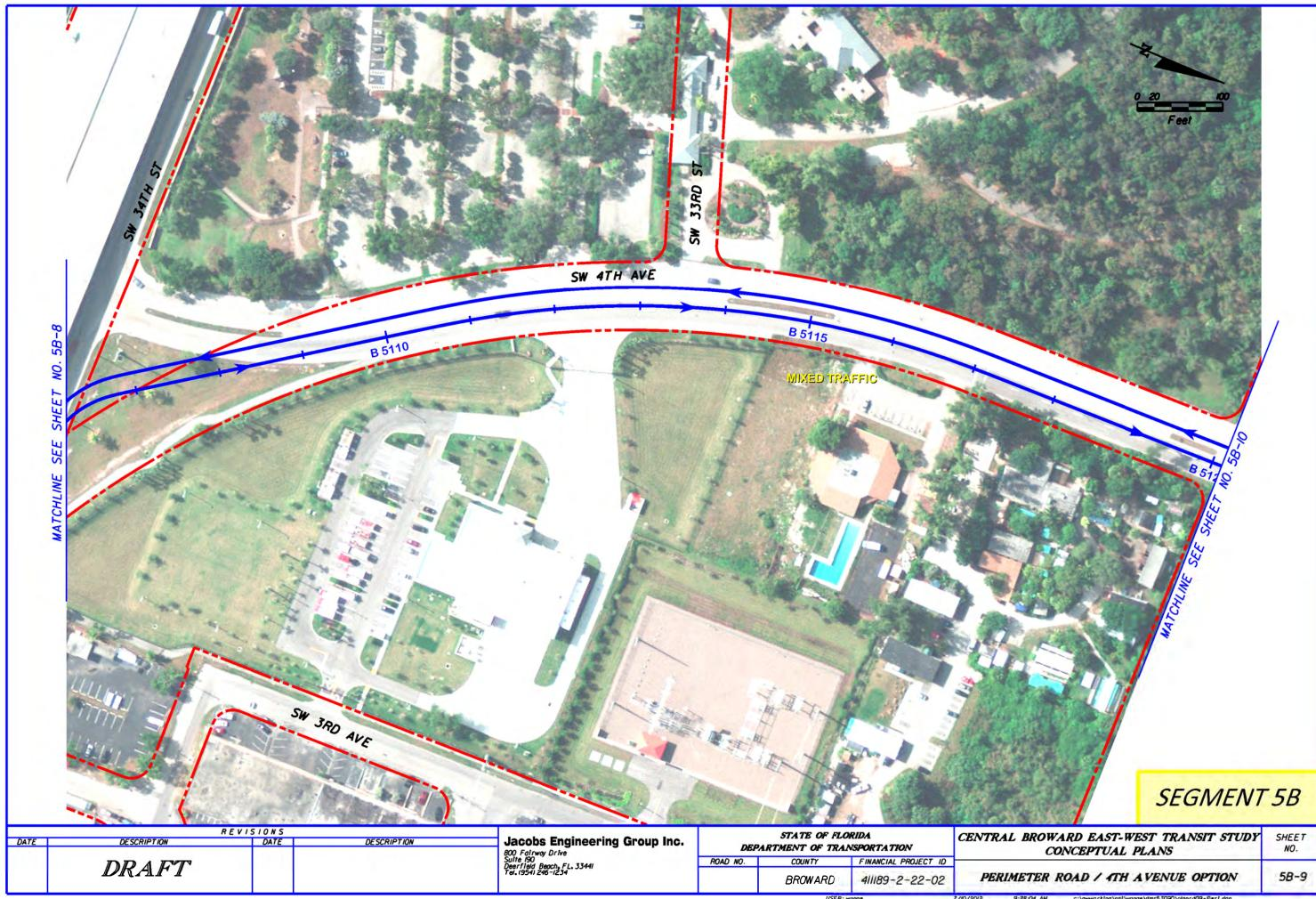


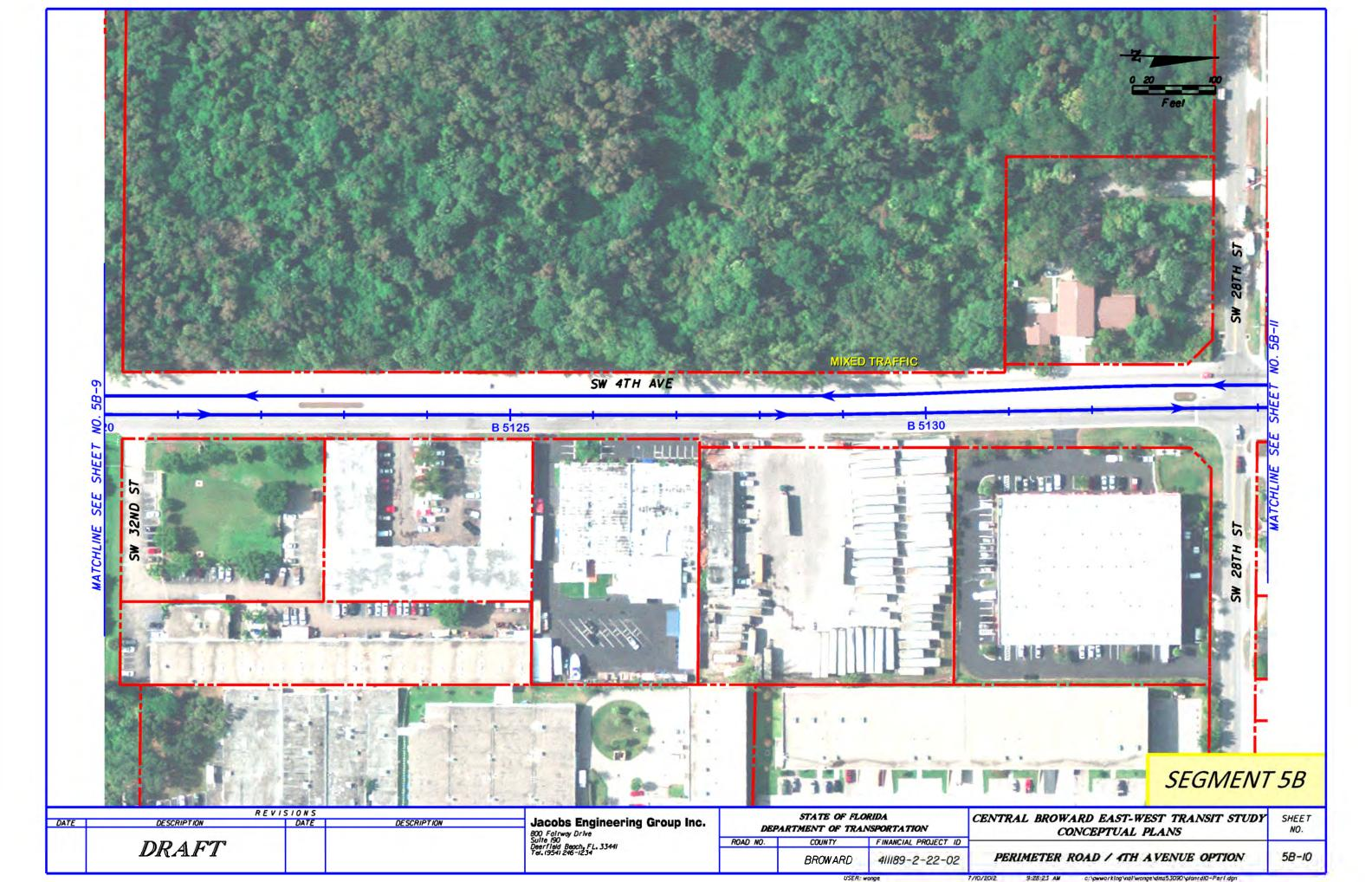


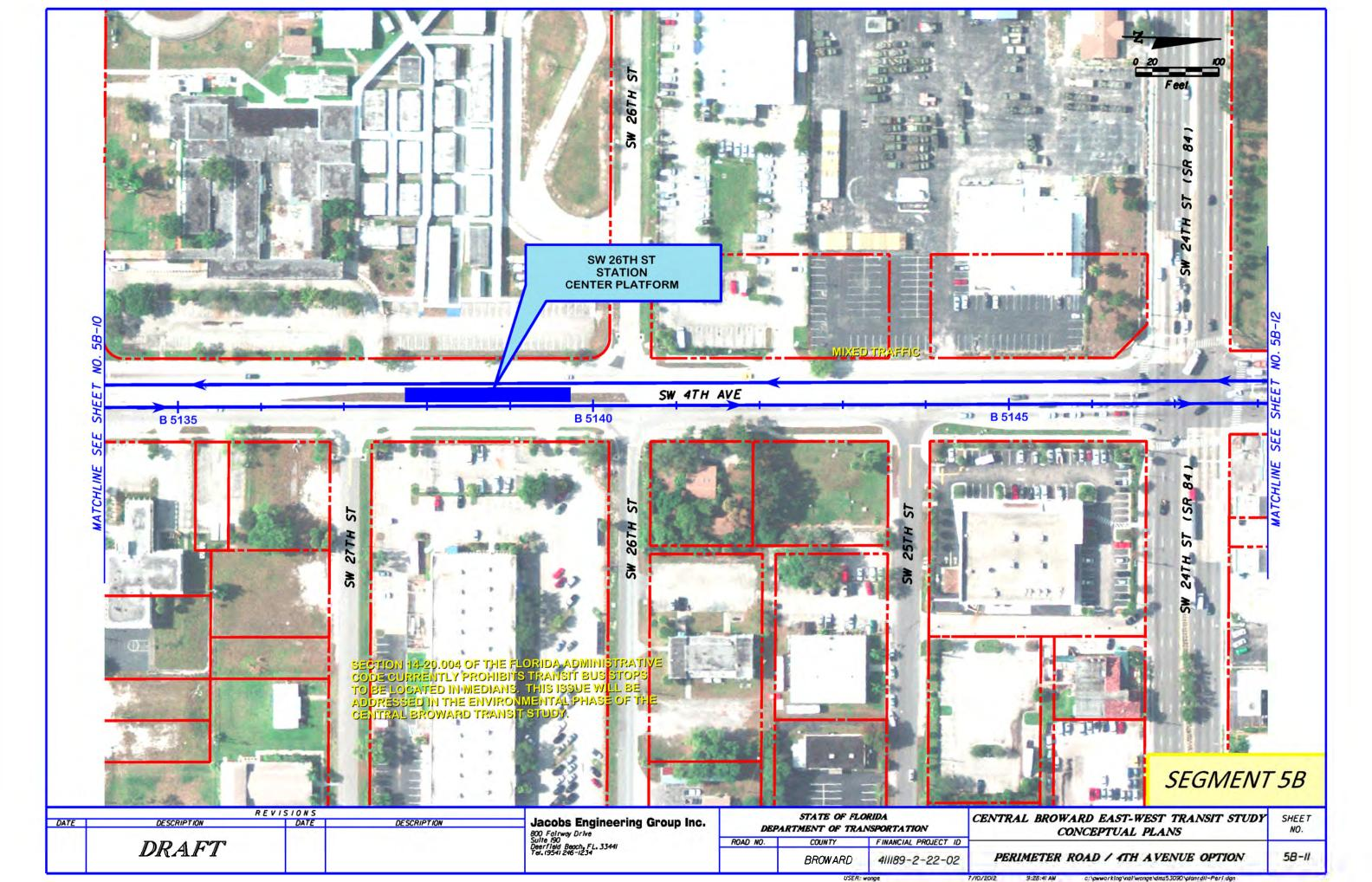


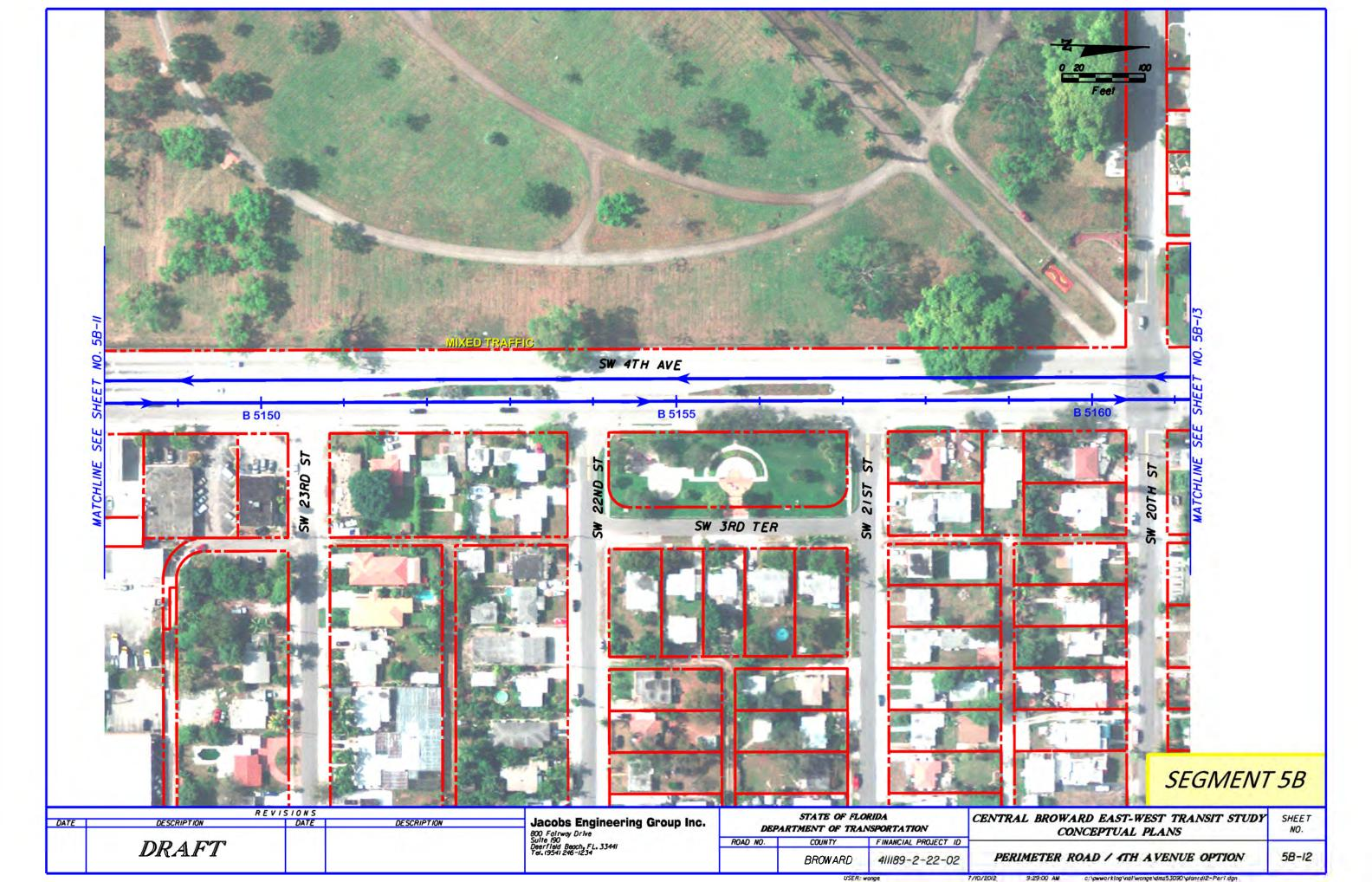


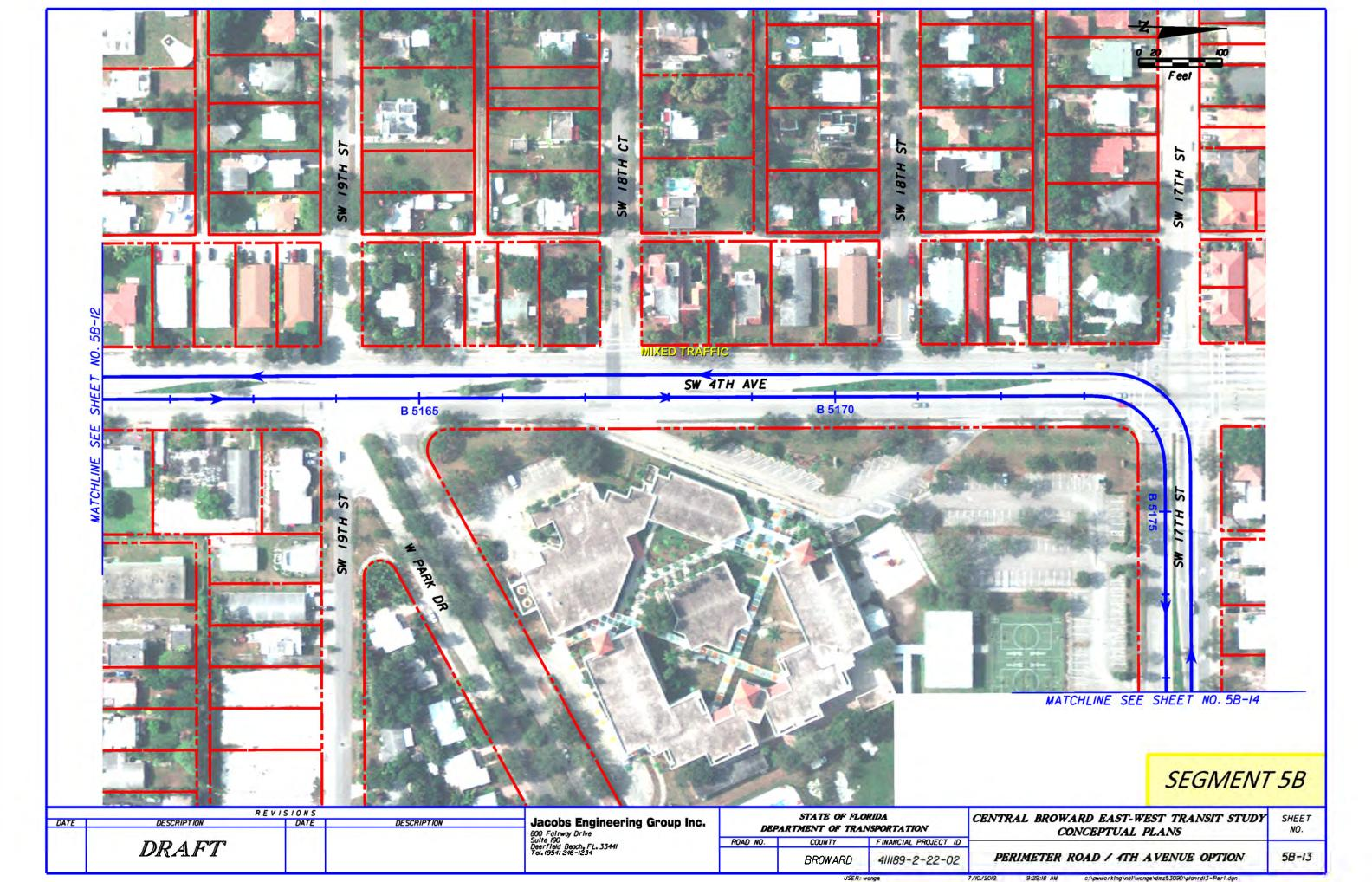


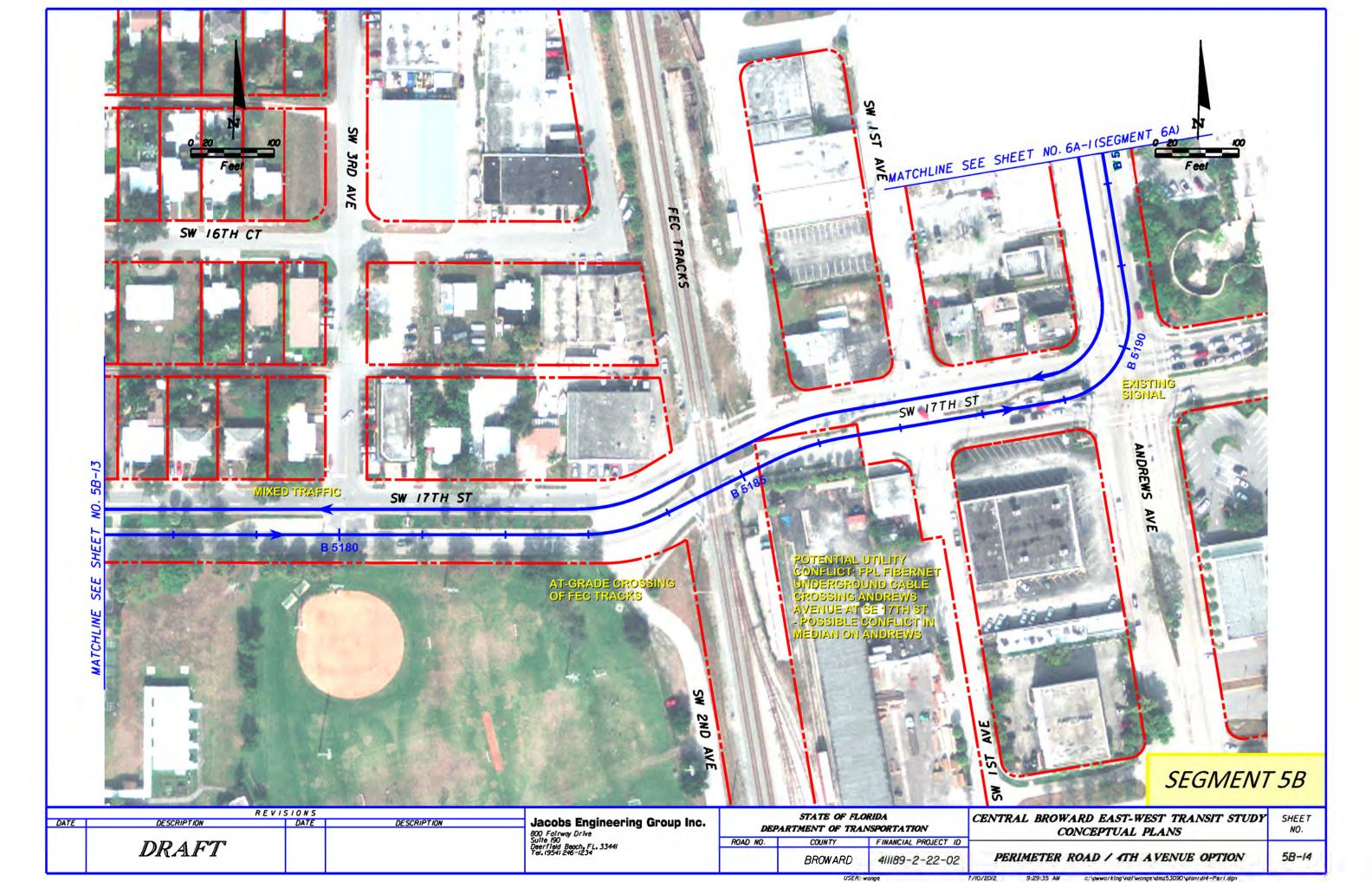


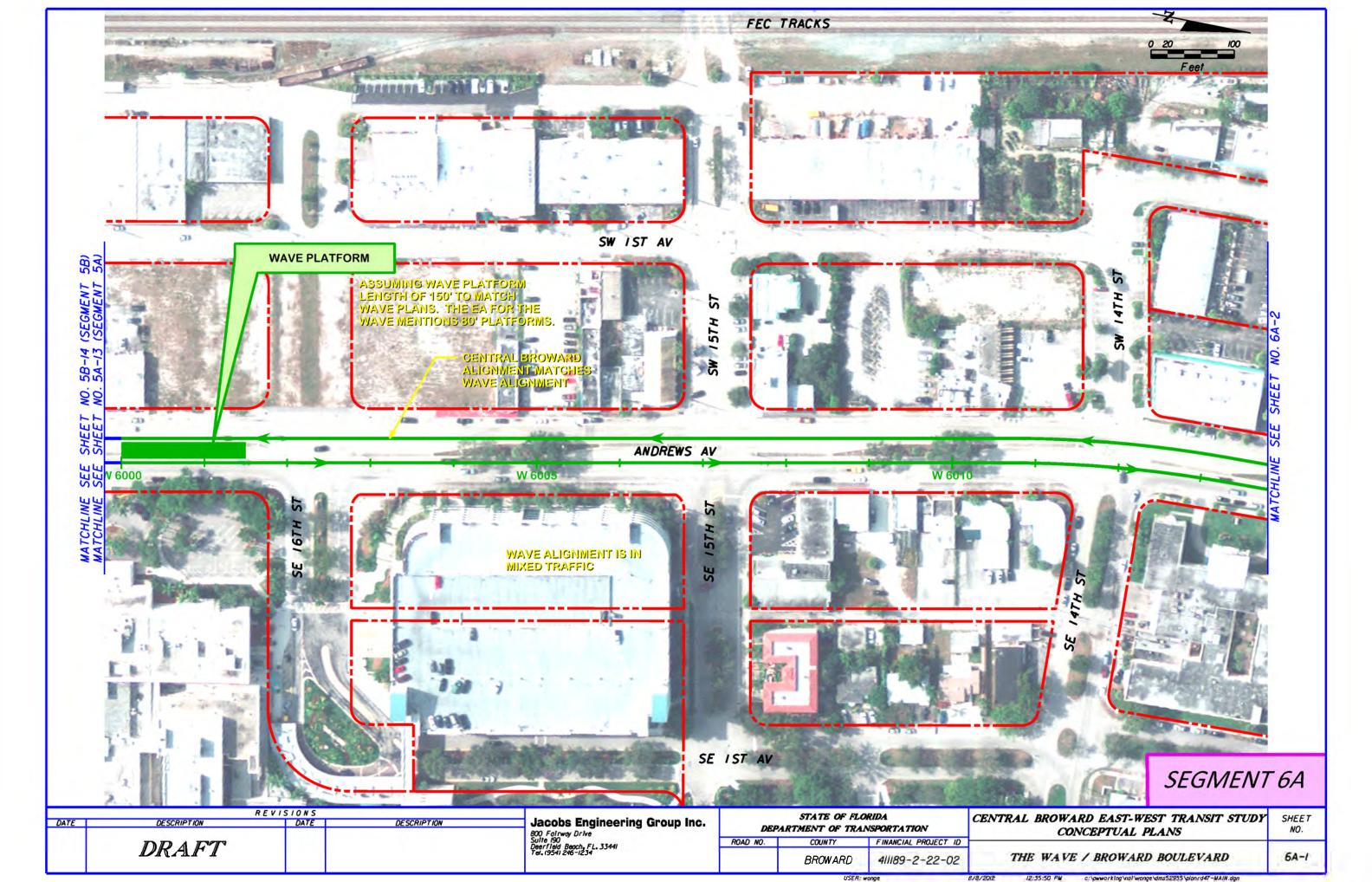


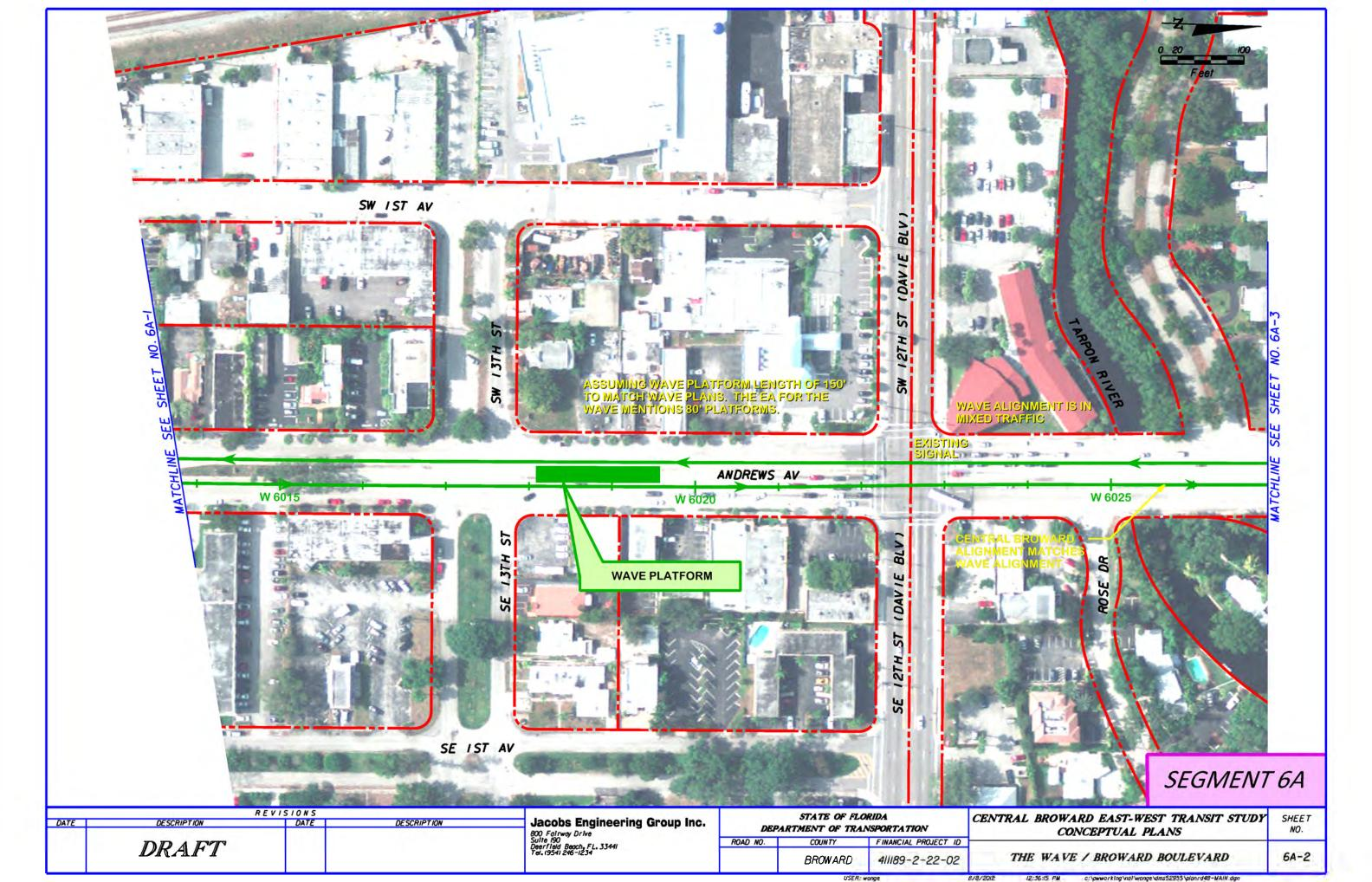


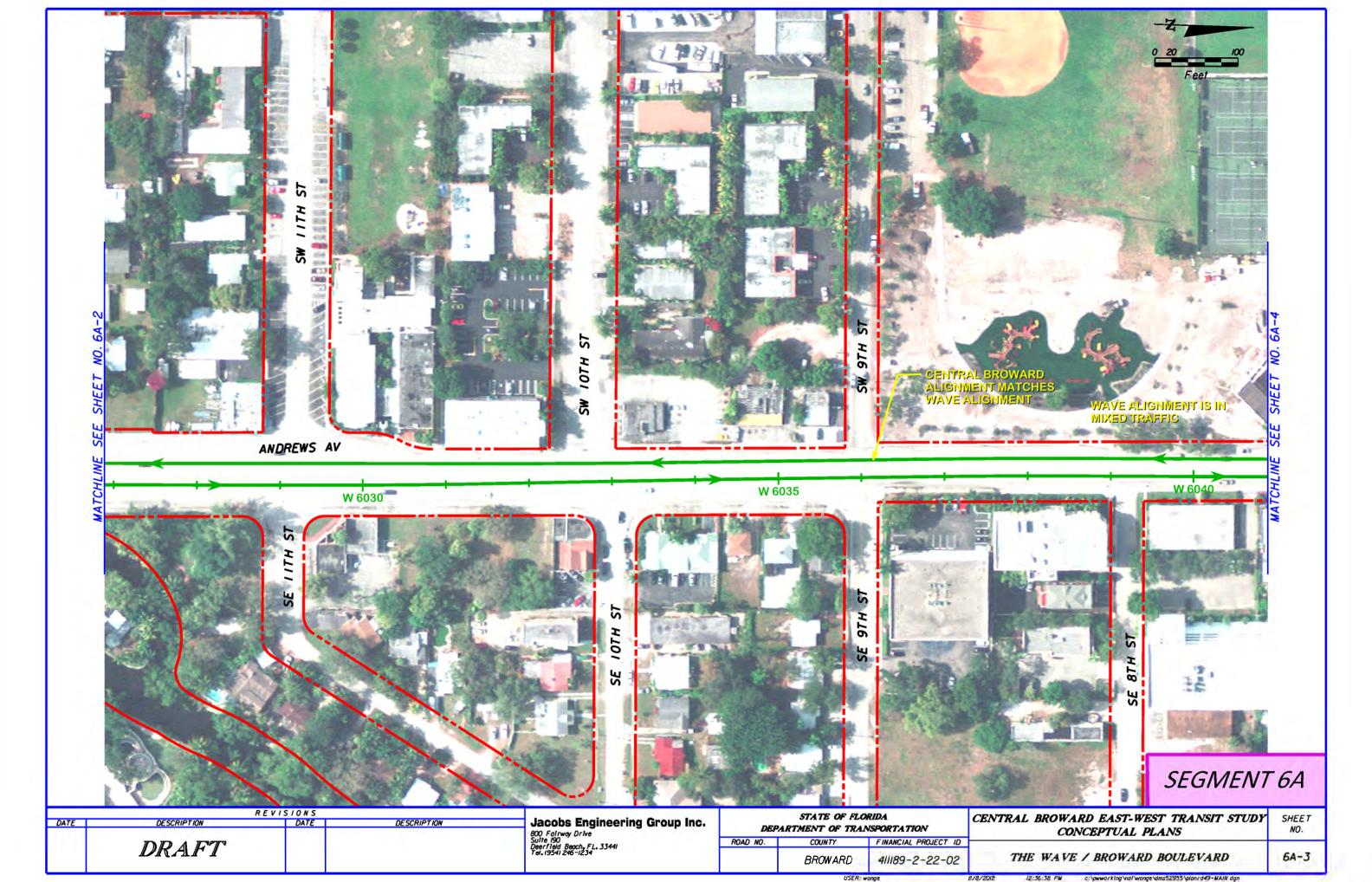


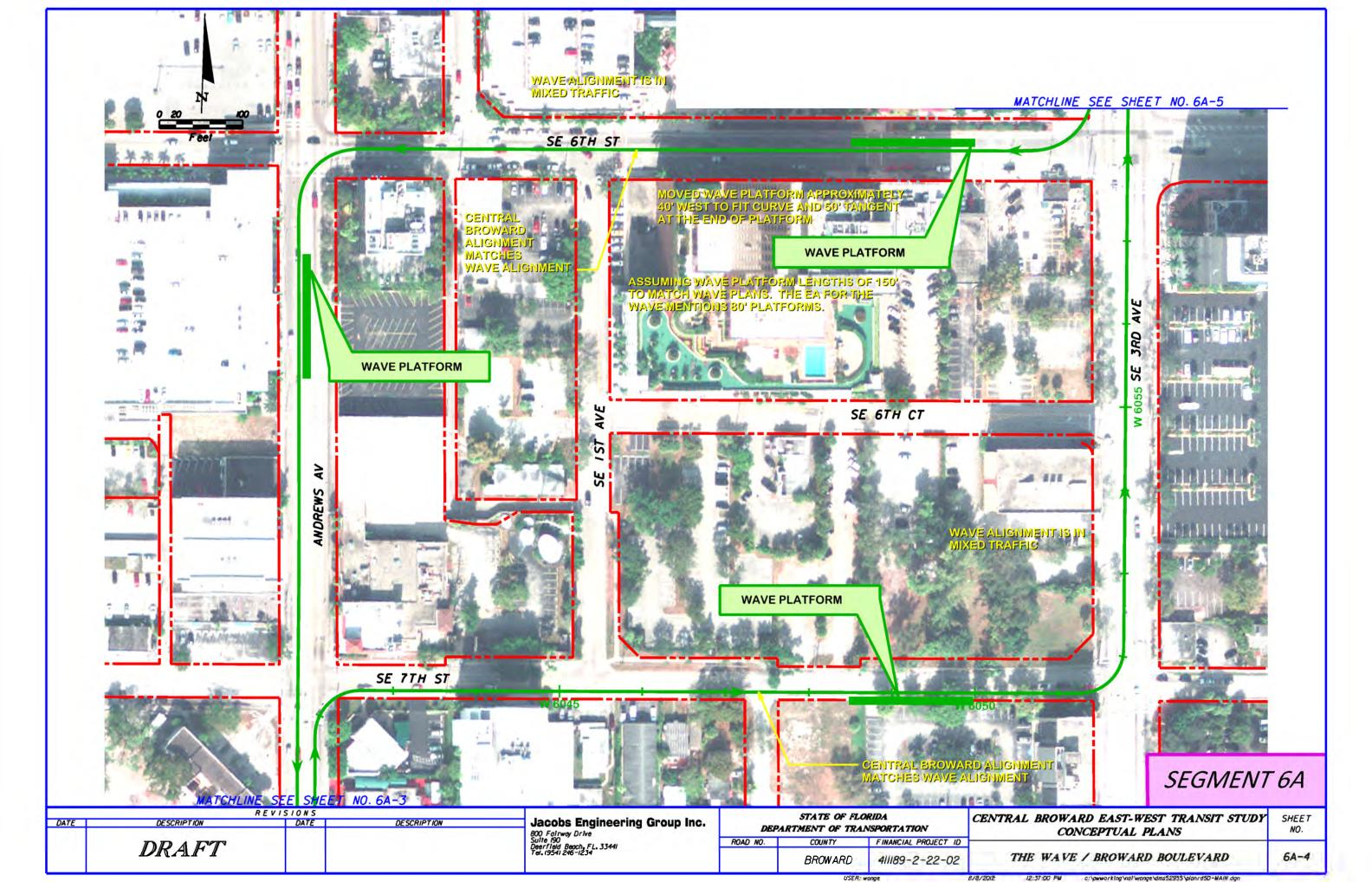


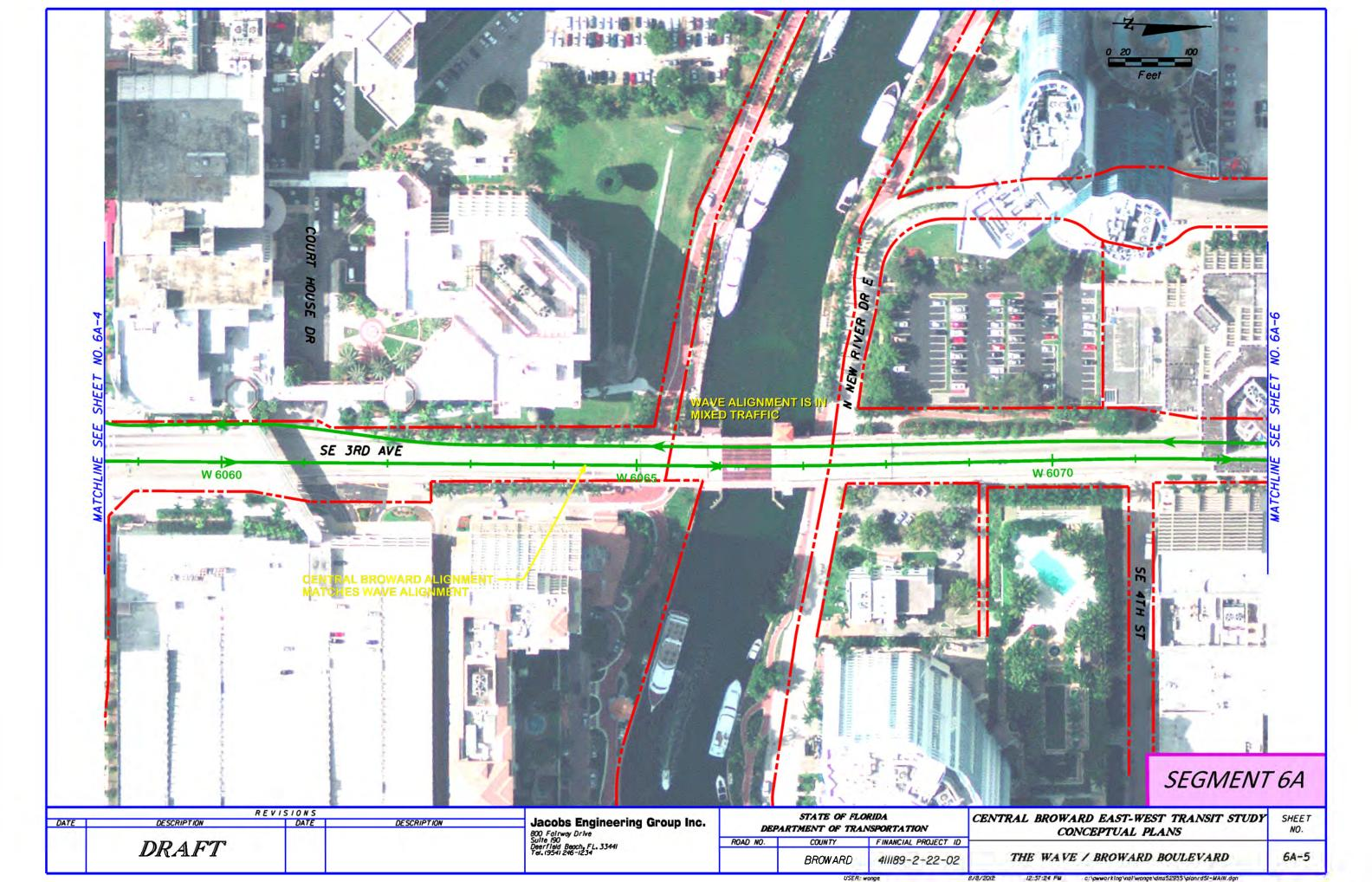


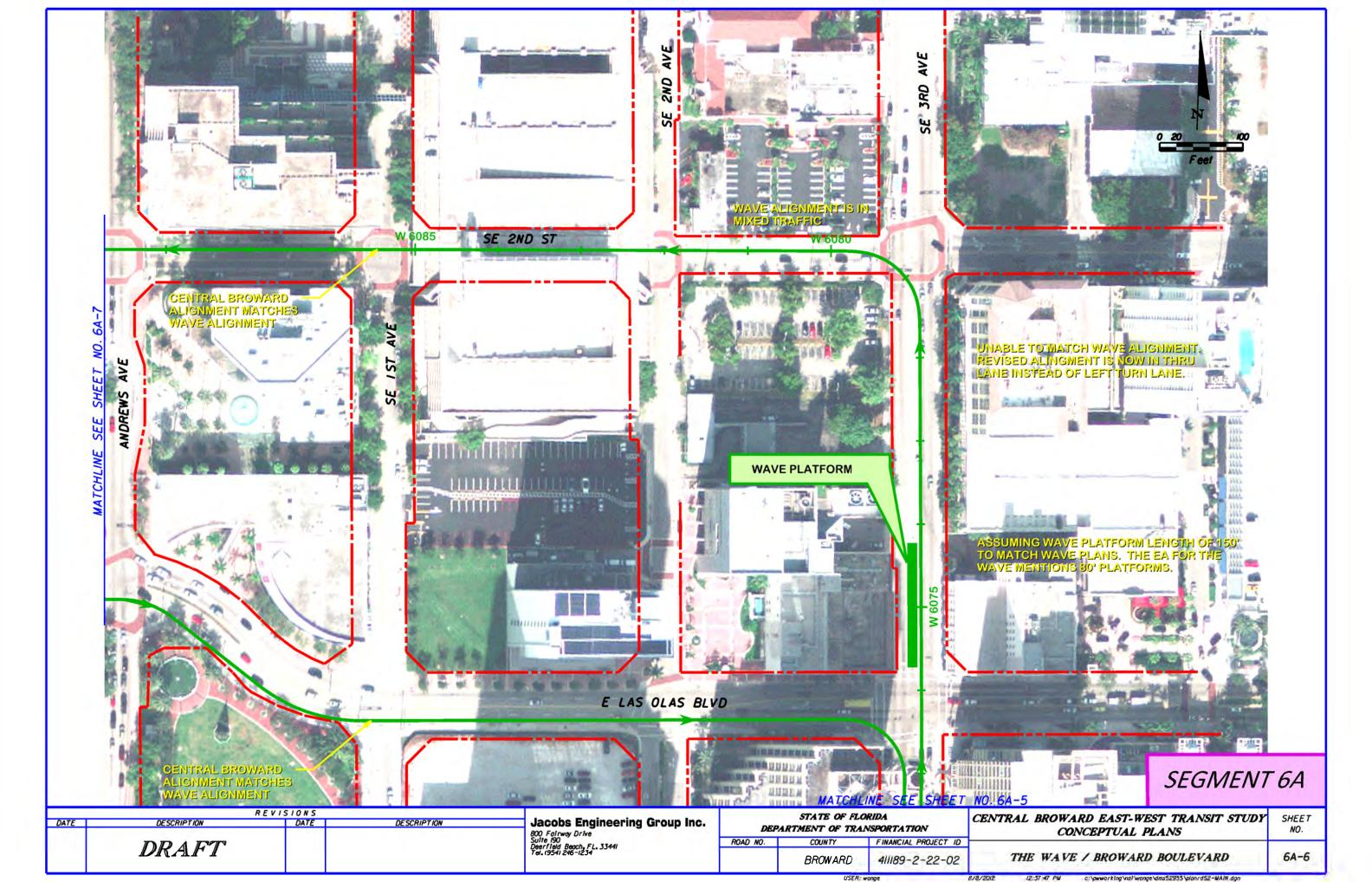


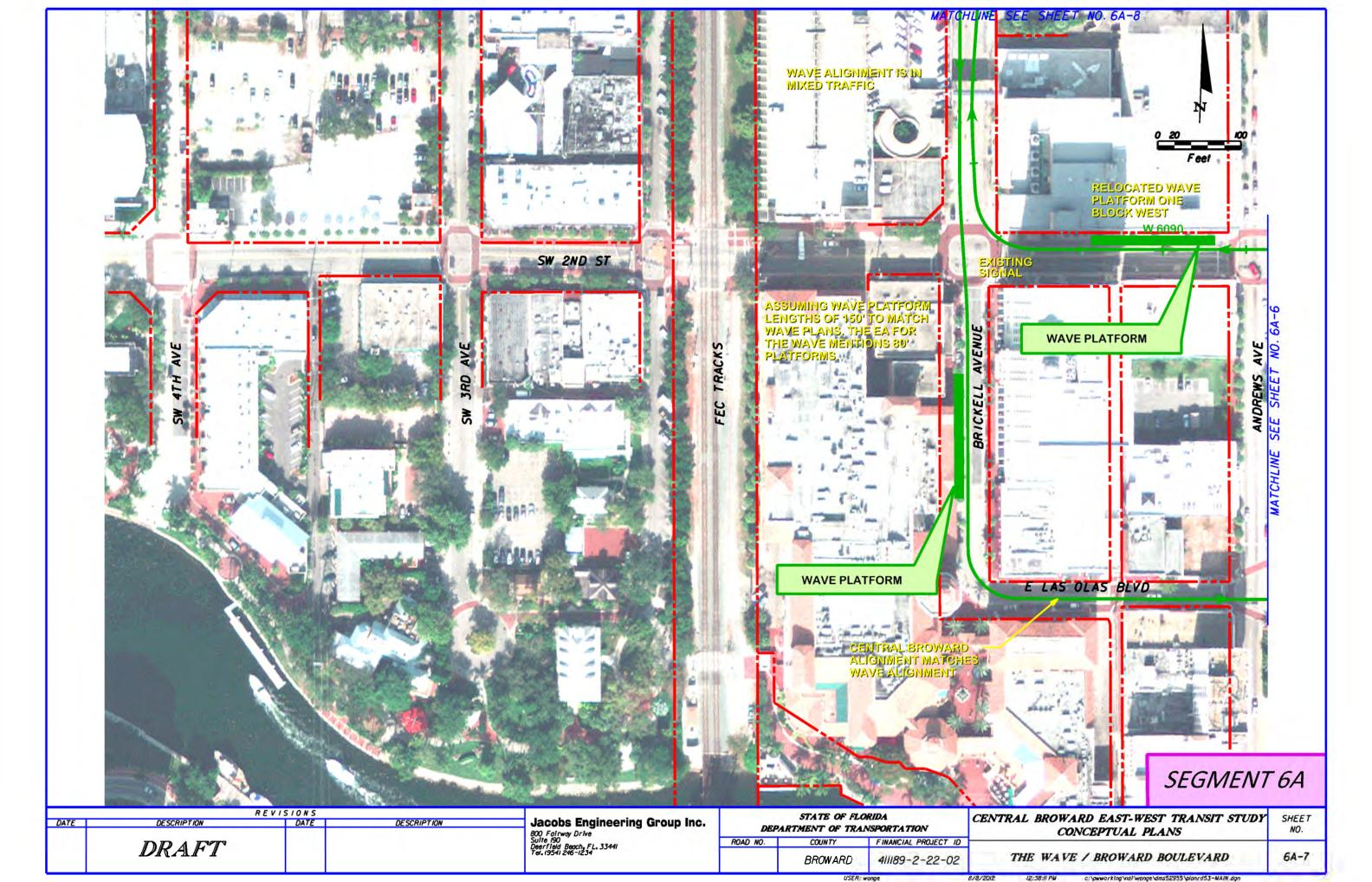


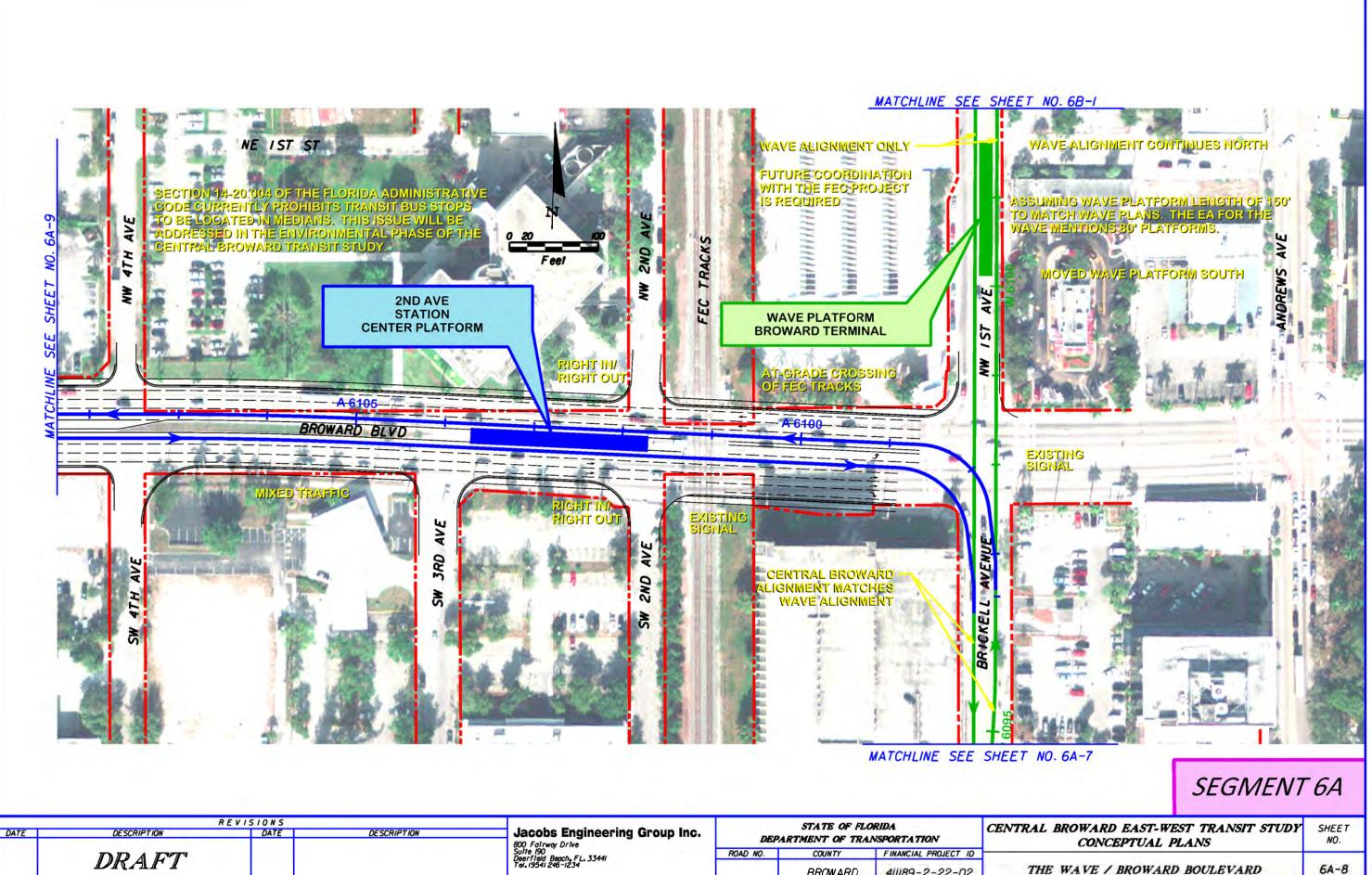








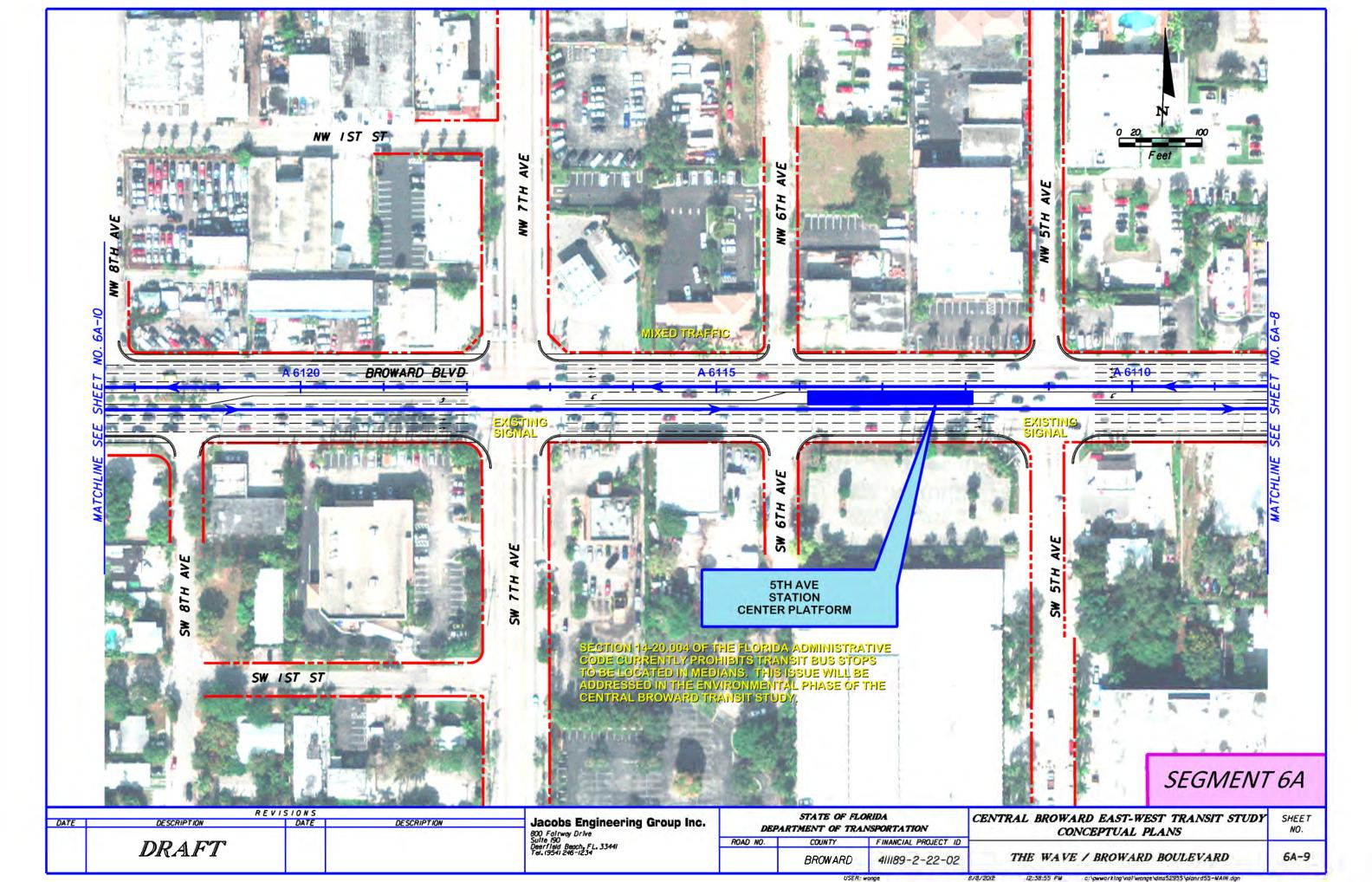


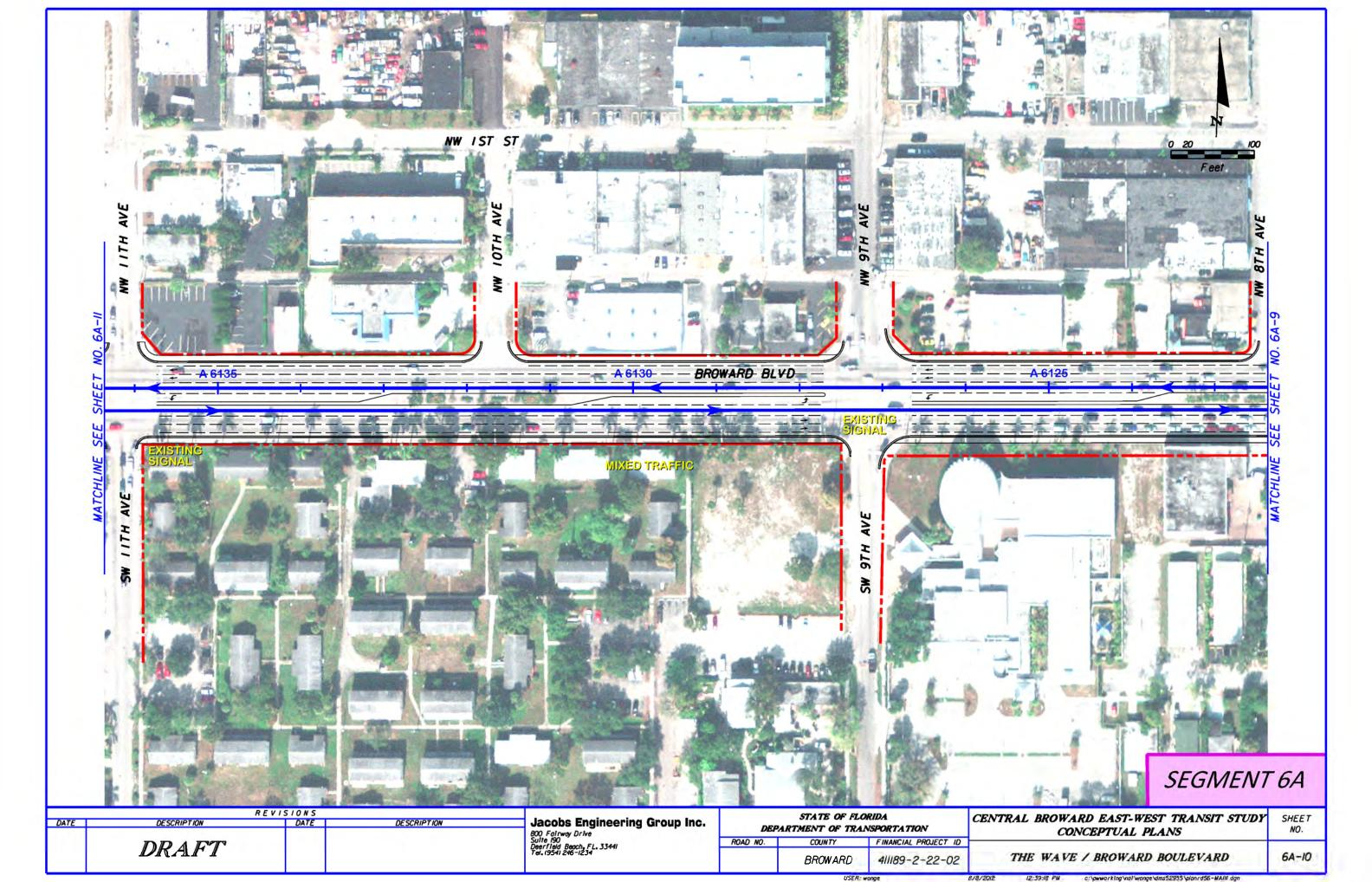


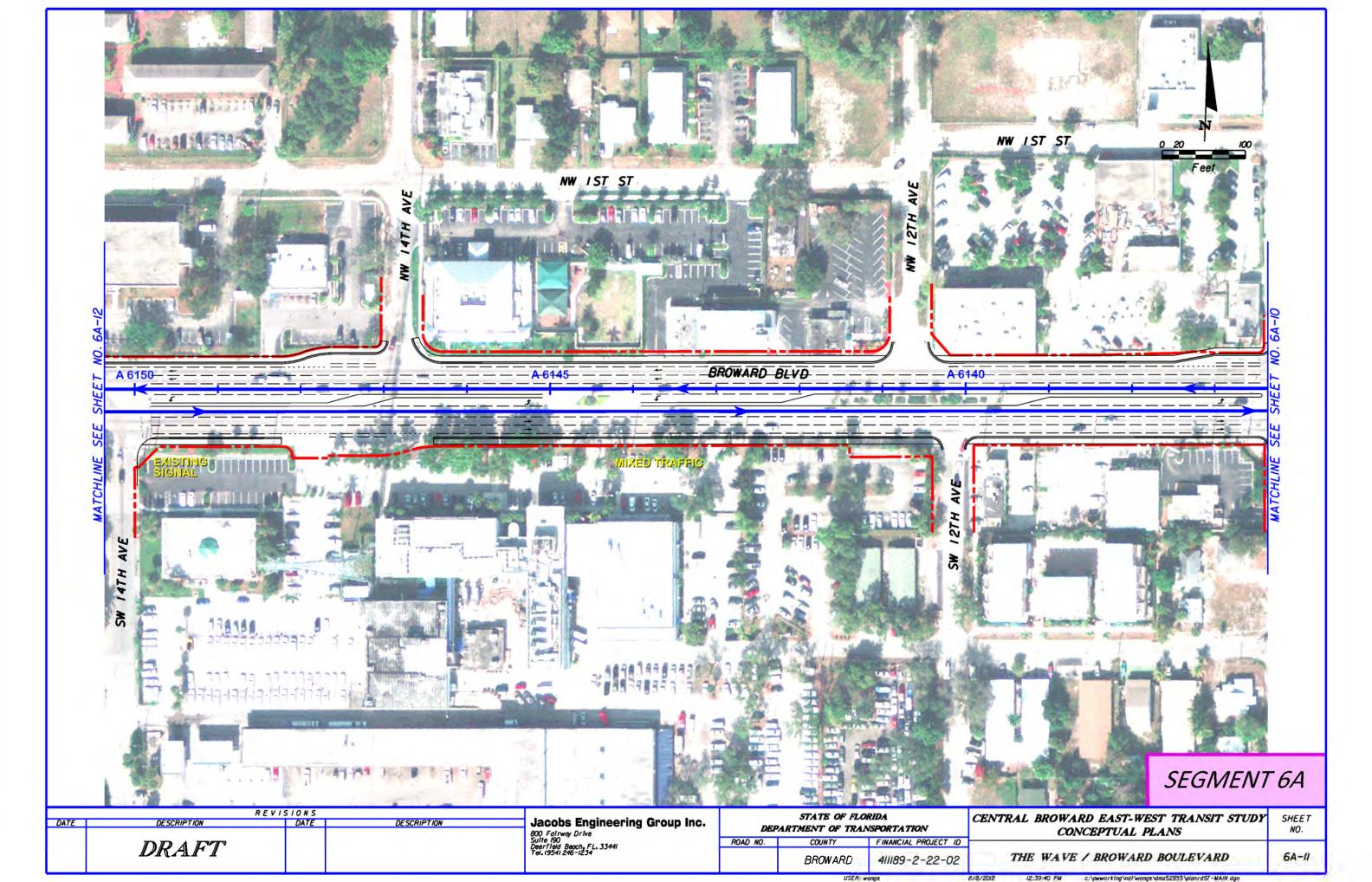
411189-2-22-02

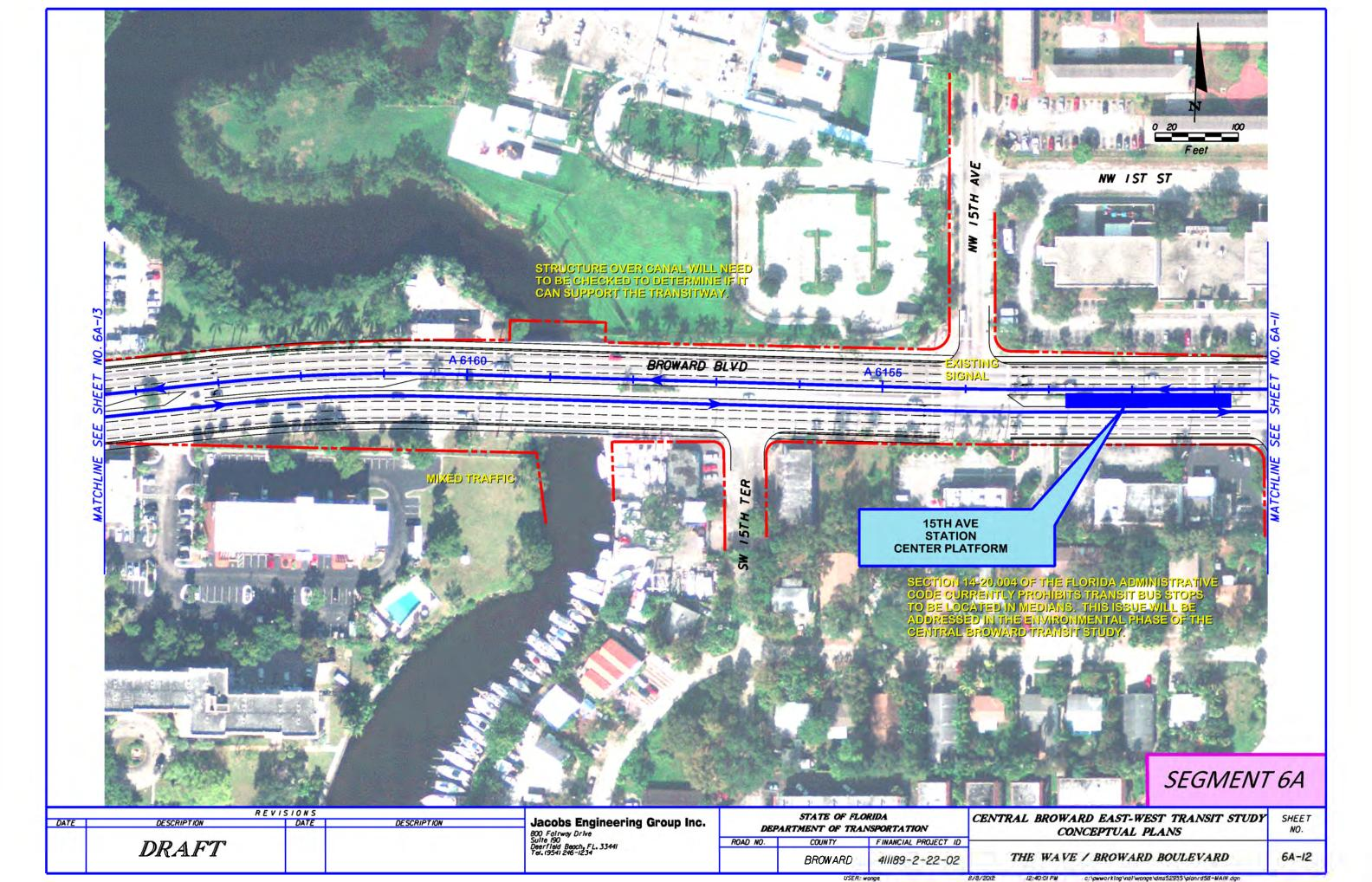
BROWARD

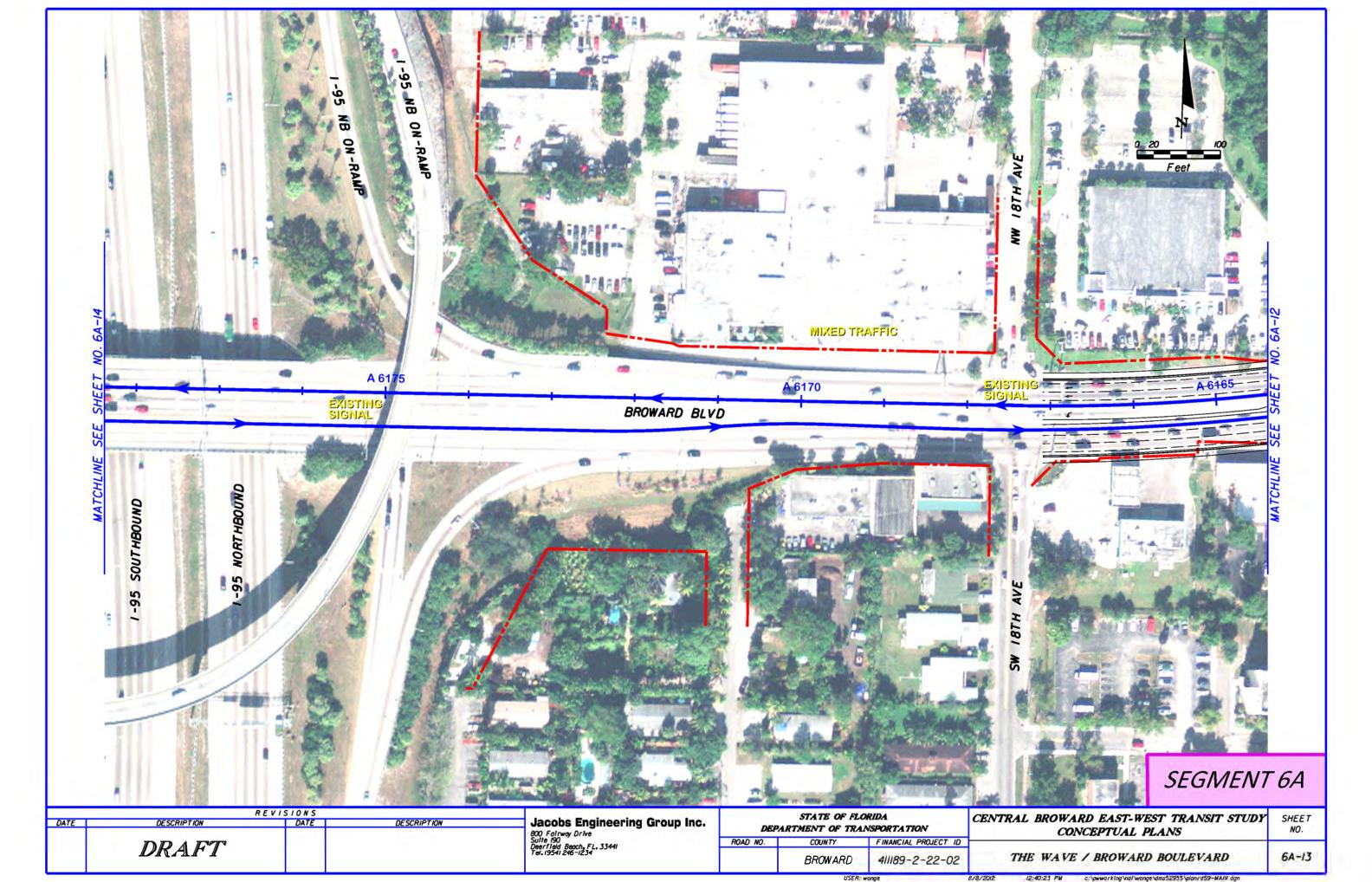
THE WAVE / BROWARD BOULEVARD

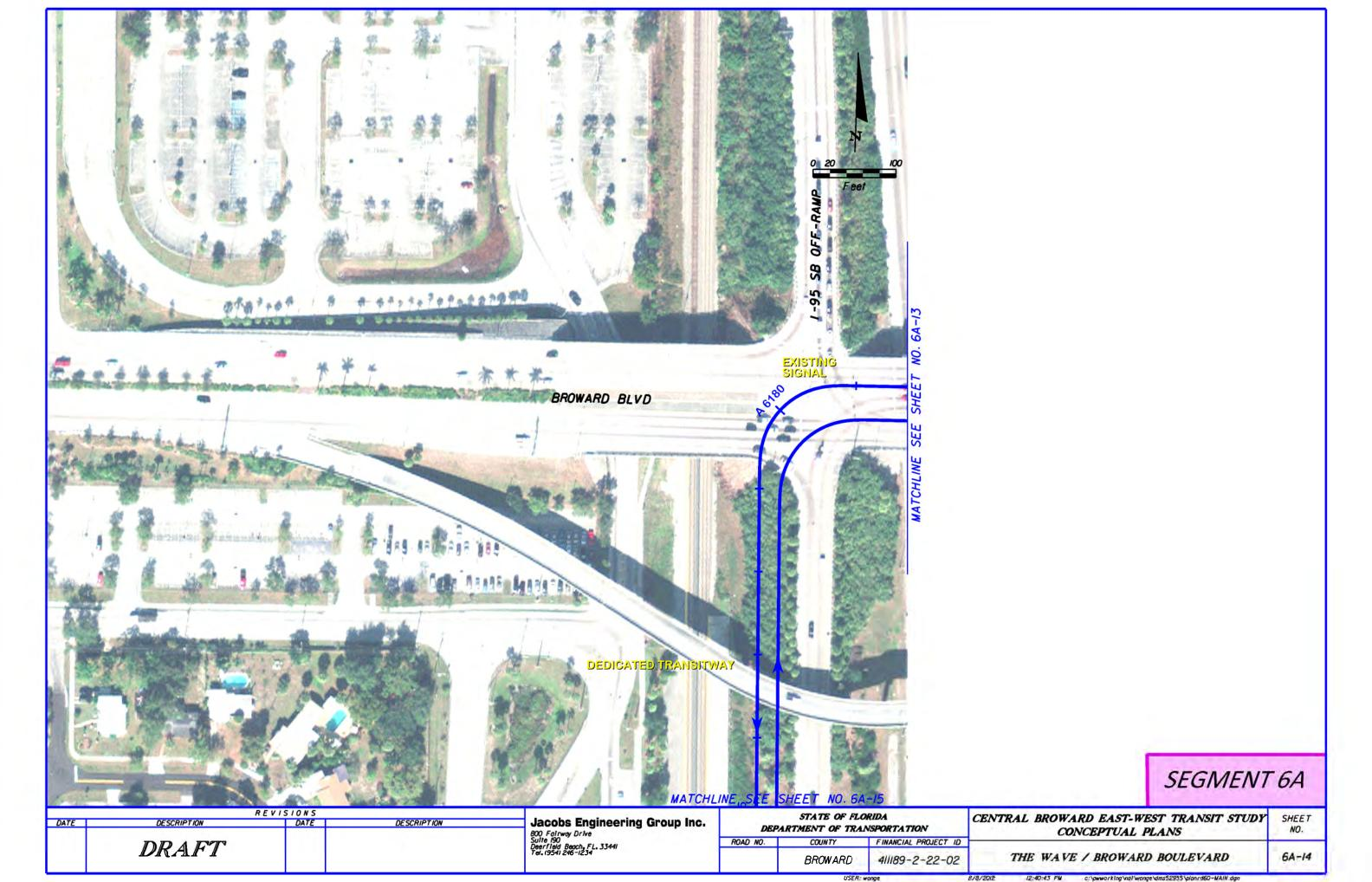


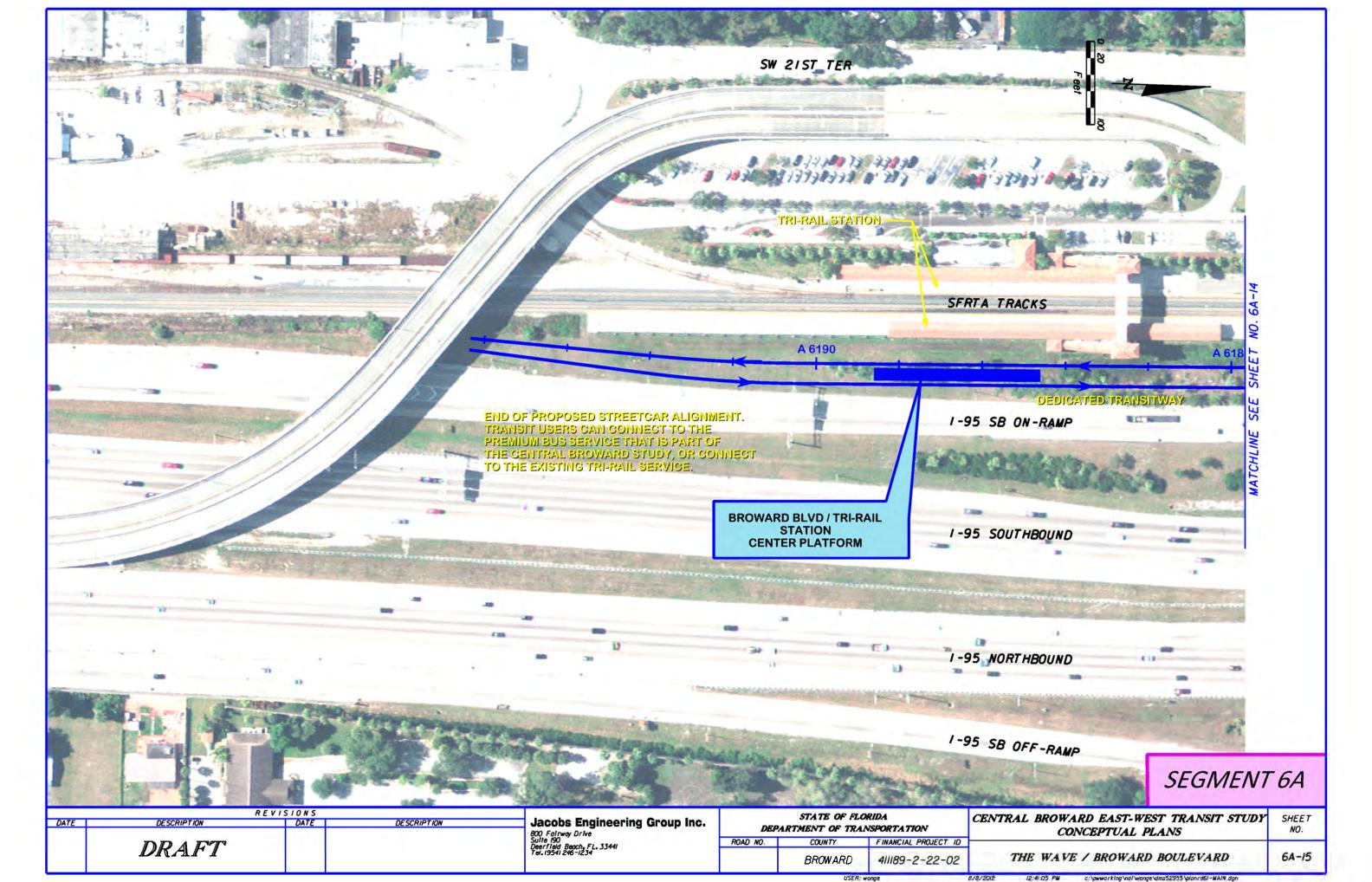


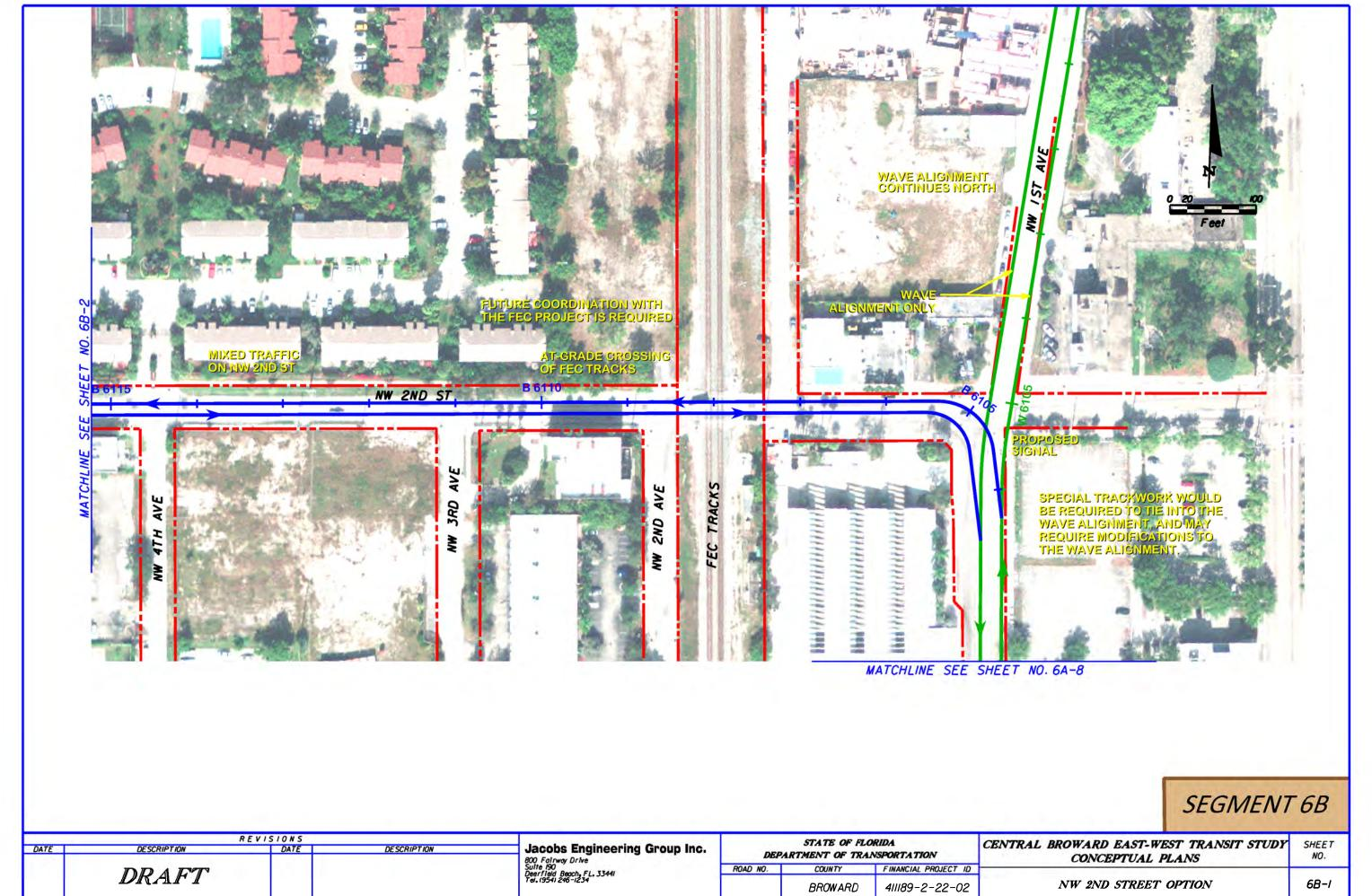


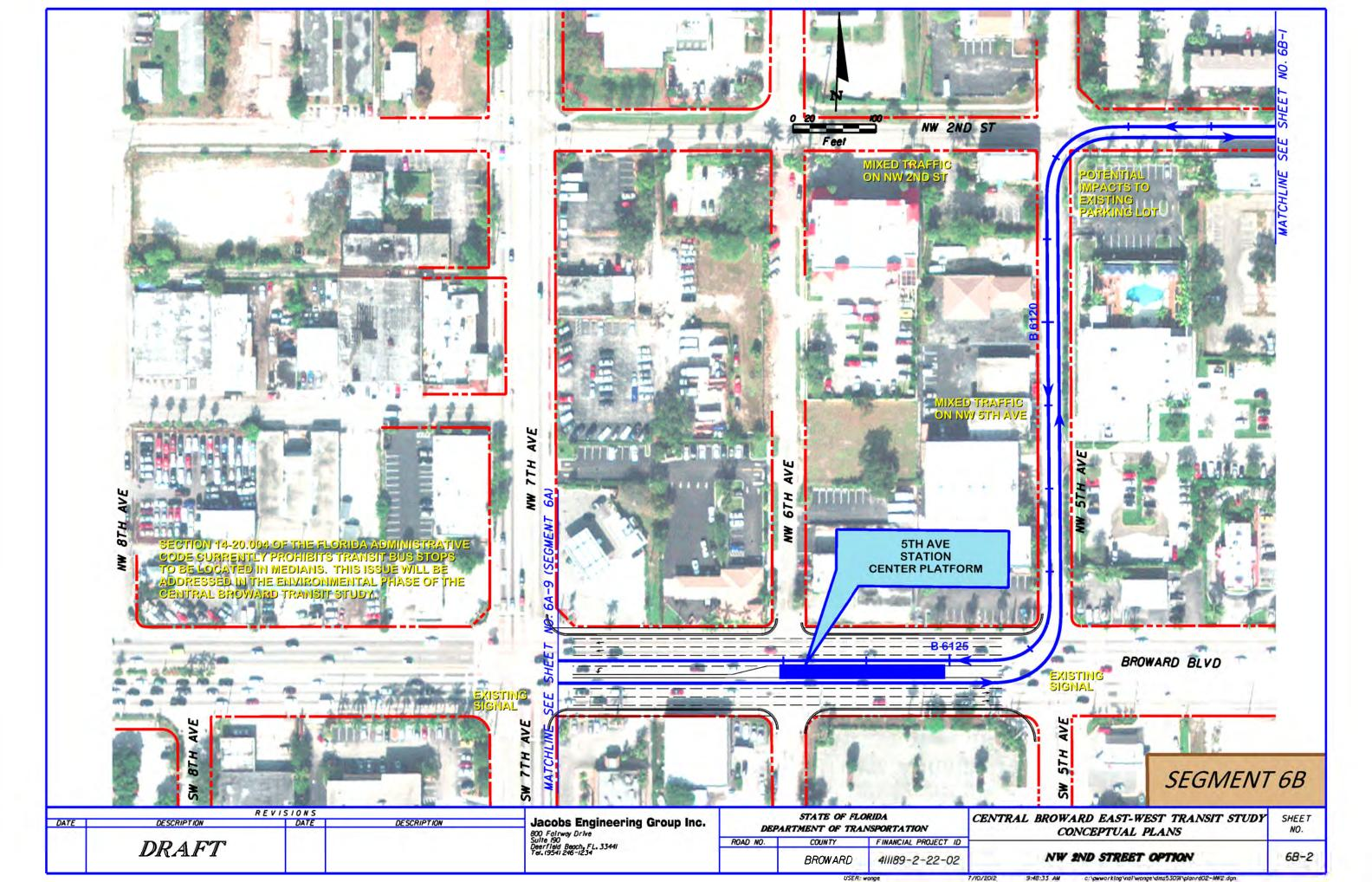


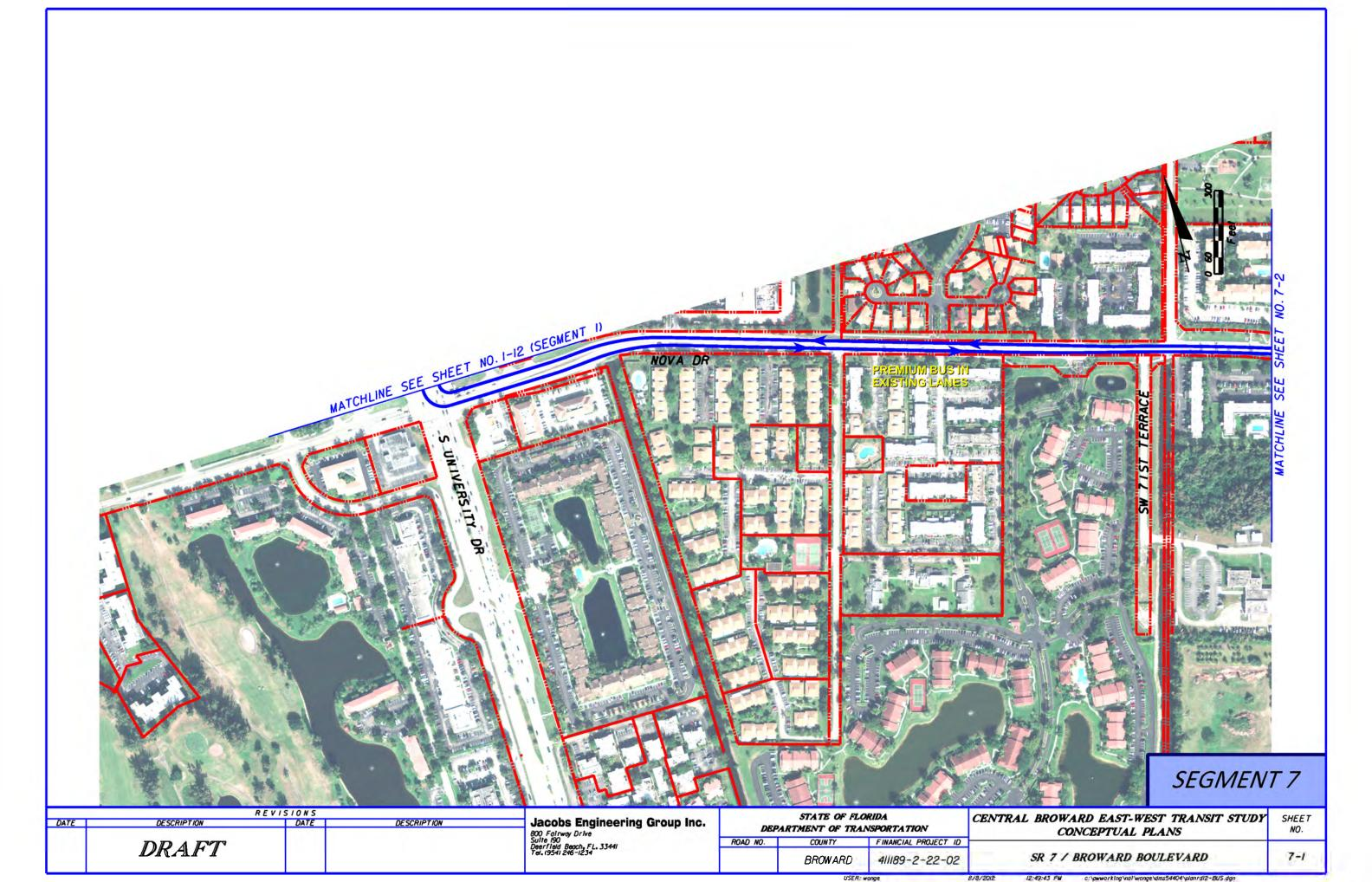


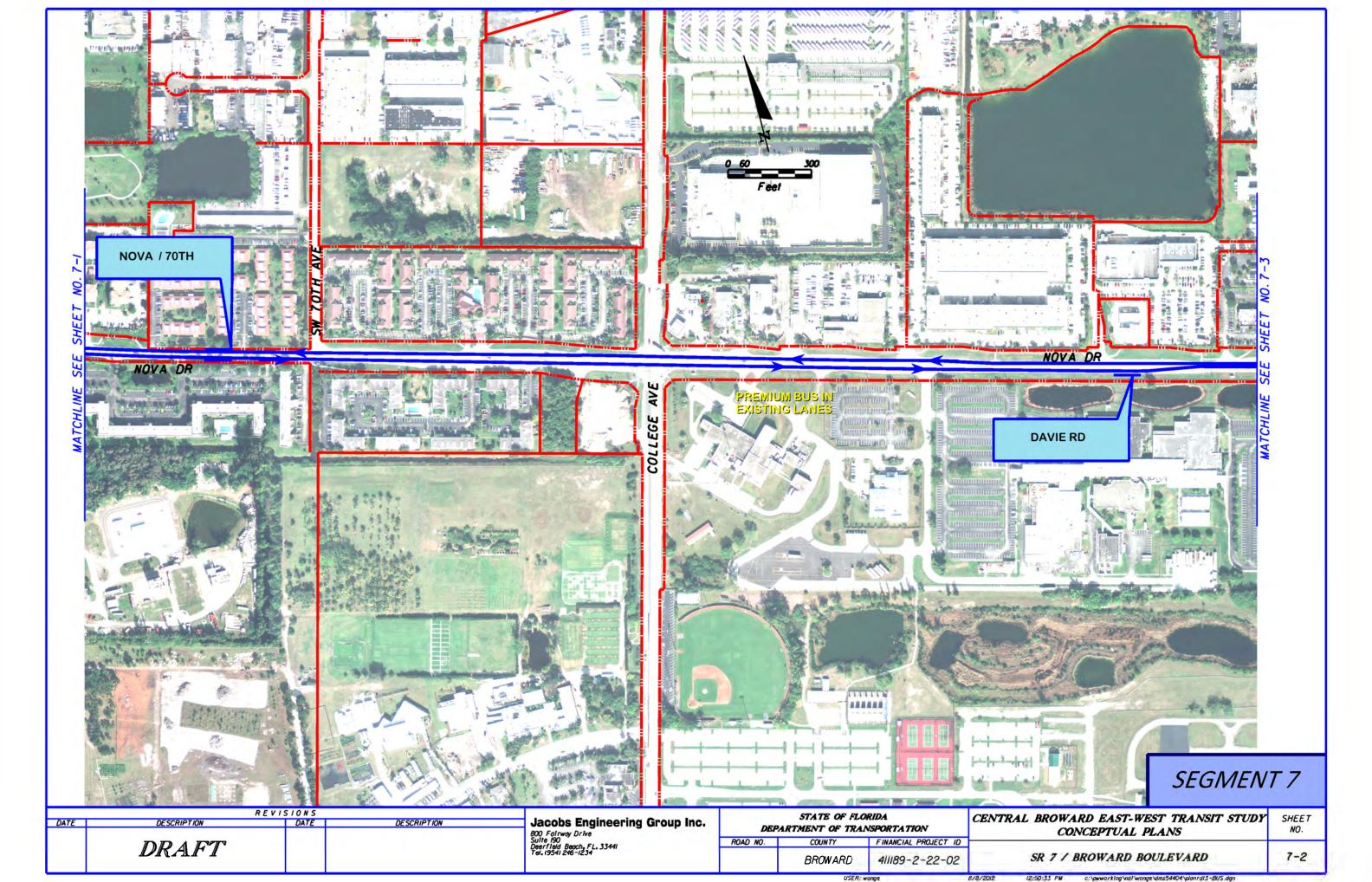


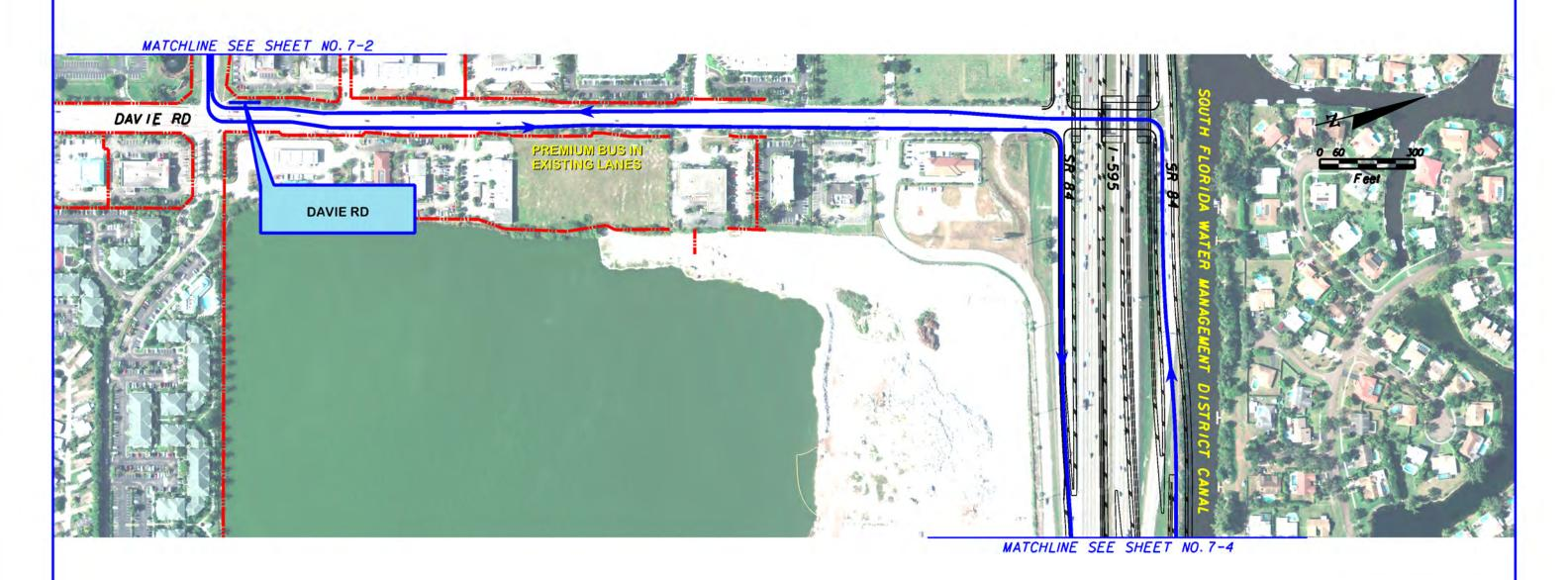












Jacobs Engineering Group Inc. 800 Fairway Drive Suite 190 Deerfield Beach, FL. 33441 Tel. 19541 246-1234 STATE OF FLORIDA

DEPARTMENT OF TRANSPORTATION

FINANCIAL PROJECT ID

411189-2-22-02

COUNTY

BROWARD

ROAD NO.

REVISIONS DATE

DRAFT

SEGMENT 7

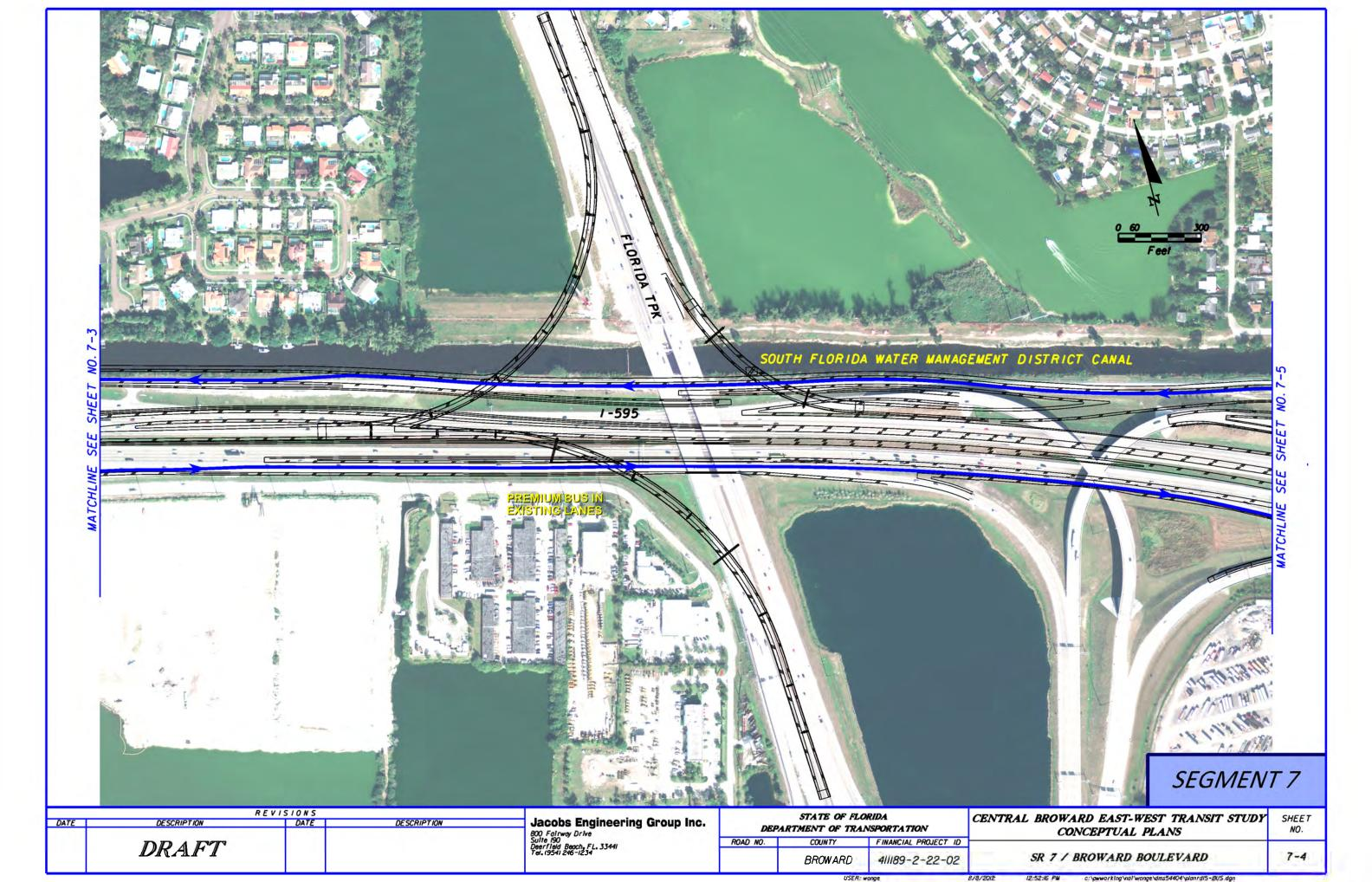
SHEET

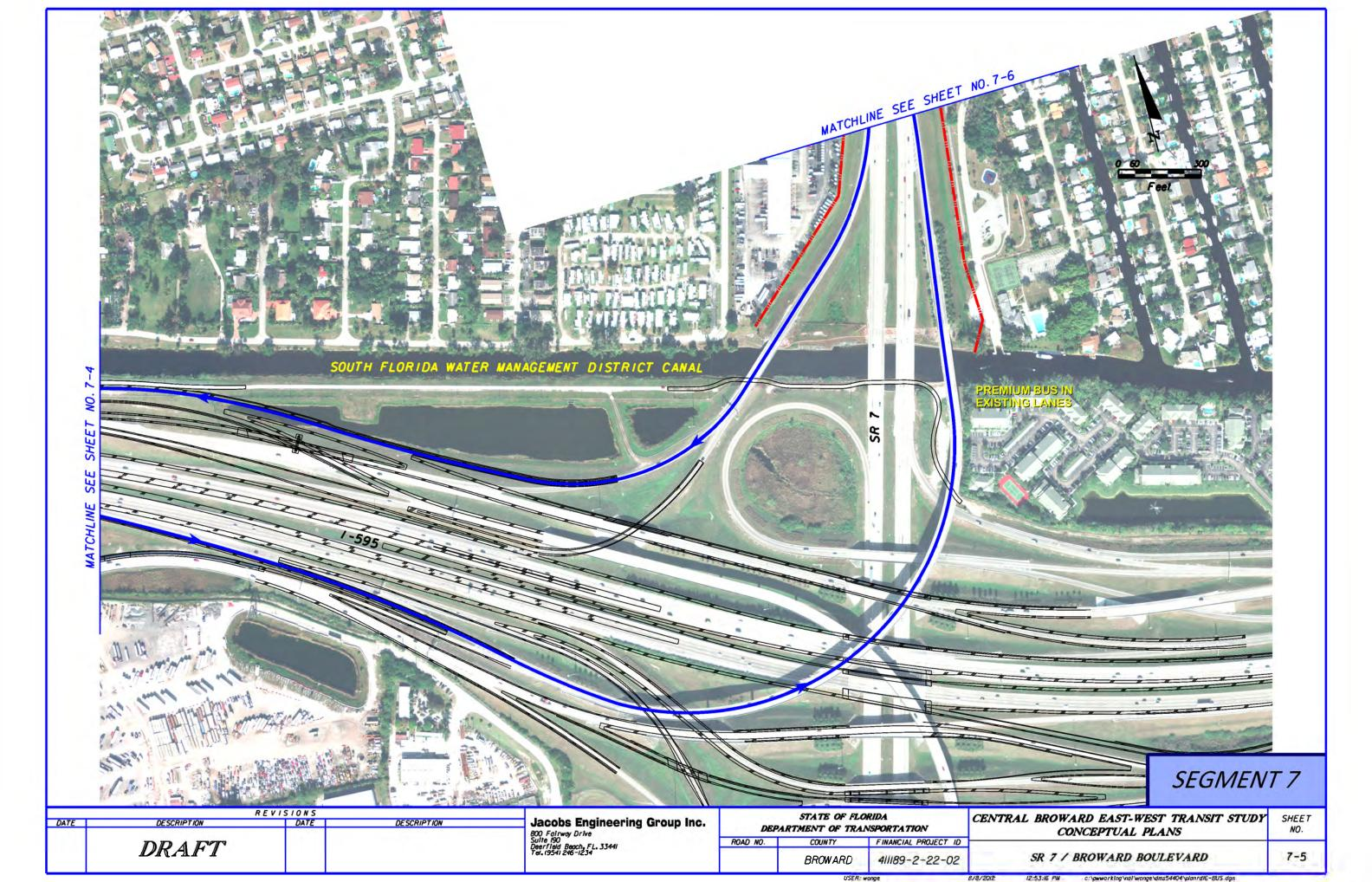
7-3

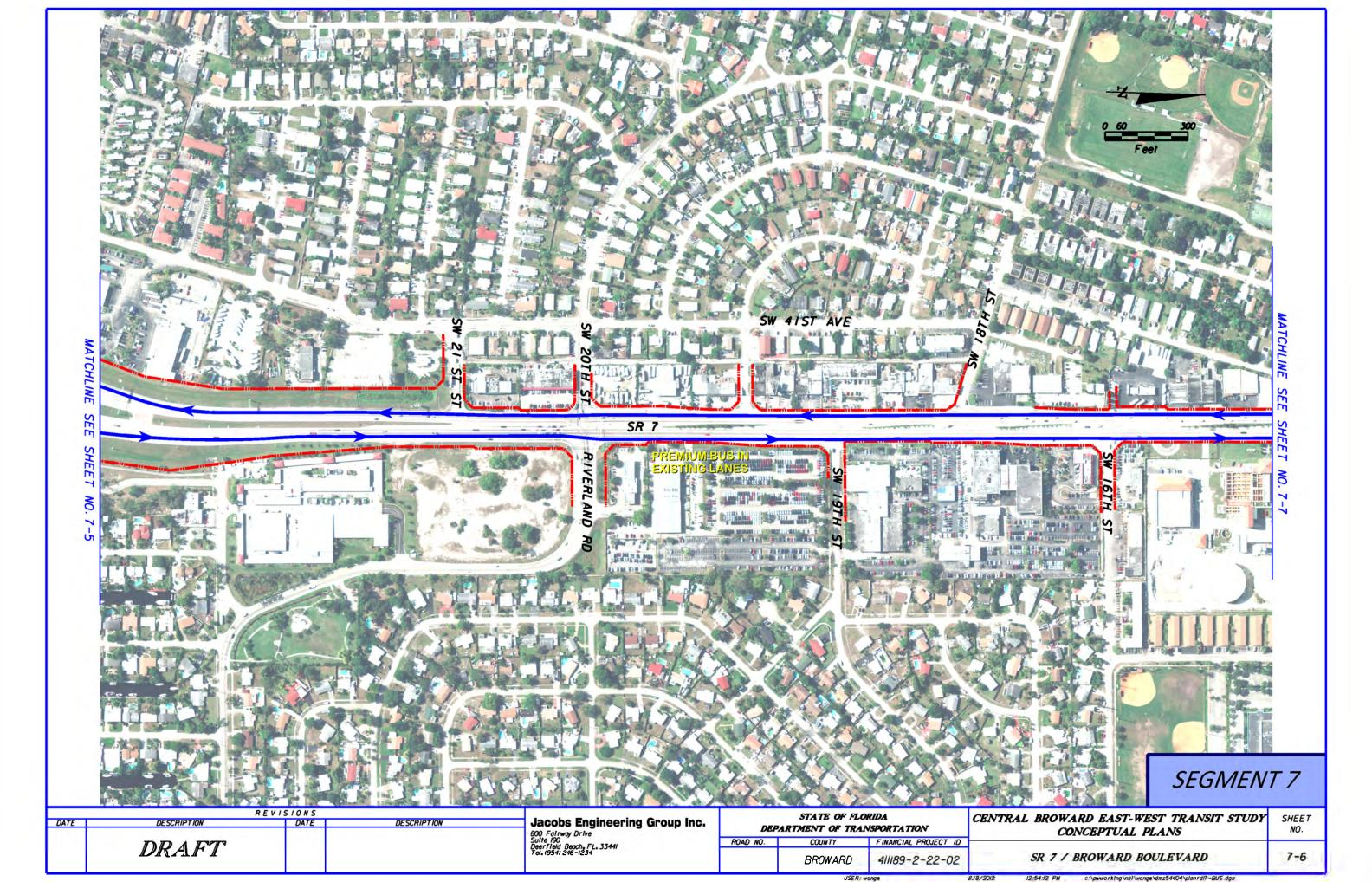
CENTRAL BROWARD EAST-WEST TRANSIT STUDY

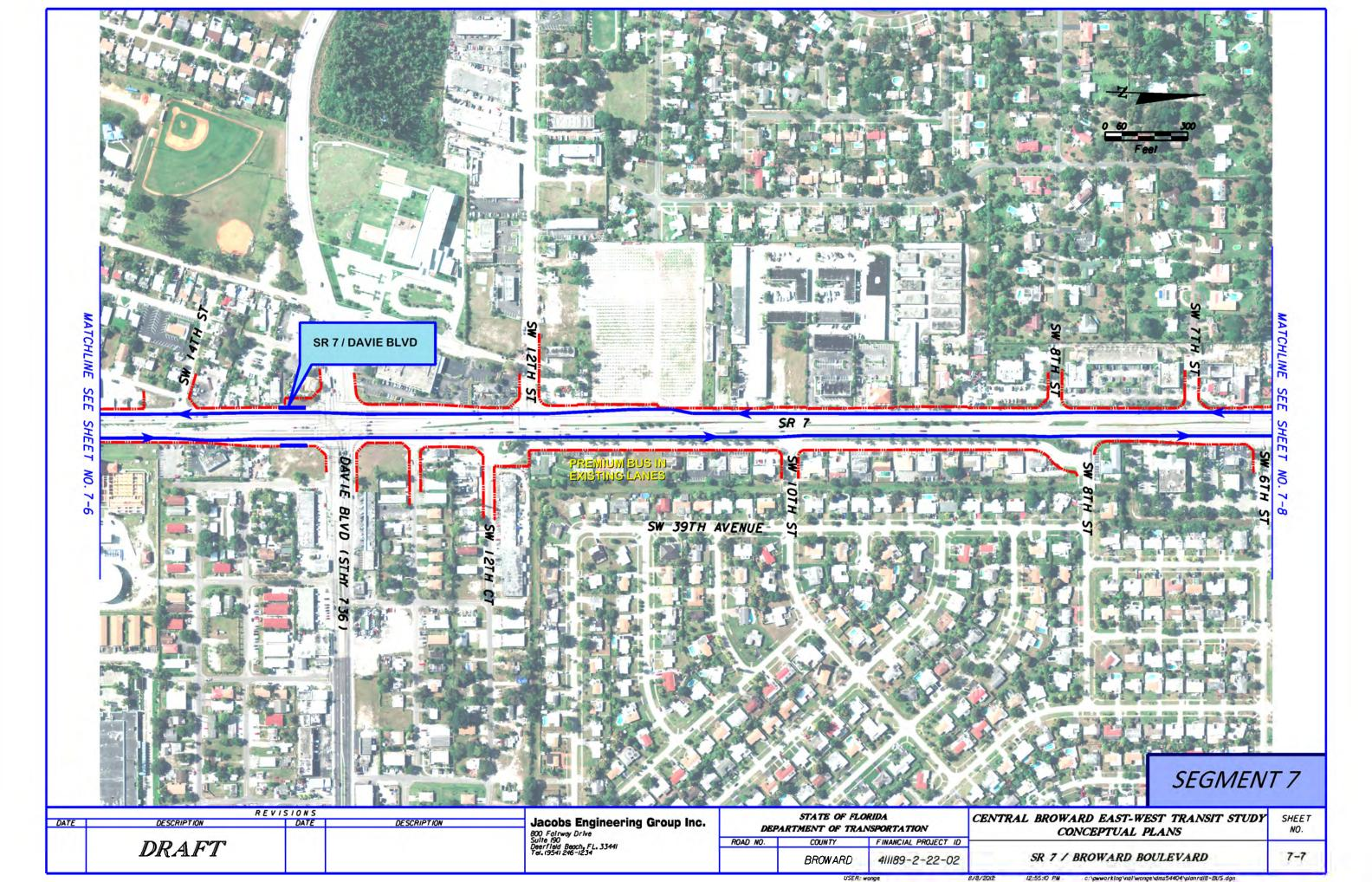
CONCEPTUAL PLANS

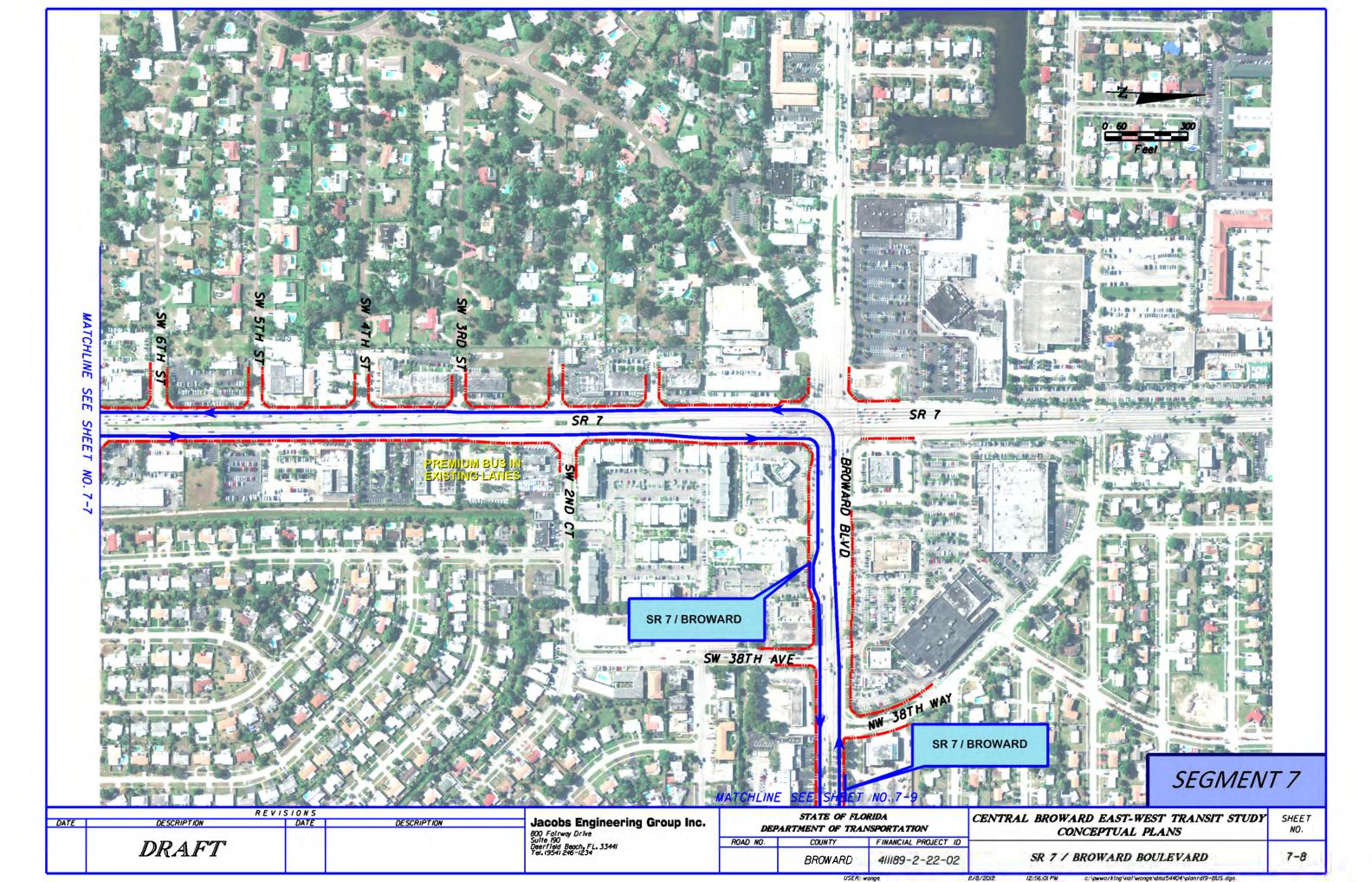
SR 7 / BROWARD BOULEVARD

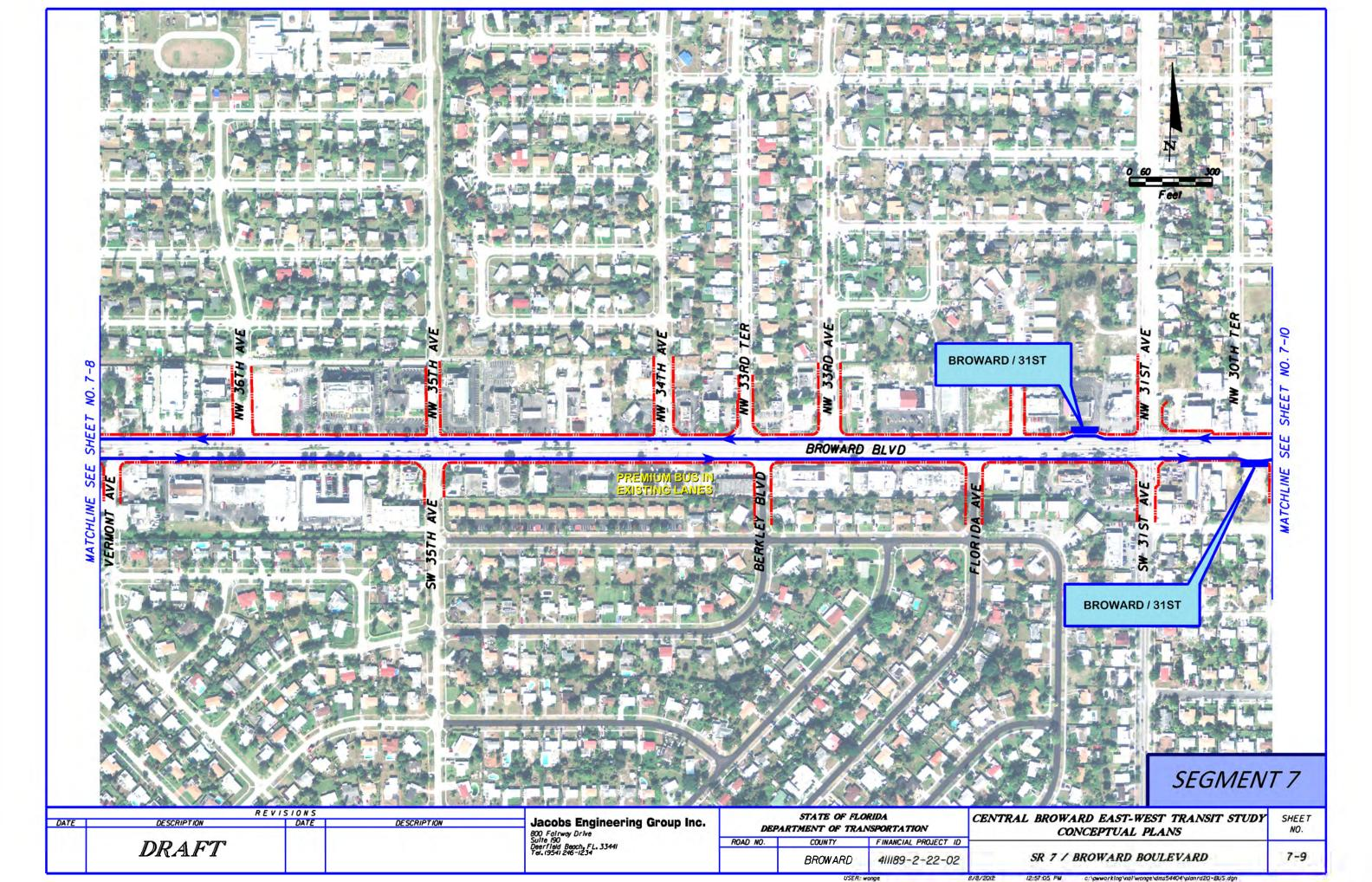


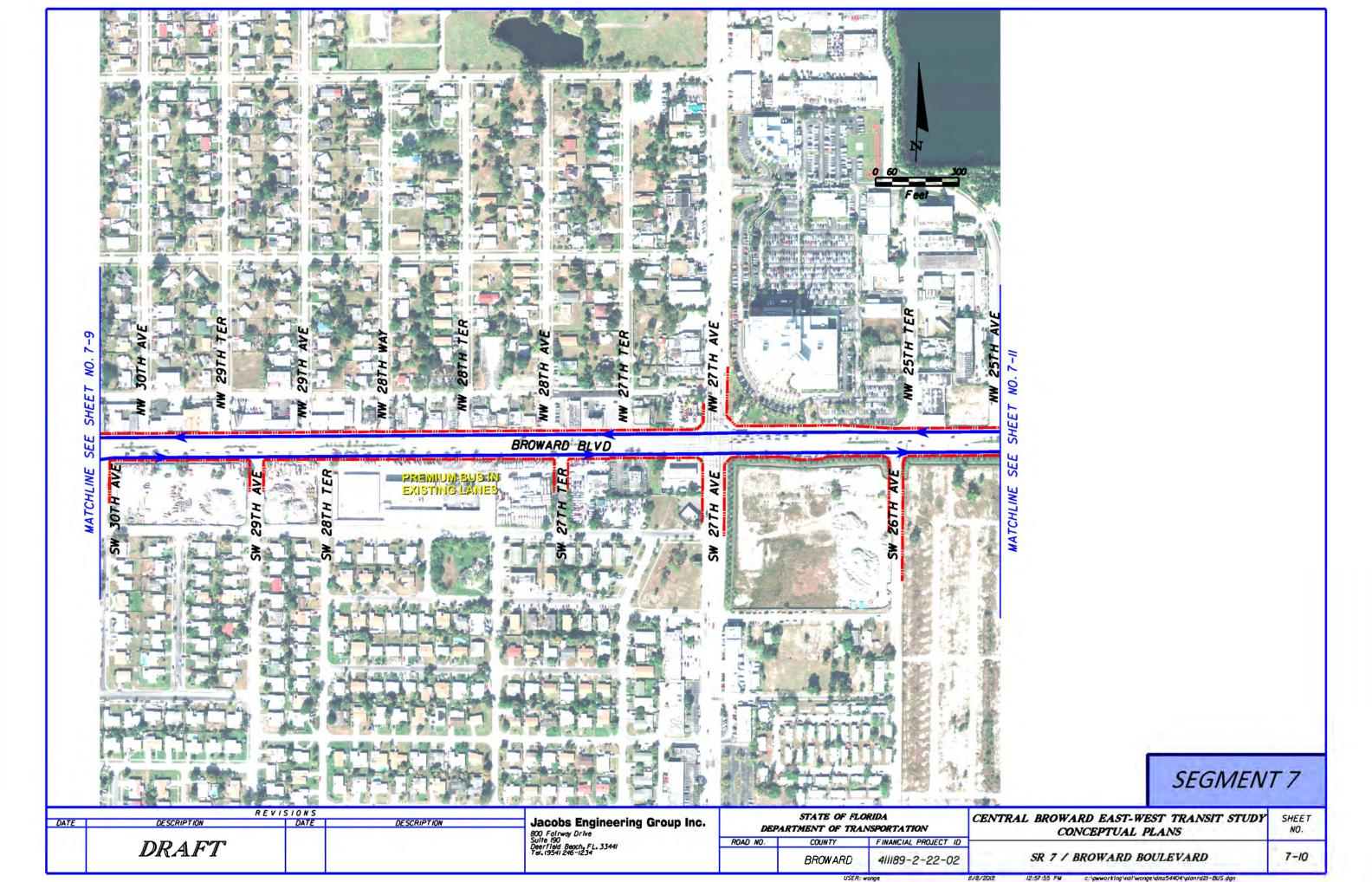


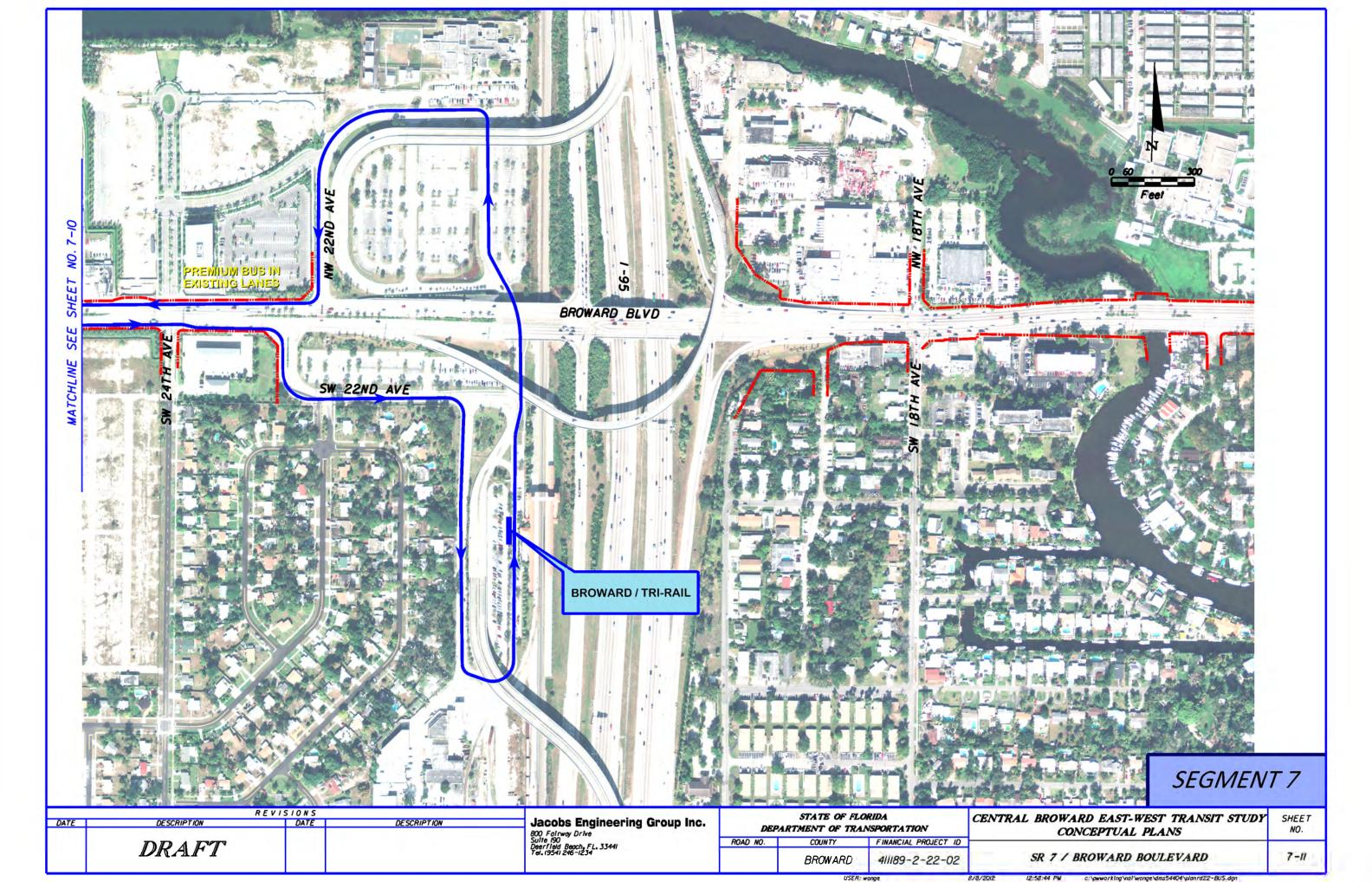


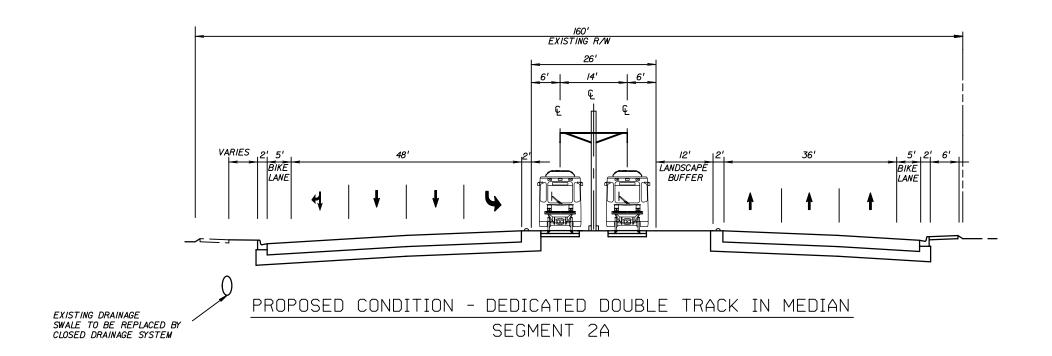


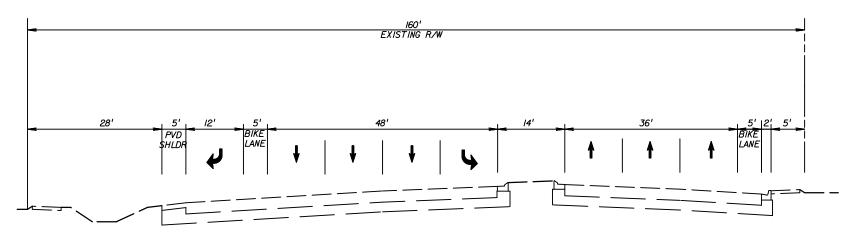








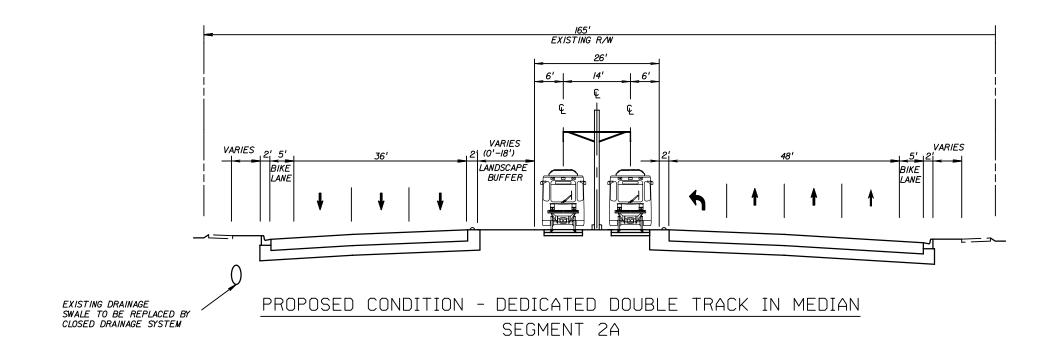


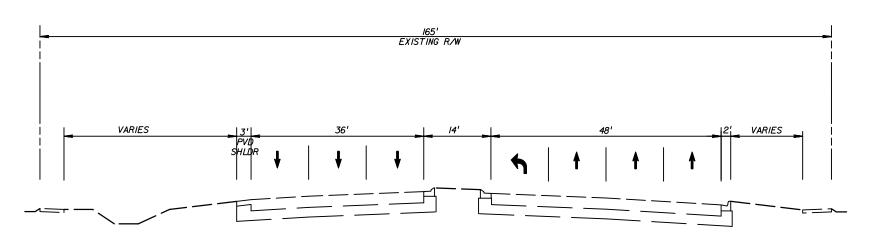


EXISTING CONDITION

UNIVERSITY DRIVE - SW 23RD STREET TO SW 30TH STREET (LOOKING SOUTH)

DESCRIPTION DEPARTMENT OF TRANSPORTATION ROAD NO. COUNTY FINANCIAL PROJECT ID DRAFT ENVIRONMENTAL IMPACT STATE TYPICAL SECTIONS		REV	SIONS			STATE OF FLO	RIDA	
TYDICAL SECTIONS	ATE	DESCRIPTION	DATE	DESCRIPTION	DEP			CENTRAL BROWARD EAST-WEST TRANSI
RROWARD 411189-2-22-02 TYPICAL SECTIONS					ROAD NO.	COUNTY	FINANCIAL PROJECT ID	DRAFT ENVIRONMENTAL IMPACT STATEME
BNOWAND 411103 Z ZZ 0Z						BROWARD	411189-2-22-02	TYPICAL SECTIONS

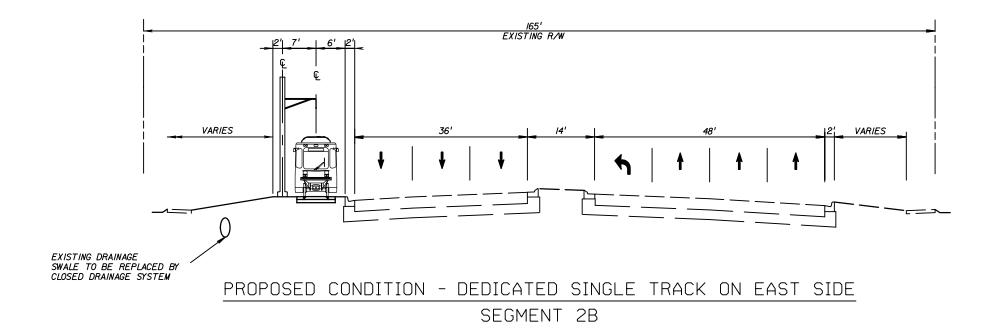




EXISTING CONDITION

UNIVERSITY DRIVE - SW 30TH STREET TO GRIFFIN ROAD (LOOKING SOUTH)

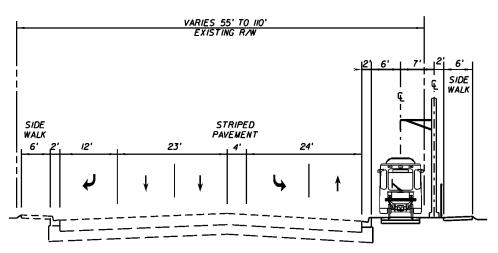
TE DESCRIPTION DATE DESCRIPTION	DEI	STATE OF FLO PARTMENT OF TRA	- -	
		244(22/44A) O2 23(34)	NSPORTATION	CENTRAL BROWARD EAST-WEST TRANSIT
	ROAD NO.	COUNTY	FINANCIAL PROJECT ID	DRAFT ENVIRONMENTAL IMPACT STATEME
		BROWARD	411189-2-22-02	TYPICAL SECTIONS



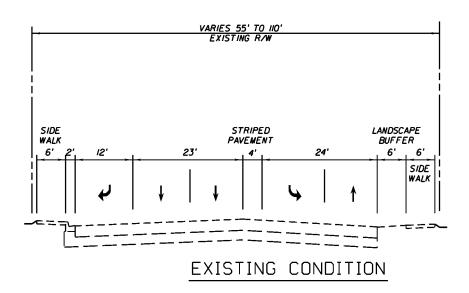
UNIVERSITY DRIVE - SW 30TH STREET TO GRIFFIN ROAD (LOOKING SOUTH)

CENTRAL BROWARD EAST-WEST TRANSIT DRAFT ENVIRONMENTAL IMPACT STATEMENT TYPICAL SECTIONS SHEET NO:

T-3

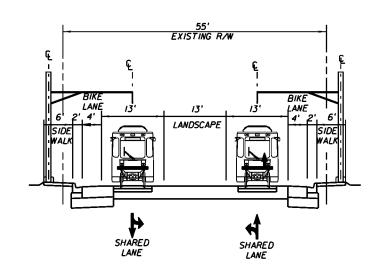


PROPOSED CONDITION - DEDICATED SINGLE TRACK ON SOUTH SIDE SEGMENT 2B



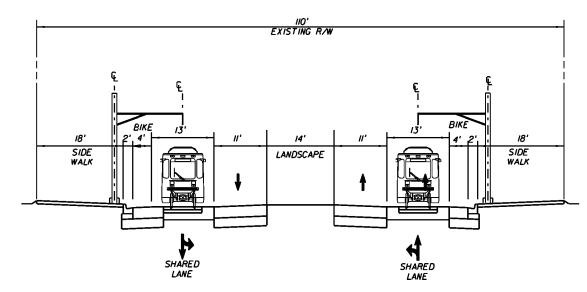
NOVA DR - DAVIE RD TO UNIVERSITY DR (LOOKING EAST)

NOTE: EXISTING ROADWAY CONFIGURATION ON NOVA DR VARIES SIGNIFICANTLY BETWEEN DAVIE RD AND UNIVERSITY DR. THERE ARE PROPOSED IMPROVEMENTS TO NOVA DR THAT WILL NEED TO BE COORDINATED WITH THE PROPOSED TRANSIT ALIGNMENT AS BOTH PROJECTS PROGRESS.



PROPOSED CONDITION - SHARED TRACK
BETWEEN 75TH AND COLLEGE AVE

SEGMENT 2C



PROPOSED CONDITION - SHARED TRACK
BETWEEN COLLEGE AVE AND DAVIE RD

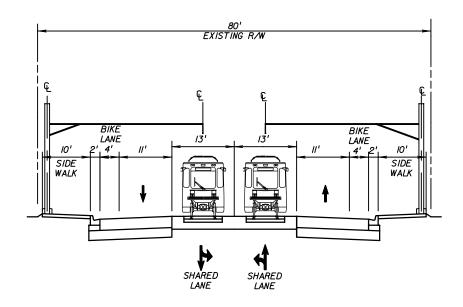
SEGMENT 2C

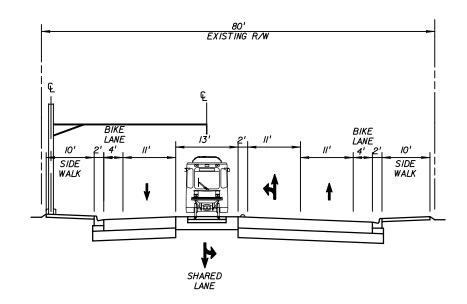
SHEET

NO.

T-4

	ORIDA	STATE OF FLO		VISIONS	•	
CENTRAL BROWARD EAST-WEST TRA		PARTMENT OF TRAN	DESCRIPTION	DATE	DESCRIPTION	DATE
DRAFT ENVIRONMENTAL IMPACT STAT	FINANCIAL PROJECT ID	COUNTY				
TYPICAL SECTIONS	411189-2-22-02	BROWARD				

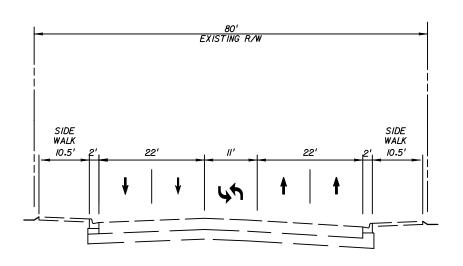




PROPOSED CONDITION - SHARED DOUBLE TRACK IN INSIDE LANES

SEGMENT 2C

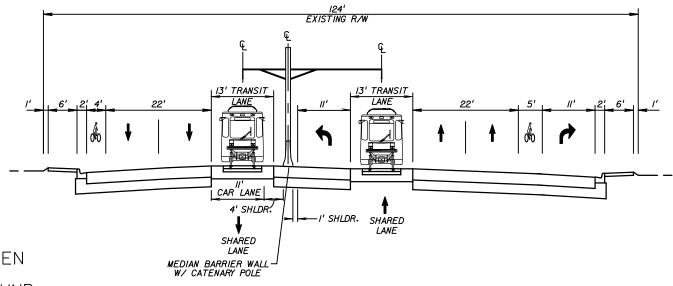
PROPOSED CONDITION - SHARED SINGLE TRACK IN INSIDE SOUTHBOUND LANE SEGMENT 2B



EXISTING CONDITION

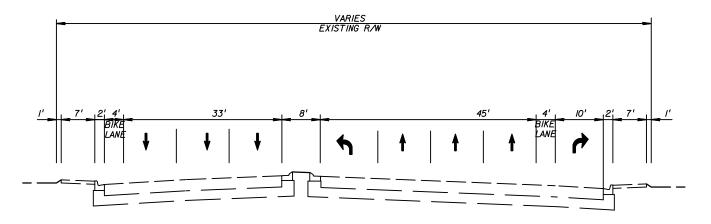
DAVIE ROAD - NOVA DRIVE TO GRIFFIN ROAD (LOOKING SOUTH)

DESCRIPTION DEPARTMENT OF TRANSPORTATION ROAD NO. COUNTY FINANCIAL PROJECT ID TYPICAL SECTIONS TYPICAL SECTIONS	REVISIONS		STATE OF FLOI	RIDA	
TYDICAL SECTIONS	DATE DESCRIPTION	DE		-	CENTRAL BROWARD EAST-WEST TRANSI
DROWARD AUGO 2 22 02 TYPICAL SECTIONS		ROAD NO.	. COUNTY	FINANCIAL PROJECT ID	DRAFT ENVIRONMENTAL IMPACT STATEME
			BROWARD	411189-2-22-02	TYPICAL SECTIONS



NOTE: FOR SEGMENT 2B THE PROPOSED ALIGNMENT IS A SINGLE TRACK BETWEEN UNIVERSITY DRIVE AND DAVIE ROAD. IN THE TYPICAL SECTION THE WESTBOUND TRANSITWAY WOULD REMAIN. THE EASTBOUND DIRECTION WOULD BE VEHICULAR TRAFFIC ONLY.

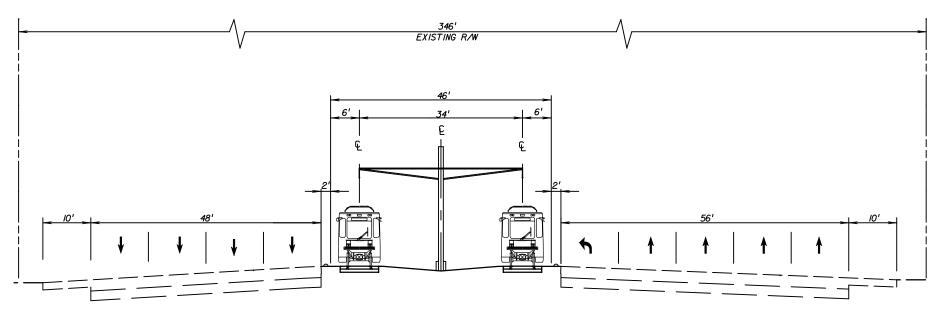
PROPOSED CONDITION - SHARED LANES
SEGMENTS 2A, 2B, 2C, 3, 4



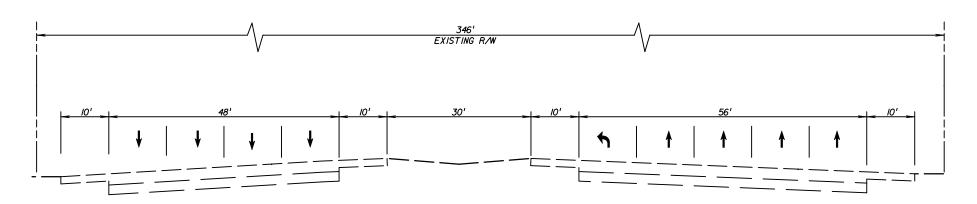
EXISTING CONDITION

GRIFFIN ROAD - UNIVERSITY DRIVE TO S FEDERAL HIGHWAY (LOOKING EAST)

	REVISIONS				STATE OF FLOR	RIDA	
DESCRIPTION	DATE	DESCRIPTION		DEPA	ARTMENT OF TRAN	SPORTATION	CENTRAL BROWARD EAST-WEST TRANSIT
			ROAD	AD NO.	COUNTY	FINANCIAL PROJECT ID	DRAFT ENVIRONMENTAL IMPACT STATEMEN
					BROWARD	411189-2-22-02	TYPICAL SECTIONS
					powellma		7/II/20I2 6:15:05 PM c:\pwworking\nai\powellma\dms54363\TYPRD0I.dgn



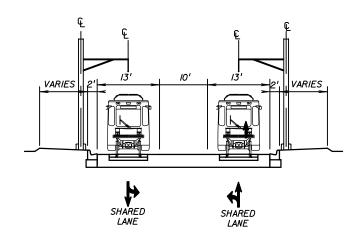
PROPOSED CONDITION SEGMENT 5A



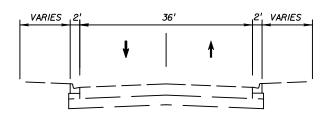
EXISTING CONDITION

S FEDERAL HIGHWAY

DRAFT BROWARD 411189-2-22-02 BROWARD AND ALL SECTIONS T-7	DATE	DESCRIPTION	S I O N S DATE	DESCRIPTION	Jacobs Engineering Group Inc.		STATE OF FLO PARTMENT OF TRAN	NSPORTATION	CENTRAL BROWARD EAST-WEST TRANSIT DRAFT ENVIRONMENTAL IMPACT STATEMENT	SHEET NO.
		DRAFT			Suite 1931 Deerfield Beach, FL. 33441 Tel. (954) 246–1234	ROAD NO.	COUNTY BROWARD	FINANCIAL PROJECT ID 411189-2-22-02		T-7



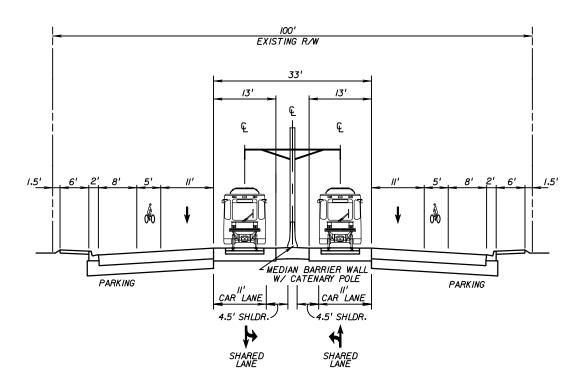
PROPOSED CONDITION - SHARED DOUBLE TRACK SEGMENT 2B



EXISTING CONDITION

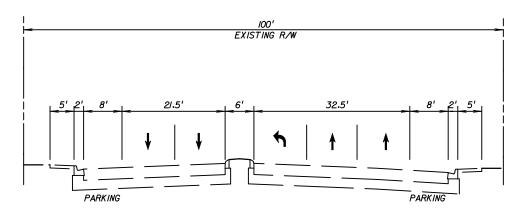
PERIMETER ROAD (LOOKING NORTH)

ROAD NO. COUNTY FINANCIAL PROJECT ID DRAFT ENVIRONMENTAL IMPACT STATEMENT BROWARD 411189-2-22-02 TYPICAL SECTIONS	DATE	R DESCRIPTION	EVISIONS DATE	DESCRIPTION		DEP.	STATE OF FLOI ARTMENT OF TRAN	SPORTATION	CENTRAL BROWARD EAST-WEST TRANSIT	SHE: NO
BROWARD 411189-2-22-02 TYPICAL SECTIONS	1 1				F	ROAD NO.	COUNTY	FINANCIAL PROJECT ID	DRAFT ENVIRONMENTAL IMPACT STATEMENT	
							BROWARD	411189-2-22-02	TYPICAL SECTIONS	T-8



PROPOSED CONDITION - SHARED DOUBLE TRACK IN INSIDE LANES

SEGMENT 5A

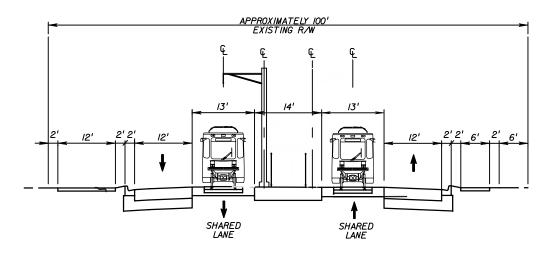


EXISTING CONDITION

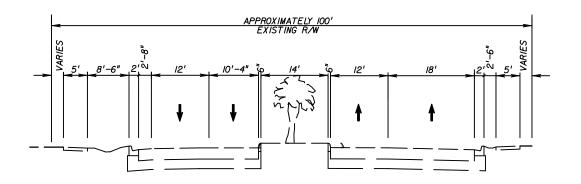
S ANDREWS AVENUE - SOUTH OF 20TH STREET (LOOKING NORTH)

DATE	R E V I DESCRIPTION	S I O N S DATE	DESCRIPTION	Jacobs Engineering Group Inc.		STATE OF FLO PARTMENT OF TRAI	ISPORTATION	CENTRAL BROWARD EAST-WEST TRANSIT	SHEET NO.
	DRAFT			Surre 190 Deerfield Beach, FL. 33441 Tel. (954) 246–1234	ROAD NO.	COUNTY BROWARD	FINANCIAL PROJECT ID 411189-2-22-02	DRAFT ENVIRONMENTAL IMPACT STATEMENT TYPICAL SECTIONS	T-9

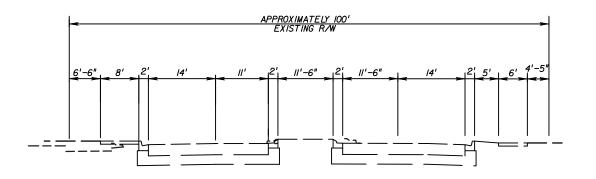
ma 7/11/2012 6:18:41 PM c:\pwworking\nai\powellma\dms54363\TYPRD01.dgn



PROPOSED SW 4TH AVENUE SEGMENT 5B

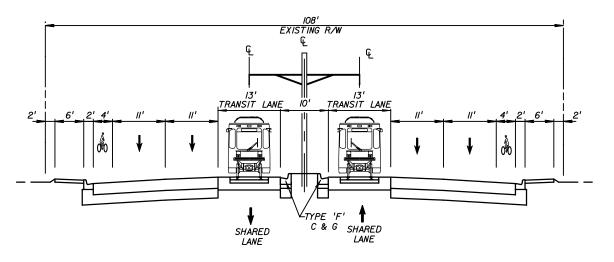


EXISTING SW 4TH AVENUE (NORTH OF SR 84)

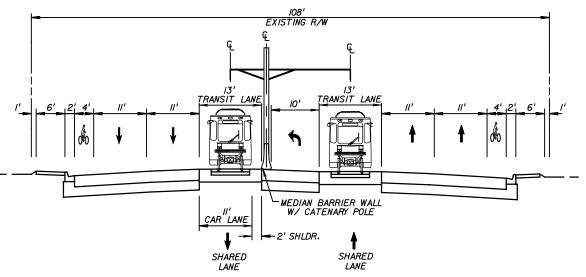


EXISTING SW 4TH AVENUE (SOUTH OF SR 84)

R E V	ISIONS				STATE OF FLO	RIDA		Т
DESCRIPTION	DATE	DESCRIPTION		DEP.	ARTMENT OF TRAN	=	CENTRAL BROWARD EAST-WEST TRANSIT	
			RO	ROAD NO.	COUNTY	FINANCIAL PROJECT ID	DRAFT ENVIRONMENTAL IMPACT STATEMENT	\vdash
					BROWARD	411189-2-22-02	TYPICAL SECTIONS	
					pow ellma		7/II/20I2 6:20:29 PM c:\pwworking\nai\powellma\dms54363\TYPRD0I.dgn	

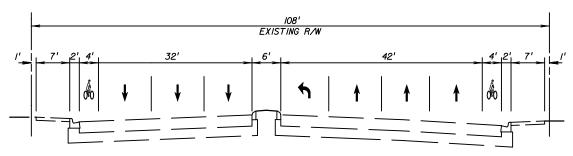


PROPOSED CONDITION - SHARED DOUBLE TRACK IN INSIDE LANES
SEGMENT 6A



PROPOSED CONDITION - SHARED DOUBLE TRACK IN INSIDE LANES (W/LEFT TURN LANE)

SEGMENT 6A



EXISTING CONDITION

BROWARD BLVD - EAST OF SW 14TH AVE (LOOKING WEST)

DATE	DESCRIPTION	VISIONS DATE	DESCRIPTION	Jacobs Engineering Group Inc.		STATE OF FLO PARTMENT OF TRAI	ISPORTATION	CENTRAL BROWARD EAST-WEST TRANSIT	SHEET NO.
	DRAFT			Surie 139 Deerfield Beach, FL. 3344l Tel. (954) 246–1234	ROAD NO.	COUNTY BROWARD	FINANCIAL PROJECT ID 411189-2-22-02	DRAFT ENVIRONMENTAL IMPACT STATEMENT TYPICAL SECTIONS	T-II