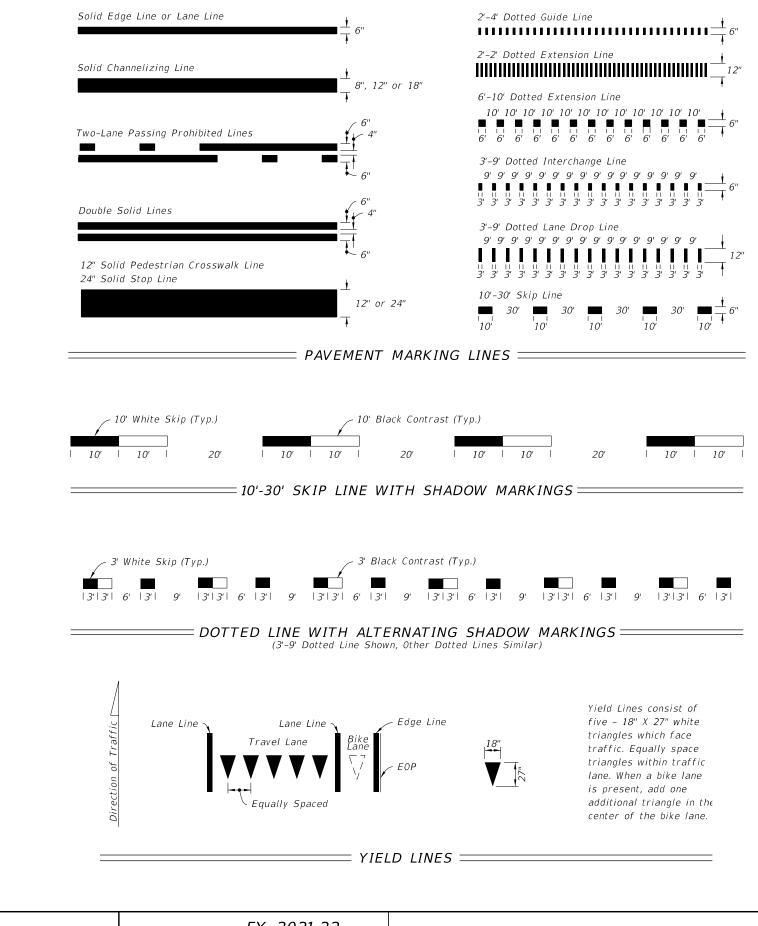


711-001 1 of 14



11:53:37 AM

LAST REVISION 02/05/21

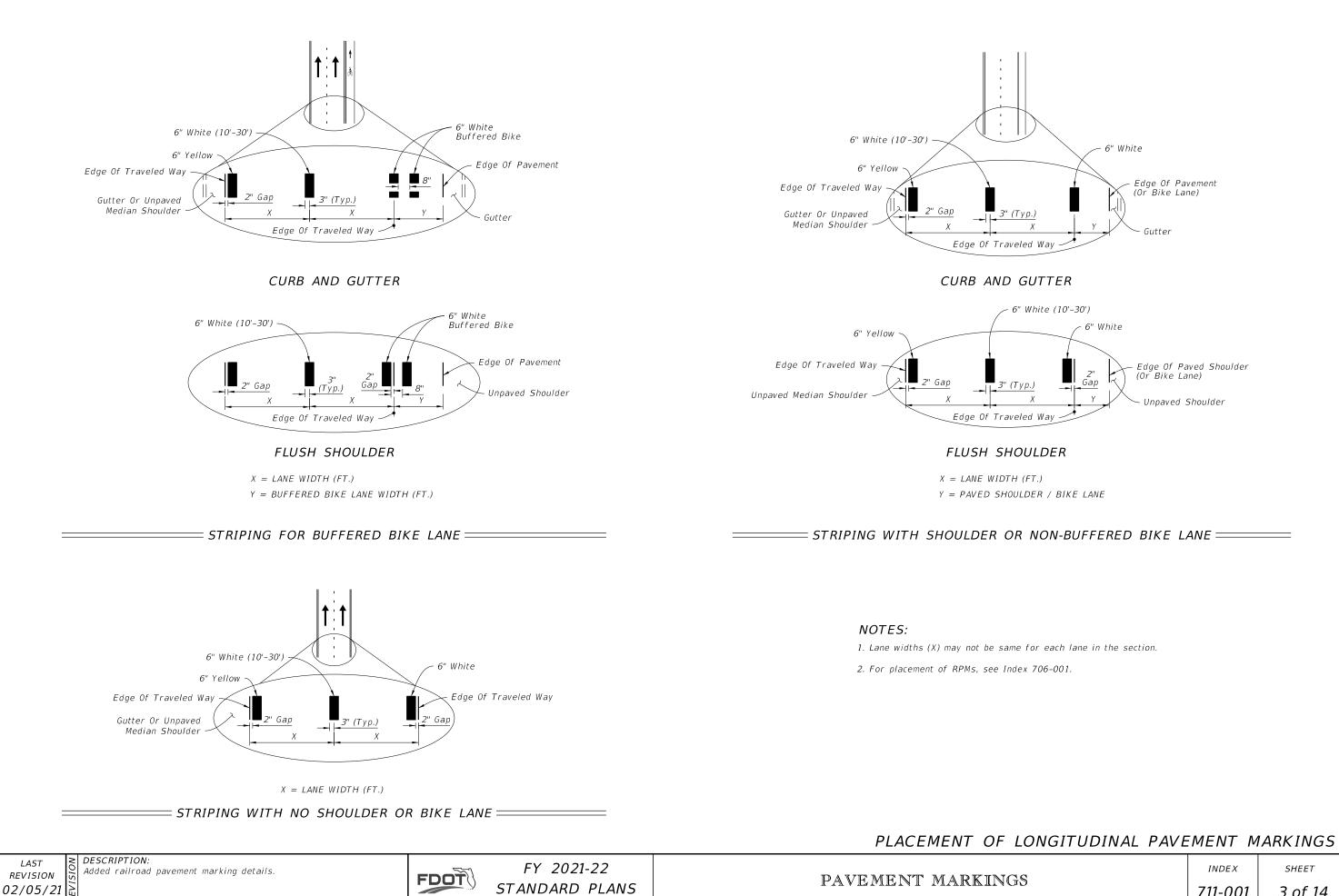
Added railroad pavement marking details.

FY 2021-22 STANDARD PLANS

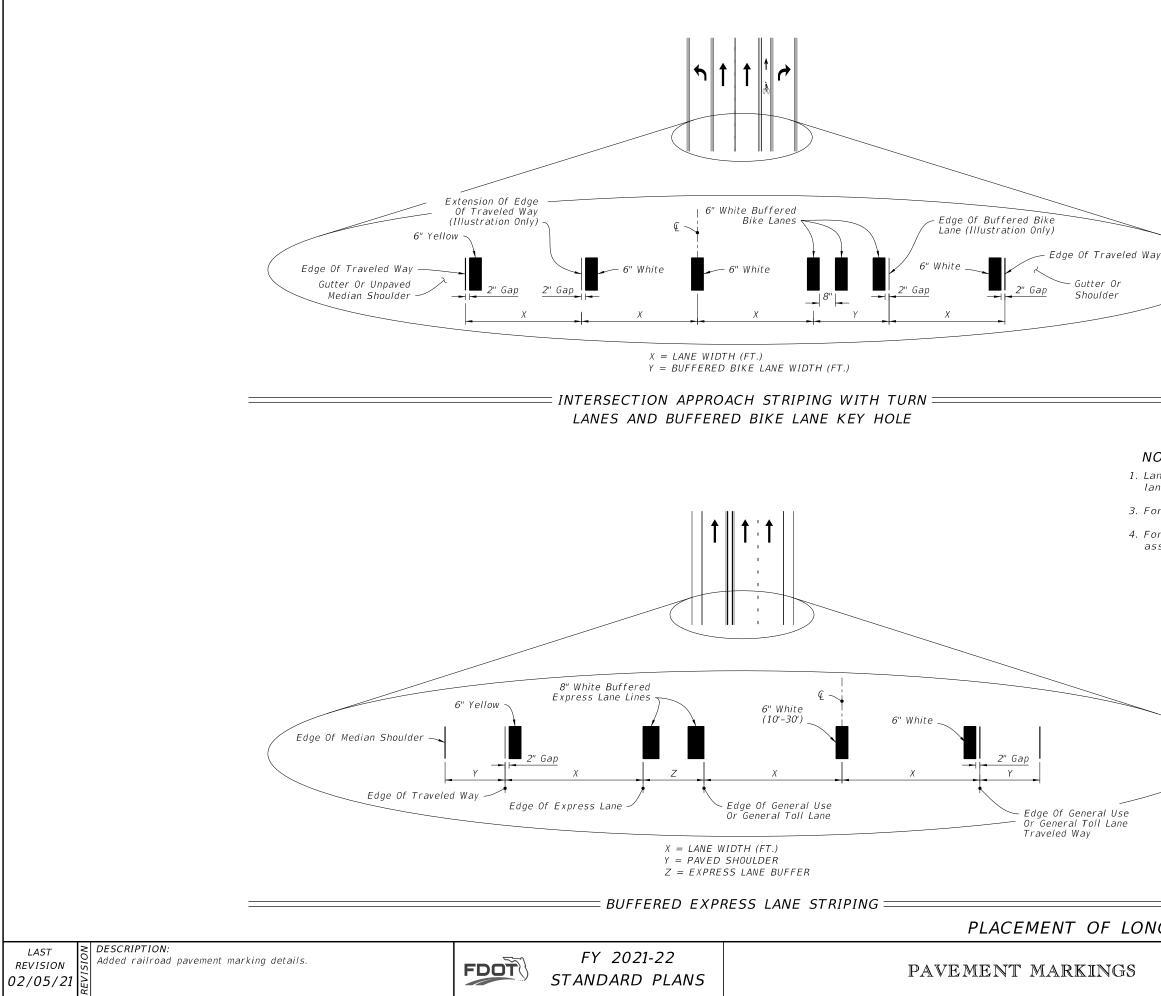
FDOT

PAVEMENT MARKINGS

INDEX	SHEET
711-001	2 of 14



INDEX	SHEET
711-001	3 of 14



ay		
)	
_		

NOTES:

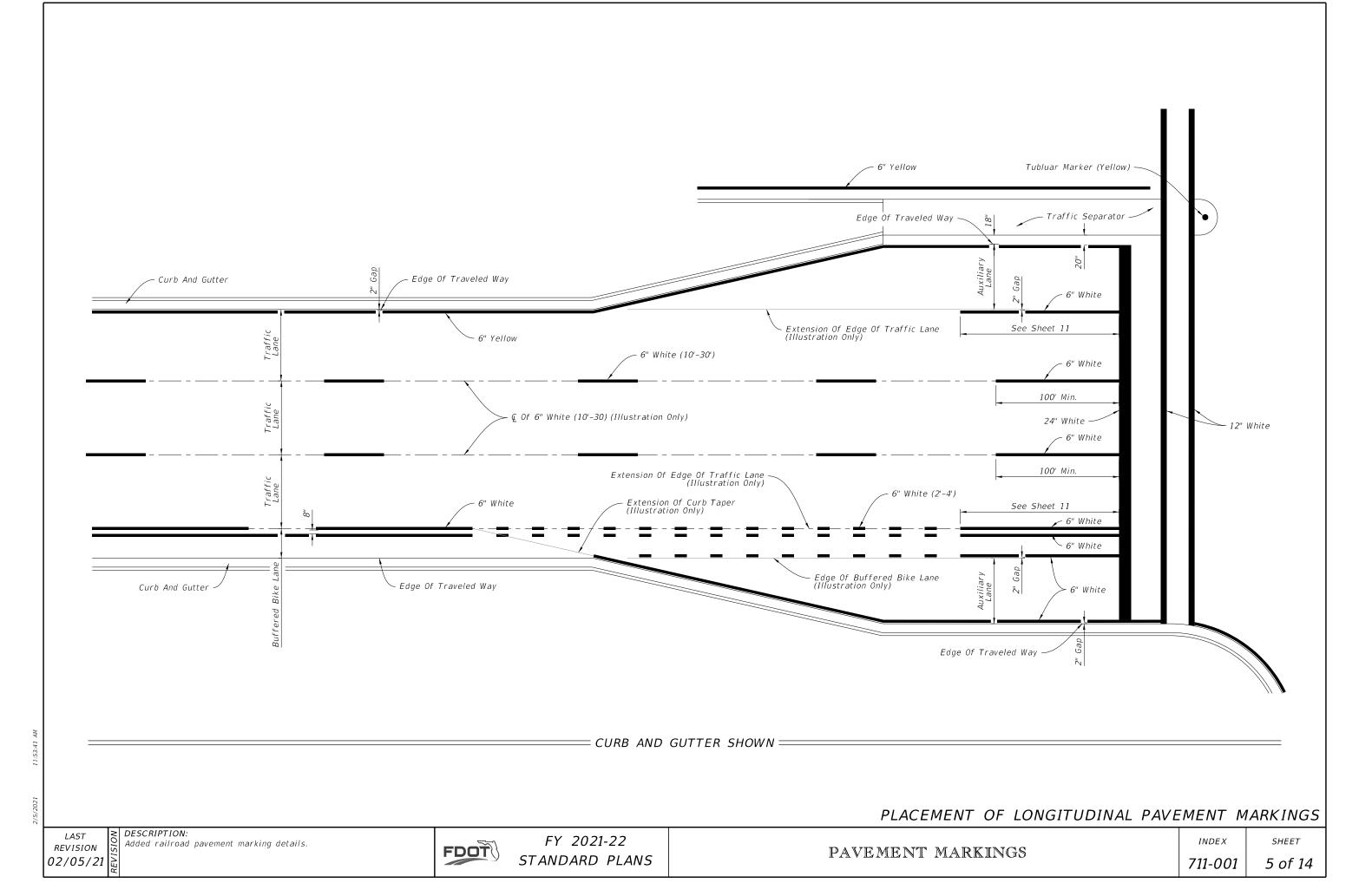
1. Lane widths (X) may not be same for each lane in the section.

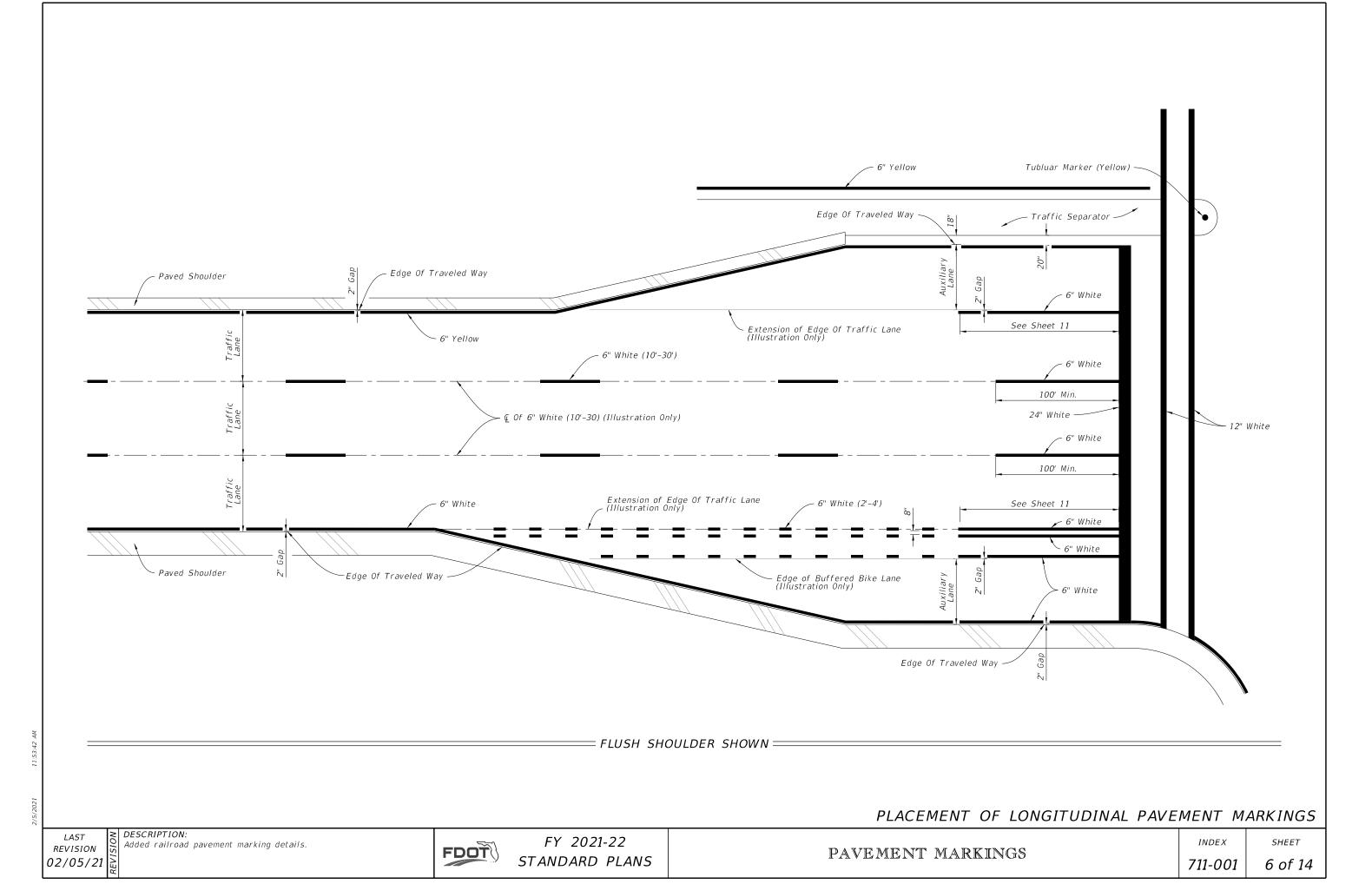
3. For placement of RPMs, see Index 706-001.

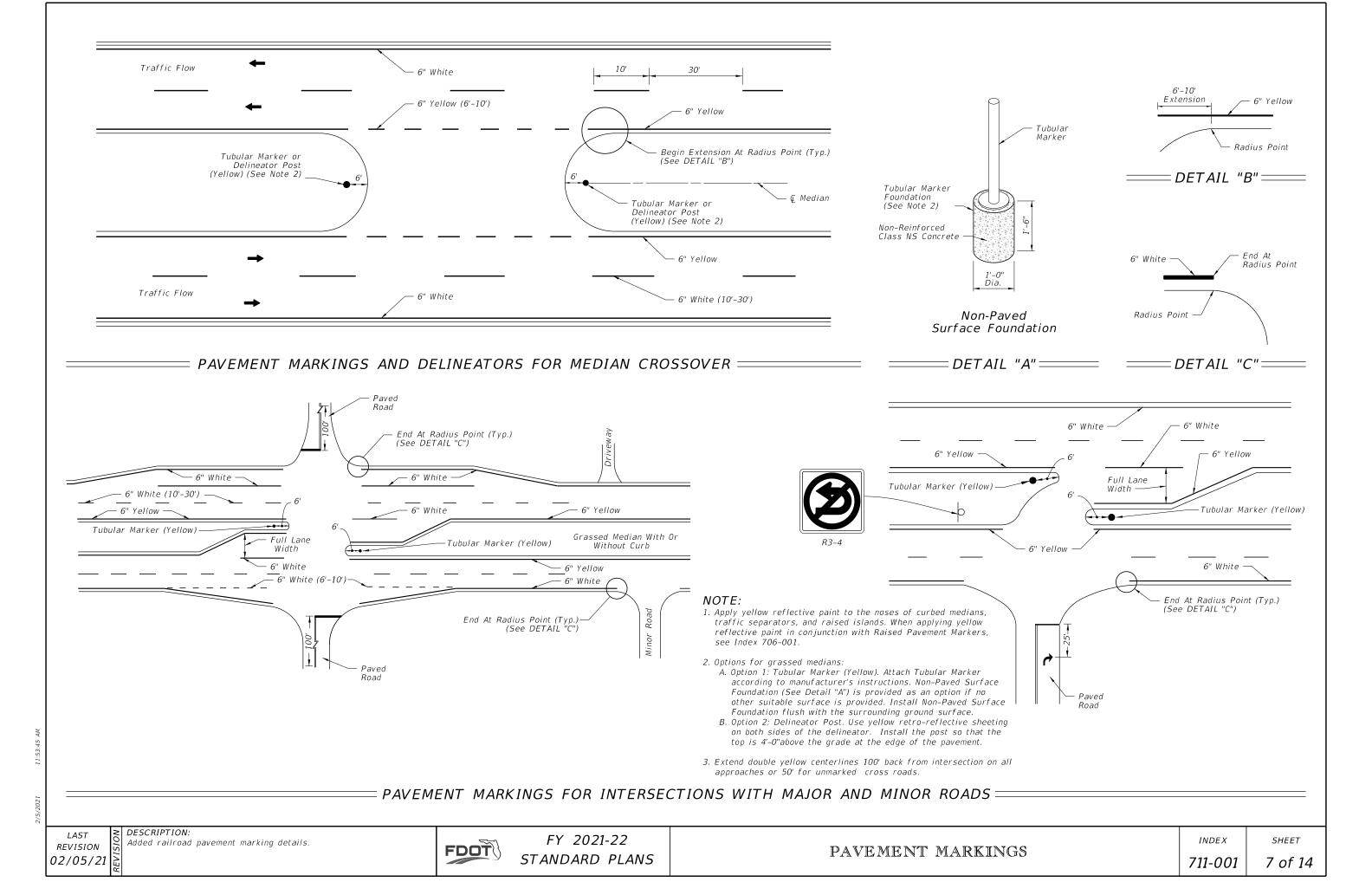
4. For placement of Express Lane markers and associated RPMs, see the Plans.

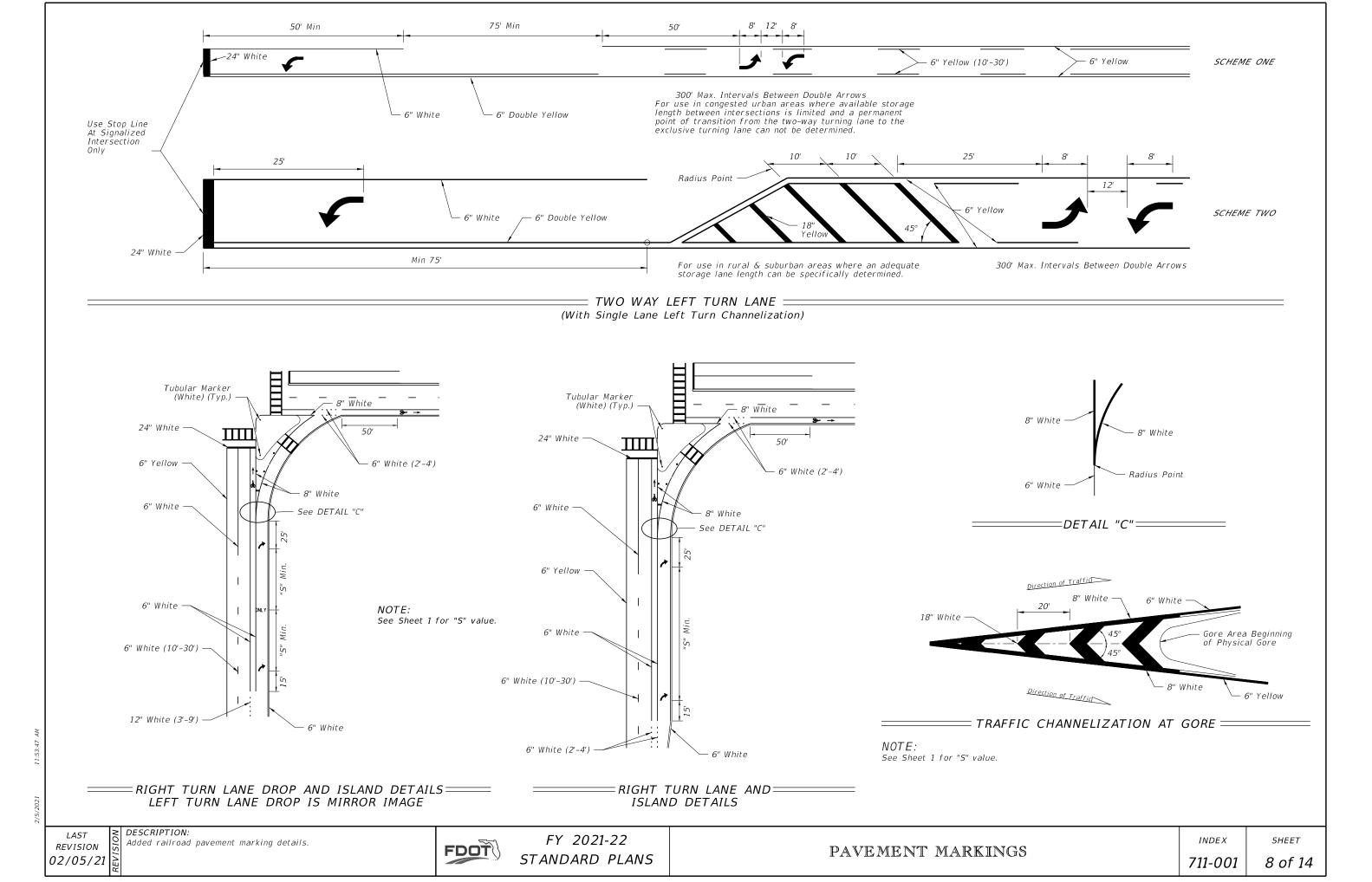
NGITUDINAL	PAVEMENT	MARKINGS

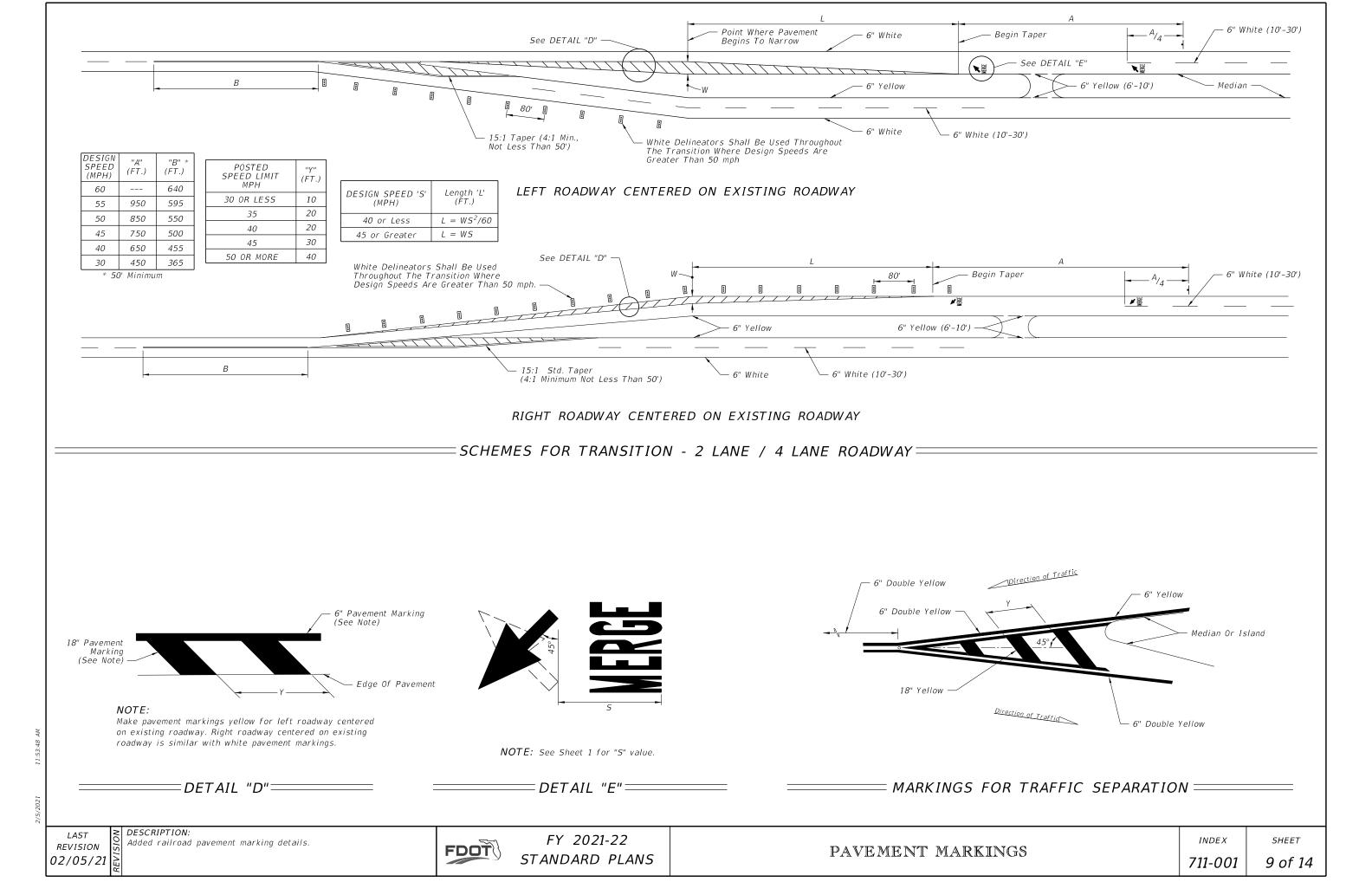
INDEX	SHEET
711-001	4 of 14

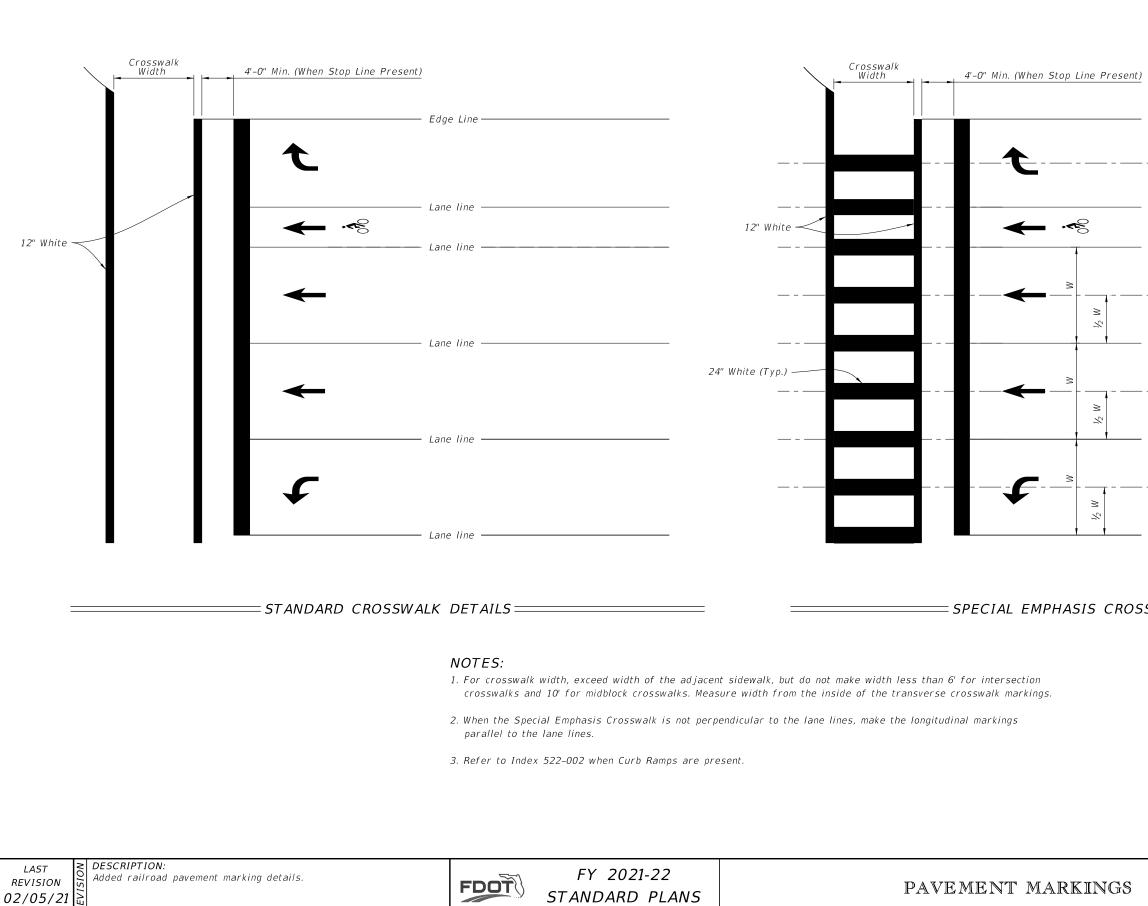




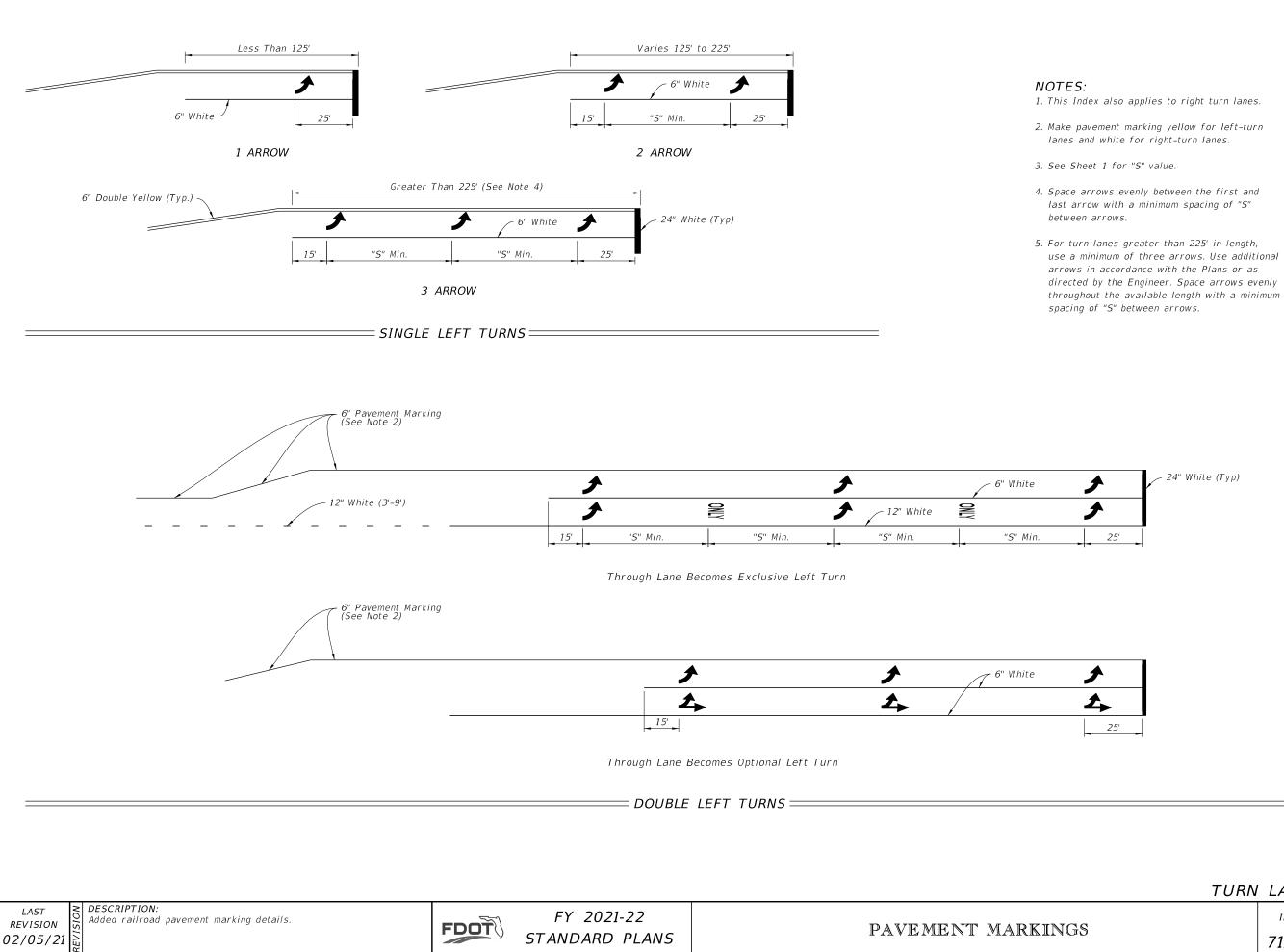




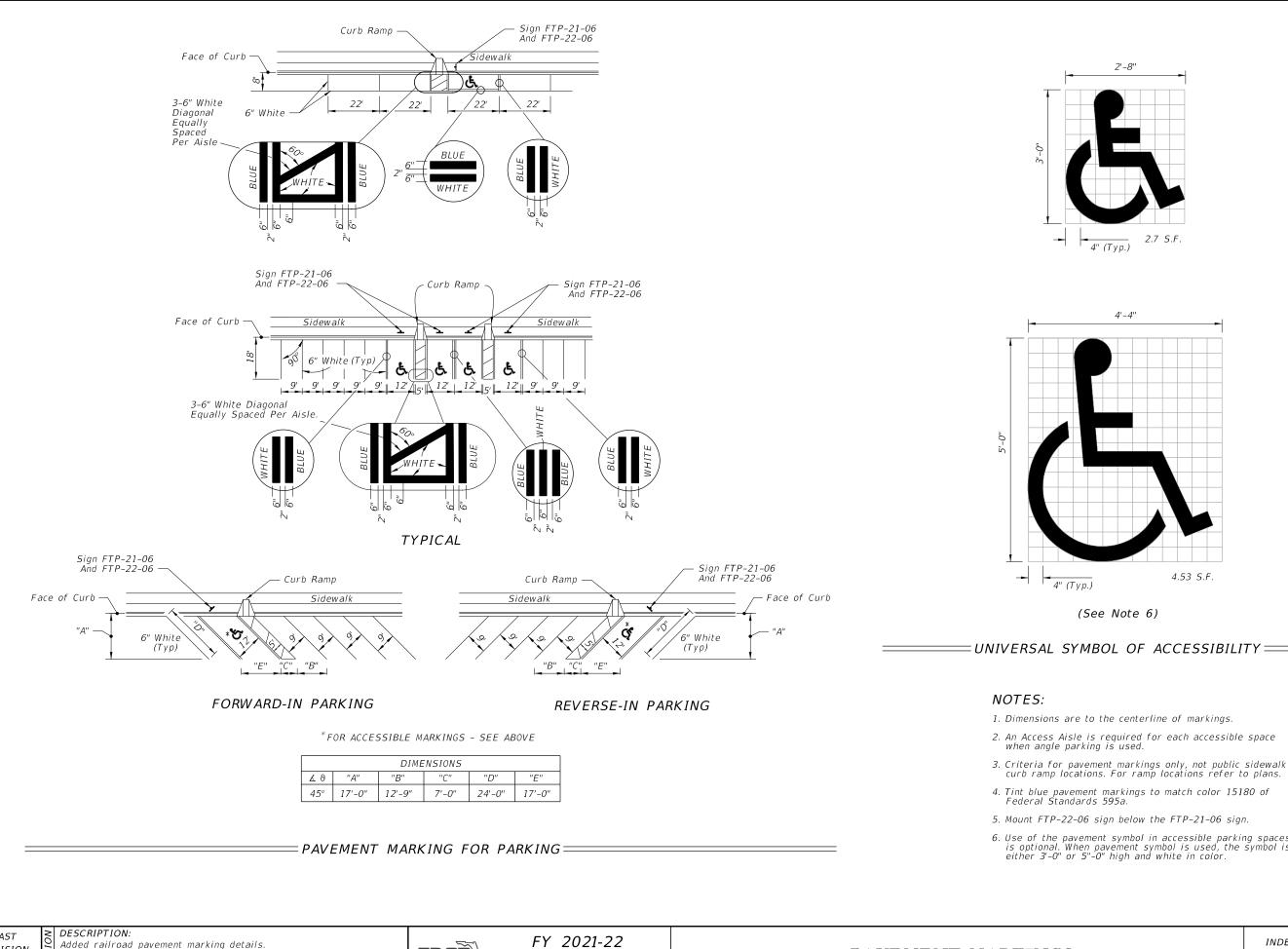




Edge Line			-
			-
Lane line ————			-
Lane line ————			-
			-
Lane line ———			-
			-
Lane line ———			_
			_
	Longitudinal Ma		
Lane line ———			-
SWALK DETAI	LS		
		INDEX	SHEET
		711-001	10 of 14



TURN	LANE M	IARKINGS
	INDEX	SHEET
	711-001	11 of 14



LAST REVISION 02/05/21

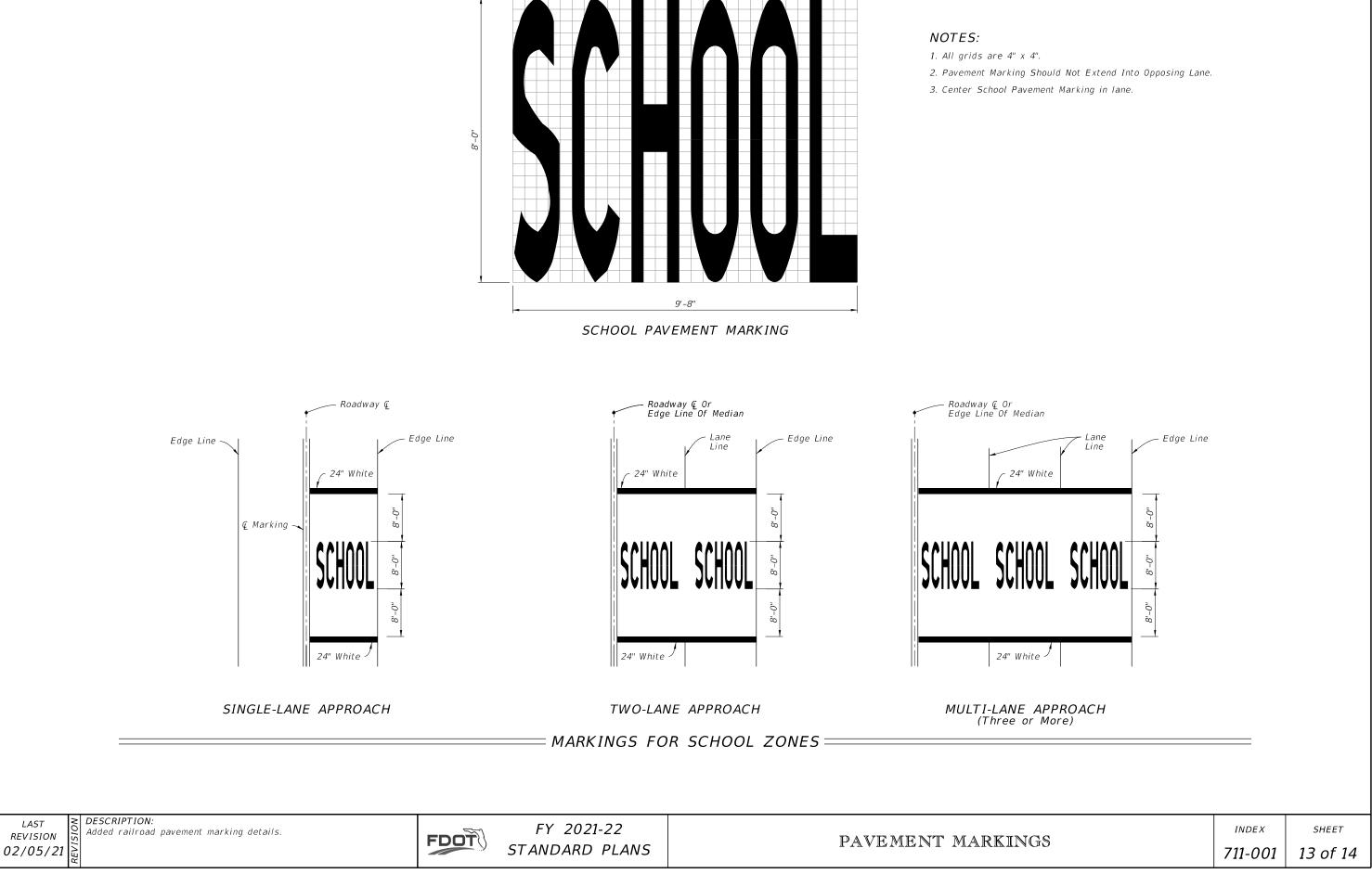
Added railroad pavement marking details.

FDOT

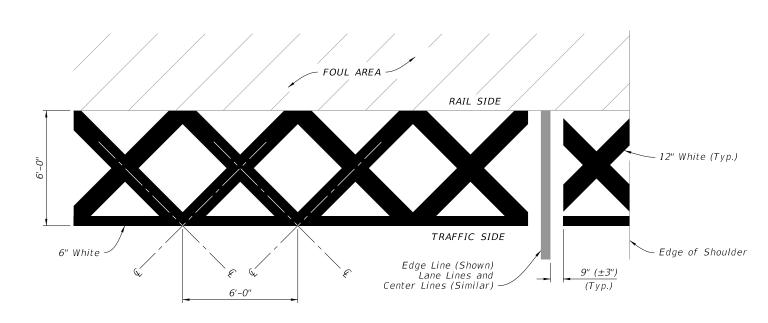
STANDARD PLANS

PAVEMENT MARKINGS

	711-001	12 of 14
	INDEX	SHEET
ment symbol in accessible parking spaces n pavement symbol is used, the symbol is "-0" high and white in color.		
i sign below the FTP-21-06 sign.		
ent markings to match color 151 ds 595a.	80 of	
ement markings only, not public ons. For ramp locations refer t	sidewalk o plans.	
is required for each accessible ing is used.	space	
to the centerline of markings.		

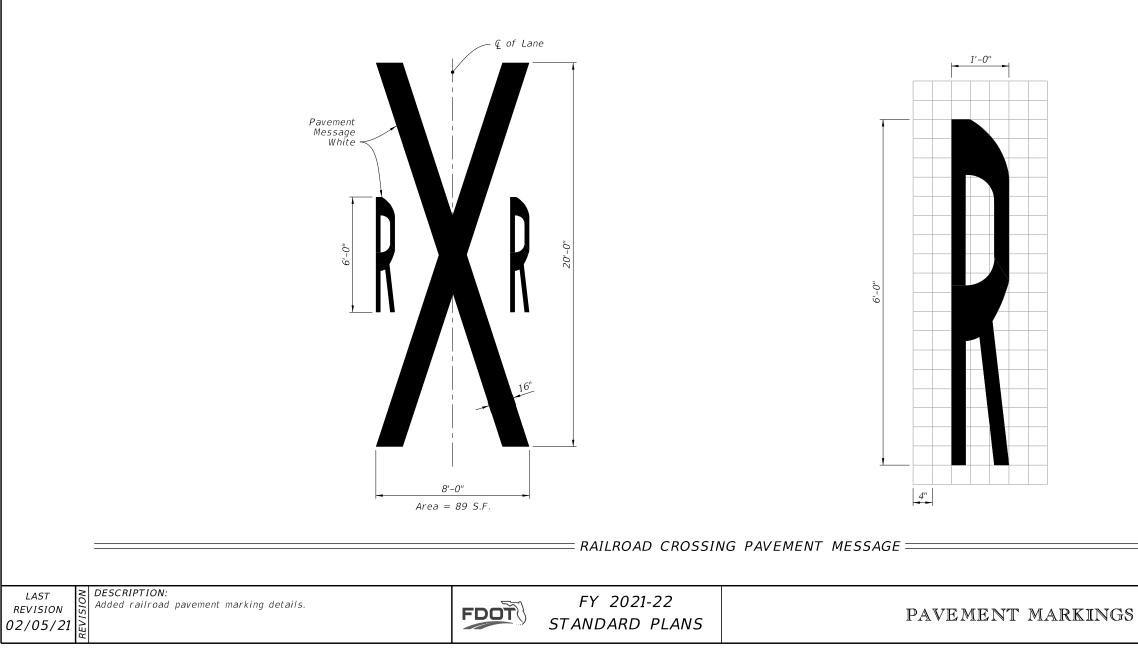


33 S.F.





= RAILROAD DYNAMIC ENVELOPE (RDE) PAVEMENT MARKING DETAIL =



INDEX	SHEET
711-001	14 of 14