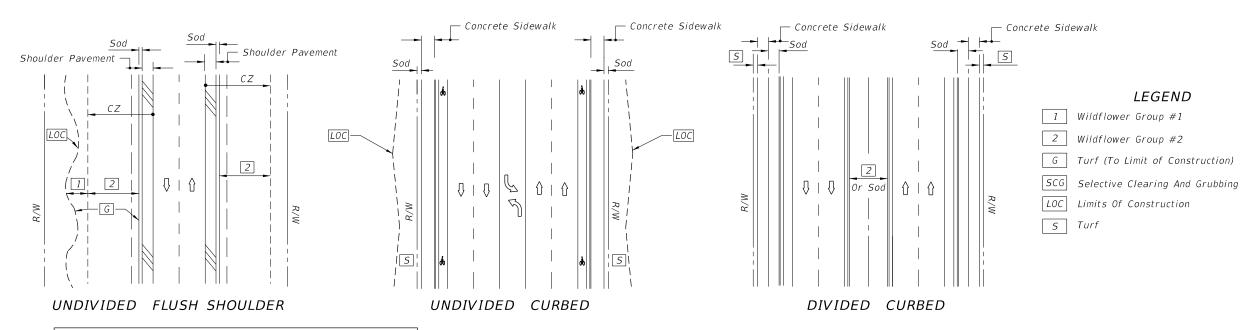


DIVIDED NARROW MEDIAN WITH OR WITHOUT CURBED MEDIAN

DIVIDED WIDE MEDIAN WITH OR WITHOUT CURBED MEDIAN



WILDFLOWER SEEDING RATES								
Common Name (Botanical Name)	lbs/ac							
#1 Group								
Black-Eyed Susan (Rudbeckia hirta)	2							
Lance-Leaf Tickseed (Coreopsis lanceolata)	10							
Goldenmane Tickseed (Coreopsis basalis)	10							
Leavenworth's Tickseed (Coreopsis leavenworthii)	10							
Fire Wheel (Gaillardia pulchella)	10							
Softhair Coneflower (Rudbeckia mollis)	2							
Crimson Clover (Trifolium incarnatum)	15							
#2 Group								
Annual Phlox (Phlox drummondii)	10							
Moss Verbena (Verbena tenuisecta)	6							
Leavenworth's Tickseed (Coreopsis leavenworthii)								
Fire Wheel (Gaillardia pulchella)	10							
Crimson Clover (Trifolium incarnatum)	15							
Note: Wildflower seeding rates are for restoring impacted wildflower areas.								

GENERAL NOTES

- 1. All turf establishment shall be performed meeting the requirements of Specification 570.
- 2. Activities such as clearing, grading, and excavating that will disturb one or more acres of land require coverage under the Generic Permit for Stormwater Discharge from Large and Small Construction Activities from the Florida Department of Environmental Protection, and implementation of appropriate pollution prevention measures to minimize erosion and sedimentation and properly manage stormwater.
- 3. Confirm compatibility of wildflower with Seeding Zones.



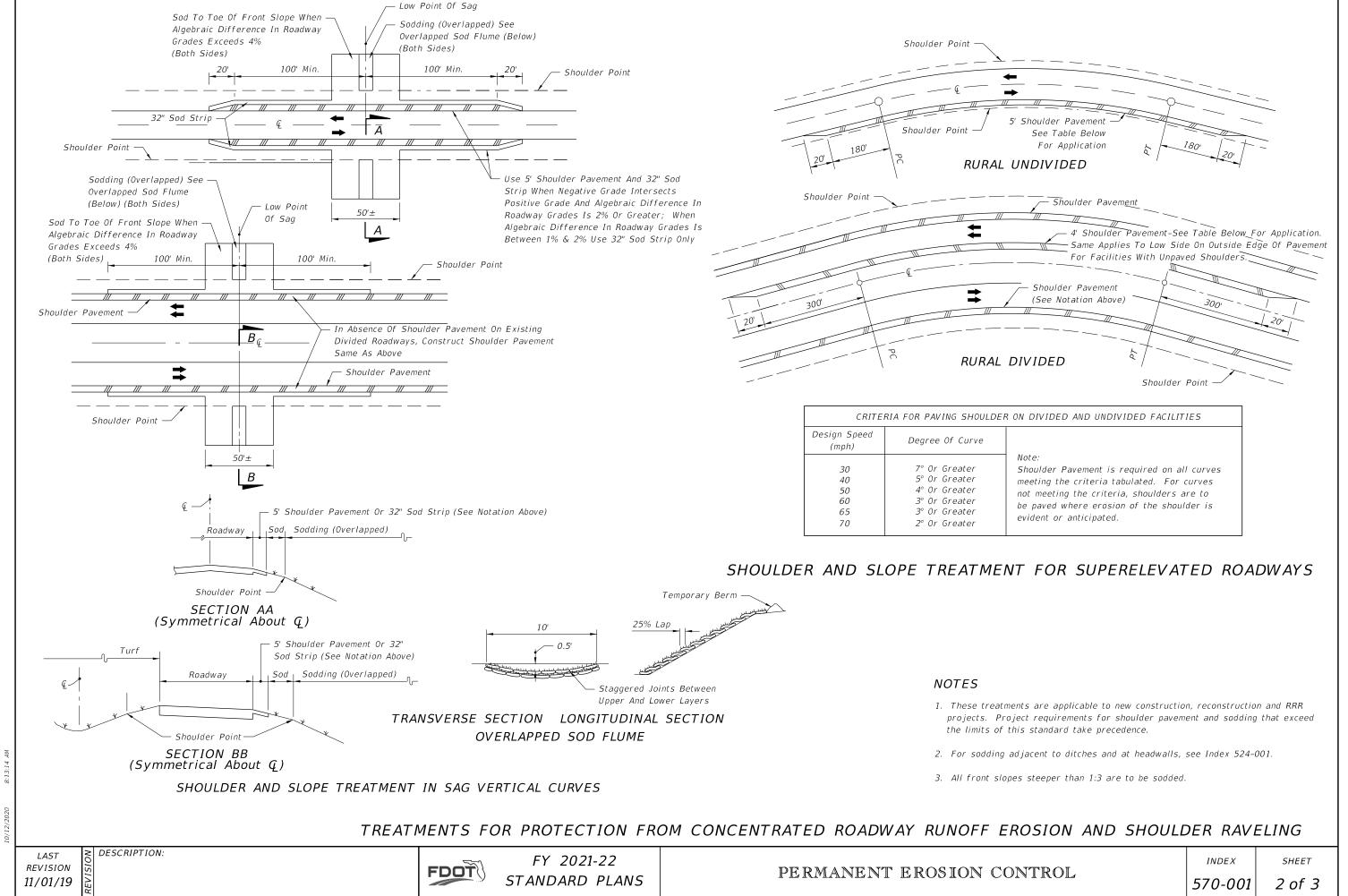


0/12/2020 8:1

LAST REVISION 11/01/19

DESCRIPTION:

FDOT



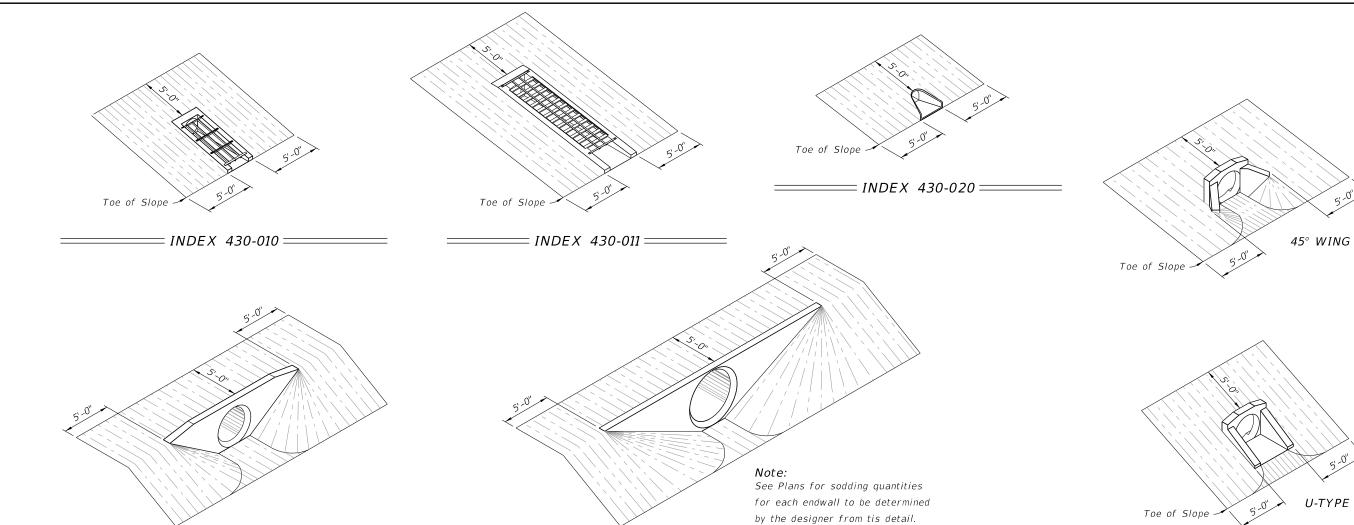


						TABLE 2: SO	י טכ	JUA	NII	IIES) (5	Y)										
	INDEX 430-010	INDEX 430-011 SLOPE				INDEX 430-020 ALL SLOPES				INDEX 430-040 SLOPE												
PIPE SIZE	1:4																					
		1:2	1:3	1:4	1:6	ALL SLOPES	1:2			1:3				1:4			1:6			1:3	1:4	1:6
			PIPE	S		PIPES					PIPES											
	1	1	1	1	1	1	1	2	3	1	2	3	1	2	3	1	2	3	1	1	1	1
12"						10													14	15	18	22
15"	15	13 (15)	16	17	23	11	19	21	24	22	26	29	26	30	33	34	38	43	15	17	20	25
18"	16	14 (16)	17	19	25	11	21	24	27	25	29	33	30	34	38	39	44	50	16	18	22	28
21"						12																
24"	19	15 (17)	19	21	28	14	26	30	34	32	37	42	38	44	50	50	58	66	19	22	26	34
27"						15																
30"	21	17 (18)	21	24	32	16	31	37	42	39	46	53	46	55	63	62	74	85	21	25	30	40
36"						18	37	44	52	46	56	65	56	67	79	76	91	107	24	29	35	47
42"						19	43	53	62	55	67	79	67	82	96	91	111	132	27	32	39	54
48"						21	50	62	73	64	79	93	78	97	115	108	133	158	30	36	44	61
54"						21	57	71	85	74	92	110	91	113	136	126	157	188				
60"						22																
66"						25																
72"						26																

== INDEX 430-031 Through 430-034 ======

≥ DESCRIPTION: REVISION 11/01/19

Toe of Slope

== INDEX 430-030 =

FY 2021-22 STANDARD PLANS SOD PLACEMENT AT PIPE/CULVERT END TREATMENTS

== INDEX 430-040 =

INDEX 570-001

SHEET 3 of 3