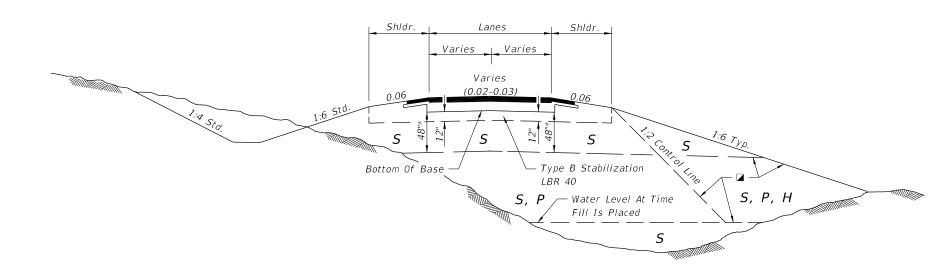
GENERAL NOTES:

- 1. Roadway dimensions are representative. Subgrade dimensions and control lines are standard. The details shown on this Index do not supersede the details shown in the Plans or Indexes 120-002 and 160-001.
- 2. Plastic (P) soils may be placed above the existing water level (at the time of construction) to within 4 feet of the proposed base. It should be placed uniformly in the lower portion of the embankment for some distance along the project rather than full depth for short distances.
- 3. High Plastic (H) soils excavated within the project limits may be used in embankment construction as indicated on this Index. High Plastic soils are not to be used for embankment construction when obtained from outside the project limits.
- 4. Select (S) soils having an average organic content of more than two and one-half (2.5) percent, or having an individual test value which exceeds four (4) percent, are not permitted in the subgrade portion of the roadbed. Select (S), Plastic (P), or High Plastic (H) soils having an average organic content of more than five (5) percent, or an organic content individual test result which exceeds seven (7) percent, are not permitted in the portion of embankment inside the control line, unless written authorization is provided by the District Geotechnical Engineer; these soils may be used for embankment construction outside the control line, unless restricted by the Plans or otherwise specified in the Plans, provided they can be compacted sufficiently to sustain a drivable surface for operational vehicles as approved by the Engineer. Determine average organic content from the test results from a minimum of three randomly selected samples from each stratum or stockpile of a particular material. Perform tests in accordance with AASHTO T 267 on the portion of a sample passing the No. 4 sieve.
- 5. Highly organic soils, composed primarily of partially decayed organic matter, often dark brown or black in color with an odor of decay, and sometimes fibrous, are designated as muck. Further, any stratum or stockpile of soil which contains pockets of highly organic material may be designated as Muck (M). Highly organic soils are not permitted within the subgrade or embankment portion of the roadbed.



= UNDIVIDED ROADWAY =

| <u>SYMBOL</u> | <u>SOIL</u> | CLASSIFICATION (AASHTO M 145) |
|---------------|--------------|--|
| S | Select | A-1, A-3, A-2-4 ** |
| Р | Plastic | A-2-5, A-2-6, A-2-7, A-4, A-5, A-6, A-7 (ALL WITH LL < 50) |
| Н | High Plastic | A-2-5, A-2-7, A-5 Or A-7 (ALL WITH LL > 50) |
| М | Muck | A-8 |

Classification listed left to right in order of preference.

- ☑ See General Notes Nos. 4 & 5 for utilization of soils classified as organic material or muck.
- ** Certain types of A-2-4 material are likely to retain excess moisture and may be difficult to dry and compact. They should be used in the embankment above the water level existing at time of construction. They may be used in the subgrade portion of the roadbed when approved by the District Materials Engineer. A-2-4 material placed below the existing water level must be nonplastic and contain less than 15% passing the No. 200 U.S. Standard sieve.
- * For cut sections this dimension may be reduced to 24"; see Index 120-002. For minor collectors and local facilities this dimension may be reduced to 18".

Excess Base Friction Course ~ Surface Course Neat Edge Base Actual Limits of Base

NOTES:

- 1. All material in the shaded area is excess base to be removed.
- 2. There is no additional payment for removal of excess base material.

= REMOVAL OF EXCESS BASE MATERIAL ==

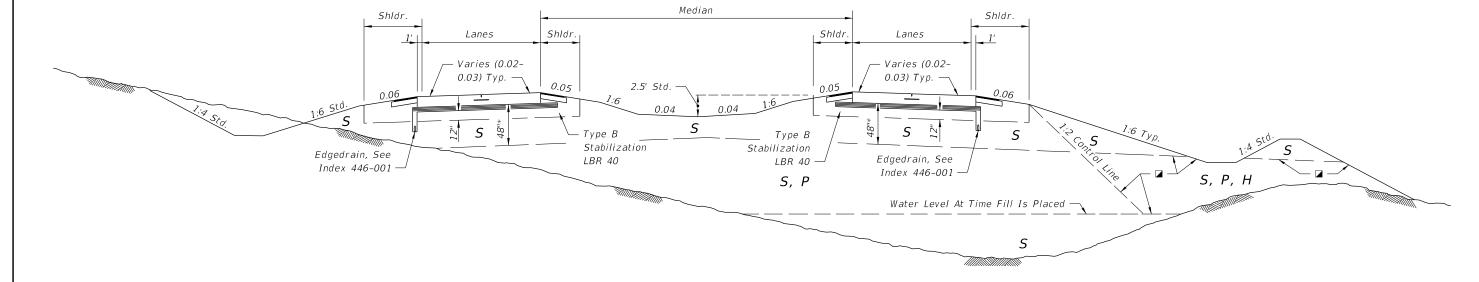
DESCRIPTION:

FY 2021-22 STANDARD PLANS

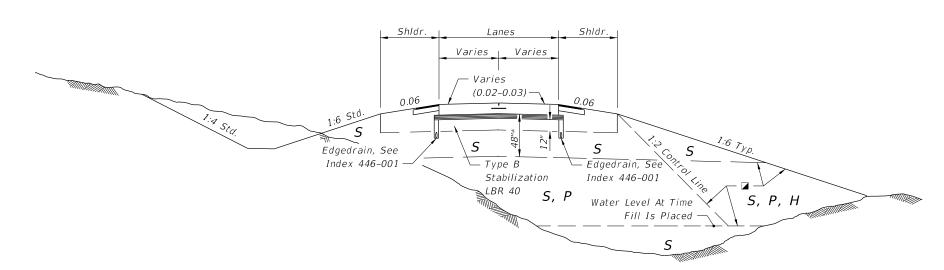
GENERAL NOTES AND FLEXIBLE PAVEMENT

SHEET

11/01/18



= DIVIDED ROADWAYS=



= UNDIVIDED ROADWAY =

| <u>SYMBOL</u> | <u>SOIL</u> | <u>CLASSIFICATION (AASHTO M 145)</u> |
|---------------|--------------|--|
| S | Select | A-1, A-3, A-2-4 ** |
| Р | Plastic | A-2-5, A-2-6, A-2-7, A-4, A-5, A-6, A-7 (ALL WITH LL < 50) |
| Н | High Plastic | A-2-5, A-2-7, A-5 Or A-7 (ALL WITH LL > 50) |
| М | Muck | A-8 |

Classification listed left to right in order of preference.

☑ See General Notes Nos. 4 & 5 for utilization of soils classified as organic material or muck.

- ** Certain types of A-2-4 material are likely to retain excess moisture and may be difficult to dry and compact. They should be used in the embankment above the water level existing at time of construction. They may be used in the subgrade portion of the roadbed when approved by the District Materials Engineer. A-2-4 material placed below the existing water level must be nonplastic and contain less than 15% passing the No. 200 U.S. Standard sieve.
- * For cut sections this dimension may be reduced to 24"; see Index 120-002. For minor collectors and local facilities this dimension may be reduced to 18".

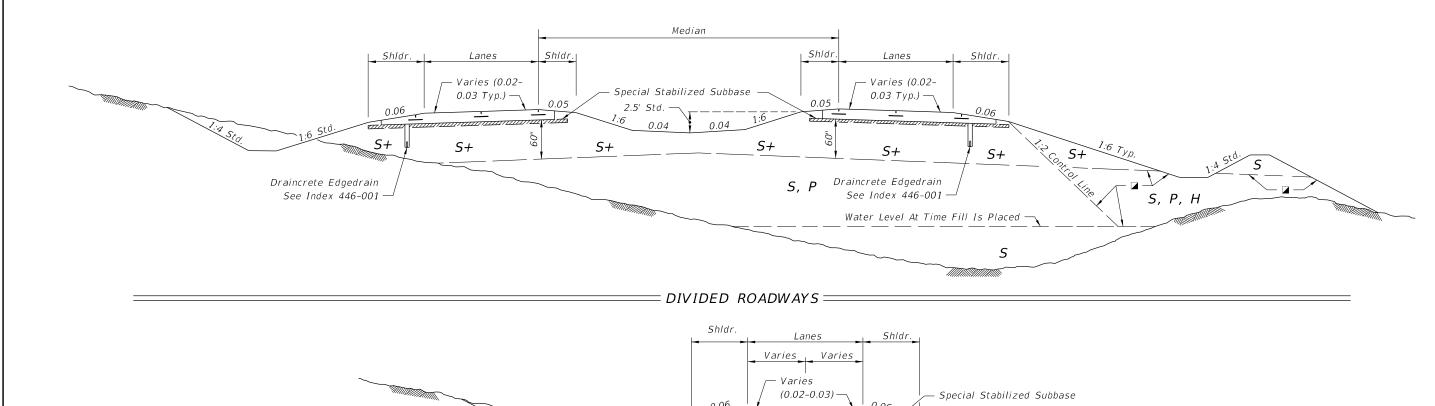
RIGID PAVEMENT - ASPHALT BASE OPTION

LAST REVISION 11/01/18

DESCRIPTION:

FDOT

FY 2021-22 STANDARD PLANS



Shidr. Lanes Shidr. Varies Varies (0.02-0.03) 0.06 Special Stabilized Subbase (0.02-0.03) Draincrete Edgedrain See Index 446-001 Water Level At Time Fill Is Placed S, P, H

= UNDIVIDED ROADWAY =

| SYMBOL | <u>SOIL</u> | CLASSIFICATION (AASHTO M 145) |
|--------|----------------|---|
| S | Select | A-1, A-3, A-2-4 ** |
| S+ | Special Select | A-3 *** With Minimum Average Lab Permeability of $5x10^{-5}$ cm/sec. (0.14 ft./day) as per AASHTO T 215 |
| Р | Plastic | A-2-5, A-2-6, A-2-7, A-4, A-5, A-6, A-7 (ALL WITH LL<50) |
| Н | High Plastic | A-2-5, A-2-7, A-5 Or A-7 (ALL WITH LL>50) |
| М | Muck | A-8 |

Classification listed left to right in order of preference.

- ☑ See General Notes Nos. 4 & 5 for utilization of soils classified as organic material or muck.
- *** When called for in the Plans, some types of A-2-4 material may be approved in writing by the District Materials Engineer.

 This material must meet the minimum lab permeability requirement, be nonplastic, and not exceed 12% passing the No. 200

 U.S. Standard sieve.
- ** Certain types of A-2-4 material are likely to retain excess moisture and may be difficult to dry and compact.

 They should be used in the embankment above the water level existing at time of construction. A-2-4 material placed below the existing water level must be nonplastic and contain less than 15% passing the No. 200 U.S. Standard sieve.

Special Stabilized Subbase: 3" of #57 or #89 Coarse Aggregate Mixed Into Top 6".

RIGID PAVEMENT - SPECIAL SELECT SOIL OPTION

LAST REVISION 11/01/18

DESCRIPTION:

FDOT

FY 2021-22 STANDARD PLANS

EMBANKMENT UTILIZATION

120-001

3 of 3

SHEET