

National Center for Asphalt Technology 1600 Lee Road 151 Opelika, AL 36804 (334) 844-6855

PROJECT OVERVIEW

-Testing Laboratory

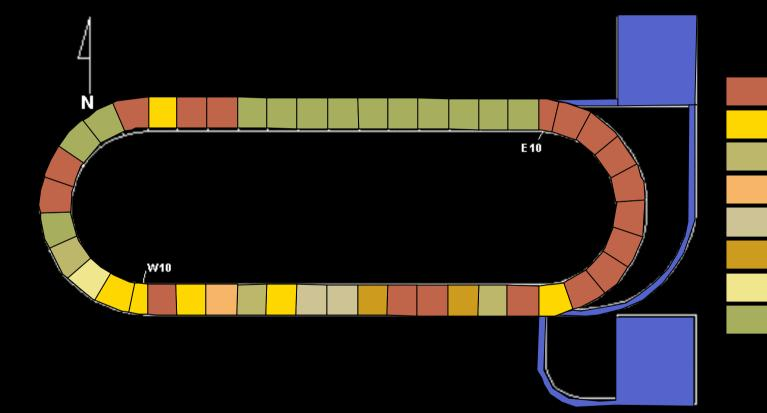
Lee County Road 151 Onsite Asphalt Plant



- Materials and Methods (Not Thickness) are Study Variables
- Determine Which Mixes Perform Better Under Actual Traffic
- Identify Laboratory Tests That Best Indicate Field Performance



2000 PAVEMENT TEST TRACK



Granite
Gravel
Limestone
Lms/Gvl
Lms/RAP
Marble-Sc
Sandstone
Slag/Lms



2000 INSTRUMENTATION PLAN

- Simple Instrumentation System for Construction Quality
- Infrared Vehicle Identification System to Count Trucks
- Digital Weather Station to Capture Environmental Effects
- Multi-Depth Temperature in Each Experimental Section
- Subgrade Moisture Under Every Section
- Sensors on Underdrain Outlets to Capture Flow
- All Data Available Real Time in Onsite Laboratory



VEHICLE ID SYSTEM

🐃 Tomar Electronics - Strobecom II OSPsoft version 2.0.1 / Connected to OSP Version 2.0.3									_ 🗆 🗵
	Attached OSP Ev					3/5/2	2001	5:29 PM	
🧭 Strobecom II OSP Configuration	Start Time - End Time/Date	Event	ID	SG	PR	CH	Pre	Result	Pk 🔺
🛛 🖳 💋 Code Ranges	23:17:29 - 23:17:48 on 03/04/2001	Vehicle		E15	E15	1	yes	normal completion	218-
🛛 🖳 🎁 Intersection & Channel Names	23:15:06 - 23:15:27 on 03/04/2001	Vehicle	40	E15	E15	1	yes	normal completion	
🚽 🧑 Timers & Desired Greens	23:12:48 - 23:13:06 on 03/04/2001	Vehicle		E15	E15	1	yes	normal completion	
🖉 Real Time Clock	23:10:26 - 23:10:45 on 03/04/2001	Vehicle	40	E15	E15	1	yes	normal completion	
	23:09:33 - 23:09:54 on 03/04/2001	Vehicle	30	E15	E15	1	yes	normal completion	
Emergency Band Vehicles	23:08:03 - 23:08:24 on 03/04/2001	Vehicle		E15	E15	1	yes	normal completion	
	23:07:15 - 23:07:36 on 03/04/2001	Vehicle		E15	E15	1	yes	normal completion	
	23:05:45 - 23:06:03 on 03/04/2001	Vehicle	40	E15	E15	1	yes	normal completion	
	23:04:56 - 23:05:18 on 03/04/2001	Vehicle	30	E15	E15	1	yes	normal completion	
	23:03:22 - 23:03:42 on 03/04/2001	Vehicle	40	E15	E15	1	yes	normal completion	
4	23:02:39 - 23:03:00 on 03/04/2001	Vehicle		E15	E15	1	yes	normal completion	
4	23:01:02 - 23:01:21 on 03/04/2001	Vehicle		E15	E15	1	yes	normal completion	
4	23:00:23 - 23:00:42 on 03/04/2001	Vehicle	30	E15	E15	1	yes	normal completion	
4	22:59:26 - 22:59:38 on 03/04/2001	Vehicle	20	E15	E15	1	yes	normal completion	
4	22:58:40 - 22:59:01 on 03/04/2001	Vehicle		E15	E15	1	yes	normal completion	
4	22:58:04 - 22:58:24 on 03/04/2001	Vehicle	30	E15	E15	1	yes	normal completion	
4	22:57:08 - 22:57:18 on 03/04/2001	Vehicle	20	E15	E15	1	yes	normal completion	
4	22:56:20 - 22:56:40 on 03/04/2001	Vehicle	40	E15	E15	1	yes	normal completion	182
4	22:55:46 - 22:56:06 on 03/04/2001	Vehicle	30	E15	E15	1	yes	normal completion	
	22:54:49 - 22:54:59 on 03/04/2001	Vehicle		E15	E15	1	yes	normal completion	117 🗸
				- 1 F				· · · · ·	
	Log Viewer								
		1			_			1	
4	Auto Refresh Disable Refresh	Attached 0:	ISP		- B	rowse	•	Save Print	Erase
		- ·							
			Ma		. Code	o Can	poitur	9999	
	PREEMPTS ENABLED	Disable					-		EXIT
			N	4aximi	um Log	g Cap	acity:	1390	



AUTOMATED WEATHER STATION



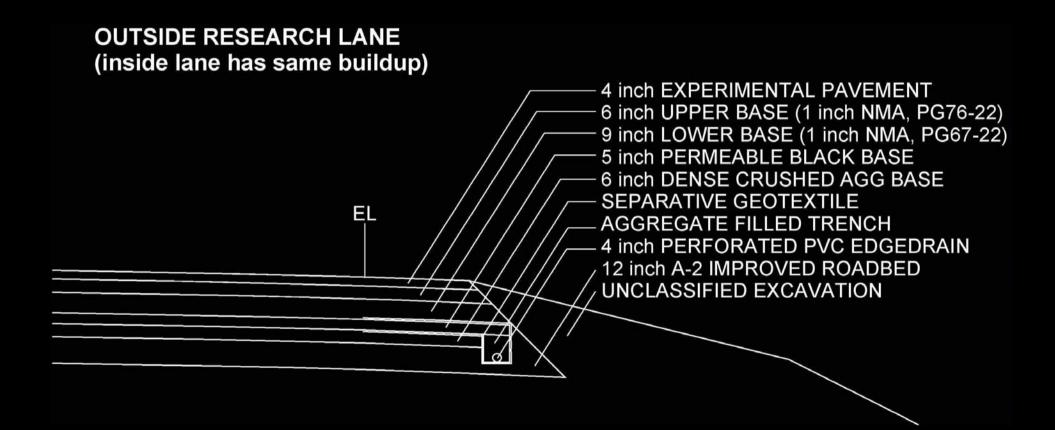


UNDERDRAIN INSTALLATION





TRACK BUILDUP





EDGEDRAIN OUTLET





EDGEDRAIN OUTFLOW



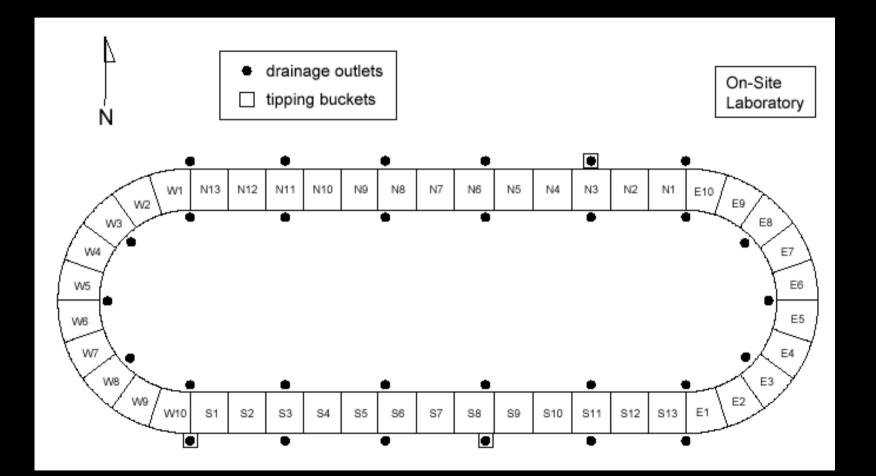


TIPPING BUCKET ENCLOSURE






TIPPING BUCKET LOCATIONS






TIME DOMAIN REFLECTOMETRY





MOISTURE PROBE INSTALLATION



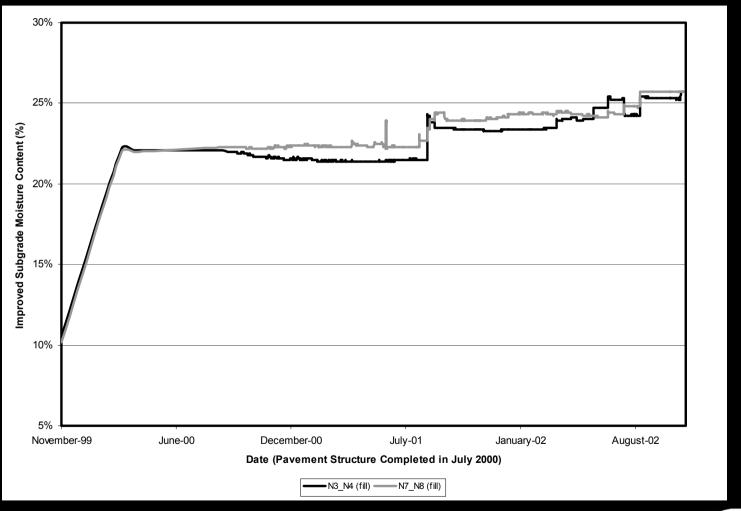


MOISTURE PROBE INSTALLATION



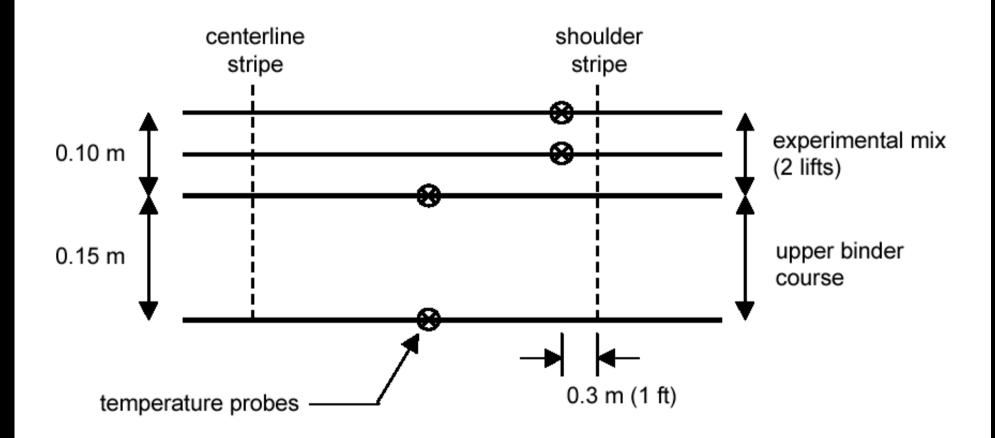


SUBGRADE MOISTURE



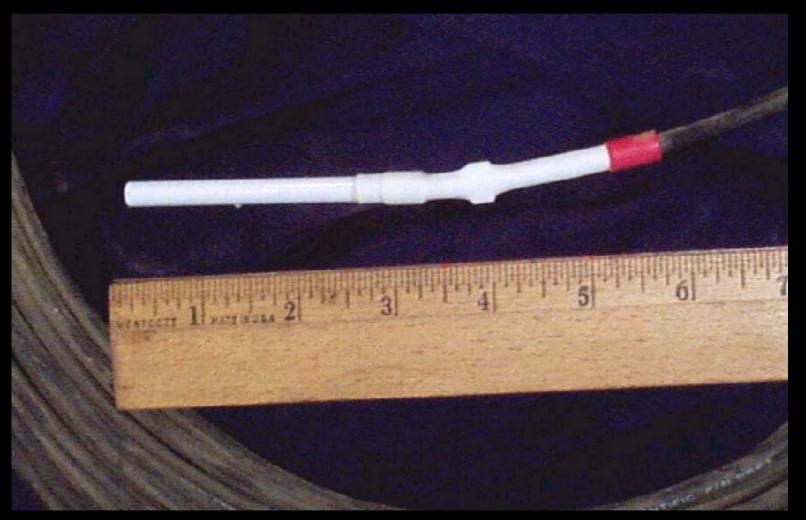


MULTIDEPTH TEMPERATURES





TEMPERATURE PROBE





















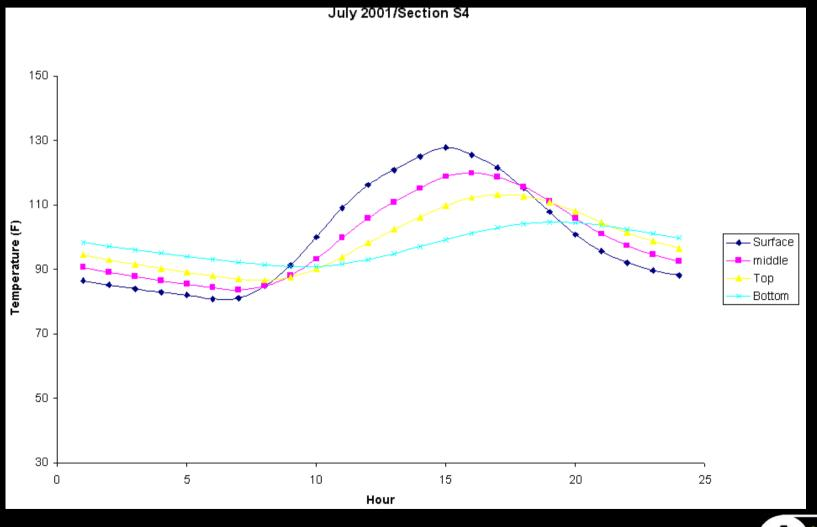








MULTIDEPTH TEMPERATURES





EXPOSED PROBE LEADS





CABLE MANAGEMENT





DATA COLLECTION



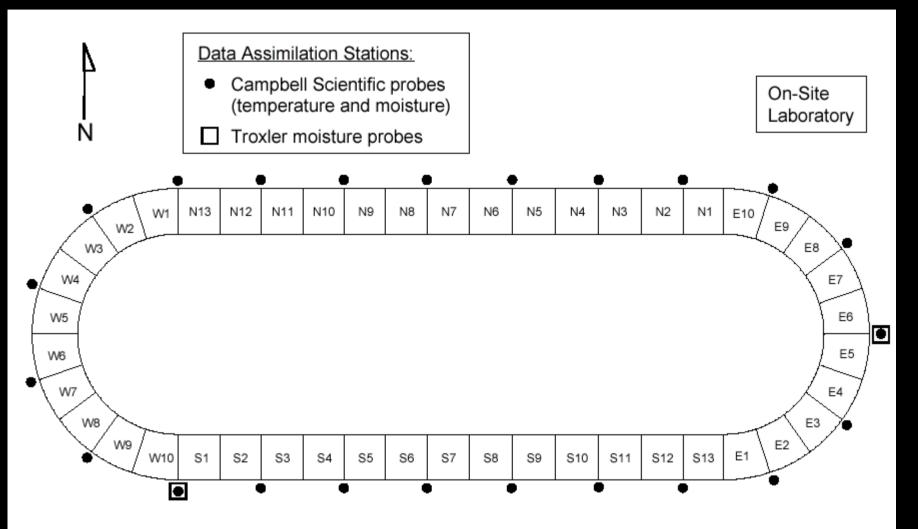


DATALOGGER





DATALOGGER LOOP





ROAD HAZARD





2000 EXPERIENCES

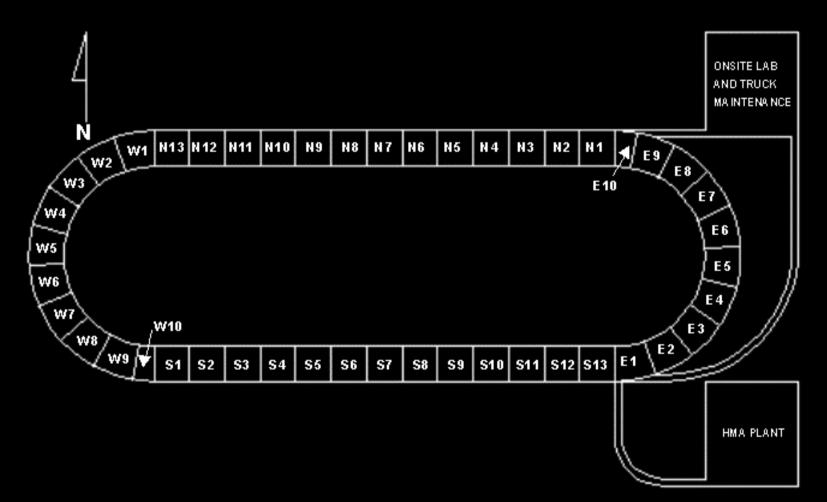
- Infrared VID System Not Reliable
- Weather Station Maintenance Free
- 1/3 TDR Gages Lost to Lightening
- 85% Thermistors Surviving
- Tipping Bucket Maintenance
- CR10X Units are Extremely Robust





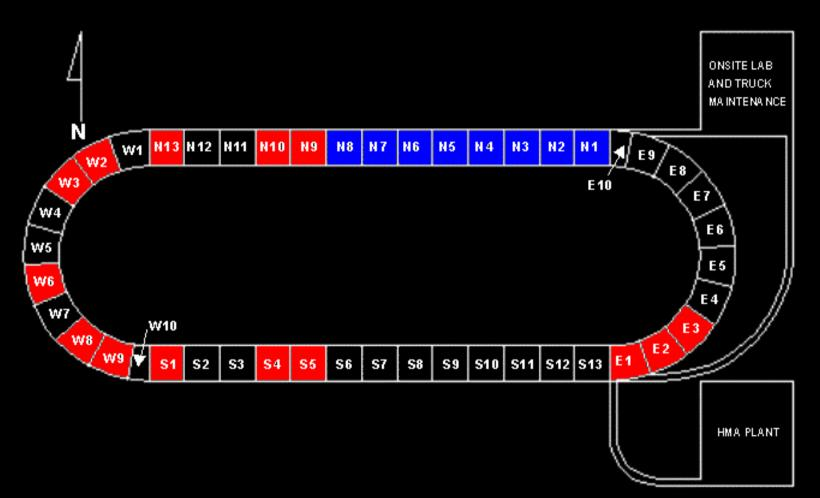
Continue Traffic
Mill and Inlay
Structural Study

TRACK LAYOUT





2003 EXPERIMENT



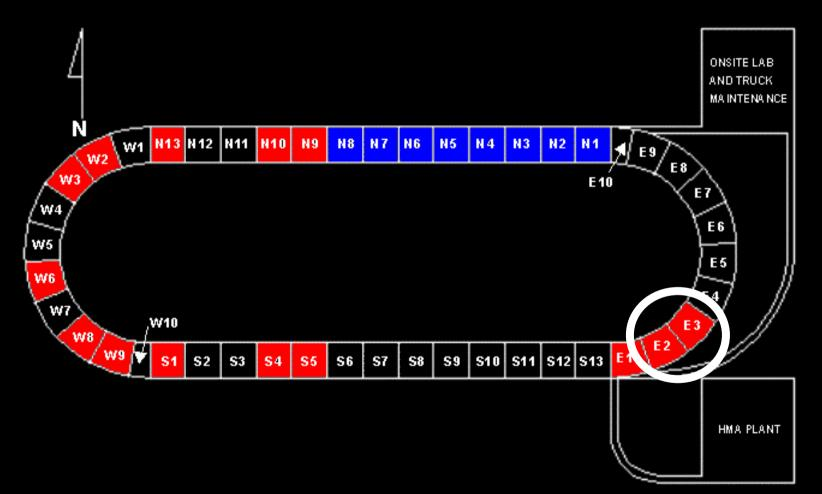


2003 INSTRUMENTATION PLAN

- Continue 2000 Environmental Monitoring
- Vertical Probe for Multi-Depth Temperatures
- Post Construction Temperature Instrumentation
- Focus on Mechanistic Gages During Construction
- High Speed Dataloggers Will Be Required
- Gages by Campbell, CTL, Geokon & Dynatest
- Learn for Larger Structural Project in 2006

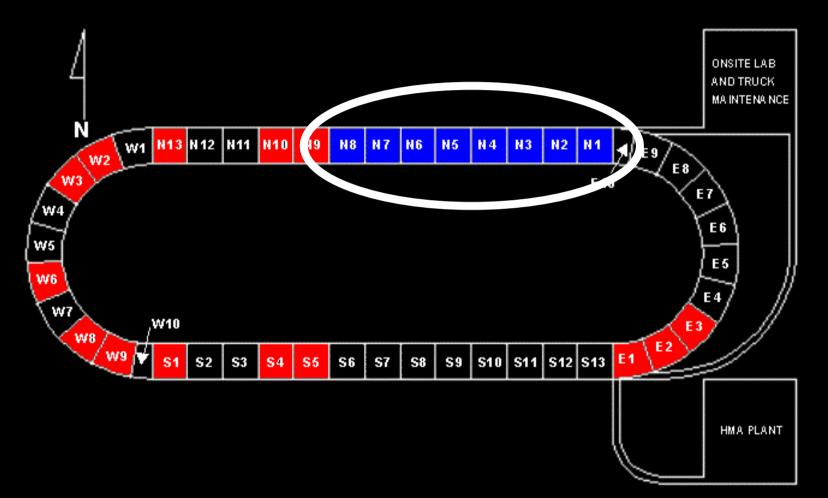


FLORIDA RUTTING SECTIONS



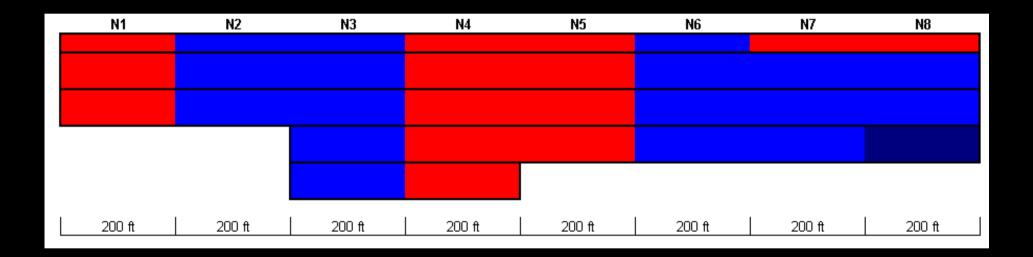


ALABAMA STRUCTURAL SECTIONS





ALDOT STRUCTURAL STUDY






UNIFORM SUBGRADE @ ≈30"



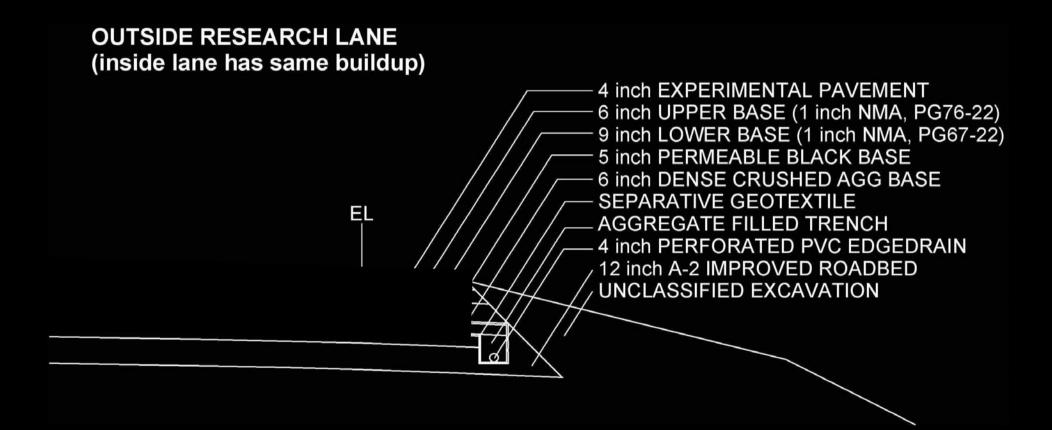


TRACK BUILDUP





TRACK BUILDUP





STRUCTURAL INSTRUMENTATION LAYOUT

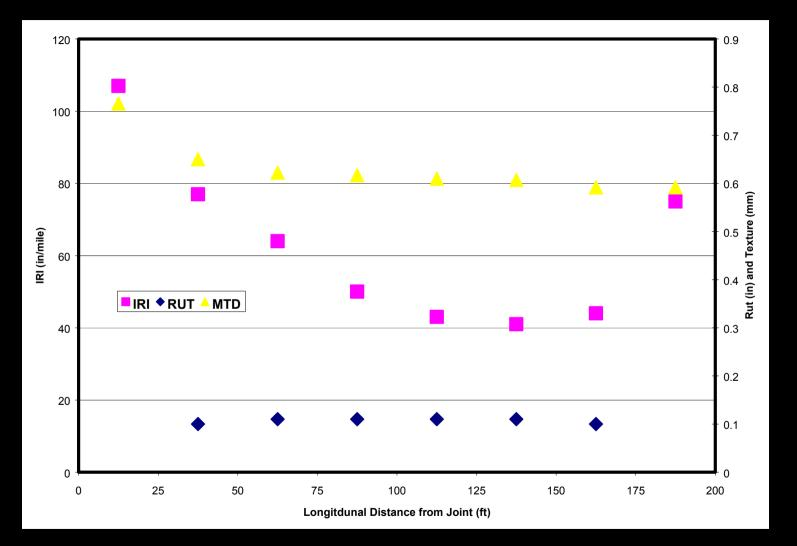
200 ft Total Constructed Section Length



- Stack of Two 9"D Pressure Cells (Top of Subgrade & Base)
- H Bridge Type Strain Gage in the Longitudinal Direction Under HMA
- \blacksquare Bridge Type Strain Gage in the Transverse Direction Under HMA
 - Stack of Two Inductive Coils (Small Diameter) for Vertical Strain
- Time Domain Reflectometry Moisture Gage in Subgrade
 - Piezoelectric Pressure Sensitive Trigger Switch (& "Z")



ARAN GENERATED DATA





CONSTRUCTION HINDERANCES



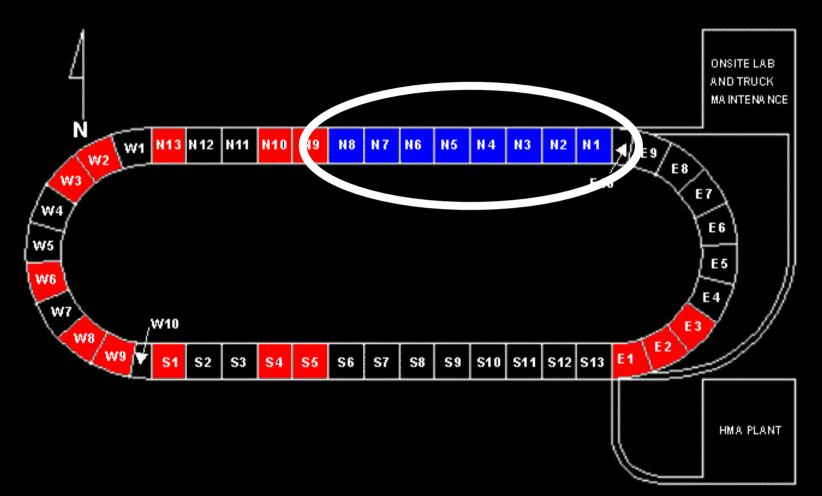


CONSTRUCTION HINDERANCES



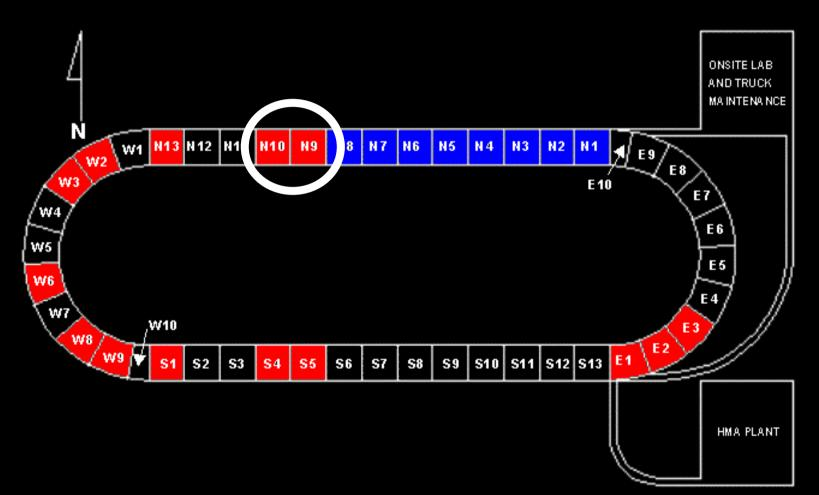


AL STRUCTURAL SECTIONS



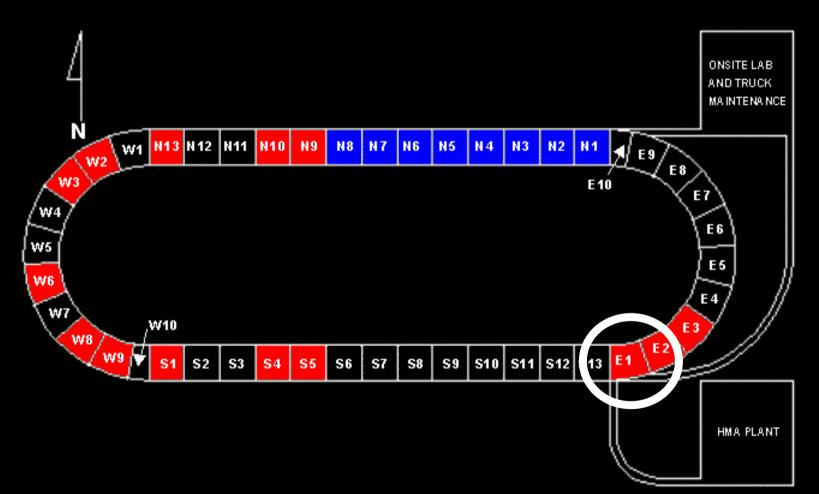


MO RUTTING SECTIONS





TN RUTTING SECTIONS





ACKNOWLEDGEMENTS

- Instrumentation Consultants Tom and Fiesta McEwen
- WES Expertise Reed Freeman and Tommy Carr

