CONTAMINATION SCREENING EVALUATION REPORT (CSER)

Interstate 95 (I-95) / State Road 9 (SR 9) Project Development and Environment Study

Project Study Limits:

From South of Hallandale Beach Boulevard (SR 858) to North of Hollywood Boulevard (SR 820), Broward County Mileposts 0.0 – 3.1 ETDM Number 14254

> Broward County, Florida FPID Number 436903-1-22-02

Prepared for:

Florida Department of Transportation – District 4 2300 West Commercial Boulevard Fort Lauderdale, FL 33309



The environmental review, consultation, and other actions required by applicable federal environmental laws for this project are being, or have been, carried out by FDOT pursuant to 23 U.S.C. § 327 and a Memorandum of Understanding dated December 14, 2016 and executed by FHWA and FDOT.

Prepared By:

Cyriacks Environmental Consulting Services (CECOS), Inc. 3001 Southwest 15th Street, Suite B Deerfield Beach, FL 33442

In Association with:

The Corradino Group 5200 NW 33rd Avenue, Suite 203 Fort Lauderdale, FL 33309

JULY 2021

DRAFT



TABLE OF CONTENTS

| 1.0 | E | XECUTIVE SUMMARY | 1 |
|-----|----|---|---|
| 2.0 | P | ROJECT DESCRIPTION | 2 |
| 2 | .1 | PROJECT DESCRIPTION AND LOCATION | 2 |
| 2 | .2 | PURPOSE AND NEED OF THE PROJECT | 4 |
| 2 | .3 | Existing Conditions | 7 |
| 3.0 | P | PROJECT ALTERNATIVES | 1 |
| 3 | .1 | NO-BUILD ALTERNATIVE/NO ACTION ALTERNATIVE | 1 |
| 3 | .2 | BUILD ALTERNATIVE | 2 |
| 3 | .3 | Preferred Alternative | 6 |
| 4.0 | ٨ | METHODOLOGY2 | 3 |
| 4 | .1 | HISTORICAL AERIAL PHOTOGRAPH REVIEW | 4 |
| 4 | .2 | REGULATORY FILE REVIEW | 4 |
| 4 | .3 | FIELD REVIEW | 5 |
| 4 | .4 | AGENCY COORDINATION | 6 |
| 4 | .5 | POTENTIAL CONTAMINATION RISK RATING | 6 |
| 5.0 | L | AND USE | 8 |
| 6.0 | Н | YDROLOGIC FEATURES2 | 8 |
| 6 | .1 | Soils2 | 8 |
| 6 | .2 | HYDROLOGY2 | 8 |
| | | 2.1 Broward County Wellfield Protection Zones 3- 2.2 USGS Wells 3- | |
| 7.0 | P | ROJECT IMPACTS | 4 |
| 7 | .1 | AERIAL PHOTOGRAPH REVIEW | 4 |
| 7 | .2 | PROJECT IMPACT RESULTS | 8 |
| 7 | .3 | ASBESTOS | 9 |
| 7 | .4 | HEAVY METALS | 9 |
| 7 | .5 | ETDM ETAT Review | 9 |
| 7 | .6 | Permits and Specifications | 0 |



| 9.0 REFERENCES | |
|---|-----|
| LIST OF FIGURES | |
| Figure 2.1 – Project Location Map | 3 |
| Figure 2.2 Figure – I-95 Existing Roadway Section North of Hallandale Bea Boulevard | |
| Figure 2.3 – I-95 Existing Roadway Section North of Pembroke Road | 8 |
| Figure 2.4 – I-95 Existing Lane Geometry and Configurations Line Diagram | ı 9 |
| Figure 3.1 – I-95 No-Build Alternative Roadway Section North of Hallandal Beach Boulevard | |
| Figure 3.2 – I-95 No-Build Alternative Roadway Section North of Pembroke Road | |
| Figure 3.3 – I-95 2045 No-Build Alternative Lane Geometry and Configurations Line Diagram | 14 |
| Figure 3.4 – I-95 Alternative 1 Roadway Section North of Hallandale Beac Boulevard | |
| Figure 3.5 - I-95 Alternative 1 Roadway Section North of Pembroke Road . | 17 |
| Figure 3.6 – I-95 Alternative 1 Lane Geometry and Configurations Line Diagram | 18 |
| Figure 3.7 – I-95 Alternative 2 Roadway Section North of Hallandale Beac Boulevard | h |
| Figure 3.8 – I-95 Alternative 2 Roadway Section North of Pembroke Road | 20 |
| Figure 3.9 – I-95 Alternative 2 Lane Geometry and Configurations Line | |
| Diagram | |
| Figure 5.1 – Land Use and Cover Map | |
| Figure 6.1 – Soil Map | |
| Figure 6.2a – Topographic Map North | |
| Figure 6.2b – Topographic Map South | |
| Figure 6.3 – Broward County Wellfield Map | |
| Figure 7.1 – Contaminated Sites Map | 39 |
| Figure 7.1a – Contaminated Sites Map (North) | 40 |
| Figure 7.1b – Contaminated Sites Map (Central) | 41 |



| Figure 7.1c – Contamination Site Map (South) | | |
|---|------|--|
| LIST OF TABLES | | |
| Table 2.1 – Summary of Existing Limited Access Right of Way | . 11 | |
| Table 6.1 – Mapped Soils within a Quarter-Mile | . 31 | |
| Table 7.1 – Contaminated Sites List | 42 | |
| Table 8.1 – Summary of Risk Ratings for the Preferred Alternative | . 80 | |
| | | |

LIST OF APPENDICES

Appendix A - Environmental Record Search (ERS) Report

Appendix B – Site Photographs

Appendix C – Tenant and Agency Coordination

Appendix D – Wet Swales and Surface Waters

Appendix E – USGS Active Groundwater Wells

Appendix F – Supporting Documentation for Medium and High Risk Sites



ACRONYMS AND ABBREVIATIONS

ACM Asbestos Containing Material

AST Aboveground Storage Tank

ATRP Abandoned Tank Restoration Program

BTEX Benzene, Toluene, Ethyl-benzene, Xylene

CAP Contamination Assessment Plan

CAR Contamination Assessment Report

CERCLIS Comprehensive Environmental Response, Compensation, and

Liability Information System

COC Contaminant of Concern

CSER Contamination Screening Evaluation Report

CTL Cleanup Target Levels

DERM Department of Environmental Resources Management

DNF Discharge Notification Form

DRC Declaration of Restrictive Covenant

DRF Discharge Reporting Form

EDI Early Detection Incentive

EEPD Environmental Engineering Permitting Division

EPA U.S. Environmental Protection Agency

EPGMD Environmental Protection and Growth Management

Department

ERNS Emergency Response Notification System

EST Environmental Screening Tool

ETDM Efficient Transportation Decision Marking

FAC Florida Administrative Code

FDEP Florida Department of Environmental Protection

FDOT Florida Department of Transportation

FGDL Florida Geographic Data Library

FHWA Federal Highway Administration



FPLRIP Florida Petroleum Liability and Restoration Insurance Program

FTA Federal Transit Administration

GCTL Groundwater Concentration Target Levels

GIS Geographic Information Systems

IC/EC Institutional Control/Engineering Control

ICAR Impact to Construction Assessment Report

ISR Interim Source Removal

LCSR Limited Closure Summary Report

LSSI Low-Scored Site Initiative

LUST State/Tribal Leaking Underground Storage Tanks

MOP Monitoring Only Plan

NAM Natural Attenuation Monitoring

NFA No Further Action

NFAC No Further Action with Conditions

NFAP No Further Action Proposal

NFRAP No Further Remedial Action Planned

NORTP Notice of Required Testing Plan

NOV Notice of Violation

NPL National Priority List

NRCS Natural Resources Conservation Service

NREQ No Further Action Required

PARM Post Active Remediation Monitoring

PCPP Petroleum Cleanup Participation Program

PD&E Project Development and Environment

PLIRP Petroleum Liability & Restoration Insurance Program

PPCP Petroleum Preapproval Cleanup Program

PRP Petroleum Restoration Program

PRS Pollution Remediation Section

PTP People's Transportation Plan



RAP Remedial Action Plan

RBCA Risk Based Corrective Action

RCRA Resource Conservation and Recovery Act

RCRA CORRACTCorrective Action

RCRA GEN Generator

RCRA TSD Treatment, Storage or Disposal

RER Regulatory and Economic Resources

ROW Right of Way

SAR Site Assessment Report

SCTL Soil Cleanup Target Level

SFWMD South Florida Water Management District

SRCO Site Rehabilitation Completion Order

SRCR Site Rehabilitation Completion Report

SSAR Supplemental Site Assessment Report

STCM Storage Tank Contamination Monitoring

SVE Soil Vapor Extraction

SVOC Semi-Volatile Organic Compound

SWL Solid Waste Landfill

TCAR Tank Closure Assessment Report

TPH Total Petroleum Hydrocarbons

TRI Toxic Release Inventory

TSM Transportation System Management

USGS United States Geological Survey

UST Underground Storage Tanks

VCP Voluntary Cleanup Programs

VOC Volatile Organic Compound

VPD Vehicles Per Day



1.0 EXECUTIVE SUMMARY

The Florida Department of Transportation (FDOT) District Four is conducting a Project Development and Environment (PD&E) Study to evaluate alternatives for the ultimate improvements of the State Road 9 (SR 9)/Interstate 95 (I-95) interchanges at Hallandale Beach Boulevard, Pembroke Road, and Hollywood Boulevard. The project is located in Broward County, Florida and is contained within the municipalities of Hallandale Beach, Pembroke Park, and Hollywood. The project is approximately three miles long and extends from south of Hallandale Beach Boulevard to north of Hollywood Boulevard (Mileposts 0.0 – 3.1).

This Level I Contamination Screening Evaluation Report (CSER) was prepared using the FDOT PD&E Manual, Part 2, Chapter 20 and standard contamination screening evaluation practices such as: reviewing regulatory agency records, site reconnaissance, literature review and when necessary, personal interviews of knowledgeable parties within the limits of the project.

A total of 52 potentially contaminated sites were identified and reviewed for potential impacts to the project. Of these, 11 were ranked "High", 16 were ranked "Medium", 20 were ranked "Low", and five (5) were ranked "No" for potential contamination concerns.

For the sites assigned a risk rating "No", no further action is recommended. These sites have been evaluated and determined not to pose a potential environmental contamination risk to the proposed project, at this time.

For sites ranked "Low", no further action is required at this time. While these sites/facilities have the potential to impact the proposed project at this time, they were determined to have a low risk, based on several factors. Factors that may change the risk rating include a facility's non-compliance to environmental regulations, discharges to the soil or groundwater, and modifications to current permits. If any of these factors change, additional assessment of the facilities may be warranted.

For sites assigned a risk rating of "Medium" or "High", Level II Assessment is recommended if construction activities are proposed in the site vicinity. These sites have been determined to have known contaminants, which may impact the



proposed project. A soil and groundwater sampling plan should be developed for each site, as applicable. Based on the findings of a future review and Level II Assessment, the design engineers may be required to avoid areas of concern or include special provisions with the plans to require that construction activities performed in areas of concern be conducted or supervised by a contamination assessment and remediation contractor specified by FDOT.

Additional information may become available or site-specific conditions may change from the time this report was prepared and should be considered prior to acquiring right of way (ROW) and/or proceeding with roadway construction.

2.0 PROJECT DESCRIPTION

2.1 Project Description and Location

The FDOT District Four is conducting a PD&E Study for I-95 from south of Hallandale Beach Boulevard (SR 858) to north of Hollywood Boulevard (SR 820), a distance of approximately three miles (see *Figure 2.1*). The PD&E Study is proposing improvements to the Hallandale Beach Boulevard, Pembroke Road, and Hollywood Boulevard interchanges. The project is located in Broward County, Florida and is contained within the municipalities of Hallandale Beach, Pembroke Park, and Hollywood. The project is approximately three miles long and extends from the Broward/Miami-Dade County Line to Johnson Street (Mileposts 0.0 – 3.1).

I-95 is the primary north-south interstate facility that links all major cities along the Atlantic Seaboard and is one of the most important transportation systems in southeast Florida. I-95 is one of the two major expressways, Florida's Turnpike being the other that connects major employment centers and residential areas within the South Florida tri-county area. I-95 is part of the state's Strategic Intermodal System (SIS) and the National Highway System. In addition, I-95 is designated as an evacuation route along the east coast of Florida.

I-95, within the project limits, currently consists of eight general use lanes (four in each direction) and four dynamically tolled express lanes (two in each direction). This segment of I-95 is functionally classified as a Divided Urban Principal Arterial Interstate and has a posted speed limit of 65 miles per hour.



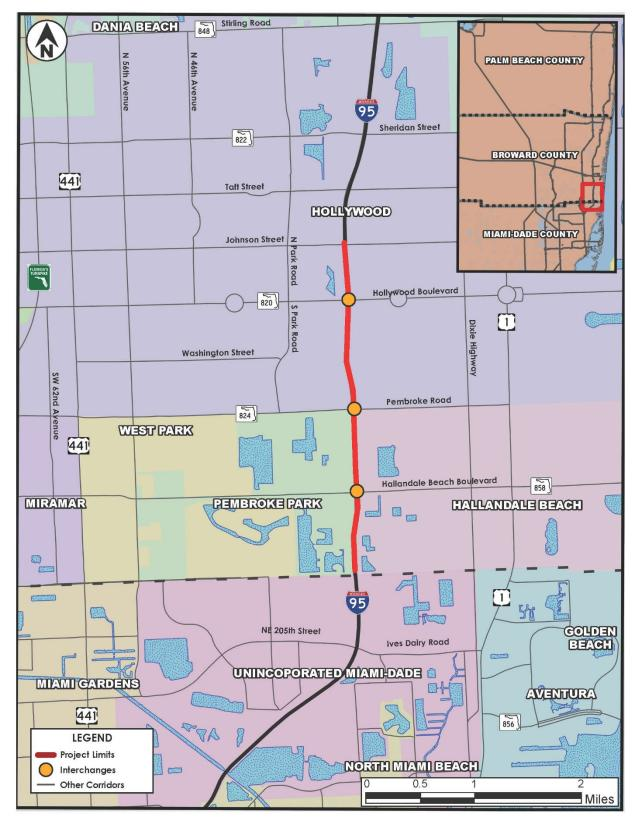


Figure 2.1 – Project Location Map



The access management classification for this corridor is Class 1.2, Freeway in an existing urbanized area with limited access.

There are three existing full interchanges within the project limits located at Hallandale Beach Boulevard, Pembroke Road, and Hollywood Boulevard. All three roadways are classified as Divided Urban Principal Arterials. Hallandale Beach Boulevard consists of four lanes west of I-95 and six lanes east of I-95. Pembroke Road and Hollywood Boulevard each have six lanes west of I-95 and four lanes east of I-95.

This PD&E Study is evaluating the potential modification of existing entrance and exit ramps serving the three interchanges within the project limits. Widening and turn lane modifications at the ramp terminals were evaluated to facilitate the ramp modifications and improve the access and operation of the interchanges.

2.2 Purpose and Need of the Project

The overall goals and objectives of this PD&E Study are described below:

- Evaluate the implementation of potential interchange and intersection improvements that will improve capacity, operations, safety, mobility, and emergency evacuation.
- Identify the appropriate interstate/interchange access improvements that, combined with Transportation Systems Management and Operations (TSM&O) improvements, will service the users of the area, and achieve the Purpose and Need.
- Provide relief from existing and projected traffic congestion.
- Improve the safety of the I-95 mainline corridor by addressing speed differentials and lane weaving deficiencies between interchanges.
- Support the optimal operations of the existing roadway network.
- Maintain consistency with the current I-95 Express Lanes and local projects.
- Prioritize the proposed improvements based on the area needs (short-term vs. long-term), logical segmentation and funding.

The need for this project is to increase interchange and ramp terminals intersection capacity at Hallandale Beach Boulevard, Pembroke Road and



Hollywood Boulevard. Other considerations for the purpose and need of this project include safety, system linkage, modal interrelationships, transportation demand, social demands, economic development, and emergency evacuation. The primary and secondary needs for the project are discussed in further detail below:

Capacity – The I-95 ramps at Hallandale Beach Boulevard, Pembroke Road, and Hollywood Boulevard are currently congested and affecting traffic operations along I-95 between the interchange ramps and at the arterial intersections near I-95.

Without future improvements, the driving conditions will continue to deteriorate well below acceptable Level of Service (LOS) standards. The following I-95 freeway segments will operate below LOS D within at least one peak-hour period before the year 2045:

- Ives Dairy Road northbound on-ramp to Hallandale Beach Boulevard northbound off-ramp
- Hallandale Beach Boulevard northbound on-ramp to Pembroke Road northbound off-ramp
- Pembroke Road northbound on-ramp to Hollywood Boulevard northbound off-ramp
- Hollywood Boulevard northbound on-ramp to Sheridan Street northbound off-ramp
- Sheridan Street southbound on-ramp to Hollywood Boulevard southbound off-ramp
- Pembroke Road southbound on-ramp to Hallandale Beach Boulevard southbound off-ramp
- Hallandale Beach Boulevard southbound on-ramp to Ives Dairy Road southbound off-ramp

Additionally, the following intersections will fall below LOS D during at least one peak-hour period before the year 2045:

- Hallandale Beach Boulevard northbound ramp terminal
- Hallandale Beach Boulevard southbound ramp terminal
- Hollywood Boulevard southbound ramp terminal
- Hollywood Boulevard/28th Avenue



The improvements proposed as part of this project will increase the capacity of the interchanges and the ramp terminal intersections.

Safety – The crash safety analysis indicates that the I-95 study area segments have experienced greater overall number of crashes for the years 2012 through 2014 than what would typically be anticipated on similar facilities. A review of the crash data indicates that traffic operational improvements could address some of the safety issues.

Additional I-95 entry and exit ramp capacity at these interchanges will improve the safety and overall flow of traffic within the project corridor and adjacent intersections.

System Linkage – I-95 is part of the State's SIS and the National Highway System. I-95 provides limited access connectivity to other major arterials such as I-595 and Florida's Turnpike. The project is not proposing to change system linkage. However, potential interchange modifications would improve movements within the existing network systems.

Modal Interrelationships – There are sidewalks in both directions and public transit routes along Hallandale Beach Boulevard, Pembroke Road, and Hollywood Boulevard. Additionally, there is a Tri-Rail Station in the northwest quadrant of the I-95/Hollywood Boulevard Interchange.

Capacity improvements within the study area will enhance the mobility of people and goods by alleviating current and future congestion at the interchanges and on the surrounding freight and transit networks. Reduced congestion will serve to maintain and improve viable access to the major transportation facilities and businesses in the area.

Transportation Demand – The I-95 PD&E Study phase from south of Hallandale Beach Boulevard to north of Hollywood Boulevard is included in the Broward Metropolitan Planning Organization (MPO) 2045 Long Range Transportation Plan (LRTP), Transportation Improvement Program (TIP), FDOT Work Program, FDOT State TIP, and FDOT SIS Five Year Plan.

Social Demands and Economic Development – Social and economic demands on the I-95 corridor will continue to increase as population and employment



increase. The Broward County MPO LRTP predicted that the population would grow from 1.9 million in 2018 to 2.2 million by 2045, an increase of 16 percent. Jobs were predicted to increase from 0.9 to 1.2 million during the same period, an increase of 25 percent.

The project intersects the cities of Hallandale Beach, Pembroke Park, and Hollywood, the third largest city in Broward County.

Emergency Evacuation - The project is anticipated to improve emergency evacuation capabilities by enhancing connectivity and accessibility to major arterials designated on the state evacuation route. I-95, Hallandale Beach Boulevard, Pembroke Road, and Hollywood Boulevard serve as part of the emergency evacuation route network designated by the Florida Division of Emergency Management and by Broward County. Hallandale Beach Boulevard, Pembroke Road, and Hollywood Boulevard move traffic from the east to I-95. I-95 is critical in facilitating traffic during emergency evacuation periods as it connects to other major arterials and highways in the state evacuation route network (i.e., I-595 and the Florida's Turnpike).

2.3 EXISTING CONDITIONS

I-95, within the study limits, consists of eight 11 to 12-foot wide general use lanes (four lanes in each direction), four 11-foot wide dynamically tolled express lanes (two in each direction), 12-foot wide auxiliary lanes at selected locations, 12-foot wide paved outside shoulders, 6 to 11-foot wide paved inside shoulders, a 2-foot wide median barrier wall, and outside roadway guardrails. The express lanes are buffer-separated from the general use lanes with express lane markers and a 3-foot wide buffer. *Figure 2.2* shows the roadway section north of Hallandale Beach Boulevard and *Figure 2.3* shows the roadway section north of Pembroke Road. *Figure 2.4* depicts the existing conditions schematic line diagram.

The existing limited access right of way varies slightly within the study limits. The right of way is generally consistent throughout the corridor except at the interchanges, where it varies to accommodate entrance and exit ramps. **Table** 2.1 summarizes the available right of way along the corridor.

I-95 (SR 9) PD&E Study

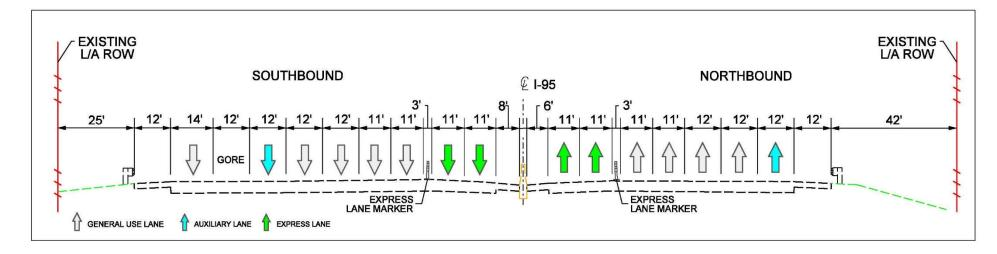


Figure 2.2 – I-95 Existing Roadway Section North of Hallandale Beach Boulevard

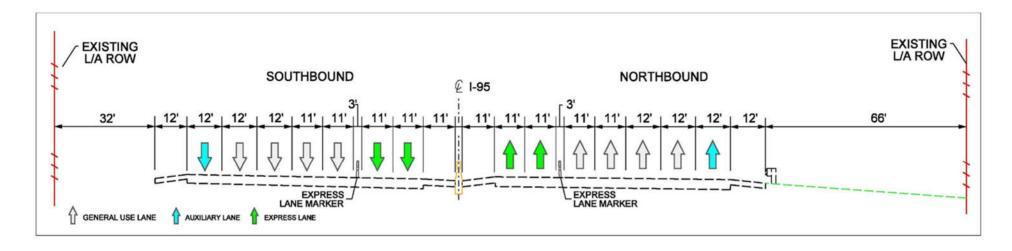
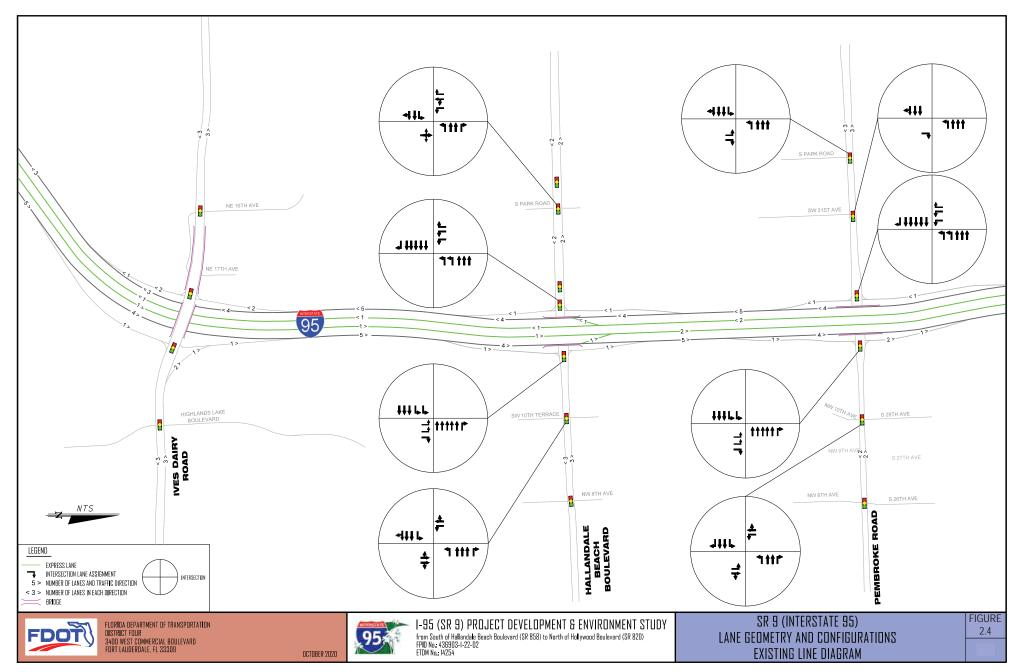


Figure 2.3 – I-95 Existing Roadway Section North of Pembroke Road



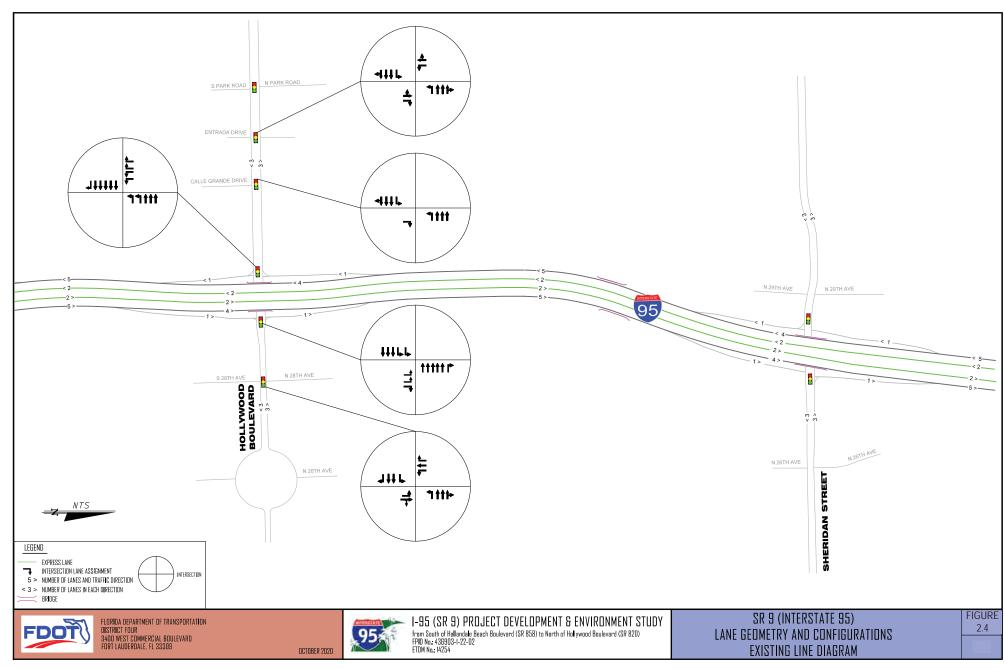




Table 2.1 – Summary of Existing Limited Access Right of Way

| I-95 Roadway Section | Right of Way Width (feet) |
|---|------------------------------|
| Miami-Dade/Broward County Line – Hallandale Beach Boulevard | 303 |
| Hallandale Beach Boulevard – Pembroke Road | 300 |
| Pembroke Road – Hollywood Boulevard | 315 |
| Hollywood Boulevard – Johnson Street | 343 |

Source: FDOT ROW Survey

3.0 PROJECT ALTERNATIVES

Alternatives evaluated during the PD&E Study include the No-Build Alternative and two Build Alternatives. Alternatives were developed and evaluated based on the ability to meet the project purpose and need.

3.1 NO-BUILD ALTERNATIVE/NO ACTION ALTERNATIVE

The No-Build Alternative (also referred to as "No Action") includes the existing transportation network and any funded, planned or programmed improvements open to traffic by the design year. The No-Build Alternative includes only those improvements that are elements of the MPO's Transportation Improvement Program, the 2045 Cost Feasible LRTP, the FDOT's Adopted Five Year Work Program, any local government comprehensive plans and/or any development mitigation improvement projects that are elements of approved development orders.

The No-Build Alternative includes currently planned and programmed improvements. One of the programmed improvements are the safety short-term interim improvements at the Hallandale Beach Boulevard, Pembroke Road and Hollywood Boulevard interchanges. The No-Build Alternative includes the ongoing District Four I-95 Express Phase 3C Construction Project between south of Hollywood Boulevard and north of I-595. This construction project will add additional express lane access points (northbound egress and southbound ingress) within the Hollywood Boulevard Interchange. The No-Build Alternative also includes the District Six I-95 Planning Study between US 1 (Downtown Miami) and the Miami-Dade/Broward County Line. This planning study is proposing to add



mainline capacity and interchange improvements by the design year of this project.

This alternative is considered to be a viable alternative to serve as a comparison to the study's proposed build alternatives.

The No-Build Alternative roadway sections are the same as the existing sections plus any future planned improvements. I-95, within the study limits, consists of eight 11 to 12-foot wide general use lanes (four lanes in each direction), four 11-foot wide dynamically tolled express lanes (two in each direction), 12-foot wide auxiliary lanes at selected locations, 12-foot wide paved outside shoulders, 6 to 11-foot wide paved inside shoulders, a 2-foot wide median barrier wall, and outside roadway guardrails. The express lanes are buffer-separated from the general use lanes with express lane markers and a 3-foot wide buffer. *Figure 3.1* shows the roadway section north of Hallandale Beach Boulevard and *Figure 3.2* shows the roadway section north of Pembroke Road. *Figure 3.3* depicts the No-Build Alternative schematic line diagram.

3.2 BUILD ALTERNATIVE

Two build alternatives were evaluated to improve traffic operations within the study area for the I-95 mainline and interchanges. Build alternatives were developed with the goal of reducing congestion and delay while also maximizing the efficiency of the transportation system.

Alternative 1 – This alternative proposes braided ramps between interchanges to improve substandard weaving movements along I-95. In this alternative, the onramps from each interchange will remain unchanged. However, the off-ramps to Pembroke Road and Hollywood Boulevard in the northbound direction and to Pembroke Road and Hallandale Beach Boulevard in the southbound direction will be located one interchange prior to the destination interchange. For example, travelers destined northbound to Pembroke Road would use an exit ramp located just south of the Hallandale Beach Boulevard corridor right after the Hallandale Beach Boulevard off-ramp. The new exit ramp will continue separated from the I-95 mainline braiding over the Hallandale Beach Boulevard on-ramp and continuing along the right of way line until reaching the cross-street ramp terminal. This new exit ramp bypasses and avoids conflicts with the Hallandale

I-95 (SR 9) PD&E Study

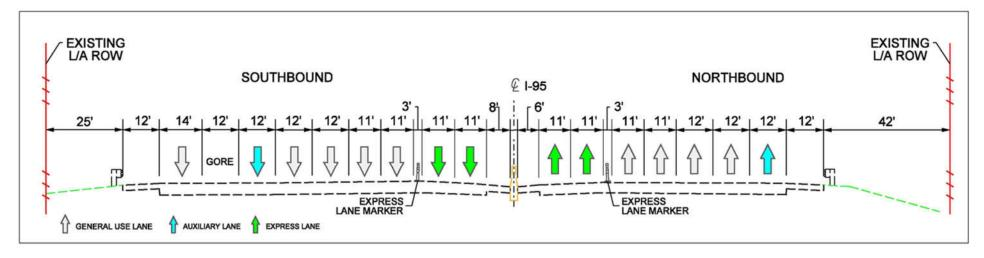


Figure 3.1 – I-95 No-Build Alternative Roadway Section North of Hallandale Beach Boulevard

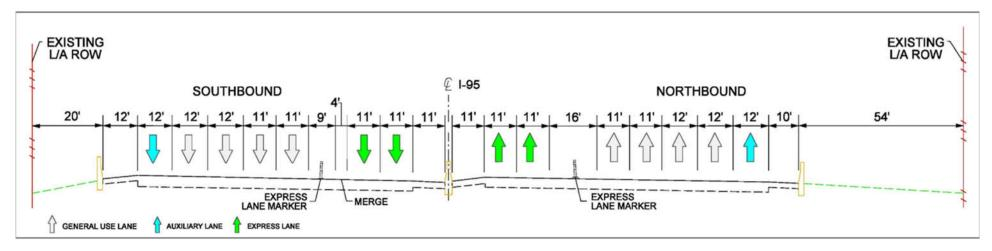
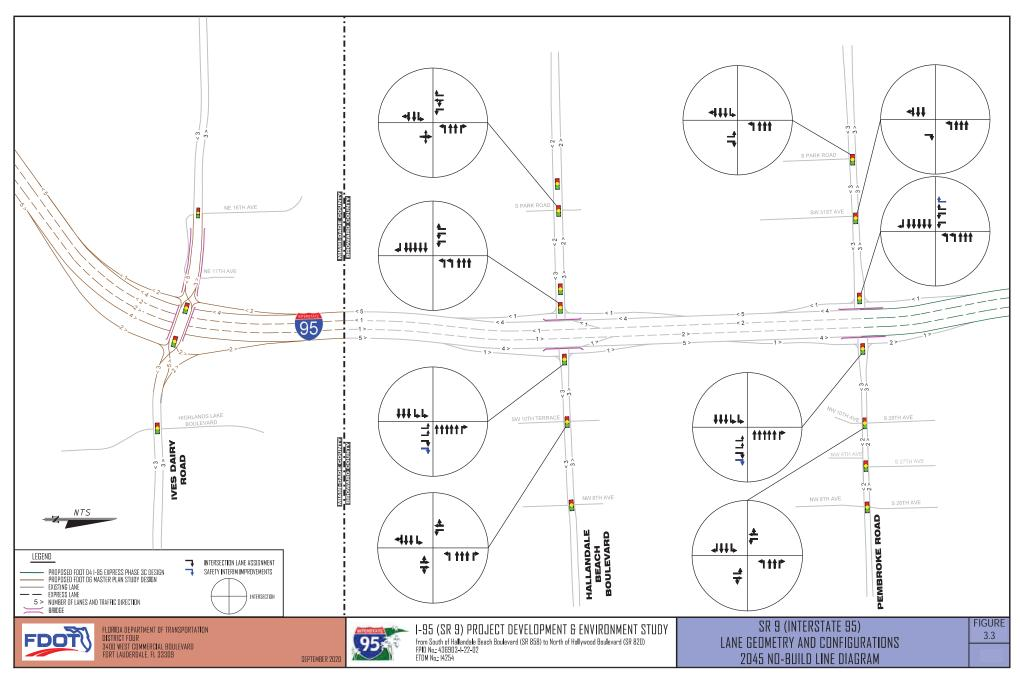
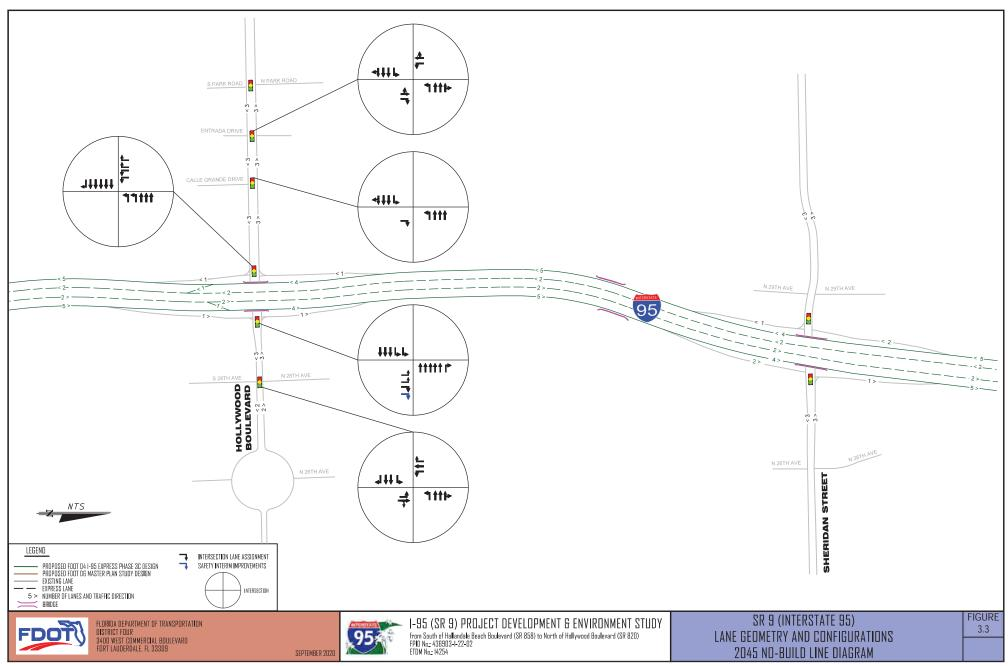


Figure 3.2 – I-95 No-Build Alternative Roadway Section North of Pembroke Road







Beach Boulevard on-ramp. The same design continues northbound to Hollywood Boulevard and southbound to Pembroke Road and Hallandale Beach Boulevard. *Figure 3.4* shows the roadway section north of Hallandale Beach Boulevard and *Figure 3.5* shows the roadway section north of Pembroke Road. *Figure 3.6* shows the schematic geometric layout of Alternative 1

Alternative 2 – This alternative proposes a collector distributor roadway system within the I-95 mainline project area. The collector distributor roadway system will remove the Pembroke Road Interchange from directly interacting with the I-95 mainline. In the northbound direction, all exiting traffic to Pembroke Road and Hollywood Boulevard will utilize a new collector distributor off-ramp just south of Hallandale Beach Boulevard. The collector distributor roadway system will extend to just north of Hollywood Boulevard serving the exit traffic to Pembroke Road, entry traffic from Pembroke Road and entry traffic from Hollywood Boulevard. In the southbound direction, the new collector distributor roadway system will not be continuous, it will end and begin at Pembroke Road. The first section combines the off-ramps to Hollywood Boulevard and Pembroke Road and the second section moves the Pembroke Road on-ramp to enter I-95 south of the Hallandale Beach Boulevard on-ramp. Figure 3.7 shows the roadway section north of Hallandale Beach Boulevard and Figure 3.8 shows the roadway section north of Pembroke Road. Figure 3.9 shows the schematic geometric layout of Alternative 2.

Widening and turn lane modifications at the ramp terminals were evaluated to facilitate the ramp modifications and improve the access and operation of the interchanges. These improvements are the same in both alternatives.

3.3 PREFERRED ALTERNATIVE

The preferred alternative for the I-95 corridor is Alternative 2. Alternative 2 was selected based on the alternative alignment analysis and the evaluation results summarized as part of the PD&E Study. Alternative 2 will add the capacity improvements necessary to improve traffic operations, safety, transit, system linkage, modal interrelationships, transportation demand, social demand, economic development, interchange access and emergency evacuation. Alternative 2 is the most prudent when compared with Alternative 1 for the following reasons:

I-95 (SR 9) PD&E Study

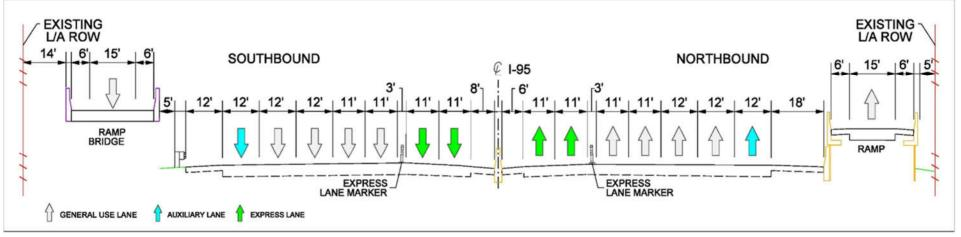


Figure 3.4 – I-95 Alternative 1 Roadway Section North of Hallandale Beach Boulevard

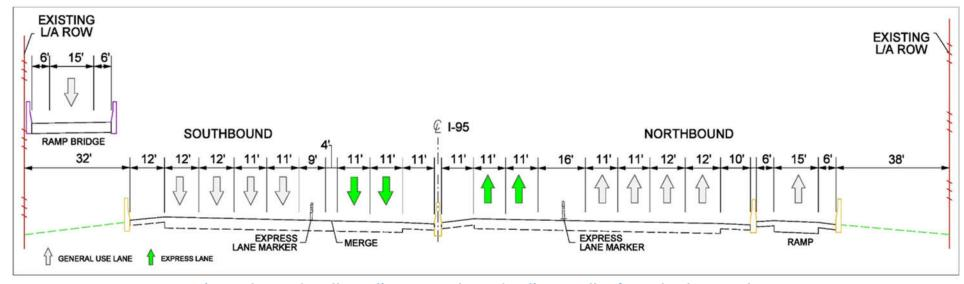
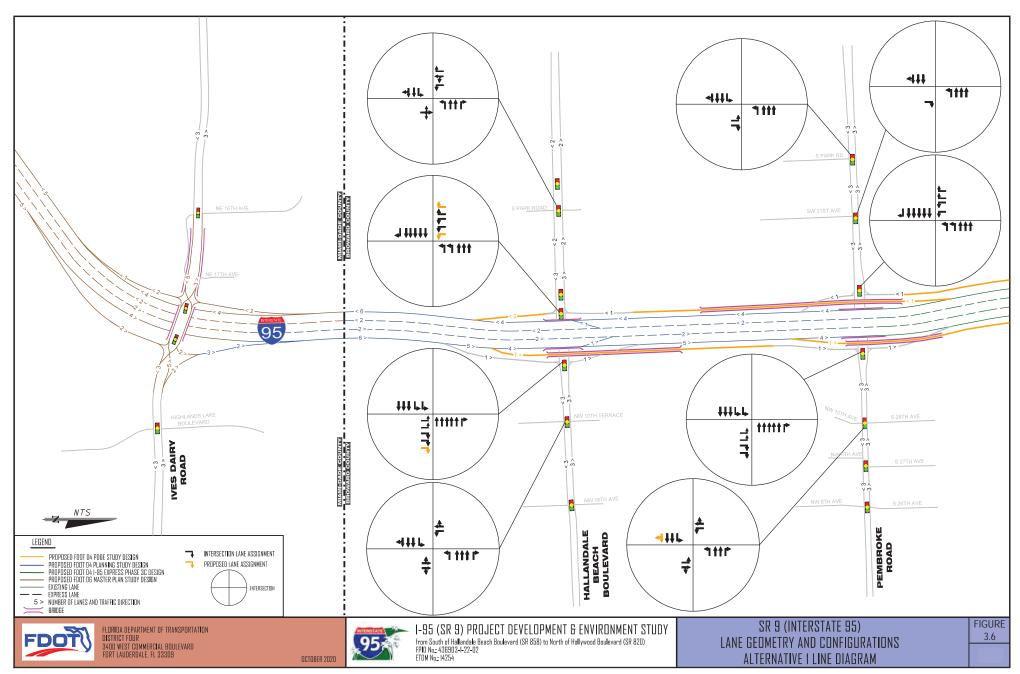
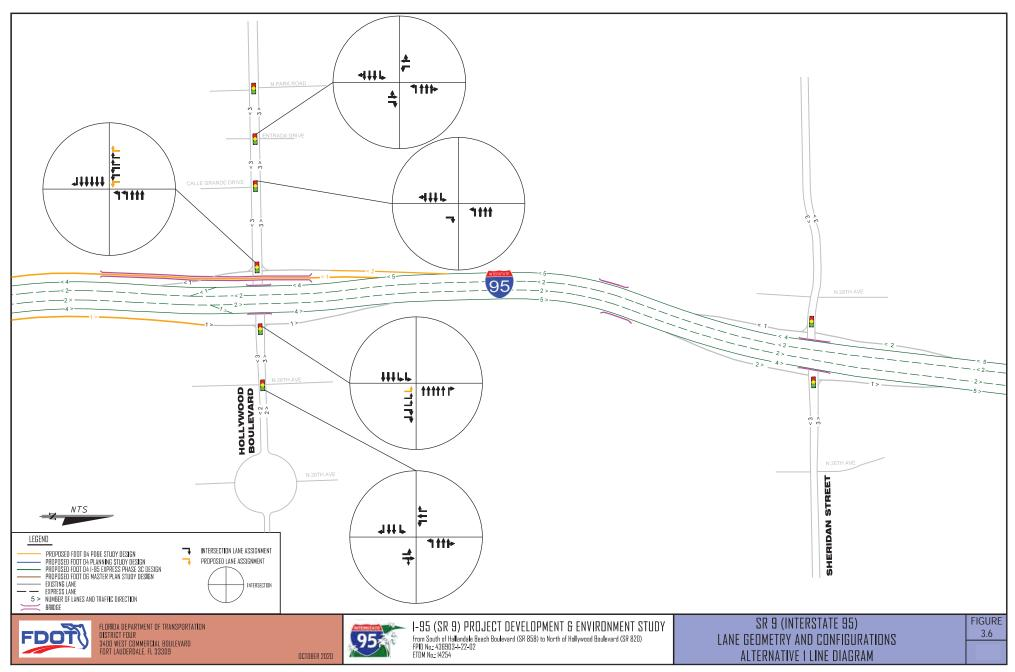


Figure 3.5 - I-95 Alternative 1 Roadway Section North of Pembroke Road







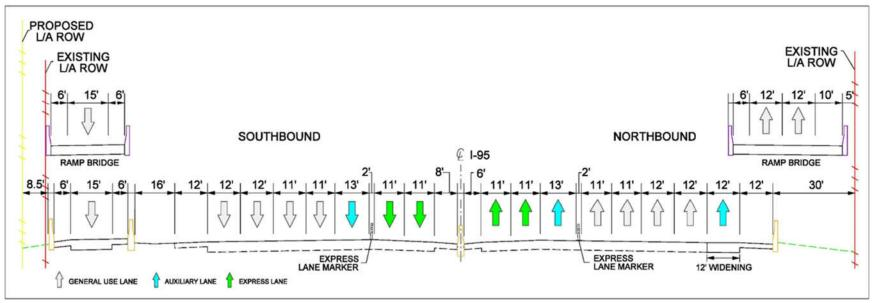


Figure 3.7 – I-95 Alternative 2 Roadway Section North of Hallandale Beach Boulevard

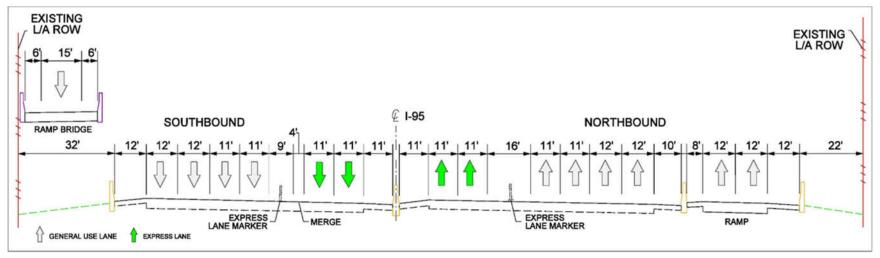
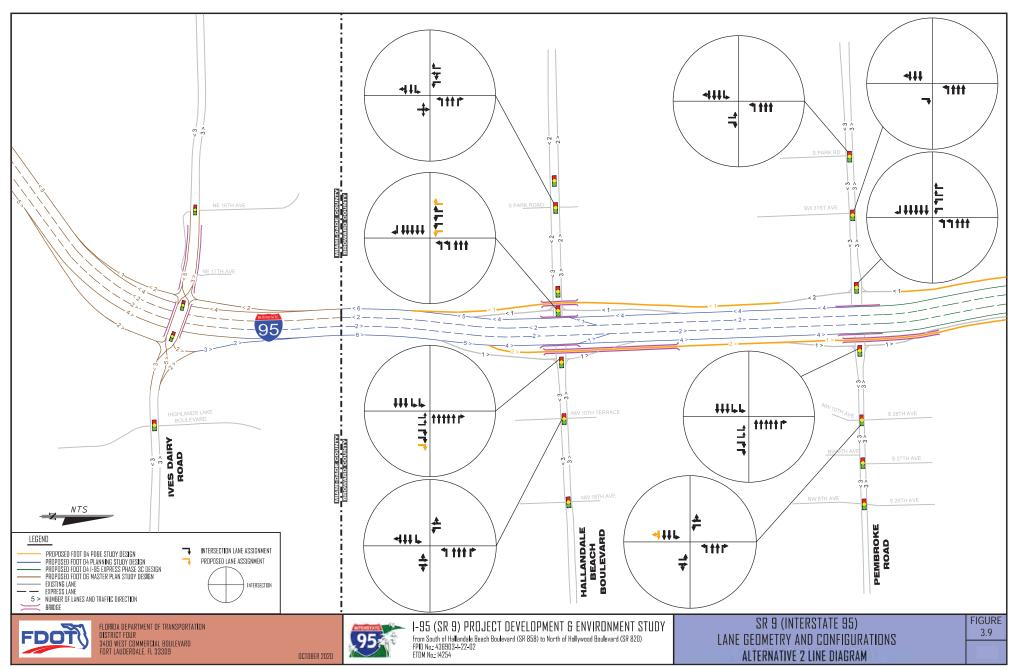
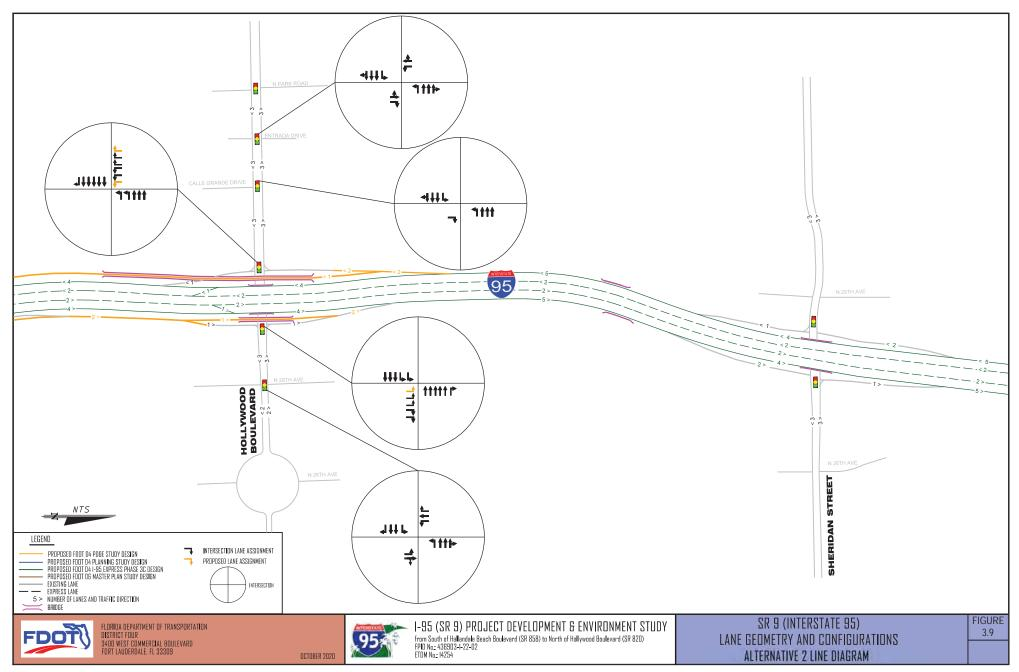


Figure 3.8 – I-95 Alternative 2 Roadway Section North of Pembroke Road







- Removing the Pembroke Road interchange from directly interacting with I-95 improves the mobility and access in and out of Pembroke Road and adjacent roadways.
- Reduces the number of entrances and exits to and from I-95, which improves the overall operations of the I-95 mainline, ramps, and interchanges.
- Reduces long-term crashes related to heavy congestion, mainline weaving maneuvers, mainline and ramp speed differentials, and interstate access.
- The collector distributor roadway system removes I-95 mainline traffic, which provides more capacity to several mainline segments of I-95.
- Provides the ability to enhance/improve bus service, which offers an alternative to auto travel and addresses needs of low-income users and disadvantaged groups.
- Provides more off-ramp storage and requires less signage on the mainline due to less access points.
- Lower construction cost.

4.0 METHODOLOGY

A Level I Contamination Screening Evaluation was conducted for the project in accordance with *Part 2*, *Chapter 20* (revised July 1, 2020) of the PD&E Manual. A preliminary evaluation of the project area was conducted to determine potential contamination from properties or operations located within the vicinity of the project corridor. Potentially contaminated sites within a 500-foot buffer from the ROW line were identified and evaluated. Contaminants include petroleum products, dry-cleaning solvents and other hazardous materials. Non-landfill solid waste facilities were evaluated within 1000 feet and Comprehensive Environmental Response, Compensation, and Liability Act (CERCLA), National Priorities List (NPL) Superfund sites and landfills were evaluated within 1/2-mile. This evaluation consisted of the following tasks:

• Review of historic aerial photographs



- Review of available government regulatory agency database information for sites of potential environmental concerns listed within FDOT PD&E Manual recommended search distances
- Pedestrian/windshield survey of the project corridor and adjacent properties for the previous alternatives as well as the preferred alternative
- Review of the Broward County Property Appraiser's online database
- Telephone interviews with tenants, local and State government officials (See Section 7.2).

The evaluation included an assessment to identify and evaluate sites in the vicinity of the project corridor that contain petroleum products, hazardous materials or other potential sources of contamination that may present a risk to the project.

Hazardous materials surveys for asbestos containing materials and metal-based coatings were not included in this evaluation, but are recommended during final design as existing bridge widenings are proposed.

4.1 HISTORICAL AERIAL PHOTOGRAPH REVIEW

Historical aerial photographs were reviewed to identify historical land use/activities along the project corridor that may pose potential contamination concerns. Aerial photographs were obtained from the University of Florida Digital Collection (UFDC), FDOT and Google Earth (1952 – 2019). A summary of historical aerial review is provided in **Section 7.1**. Sites identified as a concern are included in the discussion in **Section 7.2**.

4.2 REGULATORY FILE REVIEW

A database review/search report was obtained from Environmental Record Search (ERS) for the I-95 corridor on March 20, 2017. The ERS Summary Report is included in **Appendix A**. This report provides locations of sites with known or potential contamination based on a number of federal and state databases, including:

- Federal NPL Site List
- Federal Delisted NPL Site List



- Federal Comprehensive Environmental Response, Compensation, and Liability Information System (CERCLIS) List
- Federal CERCLIS No further Remedial Action Planned (NFRAP) Site List
- Federal Resource Conservation and Recovery Act (RCRA) Corrective Action (CORRACTS) Facilities List
- Federal RCRA non-CORRACTS TSD Facilities List
- Federal RCRA Generators List
- Federal Emergency Response Notification System (ERNS) List
- State- and Tribal-equivalent CERCLIS
- State and Tribal Landfill and/or Solid Waste Disposal Site Lists
- State and Tribal Leaking Storage Tanks Lists
- State and Tribal Registered Storage Tank Lists
- State and tribal Voluntary Cleanup Sites
- Local lists of Hazardous Waste / Contaminated Sties
- Other Ascertainable Records

Individual contaminated sites were reviewed, and desktop information updated in July 2021, as applicable. The updated desktop review was conducted online using the Broward County Environmental Inquiry and Resource System (ENVIROS) database, Broward County GeoHub, Miami Division of Environmental Resource Management (DERM) Department of Regulatory and Economic Resources (RER) database, Florida Department of Environmental Protection (FDEP) OCULUS and Information Portal, FDEP Contamination Locator Map, FDOT Efficient Transportation Decision Making (ETDM) Environmental Screening Tool (EST), Florida Department of Health (FDOH) Well Surveillance Mapping Site, and United States (US) Environmental Protection Agency (EPA) Facility Index System (FINDS). File reviews were supplemented with telephone conversations with Agency representatives.

A detailed discussion of the potential contamination sites identified during this contamination screening evaluation is provided in **Section 7.2**.

4.3 FIELD REVIEW

Initial pedestrian/windshield surveys of the project study area were conducted on March 13, 2017, to identify potential sites or areas with indications of past or present contaminant storage, use, generation, or disposal. Follow up field reviews were conducted on November 29, 2018, August 14, 2020, and November 18, 2020, to update and/or verify previous data collected. The potential



contamination sites were visually examined to the extent of available access for evidence of contamination. Known and potentially contaminated sites within the project study area were visually inspected for stressed vegetation, vent and fill pipes, accumulated areas of debris, evidence of buried materials, areas of soil staining, etc. (see **Section 7.2**). Current occupancy and operations at each site were verified during the field reviews. Photographs of typical existing sites are included in **Appendix B**.

4.4 AGENCY COORDINATION

As part of the ETDM process, comments were solicited from the South Florida Water Management District (SFWMD), Federal Highway Administration FHWA, EPA, and other federal, state and local agencies requesting a review of each agency's database for information relating to the identification of properties or businesses that use, store, or distribute petroleum products, hazardous wastes, or other regulated materials, or potentially contain environmental contamination, that may be located within or adjacent to the existing or proposed FDOT ROW associated with the project corridor. To date, responses have been received from the SFWMD, FHA, and EPA. All the agency comments received to date are discussed in **Section 7.5** and in the ETDM Progress Summary Report. Copies of agency correspondence and relative sections of the ETDM Progress Summary Report are provided in **Appendix C**.

A community meeting was held by the EPA on January 19, 2021, to discuss their proposed preferred cleanup alternative for Petroleum Products Corporation (Superfund) site cleanup located at 3130 SW 19th Street, Pembroke Park, Florida. Agencies present during the meeting included the EPA Region 4, FDEP and FDOT District IV. A detailed discussion of this community meeting is included in **Section 7.2**.

4.5 POTENTIAL CONTAMINATION RISK RATING

Based on the compilation of data collection activities described above, and the distance and direction of a site from the project corridor, each site was assigned a risk rating based on the rating system specified in the FDOT PD&E Manual, Part 2, Chapter 20. This rating system expresses the degree of concern for potential contamination impacts to the project's cost and schedule. Each site was



assigned a contamination rating of No, Low, Medium or High based on the following criteria:

- No: A review of available information on the property and a review of the conceptual or design plans indicates there is no potential contamination impact to the project. It is possible that contaminants had been handled on the property. However, findings from the contamination screening evaluation or sampling and testing results indicate that contamination impacts are not expected.
- Low: A review of available information indicates that former or current
 activities on the property have an ongoing contamination issue, has a
 hazardous waste generator identification (ID) number, or handles
 hazardous materials in some capacity. However, based on the review of
 conceptual or design plans and/or findings from the contamination
 screening evaluation or sampling and testing results, it is not likely that there
 would be any contamination impacts to the project.
- Medium: After a review of conceptual or design plans and findings from a contamination screening evaluation or sampling and testing results, a potential contamination impact to the project has been identified. If there is insufficient information (such as regulatory records or site historical documents) to make a determination as to the potential for contamination impact, and there is reasonable suspicion that contamination may exist, the property should be rated at least as a "Medium". Properties used historically as gasoline stations and which have not been evaluated or assessed by regulatory agencies, sites with abandoned in place underground petroleum storage tanks or currently operating gasoline stations should receive this rating.
- High: After a review of all available information and conceptual or design plans, there is appropriate analytical data that shows contamination will substantially impact construction activities, have implications to ROW acquisition or have other potential transfer of contamination related liability to the FDOT.



5.0 LAND USE

Existing land use within, and adjacent to, the project corridor was mapped using the Land Use layer from the SFWMD Geographic Information System (GIS) Data Catalog. Land use within the ROW is transportation (road and highway) with supporting features such as drainage swales and ponds. The primary land uses adjacent to the project corridor comprise developed properties, such as commercial, light industrial, residential, institutional facilities, and recreation/open space (e.g., golf courses). *Figure 5.1* illustrates the existing land use and cover within a quarter-mile of the project corridor.

6.0 HYDROLOGIC FEATURES

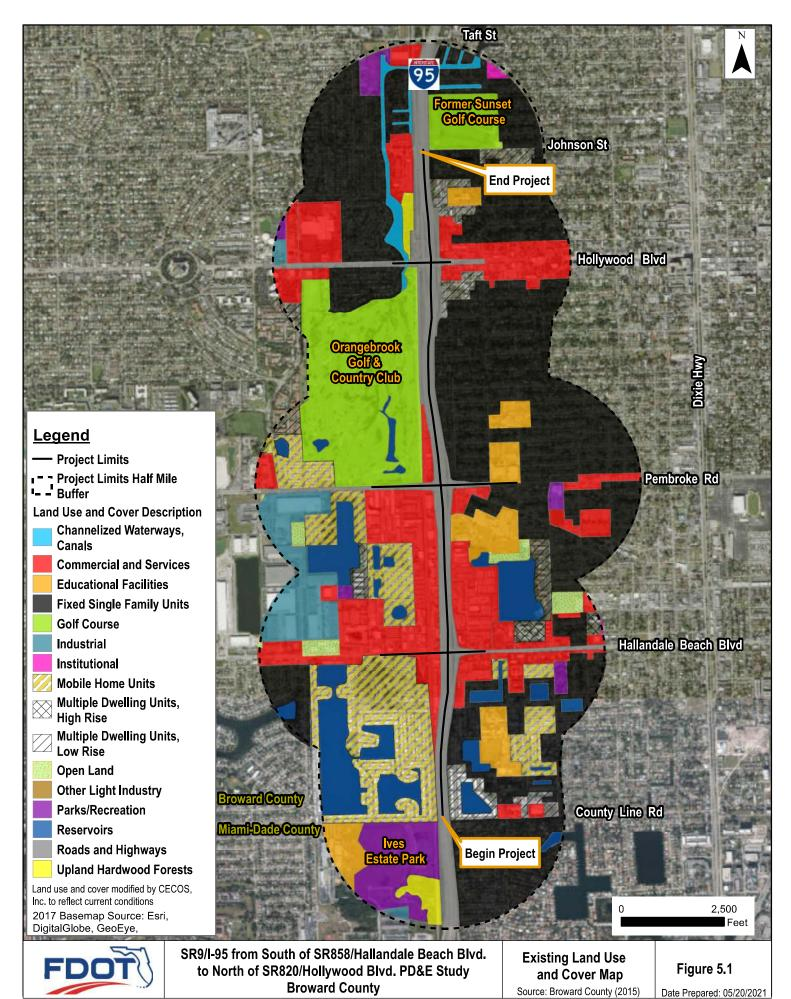
6.1 SOILS

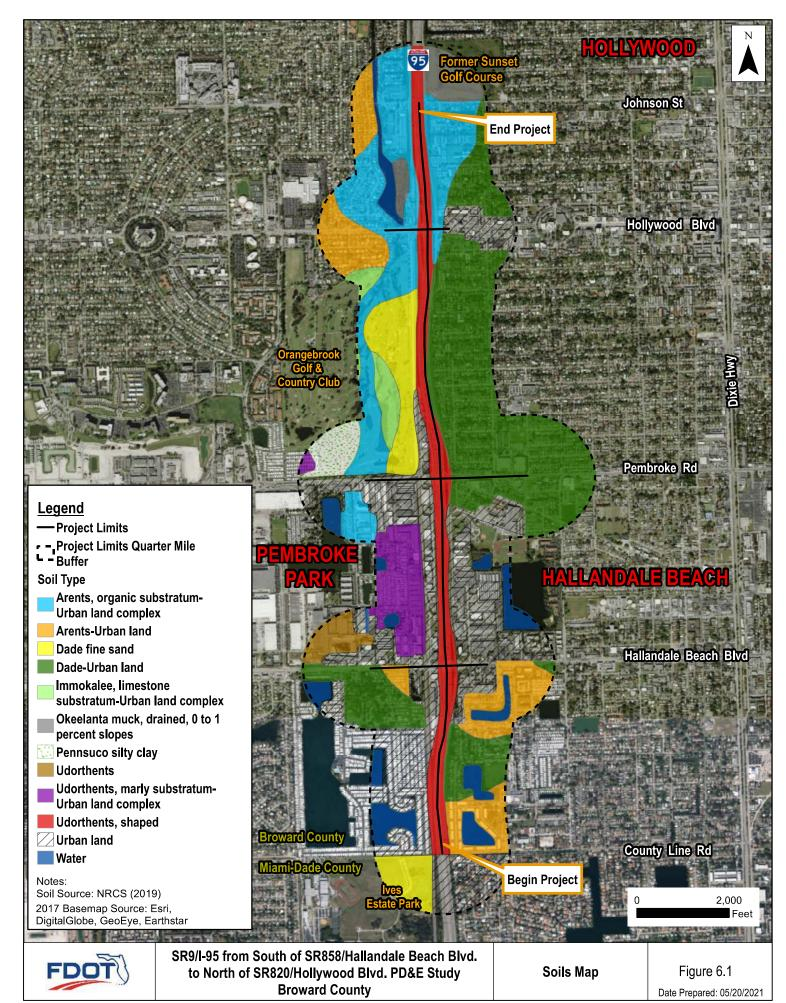
Based on the Soil Survey of Broward County, Florida (NRCS 1984), mapped soil types within close proximity to proposed improvements are classified in **Table 6.1**, and shown in **Figure 6.1**.

According to the Hydric Soils of Florida Handbook (Hurt, 2007), five (5) of the eleven (11) soil types identified listed above in **Table 6.1** are classified as hydric; the remaining six (6) types are classified as non-hydric. Hydric soils are typically characterized as poorly to very poorly drained muck or sandy soils. The majority of areas within and adjacent to the project corridor have been disturbed by residential and infrastructure development, and these areas may not currently exhibit historic soil conditions.

6.2 HYDROLOGY

The Biscayne Aquifer underlies the project area as well as the entire Broward County. The Biscayne Aquifer is a sole source aquifer for drinking water in Broward County. The Biscayne aquifer is a surficial, unconfined aquifer, which extends from the ground surface to a depth of 240 feet along the eastern coastline (U.S. Geological Survey (USGS) Atlas 2000). The water table fluctuates from two (2) to four (4) feet above mean sea level. This aquifer is recharged through infiltration of precipitation and surface water. A sequence of low-permeability, largely clay





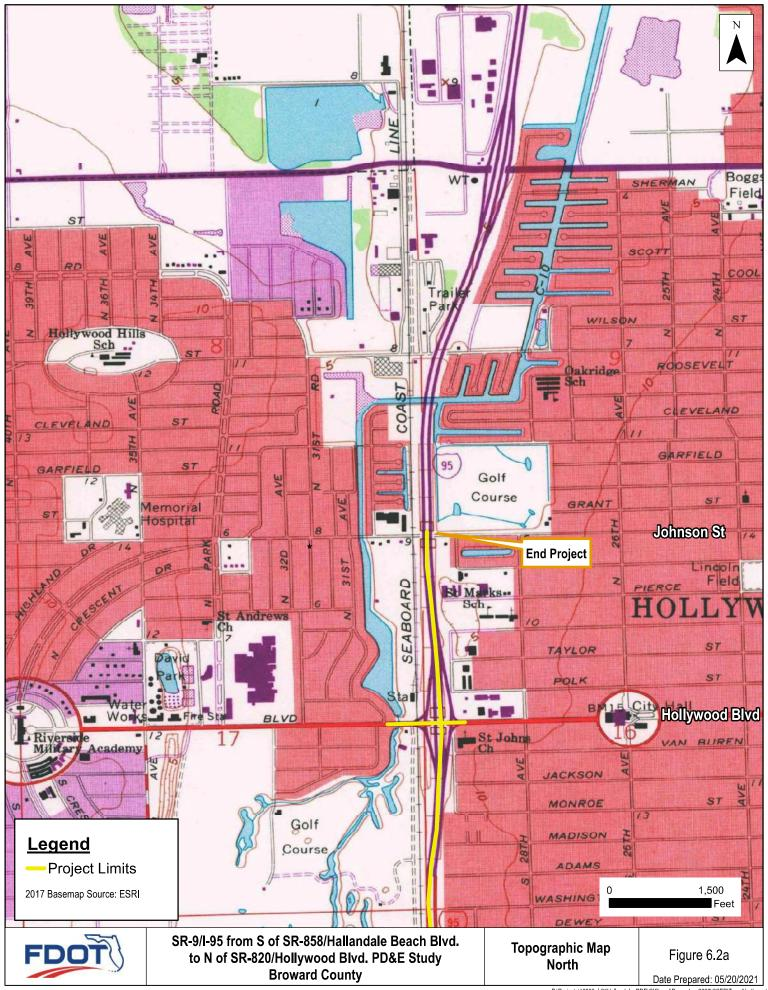
I-95 (SR 9) PD&E Study

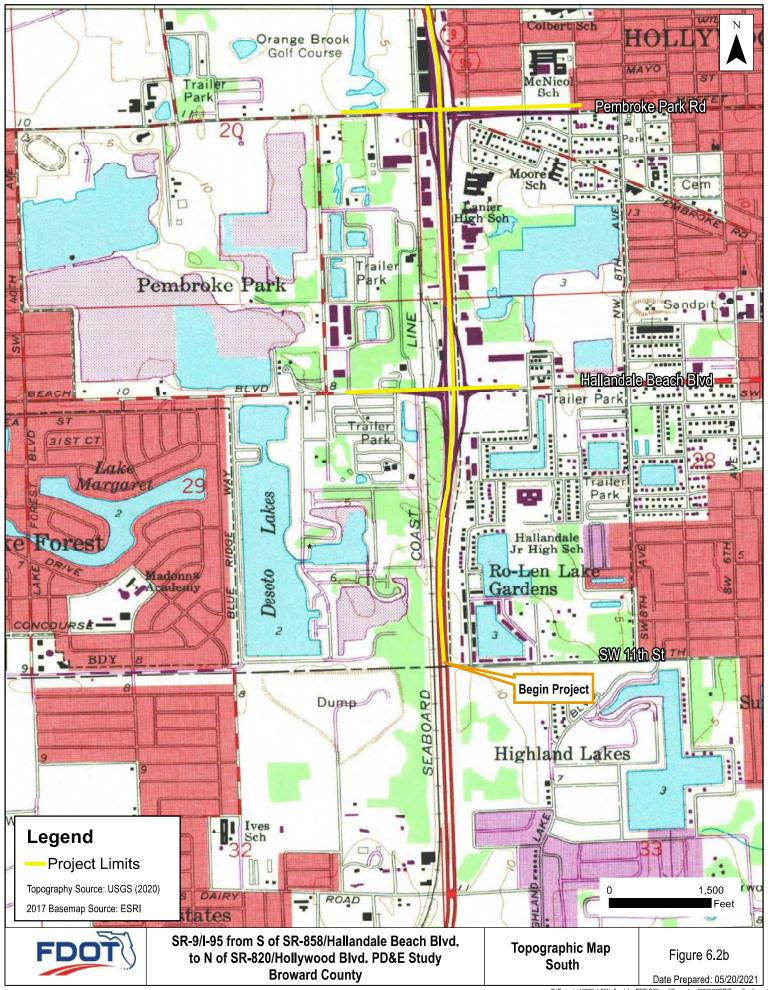
Table 6.1 - Mapped Soils within a quarter-mile of the Project Corridor

| Soil Name | Hydric Rating | Percent Cover (%) |
|---|---------------|-------------------|
| Arents, organic substratum-Urban land complex | No | 13.15 |
| Arents-Urban land complex | No | 8.41 |
| Dade fine sand | Yes | 5.46 |
| Dade-Urban land complex | Yes | 24.91 |
| Immokalee, Limestone Substratum-Urban Land Complex | Yes | 1.60 |
| Okeelanta muck, drained, frequently ponded, 0 to 1 percent slopes | Yes | 2.15 |
| Pennsuco Silty Clay Loam | Yes | 1.42 |
| Udorthents | No | 1.37 |
| Udorthents, marly-Urban land complex | No | 3.84 |
| Udorthents, shaped | No | 7.77 |
| Urban land | No | 24.72 |
| Water | Yes | 5.20 |

deposits about 1000 feet thick separates the Biscayne aquifer from the underlying Floridian aquifer system. The groundwater and surface water form an integrated hydrologic system, the SFWMD utilizes a system of canals, levees, control structures, pumping stations and water conservation areas to manage freshwater resources. Regional groundwater generally flow in the southeast direction however, influences from local geology and topography can change the direction of groundwater flow. The specific groundwater flow beneath the subject property can only be determined by field methods such as the installation of monitoring wells and the measuring of hydrostatic pressure. USGS (1994) North Miami, Florida, 7.5 Quadrangle Topographic Maps are shown in **Figures 6.2a** and **6.2b**. Based on the 1994 topographic map, the surface elevation is approximately 5 – 10 feet above sea level.

Twelve man-made surface waters, including drainage ponds are within 500 feet of the project. These include drainage ponds along the I-95 corridor and within







the three project interchanges. These other surface waters (OSW's) are primarily associated with commercial, residential, and golf course developments. A brief summary of the OSW's and associated maps, excerpted from the Natural Resources Evaluation (NRE) is contained in **Appendix D**.

6.2.1 Broward County Wellfield Protection Zones

The Broward County Wellfield Protection Program protects the aquifer by restricting land uses within the vicinity of the public wellfield. A section of the project corridor east of I-95's intersection with Pembroke Road, is located within the Broward County Wellfield Protection Zones in the City of Hallandale Beach. No other part of the study area is located within the wellfield protection zone (see *Figure 6.3*). All phases of work will comply with the requirements of *Chapter 27 Article XIII, Broward County Wellfield Ordinance*. Best Management Practices pertaining to construction will be followed to prevent adverse impacts to water quality.

6.2.2 USGS Wells

USGS groundwater wells located throughout Broward County. The four (4) wells in closest proximity to the project are illustrated in the USGS Groundwater Wells map in **Appendix E**. USGS wells G -2956 and G-4002 are located adjacent to the project corridor.

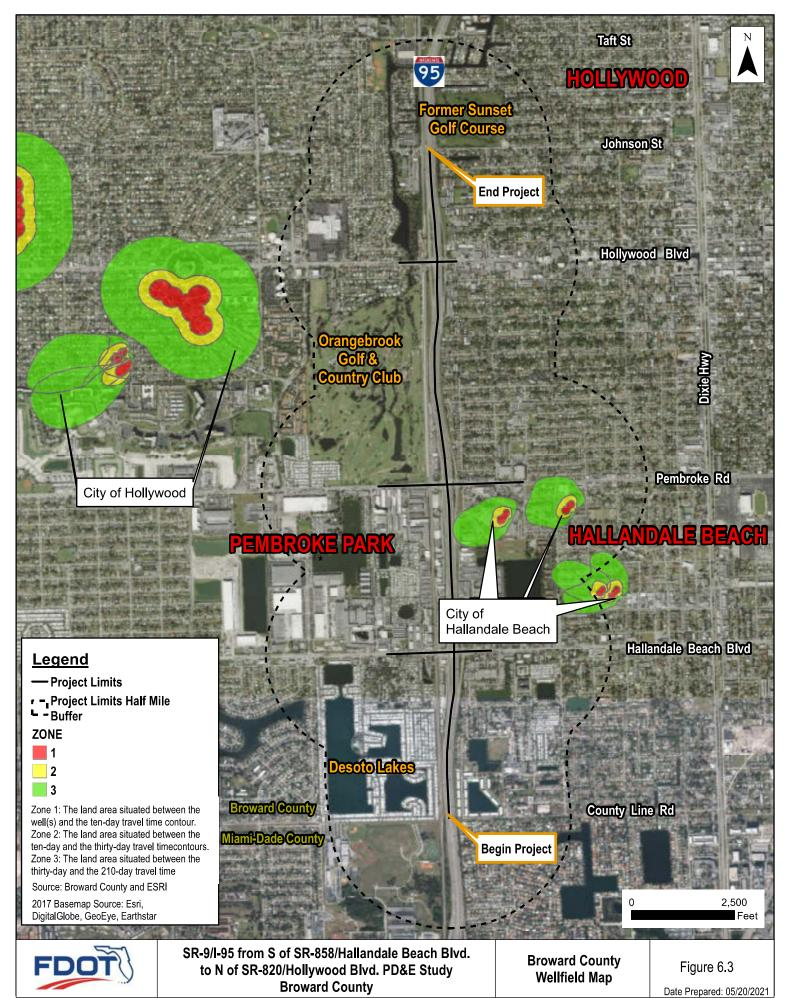
7.0 PROJECT IMPACTS

7.1 AERIAL PHOTOGRAPH REVIEW

A detailed review of the historical aerials obtained from 1952 to 2019 is provided below. Historical aerials were reviewed each year for significant changes and a summary provided at a frequency of once per five years, when available.

1952

A four (4) lane roadway appears in the approximate location of present day I-95. An existing railway, located within the project corridor and oriented north to south is also visible. Orangebrook Golf Course is visible adjacent to and west of the four-lane roadway and north of Pembroke Road. Sunset Golf Course is observed North of Johnson Street and east of the four-lane roadway.





1957

A four-lane road appears in the approximate location of present day I-95. Ojus Landfill, located 200 feet west of the four-lane road is visible. Dredging activities are shown at the present-day Desoto Lakes, approximately 350 feet west of the four lane road. Land use is primarily undeveloped at the southern portion of the project corridor. Residential/commercial development is visible along the northern half of the project corridor.

1961

Commercial development is visible along the corridor, on the west and east sides of the aforementioned four lane (in the approximate location of present day I-95). There is significant residential development along Hollywood Boulevard and Hallandale Beach Boulevard. The Desoto Lakes (see *Figure 6.2b*) are developed and surrounded by a mobile home park. Borrow pits are visible west of the project corridor and south of Pembroke Road. Commercial/industrial warehouses are developed, and Sunset Golf Course appears fully developed.

1969

I-95 is fully developed with multiple lanes and overpasses (first shown on USGS topographic maps as early as 1962). Excavation of a borrow pit lake is visible east of I-95, between Hallandale Beach Boulevard and Pembroke Road. Dredging activities are observed at the present day, Harbour Cove Brownfield Site. Bulk storage tanks and several pits are visible west of I-95 and south of Pembroke Road at the current Petroleum Products Corporation Superfund site.

1972

Significant commercial development is visible adjacent west and east of I-95. Ojus landfill is observed with vegetative overgrowth.

1979

A school is observed on the southeast corner of I-95 intersect with Pembroke Road. The current Superfund site (Petroleum Products Corporation) appears developed with warehouses.

1980

Two gasoline stations appear along Hallandale Beach Boulevard.



1986

Land use appears generally unchanged. The present-day Harbour Cove Brownfield site, located 100 feet north of Hallandale Beach Boulevard, appears backfilled.

1991

Additional earthwork around the borrow pits/lakes west of I-95 and south of Pembroke Road.

1992

Commercial development is observed at the northwest intersection of I-95 and Hallandale Beach Boulevard.

1995

The project corridor continues to be occupied by residential properties, golf courses, commercial properties, and a limited number of undeveloped parcels.

1999

Land use along the project corridor is generally unchanged. There appears to be backfilling activities at a borrow lake, north of Hallandale Beach Boulevard.

2003

The backfilled area north of Hallandale Beach Boulevard. Ives Estates Park is developed at the former Ojus Landfill.

2006

The project corridor and surrounding area appears similar to current conditions. The project corridor is fully developed with residential properties, golf courses, commercial properties, gasoline stations and auto repair shops. Construction of Harbour Cove Apartments located at the Harbour Cove Brownfield site is visible.

<u>2011</u>

Land use appears generally unchanged.

2016

Land use appears generally unchanged.



2020

The project corridor and surrounding properties appear similar to current conditions.

7.2 PROJECT IMPACT RESULTS

This section describes the potential contamination associated with each of the identified sites in the vicinity of the proposed project. Fifty-two (52) known or potentially contaminated sites were identified along the corridor and evaluated for potential impacts to the project. Known contaminated sites were confirmed by record search. Potentially contaminated sites were identified by field review and then researched to determine if file information was available. These sites were numbered in geographical order from south to north and west to east. Figure 7.1 (Overall Map), and Figures 7.1a, 7.1b and 7.1c illustrate the general locations and parcel boundaries of the known and potentially contaminated sites. Table 7.1 presents a brief summary of the details recovered from the record search and field review. Relevant documentation of contaminated sites assigned a risk rating of Medium or High are included in Appendix F.

At this time, dewatering is anticipated for bridge/structure construction and possibly for drainage and utility installation. The preferred alternative will require a dewatering permit from the FDEP/SFWMD, as most of the project corridor has contaminated sites within 500 feet of potential dewatering areas.

A brief description of the identified sites is provided below.

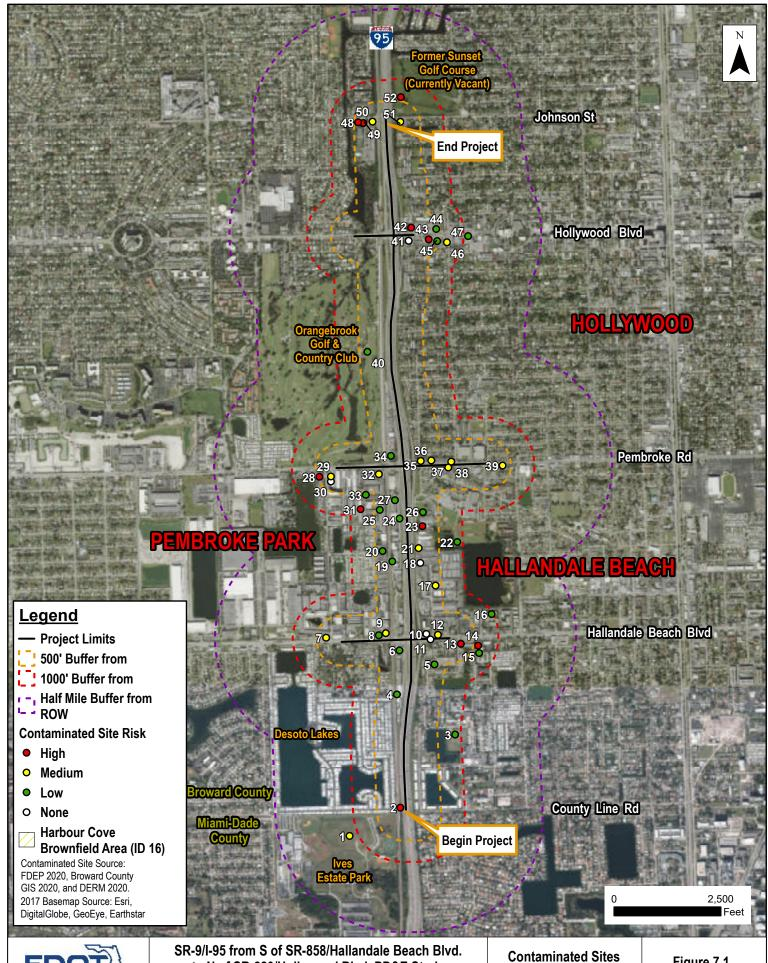
Site 1

City of North Miami Beach OJUS Landfill (currently Ives Estates Park) 20735 NE 16th Avenue

Miami, Florida

DERM Facility ID: 57134 / SW-1179 / File-12839

This site is located southwest of I-95 and County Line Road intersect, within 200 feet west of the project corridor. Based on the regulatory file review, the City of Miami Beach operated the Ojus Landfill from the late 1930s until 1978, receiving solid waste such as vegetative debris, bulk goods and household garbage. Several citations were issued for this facility for operating without a permit on July 30, 1975, trash disposal, trench excavation below the water table, trash dumping



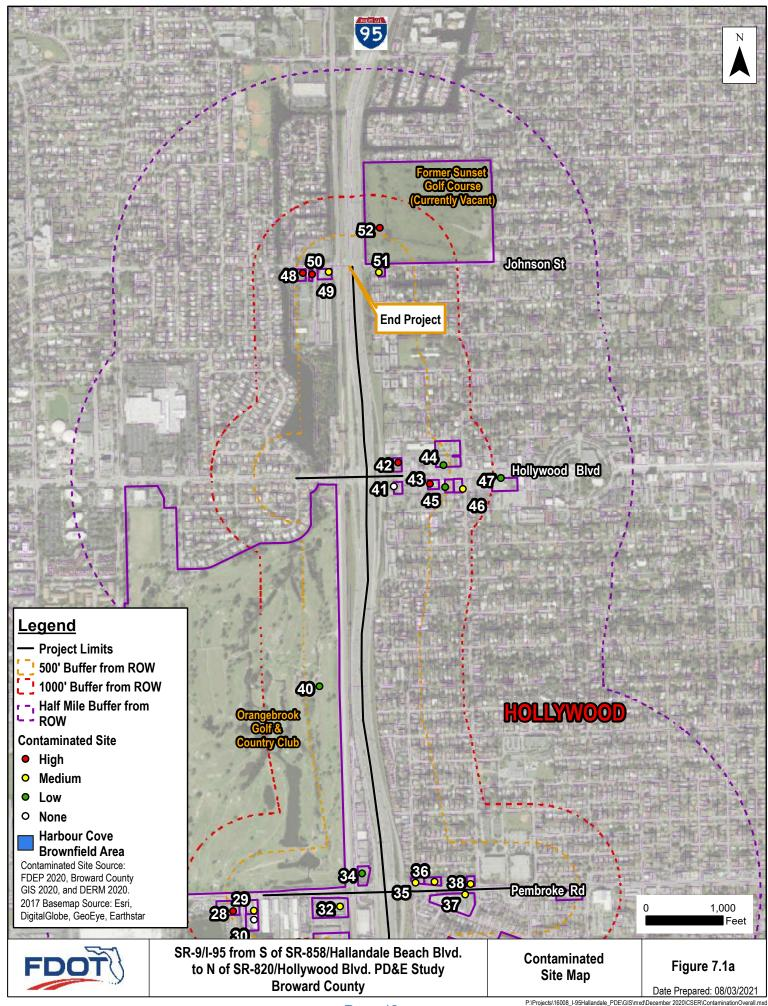


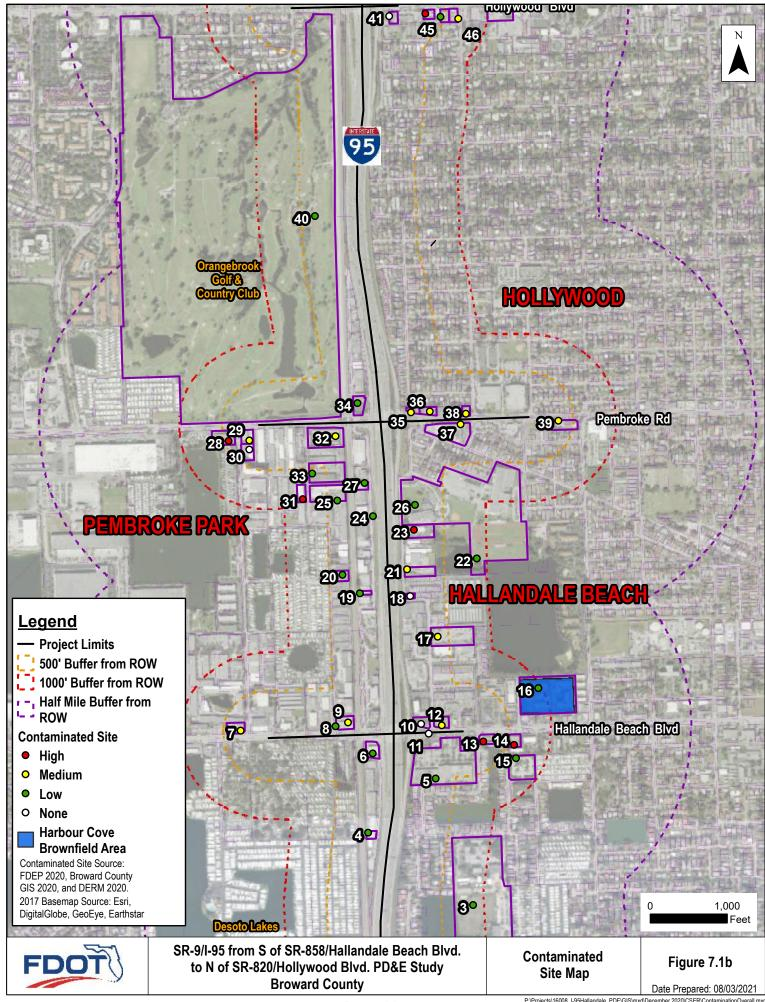
SR-9/I-95 from S of SR-858/Hallandale Beach Blvd. to N of SR-820/Hollywood Blvd. PD&E Study Broward County

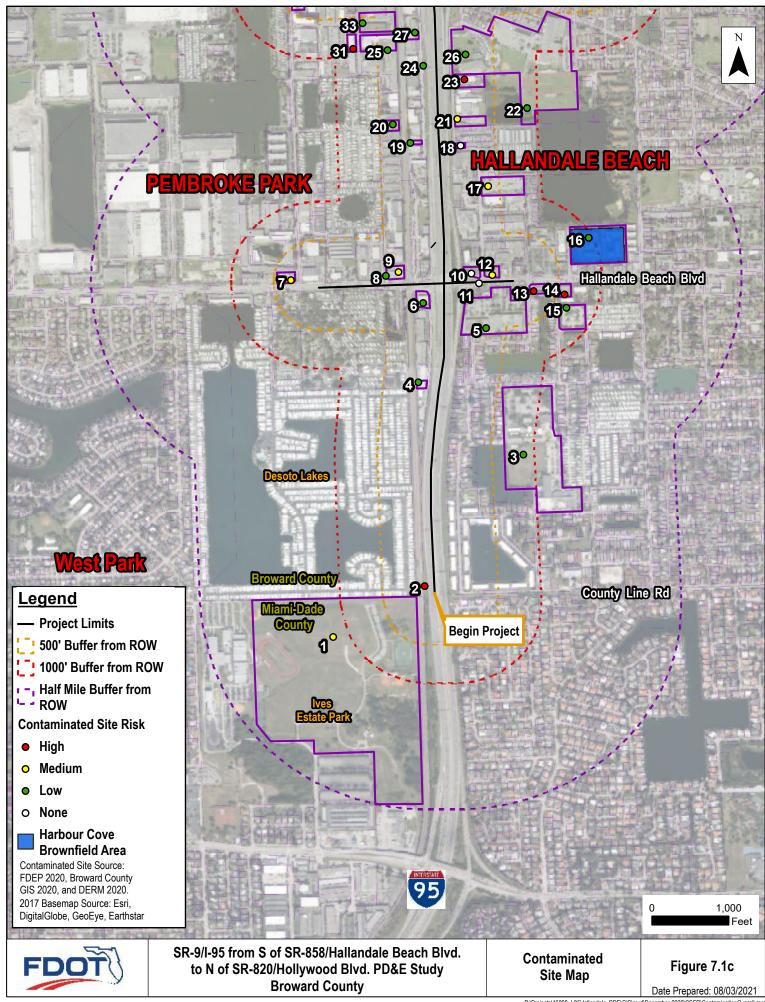
Contaminated Sites
Overall Map

Figure 7.1

Date Prepared: 08/03/2021







| Site ID | Name | Address | Current / Former Name | County Permit or ID Number | FDEP Facility ID | Type of Contamination | Storage Tanks | Distance (approximate) | Notes | Status | Risk Rating |
|---------|--|--|--|-------------------------------|---------------------|--|-------------------|--|--|---|----------------|
| 1 | City of North Miami Beach OJUS Landfill | 20735 NE 16th Avenue Miami, FL 33139 | Ives Estates Park (Current) | SW-1179/File-12839 | 57134 ERIC_15135 | Methane, ammonia | None registered | 200 feet west of I-95 ROW | 2016 data confirms contaminants above GCTLs. The site is a park. | Ongoing biennial groundwater monitoring for ammonia and annual groundwater monitoring for methane | М |
| 2 | Penn Tank Lines Inc. Roadside Spill | Southbound I-95 0.75 miles South of Exit 18 Hallandale Beach, FL 33020 | None | None Recovered | 9816414 | Petroleum | None registered | Southbound on I-95 (on shoulder), 0.75 miles south of exit 18 | Roadside spill of 2,000 gallons; Source removal of 465 tons of contaminated soil and 12,190 gallons of petroleum contact water. Assessment ongoing. | Assessment Ongoing | Н |
| 3 | City of Hallandale Beach DDMS #1 | Field Behind 1000 SW 3rd Street Hallandale Beach, FL 33009 | Gulfstream Academy at Hallandale Beach (Current) | None Identified | 99011 | None Recorded | None registered | 800 feet east of I-95 corridor | Field used as Disaster Debris Management Site. Facility listed on FDEP WACS as NFA. Identied as a field for Gulfstream Academy of Hallandale Beach during site reconnaisance. | NFA | L |
| 4 | Dubs and Tires | 2952 SW 30th Avenue Pembroke Park, FL 33009 | None Identified | No HW permit | None Recorded | None Recorded | None registered | 50 feet west of I-95 ROW | Auto tire and service station, providing AC, alignments, brakes, oil change, new tire and tire repair. Part of strip mall building. | Facility Active | L |
| 5 | Coin Laundry Dry Cleaners | 1059 W Hallandale Boulevard Hallandale Beach, FL 33009 | Laundry VIP | None Recovered | None Recovered | None Recorded | None Registered | 230 feet west of I-95 project corridor 494 feet south of West Hallandale Beach Boulevard | Facility operates as a laundry with drycleaning services. Drycleaning services performed at offsite location. | Facility Active | L |
| 6 | Advanced Auto Parts #9479 | 3000 W Hallandale Beach Boulevard Pembroke Park, FL 33009 | None Identified | HM-00485-19 00485 | None Recorded | None Recorded | None | 85 feet west of 195, Adajcent south of Hallandale Beach Boulevard | Facility maintains a HAZMAT License as a retail trade with battery exchange or hazardous waste. Hazardous waste maintained at this site includes petroleum products, batteries and fluorescent bulbs. | Facility Active | L |
| 7 | Gas Station Services Corp. | 3151 W Hallandale Beach Boulevard Pembroke Park, FL 33009 | Moil (Current) Mobil Hallandale Amoco-Subco Superstop Hallandale | 02181 ST-02181-20 | 9800048 | Petroleum | 3 USTs in service | Adjacent to the north side of the Hallandale Beach Boulevard corridor, 0,3 miles west of I-95 | No visible concern with petroleum/HAZMAT storage or spills during field survey. Minor non-compliance issues listed in 09/19 Facility Annual Compliance Inspection Report. Facility representative responded in May 2020 to provide evidence of a contractor hired to bring the facility in compliance. | Facility Active; Not in Compliance | М |
| 8 | Energy Dispatch LLC Tanker Truck Spill | East and West Sides of SW 31st Avenue & Hallandale Boulevard Pembroke Park, FL 33009 | None Identified | 09884 | 9803721 | Petroleum Hydrocarbons | None Registered | Adjacent to the Hallandale Beach Bou;levard project corridor, north of ROW | Roadside spill of 2000 gallons East and West sides of SW 31st Street; Source removal of 465 tons of contaminated soil and 12,190 gallons of petroleum contact water. SRCO issued 11/20/2003 for 01/26/2001 discharge. | SRCO Issued | L |
| 9 | Racetrac #491 | 3031 W Hallandale Beach Boulevard Pembroke Park, FL 33009 | Chevron | ST-02341-20 02341 | 9602003 9101088 | Petroleum Hydrocarbons | 3 USTs in service | Adjacent to the project corridor, north of ROW | SRCO issued 01/29/14 for DRF filed on 05/16/08; Facility in compliance per 11/19 Facility Annual Compliance Inspection Report | In compliance | м |
| 10 | Texaco #021-313-FISK'S | 1090 W Hallandale Beach Boulevard Hallandale Beach, FL 33009 | Swale #2 (Current) Mobil #03 | 09827 09693 | 8501967 8502027 | Petroleum | 6 USTs removed | Adjacent east of I-95 project corridor and adj north of Hallandale Beach Boulevard | Site not found in field. Currently a swale. EDI application filed for the former gasoline station11/88. NFA issues 06/1996. | Facility Closed | N |
| 11 | FL Dept. of Transportation | Hwy 858 & I-95 Hallandale Beach, FL 33010 | None Identified | None Identified | 9102665 | None Recorded | None Registered | Along median of Hallandale Beach Boulevard | Facility number appears to be created for reimbursement purposes. | No Action Required | N |
| 12 | Exxon | 1080 W Hallandale Beach Boulevard Hallandale Beach, FL 33009 | SF Service LLC, Shell, Hallandale Beach Club, Five Brothers LLC | ST-04662-20 04662 | 8502695 | Petroleum Hydrocarbons / Historic Release (Closed) | 3 USTs in service | Adjacent to project corridor, north of Hallandale Beach Boulevard | SRCO issued 08/03/06 for 12/02/2004 discharge; SRCO issued 11/18/97 for 05/03/1985 | Facility Active; In compliance | м |
| 13 | HB 1000-18 LLC | 1021 W Hallandale Beach Boulevard Hallandale Beach, FL 33009 | Strip Mall (Current) Shell, Fina, Citgo, 7-11, Amerika - OJ Gas Corp | 04094 | 8501728 | Petroleum Hydrocarbons | 6 USTs removed | Adjacent to project corridor, south of Hallandale Beach Boulevard ROW, 830 feet east of I-95 | 50 feet \$ of project corridor; 2018 groundwater sampling results above GCTLs within 50 feet of ROW and 2016 soil sample results below \$CTLs | Facility Closed; Remedial Action Ongoing | Н |
| 14 | Hallandale Beach U-Gas | 999 W Hallandale Beach Boulevard Hallandale Beach, FL 33009 | ВР АМОСО | ST-04111-20 04111 | 8502072 | Petroleum Hydrocarbons | 4 USTs in service | Adjacent to project corridor, south of Hallandale Beach Boulevard ROW | 60 feet S of project corridor; GW direction to the NW and 4 to 5 feet bls; 2018 soil and 2020 groundwater sample results above CTLs | Facility Active: NAM ongoing | Н |
| 15 | Hallandale Auto Care | 99 SW 10th Avenue Hallandale Beach, FL 33009 | None Identified | HM-02498-20 02498 | None Recovered | None Recorded | None Registered | 200 feet southeast of W Hallandale Beach Boulevard project corridor | Facility operates as an auto repair shop. Waste materials includes used oil, solvents, coolants, oily rags and batteries. | Facility Active; In Compliance | L |
| 16 | Harbour Cove Associates (Brownfield) | 100 NW 9th Terrace Hallandale Beach, FL 33020 | None Identified | BF060401001 | ERIC_6725 | Petroleum | 6 USTs removed | 150 feet north of the Hallandale Beach Boulevard corridor | Facility issued SRCO in 2004 with institutional and engineering controls to restrict groundwater use onsite. SRCO w/ conditions recorded under DRC. Rehabilitated and Developed as multi-family residential apartments. | Facility Closed | L |

| Site ID | Name | Address | Current / Former Name | County Permit or ID Number | FDEP Facility ID | Type of Contamination | Storage Tanks | Distance (approximate) | Notes | Status | Risk Rating |
|---------|---|---|-------------------------------------|-----------------------------------|------------------|--------------------------------|------------------|---|---|---|----------------|
| 17 | Ansin Boulevard Dump | 310 Ansin Boulevard Hallandale Beach, FL 33009 | Recycling Center of Florida | None Recovered | 53352 | None recovered/recorde d | None registered | 400 feet east of I-95 | NFA status per Per FDEP SW Inventory Report. No violation history, 1988 GW sampling clean. Potential ammonia impacts in groundwater from Site 23 . FDEP issued offsite notice for GW impacts from former Hallandale Switch Facility. | Facility Closed | м |
| 18 | Wedgewood Holdings, Inc. | 400 Ansin Boulevard Hallandale Beach, FL 33009 | None Identified | | 9802375 | None Recorded | 1 UST removed | 250 feet east of I-95 | TCAR submitted 02/00 for a 4,000-gallon unleaded gasoline UST. Confirmatory soil and groundwater samples were below CTLs. | Facility Closed | Ν |
| 19 | Messingschlager Properties | 2514 SW 30th Avenue Hallandale Beach, FL 33009 | Richard Danvers Auto Shop | | 9401806 | Petroleum | 1 UST removed | 160 feet west of I-95 | DRF file 09/94 for unleaded gasoline release. Facility received eligibility for state-funded cleanup under the ATRP. An NFA was issued 06/05. UST removed 12/94. | Facility Active; NFA | L |
| 20 | 95 Warehouse LTD | 2401 SW 31st Avenue Pembroke Park, FL 33009 | Warehouse 1800 | 06862 | 8942651 | Petroleum Hydrocarbons | 2 USTs removed | 350 feet east of I-95 project corridor | SRCO issued 11/10 for 12/88 discharge | Facility Active; SRCO Issued | L |
| 21 | Gallo Marble Enterprises | 500 Ansin Boulevard Hallandale Beach, FL 33009 | Countertops of Broward (Current) | No HW permit | 8627989 | Ammonia | None registered | 120 feet east of I-95 | DRF filed 12/91 for soil contamination discovered during tank closure. SRCO granted in 01/06 for the 12/91 discharge. However, ammonia contamination documented in GW. Site has a Deed Restrictive Covenant to fulfill NFA/C requirements. No groundwater can be used onsite. | Facility Active; In compliance | М |
| 22 | Hallandale Beach Dump | 700 NW 7 Street Hallandale Beach, FL 33009 | Hallandale High School (Current) | | 99353 | Ammonia | None registered | 890 feet east of I-95 | Old dump listed in the BC Abandoned Dump Inventory, SW facility inventory lists facility class status as NFA. Site is closed and occupied by field behind Hallandale High School, Offsite ammonia impacts from Site 23. | Facility Closed | L |
| 23 | Imperial Marine Equipment | 600 Ansin Boulevard Hallandale Beach, FL 33009 | Hallandale Switch Facility | No HW permit; NF-2701 09924 | 9700906 | Ammonia | Yes | 60 feet east of ROW | Not found in field. Former Hallandale Switch facility with reported ammonia contamination in groundwater. FDEP issued notices to nearby properties for offsite contaminant migration. | Facility Closed; Contamination migrated offsite | н |
| 24 | Hallandale Beach City I-95 Pump Station | 2001 SW 30th Avenue Hallandale Beach, FL 33009 | None Identified | | 9809512 | None Recorded | 1 UST in service | Adjacent west of I-95 | 5,000 gallon diesel UST installed 07/07 to fuel generator/pump | Facility Active | L |
| 25 | BW Recycling | 2035 SW 31st Avenue Pembroke Park, FL 33009 | None recovered | None Recovered | None recovered | None Recorded | None registered | 350 feet west of I-95 project corridor | Within 1000 feet of the FDOT distance requirement for non-landfill solid waste sites. No activity observed outside facility. | Facility Active | L |
| 26 | James Lanier Education Center / Broward County School Board- S Area Education Center | 1050 NW 7th Court Hallandale Beach, FL 33009 | None Identified | 07879 | 9100221 | Petroleum | 1 UST removed | Adjacent east of I-95 | DRF filed 05/07 during tank closure of 2,500 gallon heating oil UST. NFA issued 07/08. | Facility Active; NFA | L |
| 27 | Orkin Extermination Co | 1820 SW 30th Avenue Hallandale Beach, FL 33009 | None Identified | HM-01149-19 01149 | 8502427 | None Recorded | 2 USTs removed | Adjacent west of I-95 | Pest Control Facility maintains HM license for pesticides and fluorescent bulbs. Two 4,000 gallon unleaded gasoline USTs removed in 04/87. Facility on septic. | Facility Active | L |
| 28 | Flowers Baking Company | 3262 Pembroke Road Pembroke Park, FL 33009 | Community Center | None Recovered | 8622371 | Petroleum | 1 UST removed | On the south side of the Pembroke Road | Identitied as a community center in field survey; 2015 groundwater sampling results exceed GCILs within 150 feet and some soil contamination near 150 feet. Design of RAP modification due to rebound concentrations above GCILs; PARM following operation of remedication system | Facility Closed; Remdiation Pending | н |

| Site ID | Name | Address | Current / Former Name | County Permit or ID Number | FDEP Facility ID | Type of Contamination | Storage Tanks | Distance (approximate) | Notes | Status | Risk Rating |
|---------|---|--|---|--|--------------------|----------------------------|--------------------------------------|--|---|--|----------------|
| 29 | Giant #177 | 3250 Pembroke Road Pembroke Park, FL 33009 | Mobil (Current) Pembroke Shell | 03546 ST-03546-20 | 9803165 | Petroleum | 3 USTs in service | On the south side of Pembroke Road | Clean, no auto services; In Compliance | Facility Active; In compliance | М |
| 30 | Broward Roofing Supply | 1751 S Park Road Hallandale Beach, FL 33009 | None Identified | None Recovered | 8627995 | None Recorded | 1 UST removed | 300 feet S of Pembroke Road, 1,260 feet west of I-95 | 2,000 leaded gasoline UST removed | Facility Active | N |
| 31 | Petroleum Products Corporation | 3130 SW 19th Street Pembroke Park, FL 33009 | Petroleum Park Warehouses; International Petroleum Corporation; National Oil Service of Florida | 54384655 ERIC_3796 54391722 09535 | 8732818 | Petroleum Hydrocarbons | Bulk Storage Tanks | 900 feet west of I-95 | Near residential community. Superfund site. Sludge and free product documented in groundwater. Proposed Remedial Action Plan preferred alternative comment period - EPA | Facility Closed; Remediation Pending; Monitoring Ongoing | Н |
| 32 | A&B Recycling | 1708 SW 31st Avenue Pembroke Park, FL 33009 | None recovered | 03206 HM-03206-20 | None Registered | None Recorded | None Registered | Adjacent on the south side of Pembroke Road project corridor | Within 1000 feet of the FDOT distance frequirement for non-landfill solid waste sites] Site seemed mismanaged and piles of recyclables/waste. Scrap metal yard with battery recycling. | Facility Active | М |
| 33 | Waste Connections - Pembroke Park Transfer Station | 1899 SW 31st Avenue Pembroke Park, FL 33009 | Choice Recycling Services of Broward; Pembroke Park Recycling and Transfer; Progressive Waste Solutions of FL, Inc.; Glori Allan Inc. | FL0000871996 00014 | 55464 105719 | None Recorded | None registered | 700 feet south of Pembroke Road project corridor | Waste processing facility receives construction and demolition debris, commercial waste, household waste, residential bulky waste, vegetative debris and yard trash. | Facility Active | L |
| 34 | All Weather Control, Inc. | 1505 \$ 30th Avenue Hollywood, FL 33020 | None Identified | None Recovered | 8628456 | None Recorded | 1 UST removed | Adjacent west of I-95 project corridor | 2,200 leaded gasoline UST removed | Facility Closed | L |
| 35 | Kosher Motors (Current) | 2829 Pembroke Road Hollywood, FL 33020 | Stevens Auto Service Center | 15905 01535 | 9500022 | None Recorded | 4 USTs removed | Adjacent to project corridor, south of Hallandale Beach Boulevard. | Dated structure and cluttered property, limited signs of industrial activity. Operates as an auto repair facility. DRF filed for contamination detected near a former waste oil tank. Facility remediated RA activities included soil excavation and three years of NAM. SRCO issued 01/15. | Facility Active; SRCO Issued | м |
| 36 | Family Tire Distributors | 2817 Pembroke Road Hollywood, FL 33020 | None Recovered | 15361 HM-15361-20 | None Registered | None Recorded | None registered | Adjacent on the north side of the Pembroke Road project corridor | Well managed building and material storage Maintains HM License for auto repair services | Facility Active | М |
| 37 | Italian Hoagie | 1051 W Pembroke Road Pembroke Park, FL 33010 | Texaco Station | 04369 | 8732177 | None Recorded | 2 USTs abandoned in place | Adj S of Pembroke Road | Facility historically operated as a Texaco gasoline station. Two USTs are suspected to be abandoned in place. No additional information found. | Facility Closed | М |
| 38 | Shell FCE #3828 | 2801 Pembroke Road Pembroke Park, FL 33020 | First Coast Energy | 03950 ST-03950-20 | 8502153 | Historic Release Closed | 2 USTs in service, 4 USTs removed | Adjacent on the north side of the Pembroke Road project corridor; No recorded Restrictive Covenant | Active gasoline operations. SRCO issued 03/17 for 07/98 discharge | Facility Active; In Compliance | М |
| 39 | Orion Pembroke | 1011 NW 8th Avenue Hallandale Beach, FL 33009 | R.U.N LLC BP Amoco #1866 | 06740 ST-06740-19 | 9807438 9807672 | None Recorded | 3 USTs in service | Adjacent on the south side of the Pembroke Road project corridor | Clean, no auto service; In compliance Facility is on septic | Facility Active; In Compliance | м |
| 40 | Orangebrook Country Club | 4000 Entrada Street Hollywood, FL 33021 | None Identified | 01360 HM-01360-20 | 8944879 | None Recorded | 1 UST in service2 USTs removed | Adjacent to project corridor | Site operated as a golf course since the 1950s, Cirrently maintains one 500-gallon UST | Facility Active | L |
| 41 | I-95 Express Lanes - Toll Equipment Building #2 | 500BLK 195, #MM2.23 Hollywood, FL 33021 | None Identified | 15881 | 9813994 | None Recorded | None Registered | Adjacent to project corridor | Facility Maintains Haz Mat License for 500-gallon diesel AST which fuels Emergency Generator | Facility Active | N |
| 42 | Mobil | 2911 Hollywood Boulevard Hollywood, FL 33020 | Chevron | 54401456 09656 | 8502126 | Petroleum | 4 USTs removed | Adjacent on the north side of the Hollywood Boulevard project corridor | One SRCO issued 09/92 for 07/88 discharge. 02/95 DRF unresolved. FDOT owns property however, they are not responsible for the cleanup. Facility closed and fenced off. | Facility Closed | Н |
| 43 | Davo Auto Center | 2828 Hollywood Boulevard Hollywood, FL 33020 | U-Haul (Current) Dons & Sons Equipment | 54397828 0969 | 8502583 | Petroleum Hydrocarbons | 6 USTs removed | Adjacent on the south side of the Hollywood Boulevard project corridor; groundwater flow to the north; 2017 groundwater data detected contaminants above GCTLs and some soil contamination 75 feet south of ROW; | 2019 GW sample results above GCTLs. RAP approved and remedial activities pending. | Facility Closed; Remediation Pending; | Н |

| Site ID | Name | Address | Current / Former Name | County Permit or ID Number | FDEP Facility ID | Type of Contamination | Storage Tanks | Distance (approximate) | Notes | Status | Risk Rating |
|---------|--------------------------------|---|---|---|------------------|---------------------------|-------------------|---|--|---|----------------|
| 44 | Goodyear Auto Service | 2825 Hollywood Boulevard Hollywood, FL 33020 | None Recovered | 03426 | FLD981758634 | None Recorded | None registered | Adjacent on the north side of the Hollywood Boulevard project corridor | Appeared in good condition and well managed. Maintains HAZMAT License for storage and use of materials | Facility Active | L |
| 45 | Mike's Great Bear Auto | 2804 Hollywood Boulevard Hollywood, FL 33020 | None Recovered | No HW permit | None Recovered | None Recorded | None registered | Adjacent on the south side of the Hollywood Boulevard project corridor | Appeared in good condition and well managed Site pending remedial system installation | Facility Active | L |
| 46 | Shell-First Coast Energy #3829 | 2800 Hollywood Boulevard Hollywood, FL 33020 | Equiva | 13297 HM-13297-20 | 8502526 | Petroleum Hydrocarbons | 3 USTs in service | Adjacent on the south side of the Hollywood Boulevard project corridor | Appears to be former auto service bays in back and surface hatches/doors; concrete cuts near hatches/doors; all monitoring wells except compliance wells have been abandoned. SRCO issued 08/11 for 01/86, 09/93 and 07/08 discharges | Facility Active; SRCO Issued | М |
| 47 | World Best Cleaners | 2654 Hollywood Boulevard Hollywood, FL 33020 | World Best Cleaners - 9500235 and Pride French Cleaners - | FLD981028897 19732 HM-19732 | 9500235 | Solvents PCE/TCE | None Registered | Adjacent on the south side of the Hollywood Boulevard project corridor | No visible concern with petroleum/HAZMAT storage or spills; small building with vent on roof in rear | Facility Active | L |
| 48 | Sunshine #165 | 3034 Johnson Street Hallandale Beach, FL 33021 | Amoco Johnson Street Marathon | None Identified | 8502207 | Petroleum | 4 USTs in service | Adjacent to the south of Johnson Street 500 feet west of I-95 corridor | NAM; Groundwater samples above GCTLs reported in 2020 NAM | Facility Active; NAM Ongoing | Н |
| 49 | Marvin's Cleaners | 3030 Johnson Street Hallandale Beach, FL 33020 | Clean Paws, Inc. (current) | ERIC_4112 AIR_0112286 FLD059858167 FLR000031617 01888 | 9501066 | Solvents PCE/TCE | 1 AST removed | Adjacent to the south of Johnson Street 300 feet west of I-95 corridor | NAM; Groundwater sampling conducted ever 2 years. SRCO issued 08/11 for 01/86, 09/93 and 07/08 discharges | Facility Closed; NAM Ongoing | Н |
| 50 | Sunshine #30 | 3000 Johnson Street Hallandale Beach, FL 33020 | Sunset Automotive | None Identified | 8502723 | Petroleum | 2 USTs in service | Adjacent to south of Johnson Street and 150 feet west of I- 95 corridor | SRCO; in compliance | Facility Active; In Compliance | М |
| 51 | Michel Auto Repairs | 2922 Johnson Street Hollywood, FL 33020 | Hollywood Tires (Current) | 02882 HM-02882-19 | None Recovered | None Recorded | None registered | 150 feet east of I-95 project corridor | Aveerage condition Facility on septic. Auto repair facility handles petroleum products, coolant, batteries, rags, F- Tubes and solvents | Facility Active | М |
| 52 | Former Sunset Golf Club | 2727 Johnson Street Hollywood, FL 33020 | Hollywood Adventures Park | NF-2088 19544 FLR10TJ71 | None Recovered | Arsenic | None Recorded | Adjacent east of I-95 and adjacent north of Johnson Street | 2018 sampling detected arsenic in soil and groundwater above CTLs; Facility undergone remedial activities and was issued a NFAC from the BCEPGMD. The site has a DRC restricting groundwater use onsite. | Facility Closed with engineering controls | Н |



into water-filled trenches and failure to address violations until officially closed in accordance with State and County regulations in February 1978. A follow up inspection conducted by DERM on June 17, 1986, reported uncovered trash and miscellaneous trash disposed in an open ditch. Onsite groundwater contamination was documented as early as 1984 by DERM and USGS. An ammonia groundwater plume is present beneath the northern portion of the site and methane gas is monitored along the perimeter. The April 2016 5th Semi-Annual Groundwater Monitoring Report confirmed ammonia at several locations throughout the site above FDEP Groundwater Cleanup Target Level (GCTL) of 2.8 micrograms per liter (mg/L) for the following samples: OW-1 at 6.6 mg/L, OW-2 at 5.9 mg/L, OW-3 at 5.7 mg/L, OJ (60') at 8.3 mg/L, OJ-20(40') at 7.2 mg/L, OJ-21(35') at 3.4 mg/L, OJ-21(55') at 3.8 mg/L, OJ-22 (35') at 4.7 mg/L and OJ-22(55') at 9.1mg/L. No additional information was available for review (for example, groundwater flow direction). The site is currently occupied by Ives Estates Park.

Proposed construction activities includes excavation of a proposed dry retention area approximately 75 feet east of this site. Based on the documented presence of ammonia in groundwater, distance to project corridor, proposed excavation activities and potential for dewatering activities, this site has been assigned a **Medium** risk rating for the preferred alternative.

Site 2

Penn Tanks Lines Inc. - Roadside Spill Southbound I-95, 0.75 Miles south of Exit 18 Hallandale Beach, Florida FDEP Facility ID: 06/9816414

This discharge site is located southbound on I-95, 0.75 miles south of Exit 18 (Hallandale Beach Boulevard), within the project corridor. A Discharge Reporting Form (DRF) was submitted March 2018 in response to a petroleum product release due to a multi-vehicle accident. A Penn Tank Lines, Inc. fuel tanker rolled over, damaging one compartment, and releasing approximately 2,000-gallons of gasoline along the paved shoulder and soil in the retention area between I-95 and the South Florida Regional Transit Authority (SFRTA) railroad tracks. Approximately, 400 gallons of free product, fire-fighting foam, and water were collected for disposal during emergency response cleanup. An August 2018 Interim Source Removal (ISR) Report documented subsequent source removal activities, to include the excavation of 465.87 tons of soil and 12,190 gallons of



free product and surface water collected for recovery. The March 2019 Site Assessment Report (SAR) and subsequent October 2019 and April 2020 SAR addendums reported soil concentrations below FDEP Soil Cleanup Target Levels (SCTLs) at the former discharge site. However, groundwater samples collected during the April 2020 sampling event reported (Benzene, Toluene, Ethylbenzene and Xylenes) BTEX concentrations above FDEP GCTLs. Benzene was reported in MW-E at 1.20 mg/L above the GCTL of 1.0 mg/L. Ethylbenzene was reported in MW-E2 at 106 mg/L above the GCTL of 30 mg/L. Toluene was reported in MW-E1 at 85.9 mg/L and MW-E2 at 40.2 mg/L, above the GCTLS of 40 mg/L. Total xylenes was reported in MW-E at 30 mg/L and MW-E2 at 739 mg/L, above the GCTL of 20 mg/L. The groundwater plume has been delineated during the "dry season", but further sampling was recommended during the "wet season" to verify prior to remediation. The October 2020 "wet season" sampling event confirmed BTEX exceedances and lack of plume delineation on the east of monitoring well MW-E2 (towards I-95). The October 2020 SAR addendum (SARA) reported groundwater flow towards the south-southeast direction. Agency review included recommendations for semi-annual groundwater sampling to determine contaminant plume stability. An April 2021 SARA was submitted to address recommendations made on the October 2020. The report concluded there is a reduction in plume size during the dry Season 2021, however, total xylenes are not completely delineated to the east. Agency review concurred with the findings of this report. No additional information was readily available for review.

Proposed construction activities includes excavation of a proposed dry retention area within the discharge location. Based on reported exceedances of BTEX above the FDEP GCTLs in groundwater, groundwater flow in the south-southeast direction towards the project corridor, work proposed within the discharge location, proposed excavation and potential for dewatering, this site has been assigned a **High** risk rating for the preferred alternative.

Site 3

City of Hallandale Beach Disaster Debris Management Site (DDMS) #1 (currently Gulfstream Academy at Hallandale Beach)

Field behind 1000 SW 3rd Street Hallandale Beach, Florida FDEP Facility ID: 99011



This facility is located approximately 800 feet east of the I-95 project corridor. No evidence of dumping was observed during review of historical aerials. The FDEP Waste Assurance and Compliance System (WACS) assigned the facility a No Further Action (NFA) status. The site was identified during site reconnaissance as a field for Gulfstream Academy of Hallandale Beach. No additional information was readily available for review.

Construction activities are proposed approximately 700 feet west of this facility. Based on the current regulatory status, distance to the project corridor and limited documentation, this facility is assigned a **Low** risk rating.

Site 4

Dubs and Tires 2952 SW 30th Avenue Pembroke Park, Florida Facility ID: N/A

This site is located along SW 30th Avenue and is approximately 50 feet west of the I-95 project corridor. This facility currently operates as an auto tire and service station, providing air conditioning (AC), alignments, brakes, oil change, new tire and tire repair services. No additional information was readily available for review. Hazardous wastes commonly generated by auto repair shops include degreasers, mineral spirits, lubricants and antifreeze/coolant.

Based on absence of documented contamination, the site has been assigned a **Low** risk rating.

Site 5

Coin Laundry Dry Cleaners (formerly Landry VIP) 1059 W Hallandale Boulevard Hallandale Beach, Florida Facility ID: N/A

This facility is located approximately 230 feet east of the I-95 project corridor and approximately 500 feet south of W Hallandale Beach Boulevard. According to a tenant representative, the facility provides laundry and offsite dry-cleaning services. No additional information was readily available for review.



Based on current operations, distance and the absence of reported contamination, the site has been assigned a **Low** risk rating.

Site 6

Advance Auto Parts 3000 W Hallandale Beach Boulevard Pembroke Park, Florida County Facility ID: 00485

This facility is located adjacent to W Hallandale Beach Boulevard and approximately 85 feet west of I-95. This facility maintains a Hazardous Material License as a retail trade with battery exchange or hazardous waste. Hazardous waste maintained at this site includes petroleum products, batteries and fluorescent bulbs. No additional information was readily available for review.

This facility is proposed for ROW acquisition. Based on the current regulatory status and absence of reported contamination, this facility has been assigned a **Low** risk rating for the preferred alternative.

Site 7

Gas Station Services Corporation (currently Moil)
(formerly Mobil Hallandale, Amoco-Subco and Superstop Hallandale)
3151 W Hallandale Beach Boulevard
Pembroke Park, Florida

FDEP Facility ID: 9800048; County Facility ID: 02181

The site is within 50 feet of the western terminus along W Hallandale Beach Boulevard, north side, and approximately 0.3 mile west of I-95. This facility has historically operated and currently operates as a retail gasoline station and maintains two (2) unleaded gasoline UST and one vehicular diesel UST. This facility has no documented historical discharges however, the facility has a history of noncompliance issuances. An FDEP Annual Compliance Inspection Form dated September 2019 reported several noncompliance issues at the facility. The facility responded in May 2020 to provide evidence of a contractor hired to bring the facility in compliance. A June 23, 2021 Field Inspected Summary Form reported a gas release near dispenser #1 and in a storm drain. Based on this form, the Broward County EPGMD EEPD issued a notice requiring a site assessment be performed onsite. No additional information was identified regarding compliance



activity or contamination issues at the facility. No visible staining was observed during the site reconnaissance performed in November 2020.

Based on current service station operations, non-compliance status, reported release and the potential for dewatering, this site has been assigned a **Medium** risk rating for the preferred alternative.

Site 8

Energy Dispatch LLC Tanker Truck Spill East & West Sides of SW 31st Avenue & W Hallandale Boulevard Pembroke Park, Florida

FDEP Facility ID: 9803721; County Facility ID: 09884

This discharge site is located on the east and west sides of SW 31st Avenue, adjacent to the north side of W Hallandale Beach Boulevard. An Energy Dispatch LLC fuel tanker was involved in a vehicular accident, releasing approximately 675 gallons of unleaded gasoline. Subsequent source removal activities were performed through excavation of 549.39 tons of impacted soil. A July 2003 SAR/No Further Action Proposal (NFAP) reported the petroleum derived compounds, sampled during source removal activities, below the FDEP SCTL/GCTLs, was submitted, and a Site Rehabilitation Completion Order (SRCO) issued by the FDEP in November 2003.

Based on the current regulatory status and closure of the historical discharge this facility has been assigned a **Low** risk rating for the preferred alternative.

Site 9

Racetrac #491 (formerly Chevron) 3031 W Hallandale Beach Boulevard Pembroke Park, Florida

FDEP Facility ID: 9602003; County Facility ID: 02341

This facility is located west of I-95 on the north side of W Hallandale Beach Boulevard, adjacent to the project corridor with the tank area approximately 150 feet north of it. This facility has a history of discharges. It operated as a Chevron service station from the 1969 to circa 1971. Historic soil and groundwater impacts were discovered during an environmental audit conducted in 1989. Source removal activities included excavation of soil on the south side of the site. A SRCO



was issued for the 1989 discharge discovery in June of 1994. The site is currently occupied by a Racetrac service station. A DRF was submitted in May 2008 after petroleum was observed in a spill bucket. The spill buckets were removed and replaced in December 2008 and contaminated soil was excavated. The 2009 SAR indicated that GCTLs were exceeded and a Remedial Action Plan (RAP) was recommended. Following submission of the RAP in 2010, additional data was collected and the Broward County Environmental Protection and Growth Management Division (BCEPGMD) agreed to implement Natural Attenuation Monitoring (NAM) in place of the RAP. After four quarters of NAM, a NAM Report/NFAP was submitted for review. The NFAP was approved, and an SRCO was issued for the May 2008 discharge by FDEP in January 2014. Two (2) 12,000gallon unleaded gasoline underground storage tanks (USTs) and one 12,000gallon vehicular diesel UST are maintained onsite. A FDEP Storage Tank Facility Annual Compliance Site Inspection Report dated July 2021 reported the facility as in-compliance. No additional information was available on file to the date of this report.

Based on the current operations as a gasoline station, distance to the project corridor, historical documentation of contamination and potential for dewatering activities, this facility has been assigned a **Medium** risk rating for the preferred alternative.

Site 10

Mobil #03 (formerly Texaco #021-313-FISK's) 1090 W Hallandale Beach Blvd Hallandale Beach, Florida

FDEP Facility ID: 8502027; County Facility ID: 09693

This facility is located adjacent to and east of I-95 and adjacent to the north side of W Hallandale Beach Boulevard. The site was acquired by FDOT circa 1994 for a prior I-95 expansion project, with plans to demolish the gasoline station and construct a stormwater detention pond. The site formerly operated one 8,000-gallon, three (3) 4,000-gallon and one 3,000-gallon gasoline USTs removed circa 1987. A DRF was filed November 1988 in response to evidence of petroleum contamination discovered during manual testing of the monitoring wells. Subsequently, an EDI application was submitted and the site was approved for state-funded cleanup. Remediation efforts included the submission of a CAR, soil excavation, limited groundwater pumping and implementation of a MOP. The



CAR was completed in efforts to identify the horizontal and vertical extent of petroleum hydrocarbons in soil and groundwater. The CAR concluded the petroleum plume had migrated offsite to the east and south but, had not impacted those properties based on groundwater monitoring results. Additionally, the vertical extent of the petroleum plume was determine to be less than 28 feet with groundwater flow to the northeast. Approximately 2,370 tons of soil was subsequently removed from the site and a groundwater treatment pump was installed with additional monitoring wells to monitor the effluent. An NFA status was granted to the facility in June 1996. No additional information was available for review. A swale was constructed at this site circa 1997. The site has remained a swale.

Based on the NFA status issued for the November 1988 discharge, current regulatory status and current use of the property as a swale, this site has been assigned a **No** risk rating for the preferred alternative.

Site 11

FL Department of Transportation Highway 858 & I-95 Hallandale Beach, Florida FDEP Facility ID: 9102665

This site is located in the median of W Hallandale Beach Boulevard. Based on the Memorandum dated July 1991, the facility ID was created in anticipation of reimbursement of project costs for Federal Aid Project No. IR-958-1 (372)18. No additional documentation was available for review.

Based on the current regulatory status and absence of documentation of contamination, this site has been assigned a **No** risk rating for the preferred alternative.

Site 12

Exxon (formerly Shell, Hallandale Beach Club, Five Brothers) 1080 W Hallandale Beach Boulevard Hallandale Beach, Florida FDEP Facility ID: 8502695; County Facility ID: 04662



This site is located east of I-95 and north of W Hallandale Beach Boulevard, adjacent to the project corridor with the tank area less than 50 feet north of the existing ROW. Two historical DRFs have been filed for this facility in May 1986 and December 2004. The 1986 DRF was filed in response to a fuel dispenser leak. The facility was approved for state-funded cleanup under the EDI Program in April 1988. A RAP proposing installation of a pump and treat system and soil vapor extraction system with an air stripper was approved by FDEP in 1991. A SRCR was proposed June 1997 and approved by FDEP in November 1997.

The second DRF was filed December 2004 in response to a release of 610-gallons of diesel fuel during a product delivery. A PCAR and NFA was submitted in December 2005. A SRCO was issued by the FDEP in August 2006. A FDEP Storage Tank Facility Annual Compliance Site Inspection Report dated May 2020 lists this facility in compliance. One 3,000-gallon vehicular diesel, one 12,000-gallon gasoline, a 9,000-gallon gasoline USTs are present at the site. No additional information was readily available for review

The property is proposed for ROW acquisition. Based on the current operations as a gasoline station, the proposed ROW acquisition, distance to the project corridor, documentation of historical contamination and the potential for dewatering activities, this site has been assigned a **Medium** risk rating for the preferred alternative.

Site 13

HB 1000-18 LLC (formerly Shell, Fina, Citgo, 7-11) 1021 W Hallandale Beach Boulevard Hallandale Beach, Florida FDEP Facility ID: 8501728; County Facility ID: 04094

This site is located adjacent to the south side of W Hallandale Beach Boulevard and 830 feet east of I-95, and is presently a strip mall. The site was a former gasoline station from 1979 through circa 2011. Two DRFs were submitted in February 1987 and February 2000. The February 1987 Discharge Notification Form (DNF) was filed in response to evidence of petroleum impacts detected during groundwater analysis. An Early Detection Incentive (EDI) application was submitted and approved July 1987. A RAP proposing a pump and treat system was approved April 1990. Remediation discontinued due to the site's low score.



During the February 2000 removal and replacement of three USTs, the contents of one UST was released into the excavated area. A Supplemental Site Assessment and Limited Tank Closure Assessment Report (TCAR) was submitted in December 2010, identifying contamination in soil and groundwater. A February 2011 Limited Groundwater Assessment Report noted temporary petroleum impacts to groundwater above the FDEP GCTLs, and recommended NAM. The March 2018 NAM Report identified groundwater flow direction to the northeast (toward the project corridor) and identified cumene (isopropylbenzene) in groundwater above FDEP GCTLs. The March 2018 NAM Report recommended further NAM monitoring, however, upon further review, the FDEP issued a purchase order to transition the site to remedial action. A Level I RAP was submitted in October 2018 recommending biosparging with bioaugmentation system technology to address the groundwater impacts at the site. The RAP was approved in June 2019 and a purchase order for the construction and operation of the RAP was issued. A Field Inspection Summary Form dated December 2020 documents the beginning stages of the remedial system installation. A Task 2-Remedial Action Startup Report dated July 30, 2021, documented baseline groundwater sampling results from September 2020. Cumene was reported above the GCTLs in monitoring wells MW-20, MW-24 and MW-27. No additional information was readily available for review.

Based on the lack of closure for the February 1987 and 2000 discharges, documented groundwater flow in the northeast direction towards the Hallandale Beach Boulevard ROW potential for dewatering activities and proximity to the project corridor, this site has been assigned a **High** risk rating for the preferred alternative.

Site 14

Hallandale Beach U-Gas (formerly known as BP Amoco) 999 W Hallandale Beach Boulevard Hallandale Beach, FL FDEP Facility ID: 8502072; County Facility ID: 04111

This site is located on the south side of W Hallandale Beach Boulevard and east of I-95, with the tank area approximately 115 feet south of the existing Hallandale Beach Boulevard ROW. The site currently has three (3) active 10,000-gallon unleaded gasoline USTs that were installed in 1984. One 10,000-gallon UST has been closed in place. A DRF was submitted in October 1987 and November 1990.



A June 2018 SAR identified soil contamination above FDEP SCTLs and groundwater contamination above FDEP GCTLs, recommending remedial action followed by NAM. The March 2020 NAM Report identified groundwater flow direction to the southeast along the northern portion of the site, away from the project corridor. The soil contamination consists of elevated OVA readings within 20 feet of project corridor and petroleum contamination within 100 feet of the project corridor. The groundwater impacts appear to be delineated within the property limits according to the March 2020 NAM report. A June 2021 NAM Report identified exceedances in monitoring wells MW-8, MW-15, MW-16, MW-C, and MW-E. Quarterly groundwater monitoring is ongoing. No additional information was readily available for review.

Based on the current gasoline station operations, documented petroleum contamination in soil and groundwater and distance from the project corridor, this site has been assigned a **High** risk rating for the preferred alternative.

Site 15

Hallandale Auto Care 99 SW 10th Avenue Hallandale Beach, Florida County Facility ID: 02498

This site is located approximately 200 feet south of Hallandale Beach Boulevard, within Zone 3 of the City of Hallandale Beach Wellfield Zone. This facility currently provides automotive repair services and maintains a current Broward County Hazardous Material License. Hazardous wastes generated onsite include petroleum products, solvents, coolant, batteries, rags and fluorescent bulbs. A June 2018 Hazardous Material Inspection lists the facility as in compliance with Broward County Chapter 27 Articles X (Storage Tanks), XII (Hazardous Material) and XIII (Wellfield Protection Zones). No additional information was readily available for review.

Based on the absence of reported contamination, compliance status and estimated groundwater flow towards the southeast, within the wellfield cone of influence, the site has been assigned a **Low** risk rating for the preferred alternative.



Site 16

Harbour Cove Associates (Brownfield Site)
100 Northwest 9th Terrace
Hallandale Beach, FL

FDEP Facility IDs: BF060401001 / ERIC_6725

This site is 150 feet north of Hallandale Beach Boulevard and approximately 1,000 feet east of I-95. The location is an EPA Brownfield site with completed rehabilitation and redevelopment as a multi-family residential apartment complex. Historically, the property was once used as a 4-acre, 400-foot deep borrow pit at a lake fill site. From 1967 through 1985, the site was occupied by an auto parts manufacturer. In February 2004, free petroleum product was identified in excavation test pits. Site assessment and monitoring activities were completed, soil and groundwater contamination was delineated and Alternative CTLs were established for the site. Fifty one (51) tons of soil was excavated from the site. The property implemented institutional and engineering controls to restrict groundwater use at the property and address the remaining soil contamination. A SRCO with the above-mentioned conditions was issued in May 2009. No additional information was readily available for review.

Based on the distance from the corridor's terminus on Hallandale Beach Boulevard (beyond 500 feet), the site has been assigned a **Low** risk rating for the preferred alternative.

Site 17

Ansin Boulevard Dump (formerly known as Recycling Center of Florida) 310 Ansin Boulevard Hallandale Beach, Florida FDEP Facility ID: 53352

This site is located north of Hallandale Beach Boulevard, approximately 400 feet east of I-95. A 1988 groundwater sample result did not detect contaminants above FDEP GCTLs. However, in 2006, the FDEP issued an offsite notice for soil or groundwater contamination found on the property, due to migration from the former Hallandale Switch Facility (Site 23). No additional information was readily available for review. The site is currently closed and appears as a truck yard. A pedestrian/windshield survey was conducted and did not observe any visual



environmental concerns or recycling activities outside the facility during August and November 2020 field reviews.

A dry retention pond is proposed for construction approximately 200 feet west of this facility. Based on the offsite notice issued by the FDEP, proposed excavation activities and potential dewatering in the vicinity, this site has been assigned a **Medium** risk rating for the preferred alternative.

Site 18

Wedgewood Holdings, Inc. 400 Ansin Boulevard, Hallandale Beach, FL FDEP Facility ID: 9802375

This site is located approximately 250 feet east of I-95, along Ansin Boulevard. A TCAR dated January 2000 documents the removal of a 4,000-gallon gasoline UST. No evidence of soil or groundwater contamination was noted during tank removal activities. No additional information was available during the desktop review. This facility is currently closed.

Based on the absence of documented contamination, distance and current regulatory status, this site has been assigned a **No** risk rating for the preferred alternative.

Site 19

Messingschlager Properties (formerly Richard Danvers Auto Shop) 2514 SW 30th Avenue Hallandale Beach, Florida FDEP Facility ID: 9401806

This site is located approximately 160 feet west of I-95. The site was formerly occupied by Richard Danvers Auto Shop, and maintained a 500-gallon UST. A DRF was submitted September 1994 in response to gasoline impacted groundwater during monitoring well installation, sampling and analysis following the removal of 500-gallon gasoline UST. In February 1996, the site became eligible for state-funded cleanup under the Abandoned Tank Restoration Program (ATRP). Subsequently, a SAR and NAM Plan was submitted and approved in 2002. After three quarters of NAM, a SRCO was granted for the 1994 discharge.



Based on the June 2005 SRCO confirming the addressed discharge, distance and current regulatory status, this site has been assigned a **Low** risk rating for the preferred alternative.

Site 20

95 Warehouse LTD 2401 SW 31st Avenue Hallandale Beach, Florida

FDEP Facility ID: 894265; County Facility ID: 06862

This site is located approximately 350 feet west of I-95. A DRF was submitted in December 1988 with eligibility for state-funded cleanup under the EDI Program. A CAR dated March 2001, was submitted with recommendations for development of a RAP. The RAP proposed implementation of an air sparging and soil vapor extraction system. The system was operated for three years followed by post Remedial Action Quarterly Monitoring. The facility was granted an SRCO November 2010.

Based on the closure of the historical discharge and current regulatory status, this site has been assigned a **Low** risk rating for the preferred alternative.

Site 21

Gallo Marble Enterprises (currently Countertops of Broward) 500 Ansin Boulevard Hallandale Beach, Florida FDEP Facility ID: 8627989

This site is located approximately 120 feet east of I-95. A DRF was submitted December 1991 due to soil contamination discovered during the removal of a 2,000-gallon gasoline UST. A SRCO was issued for the 1991 petroleum discharge. In 2004, Phase I and Phase II Environmental Site Assessments (ESAs) conducted for this facility detected ammonia in groundwater, above the FDEP GCTLs. The ESA Reports were submitted to the Broward County Environmental Protection Department (BCEPD). The BCEPD requested additional assessment in June 2005. A September 2005 Groundwater Sampling Report was submitted to the BCEPD, documenting ammonia concentrations in groundwater above FDEP GCTLs. Previous assessments did not detect a point source for ammonia. The site is



suspected of being impacted by ammonia plume migrating from the former Hallandale Switch Facility (Site 23). A Declaration of Restrictive Covenant ((DRC)) restricting groundwater use at the site was recorded in February 2012. A DRC Inspection conducted in September 2020 lists the facility as in compliance with the DRC, and documented no groundwater use at this site. This site is currently occupied by Countertops of Broward.

Based on the concentrations of ammonia detected above the FDEP GCTLs, distance from the project corridor, and potential dewatering activities, this site has been assigned a **Medium** risk rating for the preferred alternative.

Site 22

Hallandale Beach Dump 700 NW 7th Street Hallandale Beach, Florida FDEP Facility ID: 99353

This site is located approximately 890-feet east of the project corridor and is presently occupied by a field within Hallandale High School. The facility is listed in the Broward County Abandoned Dump Inventory. No readily available records were available for review. A Freedom of Information Act (FOIA) request was submitted to the BCEGPMD Environmental Engineering and Permitting Division to obtain additional information in December 2020 (see **Appendix C**). Available reports were given for CECOS' review.

According to a report dated June 1992 by the Broward County Office of Natural Resource Protection (DNRP), this facility was approximately five (5) acres in size with trash burning activities. Complaints were reported by neighboring properties due to fumes caused by burning and occasional fires that would start at the dump. Recommendations were made in the report to cover the trash with six inches of material and to continue using it as a trash dump. The FDEP Solid Waste Inventory lists the facility's status as NFA. In 2006, the FDEP issued an offsite notice for soil or groundwater ammonia contamination found on the property, due to migration from the former Hallandale Switch Facility (Site 23).

Based on the distance of potential ammonia contamination in groundwater from an offsite source to the project corridor and potential for dewatering activities this site has been assigned a **Low** risk rating for the preferred alternative.



I-95 (SR 9) PD&E Study

Site 23

Imperial Marine Equipment (formerly known as Hallandale Switch Facility) 600 Ansin Boulevard

Hallandale Beach, Florida

FDEP Facility ID: 9700906; County Facility ID: 09924

The site is located approximately 60 feet east of I-95. A TCAR dated June 1997 was submitted to document the removal of a 1,000-gallon UST of unknown prior usage, discovered during a Phase I ESA. No contamination was documented during the removal of the UST and the site was issued a NFA for the UST closure.

The site historically operated as Hallandale Switch Facility, a transfer station. A desktop review conducted on Broward County Contaminated Locations Database, revealed ammonia contamination onsite. A DRC was recorded with the BCEPGMD in July 2010 restricting groundwater use onsite. A DRC Inspection conducted in July 2019 lists the facility as in compliance with the DRC and documented no groundwater use at this site. This site is currently occupied by Park Shore Pharmacy, according to the Inspection Report. However, the facility was not found during the pedestrian/windshield survey. Additionally, the FDOH was contacted on December 16th and December 29th, 2020 and again on January 5, 2021 to obtain additional information regarding results of potable well surveys performed at the former Hallandale Switch Facility and nearby properties with ammonia contamination. No response has been received.

Based on regulatory review, the FDEP issued offsite notices to surrounding properties (Sites 17, 21 and 22) after potable well surveys were conducted in the vicinity, informing of ammonia contamination in groundwater migrating from the site. However, no additional files were readily available for review online.

Based on the issued offsite notices to nearby facilities, reporting ammonia impacts to groundwater above the FDEP GCTLs, the migration of the contaminating plume offsite and distance to the project corridor, the site has been assigned a **High** risk rating for the preferred alternative.



Site 24

Hallandale Beach I-95 Pump Station 2001 SW 30th Avenue Pembroke Park, Florida FDEP Facility ID: 9809512

This site is located adjacent to the west side of I-95 between Hallandale Beach Boulevard and Pembroke Road. The facility has a registered 5,000-gallon diesel UST to fuel a generator. No notices of noncompliance of violations have been issued for this site. No additional information was readily available for review.

Due to the current regulatory status and absence of documented contamination, this site has been assigned a **Low** risk rating for the preferred alternative.

Site 25

BW Recycling 2035 SW 31st Avenue, Pembroke Park, Florida Facility ID: N/A

This site is located approximately 1000 feet south of Pembroke Road, approximately 400 feet west of I-95 and just west of the CSX railroad tracks. The site is a recycling center and not in a FDEP Cleanup Program. No permits or registered storage tank information were recorded for this facility. A pedestrian/windshield survey was conducted and did not observe any visual environmental concerns or recycling activities outside the facility during August and November 2020 field reviews.

Based on the absence of reported contamination and field survey noting no visual concern, the site has been assigned a **Low** risk rating for the preferred alternative.

Site 26

James Lanier Education Center 1050 NW 7th Court Hallandale Beach, Florida FDEP Facility ID: 9100221; County Facility ID: 07879



This site is located adjacent east of I-95. A DRF was submitted in May 2007 due to the discovery petroleum impacts to soil and groundwater during the removal of a 2,500-gallon heating oil tank. Remediation efforts were completed through the excavation of 14.77 tons of contaminated soil. Subsequently, a SAR/NFAP was submitted and approved in 2008. A SRCO was issued for the discharge July 2008.

Based on the SRCO issued for the 2007 discharge, distance from the project and current regulatory status, the site has been assigned a **Low** risk rating for the preferred alternative.

Site 27

Orkin Extermination Company 1820 SW 30th Avenue Hallandale Beach, Florida FDEP Facility ID: 8502427; County Facility ID: 01149

This site is located 70 feet west of I-95 and is occupied by pest control services. Two 4,000-gallon gasoline USTs were removed from the site in May 1987. The facility maintains a Broward County Hazardous Material License for pesticides and fluorescent light bulbs. According to the Broward County ENVIROS database, the facility is on septic. No notices of noncompliance of violations have been issued for this site. No additional information was readily available for review.

Due to the current regulatory status and absence of a reported discharge, this site has been assigned a **Low** risk rating for the preferred alternative.

Site 28

Flowers Baking Company 3262 Pembroke Road Pembroke Park, Florida FDEP Facility ID: 8622371

This site is located adjacent south of Pembroke Road and is a known petroleum contaminated site. A July 2015 Template SAR reported a DRF was filed for this site in February 1988, due to a release from a 2,000-gallon UST; which has since been removed. The TSAR also reported 2014 groundwater samples detected benzene above FDEP GCTLs and soil sample results above FDEP SCTLs. The groundwater flow was reported to be to the north, east and south (toward the Pembroke Road)



project corridor). An air sparging and soil vapor extraction remediation system was installed at the site in 2018 and operated from July 2018 until May 2019. Post Active Remediation Monitoring (PARM) was conducted with quarterly groundwater sampling following the remediation. After four quarterly events, groundwater concentrations were still reported above GCTLs at the site. March 2020 PARM Year 1, Quarter 4 results detected naphthalene in MW-03 at 229 micrograms per Liter (µg/L, above the GTCL of 14 µg/L and above the Natural Attenuation Default Source Concentrations (NADC) of 140 µg/L, as specified in Table V of Chapter 62-777, FAC. The March 2020 PARM Year 1, Quarter 4 review letter indicates that additional evaluation of the site is necessary to determine the source of post-remediation rebound of concentrations. A RAP medication was approved on November 18, 2020. Based on the November 2020 pedestrian survey, the site currently operates as a community center, but the building is not publicly owned.

Based on the March 2020 laboratory analytical data reporting the exceedance of naphthalene in groundwater, in exceedance of the FDEP GCTL and NADC, pending remediation status and distance to ROW and potential for dewatering activities, this site has been assigned a **High** risk rating for the preferred alternative.

Site 29

Giant #177 (currently Mobil) 3250 Pembroke Road Pembroke Park, FL

FDEP Facility ID: 9803165; County Facility ID: 03546

The site is located 1500 feet west of I-95 on the south side of Pembroke Road, with the tank area approximately 115 feet south of the project corridor. This facility is currently occupied by a Mobil gasoline station. The site maintains two (2) 10,000-gallon gasoline and one vehicular diesel USTs. A FDEP Storage Tank Facility Annual Compliance Site Inspection Report dated September 2019 and subsequent Return to Compliance Letter dated November 2019 indicated system was incompliance. No additional information was readily available for review.

Based on the current gasoline station operations, regulatory status, distance to ROW and potential for dewatering activities, this site has been assigned a **Medium** risk rating for the preferred alternative.





Site 30

Broward Roofing Supply 1751 South Park Road Hallandale Beach, FL FDEP Facility ID: 8627995

This site is located 1,260 feet west of I-95, approximately 300 feet south of Pembroke Road. One 2,000-gallon gasoline UST was removed from the site. An April 1988 Pollutant Storage Tank System Inspection Report Form listed the UST as removed with no trace odors noted at the site. According to the Inspection form, no follow up was required. No additional information was available during the file review.

Based on the current regulatory status and absence of a reported discharge, this site has been assigned a **No** risk rating for the preferred alternative.

Site 31

Petroleum Products Corporation (Superfund Site) 3130 SW 19th Street, Pembroke Park, FL FDEP Facility ID: 8732818

This Superfund site is located adjacent to the south side of Pembroke Road and approximately 850 feet west of I-95. This facility operated from approximately 1958 to 1971 as a processor and broker of waste oil and other petroleum derived products. Twenty-two (22) bulk storage ASTs were maintained at the site. A sulfuric acid-clay refining process was used to reprocess waste oil. This process generated sludge waste and spent clay, contaminated with petroleum products and metals, which were disposed in unlined pits. Additionally, waste containing PCBs and chlorinated solvents were received by the facility. Between 1970 and 1971, Petroleum Products Corporation (PPC) backfilled the pits and sold most of the site, and reportedly spread the contamination to adjacent areas.

PPC operations were restricted to the southeast corner of the site in 1971, and reportedly functioned as a storage/distribution facility until complete deactivation in 1985. In 1985, approximately 262 drums of sludge and 7,000-gallons of oil were removed from the site. The site was investigated in 1989 and subsequently, a bioslurping unit was installed and operated from 1990 until 2012.



The bioslurping unit recovered approximately 43,000 gallons of petroleum product. Recovery efforts continued through sludge removal. A 2019 Feasibility Study (FS) identified soil and groundwater analytical data comprised of VOCs, Semi-VOCs, PCBs and metals above FDEP SCTLs and GCTLs. On July 15, 2019, the site was added to the EPA Emphasis List of Superfund Sites Targeted for Immediate, Intense Action.

On May 8, 2018, a teleconference was conducted with EPA, FDEP, FDOT representatives and contractors to provide an overview of the PD&E process, proposed roadway improvements and the potential effects on the PPC site. EPA identified approximate soil contamination boundaries and discussed proposed cleanup methods (see **Appendix C** for the meeting summary).

On January 19, 2021, a community meeting was held by the EPA, to address the proposed plan for the site. The plan proposes relocation of tenants prior to building demolition, excavation of offsite contaminated soil at the Bamboo Trailer Park (located adjacent and south of PPC), shallow excavation under buildings, installation of a groundwater recovery and treatment system and the implementation of institutional controls to restrict groundwater usage until restoration of the Biscayne aquifer is achieved. The proposed plan was available for public comment until February 12, 2021. The EPA will issue a Record of Decision (ROD) for the proposed alternative during the fiscal year of 2021. Remediation activities are expected to begin 18 – 24 months after the ROD is signed.

The community meeting noted the facility location within 100 feet from the cone of influence for the City of Hallandale Wellfield. Sludge has been detected as deep as 24 feet below ground surface. The petroleum, PCB and chlorinated solvents impacts have extended offsite in groundwater as north as Pembroke Road and south/southeast towards the Bamboo Trailer Park. Sludge and free product binds to soils and as a result, leaches to the groundwater, causing the quality of the Biscayne aquifer to be affected. Currently, no nearby wellfields have been affected by the site.

Proposed construction on Pembroke Road may include dewatering activities. Based on the documented ongoing presence of soil and groundwater contamination above FDEP GCTLs, distance to the project corridor and potential for dewatering activities the site has been assigned a **High** risk rating for the preferred alternative.



A&B Recycling 1708 SW 31st Avenue Pembroke Park, Florida County Facility ID: 03206

This site is located adjacent to Pembroke Road and approximately 750 feet west of I-95. This facility maintains a Hazardous Materials License for operations as a scrap metal yard with battery recycling. Mismanaged and cluttered materials were observed during site reconnaissance.

Based on the visual concerns identified, limited records available for review and potential for excavation or dewatering activities in the vicinity the site has been assigned a **Medium** risk rating for the preferred alternative.

Site 33

Waste Connections – Pembroke Park Transfer Station (formerly known as Choice Recycling Services of Broward; Pembroke Park Recycling and Transfer)

1899 SW 31st Avenue

Pembroke Park, Florida

FDEP Facility ID: 55464 / 105719; County Facility ID: 00014

This site is located approximately 700 feet south of Pembroke Road and approximately 700 feet west of I-95. The site is an operational waste transfer station. A 2009 FDEP Annual Report for a Construction and Demolition Debris Facility identified materials processed to include concrete, wood, land clearing debris, paper, metals and textiles. The 2019 Annual Report submitted for the facility indicates that no waste materials were recycled or processed at the facility in 2019. A May 2020 FDEP inspection commented the facility was incompliance.

Due to the absence of a documented contamination, distance of 700 feet from the project corridor and a FDEP inspection listing the facility as in-compliance, the site has been assigned a **Low** risk rating for the preferred alternative.



All Weather Control, Inc. 2001 SW 30th Avenue Pembroke Park, Florida Facility ID: N/A

This site is located adjacent to the west side of I-95. The facility had a registered 2,200-gallon UST, removed in 1974. No additional information such as a TCAR or formal UST closure document was available for review.

Based on the current regulatory status and absence of documented contamination, this site has been assigned a **Low** risk rating for the preferred alternative.

Site 35

Kosher Motors (Formerly Stevens Auto Service Center) 2829 Pembroke Road Hollywood, Florida FDEP Facility ID: 9500022; County Facility ID: 01535

This site is located on the north side of Pembroke Road and approximately 450 feet east of I-95. The location was formerly called Stevens Auto Service Center with documented discharges reported. Historically, the site operated as a gasoline service station with underground gasoline and waste oil tanks, which were removed in 1984. Contamination was documented at the site in 1984 during UST removal activities and a discharge was also reported at the site for the waste oil tank in 1994. The site was assessed in 2008 and contaminated soil was removed under state-funded programs in 2011. Following the source removal, the site was transitioned to NAM for three years and two quarters and received a SRCO in January 2015. The facility currently maintains a Hazardous Material License for auto repair services, handling petroleum products, batteries and fluorescent light bulbs.

The property is proposed for ROW acquisition. Construction related activities in the vicinity of the site may include excavation and dewatering. Based on the distance to Pembroke Road ROW, the potential for ROW acquisition of the property and potential for excavation and dewatering activities the site has been assigned a **Medium** risk rating for preferred alternative.





Family Tire Distributors 2817 Pembroke Road Hollywood, Florida County Facility ID: 15361

The site is located adjacent on the north side of Pembroke Road and is approximately 600 feet east of I-95. The facility currently maintains a Hazardous Material License for auto repair services, handling petroleum products, batteries and fluorescent light bulbs. No additional documentation was available regarding the history of the site. During the pedestrian/windshield survey, the site appeared to be cluttered with visual evidence of staining on the pavement.

The property is proposed for ROW acquisition. Construction related activities in the vicinity of the site may include excavation and dewatering. Based on the potential for ROW acquisition for this property, distance to Pembroke Road ROW, potential construction related activities and absence of historical documentation the site has been assigned a **Medium** risk rating for the preferred alternative.

Site 37

Italian Hoagie (formerly known as Texaco station) 1051 W Pembroke Road Pembroke Park, Florida FDEP Facility ID: 8732177; County Facility ID: 04369

The site is located adjacent to the south side of Pembroke Road, approximately 250 feet east of the project limit on Pembroke Road. This facility was formerly leased by Texaco as a gasoline station. The site had two (2) 7,500-leaded gasoline USTs. A letter from Texaco dated May 1986 noted that it is unknown whether the tanks were removed after operations ceased in January 1974.

Construction related activities in the vicinity of the site may include excavation and dewatering. Based on the potential of USTs having been abandoned in place and potential construction related activities, this site has been assigned a **Medium** risk rating for the preferred alternative.

I-95 (SR 9) PD&E Study

Site 38

Shell (formerly known as First Coast Energy #3828) 2801 Pembroke Road Pembroke Park, Florida FDEP Facility ID: 8502153

This site is located on the north side of Pembroke Road, with the tank area approximately 35 feet north of Pembroke Road and approximately 900 feet east of I-95. A DRF was submitted in July 1998 after petroleum was observed in an excavation during UST replacements. The 1999 SAR indicated that GCTLs were exceeded, and a NAM was recommended. The fourth quarter of NAM (November 2016) recommended NFA and requested a SRCO be issued. A SRCO was issued by FDEP in March 2017. A FDEP Storage Tank Facility Annual Compliance Site Inspection Report dated January 2020 indicated system was incompliance.

Construction related activities in the vicinity of the site may include excavation and dewatering. Based on the current gas station operations and potential construction related activities, this site has been assigned a **Medium** risk rating for the preferred alternative.

Site 39

Orion Gas 1011 NW 8th Avenue, Hallandale Beach, Florida FDEP Facility ID: 9807438

This site is located approximately 300 feet east of the project limit on Pembroke Road. The tank area is approximately 75 feet south of Pembroke Road. No contamination documents were available during the regulatory database review. No oil/petroleum or HAZMAT storage concerns was observed during a site visit. A FDEP Storage Tank Facility Annual Compliance Site Inspection Report dated January 2020 indicated system was in-compliance.

Based on the current gas station operations, absence of documentation and distance to the project corridor, this site has been assigned a **Medium** risk rating for the preferred alternative.



Orangebrook Country Club 4000 Entrada Street Hollywood, Florida

FDEP Facility ID: 8944879; County Facility ID: 01360

This site is located adjacent to the west side of I-95 between Pembroke Road and Hollywood Boulevard and is presently a public golf course. Based on the historical aerial review, the site has operated as a golf course as early as the 1950s. The facility had two (2) registered 1,000-gallon USTs, removed in September 1989 and currently uses one 500-gallon vehicular diesel UST. The facility maintains a Hazardous Material License for the handling of petroleum products, solvents, batteries, rags, antifreeze and fluorescent bulbs. Arsenical herbicides and pesticides were commonly used in the 1950s for agricultural use. This potential application to turf grass may present a potential risk to soils and groundwater. However, no documented arsenic contamination was observed during the file review.

Based on the distance to the project corridor, no ROW acquisition, potential historical application of arsenical pesticides and herbicides, and proposed construction activities, this site has been assigned a **Low** risk rating for the preferred alternative.

Site 41

I-95 Express Lanes – Toll Equipment Building #2 500 BLK I-95, #MM2.23 Pembroke Park, FL

FDEP Facility ID: 9813994

This site is located adjacent to the east side of I-95. The facility maintains a Broward County Hazardous Material License for a 500-gallon diesel day tank for an emergency generator. No additional information was readily available for review.

Based on the current regulatory status and absence of documented contamination, this site has been assigned a **No** risk rating for the preferred alternative.



Mobil (currently a vacant lot) (formerly known as Chevron) 2911 Hollywood Boulevard Hollywood, Florida

FDEP Facility ID: 8502126; County Facility ID: 09656

This site is located approximately 150 feet east of I-95 on the north side of Hollywood Boulevard, and is presently a vacant lot owned by FDOT. A DRF was submitted in July 1988 and an SRCO issued in September 1992. During tank removal, a DRF was submitted February 1995. The 1995 CAR indicated that a groundwater sample results exceeded GCTLs for benzene and soil samples exceeded FDEP SCTLs for lead. The site was assigned a score of 30 during a scoring review on November 2012 under the EDI program. Based on a review of historic aerials, the gasoline station was demolished between 1995 and 1999. During the pedestrian/windshield survey, the site appeared to be vacant with fencing around the site boundary. No further information was available for review.

A dry detention pond is proposed for construction on site. Pond construction may include excavation and dewatering activities. Based on the open 1995 discharge, the absence of recent documentation and proposed pond construction, this site has been assigned a **High** risk rating for the preferred alternative.

Site 43

Davo Auto Center (currently U-Haul) 2828 Hollywood Blvd Hollywood, Florida FDEP Facility ID: 8502583

This site is located adjacent to the south side of Hollywood Boulevard and approximately 700 feet east of I-95. The facility was constructed circa 1956 and maintained one 4,000-gallon, one 6,000-gallon and one 10,000 gasoline UST from 1975 to 1990; and two 10,000-gallon and one 10,000-gallon diesel UST from 1981 to 1990. Petroleum hydrocarbons were detected during monitoring in close proximity to the USTs. The facility was admitted for state-funded cleanup under the Abandoned Tank Restoration Program (ATRP). Assessment activities has been ongoing, with delays due to available funding. A Template SAR dated January 2018 documented the groundwater contaminant plume extending to the



northern boundary of the site, with recommendations for remediation. A RAP was submitted for the site in May 2019 and approved in August 2019. A subsequent Pilot Study was performed to test the efficiency of an air sparging and soil vapor extractions system. An FDEP Field Inspection Report dated April 2020 indicated the site has U-Haul and vehicle storage with no fuel dispensing operation. The reports noted vehicles in the back of the lot that would need to be removed prior to installation of the remedial system. In September 2020, an Agency Term Contractor (ATC) was selected to conduct remediation activities. Remedial activities are pending for the facility. During the pedestrian/windshield survey, U-Haul trucks were observed in the front of the property. Additional vehicles were observed at the time of the field review.

Construction activities proposed in the vicinity of the site may include excavation and dewatering. Based on documented groundwater impacts, pending remediation activities, distance to project and proposed construction activities, the site has been assigned a **High** risk rating for the preferred alternative.

Site 44

Goodyear Auto Service 2825 Hollywood Blvd, Hollywood, Florida FDEP Facility ID: FLD981758634

This site is located approximately 625 feet east of I-95 and adjacent to the north side of Hollywood Boulevard and operates as an auto repair shop No documentation is available regarding the history of the site. The facility appeared to be well maintained during the field survey, with FDEP permitted oil/HAZMAT storage and use, but no significant environmental concerns were noted. No documentation was recovered to indicate contamination history.

Based on the distance to the project corridor and absence of historical documentation, this site has been assigned a **Low** risk rating for the preferred alternative.



Mike's Great Bear Auto 2804 Hollywood Blvd Hollywood, Florida Facility ID: N/A

This site is located approximately 875 feet east of I-95 and adjacent to the south side of Hollywood Boulevard. The facility currently maintains a Hazardous Material License for auto repair services, handling petroleum products, batteries and fluorescent light bulbs. No notices of noncompliance of violations have been issued for this site.

Based on the current regulatory status and distance to the project, the site has been assigned a **Low** risk rating for the preferred alternative.

Site 46

Shell-First Coast Energy #3829 (formerly known as Equiva) 2800 Hollywood Boulevard Hollywood, Florida FDEP Facility ID: 8502526

This site is located adjacent to the south side of Hollywood Boulevard, with tanks approximately 125 feet south of Hollywood Boulevard, 600 feet outside the project limits. The facility currently operates as a gasoline station. A DRF was submitted in April 1986 in response to a release of approximately 8,000 gallons and was accepted into the EDI program. A groundwater remedial system was installed and operated in 1986 and a soil remedial system was installed in 1992. A DRF was submitted in September 1993 in response to unleaded gas in a monitoring well (MW-6) and accepted into the PLRIP, a remedial system was operated from 1999 to 2000. A DRF was filed in July 2008 in response to groundwater contamination in wells which was not eligible for FDEP funding. An October 2008 LCAR detailed groundwater sample results above FDEP GCTLs and soil sample results above FDEP SCTLs. Confirmatory soil sampling was completed in 2016 and soil samples were reported below SCTLs. A NAM was initiated in 2016 and was completed in February 2020, following two consecutive quarters of groundwater samples reported below GCTLs. The 2019 NAM results confirmed groundwater contamination below FDEP GCTLs and the NFA proposal was approved in February 2020. All monitoring wells and remediation system components were



properly abandoned in May 2020 and the report was approved in July 2020. A SRCO was issued for the since in August 2020. A FDEP Compliance Inspection Form dated January 2020 indicates that the facility is in-compliance.

Construction activities are not proposed in proximity to this site. Based on the distance from the project corridor and no proposed subsurface activities in proximity to the facility, a SRCO indicating historic contamination has been addressed and current gasoline station operations, the site has been assigned a **Medium** risk rating for the preferred alternative.

Site 47

World's Best Cleaners 2654 Hollywood Boulevard Hollywood, Florida FDEP Facility ID: 9500235

This site is located adjacent to the south side of Hollywood Boulevard and 1,610 feet east of I-95, outside the project limits. FDEP issued a Consent Order to the Tailor Dry Cleaners at the 2654 address number. No record of contamination within FDEP and Broward County on-line data bases was found. An on-site field investigation observed a maintained building with no significant environmental concerns noted, although a utility room in the rear had protruding vents and pipes. No other updated supporting documentation is available at this time.

Construction activities are not proposed in proximity to this site. Based on the distance from the project corridor and no proposed subsurface activities in proximity to the facility, this site has been assigned a **Low** risk rating for the preferred alternative.

Site 48

Sunshine #165 (formerly known as Amoco and Marathon Johnson Street) 3034 Johnson Street
Hallandale Beach, Florida
FDEP Facility ID: 8502207

The site is adjacent to the south side of Johnson Street and approximately 400 feet west of I-95. The location is an active retail gasoline station with two (2) 10,000-gallon ethanol USTs, one 10,000-gallon gasoline UST and a 550-gallon waste oil



UST. In 1989, contaminated soils were encountered during tank replacement activities. Subsequently, 1,191 tons of excessively contaminated soils were removed and disposed offsite. In 1990, the site received eligibility for state-funded cleanup under the EDI program, with an assigned score of 75. In 1991, a RAP proposing groundwater pump and treat was prepared and approved by Broward County. However, due to the changes in the petroleum cleanup program, the RAP was not implemented. In 2001, the site was proposed for NAM for one year. In subsequent years, a SAR was completed to delineate the horizontal and vertical extent of petroleum contamination at the site. A RAP addendum was proposed in 2009 and 2010, to perform in-situ air sparging with soil vapor extraction. Remediation activities were completed in 2015. Post remediation monitoring activities were performed through 2019. This facility is currently undergoing NAM. The May 2020 NAM Report confirmed groundwater petroleum concentrations above GCTLs at the site. A June 2021 NAM Report stated BTEX / MTBE constituents were below GCTLs in monitoring wells MW-3 and MW-4. Additional monitoring was recommended for monitoring wells MW-10 and MW-16 to confirm plume stability. No additional information was readily available for review.

Based on to distance from ROW, proposed pond construction approximately 320 feet east of this site, documented impacts, and current operations as a gasoline station, this site has been assigned a **High** risk rating for the preferred alternative.

Site 49

Marvin's Cleaners (currently Clean Paws, Inc.) 3030 Johnson Street, Hallandale Beach, FL FDEP Facility ID: 9501066; ERIC_4112

This site is adjacent to the south side of Johnson Street and approximately 450 feet west of I-95. The location operated as a dry cleaning facility from 1967 until 2003. Site assessment activities were completed in 1998 which reported soil and groundwater contamination of solvents/PCE at the site. Remedial activities were performed at the site to reduce contaminant concentrations from 2001 through 2009 when groundwater samples were reported below GCTLs. Remediation efforts were made through actions including septic tank cleaning, drain field excavation and the installation of an air sparging and soil vapor extraction (SVE) system. The SVE system consists of six horizontal vapor extraction wells, a moisture



separator with automatic pump-out, liquid carbon treatment, a 500-gallon holding tank, a regenerative vacuum blower, and a vapor-phase carbon vessel. The SVE system has been in operation for eight years and is ongoing. Concentrations increased at the site following remediation. A 2018 Biennial Groundwater Sampling Report confirmed groundwater concentrations above FDEP GCTLs. According to the report, the results indicate a small source area remaining on site. Groundwater flow was reported to the east toward the I-95 project corridor.

Based on existing petroleum impacts to groundwater, distance to the project corridor, documented groundwater flow toward the project corridor and proposed pond construction in proximity to the facility, the site has been assigned a **High** risk rating for the preferred alternative.

Site 50

Sunshine #30 3000 Johnson Street Hallandale Beach, Florida FDEP Facility ID: 8502723

The site is adjacent to the south side of Johnson Street and approximately 160 feet west of I-95. The location is an active retail gasoline station and currently operates two (2) 10,000-gallon ethanol USTs. The site has three (3) documented discharges that have completed cleanup activities and the most recent discharge was issued an SRCO in 2010. A Compliance Inspection Report from March 2020 indicates that the facility is in compliance.

A dry retention pond is proposed for construction 90 feet east of the site. Based on the current regulatory status, gasoline station operations and potential for excavation and dewatering activities in proximity to the facility the site has been assigned a **Medium** risk rating for the preferred alternative.

Site 51

Michel Auto Repairs (currently Hollywood Tires) 2922 Johnson Street Hollywood, Florida County Facility ID: 02882



This site is located adjacent to the south side of Johnson Street and approximately 135 feet east of I-95. This facility currently provides automotive repair services and maintains a current Broward County Hazardous Material License. No history of non-compliance activities or violations were documented for this site. Hazardous wastes generated onsite include petroleum products, solvents, coolant, batteries, rags and fluorescent bulbs. The facility is reported to be on septic by the BCEPGMD.

A dry retention pond is proposed for construction in proximity of the site. Based on the site being on septic and the potential for excavation and dewatering activities in close proximity to the facility, this site has been assigned a **Medium** risk rating for the preferred alternative.

Site 52

Former Sunset Golf Club (currently vacant land)
2727 Johnson Street
Hollywood, Florida
FDEP Facility ID: FLR10TJ71; County Facility ID19554

This site is located adjacent to the ROW on the north side of Johnson Street and adjacent on the eastside of I-95. A review of historical aerials determined this site was developed circa 1952. Golf course operations were terminated in 2014. Arsenic impacts to soil and groundwater, above the FDEP CTLs, were discovered in a Phase I and subsequent Phase II ESA, conducted in 2006. SARs completed in July 2018 and revised in July of 2019, documented groundwater flow at the site in the northwest direction (toward the I-95 project corridor) and summarized the excavation and disposal of approximately 149.48 tons of soil. A RAP submitted in June 2019, proposed the dredging and disposal of an additional 489 tons of soil and soil blending to lower concentrations of arsenic in the soil. A revised RAP dated May 2020 proposed the construction of a stormwater detention area at the center of the site, excavation of contaminated soils from the proposed detention area and placement of two feet of clean fill throughout the property. Additionally, three quarters of NAM was conducted onsite to evaluate plume stability. In October 2020, the site was issued a No Further Action with Controls (NFAC) status after the BCEPGMD received a copy of the DRC restricting groundwater use at the site. In October 2020, the City of Hollywood purchased the land. Currently, the land is vacant. During the pedestrian/windshield survey, the site appeared vacant and fenced, with vegetative overgrowth.



A stormwater pond is proposed on this site. Based on the proposed excavation and dewatering activities, and documented arsenic exceedances in soil and groundwater above SCTLs / GCTLs proximity to the ROW, and DRC restricting groundwater use, this site has been assigned a **High** risk rating for the preferred alternative.

7.3 ASBESTOS

No asbestos surveys were conducted for the preferred alternative. Bridge structures or facilities proposed for widening may have presumed ACM as defined by the Occupational Health and Safety Administration (OSHA) which includes thermal system insulation and surfacing materials. Bridge components such as Class V Finish, joints, black mastic, bearing pads, breaks for bascule bridges may contain ACM. Additionally, structures built prior to 1981, may contain presumed ACM. Asbestos surveys are recommended during final design.

7.4 HEAVY METALS

No heavy metal surveys were conducted for the preferred alternative. Due to the common use of lead-based paint coating for corrosion in the 1960s and 1970s, a heavy metal survey for bridges requiring widening or demolition is recommended during final design.

7.5 ETDM ETAT REVIEW

The project was reviewed through the FDOT's ETDM process where members of the ETDM ETAT provide input and comments; the ETDM Screening Summary Report (No. 14254) is contained in **Appendix C**. The following is a summary of the ETAT reviews.

The SFWMD, EPA and FHWA commented the project will have a "Moderate" effect on contamination. The agency comments, and the corresponding response/action taken by FDOT is included below each comment:

a) <u>Comment</u>: The project is expected to have direct effects on surface and ground water. Construction methodologies must be designed to minimize movement of contaminant plumes. If dewatering is necessary, a water use permit may be required. Projects that do not qualify for the general permit provided under rule 40E-2.061 (2), FACC will require a water use permit from



SFWMD. The SFWMD assigned an effect of "Moderate" to contamination during their ETAT reviews.

<u>Response</u>: Dewatering may be necessary during the construction of the proposed bridges. FDOT will utilize best management practices during construction activities to minimize migration of contaminant plumes.

- b) <u>Comment</u>: The EPA recommended conducting a contamination assessment according to the PD&E Manual, Part 2, Chapter 20.
 - <u>Response</u>: A Contamination Screening Evaluation was conducted as part of this PD&E Study.
- c) <u>Comment</u>: The FHWA stated contaminated sites were located near the project and some impacts may not be avoided. The FHWA assigned an effect of "Moderate" to contamination during their ETAT reviews.
 - Response: No response required.
- d) A Contamination Level II Assessment will be performed for Medium and High risk sites during final design.

7.6 PERMITS AND SPECIFICATIONS

Dewatering is anticipated to occur, as such a dewatering permit will be required from FDEP/SFWMD. The contractor will be held responsible for ensuring compliance with any necessary dewatering permit(s). The dewatering plan will need to consider the radius of influence of any dewatering activity on nearby contamination plumes to avoid potential contamination plume exacerbation. The status of the sites will be updated accordingly at each future design phase. All permits will be obtained in accordance with Federal, State, and local laws and regulations and in coordination with the District Contamination Impact Coordinator (DCIC).

If dewatering activities are proposed within 500 feet of a contaminated site, a FDOT CAR Contractor will provide assistance during the preparation of the dewatering permit application and assist in the permit process. Roadway plans will have a general note listing any area of dewatering concerns with applicable

I-95 (SR 9) PD&E Study

stationing. See Part 2, Chapter 20 Contamination, paragraph 22.2.5.2 Dewatering During Construction for further details. Additionally, see Part 1, Chapter 12, Environmental Permits and Part 2, Chapter 11, Water Quality Impact Evaluation for guidance on NPDES permitting.

8.0 CONCLUSIONS AND RECOMMENDATIONS

This CSER was prepared pursuant to the FDOT's PD&E Manual, Part 2, Chapter 20 (Contamination), July 1, 2020. This CSER identified 52 sites for evaluation associated with the preferred alternative. These sites consisted mainly of former/current gas stations, dry cleaners, landfills and one CERCLA site within one-half mile. Risk rankings were assigned to each potentially contaminated site after reviewing data obtained from regulatory databases, historical land uses, on-site field visits, proposed construction activity and proposed ROW acquisition.

In general, the project area consists of residential, retail, commercial, light industrial, utility/transportation support facilities, parks, community facilities and some undeveloped lands. The Medium and High risk sites (see *Table 7.1*) may require a Contamination Level II Assessment consisting of soil and groundwater testing should excavation/earthwork, drainage installation, structure installation or ROW acquisition be proposed adjacent to them.

See **Table 7.1** for a list of all 52 sites with their name, contamination disposition/status, and risk ranking. To evaluate potential impacts to planned construction activities, Medium and High risk sites are recommended for soil and groundwater sampling should ROW acquisition or construction activities be proposed that impacts those sites.

Table 8.1 provides a summary of risk ratings for the preferred alternative.

Table 8.1 – Summary of Risk Ratings for the Preferred Alternative

| Alternative | Contamination Risk | | | |
|-----------------------|--------------------|-----|--------|------|
| Allemalive | No | Low | Medium | High |
| Preferred Alternative | 5 | 20 | 16 | 11 |



All risk ratings have been assigned based on the guidelines stated in the FDOT PD&E Manual, Part 2, Chapter 20.

As previously stated, hazardous materials surveys for asbestos containing materials and metal-based coatings were not included in this evaluation but, are recommended during final design as existing bridge widenings are proposed.

9.0 REFERENCES

Aerial Photographs. Florida Department of Environmental Protection APLUS Aerial Photography Archive. https://fdotewp1.dot.state.fl.us/AerialPhotoLookUpSystem https://data.labins.org/2003/fdotewp1.dot.state.fl.us

Broward County Property Appraiser, Fort Lauderdale, Florida

Broward County. ENVIROS Database, Tallahassee, Florida

EPA, Envirofacts, Multi-system Database Search

Environmental Record Search (ERS). 2017. Government Records Report.

Environmental Protection Agency (USEPA) Region 4, Atlanta, Georgia

ESRI. 2017. World Imagery. ArcGIS Online. http://www.arcgis.com.

FDEP. Information Portal, Tallahassee, Florida

FDEP. Oculus Database, Tallahassee, Florida

FDOT. July 1, 2020. Contamination. Project Development and Environment Manual. Chapter 20, Part 2.

FDOT. September 6, 2019. Efficient Transportation Decision Making Summary Report Number 14254 – #14254 I-95 from South of Hallandale Beach Boulevard to North of Hollywood Boulevard.



Federal Register, Part III, Environmental Protection Agency. 40 CFR Part 312, November 1, 2013. Standards and Practices for All Appropriate Inquiries; Final Rule

Florida Department of Health. Environmental Health. Retrieved from http://www.floridahealth.gov/environmental-health/index.html

Florida Natural Areas Inventory. 2019. Cooperative Land Cover Map, Version 3.3.

Miami-Dade County Department of Regulatory and Economic Resources Management (RER), Miami, Florida

Miami-Dade County Environmental Considerations GIS database application (ECA). 2019. http://gisweb.miamidade.gov/EnvironmentalConsiderations

Soil Survey of Broward County. 1972. United States Department of Agriculture (USDA), Soil Conservation Service United States

USGS (cooperation with SFWMD) 1991 Water Resources Investigation Report 90-4108, "Water Hydrogeology of the Surficial Aquifer System, Dade County, Florida (pg. 44)

APPENDICES

Appendix A – Environmental Record Search (ERS) Report

See CSER Volume 2 of 2 for Appendix B through F

Appendix B – Site Photographs

Appendix C – Tenant and Agency Coordination

Appendix D – Wet Swales and Surface Waters

Appendix E - USGS Active Groundwater Wells

Appendix F – Supporting Documentation for Medium and High Risk Sites



APPENDIX A

Environmental Record Search (ERS) Report





RecCheck

Area Report Results

The Standard for ASTM/AAI Radius Searches
(One Mile Environmental Records Search, Exceeds ASTM 1527/1528 and EPA All Appropriate Inquiry)



Site Location:

Project Corridor Broward County, FL 33020 (N 25-59-57, W 80-10-1) NAD83



TABLE OF CONTENTS

| EXECUTIVE SUMMARY | 1 |
|--|-----|
| SUMMARY OF OCCURRENCES | 3 |
| POTENTIAL AREAS OF CONCERN/CONTAMINATION SUMMARY | 84 |
| DATABASE OCCURRENCE SUMMARY | 84 |
| SITE LOCATION TOPOGRAPHIC MAP | 91 |
| SITE LOCATION MAP | 92 |
| 1-MILE RADIUS STREET MAP W/OCCURRENCES (MAP1) | 93 |
| GRID LAYOUT MAP KEY | 94 |
| GRID MAP 101 | 95 |
| GRID MAP 102 | 96 |
| GRID MAP 103 | 97 |
| GRID MAP 104 | 98 |
| GRID MAP 105 | 99 |
| GRID MAP 106 | 100 |
| GRID MAP 107 | 101 |
| GRID MAP 108 | 102 |
| GRID MAP 109 | 103 |
| GRID MAP 110 | 104 |
| GRID MAP 111 | 105 |
| GRID MAP 112 | 106 |
| GRID MAP 113 | 107 |
| GRID MAP 114 | 108 |
| GRID MAP 115 | 109 |
| GRID MAP 116 | 110 |
| GRID MAP 117 | 111 |
| GRID MAP 118 | 112 |
| GRID MAP 119 | 113 |
| GRID MAP 120 | 114 |
| GRID MAP 121 | 115 |
| GRID MAP 122 | 116 |
| | |



| GRID MAP 123 | 117 |
|---|------|
| GRID MAP 124 | 118 |
| GRID MAP 125 | 119 |
| GRID MAP 126 | 120 |
| GRID MAP 127 | 121 |
| GRID MAP 128 | 122 |
| 1-MILE TOPOGRAPHIC MAP W/OCCURRENCES (MAP3) | 123 |
| AGENCY DIFFERENCES IN MAPPED LOCATIONS (MAP4) | 124 |
| SUMMARY OF AGENCY DIFFERENCES | 125 |
| POTENTIAL AREAS OF CONCERN/CONTAMINATION (MAP6) | 143 |
| LISTED OCCURRENCE DETAILS | 144 |
| RECORDS SOURCES SEARCHED | 994 |
| UN-MAPPABLE OCCURRENCES | 1039 |
| DISCLAIMER, LIMITS AND LIABILITIES | 1040 |



EXECUTIVE SUMMARY

INFORMATION ON THE REQUESTED LOCATION

| Site Address: | Project Corridor Broward County, FL 33020 |
|--|--|
| Client Project Name/Number: | 2104680573 |
| Coordinates: | N 25-59-57, W 80-10-1 (NAD 83) 25.99905307585, -80.166995732076 |
| Date of Report | March 20, 2017 |
| ERS Project Number: | 2104680573 |
| Subject Site Listed on the following lists: | Multiple Agency Lists |
| Subject Site Listed as Map ID#: | Multiple Map IDs |
| USGS 7.5 Minute Quad Map: | North Miami (2015-07-27) |
| Subject Site Located within a Potential Area of Concern: | No |
| Township, Section and Range: | Township: 51S Range: 42E Section: 21 |
| Site Elevation: (feet above or below (-) mean sea level) | Approximately 8 ft near the center of the area. |
| Flood Zone: (FEMA Q3 Digital Data) | Panel: 12086C0131L, Effective Date: 9/11/2009 Electronic Flood Zone information is not available. Check www.FEMA.gov for map. |
| Fire Insurance Map Coverage: | There may be coverage of your site. |
| Radon Information: | EPA Radon Zone: 3 (Predicted avg for county: < 2 pCi/L)For zip code 33020: Number of tests per zip code: 6 Number of tests where radon is > 4 pCi/L: 0 Percentage of test where radon is > 4 pCi/L: Not Reported Other Information: Not Reported |
| Search Radius Expansion Size: (In Miles) | 0 |



| Soil Type: (USDA Soil Survey Geographic Database) (SSURGO) | Urban land Map Unit Type: Consociation Hydric: Unranked Drainage Class: Somewhat poorly drained General Information: Sandy, siliceous, hyperthermic Alfic Udarents |
|--|--|
| Zip Codes Searched for "Un-Mappable" Sites: | Not Researched |
| Occurrence Count: | 1002 |



SUMMARY OF OCCURRENCES

| | ſ | <u>; </u> | 1 GEGERREN | | . | |
|---------------------|--|--|------------|--------|---------------------|------------------------|
| MAP ID | ID/SITE NAME | ADDRESS | DATABASE | STATUS | DISTANCE (MILES) | ELEV DIFF (FEET) |
| 3 Maps: 1, 3 | 9700525 PEMBROOK RADIO TOWER- WKIS | 3324 PEMBROKE RD HOLLYWOOD | AST2-FL | Listed | Subject Site | N/A |
| 2 Maps: 1, 3 | 8622418 HOLLYWOOD CITY-POLICE GARAGE | 3250 HOLLYWOOD BLVD HOLLYWOOD | AST2-FL | Listed | Subject Site | N/A |
| 5 Maps: 1, 3 | 8736630 CONROY, SIMBERG, GANNON, KREVANS & ABEL, PA | 3440 HOLLYWOOD BLVD HOLLYWOOD | AST2-FL | Listed | Subject Site | N/A |
| 4 Maps: 1, 3 | 9814352 HOLLYWOOD CITY -FIRE ST#31 | 3401 HOLLYWOOD BLVD HOLLYWOOD | AST2-FL | Listed | Subject Site | N/A |
| 6 Maps: 1, 3 | 9810015 MCNICOL MIDDLE SCHOOL | 1602 S 27TH AVE HOLLYWOOD | AST2-FL | Listed | Subject Site | N/A |
| 1 Maps: 1, 3 | 9809512 HALLANDALE BEACH CITY I-95 PUMP STAT | 2001 SW 30TH AVE HALLANDALE | AST2-FL | Listed | Subject Site | N/A |
| 12 Maps: 1, 3 | 9809512 HALLANDALE BEACH CITY I-95 PUMP STAT | 2001 SW 30TH AVE HALLANDALE | AST-FL | Listed | Subject Site | N/A |
| 8 Maps: 1, 3 | 9700525 PEMBROOK RADIO TOWER- WKIS | 3324 PEMBROKE RD HOLLYWOOD | AST-FL | Listed | Subject Site | N/A |
| 9 Maps: 1, 3 | 8625884 TEXACO- PEMBROKE ROYAL | 2951 PEMBROKE RD HOLLYWOOD | AST-FL | Listed | Subject Site | N/A |
| 11 Maps: 1, 3 | 8622418 HOLLYWOOD CITY-POLICE GARAGE | 3250 HOLLYWOOD BLVD HOLLYWOOD | AST-FL | Listed | Subject Site | N/A |



| MAP ID | ID/SITE NAME | ADDRESS | DATABASE | STATUS | DISTANCE (MILES) | ELEV DIFF (FEET) |
|---|--|---|----------|--------|---------------------|------------------------|
| 7 Maps: 1, 3 | 8736630 CONROY, SIMBERG, GANNON, KREVANS & ABEL, PA | 3440 HOLLYWOOD BLVD HOLLYWOOD | AST-FL | Listed | Subject Site | N/A |
| 13 Maps: 1, 3 | 9814349 HOLLYWOOD CITY -FIRE ST#31 | 3401 HOLLYWOOD BLVD HOLLYWOOD | AST-FL | Listed | Subject Site | N/A |
| 10 Maps: 1, 3 | 9810015 MCNICOL MIDDLE SCHOOL | 1602 S 27TH AVE HOLLYWOOD | AST-FL | Listed | Subject Site | N/A |
| 14 Maps: 1, 3 | BF060401001 Harbour Cove Associates | 100 Northwest 9th Terrace HALLANDALE BEACH | BF-FL | BF-FL | Subject Site | N/A |
| 22 Maps: 1, 3 | 8622371 FLOWERS BAKING CO | 3260 W PEMBROKE RD PEMBROKE PARK | CF-FL | Listed | Subject Site | N/A |
| 23 Maps: 1, 3 | 8732245 BRAKE & MUFFLER AUTHORITY | 801 W HALLANDALE BEACH RD HALLANDALE | CF-FL | Listed | Subject Site | N/A |
| 2 <u>1</u> Maps: <u>1</u> , <u>3</u> | 8502153 SHELL-FIRST COAST ENERGY #3828 | 2801 PEMBROKE RD HOLLYWOOD | CF-FL | Listed | Subject Site | N/A |
| 24 Maps: 1, 3 | 8502126 MOBIL- HOLLYWOOD BLVD | 2911 HOLLYWOOD BLVD HOLLYWOOD | CF-FL | Listed | Subject Site | N/A |
| 18 Maps: 1, 3 | 8502583 DAVO AUTO CENTER | 2828 HOLLYWOOD BLVD HOLLYWOOD | CF-FL | Listed | Subject Site | N/A |
| $ \begin{array}{c} \underline{17} \\ \text{Maps:} \\ \underline{1}, \underline{3} \end{array} $ | 8501699 SUNOCO #0613- 9968 | 3180 W HALLANDALE BEACH BLVD HALLANDALE | CF-FL | Listed | Subject Site | N/A |
| 16 Maps: 1, 3 | 8502526 SHELL-FIRST COAST ENERGY #3829 | 2800 HOLLYWOOD BLVD HOLLYWOOD | CF-FL | Listed | Subject Site | N/A |
| 15 Maps: 1, 3 | 000069600136 HOLLYWOOD CLEANERS - FORMER | 3201 HOLLYWOOD BLVD BAY #448 HOLLYWOOD | CF-FL | Listed | Subject Site | N/A |



| MAP ID | ID/SITE NAME | ADDRESS | DATABASE | STATUS | DISTANCE (MILES) | ELEV DIFF (FEET) |
|--|--|---|---------------|--------|---------------------|------------------------|
| 19 Maps: 1, 3 | 8501728 HB 1000-18 LLC | 1021 W HALLANDALE BEACH BLVD HALLANDALE | CF-FL | Listed | Subject Site | N/A |
| 20 Maps: 1, 3 | 8502072 HALLANDALE BEACH U-GAS | 999 W HALLANDALE BEACH BLVD HALLANDALE | CF-FL | Listed | Subject Site | N/A |
| 27 Maps: 1, 3 | 27 HARBOUR COVE ASSOCIATES | 100 NORTHWEST 9TH TERRACE HALLANDALE BEACH | Controls-FL | Listed | Subject Site | N/A |
| 25 Maps: 1, 3 | 6 SHORELINE FOUNDATIONS | 3153 HALLANDALE BEACH BOULEVARD PEMBROKE PARK | Controls-FL | Listed | Subject Site | N/A |
| 26 Maps: 1, 3 | 544 GALLO MARBLE ENTERPRISES INC | 500 ANSIN BOULEVARD HALLANDALE BEACH | Controls-FL | Listed | Subject Site | N/A |
| 30 Maps: 1, 3 | 12247-01-BRO McNicol Middle School | 1602 S 27TH AVE Hollywood | County-AST-FL | Listed | Subject Site | N/A |
| 33 Maps: 1, 3 | 06605-01-BRO City Of Hollywood- Fire Station #31 | 3401 HOLLYWOOD BLVD Hollywood | County-AST-FL | Listed | Subject Site | N/A |
| 3 <u>1</u> Maps: <u>1</u> , <u>3</u> | 04706-01-BRO WKIS Main Transmitter Plant | 3324 PEMBROKE RD Pembroke Park | County-AST-FL | Listed | Subject Site | N/A |
| 28 Maps: 1, 3 | 00448-02-BRO City of Hollywood, Police Evidence Storage Facility | 3250 HOLLYWOOD BLVD Hollywood | County-AST-FL | Listed | Subject Site | N/A |
| 32 Maps: 1, 3 | 06111-01-BRO City of Hallandale I- 95 Pump Station | 2001 SW 30TH AVE Hallandale Beach | County-AST-FL | Listed | Subject Site | N/A |
| 29 Maps: 1, 3 | 00591-02-BRO City of Hollywood - Water Treatment Plant | 3441 HOLLYWOOD BLVD Hollywood | County-AST-FL | Listed | Subject Site | N/A |
| 34 Maps: 1, 3 | 08300-01-BRO Venture Corporate Center | 3440 HOLLYWOOD BLVD Hollywood | County-AST-FL | Listed | Subject Site | N/A |



| MAP ID | ID/SITE NAME | ADDRESS | DATABASE | STATUS | DISTANCE (MILES) | ELEV DIFF (FEET) |
|--|---|---|------------------|--------|---------------------|------------------------|
| 98 Maps: 1, 3 | 07753-BRO Finishing Touch Paint & Body Shop Corp., The | 1859 SW 31ST AVE Pembroke Park | County-Others-FL | Listed | Subject Site | N/A |
| 47 Maps: 1, 3 | 02341-BRO Racetrac Station #491 | 3031 SW 31ST AVE Pembroke Park | County-Others-FL | Listed | Subject Site | N/A |
| 48 Maps: 1, 3 | 02305-BRO Westar | 3180 W HALLANDALE BEACH BLVD Pembroke Park | County-Others-FL | Listed | Subject Site | N/A |
| 5 <u>4</u> Maps: <u>1</u> , <u>3</u> | 01571-BRO Advanced Systems, Inc. | 1415 S 30TH AVE Hollywood | County-Others-FL | Listed | Subject Site | N/A |
| 66 Maps: 1, 3 | 02767-BRO Brake Kingdom | 915 W HALLANDALE BEACH BLVD Hallandale Beach | County-Others-FL | Listed | Subject Site | N/A |
| 88 Maps: 1, 3 | 05559-BRO Cycle Race Tek, Inc. | 400 ANSIN BLVD Hallandale Beach | County-Others-FL | Listed | Subject Site | N/A |
| 46 Maps: 1, 3 | 02498-BRO Hallandale Auto Center, Inc. | 99 SW 10TH AVE Hallandale Beach | County-Others-FL | Listed | Subject Site | N/A |
| 45 Maps: 1, 3 | 02551-BRO Miami Herald Publishing Company | 3325 HOLLYWOOD BLVD Hollywood | County-Others-FL | Listed | Subject Site | N/A |
| 50 Maps: 1, 3 | 07834-BRO T-Mobile USA, Inc - Omid Corp | 2835 HOLLYWOOD BLVD Hollywood | County-Others-FL | Listed | Subject Site | N/A |
| 69 Maps: 1, 3 | 02746-BRO Speed Injected, Inc. | 315 ANSIN BLVD Hallandale Beach | County-Others-FL | Listed | Subject Site | N/A |
| 36 Maps: 1, 3 | 01194-BRO Global Supply Company, Inc. | 590 ANSIN BLVD Hallandale Beach | County-Others-FL | Listed | Subject Site | N/A |
| 106 Maps: 1, 3 | 07734-BRO T-Mobile USA, Inc - Omnipoint Switch Office | 600 ANSIN BLVD Hallandale Beach | County-Others-FL | Listed | Subject Site | N/A |
| 65 Maps: 1, 3 | 01348-BRO Goodyear Tire & Rubber Company #2544 | 2825 HOLLYWOOD BLVD Hollywood | County-Others-FL | Listed | Subject Site | N/A |



| MAP ID | ID/SITE NAME | ADDRESS | DATABASE | STATUS | DISTANCE (MILES) | ELEV DIFF (FEET) |
|--|---|--|------------------|--------|---------------------|------------------------|
| 126 Maps: 1, 3 | 07879-BRO James Lanier Education Center | 1050 NW 7TH CT Hallandale Beach | County-Others-FL | Listed | Subject Site | N/A |
| 58 Maps: 1, 3 | 16680-BRO Megacenter Hallandale-SPEC SPACE | 1000 PEMBROKE RD Hallandale Beach | County-Others-FL | Listed | Subject Site | N/A |
| 77 Maps: 1, 3 | 01343-BRO Florida Waterproofing Supply, Inc. | 2840 S PARK RD Pembroke Park | County-Others-FL | Listed | Subject Site | N/A |
| 4 <u>3</u> Maps: <u>1</u> , <u>3</u> | 01354-BRO Hardee's Tire | 2705 HOLLYWOOD BLVD Hollywood | County-Others-FL | Listed | Subject Site | N/A |
| 70 Maps: 1, 3 | 01535-BRO Stevens Auto Service Center | 2829 PEMBROKE RD Hollywood | County-Others-FL | Listed | Subject Site | N/A |
| 76 Maps: 1, 3 | 15602-BRO Florida State Recycling Center | 1805 SW 31ST AVE Pembroke Park | County-Others-FL | Listed | Subject Site | N/A |
| 74 Maps: 1, 3 | 15063-BRO Mercedes Service Center | 911 W HALLANDALE BEACH BLVD Hallandale Beach | County-Others-FL | Listed | Subject Site | N/A |
| 73 Maps: 1, 3 | 15260-BRO T-Mobile - 6MD1459C | 850 SW 11TH CT Hallandale Beach | County-Others-FL | Listed | Subject Site | N/A |
| 7 <u>1</u> Maps: <u>1</u> , <u>3</u> | 15445-BRO World Best Dry Cleaning Services | 2654 HOLLYWOOD BLVD Hollywood | County-Others-FL | Listed | Subject Site | N/A |
| 62 Maps: 1, 3 | 01886-BRO Hunter Photographic Services, Inc. | 2743 HOLLYWOOD BLVD Hollywood | County-Others-FL | Listed | Subject Site | N/A |
| 44 Maps: 1, 3 | 14043-BRO Budget Equipment Rental | 2512 SW 30TH AVE Pembroke Park | County-Others-FL | Listed | Subject Site | N/A |
| 5 <u>9</u> Maps: <u>1</u> , <u>3</u> | 15361-BRO Family Tire Distributors | 2817 PEMBROKE RD Hollywood | County-Others-FL | Listed | Subject Site | N/A |
| 6 <u>1</u> Maps: <u>1, 3</u> | 02119-BRO Sunshine #30030 | 3000 JOHNSON ST Hollywood | County-Others-FL | Listed | Subject Site | N/A |



| MAP ID | ID/SITE NAME | ADDRESS | DATABASE | STATUS | DISTANCE (MILES) | ELEV DIFF (FEET) |
|---------------------|--|--|------------------|------------|---------------------|------------------------|
| 38 Maps: 1, 3 | NOV15-0021-BRO 3101 Realty Corp. | 3101 W HALLANDALE BEACH BLVD Pembroke Park | County-Others-FL | NOV Issued | Subject Site | N/A |
| 72 Maps: 1, 3 | 02073-BRO Hollywood Woodwork, Inc. | 1551 S 30TH AVE Hollywood | County-Others-FL | Listed | Subject Site | N/A |
| 63 Maps: 1, 3 | 01776-BRO Richard Danvers Automotive, Inc. | 2514 SW 30TH AVE Pembroke Park | County-Others-FL | Listed | Subject Site | N/A |
| 83 Maps: 1, 3 | 07873-BRO MetroPCS (MIA628SW220) T- Mobile Hallandale | 600 ANSIN BLVD Hallandale Beach | County-Others-FL | Listed | Subject Site | N/A |
| 87 Maps: 1, 3 | 1163A-BRO CITGO DAVID | 1021 W HALLANDALE BEACH BLVD Hallandale Beach | County-Others-FL | Listed | Subject Site | N/A |
| 56 Maps: 1, 3 | 15905-BRO Kosher Motors | 2829 PEMBROKE RD Hollywood | County-Others-FL | Listed | Subject Site | N/A |
| 40 Maps: 1, 3 | 13588-BRO Kandyland Kustom's LLC | 1805 SW 31ST AVE Hallandale Beach | County-Others-FL | Listed | Subject Site | N/A |
| 67 Maps: 1, 3 | 01583-BRO Fine Decorators, Inc. | 301 ANSIN BLVD Hallandale Beach | County-Others-FL | Listed | Subject Site | N/A |
| 55 Maps: 1, 3 | 13360-BRO Gifted Touch Body Shop, LLC | 1859 SW 31ST AVE Pembroke Park | County-Others-FL | Listed | Subject Site | N/A |
| 75 Maps: 1, 3 | 14923-BRO T-Mobile - 6FB1169B | 2952 SW 30TH AVE Pembroke Park | County-Others-FL | Listed | Subject Site | N/A |
| 57 Maps: 1, 3 | 16101-BRO Complete Auto Body Repairs, Inc. | 400 ANSIN BLVD Hallandale Beach | County-Others-FL | Listed | Subject Site | N/A |
| 37 Maps: 1, 3 | NOV12-0004-BRO Racetrac Petroleum, Inc. | 3031 SW 31ST AVE Pembroke Park | County-Others-FL | Closed | Subject Site | N/A |



| MAP ID | ID/SITE NAME | ADDRESS | DATABASE | STATUS | DISTANCE (MILES) | ELEV DIFF (FEET) |
|--|---|---|------------------|--------|---------------------|------------------------|
| 127 Maps: 1, 3 | APCF-0002653- MDD AAA AIR CONDITIONING & REFRIGERATION, INC. | 3050 COUNTRY CLUB PL HALLANDALE | County-Others-FL | Listed | Subject Site | N/A |
| 86 Maps: 1, 3 | 00485-BRO Advance Auto Parts #9479 | 3000 W HALLANDALE BEACH BLVD Pembroke Park | County-Others-FL | Listed | Subject Site | N/A |
| 89 Maps: 1, 3 | NOV12-0011-BRO Environmental Consulting & Technology, Inc. | 3031 SW 31ST AVE Pembroke Park | County-Others-FL | Closed | Subject Site | N/A |
| 64 Maps: 1, 3 | 03393-BRO Doors Unlimited, Inc. | 1811 SW 31ST AVE Pembroke Park | County-Others-FL | Listed | Subject Site | N/A |
| 104 Maps: 1, 3 | 10400-BRO Electrohydraulic Machinery Company | 1851 SW 31ST AVE Pembroke Park | County-Others-FL | Listed | Subject Site | N/A |
| 102 Maps: 1, 3 | 00125-BRO Butch Stokes Automotive, Inc. | 2530 SW 30TH AVE Pembroke Park | County-Others-FL | Listed | Subject Site | N/A |
| 101 Maps: 1, 3 | 2701-BRO HALLANDALE SWITCH FACILIT | 600 ANSIN BLVD Hallandale Beach | County-Others-FL | Listed | Subject Site | N/A |
| 100 Maps: 1, 3 | 3210B-BRO GALLO MARBLE ENTERPRISES | 500 ANSIN BLVD Hallandale Beach | County-Others-FL | Listed | Subject Site | N/A |
| 5 <u>1</u> Maps: <u>1</u> , <u>3</u> | 3135-BRO CRANE CAMS INC | 100 NW 9TH TER Hallandale Beach | County-Others-FL | Listed | Subject Site | N/A |
| 96 Maps: 1, 3 | 1964B-BRO SHELL PAL CAP | 2801 PEMBROKE RD Hollywood | County-Others-FL | Listed | Subject Site | N/A |
| 94 Maps: 1, 3 | 07279-BRO Hollywood Woodwork, Inc. | 1425 S 30TH AVE Hollywood | County-Others-FL | Listed | Subject Site | N/A |
| 9 <u>1</u> Maps: <u>1</u> , <u>3</u> | 06230-BRO MetroPCS (MIA431SW105) | 2960 TAFT ST Hollywood | County-Others-FL | Listed | Subject Site | N/A |



| MAP ID | ID/SITE NAME | ADDRESS | DATABASE | STATUS | DISTANCE (MILES) | ELEV DIFF |
|------------------------------------|---|---|------------------|--------|---------------------|--------------|
| | | | | | | (FEET) |
| 113 Maps: 1, 3 | 06175-BRO Sprint Nextel FL 1666-Sunset & I-95 | 2835 HOLLYWOOD BLVD Hollywood | County-Others-FL | Listed | Subject Site | N/A |
| 124 Maps: 1, 3 | APCF-0004129- MDD SLM ENGINEERING, INC. | 3001 W HALLANDALE BCH.BLVD 319 PEMBROKE PARK | County-Others-FL | Listed | Subject Site | N/A |
| 118 Maps: 1, 3 | APCF-0001078- MDD COMFORT COOL, INC. | 1016 NW 1 CT HALLANDALE | County-Others-FL | Listed | Subject Site | N/A |
| 114 Maps: 1, 3 | 1208-BRO AMOCO #497 | 999 W HALLANDALE BEACH BLVD Hallandale Beach | County-Others-FL | Listed | Subject Site | N/A |
| 139 Maps: 1, 3 | 1008-BRO ECOL #9827 | 3180 W HALLANDALE BEACH BLVD Pembroke Park | County-Others-FL | Listed | Subject Site | N/A |
| 103 Maps: 1, 3 | 1451B-BRO CHEVRON | 2911 HOLLYWOOD BLVD Hollywood | County-Others-FL | Listed | Subject Site | N/A |
| 80 Maps: 1, 3 | 1012-BRO SHELL RADERSTORF'S | 2800 HOLLYWOOD BLVD Hollywood | County-Others-FL | Listed | Subject Site | N/A |
| 92 Maps: 1, 3 | 3677-BRO Former Aristocrat Cleaners | 3201 HOLLYWOOD BLVD Hollywood | County-Others-FL | Listed | Subject Site | N/A |
| 117 Maps: 1, 3 | 1263-BRO FLOWERS BAKING CO | 3262 PEMBROKE RD Pembroke Park | County-Others-FL | Listed | Subject Site | N/A |
| 82 Maps: 1, 3 | 1610-BRO DAVO AUTO CENTER | 2828 HOLLYWOOD BLVD Hollywood | County-Others-FL | Listed | Subject Site | N/A |
| 108 Maps: 1, 3 | 1964A-BRO SHELL PAL CAP | 2801 PEMBROKE RD Hollywood | County-Others-FL | Listed | Subject Site | N/A |
| 125 Maps: 1, 3 | 00696-BRO Platinum Autocollision Center Corp. | 1805 SW 31ST AVE Pembroke Park | County-Others-FL | Listed | Subject Site | N/A |
| 4 <u>1</u> Maps: <u>1, 3</u> | 00986-BRO 3325 Hollywood Boulevard Building | 3325 HOLLYWOOD BLVD Hollywood | County-Others-FL | Listed | Subject Site | N/A |

www.RecCheck.com Page 10
Copyright 2017 Environmental Record Search (ERS) All Rights Reserved 800-377-2430 2104680573



| MAP ID | ID/SITE NAME | ADDRESS | DATABASE | STATUS | DISTANCE (MILES) | ELEV DIFF (FEET) |
|--|---|---|------------------|--------|---------------------|------------------------|
| 5 <u>3</u> Maps: <u>1</u> , <u>3</u> | 00985-BRO Copo Paint & Body Shop, Inc. | 100 NW 9TH TER Hallandale Beach | County-Others-FL | Listed | Subject Site | N/A |
| 42 Maps: 1, 3 | 01149-BRO Orkin Exterminating Company | 1820 S 30TH AVE Hallandale Beach | County-Others-FL | Listed | Subject Site | N/A |
| 60 Maps: 1, 3 | APCF-0003486- MDD SEGUNDO R. MIRABAL | 3126 HARRISON ST HOLLYWOOD | County-Others-FL | Listed | Subject Site | N/A |
| 85 Maps: 1, 3 | 07351-BRO Signtex Imaging of Florida | 325 W ANSIN BLVD Hallandale Beach | County-Others-FL | Listed | Subject Site | N/A |
| 90 Maps: 1, 3 | 07260-BRO Fastcat Marine | 2830 S PARK RD Pembroke Park | County-Others-FL | Listed | Subject Site | N/A |
| 105 Maps: 1, 3 | 07151-BRO Champion Collision & Refinishing | 400 ANSIN BLVD Hallandale Beach | County-Others-FL | Listed | Subject Site | N/A |
| 78 Maps: 1, 3 | 02794-BRO Ital-Auto Services, Inc. | 361 ANSIN BLVD Hallandale Beach | County-Others-FL | Listed | Subject Site | N/A |
| 68 Maps: 1, 3 | APCF-0003804- MDD ALASKA BREEZE CORP. | 470 ANSIN BLVD SUITE G HALLANDALE | County-Others-FL | Listed | Subject Site | N/A |
| 123 Maps: 1, 3 | 06182-BRO Sprint MI73XC058- Lone Pine/Hallandale | 2952 SW 30TH AVE Pembroke Park | County-Others-FL | Listed | Subject Site | N/A |
| 131 Maps: 1, 3 | 07197-BRO Father & Sons Moving & Storage | 2516 SW 30TH AVE Pembroke Park | County-Others-FL | Listed | Subject Site | N/A |
| 8 <u>1</u> Maps: <u>1</u> , <u>3</u> | 00705-BRO Hollywood Animal Hospital, P.A. | 2864 HOLLYWOOD BLVD Hollywood | County-Others-FL | Listed | Subject Site | N/A |
| 132 Maps: 1, 3 | 06740-BRO Orion Pembroke | 1011 NW 8TH AVE Hallandale Beach | County-Others-FL | Listed | Subject Site | N/A |
| 138 Maps: 1, 3 | 06622-BRO New Cingular Wireless #22567 Presidents FL65 | 3440 HOLLYWOOD BLVD Hollywood | County-Others-FL | Listed | Subject Site | N/A |



| MAP ID | ID/SITE NAME | ADDRESS | DATABASE | STATUS | DISTANCE (MILES) | ELEV DIFF (FEET) |
|--|---|---|------------------|--------|---------------------|------------------------|
| 4 <u>9</u> Maps: <u>1</u> , <u>3</u> | 05135-BRO Golden Hands of Pembroke, Inc. | 2830 S PARK RD Pembroke Park | County-Others-FL | Listed | Subject Site | N/A |
| 140 Maps: 1, 3 | 06605-BRO City Of Hollywood- Fire Station #31 | 3401 HOLLYWOOD BLVD Hollywood | County-Others-FL | Listed | Subject Site | N/A |
| 141 Maps: 1, 3 | 06342-BRO Mechanic Masters, Inc. | 2740 S PARK RD Pembroke Park | County-Others-FL | Listed | Subject Site | N/A |
| 122 Maps: 1, 3 | 06314-BRO Amin's Auto Center, Inc. | 1806 SW 31ST AVE Pembroke Park | County-Others-FL | Listed | Subject Site | N/A |
| 7 <u>9</u> Maps: 1, 3 | 00683-BRO Hollywood, Police Dept | 3250 HOLLYWOOD BLVD Hollywood | County-Others-FL | Listed | Subject Site | N/A |
| 95 Maps: 1, 3 | 00448-BRO City of Hollywood, Police Evidence Storage Facility | 3250 HOLLYWOOD BLVD Hollywood | County-Others-FL | Listed | Subject Site | N/A |
| 119 Maps: 1, 3 | 06111-BRO City of Hallandale I- 95 Pump Station | 2001 SW 30TH AVE Hallandale Beach | County-Others-FL | Listed | Subject Site | N/A |
| 3 <u>9</u> Maps: <u>1</u> , <u>3</u> | 01160-BRO Sungraf, Inc. | 325 W ANSIN BLVD Hallandale Beach | County-Others-FL | Listed | Subject Site | N/A |
| 35 Maps: 1, 3 | 02181-BRO Pacific Coast Services, LLC | 3151 W HALLANDALE BEACH BLVD Pembroke Park | County-Others-FL | Listed | Subject Site | N/A |
| 128 Maps: 1, 3 | 02919-BRO Hallandale Complete Auto, Inc. | 26 NW 9TH TER Hallandale Beach | County-Others-FL | Listed | Subject Site | N/A |
| 135 Maps: 1, 3 | 05533-BRO Hallandale Artificial Kidney Center | 2655 HOLLYWOOD BLVD Hollywood | County-Others-FL | Listed | Subject Site | N/A |
| 111 Maps: 1, 3 | 12247-BRO McNicol Middle School | 1602 S 27TH AVE Hollywood | County-Others-FL | Listed | Subject Site | N/A |
| 84 Maps: 1, 3 | 04469-BRO Auto Clinic of South Florida | 311 ANSIN BLVD Hallandale Beach | County-Others-FL | Listed | Subject Site | N/A |



| MAP ID | ID/SITE NAME | ADDRESS | DATABASE | STATUS | DISTANCE (MILES) | ELEV DIFF (FEET) |
|--|---|--|------------------|--------|---------------------|------------------------|
| 110 Maps: 1, 3 | 04662-BRO Partners Petroleum Hallandale Beach Corp. | 1080 W HALLANDALE BEACH BLVD Hallandale Beach | County-Others-FL | Listed | Subject Site | N/A |
| 109 Maps: 1, 3 | 04647-BRO Pembroke Auto & Truck Service, Inc. | 2875 SW 30TH AVE Pembroke Park | County-Others-FL | Listed | Subject Site | N/A |
| 97 Maps: 1, 3 | 08055-BRO Microfilm Depot, The | 1843 SW 31ST AVE Pembroke Park | County-Others-FL | Listed | Subject Site | N/A |
| 116 Maps: 1, 3 | 03426-BRO Great Bear Auto Center | 2804 HOLLYWOOD BLVD Hollywood | County-Others-FL | Listed | Subject Site | N/A |
| 112 Maps: 1, 3 | 04706-BRO WKIS Main Transmitter Plant | 3324 PEMBROKE RD Pembroke Park | County-Others-FL | Listed | Subject Site | N/A |
| 99 Maps: 1, 3 | 08300-BRO Venture Corporate Center | 3440 HOLLYWOOD BLVD Hollywood | County-Others-FL | Listed | Subject Site | N/A |
| 52 Maps: 1, 3 | 02882-BRO Michel Auto Repairs, Inc. | 2922 JOHNSON ST Hollywood | County-Others-FL | Listed | Subject Site | N/A |
| 9 <u>3</u> Maps: <u>1</u> , <u>3</u> | 04206-BRO Marathon- Hollywood #590 | 3253 HOLLYWOOD BLVD Hollywood | County-Others-FL | Listed | Subject Site | N/A |
| 107 Maps: 1, 3 | 11102-BRO Davis Tours & Bus Charter | 2550 SW 30TH AVE Pembroke Park | County-Others-FL | Listed | Subject Site | N/A |
| 115 Maps: 1, 3 | 04094-BRO Amerika - OJ Gas Corporation | 1021 W HALLANDALE BEACH BLVD Hallandale Beach | County-Others-FL | Listed | Subject Site | N/A |
| 130 Maps: 1, 3 | 04111-BRO Amoco, Hallandale | 999 W HALLANDALE BEACH BLVD Hallandale Beach | County-Others-FL | Listed | Subject Site | N/A |
| 120 Maps: 1, 3 | 03648-BRO Just Rite Cleaners/World Best Dry Cleaners | 2654 HOLLYWOOD BLVD Hollywood | County-Others-FL | Listed | Subject Site | N/A |
| 137 Maps: 1, 3 | 03546-BRO Pembroke Park Shell (Giant #177) | 3250 PEMBROKE RD Pembroke Park | County-Others-FL | Listed | Subject Site | N/A |



| MAP ID | ID/SITE NAME | ADDRESS | DATABASE | STATUS | DISTANCE (MILES) | ELEV DIFF (FEET) |
|----------------------|---|--|------------------|--------|---------------------|------------------------|
| 146 Maps: 1, 3 | 03548-BRO KBF of South Florida, Inc. | 319 ANSIN BLVD Hallandale Beach | County-Others-FL | Listed | Subject Site | N/A |
| 145 Maps: 1, 3 | 03547-BRO Microfilm Depot, The | 1213 S 30TH AVE Hollywood | County-Others-FL | Listed | Subject Site | N/A |
| 144 Maps: 1, 3 | 03690-BRO Euro International Mfg., Inc. | 373 ANSIN BLVD Hallandale Beach | County-Others-FL | Listed | Subject Site | N/A |
| 143 Maps: 1, 3 | 03942-BRO FCE #3826 | 2635 HOLLYWOOD BLVD Hollywood | County-Others-FL | Listed | Subject Site | N/A |
| 142 Maps: 1, 3 | 03806-BRO FCE #3824 | 800 W HALLANDALE BEACH BLVD Hallandale Beach | County-Others-FL | Listed | Subject Site | N/A |
| 129 Maps: 1, 3 | 03206-BRO A & B Recycling, Inc. | 1708 SW 31ST AVE Pembroke Park | County-Others-FL | Listed | Subject Site | N/A |
| 136 Maps: 1, 3 | 04115-BRO Brake And Muffler Authority | 907 W HALLANDALE BEACH BLVD Hallandale Beach | County-Others-FL | Listed | Subject Site | N/A |
| 133 Maps: 1, 3 | 03950-BRO Shell, Iste, IncFCE #3828 | 2801 PEMBROKE RD Hollywood | County-Others-FL | Listed | Subject Site | N/A |
| 134 Maps: 1, 3 | 03951-BRO FCE #3829 - Shell Gascom, Inc | 2800 HOLLYWOOD BLVD Hollywood | County-Others-FL | Listed | Subject Site | N/A |
| 121 Maps: 1, 3 | 03176-BRO New Cingular Wireless EOEX | 2960 TAFT ST Hollywood | County-Others-FL | Listed | Subject Site | N/A |
| 162 Maps: 1, 3 | 03942-05-BRO FCE #3826 | 2635 HOLLYWOOD BLVD Hollywood | County-UST-FL | Listed | Subject Site | N/A |
| 161 Maps: 1, 3 | 04111-02-BRO Amoco, Hallandale | 999 W HALLANDALE BEACH BLVD Hallandale Beach | County-UST-FL | Listed | Subject Site | N/A |
| 158 Maps: 1, 3 | 02119-03-BRO Sunshine #30030 | 3000 JOHNSON ST Hollywood | County-UST-FL | Listed | Subject Site | N/A |



| MAP ID | ID/SITE NAME | ADDRESS | DATABASE | STATUS | DISTANCE (MILES) | ELEV DIFF (FEET) |
|----------------------|---|--|---------------|--------|---------------------|------------------------|
| 154 Maps: 1, 3 | 02119-02-BRO Sunshine #30030 | 3000 JOHNSON ST Hollywood | County-UST-FL | Listed | Subject Site | N/A |
| 163 Maps: 1, 3 | 04094-01-BRO Amerika - OJ Gas Corporation | 1021 W HALLANDALE BEACH BLVD Hallandale Beach | County-UST-FL | Listed | Subject Site | N/A |
| 172 Maps: 1, 3 | 06740-03-BRO Orion Pembroke | 1011 NW 8TH AVE Hallandale Beach | County-UST-FL | Listed | Subject Site | N/A |
| 161 Maps: 1, 3 | 04111-03-BRO Amoco, Hallandale | 999 W HALLANDALE BEACH BLVD Hallandale Beach | County-UST-FL | Listed | Subject Site | N/A |
| 163 Maps: 1, 3 | 04094-03-BRO Amerika - OJ Gas Corporation | 1021 W HALLANDALE BEACH BLVD Hallandale Beach | County-UST-FL | Listed | Subject Site | N/A |
| 163 Maps: 1, 3 | 04094-02-BRO Amerika - OJ Gas Corporation | 1021 W HALLANDALE BEACH BLVD Hallandale Beach | County-UST-FL | Listed | Subject Site | N/A |
| 152 Maps: 1, 3 | 02119-01-BRO Sunshine #30030 | 3000 JOHNSON ST Hollywood | County-UST-FL | Listed | Subject Site | N/A |
| 177 Maps: 1, 3 | 04094-05-BRO Amerika - OJ Gas Corporation | 1021 W HALLANDALE BEACH BLVD Hallandale Beach | County-UST-FL | Listed | Subject Site | N/A |
| 179 Maps: 1, 3 | 04094-04-BRO Amerika - OJ Gas Corporation | 1021 W HALLANDALE BEACH BLVD Hallandale Beach | County-UST-FL | Listed | Subject Site | N/A |
| 171 Maps: 1, 3 | 04662-02-BRO Partners Petroleum Hallandale Beach Corp. | 1080 W HALLANDALE BEACH BLVD Hallandale Beach | County-UST-FL | Listed | Subject Site | N/A |
| 172 Maps: 1, 3 | 06740-02-BRO Orion Pembroke | 1011 NW 8TH AVE Hallandale Beach | County-UST-FL | Listed | Subject Site | N/A |
| 172 Maps: 1, 3 | 06740-01-BRO Orion Pembroke | 1011 NW 8TH AVE Hallandale Beach | County-UST-FL | Listed | Subject Site | N/A |



| MAP ID | ID/SITE NAME | ADDRESS | DATABASE | STATUS | DISTANCE (MILES) | ELEV DIFF (FEET) |
|----------------------|---|--|---------------|--------|---------------------|------------------------|
| 173 Maps: 1, 3 | 07879-01-BRO James Lanier Education Center | 1050 NW 7TH CT Hallandale Beach | County-UST-FL | Listed | Subject Site | N/A |
| 174 Maps: 1, 3 | 04706-02-BRO WKIS Main Transmitter Plant | 3324 PEMBROKE RD Pembroke Park | County-UST-FL | Listed | Subject Site | N/A |
| 175 Maps: 1, 3 | 04662-01-BRO Partners Petroleum Hallandale Beach Corp. | 1080 W HALLANDALE BEACH BLVD Hallandale Beach | County-UST-FL | Listed | Subject Site | N/A |
| 175 Maps: 1, 3 | 04662-03-BRO Partners Petroleum Hallandale Beach Corp. | 1080 W HALLANDALE BEACH BLVD Hallandale Beach | County-UST-FL | Listed | Subject Site | N/A |
| 176 Maps: 1, 3 | 04206-01-BRO Marathon- Hollywood #590 | 3253 HOLLYWOOD BLVD Hollywood | County-UST-FL | Listed | Subject Site | N/A |
| 186 Maps: 1, 3 | 04111-12-BRO Amoco, Hallandale | 999 W HALLANDALE BEACH BLVD Hallandale Beach | County-UST-FL | Listed | Subject Site | N/A |
| 180 Maps: 1, 3 | 04206-03-BRO Marathon- Hollywood #590 | 3253 HOLLYWOOD BLVD Hollywood | County-UST-FL | Listed | Subject Site | N/A |
| 161 Maps: 1, 3 | 04111-01-BRO Amoco, Hallandale | 999 W HALLANDALE BEACH BLVD Hallandale Beach | County-UST-FL | Listed | Subject Site | N/A |
| 166 Maps: 1, 3 | 04111-10-BRO Amoco, Hallandale | 999 W HALLANDALE BEACH BLVD Hallandale Beach | County-UST-FL | Listed | Subject Site | N/A |
| 164 Maps: 1, 3 | 04111-07-BRO Amoco, Hallandale | 999 W HALLANDALE BEACH BLVD Hallandale Beach | County-UST-FL | Listed | Subject Site | N/A |
| 182 Maps: 1, 3 | 04206-02-BRO Marathon- Hollywood #590 | 3253 HOLLYWOOD BLVD Hollywood | County-UST-FL | Listed | Subject Site | N/A |
| 185 Maps: 1, 3 | 04206-04-BRO Marathon- Hollywood #590 | 3253 HOLLYWOOD BLVD Hollywood | County-UST-FL | Listed | Subject Site | N/A |
| 184 Maps: 1, 3 | 04111-09-BRO Amoco, Hallandale | 999 W HALLANDALE BEACH BLVD Hallandale Beach | County-UST-FL | Listed | Subject Site | N/A |



| MAP ID | ID/SITE NAME | ADDRESS | DATABASE | STATUS | DISTANCE (MILES) | ELEV DIFF (FEET) |
|----------------------|--|--|---------------|--------|---------------------|------------------------|
| 184 Maps: 1, 3 | 04111-08-BRO Amoco, Hallandale | 999 W HALLANDALE BEACH BLVD Hallandale Beach | County-UST-FL | Listed | Subject Site | N/A |
| 184 Maps: 1, 3 | 04111-14-BRO Amoco, Hallandale | 999 W HALLANDALE BEACH BLVD Hallandale Beach | County-UST-FL | Listed | Subject Site | N/A |
| 150 Maps: 1, 3 | 00448-01-BRO City of Hollywood, Police Evidence Storage Facility | 3250 HOLLYWOOD BLVD Hollywood | County-UST-FL | Listed | Subject Site | N/A |
| 184 Maps: 1, 3 | 04111-13-BRO Amoco, Hallandale | 999 W HALLANDALE BEACH BLVD Hallandale Beach | County-UST-FL | Listed | Subject Site | N/A |
| 178 Maps: 1, 3 | 04111-11-BRO Amoco, Hallandale | 999 W HALLANDALE BEACH BLVD Hallandale Beach | County-UST-FL | Listed | Subject Site | N/A |
| 189 Maps: 1, 3 | 03806-07-BRO FCE #3824 | 800 W HALLANDALE BEACH BLVD Hallandale Beach | County-UST-FL | Listed | Subject Site | N/A |
| 187 Maps: 1, 3 | 03806-03-BRO FCE #3824 | 800 W HALLANDALE BEACH BLVD Hallandale Beach | County-UST-FL | Listed | Subject Site | N/A |
| 169 Maps: 1, 3 | 03951-04-BRO FCE #3829 - Shell Gascom, Inc | 2800 HOLLYWOOD BLVD Hollywood | County-UST-FL | Listed | Subject Site | N/A |
| 199 Maps: 1, 3 | 03950-04-BRO Shell, Iste, IncFCE #3828 | 2801 PEMBROKE RD Hollywood | County-UST-FL | Listed | Subject Site | N/A |
| 169 Maps: 1, 3 | 03951-03-BRO FCE #3829 - Shell Gascom, Inc | 2800 HOLLYWOOD BLVD Hollywood | County-UST-FL | Listed | Subject Site | N/A |
| 191 Maps: 1, 3 | 03951-01-BRO FCE #3829 - Shell Gascom, Inc | 2800 HOLLYWOOD BLVD Hollywood | County-UST-FL | Listed | Subject Site | N/A |
| 188 Maps: 1, 3 | 03950-05-BRO Shell, Iste, IncFCE #3828 | 2801 PEMBROKE RD Hollywood | County-UST-FL | Listed | Subject Site | N/A |
| 188 Maps: 1, 3 | 03950-03-BRO Shell, Iste, IncFCE #3828 | 2801 PEMBROKE RD Hollywood | County-UST-FL | Listed | Subject Site | N/A |



| MAP ID | ID/SITE NAME | ADDRESS | DATABASE | STATUS | DISTANCE (MILES) | ELEV DIFF (FEET) |
|----------------------|---|--|---------------|--------|---------------------|------------------------|
| 169 Maps: 1, 3 | 03951-02-BRO FCE #3829 - Shell Gascom, Inc | 2800 HOLLYWOOD BLVD Hollywood | County-UST-FL | Listed | Subject Site | N/A |
| 200 Maps: 1, 3 | 03942-03-BRO FCE #3826 | 2635 HOLLYWOOD BLVD Hollywood | County-UST-FL | Listed | Subject Site | N/A |
| 200 Maps: 1, 3 | 03942-04-BRO FCE #3826 | 2635 HOLLYWOOD BLVD Hollywood | County-UST-FL | Listed | Subject Site | N/A |
| 148 Maps: 1, 3 | 02341-03-BRO Racetrac Station #491 | 3031 SW 31ST AVE Pembroke Park | County-UST-FL | Listed | Subject Site | N/A |
| 165 Maps: 1, 3 | 03950-01-BRO Shell, Iste, IncFCE #3828 | 2801 PEMBROKE RD Hollywood | County-UST-FL | Listed | Subject Site | N/A |
| 197 Maps: 1, 3 | 02341-02-BRO Racetrac Station #491 | 3031 SW 31ST AVE Pembroke Park | County-UST-FL | Listed | Subject Site | N/A |
| 189 Maps: 1, 3 | 03806-06-BRO FCE #3824 | 800 W HALLANDALE BEACH BLVD Hallandale Beach | County-UST-FL | Listed | Subject Site | N/A |
| 189 Maps: 1, 3 | 03806-05-BRO FCE #3824 | 800 W HALLANDALE BEACH BLVD Hallandale Beach | County-UST-FL | Listed | Subject Site | N/A |
| 193 Maps: 1, 3 | 03546-01-BRO Pembroke Park Shell (Giant #177) | 3250 PEMBROKE RD Pembroke Park | County-UST-FL | Listed | Subject Site | N/A |
| 190 Maps: 1, 3 | 03942-07-BRO FCE #3826 | 2635 HOLLYWOOD BLVD Hollywood | County-UST-FL | Listed | Subject Site | N/A |
| 195 Maps: 1, 3 | 03546-02-BRO Pembroke Park Shell (Giant #177) | 3250 PEMBROKE RD Pembroke Park | County-UST-FL | Listed | Subject Site | N/A |
| 195 Maps: 1, 3 | 03546-03-BRO Pembroke Park Shell (Giant #177) | 3250 PEMBROKE RD Pembroke Park | County-UST-FL | Listed | Subject Site | N/A |
| 198 Maps: 1, 3 | 03942-06-BRO FCE #3826 | 2635 HOLLYWOOD BLVD Hollywood | County-UST-FL | Listed | Subject Site | N/A |



| MAP ID | ID/SITE NAME | ADDRESS | DATABASE | STATUS | DISTANCE (MILES) | ELEV DIFF (FEET) |
|----------------------|---|--|---------------|--------|---------------------|------------------------|
| 194 Maps: 1, 3 | 03806-01-BRO FCE #3824 | 800 W HALLANDALE BEACH BLVD Hallandale Beach | County-UST-FL | Listed | Subject Site | N/A |
| 192 Maps: 1, 3 | 03806-04-BRO FCE #3824 | 800 W HALLANDALE BEACH BLVD Hallandale Beach | County-UST-FL | Listed | Subject Site | N/A |
| 194 Maps: 1, 3 | 03806-02-BRO FCE #3824 | 800 W HALLANDALE BEACH BLVD Hallandale Beach | County-UST-FL | Listed | Subject Site | N/A |
| 196 Maps: 1, 3 | 02181-01-BRO Pacific Coast Services, LLC | 3151 W HALLANDALE BEACH BLVD Pembroke Park | County-UST-FL | Listed | Subject Site | N/A |
| 153 Maps: 1, 3 | 02305-07-BRO Westar | 3180 W HALLANDALE BEACH BLVD Pembroke Park | County-UST-FL | Listed | Subject Site | N/A |
| 170 Maps: 1, 3 | 04111-06-BRO Amoco, Hallandale | 999 W HALLANDALE BEACH BLVD Hallandale Beach | County-UST-FL | Listed | Subject Site | N/A |
| 166 Maps: 1, 3 | 04111-05-BRO Amoco, Hallandale | 999 W HALLANDALE BEACH BLVD Hallandale Beach | County-UST-FL | Listed | Subject Site | N/A |
| 161 Maps: 1, 3 | 04111-04-BRO Amoco, Hallandale | 999 W HALLANDALE BEACH BLVD Hallandale Beach | County-UST-FL | Listed | Subject Site | N/A |
| 159 Maps: 1, 3 | 02181-02-BRO Pacific Coast Services, LLC | 3151 W HALLANDALE BEACH BLVD Pembroke Park | County-UST-FL | Listed | Subject Site | N/A |
| 156 Maps: 1, 3 | 02181-03-BRO Pacific Coast Services, LLC | 3151 W HALLANDALE BEACH BLVD Pembroke Park | County-UST-FL | Listed | Subject Site | N/A |
| 167 Maps: 1, 3 | 03950-02-BRO Shell, Iste, IncFCE #3828 | 2801 PEMBROKE RD Hollywood | County-UST-FL | Listed | Subject Site | N/A |
| 168 Maps: 1, 3 | 04094-06-BRO Amerika - OJ Gas Corporation | 1021 W HALLANDALE BEACH BLVD Hallandale Beach | County-UST-FL | Listed | Subject Site | N/A |



| MAP ID | ID/SITE NAME | ADDRESS | DATABASE | STATUS | DISTANCE (MILES) | ELEV DIFF (FEET) |
|----------------------|--|---|---------------|--------|---------------------|------------------------|
| 155 Maps: 1, 3 | 02305-01-BRO Westar | 3180 W HALLANDALE BEACH BLVD Pembroke Park | County-UST-FL | Listed | Subject Site | N/A |
| 157 Maps: 1, 3 | 02305-03-BRO Westar | 3180 W HALLANDALE BEACH BLVD Pembroke Park | County-UST-FL | Listed | Subject Site | N/A |
| 147 Maps: 1, 3 | 02305-04-BRO Westar | 3180 W HALLANDALE BEACH BLVD Pembroke Park | County-UST-FL | Listed | Subject Site | N/A |
| 169 Maps: 1, 3 | 03951-05-BRO FCE #3829 - Shell Gascom, Inc | 2800 HOLLYWOOD BLVD Hollywood | County-UST-FL | Listed | Subject Site | N/A |
| 160 Maps: 1, 3 | 02305-06-BRO Westar | 3180 W HALLANDALE BEACH BLVD Pembroke Park | County-UST-FL | Listed | Subject Site | N/A |
| 151 Maps: 1, 3 | 02305-08-BRO Westar | 3180 W HALLANDALE BEACH BLVD Pembroke Park | County-UST-FL | Listed | Subject Site | N/A |
| 149 Maps: 1, 3 | 02305-09-BRO Westar | 3180 W HALLANDALE BEACH BLVD Pembroke Park | County-UST-FL | Listed | Subject Site | N/A |
| 169 Maps: 1, 3 | 03951-07-BRO FCE #3829 - Shell Gascom, Inc | 2800 HOLLYWOOD BLVD Hollywood | County-UST-FL | Listed | Subject Site | N/A |
| 169 Maps: 1, 3 | 03951-06-BRO FCE #3829 - Shell Gascom, Inc | 2800 HOLLYWOOD BLVD Hollywood | County-UST-FL | Listed | Subject Site | N/A |
| 183 Maps: 1, 3 | 02305-02-BRO Westar | 3180 W HALLANDALE BEACH BLVD Pembroke Park | County-UST-FL | Listed | Subject Site | N/A |
| 200 Maps: 1, 3 | 03942-02-BRO FCE #3826 | 2635 HOLLYWOOD BLVD Hollywood | County-UST-FL | Listed | Subject Site | N/A |
| 200 Maps: 1, 3 | 03942-01-BRO FCE #3826 | 2635 HOLLYWOOD BLVD Hollywood | County-UST-FL | Listed | Subject Site | N/A |



| MAP ID | ID/SITE NAME | ADDRESS | DATABASE | STATUS | DISTANCE (MILES) | ELEV DIFF (FEET) |
|----------------------|---|---|---------------|--------|---------------------|------------------------|
| 181 Maps: 1, 3 | 02341-01-BRO Racetrac Station #491 | 3031 SW 31ST AVE Pembroke Park | County-UST-FL | Listed | Subject Site | N/A |
| 155 Maps: 1, 3 | 02305-05-BRO Westar | 3180 W HALLANDALE BEACH BLVD Pembroke Park | County-UST-FL | Listed | Subject Site | N/A |
| 218 Maps: 1, 3 | 8625884 TEXACO- PEMBROKE ROYAL | 2951 PEMBROKE RD HOLLYWOOD | ENF-Tanks-FL | Listed | Subject Site | N/A |
| 219 Maps: 1, 3 | 8502695 FIVE BROTHERS LLC | 1080 W HALLANDALE BCH BLVD HALLANDALE | ENF-Tanks-FL | Listed | Subject Site | N/A |
| 203 Maps: 1, 3 | 8622418 HOLLYWOOD CITY-POLICE GARAGE | 3250 HOLLYWOOD BLVD HOLLYWOOD | ENF-Tanks-FL | Listed | Subject Site | N/A |
| 209 Maps: 1, 3 | 8502723 SUNSHINE #30030 | 3000 JOHNSON ST HOLLYWOOD | ENF-Tanks-FL | Listed | Subject Site | N/A |
| 202 Maps: 1, 3 | 9800048 PACIFIC COAST SERVICES LLC | 3151 HALLANDALE BEACH BLVD HALLANDALE | ENF-Tanks-FL | Listed | Subject Site | N/A |
| 222 Maps: 1, 3 | 8501736 SHELL-FIRST COAST ENERGY #3826 | 2635 HOLLYWOOD BLVD HOLLYWOOD | ENF-Tanks-FL | Listed | Subject Site | N/A |
| 213 Maps: 1, 3 | 9810015 MCNICOL MIDDLE SCHOOL | 1602 S 27TH AVE HOLLYWOOD | ENF-Tanks-FL | Listed | Subject Site | N/A |
| 210 Maps: 1, 3 | 9809512 HALLANDALE BEACH CITY I-95 PUMP STAT | 2001 SW 30TH AVE HALLANDALE | ENF-Tanks-FL | Listed | Subject Site | N/A |
| 214 Maps: 1, 3 | 8502076 SHELL-FIRST COAST ENERGY #3824 | 800 W HALLANDALE BEACH BLVD HALLANDALE | ENF-Tanks-FL | Listed | Subject Site | N/A |
| 211 Maps: 1, 3 | 8501699 RE INVESTMENT SOURCE HALLANDALE LLC | 3180 W HALLANDALE BCH BLVD HALLANDALE | ENF-Tanks-FL | Listed | Subject Site | N/A |



| MAP ID | ID/SITE NAME | ADDRESS | DATABASE | STATUS | DISTANCE (MILES) | ELEV DIFF (FEET) |
|----------------------|--|---|--------------|--------|---------------------|------------------------|
| 212 Maps: 1, 3 | 8732245 BRAKE & MUFFLER AUTHORITY | 801 W HALLANDALE BEACH RD HALLANDALE | ENF-Tanks-FL | Listed | Subject Site | N/A |
| 215 Maps: 1, 3 | 9602003 RACETRAC #491 | 3031 W HALLANDALE BEACH BLVD PEMBROKE PARK | ENF-Tanks-FL | Listed | Subject Site | N/A |
| 207 Maps: 1, 3 | 9803165 GIANT #177 | 3250 PEMBROKE RD PEMBROKE PARK | ENF-Tanks-FL | Listed | Subject Site | N/A |
| 206 Maps: 1, 3 | 8502072 HALLANDALE BEACH U-GAS | 990 W HALLANDALE BEACH BLVD HALLANDALE | ENF-Tanks-FL | Listed | Subject Site | N/A |
| 208 Maps: 1, 3 | 8736630 CONROY, SIMBERG, GANNON, KREVANS & ABEL, PA | 3440 HOLLYWOOD BLVD HOLLYWOOD | ENF-Tanks-FL | Listed | Subject Site | N/A |
| 204 Maps: 1, 3 | 8502526 SHELL-FIRST COAST ENERGY #3829 | 2800 HOLLYWOOD BLVD HOLLYWOOD | ENF-Tanks-FL | Listed | Subject Site | N/A |
| 201 Maps: 1, 3 | 8501728 HB 1000-18 LLC | 1021 W HALLANDALE BEACH BLVD HALLANDALE | ENF-Tanks-FL | Listed | Subject Site | N/A |
| 217 Maps: 1, 3 | 9804639 BP HOLLYWOOD #590 | 3253 HOLLYWOOD BLVD HOLLYWOOD | ENF-Tanks-FL | Listed | Subject Site | N/A |
| 205 Maps: 1, 3 | 8502153 SHELL-FIRST COAST ENERGY #3828 | 2801 PEMBROKE RD HOLLYWOOD | ENF-Tanks-FL | Listed | Subject Site | N/A |
| 221 Maps: 1, 3 | 9700525 PEMBROOK RADIO TOWER- WKIS | 3324 PEMBROKE RD HOLLYWOOD | ENF-Tanks-FL | Listed | Subject Site | N/A |
| 220 Maps: 1, 3 | 9807438 ORION PEMBROKE LLC | 1011 NW 8TH AVE HALLANDALE | ENF-Tanks-FL | Listed | Subject Site | N/A |
| 216 Maps: 1, 3 | 9100221 BROWARD CNTY SCHOOL BD-S AREA ED CTR | 1050 NW 7TH CT HALLANDALE | ENF-Tanks-FL | Listed | Subject Site | N/A |



| MAP ID | ID/SITE NAME | ADDRESS | DATABASE | STATUS | DISTANCE (MILES) | ELEV DIFF (FEET) |
|----------------------|--|--|-------------------|--------|---------------------|------------------------|
| 224 Maps: 1, 3 | 1074731 Site Name Not Reported | 1001 WEST HALLANDALE BEACH BLVD HALLANDALE BEACH | ERNS-US | Listed | Subject Site | N/A |
| 223 Maps: 1, 3 | 603499 NEXT DOOR TO THE BELOW ADDRESS | 3001 TAFT STREET LOT 30B HOLLYWOOD | ERNS-US | Listed | Subject Site | N/A |
| 235 Maps: 1, 3 | 8501699 Sunoco #0613-9968 | 3180 W HALLANDALE BCH BLVD HALLANDALE | Hist-ENF-Tanks-FL | Listed | Subject Site | N/A |
| 236 Maps: 1, 3 | 8501728 Hb 1000-18 Llc | 1021 W HALLANDALE BEACH BLVD HALLANDALE | Hist-ENF-Tanks-FL | Listed | Subject Site | N/A |
| 228 Maps: 1, 3 | 8502695 Five Brothers Llc | 1080 W HALLANDALE BCH BLVD HALLANDALE | Hist-ENF-Tanks-FL | Listed | Subject Site | N/A |
| 238 Maps: 1, 3 | 8501736 Shell-First Coast Energy #3826 | 2635 HOLLYWOOD BLVD HOLLYWOOD | Hist-ENF-Tanks-FL | Listed | Subject Site | N/A |
| 240 Maps: 1, 3 | 8502076 Shell-First Coast Energy #3824 | 800 W HALLANDALE BEACH BLVD HALLANDALE | Hist-ENF-Tanks-FL | Listed | Subject Site | N/A |
| 239 Maps: 1, 3 | 8502723 Sunshine #30030 | 3000 JOHNSON ST HOLLYWOOD | Hist-ENF-Tanks-FL | Listed | Subject Site | N/A |
| 234 Maps: 1, 3 | 8502072 Hallandale Beach U- Gas | 990 W HALLANDALE BEACH BLVD HALLANDALE | Hist-ENF-Tanks-FL | Listed | Subject Site | N/A |
| 230 Maps: 1, 3 | 8502526 Shell-First Coast Energy #3829 | 2800 HOLLYWOOD BLVD HOLLYWOOD | Hist-ENF-Tanks-FL | Listed | Subject Site | N/A |
| 241 Maps: 1, 3 | 8502153 Shell-First Coast Energy #3828 | 2801 PEMBROKE RD HOLLYWOOD | Hist-ENF-Tanks-FL | Listed | Subject Site | N/A |
| 232 Maps: 1, 3 | 8622418 Hollywood City- Police Garage | 3250 HOLLYWOOD BLVD HOLLYWOOD | Hist-ENF-Tanks-FL | Listed | Subject Site | N/A |



| MAP ID | ID/SITE NAME | ADDRESS | DATABASE | STATUS | DISTANCE (MILES) | ELEV DIFF (FEET) |
|----------------------|---|---|-------------------|--------------------|---------------------|------------------------|
| 233 Maps: 1, 3 | 9700525 Pembrook Radio Tower-Wkis | 3324 PEMBROKE RD HOLLYWOOD | Hist-ENF-Tanks-FL | Listed | Subject Site | N/A |
| 226 Maps: 1, 3 | 9807438 Orion Pembroke Llc | 1011 NW 8TH AVE HALLANDALE | Hist-ENF-Tanks-FL | Listed | Subject Site | N/A |
| 229 Maps: 1, 3 | 8732245 Brake & Muffler Authority | 801 W HALLANDALE BEACH RD HALLANDALE | Hist-ENF-Tanks-FL | Listed | Subject Site | N/A |
| 231 Maps: 1, 3 | 9803165 Giant #177 | 3250 PEMBROKE RD PEMBROKE PARK | Hist-ENF-Tanks-FL | Listed | Subject Site | N/A |
| 237 Maps: 1, 3 | 9800048 Raywood Enterprises Llc | 3151 HALLANDALE BEACH BLVD HALLANDALE | Hist-ENF-Tanks-FL | Listed | Subject Site | N/A |
| 225 Maps: 1, 3 | 9804639 Bp Hollywood #590 | 3253 HOLLYWOOD BLVD HOLLYWOOD | Hist-ENF-Tanks-FL | Listed | Subject Site | N/A |
| 227 Maps: 1, 3 | 9602003 Racetrac #491 | 3031 W HALLANDALE BEACH BLVD PEMBROKE PARK | Hist-ENF-Tanks-FL | Listed | Subject Site | N/A |
| 249 Maps: 1, 3 | 9804639 BP HOLLYWOOD #590 | 3253 HOLLYWOOD BLVD HOLLYWOOD | Hist-FL | Name Changed | Subject Site | N/A |
| 246 Maps: 1, 3 | 8501699 SUNOCO #0613- 9968 | 3180 W HALLANDALE BCH BLVD HALLANDALE | Hist-FL | Address Changed | Subject Site | N/A |
| 244 Maps: 1, 3 | 8502072 HALLANDALE BEACH U-GAS | 990 W HALLANDALE BEACH BLVD HALLANDALE | Hist-FL | Address Changed | Subject Site | N/A |
| 243 Maps: 1, 3 | 9800048 RAYWOOD ENTERPRISES LLC | 3151 HALLANDALE BEACH BLVD HALLANDALE | Hist-FL | Name Changed | Subject Site | N/A |
| 245 Maps: 1, 3 | 8501736 FIRST COAST ENERGY #3826 | 2635 HOLLYWOOD BLVD HOLLYWOOD | Hist-FL | Name Changed | Subject Site | N/A |
| 247 Maps: 1, 3 | 8502153 FIRST COAST ENERGY #3828 | 2801 PEMBROKE RD HOLLYWOOD | Hist-FL | Name Changed | Subject Site | N/A |



| MAP ID | ID/SITE NAME | ADDRESS | DATABASE | STATUS | DISTANCE (MILES) | ELEV DIFF (FEET) |
|----------------------|---|---|-------------|---------------------------------------|---------------------|------------------------|
| 242 Maps: 1, 3 | 8502076 FIRST COAST ENERGY #3824 | 800 W HALLANDALE BEACH BLVD HALLANDALE | Hist-FL | Name Changed | Subject Site | N/A |
| 248 Maps: 1, 3 | 8502526 FIRST COAST ENERGY #3829 | 2800 HOLLYWOOD BLVD HOLLYWOOD | Hist-FL | Name Changed | Subject Site | N/A |
| 250 Maps: 1, 3 | BF060401001 HARBOUR COVE ASSOCIATES | 100 NORTHWEST 9TH TERRACE HALLANDALE BEACH | HIST-ICR-FL | Listed | Subject Site | N/A |
| 252 Maps: 1, 3 | 8622450 SHORELINE FOUNDATIONS | 3153 HALLANDALE BEACH BOULEVARD PEMBROKE PARK | HIST-ICR-FL | Listed | Subject Site | N/A |
| 251 Maps: 1, 3 | 8627989 GALLO MARBLE ENTERPRISES INC | 500 ANSIN BOULEVARD HALLANDALE BEACH | HIST-ICR-FL | Listed | Subject Site | N/A |
| 253 Maps: 1, 3 | 96730 KING TIRES INC | 3120 PEMBROKE RD HALLENDALE | Hist-SWF-FL | INACTIVE(I) | Subject Site | N/A |
| 254 Maps: 1, 3 | 53352 ANSIN BLVD DUMP | 310 ANSIN BLVD HALLANDALE BEACH | Hist-SWF-FL | CLOSED, NO GW MONITORING(J) | Subject Site | N/A |
| 265 Maps: 1, 3 | FLD053033189 Sherwin Williams Co | 2733-35 Hollywood Blvd Hollywood | HWM-FL | Listed | Subject Site | N/A |
| 274 Maps: 1, 3 | FLD982093874 Hollywood Woodwork Inc | 1551 S 30th Ave Hollywood | HWM-FL | Listed | Subject Site | N/A |
| 261 Maps: 1, 3 | FLR000006585 Hunter Photographic Services | 2743 Hollywood Blvd Hollywood | HWM-FL | Listed | Subject Site | N/A |
| 275 Maps: 1, 3 | FLD981758634 Goodyear Tire Co | 2825 Hollywood Blvd Hollywood | HWM-FL | Listed | Subject Site | N/A |
| 259 Maps: 1, 3 | FLR000041939 Shell Service Center | 2635 Hollywood Blvd Hollywood | HWM-FL | Listed | Subject Site | N/A |
| 263 Maps: 1, 3 | FLD984184655 Shell Oil Co | 2801 Pembroke Rd Hollywood | HWM-FL | Listed | Subject Site | N/A |



| MAP ID | ID/SITE NAME | ADDRESS | DATABASE | STATUS | DISTANCE (MILES) | ELEV DIFF (FEET) |
|----------------------|---|---|----------|--------|---------------------|------------------------|
| 258 Maps: 1, 3 | FLR000110908 BP #79214 | 3253 Hollywood Blvd Hollywood | HWM-FL | Listed | Subject Site | N/A |
| 260 Maps: 1, 3 | FLR000022863 Shell Oil Company | 800 W Hallandale Beach Blvd Hallandale Beach | HWM-FL | Listed | Subject Site | N/A |
| 277 Maps: 1, 3 | FLD984245654 Fineline Marine Interiors | 2530 SW 30th Ave Hallandale | HWM-FL | Listed | Subject Site | N/A |
| 269 Maps: 1, 3 | FLD984196170 Exxon Co USA #44893 | 1081 W Hallandale Beach Blvd Hallandale Beach | HWM-FL | Listed | Subject Site | N/A |
| 264 Maps: 1, 3 | FLD984184648 Shell Oil Co | 2800 Hollywood Blvd Hollywood | HWM-FL | Listed | Subject Site | N/A |
| 266 Maps: 1, 3 | FLD004445789 Copo Auto Body Shop | 100 NW 9th Ter Hallandale Beach | HWM-FL | Listed | Subject Site | N/A |
| 280 Maps: 1, 3 | FLD982160947 Sungraf Inc | 325 W Ansin Blvd Hallandale Beach | HWM-FL | Listed | Subject Site | N/A |
| 262 Maps: 1, 3 | FLR000002998 Microfilm Depot Inc | 1213 S 30th Ave Hollywood | HWM-FL | Listed | Subject Site | N/A |
| 276 Maps: 1, 3 | FLD981758394 Kandyland Kustom Paint & Body Shop | 1805 SW 31st Ave Hallandale | HWM-FL | Listed | Subject Site | N/A |
| 267 Maps: 1, 3 | FLD981028897 Pride French Cleaners | 2654 Hollywood Blvd Hollywood | HWM-FL | Listed | Subject Site | N/A |
| 256 Maps: 1, 3 | FLD094063179 Hollywood Mall Cleaners | 448 Hollywood Mall Hollywood | HWM-FL | Listed | Subject Site | N/A |
| 279 Maps: 1, 3 | FLD982080731 Jaguar Marine | 1798 SW 31st Ave Hallandale | HWM-FL | Listed | Subject Site | N/A |
| 271 Maps: 1, 3 | FLD984167080 B W Recycling | 301 Ansin Blvd Hallandale | HWM-FL | Listed | Subject Site | N/A |



| MAP ID | ID/SITE NAME | ADDRESS | DATABASE | STATUS | DISTANCE (MILES) | ELEV DIFF (FEET) |
|----------------------|---|--|----------------|--------|---------------------|------------------------|
| 257 Maps: 1, 3 | FL0000001602 Florida Waterproof | 2840 S Park Rd Hallandale Beach | HWM-FL | Listed | Subject Site | N/A |
| 255 Maps: 1, 3 | FL0000016436 Custom Craft | 2260 SW 30th Ave Hallandale | HWM-FL | Listed | Subject Site | N/A |
| 273 Maps: 1, 3 | FL0000228650 Jimi Mitchell Designs | 373 Ansin Blvd Hallandale Beach | HWM-FL | Listed | Subject Site | N/A |
| 278 Maps: 1, 3 | FLD984211102 Amoco Service Station #497 | 990 W Hallandale Beach Blvd Hallandale Beach | HWM-FL | Listed | Subject Site | N/A |
| 272 Maps: 1, 3 | FLD982102063 Hallandale Complete Auto Inc | 26 NW 9th Ter Hallandale Beach | HWM-FL | Listed | Subject Site | N/A |
| 270 Maps: 1, 3 | FLD982146227 Print Shop | 302 Ansin Blvd Hallandale Beach | HWM-FL | Listed | Subject Site | N/A |
| 268 Maps: 1, 3 | FLD000654863 Wendy's Hallandale | 1091 W Hallandale Beach Blvd Hallandale | HWM-FL | Listed | Subject Site | N/A |
| 281 Maps: 1, 3 | FLD982102527 Metal Technology Group Inc | 1821 SW 31st Ave Hallandale | HWM-FL | Listed | Subject Site | N/A |
| 295 Maps: 1, 3 | 8502074 CHEVRON #47255 | 750 W HALLANDALE BEACH BLVD HALLANDALE | Lust-Closed-FL | Closed | Subject Site | N/A |
| 283 Maps: 1, 3 | 8501736 SHELL-FIRST COAST ENERGY #3826 | 2635 HOLLYWOOD BLVD HOLLYWOOD | Lust-Closed-FL | Closed | Subject Site | N/A |
| 284 Maps: 1, 3 | 8502027 MOBIL #03 A28 | 1091 W HALLANDALE BCH BLVD HALLANDALE | Lust-Closed-FL | Closed | Subject Site | N/A |
| 299 Maps: 1, 3 | 8502723 SUNSHINE #30030 | 3000 JOHNSON ST HOLLYWOOD | Lust-Closed-FL | Closed | Subject Site | N/A |
| 290 Maps: 1, 3 | 9700525 PEMBROOK RADIO TOWER- WKIS | 3324 PEMBROKE RD HOLLYWOOD | Lust-Closed-FL | Closed | Subject Site | N/A |



| MAP ID | ID/SITE NAME | ADDRESS | DATABASE | STATUS | DISTANCE (MILES) | ELEV DIFF (FEET) |
|----------------------|--|--|----------------|--------|---------------------|------------------------|
| 298 Maps: 1, 3 | 9500022 STEVENS AUTO SVC CTR | 2829 PEMBROKE RD HOLLYWOOD | Lust-Closed-FL | Closed | Subject Site | N/A |
| 296 Maps: 1, 3 | 8502126 MOBIL- HOLLYWOOD BLVD | 2911 HOLLYWOOD BLVD HOLLYWOOD | Lust-Closed-FL | Closed | Subject Site | N/A |
| 297 Maps: 1, 3 | 8502076 SHELL-FIRST COAST ENERGY #3824 | 800 W HALLANDALE BEACH BLVD HALLANDALE | Lust-Closed-FL | Closed | Subject Site | N/A |
| 287 Maps: 1, 3 | 9101088 CHEVRON | HALLANDALE BCH BLVD & NW 31ST AV PEMBROKE PARK | Lust-Closed-FL | Closed | Subject Site | N/A |
| 293 Maps: 1, 3 | 8622418 HOLLYWOOD CITY-POLICE GARAGE | 3250 HOLLYWOOD BLVD HOLLYWOOD | Lust-Closed-FL | Closed | Subject Site | N/A |
| 285 Maps: 1, 3 | 8625884 TEXACO- PEMBROKE ROYAL | 2951 PEMBROKE RD HOLLYWOOD | Lust-Closed-FL | Closed | Subject Site | N/A |
| 294 Maps: 1, 3 | 8502695 FIVE BROTHERS LLC | 1080 W HALLANDALE BCH BLVD HALLANDALE | Lust-Closed-FL | Closed | Subject Site | N/A |
| 282 Maps: 1, 3 | 8627989 GALLO MARBLE ENTERPRISES INC | 500 ANSIN BLVD HALLANDALE | Lust-Closed-FL | Closed | Subject Site | N/A |
| 292 Maps: 1, 3 | 9401806 MESSINGSCHLAG ER PROPERTIES | 2514 SW 30TH AVE HALLANDALE | Lust-Closed-FL | Closed | Subject Site | N/A |
| 286 Maps: 1, 3 | 8732245 APRIL PROPERTIES LLC | 801 W HALLANDALE BEACH BLVD HALLANDALE BEACH | Lust-Closed-FL | Closed | Subject Site | N/A |
| 289 Maps: 1, 3 | 9602003 RACETRAC #491 | 3031 W HALLANDALE BEACH BLVD PEMBROKE PARK | Lust-Closed-FL | Closed | Subject Site | N/A |
| 291 Maps: 1, 3 | 9803721 ENERGY DISPATCH LLC TANKER TRUCK SPILL | EAST AND WEST SIDES OF SW 31ST AVE PEMBROKE PINES | Lust-Closed-FL | Closed | Subject Site | N/A |



| MAP ID | ID/SITE NAME | ADDRESS | DATABASE | STATUS | DISTANCE (MILES) | ELEV DIFF (FEET) |
|----------------------|---|--|----------------|--------|---------------------|------------------------|
| 288 Maps: 1, 3 | 9100221 BROWARD CNTY SCHOOL BD-S AREA ED CTR | 1050 NW 7TH CT HALLANDALE | Lust-Closed-FL | Closed | Subject Site | N/A |
| 305 Maps: 1, 3 | 8502126 MOBIL- HOLLYWOOD BLVD | 2911 HOLLYWOOD BLVD HOLLYWOOD | Lust-Open-FL | Open | Subject Site | N/A |
| 306 Maps: 1, 3 | 8502526 SHELL-FIRST COAST ENERGY #3829 | 2800 HOLLYWOOD BLVD HOLLYWOOD | Lust-Open-FL | Open | Subject Site | N/A |
| 303 Maps: 1, 3 | 8502153 SHELL-FIRST COAST ENERGY #3828 | 2801 PEMBROKE RD HOLLYWOOD | Lust-Open-FL | Open | Subject Site | N/A |
| 301 Maps: 1, 3 | 8502072 HALLANDALE BEACH U-GAS | 999 W HALLANDALE BEACH BLVD HALLANDALE | Lust-Open-FL | Open | Subject Site | N/A |
| 307 Maps: 1, 3 | 8501728 HB 1000-18 LLC | 1021 W HALLANDALE BEACH BLVD HALLANDALE | Lust-Open-FL | Open | Subject Site | N/A |
| 300 Maps: 1, 3 | 8502583 DAVO AUTO CENTER | 2828 HOLLYWOOD BLVD HOLLYWOOD | Lust-Open-FL | Open | Subject Site | N/A |
| 304 Maps: 1, 3 | 8501699 RE INVESTMENT SOURCE HALLANDALE LLC | 3180 W HALLANDALE BEACH BLVD HALLANDALE | Lust-Open-FL | Open | Subject Site | N/A |
| 302 Maps: 1, 3 | 8622371 FLOWERS BAKING CO | 3262 W PEMBROKE RD PEMBROKE PARK | Lust-Open-FL | Open | Subject Site | N/A |
| 308 Maps: 1, 3 | 8501736 SHELL-FIRST COAST ENERGY #3826 | 2635 HOLLYWOOD BLVD HOLLYWOOD | Lust-Other-FL | Listed | Subject Site | N/A |
| 309 Maps: 1, 3 | 8501967 TEXACO #021-313- FISK'S | 1090 W HALLANDALE BEACH BLVD HALLANDALE | Lust-Other-FL | Listed | Subject Site | N/A |
| 310 Maps: 1, 3 | FLD984211102 AMOCO #497 | 990 W HALLANDALE BCH BLVD HALLANDALE | Manifest-NY | Listed | Subject Site | N/A |



| MAP ID | ID/SITE NAME | ADDRESS | DATABASE | STATUS | DISTANCE (MILES) | ELEV DIFF (FEET) |
|----------------------|--|--|---------------|--------|---------------------|------------------------|
| 316 Maps: 1, 3 | FLTMP8902032 EXXON CHEMICAL COMPANY | 3401HOLLYWOO BLVD. HOLLYWOOD | RCRA-CESQG-US | Listed | Subject Site | N/A |
| 322 Maps: 1, 3 | FLT980059927 CITY HALL SHELL | 2635 HOLLYWOOD BLVD HOLLYWOOD | RCRA-CESQG-US | Listed | Subject Site | N/A |
| 313 Maps: 1, 3 | FL0000228650 JIMI MITCHELL DESIGNS | 373 ANSIN BLVD HALLANDALE BEACH | RCRA-CESQG-US | Listed | Subject Site | N/A |
| 315 Maps: 1, 3 | FL0000016436 CUSTOM CRAFT | 2260 SW 30TH AVE HALLANDALE | RCRA-CESQG-US | Listed | Subject Site | N/A |
| 318 Maps: 1, 3 | FLTMP8901961 FLORIDA WATERPROOFING SUPPLY | 2840 S PARK RD HALLANDALE BEACH | RCRA-CESQG-US | Listed | Subject Site | N/A |
| 314 Maps: 1, 3 | FLD982102063 HALLANDALE COMPLETE AUTO INC | 26 NW 9TH TER HALLANDALE BEACH | RCRA-CESQG-US | Listed | Subject Site | N/A |
| 324 Maps: 1, 3 | FLT950051250 COMKE INC | 1045 W HALLANDALE BEACH BLVD HALLANDALE | RCRA-CESQG-US | Listed | Subject Site | N/A |
| 312 Maps: 1, 3 | FLD981028897 PRIDE FRENCH CLEANERS | 2654 HOLLYWOOD BLVD HOLLYWOOD | RCRA-CESQG-US | Listed | Subject Site | N/A |
| 317 Maps: 1, 3 | FLTMP9304300 ALL WEATHER CONTROL | 1505 S 30TH AVE HOLLYWOOD | RCRA-CESQG-US | Listed | Subject Site | N/A |
| 321 Maps: 1, 3 | FLT990064057 KELSEY GROUP | 1851 SW 31ST AVE HALLANDALE | RCRA-CESQG-US | Listed | Subject Site | N/A |
| 323 Maps: 1, 3 | FL0000001602 FLORIDA WATERPROOF | 2840 S PARK RD HALLANDALE BEACH | RCRA-CESQG-US | Listed | Subject Site | N/A |
| 319 Maps: 1, 3 | FLT970058780 FDOT DIST IV, HOLLYWOOD RAIL STATION | I-95 AND HOLLYWOOD BLVD. HOLLYWOOD | RCRA-CESQG-US | Listed | Subject Site | N/A |
| 311 Maps: 1, 3 | FLT990064073 HARDEE'S TIRE COMPANY | 2705 HOLLYWOOD BLVD HOLLYWOOD | RCRA-CESQG-US | Listed | Subject Site | N/A |



| MAP ID | ID/SITE NAME | ADDRESS | DATABASE | STATUS | DISTANCE (MILES) | ELEV DIFF (FEET) |
|----------------------|--|---|---------------|--------|---------------------|------------------------|
| 320 Maps: 1, 3 | FLT990064461 MUFFLER AUTHORITY | 801 HALLANDALE BEACH BLVD. HOLLYWOOD | RCRA-CESQG-US | Listed | Subject Site | N/A |
| 325 Maps: 1, 3 | FLD984167080 B W RECYCLING | 301 ANSIN BLVD HALLANDALE | RCRA-CESQG-US | Listed | Subject Site | N/A |
| 337 Maps: 1, 3 | FLR000006585 HUNTER PHOTOGRAPHIC SERVICES | 2743 HOLLYWOOD BLVD HOLLYWOOD | RCRA-NON-US | Listed | Subject Site | N/A |
| 332 Maps: 1, 3 | FLR000022863 SHELL OIL COMPANY | 800 W HALLANDALE BEACH BLVD HALLANDALE BEACH | RCRA-NON-US | Listed | Subject Site | N/A |
| 331 Maps: 1, 3 | FLD984196170 EXXON CO USA #44893 | 1081 W HALLANDALE BEACH BLVD HALLANDALE BEACH | RCRA-NON-US | Listed | Subject Site | N/A |
| 326 Maps: 1, 3 | FLD982160947 SUNGRAF INC | 325 W ANSIN BLVD HALLANDALE BEACH | RCRA-NON-US | Listed | Subject Site | N/A |
| 334 Maps: 1, 3 | FLR000110908 BP #79214 | 3253 HOLLYWOOD BLVD HOLLYWOOD | RCRA-NON-US | Listed | Subject Site | N/A |
| 336 Maps: 1, 3 | FLD982102527 METAL TECHNOLOGY GROUP INC | 1821 SW 31ST AVE HALLANDALE | RCRA-NON-US | Listed | Subject Site | N/A |
| 340 Maps: 1, 3 | FLD984211102 AMOCO SERVICE STATION #497 | 990 W HALLANDALE BEACH BLVD HALLANDALE BEACH | RCRA-NON-US | Listed | Subject Site | N/A |
| 339 Maps: 1, 3 | FLD984245654 FINELINE MARINE INTERIORS | 2530 SW 30TH AVE HALLANDALE | RCRA-NON-US | Listed | Subject Site | N/A |
| 335 Maps: 1, 3 | FLD982146227 PRINT SHOP | 302 ANSIN BLVD HALLANDALE BEACH | RCRA-NON-US | Listed | Subject Site | N/A |
| 330 Maps: 1, 3 | FLR000041939 SHELL SERVICE CENTER | 2635 HOLLYWOOD BLVD HOLLYWOOD | RCRA-NON-US | Listed | Subject Site | N/A |



| MAP ID | ID/SITE NAME | ADDRESS | DATABASE | STATUS | DISTANCE (MILES) | ELEV DIFF (FEET) |
|----------------------|--|---|-------------|-----------------------------|---------------------|------------------------|
| 338 Maps: 1, 3 | FLD094063179 HOLLYWOOD MALL CLEANERS | 448 HOLLYWOOD MALL HOLLYWOOD | RCRA-NON-US | Listed | Subject Site | N/A |
| 328 Maps: 1, 3 | FLD981758394 KANDYLAND KUSTOM PAINT & BODY SHOP | 1805 SW 31ST AVE HALLANDALE | RCRA-NON-US | Listed | Subject Site | N/A |
| 329 Maps: 1, 3 | FLD984184648 SHELL OIL CO | 2800 HOLLYWOOD BLVD HOLLYWOOD | RCRA-NON-US | Listed | Subject Site | N/A |
| 327 Maps: 1, 3 | FLD000654863 WENDY'S HALLANDALE | 1091 W HALLANDALE BEACH BLVD HALLANDALE | RCRA-NON-US | Listed | Subject Site | N/A |
| 333 Maps: 1, 3 | FLD982080731 JAGUAR MARINE | 1798 SW 31ST AVE HALLANDALE | RCRA-NON-US | Listed | Subject Site | N/A |
| 341 Maps: 1, 3 | FLD982093874 HOLLYWOOD WOODWORK INC | 1551 S 30TH AVE HOLLYWOOD | RCRA-SQG-US | Listed | Subject Site | N/A |
| 343 Maps: 1, 3 | 96730 KING TIRES INC | 3120 PEMBROKE RD HALLENDALE | SWF-FL | Listed | Subject Site | N/A |
| 342 Maps: 1, 3 | 53352 ANSIN BLVD DUMP | 310 ANSIN BLVD HALLANDALE BEACH | SWF-FL | Closed, No Gw Monitoring | Subject Site | N/A |
| 354 Maps: 1, 3 | 9803165 GIANT #177 | 3250 PEMBROKE RD PEMBROKE PARK | UST2-FL | Listed | Subject Site | N/A |
| 356 Maps: 1, 3 | 9804639 MARATHON- HOLLYWOOD #590 | 3253 HOLLYWOOD BLVD HOLLYWOOD | UST2-FL | Listed | Subject Site | N/A |
| 347 Maps: 1, 3 | 9800048 PACIFIC COAST SERVICES LLC | 3151 HALLANDALE BEACH BLVD HALLANDALE | UST2-FL | Listed | Subject Site | N/A |
| 345 Maps: 1, 3 | 9602003 RACETRAC #491 | 3031 W HALLANDALE BEACH BLVD PEMBROKE PARK | UST2-FL | Listed | Subject Site | N/A |
| 346 Maps: 1, 3 | 8502695 FIVE BROTHERS LLC | 1080 W HALLANDALE BCH BLVD HALLANDALE | UST2-FL | Listed | Subject Site | N/A |



| MAP ID | ID/SITE NAME | ADDRESS | DATABASE | STATUS | DISTANCE (MILES) | ELEV DIFF (FEET) |
|----------------------|---|--|----------|--------|---------------------|------------------------|
| 344 Maps: 1, 3 | 8502526 SHELL-FIRST COAST ENERGY #3829 | 2800 HOLLYWOOD BLVD HOLLYWOOD | UST2-FL | Listed | Subject Site | N/A |
| 355 Maps: 1, 3 | 8501699 SUNOCO #0613- 9968 | 3180 W HALLANDALE BEACH BLVD HALLANDALE | UST2-FL | Listed | Subject Site | N/A |
| 353 Maps: 1, 3 | 8502153 SHELL-FIRST COAST ENERGY #3828 | 2801 PEMBROKE RD HOLLYWOOD | UST2-FL | Listed | Subject Site | N/A |
| 352 Maps: 1, 3 | 8501736 SHELL-FIRST COAST ENERGY #3826 | 2635 HOLLYWOOD BLVD HOLLYWOOD | UST2-FL | Listed | Subject Site | N/A |
| 350 Maps: 1, 3 | 8502072 HALLANDALE BEACH U-GAS | 999 W HALLANDALE BEACH BLVD HALLANDALE | UST2-FL | Listed | Subject Site | N/A |
| 349 Maps: 1, 3 | 8502076 SHELL-FIRST COAST ENERGY #3824 | 800 W HALLANDALE BEACH BLVD HALLANDALE | UST2-FL | Listed | Subject Site | N/A |
| 348 Maps: 1, 3 | 8502723 SUNSHINE #30030 | 3000 JOHNSON ST HOLLYWOOD | UST2-FL | Listed | Subject Site | N/A |
| 351 Maps: 1, 3 | 8622418 HOLLYWOOD CITY-POLICE GARAGE | 3250 HOLLYWOOD BLVD HOLLYWOOD | UST2-FL | Listed | Subject Site | N/A |
| 357 Maps: 1, 3 | 9807438 ORION PEMBROKE LLC | 1011 NW 8TH AVE HALLANDALE | UST2-FL | Listed | Subject Site | N/A |
| 374 Maps: 1, 3 | 8502074 CHEVRON #47255 | 750 W HALLANDALE BEACH BLVD HALLANDALE | UST-FL | Listed | Subject Site | N/A |
| 359 Maps: 1, 3 | 9101088 CHEVRON | HALLANDALE BCH BLVD & NW 31ST AV PEMBROKE PARK | UST-FL | Listed | Subject Site | N/A |
| 392 Maps: 1, 3 | 8733178 HARDEE TIRE CO INC | 2705 HOLLYWOOD BLVD HOLLYWOOD | UST-FL | Listed | Subject Site | N/A |



| MAP ID | ID/SITE NAME | ADDRESS | DATABASE | STATUS | DISTANCE (MILES) | ELEV DIFF (FEET) |
|----------------------|---|---|----------|--------|------------------|------------------------|
| 365 Maps: 1, 3 | 8627995 BROWARD ROOFING SUPPLY | 1751 S PARK RD HALLANDALE | UST-FL | Listed | Subject Site | N/A |
| 369 Maps: 1, 3 | 8501967 TEXACO #021-313- FISK'S | 1090 W HALLANDALE BEACH BLVD HALLANDALE | UST-FL | Listed | Subject Site | N/A |
| 370 Maps: 1, 3 | 9401806 MESSINGSCHLAG ER PROPERTIES | 2514 SW 30TH AVE HALLANDALE | UST-FL | Listed | Subject Site | N/A |
| 373 Maps: 1, 3 | 8502076 SHELL-FIRST COAST ENERGY #3824 | 800 W HALLANDALE BEACH BLVD HALLANDALE | UST-FL | Listed | Subject Site | N/A |
| 364 Maps: 1, 3 | 9500022 STEVENS AUTO SVC CTR | 2829 PEMBROKE RD HOLLYWOOD | UST-FL | Listed | Subject Site | N/A |
| 376 Maps: 1, 3 | 8627989 GALLO MARBLE ENTERPRISES INC | 500 ANSIN BLVD HALLANDALE | UST-FL | Listed | Subject Site | N/A |
| 372 Maps: 1, 3 | 8732177 ITALIAN HOAGIE | 1051 W PEMBROKE RD HALLANDALE | UST-FL | Listed | Subject Site | N/A |
| 387 Maps: 1, 3 | 8622418 HOLLYWOOD CITY-POLICE GARAGE | 3250 HOLLYWOOD BLVD HOLLYWOOD | UST-FL | Listed | Subject Site | N/A |
| 358 Maps: 1, 3 | 8625884 TEXACO- PEMBROKE ROYAL | 2951 PEMBROKE RD HOLLYWOOD | UST-FL | Listed | Subject Site | N/A |
| 360 Maps: 1, 3 | 8622371 FLOWERS BAKING CO | 3262 W PEMBROKE RD PEMBROKE PARK | UST-FL | Listed | Subject Site | N/A |
| 367 Maps: 1, 3 | 8732245 APRIL PROPERTIES LLC | 801 W HALLANDALE BEACH BLVD HALLANDALE BEACH | UST-FL | Listed | Subject Site | N/A |
| 394 Maps: 1, 3 | 9700525 PEMBROOK RADIO TOWER- WKIS | 3324 PEMBROKE RD HOLLYWOOD | UST-FL | Listed | Subject Site | N/A |



| MAP ID | ID/SITE NAME | ADDRESS | DATABASE | STATUS | DISTANCE (MILES) | ELEV DIFF (FEET) |
|----------------------|---|---|----------|--------|---------------------|------------------------|
| 381 Maps: 1, 3 | 9807438 ORION PEMBROKE LLC | 1011 NW 8TH AVE HALLANDALE | UST-FL | Listed | Subject Site | N/A |
| 377 Maps: 1, 3 | 9804639 MARATHON- HOLLYWOOD #590 | 3253 HOLLYWOOD BLVD HOLLYWOOD | UST-FL | Listed | Subject Site | N/A |
| 390 Maps: 1, 3 | 8944120 SEARS #1255 | 3400 HOLLYWOOD BLVD HOLLYWOOD | UST-FL | Listed | Subject Site | N/A |
| 384 Maps: 1, 3 | 9100221 BROWARD CNTY SCHOOL BD-S AREA ED CTR | 1050 NW 7TH CT HALLANDALE | UST-FL | Listed | Subject Site | N/A |
| 371 Maps: 1, 3 | 8502027 MOBIL #03 A28 | 1091 W HALLANDALE BCH BLVD HALLANDALE | UST-FL | Listed | Subject Site | N/A |
| 378 Maps: 1, 3 | 8628456 ALL WEATHER CONTROL INC | 1505 S 30TH AVE HOLLYWOOD | UST-FL | Listed | Subject Site | N/A |
| 363 Maps: 1, 3 | 8501699 RE INVESTMENT SOURCE HALLANDALE LLC | 3180 W HALLANDALE BEACH BLVD HALLANDALE | UST-FL | Listed | Subject Site | N/A |
| 382 Maps: 1, 3 | 9803165 GIANT #177 | 3250 PEMBROKE RD PEMBROKE PARK | UST-FL | Listed | Subject Site | N/A |
| 385 Maps: 1, 3 | 9700906 IMPERIAL MARINE EQUIPMENT | 600 ANSIN BLVD HALLANDALE | UST-FL | Listed | Subject Site | N/A |
| 361 Maps: 1, 3 | 9800048 PACIFIC COAST SERVICES LLC | 3151 HALLANDALE BEACH BLVD HALLANDALE | UST-FL | Listed | Subject Site | N/A |
| 386 Maps: 1, 3 | 8502072 HALLANDALE BEACH U-GAS | 999 W HALLANDALE BEACH BLVD HALLANDALE | UST-FL | Listed | Subject Site | N/A |
| 380 Maps: 1, 3 | 8501736 SHELL-FIRST COAST ENERGY #3826 | 2635 HOLLYWOOD BLVD HOLLYWOOD | UST-FL | Listed | Subject Site | N/A |
| 362 Maps: 1, 3 | 9602003 RACETRAC #491 | 3031 W HALLANDALE BEACH BLVD PEMBROKE PARK | UST-FL | Listed | Subject Site | N/A |



| MAP ID | ID/SITE NAME | ADDRESS | DATABASE | STATUS | DISTANCE (MILES) | ELEV DIFF (FEET) |
|----------------------|---|--|------------------|--------|---------------------|------------------------|
| 379 Maps: 1, 3 | 8501728 HB 1000-18 LLC | 1021 W HALLANDALE BEACH BLVD HALLANDALE | UST-FL | Listed | Subject Site | N/A |
| 391 Maps: 1, 3 | 9802375 WEDGEWOOD HOLDINGS INC | 400 ANSIN BLVD HALLANDALE | UST-FL | Listed | Subject Site | N/A |
| 393 Maps: 1, 3 | 8502153 SHELL-FIRST COAST ENERGY #3828 | 2801 PEMBROKE RD HOLLYWOOD | UST-FL | Listed | Subject Site | N/A |
| 383 Maps: 1, 3 | 8502723 SUNSHINE #30030 | 3000 JOHNSON ST HOLLYWOOD | UST-FL | Listed | Subject Site | N/A |
| 366 Maps: 1, 3 | 8502427 ORKIN EXTERMINATING CO INC | 1820 SW 30TH AVE HALLANDALE | UST-FL | Listed | Subject Site | N/A |
| 368 Maps: 1, 3 | 8502583 DAVO AUTO CENTER | 2828 HOLLYWOOD BLVD HOLLYWOOD | UST-FL | Listed | Subject Site | N/A |
| 388 Maps: 1, 3 | 8502695 FIVE BROTHERS LLC | 1080 W HALLANDALE BCH BLVD HALLANDALE | UST-FL | Listed | Subject Site | N/A |
| 389 Maps: 1, 3 | 8502126 MOBIL- HOLLYWOOD BLVD | 2911 HOLLYWOOD BLVD HOLLYWOOD | UST-FL | Listed | Subject Site | N/A |
| 375 Maps: 1, 3 | 8502526 SHELL-FIRST COAST ENERGY #3829 | 2800 HOLLYWOOD BLVD HOLLYWOOD | UST-FL | Listed | Subject Site | N/A |
| 395 Maps: 1, 3 | 298644 HARBOUR COVE APARTMENTS BROWNFIELD SITE | 100 NW 9TH TERRACE HALLANDALE | VCP-FL | CLOSED | Subject Site | N/A |
| 396 Maps: 1, 3 | 461118 KELSEY GROUP | 1812 SW 31ST PEMBROOK PARK | WDS-MI | Listed | Subject Site | N/A |
| 397 Maps: 1, 3 | 14152-BRO Mark's Body Shop, Inc. | 1853 SW 31ST AVE Pembroke Park | County-Others-FL | Listed | < 0.01 S | N/A |



| MAP ID | ID/SITE NAME | ADDRESS | DATABASE | STATUS | DISTANCE (MILES) | ELEV DIFF (FEET) |
|----------------------|---|--|------------------|--------|---------------------|------------------------|
| 398 Maps: 1, 3 | 16755-BRO Bob's Barricades | 2101 SW 31ST AVE Hallandale Beach | County-Others-FL | Listed | < 0.01 W | N/A |
| 398 Maps: 1, 3 | 03449-BRO Marc Industries, Inc. | 2101 SW 31ST AVE Pembroke Park | County-Others-FL | Listed | < 0.01 W | N/A |
| 399 Maps: 1, 3 | 15822-BRO Electro Hydraulic Machinery Company | 2501 SW 31ST AVE Pembroke Park | County-Others-FL | Listed | < 0.01 W | N/A |
| 400 Maps: 1, 3 | 00832-BRO Interstate Batteries | 1855 SW 31ST AVE Pembroke Park | County-Others-FL | Listed | < 0.01 S | N/A |
| 401 Maps: 1, 3 | 02232-BRO 7-Eleven Store #25077 | 747 W HALLANDALE BEACH BLVD Hallandale Beach | County-Others-FL | Listed | < 0.01 E | N/A |
| 401 Maps: 1, 3 | 02232-04-BRO 7-Eleven Store #25077 | 747 W HALLANDALE BEACH BLVD Hallandale Beach | County-UST-FL | Listed | < 0.01 E | N/A |
| 401 Maps: 1, 3 | 02232-03-BRO 7-Eleven Store #25077 | 747 W HALLANDALE BEACH BLVD Hallandale Beach | County-UST-FL | Listed | < 0.01 E | N/A |
| 401 Maps: 1, 3 | 02232-02-BRO 7-Eleven Store #25077 | 747 W HALLANDALE BEACH BLVD Hallandale Beach | County-UST-FL | Listed | < 0.01 E | N/A |
| 401 Maps: 1, 3 | 02232-01-BRO 7-Eleven Store #25077 | 747 W HALLANDALE BEACH BLVD Hallandale Beach | County-UST-FL | Listed | < 0.01 E | N/A |
| 401 Maps: 1, 3 | 02232-07-BRO 7-Eleven Store #25077 | 747 W HALLANDALE BEACH BLVD Hallandale Beach | County-UST-FL | Listed | < 0.01 E | N/A |
| 401 Maps: 1, 3 | 02232-06-BRO 7-Eleven Store #25077 | 747 W HALLANDALE BEACH BLVD Hallandale Beach | County-UST-FL | Listed | < 0.01 E | N/A |
| 401 Maps: 1, 3 | 02232-05-BRO 7-Eleven Store #25077 | 747 W HALLANDALE BEACH BLVD Hallandale Beach | County-UST-FL | Listed | < 0.01 E | N/A |
| 401 Maps: 1, 3 | 8622586 7-ELEVEN FOOD STORE #25077-33 | 747 W HALLANDALE BEACH BLVD HALLANDALE | ENF-Tanks-FL | Listed | < 0.01 E | N/A |



| MAP ID | ID/SITE NAME | ADDRESS | DATABASE | STATUS | DISTANCE (MILES) | ELEV DIFF (FEET) |
|----------------------|--|--|-------------------|--------|---------------------|------------------------|
| 401 Maps: 1, 3 | 8622586 7-Eleven Food Store #25077-33 | 747 W HALLANDALE BEACH BLVD HALLANDALE | Hist-ENF-Tanks-FL | Listed | < 0.01 E | N/A |
| 401 Maps: 1, 3 | 8622586 7-ELEVEN FOOD STORE #25077-33 | 747 W HALLANDALE BEACH BLVD HALLANDALE | Lust-Closed-FL | Closed | < 0.01 E | N/A |
| 401 Maps: 1, 3 | 8622586 7-ELEVEN FOOD STORE #25077-33 | 747 W HALLANDALE BEACH BLVD HALLANDALE | UST2-FL | Listed | < 0.01 E | N/A |
| 401 Maps: 1, 3 | 8622586 7-ELEVEN FOOD STORE #25077-33 | 747 W HALLANDALE BEACH BLVD HALLANDALE | UST-FL | Listed | < 0.01 E | N/A |
| 402 Maps: 1, 3 | 000069501066 MARVINS CLEANERS | 3030 JOHNSON ST HOLLYWOOD | CF-FL | Listed | 0.01 W | N/A |
| 402 Maps: 1, 3 | 01888-BRO Marvin's Cleaners | 3030 JOHNSON ST Hollywood | County-Others-FL | Listed | 0.01 W | N/A |
| 402 Maps: 1, 3 | 0017-BRO MARVINS CLEANERS | 3030 JOHNSON ST HOLLYWOOD | County-Others-FL | Listed | 0.01 W | N/A |
| 402 Maps: 1, 3 | 17-BRO MARVINS CLEANERS | 3030 JOHNSON ST Hollywood | County-Others-FL | Listed | 0.01 W | N/A |
| 402 Maps: 1, 3 | FLD059858167 Marvins Cleaners | 3030 Johnson St Hollywood | HWM-FL | Listed | 0.01 W | N/A |
| 402 Maps: 1, 3 | FLR000031617 Florida DEP DSCP D061 #069501066 | 3030 Johnson St # DC Hollywood | HWM-FL | Listed | 0.01 W | N/A |
| 402 Maps: 1, 3 | FLT060076585 AUTOMOTIVE ART STORE | 3030 JOHNSON ST HOLLYWOOD | RCRA-CESQG-US | Listed | 0.01 W | N/A |
| 402 Maps: 1, 3 | FLR000031617 FLORIDA DEP DSCP D061 #069501066 | 3030 JOHNSON ST # DC HOLLYWOOD | RCRA-CESQG-US | Listed | 0.01 W | N/A |
| 402 Maps: 1, 3 | FLD059858167 MARVINS CLEANERS | 3030 JOHNSON ST HOLLYWOOD | RCRA-NON-US | Listed | 0.01 W | N/A |



| MAP ID | ID/SITE NAME | ADDRESS | DATABASE | STATUS | DISTANCE (MILES) | ELEV DIFF (FEET) |
|----------------------|--|--|------------------|--------|---------------------|------------------------|
| 403 Maps: 1, 3 | 8733107 WINN DIXIE MARKET PLACE | 1055 W HALLANDALE BCH BLVD HALLANDALE | UST-FL | Listed | 0.01 S | N/A |
| 404 Maps: 1, 3 | 13047-BRO El Camino Auto Service | 1873 SW 31ST AVE Pembroke Park | County-Others-FL | Listed | 0.01 S | N/A |
| 405 Maps: 1, 3 | 10526-BRO A Florida Radiator Service, Inc. | 2401 SW 31ST AVE Pembroke Park | County-Others-FL | Listed | 0.01 W | N/A |
| 405 Maps: 1, 3 | 10730-BRO Eurodreams, Inc. | 2401 SW 31ST AVE Pembroke Park | County-Others-FL | Listed | 0.01 W | N/A |
| 405 Maps: 1, 3 | 02528-BRO Chuck's Paint & Body Shop, Inc. | 2401 SW 31ST AVE Pembroke Park | County-Others-FL | Listed | 0.01 W | N/A |
| 405 Maps: 1, 3 | 15100-BRO Carlos D Caprirolo | 2401 SW 31ST AVE Pembroke Park | County-Others-FL | Listed | 0.01 W | N/A |
| 405 Maps: 1, 3 | 10732-BRO Osborne Automotive | 2401 SW 31ST AVE Pembroke Park | County-Others-FL | Listed | 0.01 W | N/A |
| 405 Maps: 1, 3 | 8942651 95 WAREHOUSE LTD | 2401 SW 31ST AVE PEMBROKE PARK | Lust-Closed-FL | Closed | 0.01 W | N/A |
| 405 Maps: 1, 3 | 8942651 95 WAREHOUSE LTD | 2401 SW 31ST AVE PEMBROKE PARK | UST-FL | Listed | 0.01 W | N/A |
| 406 Maps: 1, 3 | 9800046 HOLLYWOOD CITY-CITY HALL | 2600 HOLLYWOOD BLVD HOLLYWOOD | AST2-FL | Listed | 0.01 E | N/A |
| 406 Maps: 1, 3 | 9800046 HOLLYWOOD CITY-CITY HALL | 2600 HOLLYWOOD BLVD HOLLYWOOD | AST-FL | Listed | 0.01 E | N/A |
| 406 Maps: 1, 3 | 02127-01-BRO City of Hollywood - City Hall | 2600 HOLLYWOOD BLVD Hollywood | County-AST-FL | Listed | 0.01 E | N/A |
| 406 Maps: 1, 3 | 02127-02-BRO City of Hollywood - City Hall | 2600 HOLLYWOOD BLVD Hollywood | County-AST-FL | Listed | 0.01 E | N/A |



| MAP ID | ID/SITE NAME | ADDRESS | DATABASE | STATUS | DISTANCE (MILES) | ELEV DIFF (FEET) |
|----------------------|--|-------------------------------------|------------------|--------|---------------------|------------------------|
| 406 Maps: 1, 3 | 02127-BRO City of Hollywood - City Hall | 2600 HOLLYWOOD BLVD Hollywood | County-Others-FL | Listed | 0.01 E | N/A |
| 406 Maps: 1, 3 | 11645-BRO MetroPCS (FL801SW502) Hollywood City Hall | 2600 HOLLYWOOD BLVD Hollywood | County-Others-FL | Listed | 0.01 E | N/A |
| 406 Maps: 1, 3 | 9800046 HOLLYWOOD CITY-CITY HALL | 2600 HOLLYWOOD BLVD HOLLYWOOD | ENF-Tanks-FL | Listed | 0.01 E | N/A |
| 406 Maps: 1, 3 | FLD981019524 Hollywood, City Of | 2600 Hollywood Blvd Hollywood | HWM-FL | Listed | 0.01 E | N/A |
| 407 Maps: 1, 3 | 00115-BRO Bird Depot, Inc. | 2301 SW 31ST AVE Pembroke Park | County-Others-FL | Listed | 0.01 W | N/A |
| 408 Maps: 1, 3 | 03128-BRO Tan Printing, Inc. | 2211 SW 31ST AVE Pembroke Park | County-Others-FL | Listed | 0.01 W | N/A |
| 409 Maps: 1, 3 | 01145-BRO Asphalt Seal Coating Products | 2111 SW 31ST AVE Pembroke Park | County-Others-FL | Listed | 0.01 W | N/A |
| 410 Maps: 1, 3 | FLT970058863 KELSEY GROUP | 1841 SW 31ST AVE HALLANDALE | RCRA-CESQG-US | Listed | 0.02 S | N/A |
| 411 Maps: 1, 3 | 01584-BRO Heico Aerospace Corporation | 3000 TAFT ST Hollywood | County-Others-FL | Listed | 0.02 W | N/A |
| 411 Maps: 1, 3 | FLD044117455 Heico Aerospace Corp | 3000 Taft St Hollywood | HWM-FL | Listed | 0.02 W | N/A |
| 411 Maps: 1, 3 | FLD044117455 HEICO AEROSPACE CORP | 3000 TAFT ST HOLLYWOOD | RCRA-SQG-US | Listed | 0.02 W | N/A |
| 412 Maps: 1, 3 | FLD982079899 Service Station Maintenance | 1818 SW 31st Ave Hallandale | HWM-FL | Listed | 0.02 S | N/A |
| 412 Maps: 1, 3 | FLD982079899 SERVICE STATION MAINTENANCE | 1818 SW 31ST AVE HALLANDALE | RCRA-NON-US | Listed | 0.02 S | N/A |



| MAP ID | ID/SITE NAME | ADDRESS | DATABASE | STATUS | DISTANCE (MILES) | ELEV DIFF (FEET) |
|----------------------|---|-------------------------------------|---------------|--------|---------------------|------------------------|
| 413 Maps: 1, 3 | 8622400 HOLLYWOOD CITY WATER TREATMENT PLANT | 3441 HOLLYWOOD BLVD HOLLYWOOD | AST2-FL | Listed | 0.02 NW | N/A |
| 413 Maps: 1, 3 | 8622400 HOLLYWOOD CITY WATER TREATMENT PLANT | 3441 HOLLYWOOD BLVD HOLLYWOOD | AST-FL | Listed | 0.02 NW | N/A |
| 413 Maps: 1, 3 | 00591-08-BRO City of Hollywood - Water Treatment Plant | 3441 HOLLYWOOD BLVD Hollywood | County-AST-FL | Listed | 0.02 NW | N/A |
| 413 Maps: 1, 3 | 00591-18-BRO City of Hollywood - WTP | 3441 HOLLYWOOD BLVD Hollywood | County-AST-FL | Listed | 0.02 NW | N/A |
| 413 Maps: 1, 3 | 00591-17-BRO City of Hollywood - WTP | 3441 HOLLYWOOD BLVD Hollywood | County-AST-FL | Listed | 0.02 NW | N/A |
| 413 Maps: 1, 3 | 00591-11-BRO City of Hollywood - Water Treatment Plant | 3441 HOLLYWOOD BLVD Hollywood | County-AST-FL | Listed | 0.02 NW | N/A |
| 413 Maps: 1, 3 | 00591-16-BRO City of Hollywood - WTP | 3441 HOLLYWOOD BLVD Hollywood | County-AST-FL | Listed | 0.02 NW | N/A |
| 413 Maps: 1, 3 | 00591-12-BRO City of Hollywood - Water Treatment Plant | 3441 HOLLYWOOD BLVD Hollywood | County-AST-FL | Listed | 0.02 NW | N/A |
| 413 Maps: 1, 3 | 00591-01-BRO City of Hollywood - Water Treatment Plant | 3441 HOLLYWOOD BLVD Hollywood | County-AST-FL | Listed | 0.02 NW | N/A |
| 413 Maps: 1, 3 | 00591-15-BRO City of Hollywood - Water Treatment Plant | 3441 HOLLYWOOD BLVD Hollywood | County-AST-FL | Listed | 0.02 NW | N/A |
| 413 Maps: 1, 3 | 00591-23-BRO City of Hollywood - WTP | 3441 HOLLYWOOD BLVD Hollywood | County-AST-FL | Listed | 0.02 NW | N/A |
| 413 Maps: 1, 3 | 00591-03-BRO City of Hollywood - Water Treatment Plant | 3441 HOLLYWOOD BLVD Hollywood | County-AST-FL | Listed | 0.02 NW | N/A |



| MAP ID | ID/SITE NAME | ADDRESS | DATABASE | STATUS | DISTANCE (MILES) | ELEV DIFF (FEET) |
|----------------------|---|-------------------------------------|------------------|--------|---------------------|------------------------|
| 413 Maps: 1, 3 | 00591-04-BRO City of Hollywood - Water Treatment Plant | 3441 HOLLYWOOD BLVD Hollywood | County-AST-FL | Listed | 0.02 NW | N/A |
| 413 Maps: 1, 3 | 00591-05-BRO City of Hollywood - Water Treatment Plant | 3441 HOLLYWOOD BLVD Hollywood | County-AST-FL | Listed | 0.02 NW | N/A |
| 413 Maps: 1, 3 | 00591-06-BRO City of Hollywood - WTP | 3441 HOLLYWOOD BLVD Hollywood | County-AST-FL | Listed | 0.02 NW | N/A |
| 413 Maps: 1, 3 | 00591-22-BRO City of Hollywood - WTP | 3441 HOLLYWOOD BLVD Hollywood | County-AST-FL | Listed | 0.02 NW | N/A |
| 413 Maps: 1, 3 | 00591-07-BRO City of Hollywood - WTP | 3441 HOLLYWOOD BLVD Hollywood | County-AST-FL | Listed | 0.02 NW | N/A |
| 413 Maps: 1, 3 | 00591-14-BRO City of Hollywood - Water Treatment Plant | 3441 HOLLYWOOD BLVD Hollywood | County-AST-FL | Listed | 0.02 NW | N/A |
| 413 Maps: 1, 3 | 00591-21-BRO City of Hollywood - WTP | 3441 HOLLYWOOD BLVD Hollywood | County-AST-FL | Listed | 0.02 NW | N/A |
| 413 Maps: 1, 3 | 00591-10-BRO City of Hollywood - Water Treatment Plant | 3441 HOLLYWOOD BLVD Hollywood | County-AST-FL | Listed | 0.02 NW | N/A |
| 413 Maps: 1, 3 | 00591-25-BRO City of Hollywood - WTP | 3441 HOLLYWOOD BLVD Hollywood | County-AST-FL | Listed | 0.02 NW | N/A |
| 413 Maps: 1, 3 | 00591-24-BRO City of Hollywood - WTP | 3441 HOLLYWOOD BLVD Hollywood | County-AST-FL | Listed | 0.02 NW | N/A |
| 413 Maps: 1, 3 | 00591-19-BRO City of Hollywood - WTP | 3441 HOLLYWOOD BLVD Hollywood | County-AST-FL | Listed | 0.02 NW | N/A |
| 413 Maps: 1, 3 | 00591-20-BRO City of Hollywood - WTP | 3441 HOLLYWOOD BLVD Hollywood | County-AST-FL | Listed | 0.02 NW | N/A |
| 413 Maps: 1, 3 | 00591-BRO City of Hollywood - Water Treatment Plant | 3441 HOLLYWOOD BLVD Hollywood | County-Others-FL | Listed | 0.02 NW | N/A |



| MAP ID | ID/SITE NAME | ADDRESS | DATABASE | STATUS | DISTANCE (MILES) | ELEV DIFF (FEET) |
|----------------------|---|---------------------------------------|-------------------|--------|---------------------|------------------------|
| 413 Maps: 1, 3 | 00591-09-BRO City of Hollywood - Water Treatment Plant | 3441 HOLLYWOOD BLVD Hollywood | County-UST-FL | Listed | 0.02 NW | N/A |
| 413 Maps: 1, 3 | 00591-13-BRO City of Hollywood - Water Treatment Plant | 3441 HOLLYWOOD BLVD Hollywood | County-UST-FL | Listed | 0.02 NW | N/A |
| 413 Maps: 1, 3 | 8622400 HOLLYWOOD CITY WATER TREATMENT PLANT | 3441 HOLLYWOOD BLVD HOLLYWOOD | ENF-Tanks-FL | Listed | 0.02 NW | N/A |
| 413 Maps: 1, 3 | 300804 Site Name Not Reported | 3441 HOLLYWOOD BLVD HOLLYWOOD | ERNS-US | Listed | 0.02 NW | N/A |
| 413 Maps: 1, 3 | 548841 CITY OF HOLLYWOOD WATER TREATMENT PLANT | 3441 HOLLYWOOD BLVD. HOLLYWOOD | ERNS-US | Listed | 0.02 NW | N/A |
| 413 Maps: 1, 3 | 8622400 Hollywood City Water Treatment Plant | 3441 HOLLYWOOD BLVD HOLLYWOOD | Hist-ENF-Tanks-FL | Listed | 0.02 NW | N/A |
| 413 Maps: 1, 3 | FLT000066894 HOLLYWOOD WTP, CITY OF | 3441 HOLLYWOOD BLVD HOLLYWOOD | RCRA-CESQG-US | Listed | 0.02 NW | N/A |
| 413 Maps: 1, 3 | 8622400 HOLLYWOOD CITY WATER TREATMENT PLANT | 3441 HOLLYWOOD BLVD HOLLYWOOD | UST2-FL | Listed | 0.02 NW | N/A |
| 413 Maps: 1, 3 | 8622400 HOLLYWOOD CITY WATER TREATMENT PLANT | 3441 HOLLYWOOD BLVD HOLLYWOOD | UST-FL | Listed | 0.02 NW | N/A |
| 414 Maps: 1, 3 | FLT060077500 FILPAK | 370 ANSIN BLVD HALLANDALE BEACH | RCRA-CESQG-US | Listed | 0.02 E | N/A |
| 415 Maps: 1, 3 | FLTMP9203493 SUN PRINTING CO | 1020 NW 1ST CT HALLANDALE BEACH | RCRA-CESQG-US | Listed | 0.02 N | N/A |



| MAP ID | ID/SITE NAME | ADDRESS | DATABASE | STATUS | DISTANCE (MILES) | ELEV DIFF (FEET) |
|----------------------|---|--|------------------|-----------|---------------------|------------------------|
| 416 Maps: 1, 3 | 01531-BRO Jiffy Lube #0634 | 735 W HALLANDALE BEACH BLVD Hallandale Beach | County-Others-FL | Listed | 0.02 E | N/A |
| 416 Maps: 1, 3 | 8943836 JIFFY LUBE #634 | 735 W HALLANDALE BCH BLVD HALLANDALE | UST-FL | Listed | 0.02 E | N/A |
| 417 Maps: 1, 3 | 480940 Site Name Not Reported | 3140 W HALLANDALE BEACH HALLANDALE | ERNS-US | Listed | 0.02 S | N/A |
| 417 Maps: 1, 3 | 526374 Site Name Not Reported | 3140 W HALLANDALE BEACH HALLANDALE | ERNS-US | Listed | 0.02 S | N/A |
| 418 Maps: 1, 3 | 00014-BRO Pembroke Park Recycling & Transfer | 1899 SW 31ST AVE Pembroke Park | County-Others-FL | Listed | 0.02 S | N/A |
| 418 Maps: 1, 3 | 55464 PEMBROKE PARK RECYCLING AND TRANSFER | 1899 SW 31 AVE PEMBROKE PARK | Hist-SWF-FL | ACTIVE(A) | 0.02 S | N/A |
| 418 Maps: 1, 3 | FLD982124828 Choice Recycling Services of Broward Inc | 1899 SW 31st Ave Hallandale | HWM-FL | Listed | 0.02 S | N/A |
| 418 Maps: 1, 3 | FL0000871996 Choice Recycling Services of Broward Inc | 1899 SW 31st Ave Hallandale | HWM-FL | Listed | 0.02 S | N/A |
| 418 Maps: 1, 3 | FLT970057527 V PONTE & SONS L C | 1899 SW 31ST AVE HALLANDALE | RCRA-CESQG-US | Listed | 0.02 S | N/A |
| 418 Maps: 1, 3 | FL0000871996 CHOICE RECYCLING SERVICES OF BROWARD INC | 1899 SW 31ST AVE HALLANDALE | RCRA-CESQG-US | Listed | 0.02 S | N/A |
| 418 Maps: 1, 3 | 55464 PEMBROKE PARK RECYCLING AND TRANSFER | 1899 SW 31 AVE HALLANDALE | SWF-FL | Active | 0.02 S | N/A |
| 419 Maps: 1, 3 | 12266-BRO Town of Pembroke Park MLS | 2700 S PARK RD Pembroke Park | County-Others-FL | Listed | 0.03 N | N/A |



| MAP ID | ID/SITE NAME | ADDRESS | DATABASE | STATUS | DISTANCE (MILES) | ELEV DIFF (FEET) |
|----------------------|--|------------------------------------|-------------------|-----------------|---------------------|------------------------|
| 420 Maps: 1, 3 | 110017714231 SUPERIOR CLEANING SUPPLY ENTERPRISES, INC. | 1061 NW 1ST COURT HALLANDALE | FTTS-ENF-US | Listed | 0.03 N | N/A |
| 421 Maps: 1, 3 | 8502207 SUNSHINE #165 | 3034 JOHNSON ST HOLLYWOOD | CF-FL | Listed | 0.03 W | N/A |
| 421 Maps: 1, 3 | 1511A-BRO AMOCO OIL CO | 3034 JOHNSON ST Hollywood | County-Others-FL | Listed | 0.03 W | N/A |
| 421 Maps: 1, 3 | 02631-BRO Marathon #165 | 3034 JOHNSON ST Hollywood | County-Others-FL | Listed | 0.03 W | N/A |
| 421 Maps: 1, 3 | NOV04-0023-BRO AMO Group, Inc. | 3034 JOHNSON ST Hollywood | County-Others-FL | Closed | 0.03 W | N/A |
| 421 Maps: 1, 3 | 02631-02-BRO Marathon #165 | 3034 JOHNSON ST Hollywood | County-UST-FL | Listed | 0.03 W | N/A |
| 421 Maps: 1, 3 | 02631-01-BRO Marathon #165 | 3034 JOHNSON ST Hollywood | County-UST-FL | Listed | 0.03 W | N/A |
| 421 Maps: 1, 3 | 02631-04-BRO Marathon #165 | 3034 JOHNSON ST Hollywood | County-UST-FL | Listed | 0.03 W | N/A |
| 421 Maps: 1, 3 | 02631-03-BRO Marathon #165 | 3034 JOHNSON ST Hollywood | County-UST-FL | Listed | 0.03 W | N/A |
| 421 Maps: 1, 3 | 8502207 SUNSHINE #165 | 3034 JOHNSON ST HOLLYWOOD | ENF-Tanks-FL | Listed | 0.03 W | N/A |
| 421 Maps: 1, 3 | 8502207 Marathon Johnson St | 3034 JOHNSON ST HOLLYWOOD | Hist-ENF-Tanks-FL | Listed | 0.03 W | N/A |
| 421 Maps: 1, 3 | 8502207 MARATHON JOHNSON ST | 3034 JOHNSON ST HOLLYWOOD | Hist-FL | Name Changed | 0.03 W | N/A |
| 421 Maps: 1, 3 | FLD984212324 Amoco Service Station #1982 | 3034 Johnson St Hollywood | HWM-FL | Listed | 0.03 W | N/A |



| MAP ID | ID/SITE NAME | ADDRESS | DATABASE | STATUS | DISTANCE (MILES) | ELEV DIFF (FEET) |
|----------------------|--|---|------------------|--------|---------------------|------------------------|
| 421 Maps: 1, 3 | 8502207 SUNSHINE #165 | 3034 JOHNSON ST HOLLYWOOD | Lust-Open-FL | Open | 0.03 W | N/A |
| 421 Maps: 1, 3 | FLD984212324 AMOCO SERVICE STATION #1982 | 3034 JOHNSON ST HOLLYWOOD | RCRA-NON-US | Listed | 0.03 W | N/A |
| 421 Maps: 1, 3 | 8502207 SUNSHINE #165 | 3034 JOHNSON ST HOLLYWOOD | UST2-FL | Listed | 0.03 W | N/A |
| 421 Maps: 1, 3 | 8502207 SUNSHINE #165 | 3034 JOHNSON ST HOLLYWOOD | UST-FL | Listed | 0.03 W | N/A |
| 422 Maps: 1, 3 | 00324-BRO Filpak, Inc. | 1060 NW 3RD ST Hallandale Beach | County-Others-FL | Listed | 0.03 E | N/A |
| 423 Maps: 1, 3 | 8622450 SHORELINE FOUNDATIONS INC | 3221 W HALLANDALE BCH BLVD PEMBROKE PARK | AST-FL | Listed | 0.03 W | N/A |
| 423 Maps: 1, 3 | 31107-ENF-MDD SHORELINE FOUNDATION INC | 3221 W HALLANDALE BEACH BLVD PEMBROKE PK | County-Others-FL | Listed | 0.03 W | N/A |
| 423 Maps: 1, 3 | 1710-BRO SHORELINE FOUNTAINS INC | 3221 W HALLANDALE BEACH BLVD Pembroke Park | County-Others-FL | Listed | 0.03 W | N/A |
| 423 Maps: 1, 3 | FLD984168385 Mike Hunter Inc | 3221 Hallandale Beach Blvd Pembroke Park | HWM-FL | Listed | 0.03 W | N/A |
| 423 Maps: 1, 3 | FL0000118877 Transportation Safety | 3221 Hallandale Beach Blvd Hallandale | HWM-FL | Listed | 0.03 W | N/A |
| 423 Maps: 1, 3 | 8622450 SHORELINE FOUNDATIONS INC | 3221 W HALLANDALE BCH BLVD PEMBROKE PARK | Lust-Other-FL | Listed | 0.03 W | N/A |
| 423 Maps: 1, 3 | FLD984168385 MIKE HUNTER INC | 3221 HALLANDALE BEACH BLVD PEMBROKE PARK | RCRA-NON-US | Listed | 0.03 W | N/A |
| 423 Maps: 1, 3 | FL0000118877 TRANSPORTATIO N SAFETY | 3221 HALLANDALE BEACH BLVD HALLANDALE | RCRA-NON-US | Listed | 0.03 W | N/A |



| MAP ID | ID/SITE NAME | ADDRESS | DATABASE | STATUS | DISTANCE (MILES) | ELEV DIFF (FEET) |
|----------------------|---|---|------------------|--------|---------------------|------------------------|
| 423 Maps: 1, 3 | 8622450 SHORELINE FOUNDATIONS INC | 3221 W HALLANDALE BCH BLVD PEMBROKE PARK | UST-FL | Listed | 0.03 W | N/A |
| 424 Maps: 1, 3 | 9806061 SENECA INDUSTRIAL PARK | 2798 SW 32ND AVE PEMBROKE PARK | AST2-FL | Listed | 0.03 NW | N/A |
| 424 Maps: 1, 3 | 9806061 SENECA INDUSTRIAL PARK | 2798 SW 32ND AVE PEMBROKE PARK | AST-FL | Listed | 0.03 NW | N/A |
| 424 Maps: 1, 3 | 04408-01-BRO Seneca - Building D | 2798 SW 32ND AVE Pembroke Park | County-AST-FL | Listed | 0.03 NW | N/A |
| 424 Maps: 1, 3 | 15600-BRO Cusano's Bakery | 2798 SW 32ND AVE Pembroke Park | County-Others-FL | Listed | 0.03 NW | N/A |
| 424 Maps: 1, 3 | 04408-BRO Seneca - Building D | 2798 SW 32ND AVE Pembroke Park | County-Others-FL | Listed | 0.03 NW | N/A |
| 424 Maps: 1, 3 | 9806061 SENECA INDUSTRIAL PARK | 2798 SW 32ND AVE PEMBROKE PARK | ENF-Tanks-FL | Listed | 0.03 NW | N/A |
| 424 Maps: 1, 3 | FLT000066670 ROYAL CARIBBEAN LOGISTICS CENTER | 2798 SW 32ND AVE PEMBROKE PARK | RCRA-CESQG-US | Listed | 0.03 NW | N/A |
| 425 Maps: 1, 3 | 07661-BRO Xtreme Bumper To Bumper | 2826 S PARK RD Pembroke Park | County-Others-FL | Listed | 0.04 N | N/A |
| 426 Maps: 1, 3 | 04991-BRO Cottman Transmission | 2690 S PARK RD Pembroke Park | County-Others-FL | Listed | 0.04 N | N/A |
| 426 Maps: 1, 3 | 11697-BRO Prestige Mercedes Services, Inc. | 2690 S PARK RD Pembroke Park | County-Others-FL | Listed | 0.04 N | N/A |
| 426 Maps: 1, 3 | 06520-BRO U-Fix-It of Pembroke Park, Inc. | 2690 S PARK RD Pembroke Park | County-Others-FL | Listed | 0.04 N | N/A |
| 427 Maps: 1, 3 | 03392-BRO Gold Coast Chemical Products | 2790 S PARK RD Pembroke Park | County-Others-FL | Listed | 0.04 N | N/A |



| MAP ID | ID/SITE NAME | ADDRESS | DATABASE | STATUS | DISTANCE (MILES) | ELEV DIFF (FEET) |
|----------------------|---|--|---------------|--------|---------------------|------------------------|
| 427 Maps: 1, 3 | 540380 LAKESIDE BUSINESS PARK | 2790 SOUTH PARK ROAD PEMBROOKE PARK | ERNS-US | Listed | 0.04 N | N/A |
| 427 Maps: 1, 3 | FLR000044719 Gold Coast Chemical Products | 2790 S Park Rd Hallandale Beach | HWM-FL | Listed | 0.04 N | N/A |
| 427 Maps: 1, 3 | FLR000044719 GOLD COAST CHEMICAL PRODUCTS | 2790 S PARK RD HALLANDALE BEACH | RCRA-NON-US | Listed | 0.04 N | N/A |
| 428 Maps: 1, 3 | 543977 Site Name Not Reported | 2780 SOUTH PARK RD PEMBROKE PARK | ERNS-US | Listed | 0.04 N | N/A |
| 429 Maps: 1, 3 | FLD984247486 Care Auto Body Inc | 2760 S Park Rd Hallandale Beach | HWM-FL | Listed | 0.04 N | N/A |
| 429 Maps: 1, 3 | FLD984247486 CARE AUTO BODY INC | 2760 S PARK RD HALLANDALE BEACH | RCRA-NON-US | Listed | 0.04 N | N/A |
| 430 Maps: 1, 3 | 8838092 HOLIDAY MOBILE ESTATES | 3120 W HALLANDALE BEACH BLVD HALLANDALE | UST-FL | Listed | 0.04 S | N/A |
| 431 Maps: 1, 3 | 9201404 TROPICAL ROOFING PRODUCTS CORP | 1904 SW 31ST AVE HALLANDALE | AST2-FL | Listed | 0.04 S | N/A |
| 431 Maps: 1, 3 | 01779-15-BRO Tropical Asphalt Products Corporation | 1904 SW 31ST AVE Pembroke Park | County-AST-FL | Listed | 0.04 S | N/A |
| 431 Maps: 1, 3 | 01779-13-BRO Tropical Asphalt Products Corporation | 1904 SW 31ST AVE Pembroke Park | County-AST-FL | Listed | 0.04 S | N/A |
| 431 Maps: 1, 3 | 01779-01-BRO Tropical Asphalt Products Corporation | 1904 SW 31ST AVE Pembroke Park | County-AST-FL | Listed | 0.04 S | N/A |
| 431 Maps: 1, 3 | 01779-02-BRO Tropical Asphalt Products Corporation | 1904 SW 31ST AVE Pembroke Park | County-AST-FL | Listed | 0.04 S | N/A |



| MAP ID | ID/SITE NAME | ADDRESS | DATABASE | STATUS | DISTANCE | ELEV |
|----------------------|---|-----------------------------------|------------------|--------|----------|----------------|
| | | | | | (MILES) | DIFF (FEET) |
| 431 Maps: 1, 3 | 01779-03-BRO Tropical Asphalt Products Corporation | 1904 SW 31ST AVE Pembroke Park | County-AST-FL | Listed | 0.04 S | N/A |
| 431 Maps: 1, 3 | 01779-04-BRO Tropical Asphalt Products Corporation | 1904 SW 31ST AVE Pembroke Park | County-AST-FL | Listed | 0.04 S | N/A |
| 431 Maps: 1, 3 | 01779-08-BRO Tropical Asphalt Products Corporation | 1904 SW 31ST AVE Pembroke Park | County-AST-FL | Listed | 0.04 S | N/A |
| 431 Maps: 1, 3 | 01779-11-BRO Tropical Asphalt Products Corporation | 1904 SW 31ST AVE Pembroke Park | County-AST-FL | Listed | 0.04 S | N/A |
| 431 Maps: 1, 3 | 01779-09-BRO Tropical Asphalt Products Corporation | 1904 SW 31ST AVE Pembroke Park | County-AST-FL | Listed | 0.04 S | N/A |
| 431 Maps: 1, 3 | 01779-10-BRO Tropical Asphalt Products Corporation | 1904 SW 31ST AVE Pembroke Park | County-AST-FL | Listed | 0.04 S | N/A |
| 431 Maps: 1, 3 | 01779-07-BRO Tropical Asphalt Products Corporation | 1904 SW 31ST AVE Pembroke Park | County-AST-FL | Listed | 0.04 S | N/A |
| 431 Maps: 1, 3 | 01779-14-BRO Tropical Asphalt Products Corporation | 1904 SW 31ST AVE Pembroke Park | County-AST-FL | Listed | 0.04 S | N/A |
| 431 Maps: 1, 3 | 01779-06-BRO Tropical Asphalt Products Corporation | 1904 SW 31ST AVE Pembroke Park | County-AST-FL | Listed | 0.04 S | N/A |
| 431 Maps: 1, 3 | 01779-12-BRO Tropical Asphalt Products Corporation | 1904 SW 31ST AVE Pembroke Park | County-AST-FL | Listed | 0.04 S | N/A |
| 431 Maps: 1, 3 | 01779-05-BRO Tropical Asphalt Products Corporation | 1904 SW 31ST AVE Pembroke Park | County-AST-FL | Listed | 0.04 S | N/A |
| 431 Maps: 1, 3 | 01779-BRO Tropical Asphalt Products Corporation | 1904 SW 31ST AVE Pembroke Park | County-Others-FL | Listed | 0.04 S | N/A |

www.RecCheck.com Page 49
Copyright 2017 Environmental Record Search (ERS) All Rights Reserved 800-377-2430 2104680573



| MAP ID | ID/SITE NAME | ADDRESS | DATABASE | STATUS | DISTANCE (MILES) | ELEV DIFF (FEET) |
|----------------------|--|--|------------------|--------|---------------------|------------------------|
| 431 Maps: 1, 3 | E-2014060182 UNIVAR USA INC. | 1904 S.W. 31st Ave. HALLANDALE BEACH | HMIS-US | Listed | 0.04 S | N/A |
| 431 Maps: 1, 3 | I-1991120504 FLEET TRANSPORT CO INC | 1904 S 31ST AVE HALLANDALE | HMIS-US | Listed | 0.04 S | N/A |
| 432 Maps: 1, 3 | 16835-BRO TDI Millwork, Inc. | 1044 NW 3RD ST Hallandale Beach | County-Others-FL | Listed | 0.05 E | N/A |
| 433 Maps: 1, 3 | 772638 UNKNOWN SHEEN INCIDENT | 1006 N. 30TH RD HOLLYWOOD | ERNS-US | Listed | 0.05 W | N/A |
| 434 Maps: 1, 3 | 11657-BRO MRI of South Broward | 3500 HOLLYWOOD BLVD Hollywood | County-Others-FL | Listed | 0.05 W | N/A |
| 435 Maps: 1, 3 | 9047361 BROWARD CNTY SCHOOL BD- MCNICHOL MS | 1411 S 28TH AVE HOLLYWOOD | Lust-Other-FL | Listed | 0.05 N | N/A |
| 435 Maps: 1, 3 | 9047361 BROWARD CNTY SCHOOL BD- MCNICHOL MS | 1411 S 28TH AVE HOLLYWOOD | UST-FL | Listed | 0.05 N | N/A |
| 436 Maps: 1, 3 | 8501874 CHEVRON #202665 | 3501 HOLLYWOOD BLVD HOLLYWOOD | CF-FL | Listed | 0.05 W | N/A |
| 436 Maps: 1, 3 | 1051-BRO EXXON #4-5278 DYER'S | 3501 HOLLYWOOD BLVD Hollywood | County-Others-FL | Listed | 0.05 W | N/A |
| 436 Maps: 1, 3 | 10625-BRO Pro Wash and Car Detailing | 3501 HOLLYWOOD BLVD Hollywood | County-Others-FL | Listed | 0.05 W | N/A |
| 436 Maps: 1, 3 | 00479-BRO Courthouse Chevron | 3501 HOLLYWOOD BLVD Hollywood | County-Others-FL | Listed | 0.05 W | N/A |
| 436 Maps: 1, 3 | 00479-03-BRO Courthouse Chevron | 3501 HOLLYWOOD BLVD Hollywood | County-UST-FL | Listed | 0.05 W | N/A |
| 436 Maps: 1, 3 | 00479-04-BRO Courthouse Chevron | 3501 HOLLYWOOD BLVD Hollywood | County-UST-FL | Listed | 0.05 W | N/A |



| MAP ID | ID/SITE NAME | ADDRESS | DATABASE | STATUS | DISTANCE (MILES) | ELEV DIFF (FEET) |
|----------------------------|--|-------------------------------------|-------------------|--------|---------------------|------------------------|
| 436 Maps: 1, 3 | 00479-07-BRO Courthouse Chevron | 3501 HOLLYWOOD BLVD Hollywood | County-UST-FL | Listed | 0.05 W | N/A |
| 436 Maps: 1, 3 | 00479-05-BRO Courthouse Chevron | 3501 HOLLYWOOD BLVD Hollywood | County-UST-FL | Listed | 0.05 W | N/A |
| 436 Maps: 1, 3 | 00479-01-BRO Courthouse Chevron | 3501 HOLLYWOOD BLVD Hollywood | County-UST-FL | Listed | 0.05 W | N/A |
| 436 Maps: 1, 3 | 00479-02-BRO Courthouse Chevron | 3501 HOLLYWOOD BLVD Hollywood | County-UST-FL | Listed | 0.05 W | N/A |
| 436 Maps: 1, 3 | 00479-06-BRO Courthouse Chevron | 3501 HOLLYWOOD BLVD Hollywood | County-UST-FL | Listed | 0.05 W | N/A |
| 436 Maps: 1, 3 | 8501874 CHEVRON #202665 | 3501 HOLLYWOOD BLVD HOLLYWOOD | ENF-Tanks-FL | Listed | 0.05 W | N/A |
| 436 Maps: 1, 3 | 8501874 Chevron #202665 | 3501 HOLLYWOOD BLVD HOLLYWOOD | Hist-ENF-Tanks-FL | Listed | 0.05 W | N/A |
| 436 Maps: 1, 3 | FLD982162398 Chevron #202665 | 3501 Hollywood Blvd Hollywood | HWM-FL | Listed | 0.05 W | N/A |
| 436 Maps: 1, 3 | 8501874 CHEVRON #202665 | 3501 HOLLYWOOD BLVD HOLLYWOOD | Lust-Open-FL | Open | 0.05 W | N/A |
| 436 Maps: 1, 3 | 8501874 CHEVRON #202665 | 3501 HOLLYWOOD BLVD HOLLYWOOD | UST2-FL | Listed | 0.05 W | N/A |
| 436 Maps: 1, 3 | 8501874 CHEVRON #202665 | 3501 HOLLYWOOD BLVD HOLLYWOOD | UST-FL | Listed | 0.05 W | N/A |
| $\frac{437}{\text{Maps:}}$ | 02548-BRO South Park Marathon/South Park Auto Repair | 3325 PEMBROKE RD Hollywood | County-Others-FL | Listed | 0.05 W | N/A |
| 437 Maps: 1, 3 | 02548-01-BRO South Park Marathon/South Park Auto Repair | 3325 PEMBROKE RD Hollywood | County-UST-FL | Listed | 0.05 W | N/A |



| MAP ID | ID/SITE NAME | ADDRESS | DATABASE | STATUS | DISTANCE (MILES) | ELEV DIFF (FEET) |
|--------------------------------|--|------------------------------------|-------------------|-----------------|---------------------|------------------------|
| 437 Maps: 1, 3 | 02548-02-BRO South Park Marathon/South Park Auto Repair | 3325 PEMBROKE RD Hollywood | County-UST-FL | Listed | 0.05 W | N/A |
| 437 Maps: 1, 3 | 02548-03-BRO South Park Marathon/South Park Auto Repair | 3325 PEMBROKE RD Hollywood | County-UST-FL | Listed | 0.05 W | N/A |
| 437 Maps: 1, 3 | 02548-04-BRO South Park Marathon/South Park Auto Repair | 3325 PEMBROKE RD Hollywood | County-UST-FL | Listed | 0.05 W | N/A |
| 437 Maps: 1, 3 | 8627628 SUNOCO-SOUTH PARK | 3325 PEMBROKE RD HOLLYWOOD | ENF-Tanks-FL | Listed | 0.05 W | N/A |
| 437 Maps: 1, 3 | 8627628 Sunoco-South Park | 3325 PEMBROKE RD HOLLYWOOD | Hist-ENF-Tanks-FL | Listed | 0.05 W | N/A |
| 437 Maps: 1, 3 | 8627628 SUNOCO-SOUTH PARK | 3325 PEMBROKE RD HOLLYWOOD | Hist-FL | Name Changed | 0.05 W | N/A |
| 437 Maps: 1, 3 | 8627628 SOUTH PARK MARATHON | 3325 PEMBROKE RD HOLLYWOOD | Lust-Closed-FL | Closed | 0.05 W | N/A |
| 437 Maps: 1, 3 | 8627628 SOUTH PARK MARATHON | 3325 PEMBROKE RD HOLLYWOOD | UST2-FL | Listed | 0.05 W | N/A |
| 437 Maps: 1, 3 | 8627628 SOUTH PARK MARATHON | 3325 PEMBROKE RD HOLLYWOOD | UST-FL | Listed | 0.05 W | N/A |
| 437 Maps: 1, 3 | 461271 SOUTH PARK SERVICE | 3325 PEMBROKE ROAD HOLLYWOOD | WDS-MI | Listed | 0.05 W | N/A |
| 438 Maps: 1, 3 | FLD101961746 Creme De Coconuts | 260 Sw 58 Way Hollywood | HWM-FL | Listed | 0.06 SE | N/A |
| 438 Maps: 1, 3 | FLD101961746 CREME DE COCONUTS | 260 SW 58 WAY HOLLYWOOD | RCRA-NON-US | Listed | 0.06 SE | N/A |
| <u>A1</u> Maps: <u>6</u> | 353 Site Name Not Reported | Not Reported by Agency | GWC-FL | Listed | 0.06 SW | N/A |



| MAP ID | ID/SITE NAME | ADDRESS | DATABASE | STATUS | DISTANCE (MILES) | ELEV DIFF (FEET) |
|----------------------|--|------------------------------------|-------------------|--------|---------------------|------------------------|
| 439 Maps: 1, 3 | FLT990064453 SWERDLOW REAL ESTATE GROUP | 1930 N 30TH RD HOLLYWOOD | RCRA-CESQG-US | Listed | 0.06 NW | N/A |
| 440 Maps: 1, 3 | 11242-BRO RJ Transmission Center | 2649 S PARK RD Pembroke Park | County-Others-FL | Listed | 0.06 N | N/A |
| 441 Maps: 1, 3 | 8622451 COCA-COLA REFRESHMENTS USA INC | 3350 PEMBROKE RD PEMBROKE PARK | AST-FL | Listed | 0.06 SW | N/A |
| 441 Maps: 1, 3 | 8622451 COCA-COLA REFRESHMENTS USA INC | 3350 PEMBROKE RD PEMBROKE PARK | CF-FL | Listed | 0.06 SW | N/A |
| 441 Maps: 1, 3 | 02592-01-BRO Coca-Cola Enterprises, Inc. | 3350 PEMBROKE RD Pembroke Park | County-AST-FL | Listed | 0.06 SW | N/A |
| 441 Maps: 1, 3 | 02592-BRO Coca-Cola Enterprises, Inc. | 3350 PEMBROKE RD Pembroke Park | County-Others-FL | Listed | 0.06 SW | N/A |
| 441 Maps: 1, 3 | 12946-BRO Town of Pembroke Park Lift Station #19 | 3350 PEMBROKE RD Pembroke Park | County-Others-FL | Listed | 0.06 SW | N/A |
| 441 Maps: 1, 3 | 1009A-BRO COCA-COLA BOTTLING | 3350 PEMBROKE RD Pembroke Park | County-Others-FL | Listed | 0.06 SW | N/A |
| 441 Maps: 1, 3 | 8622451 COCA-COLA REFRESHMENTS USA INC | 3350 PEMBROKE RD PEMBROKE PARK | ENF-Tanks-FL | Listed | 0.06 SW | N/A |
| 441 Maps: 1, 3 | 1163389 Site Name Not Reported | 3350 PEMBROKE ROAD HOLLYWOOD | ERNS-US | Listed | 0.06 SW | N/A |
| 441 Maps: 1, 3 | 8622451 Coca-Cola Refreshments Usa Inc | 3350 PEMBROKE RD PEMBROKE PARK | Hist-ENF-Tanks-FL | Listed | 0.06 SW | N/A |
| 441 Maps: 1, 3 | FLD004132726 Coca Cola Bottling Company Of Miami | 3350 Pembroke Rd Hollywood | HWM-FL | Listed | 0.06 SW | N/A |
| 441 Maps: 1, 3 | 8622451 COCA-COLA REFRESHMENTS USA INC | 3350 PEMBROKE RD PEMBROKE PARK | Lust-Closed-FL | Closed | 0.06 SW | N/A |



| MAP ID | ID/SITE NAME | ADDRESS | DATABASE | STATUS | DISTANCE (MILES) | ELEV DIFF (FEET) |
|----------------------------|--|---|------------------|--------|---------------------|------------------------|
| 441 Maps: 1, 3 | 8622451 COCA-COLA REFRESHMENTS USA INC | 3350 PEMBROKE RD PEMBROKE PARK | Lust-Open-FL | Open | 0.06 SW | N/A |
| $\frac{441}{\text{Maps:}}$ | FLD004132726 COCA COLA BOTTLING COMPANY OF MIAMI | 3350 PEMBROKE RD HOLLYWOOD | RCRA-SQG-US | Listed | 0.06 SW | N/A |
| 441 Maps: 1, 3 | 8622451 COCA-COLA REFRESHMENTS USA INC | 3350 PEMBROKE RD PEMBROKE PARK | UST-FL | Listed | 0.06 SW | N/A |
| 442 Maps: 1, 3 | 00183-BRO A. F. Petti, M.D., P.A., F.A.C.S. | 3500 TYLER ST Hollywood | County-Others-FL | Listed | 0.06 W | N/A |
| 443 Maps: 1, 3 | FLD980848238 W C Paint DIV | 1983 S Park Rd Hallandale | HWM-FL | Listed | 0.06 S | N/A |
| 443 Maps: 1, 3 | FLD980848238 W C PAINT DIV | 1983 S PARK RD HALLANDALE | RCRA-NON-US | Listed | 0.06 S | N/A |
| 444 Maps: 1, 3 | 12307-BRO Wilkirk, LLC | 2536 VAN BUREN ST Hollywood | County-Others-FL | Listed | 0.07 SE | N/A |
| 444 Maps: 1, 3 | 12307-01-BRO Wilkirk, LLC | 2536 VAN BUREN ST Hollywood | County-UST-FL | Listed | 0.07 SE | N/A |
| 444 Maps: 1, 3 | 8840516 PETER PAUL APARTMENTS LTD | 2536 VAN BUREN ST HOLLYWOOD | UST-FL | Listed | 0.07 SE | N/A |
| 445 Maps: 1, 3 | LW-0000072-MDD SPARKLE CORPORATION | 3146 CURCI RD PEMBROKE PARK | County-Others-FL | Listed | 0.07 N | N/A |
| 445 Maps: 1, 3 | FLD107693020 Sparkle Parts Inc | 3146 John P Curcie Dr #1 Pembroke Park | HWM-FL | Listed | 0.07 N | N/A |
| 445 Maps: 1, 3 | FLD982147399 Laviano's Marine Service | 3146 John P Curcie Dr Bay 2 Pembroke Park | HWM-FL | Listed | 0.07 N | N/A |
| 445 Maps: 1, 3 | FLD982147399 LAVIANO'S MARINE SERVICE | 3146 JOHN P CURCIE DR BAY 2 PEMBROKE PARK | RCRA-CESQG-US | Listed | 0.07 N | N/A |



| MAP ID | ID/SITE NAME | ADDRESS | DATABASE | STATUS | DISTANCE (MILES) | ELEV DIFF (FEET) |
|----------------------|--|--|------------------|--------|---------------------|------------------------|
| 445 Maps: 1, 3 | FLD107693020 SPARKLE PARTS INC | 3146 JOHN P CURCIE DR #1 PEMBROKE PARK | RCRA-NON-US | Listed | 0.07 N | N/A |
| 446 Maps: 1, 3 | 16243-BRO Coca-Cola Refreshments USA, Inc. Seneca | 2700 SW 32ND AVE Pembroke Park | County-Others-FL | Listed | 0.07 NW | N/A |
| 447 Maps: 1, 3 | 11313-BRO Environmental Products of Florida Corporation | 1911 SW 31ST AVE Pembroke Park | County-Others-FL | Listed | 0.07 W | N/A |
| 447 Maps: 1, 3 | FLD984217679 Environmental Products of Florida | 1911 SW 31st Ave Bay 2 Hallandale | HWM-FL | Listed | 0.07 W | N/A |
| 447 Maps: 1, 3 | FLD984217679 ENVIRONMENTAL PRODUCTS OF FLORIDA | 1911 SW 31ST AVE BAY 2 HALLANDALE | RCRA-CESQG-US | Listed | 0.07 W | N/A |
| 448 Maps: 1, 3 | 8502600 SEARS ROEBUCK & CO | 300 HOLLYWOOD MALL HOLLYWOOD | Lust-Closed-FL | Closed | 0.07 N | N/A |
| 448 Maps: 1, 3 | FLTMP8901799 SEARS ROEBUCK & CO | 300 HOLLYWOOD MALL HOLLYWOOD | RCRA-CESQG-US | Listed | 0.07 N | N/A |
| 448 Maps: 1, 3 | FLTMP9203859 SEARS UNIT 1255 | 300 HOLLYWOOD MALL HOLLYWOOD | RCRA-CESQG-US | Listed | 0.07 N | N/A |
| 448 Maps: 1, 3 | FLT000065714 TARGET STORE #877A | 300 HOLLYWOOD MALL HOLLYWOOD | RCRA-CESQG-US | Listed | 0.07 N | N/A |
| 448 Maps: 1, 3 | 8502600 SEARS ROEBUCK & CO | 300 HOLLYWOOD MALL HOLLYWOOD | UST-FL | Listed | 0.07 N | N/A |
| 449 Maps: 1, 3 | 07464-BRO SeaKing, Inc. | 3126 JOHN P CURCIE DR Pembroke Park | County-Others-FL | Listed | 0.08 N | N/A |
| 450 Maps: 1, 3 | 000000000023 PETROLEUM PRODUCTS CORP | 3130 SW 19TH ST PEMBROKE PARK | CF-FL | Listed | 0.08 S | N/A |
| 450 Maps: 1, 3 | 8732818 PETROLEUM PRODUCTS CORP | 3130 SW 19TH ST PEMBROKE PARK | CF-FL | Listed | 0.08 S | N/A |



| MAP ID | ID/SITE NAME | ADDRESS | DATABASE | STATUS | DISTANCE | ELEV |
|----------------------|--|--|------------------|--------|----------|----------------|
| | | | | | (MILES) | DIFF (FEET) |
| 450 Maps: 1, 3 | 1080B-BRO PETROLEUM PRODUCTS CORP | 3130 SW 19TH ST Pembroke Park | County-Others-FL | Listed | 0.08 S | N/A |
| 450 Maps: 1, 3 | 1080A-BRO PETROLEUM PRODUCTS CORP | 3130 SW 19TH ST Pembroke Park | County-Others-FL | Listed | 0.08 S | N/A |
| 450 Maps: 1, 3 | FLD004124236 Glori Alan Industries Inc | 3130 SW 19th St Hallandale Beach | HWM-FL | Listed | 0.08 S | N/A |
| 450 Maps: 1, 3 | FLD984188177 Pembroke Park Warehouse | 3130 SW 19th St Hallandale Beach | HWM-FL | Listed | 0.08 S | N/A |
| 450 Maps: 1, 3 | 000000000023 Petroleum Products Corp | 3130 SW 19th St Hallandale Beach | HWS-FL | Listed | 0.08 S | N/A |
| 450 Maps: 1, 3 | FLD004124236 GLORI ALAN INDUSTRIES INC | 3130 SW 19TH ST HALLANDALE BEACH | RCRA-NON-US | Listed | 0.08 S | N/A |
| 450 Maps: 1, 3 | FLD984188177 PEMBROKE PARK WAREHOUSE | 3130 SW 19TH ST HALLANDALE BEACH | RCRA-NON-US | Listed | 0.08 S | N/A |
| 451 Maps: 1, 3 | 06553-BRO Mark's Auto Body Shop, Inc. | 2009 SW 31ST AVE Pembroke Park | County-Others-FL | Listed | 0.08 W | N/A |
| 452 Maps: 1, 3 | FLD981930316 Tycoon (FDOT Nor) Corp | 2021 SW 31st Ave Hallandale | HWM-FL | Listed | 0.08 W | N/A |
| 453 Maps: 1, 3 | APCF-0002837- MDD DESIGN REFRIGERATION & A/C COMPANY | 2027 SW 31 AVE PEMBROKE PARK | County-Others-FL | Listed | 0.08 W | N/A |
| 454 Maps: 1, 3 | 8840487 CLEAR CHANNEL RADIO-TRNTY TWR LOCATION | 3300 PEMBROKE RD PEMBROKE PARK | AST2-FL | Listed | 0.08 S | N/A |
| 454 Maps: 1, 3 | 8840487 CLEAR CHANNEL RADIO-TRNTY TWR LOCATION | 3300 PEMBROKE RD PEMBROKE PARK | AST-FL | Listed | 0.08 S | N/A |
| 454 Maps: 1, 3 | 13818-01-BRO Clear Channel Radio / Trinity Tower Location | 3300 PEMBROKE RD Pembroke Park | County-AST-FL | Listed | 0.08 S | N/A |

www.RecCheck.com Page 56
Copyright 2017 Environmental Record Search (ERS) All Rights Reserved 800-377-2430 2104680573



| MAP ID | ID/SITE NAME | ADDRESS | DATABASE | STATUS | DISTANCE (MILES) | ELEV DIFF (FEET) |
|----------------------|---|---|------------------|--------|---------------------|------------------------|
| 454 Maps: 1, 3 | 13818-BRO Clear Channel Radio / Trinity Tower Location | 3300 PEMBROKE RD Pembroke Park | County-Others-FL | Listed | 0.08 S | N/A |
| 454 Maps: 1, 3 | 04390-BRO Sprint Nextel FL 1832-Pembroke Park | 3300 PEMBROKE RD Pembroke Park | County-Others-FL | Listed | 0.08 S | N/A |
| 454 Maps: 1, 3 | 8840487 CLEAR CHANNEL RADIO-TRNTY TWR LOCATION | 3300 PEMBROKE RD PEMBROKE PARK | ENF-Tanks-FL | Listed | 0.08 S | N/A |
| 455 Maps: 1, 3 | 00801-BRO City of Hallandale - Johnson Park | 745 NW 9TH ST Hallandale Beach | County-Others-FL | Listed | 0.08 SE | N/A |
| 456 Maps: 1, 3 | 07450-BRO Interstate Batteries of Fort Lauderdale | 3136 JOHN P CURCIE DR Pembroke Park | County-Others-FL | Listed | 0.08 N | N/A |
| 457 Maps: 1, 3 | 9812125 AMERICAN AMBULANCE | 2570 S PARK RD PEMBROKE PARK | AST2-FL | Listed | 0.08 N | N/A |
| 457 Maps: 1, 3 | 9812125 AMERICAN AMBULANCE | 2570 S PARK RD PEMBROKE PARK | AST-FL | Listed | 0.08 N | N/A |
| 457 Maps: 1, 3 | 13304-01-BRO American Ambulance | 2570 S PARK RD Pembroke Park | County-AST-FL | Listed | 0.08 N | N/A |
| 457 Maps: 1, 3 | 13304-BRO American Ambulance | 2570 S PARK RD Pembroke Park | County-Others-FL | Listed | 0.08 N | N/A |
| 457 Maps: 1, 3 | 9812125 AMERICAN AMBULANCE | 2570 S PARK RD PEMBROKE PARK | ENF-Tanks-FL | Listed | 0.08 N | N/A |
| 458 Maps: 1, 3 | 00695-BRO Atlantic Generator Service | 1971 S PARK RD Hallandale Beach | County-Others-FL | Listed | 0.09 S | N/A |
| 458 Maps: 1, 3 | FLD004133864 Atlantic Generator Service Inc | 1971 S Park Rd Hallandale | HWM-FL | Listed | 0.09 S | N/A |
| 458 Maps: 1, 3 | FLD004133864 ATLANTIC GENERATOR SERVICE INC | 1971 S PARK RD HALLANDALE | RCRA-NON-US | Listed | 0.09 S | N/A |



| MAP ID | ID/SITE NAME | ADDRESS | DATABASE | STATUS | DISTANCE (MILES) | ELEV DIFF (FEET) |
|----------------------|---|------------------------------------|------------------|--------------------------------|---------------------|------------------------|
| 459 Maps: 1, 3 | 00684-BRO City of Hollywood, David Park Tennis Center | 510 N 33RD CT Hollywood | County-Others-FL | Listed | 0.09 N | N/A |
| 459 Maps: 1, 3 | 99366 DAVID PARK DUMP | 510 NORTH 33 COURT HOLLYWOOD | Hist-SWF-FL | NFA,NO FURTHER ACTION(F) | 0.09 N | N/A |
| 459 Maps: 1, 3 | 99366 DAVID PARK DUMP | 510 NORTH 33 COURT HOLLYWOOD | SWF-FL | Nfa,No Further Action | 0.09 N | N/A |
| 460 Maps: 1, 3 | 05939-BRO New Cingular Wireless #16087 Orangebrook | 720 NW 9TH ST Hallandale Beach | County-Others-FL | Listed | 0.09 SE | N/A |
| 461 Maps: 1, 3 | 15756-BRO HD Supply Facilities Maintenance | 2701 SW 32ND AVE Pembroke Park | County-Others-FL | Listed | 0.09 NW | N/A |
| 461 Maps: 1, 3 | FLR000067736 HD Supply Facilities Maintenance Ltd | 2701 SW 32nd Ave Pembroke Park | HWM-FL | Listed | 0.09 NW | N/A |
| 461 Maps: 1, 3 | FLR000067736 HD SUPPLY FACILITIES MAINTENANCE LTD | 2701 SW 32ND AVE PEMBROKE PARK | RCRA-CESQG-US | Listed | 0.09 NW | N/A |
| 462 Maps: 1, 3 | NOV03-0020-BRO Anchor Towing & Marine Transport of Brow., Inc. | 2467 PEMBROKE RD Hollywood | County-Others-FL | Closed | 0.1 E | N/A |
| 462 Maps: 1, 3 | 05670-BRO Anchor Towing & Marine Transport of Brow., Inc. | 2467 PEMBROKE RD Hollywood | County-Others-FL | Listed | 0.1 E | N/A |
| 463 Maps: 1, 3 | 00838-BRO Patent Construction Systems | 1940 N 30TH RD Hollywood | County-Others-FL | Listed | 0.1 NW | N/A |
| 463 Maps: 1, 3 | FLD984207035 Patent Scaffolding Co | 1940 N 30th Rd Hollywood | HWM-FL | Listed | 0.1 NW | N/A |
| 463 Maps: 1, 3 | FLTMP9102722 PATENT SCAFFOLDING | 1940 N 30TH RD HOLLYWOOD | RCRA-CESQG-US | Listed | 0.1 NW | N/A |



| MAP ID | ID/SITE NAME | ADDRESS | DATABASE | STATUS | DISTANCE (MILES) | ELEV DIFF (FEET) |
|----------------------|---|--|------------------|--------|---------------------|------------------------|
| 463 Maps: 1, 3 | FLD984207035 PATENT SCAFFOLDING CO | 1940 N 30TH RD HOLLYWOOD | RCRA-NON-US | Listed | 0.1 NW | N/A |
| 463 Maps: 1, 3 | 8628146 PATENT SCAFFOLDING CO | 1940 N 30TH RD HOLLYWOOD | UST-FL | Listed | 0.1 NW | N/A |
| 464 Maps: 1, 3 | 00133-BRO Hallandale High | 720 NW 9TH AVE Hallandale Beach | County-Others-FL | Listed | 0.1 S | N/A |
| 464 Maps: 1, 3 | FLD984201871 Broward County Hallandale High School | 720 NW 9th Ave Hallandale | HWM-FL | Listed | 0.1 S | N/A |
| 464 Maps: 1, 3 | 9047348 BROWARD CNTY SCHOOL BD- HALLANDALE HS | 720 NW 9TH AVE HALLANDALE | Lust-Other-FL | Listed | 0.1 S | N/A |
| 464 Maps: 1, 3 | FLD984201871 BROWARD COUNTY HALLANDALE HIGH SCHOOL | 720 NW 9TH AVE HALLANDALE | RCRA-CESQG-US | Listed | 0.1 S | N/A |
| 465 Maps: 1, 3 | 03337-BRO Sook Paint & Body Shop | 2311 SW 31ST AVE Pembroke Park | County-Others-FL | Listed | 0.1 W | N/A |
| 466 Maps: 1, 3 | 07885-BRO Aventura Automotive, Inc. | 3101 SW 25TH ST Pembroke Park | County-Others-FL | Listed | 0.11 W | N/A |
| 466 Maps: 1, 3 | FLT970058087 PALM LABS | 3101 SW 25TH ST HALLANDALE BEACH | RCRA-CESQG-US | Listed | 0.11 W | N/A |
| 467 Maps: 1, 3 | 9807063 PEMBROKE PARK TOWN SWPS | 2150 S PARK RD PEMBROKE PARK | AST2-FL | Listed | 0.11 S | N/A |
| 467 Maps: 1, 3 | 9807063 PEMBROKE PARK TOWN SWPS | 2150 S PARK RD PEMBROKE PARK | AST-FL | Listed | 0.11 S | N/A |
| 467 Maps: 1, 3 | 06609-01-BRO Town of Pembroke Park-SW. P. S Carolina ST & P. | 2150 S PARK RD Pembroke Park | County-AST-FL | Listed | 0.11 S | N/A |



| MAP ID | ID/SITE NAME | ADDRESS | DATABASE | STATUS | DISTANCE (MILES) | ELEV DIFF (FEET) |
|----------------------|--|---|-------------------|--------------------------|---------------------|------------------------|
| 467 Maps: 1, 3 | 06609-BRO Town of Pembroke Park-SW. P. S Carolina ST & P. | 2150 S PARK RD Pembroke Park | County-Others-FL | Listed | 0.11 S | N/A |
| 467 Maps: 1, 3 | 9807063 PEMBROKE PARK TOWN SWPS | 2150 S PARK RD PEMBROKE PARK | ENF-Tanks-FL | Listed | 0.11 S | N/A |
| 468 Maps: 1, 3 | 99011 CITY OF HALLANDALE BEACH DDMS #1 | FIELD BEHIND 1000 SW 3RD STREET HALLANDALE BEACH | Hist-SWF-FL | INACTIVE(I) | 0.12 E | N/A |
| 468 Maps: 1, 3 | 99011 CITY OF HALLANDALE BEACH DDMS #1 | FIELD BEHIND 1000 SW 3RD STREET HALLANDALE BEACH | SWF-FL | Nfa,No Further Action | 0.12 E | N/A |
| 469 Maps: 1, 3 | 8943859 FEDERATION PLAZA | 3081 TAFT ST HOLLYWOOD | AST-FL | Listed | 0.12 W | N/A |
| 469 Maps: 1, 3 | 01965-BRO Federation Plaza | 3081 TAFT ST Hollywood | County-Others-FL | Listed | 0.12 W | N/A |
| 470 Maps: 1, 3 | 01366-BRO Broward County South Regional Courthouse | 3550 HOLLYWOOD BLVD Hollywood | County-Others-FL | Listed | 0.12 W | N/A |
| 470 Maps: 1, 3 | 01366-01-BRO Broward County South Regional Courthouse | 3550 HOLLYWOOD BLVD Hollywood | County-UST-FL | Listed | 0.12 W | N/A |
| 470 Maps: 1, 3 | 9102330 BROWARD CNTY- S REGIONAL COURTHOUSE | 3550 HOLLYWOOD BLVD HOLLYWOOD | ENF-Tanks-FL | Listed | 0.12 W | N/A |
| 470 Maps: 1, 3 | 9102330 Broward Cnty-S Regional Courthouse | 3550 HOLLYWOOD BLVD HOLLYWOOD | Hist-ENF-Tanks-FL | Listed | 0.12 W | N/A |
| 470 Maps: 1, 3 | 9102330 BROWARD CNTY- S REGIONAL COURTHOUSE | 3550 HOLLYWOOD BLVD HOLLYWOOD | UST2-FL | Listed | 0.12 W | N/A |
| 470 Maps: 1, 3 | 9102330 BROWARD CNTY- S REGIONAL COURTHOUSE | 3550 HOLLYWOOD BLVD HOLLYWOOD | UST-FL | Listed | 0.12 W | N/A |



| MAP ID | ID/SITE NAME | ADDRESS | DATABASE | STATUS | DISTANCE (MILES) | ELEV DIFF (FEET) |
|----------------------|---|-------------------------------------|------------------|--------|---------------------|------------------------|
| 471 Maps: 1, 3 | 00836-BRO Pan American Aromatics | 1975 S PARK RD Pembroke Park | County-Others-FL | Listed | 0.12 S | N/A |
| 471 Maps: 1, 3 | APCF-0000231- MDD SUPREME REFRIGERATION | 1975A S PARK RD PEMBROKE PARK | County-Others-FL | Listed | 0.12 S | N/A |
| 472 Maps: 1, 3 | 9809054 PUBLIX SUPER MARKET #432 | 3251 HOLLYWOOD BLVD HOLLYWOOD | AST2-FL | Listed | 0.12 N | N/A |
| 472 Maps: 1, 3 | 9809054 PUBLIX SUPER MARKET #432 | 3251 HOLLYWOOD BLVD HOLLYWOOD | AST-FL | Listed | 0.12 N | N/A |
| 472 Maps: 1, 3 | 11616-01-BRO Publix Super Markets, Inc. #0432 | 3251 HOLLYWOOD BLVD Hollywood | County-AST-FL | Listed | 0.12 N | N/A |
| 472 Maps: 1, 3 | 04436-BRO Target #0877 | 3251 HOLLYWOOD BLVD Hollywood | County-Others-FL | Listed | 0.12 N | N/A |
| 472 Maps: 1, 3 | 11616-BRO Publix Super Markets, Inc. #0432 | 3251 HOLLYWOOD BLVD Hollywood | County-Others-FL | Listed | 0.12 N | N/A |
| 472 Maps: 1, 3 | 9809054 PUBLIX SUPER MARKET #432 | 3251 HOLLYWOOD BLVD HOLLYWOOD | ENF-Tanks-FL | Listed | 0.12 N | N/A |
| 472 Maps: 1, 3 | FLR000066753 Target #T-0877 | 3251 Hollywood Blvd Hollywood | HWM-FL | Listed | 0.12 N | N/A |
| 472 Maps: 1, 3 | FLR000066753 TARGET #T-0877 | 3251 HOLLYWOOD BLVD HOLLYWOOD | RCRA-LQG-US | Listed | 0.12 N | N/A |
| 473 Maps: 1, 3 | 06122-BRO New Cingular Wireless EOES-20 | 450 N PARK RD Hollywood | County-Others-FL | Listed | 0.12 N | N/A |
| 473 Maps: 1, 3 | 05993-BRO Verizon Wireless - Cargo Properties Building | 450 N PARK RD Hollywood | County-Others-FL | Listed | 0.12 N | N/A |
| 473 Maps: 1, 3 | 11088-BRO Sprint MI60XC218- Union Planters Bank | 450 N PARK RD Hollywood | County-Others-FL | Listed | 0.12 N | N/A |



| MAP ID | ID/SITE NAME | ADDRESS | DATABASE | STATUS | DISTANCE (MILES) | ELEV DIFF (FEET) |
|----------------------|--|-----------------------------|-------------------------|--------|---------------------|------------------------|
| 473 Maps: 1, 3 | 01884-BRO Regions Bank Building | 450 N PARK RD Hollywood | County-Others-FL | Listed | 0.12 N | N/A |
| 474 Maps: 1, 3 | 8622377 HOLLYWOOD CITY-CENTRAL FUELING | 1600 S PARK RD HOLLYWOOD | AST-FL | Listed | 0.13 W | N/A |
| 474 Maps: 1, 3 | FLD981003452 HOLLYWOOD INCINERATOR ASH DUMP | 1600 S PARK RD HOLLYWOOD | CERCLIS-Archived- US | Listed | 0.13 W | N/A |
| 474 Maps: 1, 3 | 0251B-BRO HOLLYWOOD INCINERATOR & A | 1600 S PARK RD Hollywood | County-Others-FL | Listed | 0.13 W | N/A |
| 474 Maps: 1, 3 | 01816-BRO Broward County WWS Hollywood Interconnect | 1600 S PARK RD Hollywood | County-Others-FL | Listed | 0.13 W | N/A |
| 474 Maps: 1, 3 | 01312-BRO City of Hollywood - Fleet Management | 1600 S PARK RD Hollywood | County-Others-FL | Listed | 0.13 W | N/A |
| 474 Maps: 1, 3 | 01312-06-BRO City of Hollywood - Fleet Management | 1600 S PARK RD Hollywood | County-UST-FL | Listed | 0.13 W | N/A |
| 474 Maps: 1, 3 | 01312-05-BRO City of Hollywood - Fleet Management | 1600 S PARK RD Hollywood | County-UST-FL | Listed | 0.13 W | N/A |
| 474 Maps: 1, 3 | 01312-04-BRO City of Hollywood - Fleet Management | 1600 S PARK RD Hollywood | County-UST-FL | Listed | 0.13 W | N/A |
| 474 Maps: 1, 3 | 01312-03-BRO City of Hollywood - Fleet Management | 1600 S PARK RD Hollywood | County-UST-FL | Listed | 0.13 W | N/A |
| 474 Maps: 1, 3 | 01312-02-BRO City of Hollywood - Fleet Management | 1600 S PARK RD Hollywood | County-UST-FL | Listed | 0.13 W | N/A |
| 474 Maps: 1, 3 | 01312-01-BRO City of Hollywood - Fleet Management | 1600 S PARK RD Hollywood | County-UST-FL | Listed | 0.13 W | N/A |
| 474 Maps: 1, 3 | 8622377 HOLLYWOOD CITY-CENTRAL FUELING | 1600 S PARK RD HOLLYWOOD | ENF-Tanks-FL | Listed | 0.13 W | N/A |



| MAP ID | ID/SITE NAME | ADDRESS | DATABASE | STATUS | DISTANCE (MILES) | ELEV DIFF (FEET) |
|----------------------|--|--------------------------------------|-------------------|---|---------------------|------------------------|
| 474 Maps: 1, 3 | 8622377 Hollywood City- Central Fueling | 1600 S PARK RD HOLLYWOOD | Hist-ENF-Tanks-FL | Listed | 0.13 W | N/A |
| 474 Maps: 1, 3 | 53351 CITY OF HOLLYWOOD ASH INCINERATOR | 1600 SOUTH PARK ROAD HOLLYWOOD | Hist-SWF-FL | CLOSED, WITH GW MONITORING(K) | 0.13 W | N/A |
| 474 Maps: 1, 3 | 95971 CITY OF HOLLYWOOD | 1600 S PARK RD HOLLYWOOD | Hist-SWF-FL | INACTIVE(I) | 0.13 W | N/A |
| 474 Maps: 1, 3 | 8622377 HOLLYWOOD CITY-CENTRAL FUELING | 1600 S PARK RD HOLLYWOOD | Lust-Closed-FL | Closed | 0.13 W | N/A |
| 474 Maps: 1, 3 | 53351 CITY OF HOLLYWOOD ASH INCINERATOR | 1600 SOUTH PARK ROAD HOLLYWOOD | SWF-FL | Inactive | 0.13 W | N/A |
| 474 Maps: 1, 3 | 95971 CITY OF HOLLYWOOD | 1600 S PARK RD HOLLYWOOD | SWF-FL | Listed | 0.13 W | N/A |
| 474 Maps: 1, 3 | 3711 CITY OF HOLLYWOOD ASH INCINERATOR | 1600 SOUTH PARK ROAD HOLLYWOOD | SWLF-US | Listed | 0.13 W | N/A |
| 474 Maps: 1, 3 | 8622377 HOLLYWOOD CITY-CENTRAL FUELING | 1600 S PARK RD HOLLYWOOD | UST2-FL | Listed | 0.13 W | N/A |
| 474 Maps: 1, 3 | 8622377 HOLLYWOOD CITY-CENTRAL FUELING | 1600 S PARK RD HOLLYWOOD | UST-FL | Listed | 0.13 W | N/A |
| 475 Maps: 1, 3 | 000000000201 KELSEY PROPERTY | 1983 - 1985 PARK RD PEMBROKE PARK | CF-FL | Listed | 0.13 S | N/A |
| 475 Maps: 1, 3 | 04612-BRO Care Auto Paint and Body | 1985 S PARK RD Pembroke Park | County-Others-FL | Listed | 0.13 S | N/A |
| 475 Maps: 1, 3 | 3651-BRO ALL WEATHER CONTROL, INC | 1983 PARK RD Pembroke Park | County-Others-FL | Listed | 0.13 S | N/A |



| MAP ID | ID/SITE NAME | ADDRESS | DATABASE | STATUS | DISTANCE (MILES) | ELEV DIFF (FEET) |
|----------------------|--|---|------------------|--------|---------------------|------------------------|
| 476 Maps: 1, 3 | 12115-01-BRO Local 10 - WPLG TV | 3401 W HALLANDALE BEACH BLVD Pembroke Park | County-AST-FL | Listed | 0.14 W | N/A |
| 476 Maps: 1, 3 | 12115-BRO Local 10 - WPLG TV | 3401 W HALLANDALE BEACH BLVD Pembroke Park | County-Others-FL | Listed | 0.14 W | N/A |
| 477 Maps: 1, 3 | 8837935 ORANGEBROOK MOBILE HOME ESTATES | 1447 S PARK RD HOLLYWOOD | UST-FL | Listed | 0.14 NW | N/A |
| 478 Maps: 1, 3 | 15366-BRO Town of Pembroke Park -SW 25 ST. S.W. P. S. | 2500 S PARK RD Pembroke Park | County-Others-FL | Listed | 0.14 N | N/A |
| 478 Maps: 1, 3 | 04150-BRO Tri County Pump & Motor Co., LLC | 2500 S PARK RD Pembroke Park | County-Others-FL | Listed | 0.14 N | N/A |
| 479 Maps: 1, 3 | 07898-BRO CVS Pharmacy #5142 | 447 HOLLYWOOD MALL Hollywood | County-Others-FL | Listed | 0.14 N | N/A |
| 479 Maps: 1, 3 | FLR000184374 CVS Pharmacy #5142 | 447 Hollywood Mall Hollywood | HWM-FL | Listed | 0.14 N | N/A |
| 479 Maps: 1, 3 | FLR000184374 CVS PHARMACY #5142 | 447 HOLLYWOOD MALL HOLLYWOOD | RCRA-CESQG-US | Listed | 0.14 N | N/A |
| 480 Maps: 1, 3 | 00843-BRO Elegance Finishing Shop, Inc. | 3125 JOHN P CURCIE DR Pembroke Park | County-Others-FL | Listed | 0.14 N | N/A |
| 481 Maps: 1, 3 | 10468-BRO Sprint MI03XC060- Center Court | 2450 HOLLYWOOD BLVD Hollywood | County-Others-FL | Listed | 0.14 E | N/A |
| 482 Maps: 1, 3 | 03849-BRO Walgreens #2443 | 3705 HOLLYWOOD BLVD Hollywood | County-Others-FL | Listed | 0.14 W | N/A |
| 483 Maps: 1, 3 | FLD982134280 City Trucking Inc | 3149 John P Curcie Dr Pembroke Park | HWM-FL | Listed | 0.15 N | N/A |
| 483 Maps: 1, 3 | FLD984249433 Fleet Truck Body Co | 3149 John P Curci Dr Hallandale Beach | HWM-FL | Listed | 0.15 N | N/A |



| MAP ID | ID/SITE NAME | ADDRESS | DATABASE | STATUS | DISTANCE (MILES) | ELEV DIFF (FEET) |
|----------------------|--|--|------------------|-------------|---------------------|------------------------|
| 483 Maps: 1, 3 | FLD984249433 FLEET TRUCK BODY CO | 3149 JOHN P CURCI DR HALLANDALE BEACH | RCRA-NON-US | Listed | 0.15 N | N/A |
| 483 Maps: 1, 3 | FLD982134280 CITY TRUCKING INC | 3149 JOHN P CURCIE DR PEMBROKE PARK | RCRA-NON-US | Listed | 0.15 N | N/A |
| 484 Maps: 1, 3 | FLD982090581 Patio Furniture Refurbishing Inc | 2099 S Park Rd Hallandale | HWM-FL | Listed | 0.15 S | N/A |
| 484 Maps: 1, 3 | FLD982090581 PATIO FURNITURE REFURBISHING INC | 2099 S PARK RD HALLANDALE | RCRA-NON-US | Listed | 0.15 S | N/A |
| 485 Maps: 1, 3 | 98078 HALLANDALE BEACH DDMS | 720 NW 2 STREET HALLANDALE BEACH | Hist-SWF-FL | INACTIVE(I) | 0.15 NE | N/A |
| 485 Maps: 1, 3 | 98078 HALLANDALE BEACH DDMS | 720 NW 2 STREET HALLANDALE BEACH | SWF-FL | Inactive | 0.15 NE | N/A |
| 486 Maps: 1, 3 | APCF-0001270- MDD REEVE AIR CONDITIONING, INC. | 2501 S PARK RD HALLANDALE | County-Others-FL | Listed | 0.15 N | N/A |
| 487 Maps: 1, 3 | FLR000017525 Moto Zone | 3520 W Hallandale Bch Blvd Stuart | HWM-FL | Listed | 0.15 W | N/A |
| 487 Maps: 1, 3 | FLR000017525 MOTO ZONE | 3520 W HALLANDALE BCH BLVD STUART | RCRA-NON-US | Listed | 0.15 W | N/A |
| 488 Maps: 1, 3 | APCF-0000155- MDD TOTAL APPLIANCE & A/C REPAIR | 1015 SW 10 AVE HALLLANDALE | County-Others-FL | Listed | 0.16 E | N/A |
| 488 Maps: 1, 3 | 00595-BRO Total Appliance & Air Conditioning Repairs, Inc. | 1015 SW 10TH AVE Hallandale Beach | County-Others-FL | Listed | 0.16 E | N/A |
| 489 Maps: 1, 3 | 04403-BRO Dovetail Designs, Inc. | 709 NW 2ND ST Hallandale Beach | County-Others-FL | Listed | 0.16 NE | N/A |



| MAP ID | ID/SITE NAME | ADDRESS | DATABASE | STATUS | DISTANCE (MILES) | ELEV DIFF (FEET) |
|----------------------|---|--|------------------|--------|---------------------|------------------------|
| 490 Maps: 1, 3 | FLR000064287 Aircraft Technology Inc | 3069 Taft St Hollywood | HWM-FL | Listed | 0.16 NW | N/A |
| 490 Maps: 1, 3 | FLR000064287 AIRCRAFT TECHNOLOGY INC | 3069 TAFT ST HOLLYWOOD | RCRA-NON-US | Listed | 0.16 NW | N/A |
| 491 Maps: 1, 3 | FLTMP8801636 STINGER PRODUCTS | 3169 SW 25TH ST HALLANDALE BEACH | RCRA-CESQG-US | Listed | 0.16 N | N/A |
| 492 Maps: 1, 3 | 01180-BRO A J Sparkle Cleaners | 3735 HOLLYWOOD BLVD Hollywood | County-Others-FL | Listed | 0.16 W | N/A |
| 492 Maps: 1, 3 | FLR000011130 A J Sparkle Cleaners | 3735 Hollywood Blvd Hollywood | HWM-FL | Listed | 0.16 W | N/A |
| 492 Maps: 1, 3 | FLR000047142 FLORIDA DEP DSCP D099 #069500520 | 3735 HOLLYWOOD BLVD # DC HOLLYWOOD | RCRA-NON-US | Listed | 0.16 W | N/A |
| 492 Maps: 1, 3 | FLR000011130 A J SPARKLE CLEANERS | 3735 HOLLYWOOD BLVD HOLLYWOOD | RCRA-SQG-US | Listed | 0.16 W | N/A |
| 493 Maps: 1, 3 | 9100220 BROWARD CNTY SCHOOL BD- ADULT COMM CEN | 1000 SW 3RD ST HALLANDALE | UST-FL | Listed | 0.17 S | N/A |
| 494 Maps: 1, 3 | 8736420 RINKER MATERIALS- HOLLYWOOD STEEL | 1954 N 30TH RD HOLLYWOOD | CF-FL | Listed | 0.17 NW | N/A |
| 494 Maps: 1, 3 | 1540-BRO MACK INDUSTRIES INC, HOL | 1954 N 30TH RD Hollywood | County-Others-FL | Listed | 0.17 NW | N/A |
| 494 Maps: 1, 3 | 02737-BRO Classic/Prime, Inc. | 1954 N 30TH RD Hollywood | County-Others-FL | Listed | 0.17 NW | N/A |
| 494 Maps: 1, 3 | 8736420 RINKER MATERIALS- HOLLYWOOD STEEL | 1954 N 30TH RD HOLLYWOOD | Lust-Open-FL | Open | 0.17 NW | N/A |



| MAP ID | ID/SITE NAME | ADDRESS | DATABASE | STATUS | DISTANCE (MILES) | ELEV DIFF (FEET) |
|----------------------|---|---------------------------------|------------------|--------|---------------------|------------------------|
| 494 Maps: 1, 3 | FLTMP8801590 HOLLYWOOD | 1954 N 30TH RD HOLLYWOOD | RCRA-CESQG-US | Listed | 0.17 NW | N/A |
| 494 Maps: 1, 3 | 8736420 RINKER MATERIALS- HOLLYWOOD STEEL | 1954 N 30TH RD HOLLYWOOD | UST-FL | Listed | 0.17 NW | N/A |
| 495 Maps: 1, 3 | FLT110083292 API USA, INC. | 2557 PARK LANE PEMBROKE PARK | RCRA-CESQG-US | Listed | 0.17 N | N/A |
| 496 Maps: 1, 3 | APCF-0002244- MDD R.B.T.M. SERVICES | 2528 PLUNKETT ST HOLLYWOOD | County-Others-FL | Listed | 0.17 NE | N/A |
| 497 Maps: 1, 3 | 9047371 BROWARD CNTY SCHOOL BD- OAKRIDGE ES | 1507 N 28TH AVE HOLLYWOOD | Lust-Other-FL | Listed | 0.18 E | N/A |
| 497 Maps: 1, 3 | 9047371 BROWARD CNTY SCHOOL BD- OAKRIDGE ES | 1507 N 28TH AVE HOLLYWOOD | UST-FL | Listed | 0.18 E | N/A |
| 498 Maps: 1, 3 | APCF-0002089- MDD SCORPION INSTALLATION & SERVICE | 631 SW 1 ST HALLANDALE | County-Others-FL | Listed | 0.18 E | N/A |
| 499 Maps: 1, 3 | 11199-ENF-MDD CARLOS G. ZUBATA | 1835 NE 211 TER MIAMI | County-Others-FL | Listed | 0.18 S | N/A |
| 500 Maps: 1, 3 | 9300390 BANASZAK CONCRETE CORP | 3523 PEMBROKE RD HOLLYWOOD | AST-FL | Listed | 0.18 W | N/A |
| 500 Maps: 1, 3 | 01574-02-BRO Banaszak Concrete Corp. | 3523 PEMBROKE RD Hollywood | County-AST-FL | Listed | 0.18 W | N/A |
| 500 Maps: 1, 3 | 01574-01-BRO Banaszak Concrete Corp. | 3523 PEMBROKE RD Hollywood | County-AST-FL | Listed | 0.18 W | N/A |
| 500 Maps: 1, 3 | 01574-BRO Banaszak Concrete Corp. | 3523 PEMBROKE RD Hollywood | County-Others-FL | Listed | 0.18 W | N/A |



| MAP ID | ID/SITE NAME | ADDRESS | DATABASE | STATUS | DISTANCE (MILES) | ELEV DIFF (FEET) |
|----------------------|---|--|------------------|--------|---------------------|------------------------|
| 500 Maps: 1, 3 | 9300390 BANASZAK CONCRETE CORP | 3523 PEMBROKE RD HOLLYWOOD | ENF-Tanks-FL | Listed | 0.18 W | N/A |
| 501 Maps: 1, 3 | 02808-BRO Winsted Thermographers, Inc. | 917 SW 10TH ST Hallandale Beach | County-Others-FL | Listed | 0.18 E | N/A |
| 501 Maps: 1, 3 | FLD982109944 Winsted Thermographers Inc | 917 Sw 10th Hallandale | HWM-FL | Listed | 0.18 E | N/A |
| 501 Maps: 1, 3 | FLD982109944 WINSTED THERMOGRAPHE RS INC | 917 SW 10TH HALLANDALE | RCRA-CESQG-US | Listed | 0.18 E | N/A |
| 502 Maps: 1, 3 | 13236-BRO City of Hallandale Beach - L.S. # 13 (Wastewater) | 912 SW 8TH ST Hallandale Beach | County-Others-FL | Listed | 0.18 E | N/A |
| 503 Maps: 1, 3 | 9047513 HAL'S TOWING | 2437 PEMBROKE RD HOLLYWOOD | AST-FL | Listed | 0.19 E | N/A |
| 503 Maps: 1, 3 | 04106-01-BRO HTS Towing & Recovery | 2437 PEMBROKE RD Hollywood | County-AST-FL | Listed | 0.19 E | N/A |
| 503 Maps: 1, 3 | 04106-BRO HTS Towing & Recovery | 2437 PEMBROKE RD Hollywood | County-Others-FL | Listed | 0.19 E | N/A |
| 503 Maps: 1, 3 | 9047513 HAL'S TOWING | 2437 PEMBROKE RD HOLLYWOOD | Lust-Other-FL | Listed | 0.19 E | N/A |
| 504 Maps: 1, 3 | 01690-BRO U.S. Technology & Science-Real Estate Corp. | 3133 SW 25TH ST Pembroke Park | County-Others-FL | Listed | 0.2 N | N/A |
| 504 Maps: 1, 3 | FLD982170250 Aluminum Marine Products Inc | 3133 SW 25th St Hallandale Beach | HWM-FL | Listed | 0.2 N | N/A |
| 504 Maps: 1, 3 | FLD982170250 ALUMINUM MARINE PRODUCTS INC | 3133 SW 25TH ST HALLANDALE BEACH | RCRA-NON-US | Listed | 0.2 N | N/A |
| 505 Maps: 1, 3 | 101689 MICHAEL WEATHERSPOON | 604 NW 10TH STREET HALLANDALE | SWF-FL | Listed | 0.2 E | N/A |



| MAP ID | ID/SITE NAME | ADDRESS | DATABASE | STATUS | DISTANCE (MILES) | ELEV DIFF (FEET) |
|----------------------|---|-------------------------------------|-------------------|-----------|---------------------|------------------------|
| 505 Maps: 1, 3 | 00101689 MICHAEL WEATHERSPOON | 604 NW 10TH STREET HALLANDALE | WTC-FL | Listed | 0.2 E | N/A |
| 506 Maps: 1, 3 | 01370-BRO Sunset Club Lease | 2727 JOHNSON ST Hollywood | County-Others-FL | Listed | 0.21 E | N/A |
| 507 Maps: 1, 3 | 53302 CITY OF HALLANDALE TRANSFER STATION | 609 NW 8TH AVENUE HALLANDALE | Hist-SWF-FL | ACTIVE(A) | 0.21 S | N/A |
| 507 Maps: 1, 3 | 53302 CITY OF HALLANDALE TRANSFER STATION | 609 NW 8TH AVENUE HALLANDALE | SWF-FL | Active | 0.21 S | N/A |
| 507 Maps: 1, 3 | 3675 CITY OF HALLANDALE TRANSFER STATION | 609 NW 8TH AVENUE HALLANDALE | SWLF-US | Listed | 0.21 S | N/A |
| 508 Maps: 1, 3 | 07172-BRO Allied Building Products | 2435 SW 32ND AVE Pembroke Park | County-Others-FL | Listed | 0.21 N | N/A |
| 509 Maps: 1, 3 | 8622367 HOLLYWOOD CITY LIFT STATION W- 27 | 3145 ARTHUR ST HOLLYWOOD | AST2-FL | Listed | 0.21 W | N/A |
| 509 Maps: 1, 3 | 8622367 HOLLYWOOD CITY LIFT STATION W- 27 | 3145 ARTHUR ST HOLLYWOOD | AST-FL | Listed | 0.21 W | N/A |
| 509 Maps: 1, 3 | 02113-01-BRO City of Hollywood - LS W-27 | 3145 ARTHUR ST Hollywood | County-AST-FL | Listed | 0.21 W | N/A |
| 509 Maps: 1, 3 | 02113-BRO City of Hollywood - LS W-27 | 3145 ARTHUR ST Hollywood | County-Others-FL | Listed | 0.21 W | N/A |
| 509 Maps: 1, 3 | 8622367 HOLLYWOOD CITY LIFT STATION W- 27 | 3145 ARTHUR ST HOLLYWOOD | ENF-Tanks-FL | Listed | 0.21 W | N/A |
| 509 Maps: 1, 3 | 8622367 Hollywood City Lift Station W-27 | 3145 ARTHUR ST HOLLYWOOD | Hist-ENF-Tanks-FL | Listed | 0.21 W | N/A |



| MAP ID | ID/SITE NAME | ADDRESS | DATABASE | STATUS | DISTANCE (MILES) | ELEV DIFF (FEET) |
|----------------------|--|---------------------------------|------------------|--------|---------------------|------------------------|
| 509 Maps: 1, 3 | 8622367 HOLLYWOOD CITY LIFT STATION W- 27 | 3145 ARTHUR ST HOLLYWOOD | UST-FL | Listed | 0.21 W | N/A |
| 510 Maps: 1, 3 | 8944879 HOLLYWOOD CITY- ORANGEBROOK GOLF COURSE | 400 ENTRADA DR HOLLYWOOD | AST-FL | Listed | 0.22 S | N/A |
| 510 Maps: 1, 3 | 01360-BRO Orangebrook Country Club | 400 ENTRADA ST Hollywood | County-Others-FL | Listed | 0.22 S | N/A |
| 510 Maps: 1, 3 | 8944879 HOLLYWOOD CITY- ORANGEBROOK GOLF COURSE | 400 ENTRADA DR HOLLYWOOD | UST-FL | Listed | 0.22 S | N/A |
| 511 Maps: 1, 3 | 9047325 BROWARD CNTY SCHOOL BD- COLBERT E S | 2701 PLUNKETT ST HOLLYWOOD | Lust-Other-FL | Listed | 0.22 N | N/A |
| 511 Maps: 1, 3 | 9047325 BROWARD CNTY SCHOOL BD- COLBERT E S | 2701 PLUNKETT ST HOLLYWOOD | UST-FL | Listed | 0.22 N | N/A |
| 512 Maps: 1, 3 | 11221-CS-MDD OJUS DUMP YOUTH COMPLEX & MAINTENANCE | Not Reported by Agency | County-Others-FL | Listed | 0.22 SW | N/A |
| 512 Maps: 1, 3 | 11222-CS-MDD IVES ESTATES PARK (OJUS) MONITORING | Not Reported by Agency | County-Others-FL | Listed | 0.22 SW | N/A |
| 513 Maps: 1, 3 | 11164-CS-MDD OJUS DUMP- AMMONIA BOUNDARY REMEDIATION | Not Reported by Agency | County-Others-FL | Listed | 0.22 SW | N/A |
| 514 Maps: 1, 3 | 07540-BRO Town of Pembroke Park-SW. P. SPk. Rd. & S.W. 24 St. | 2400 S PARK RD Pembroke Park | County-Others-FL | Listed | 0.22 N | N/A |
| 515 Maps: 1, 3 | 16813-BRO Pembroke Reconditioning & Storage Corporation | 2425 PEMBROKE RD Hollywood | County-Others-FL | Listed | 0.23 E | N/A |



| MAP ID | ID/SITE NAME | ADDRESS | DATABASE | STATUS | DISTANCE (MILES) | ELEV DIFF (FEET) |
|----------------------|---|---|------------------|--------|---------------------|------------------------|
| 515 Maps: 1, 3 | 14708-BRO Euro Caribbean Auto Center | 2425 PEMBROKE RD Hollywood | County-Others-FL | Listed | 0.23 E | N/A |
| 516 Maps: 1, 3 | 24075-ENF-MDD BOYLAN RAYMOND | 715 N 32 AVE HOLLYWOOD | County-Others-FL | Listed | 0.23 W | N/A |
| 517 Maps: 1, 3 | 05116-BRO Best Automotive Repair | 3625 PEMBROKE RD Hollywood | County-Others-FL | Listed | 0.23 W | N/A |
| 517 Maps: 1, 3 | 07668-BRO Auto Tech Japan | 3625 PEMBROKE RD Hollywood | County-Others-FL | Listed | 0.23 W | N/A |
| 517 Maps: 1, 3 | FLD108974809 Best Automotive Repair | 3625 Pembroke Rd Ste C9 Hollywood | HWM-FL | Listed | 0.23 W | N/A |
| 517 Maps: 1, 3 | FLD108974809 BEST AUTOMOTIVE REPAIR | 3625 PEMBROKE RD STE C9 HOLLYWOOD | RCRA-CESQG-US | Listed | 0.23 W | N/A |
| 518 Maps: 1, 3 | NOV14-0032-BRO 3801 Hollywood Boulevard, LLC | 3801 HOLLYWOOD BLVD Hollywood | County-Others-FL | Closed | 0.25 W | N/A |
| 519 Maps: 1, 3 | 05583-05-BRO City of Hallandale Beach - Public Works | 630 NW 2ND ST Hallandale Beach | County-AST-FL | Listed | 0.25 NE | N/A |
| 519 Maps: 1, 3 | 05583-BRO City of Hallandale Beach - Public Works | 630 NW 2ND ST Hallandale Beach | County-Others-FL | Listed | 0.25 NE | N/A |
| 519 Maps: 1, 3 | 05583-03-BRO City of Hallandale Beach - Public Works | 630 NW 2ND ST Hallandale Beach | County-UST-FL | Listed | 0.25 NE | N/A |
| 519 Maps: 1, 3 | 05583-02-BRO City of Hallandale Beach - Public Works | 630 NW 2ND ST Hallandale Beach | County-UST-FL | Listed | 0.25 NE | N/A |
| 519 Maps: 1, 3 | 05583-01-BRO City of Hallandale Beach - Public Works | 630 NW 2ND ST Hallandale Beach | County-UST-FL | Listed | 0.25 NE | N/A |



| MAP ID | ID/SITE NAME | ADDRESS | DATABASE | STATUS | DISTANCE (MILES) | ELEV DIFF (FEET) |
|----------------------|---|---|-------------------|-------------|---------------------|------------------------|
| 519 Maps: 1, 3 | 05583-04-BRO City of Hallandale Beach - Public Works | 630 NW 2ND ST Hallandale Beach | County-UST-FL | Listed | 0.25 NE | N/A |
| 519 Maps: 1, 3 | 8622375 HALLANDALE CITY - PUBLIC WORKS GARAGE | 630 NW 2ND ST HALLANDALE | ENF-Tanks-FL | Listed | 0.25 NE | N/A |
| 519 Maps: 1, 3 | 8622375 Hallandale City - Public Works Garage | 630 NW 2ND ST HALLANDALE | Hist-ENF-Tanks-FL | Listed | 0.25 NE | N/A |
| 519 Maps: 1, 3 | 95652 CITY OF HALLANDALE BEACH | 630 NW 2ND STREET HALLANDALE BEACH | Hist-SWF-FL | INACTIVE(I) | 0.25 NE | N/A |
| 519 Maps: 1, 3 | FLR000036244 Hallandale, City Of | 630 NW 2nd St Hallandale Beach | HWM-FL | Listed | 0.25 NE | N/A |
| 519 Maps: 1, 3 | FLR000036244 HALLANDALE, CITY OF | 630 NW 2ND ST HALLANDALE BEACH | RCRA-CESQG-US | Listed | 0.25 NE | N/A |
| 519 Maps: 1, 3 | FLT970058954 HALLANDALE WATER PRODUCTION DEPT | 630 NW 2ND ST HALLANDALE BEACH | RCRA-CESQG-US | Listed | 0.25 NE | N/A |
| 519 Maps: 1, 3 | 95652 CITY OF HALLANDALE BEACH | 630 NW 2ND STREET HALLANDALE | SWF-FL | Listed | 0.25 NE | N/A |
| 519 Maps: 1, 3 | 8622375 HALLANDALE CITY - PUBLIC WORKS GARAGE | 630 NW 2ND ST HALLANDALE | UST2-FL | Listed | 0.25 NE | N/A |
| 519 Maps: 1, 3 | 8622375 HALLANDALE CITY - PUBLIC WORKS GARAGE | 630 NW 2ND ST HALLANDALE | UST-FL | Listed | 0.25 NE | N/A |
| 519 Maps: 1, 3 | 00095652 CITY OF HALLANDALE BEACH | 630 NW 2ND STREET HALLANDALE | WTC-FL | Listed | 0.25 NE | N/A |
| 520 Maps: 1, 3 | 97228 A & B TIRES SERVICE, INC. | 3675 PEMBROKE ROAD HOLLYWOOD | Hist-SWF-FL | INACTIVE(I) | 0.25 W | N/A |



| MAP ID | ID/SITE NAME | ADDRESS | DATABASE | STATUS | DISTANCE (MILES) | ELEV DIFF (FEET) |
|--------------------------------|---|---|-------------------|----------------------------|---------------------|------------------------|
| 520 Maps: 1, 3 | 97228 A & B TIRES SERVICE, INC. | 3675 PEMBROKE ROAD HOLLYWOOD | SWF-FL | Listed | 0.25 W | N/A |
| <u>A2</u> Maps: <u>6</u> | 68 PETROLEUM PRODUCTS CORP. | 14000 BLOCK PEMBROKE ROAD PEMBROKE PARK | NPL-R4-US | Currently on the Final NPL | 0.25 SW | N/A |
| 521 Maps: 1, 3 | 9201242 KING GAS | 2401 PEMBROKE RD HOLLYWOOD | Lust-Closed-FL | Closed | 0.26 E | N/A |
| 522 Maps: 1, 3 | 9804132 WESTWIND CONTRACTING INC | 3501 W HALLANDALE BEACH BLVD PEMBROKE PARK | ENF-Tanks-FL | Listed | 0.26 W | N/A |
| 523 Maps: 1, 3 | 8502110 SUNSHINE #66 | 3700 HALLANDALE BEACH BLVD PEMBROKE PARK | CF-FL | Listed | 0.27 W | N/A |
| 523 Maps: 1, 3 | 8502110 SUNSHINE #66 | 3700 HALLANDALE BEACH BLVD PEMBROKE PARK | ENF-Tanks-FL | Listed | 0.27 W | N/A |
| 523 Maps: 1, 3 | 8502110 Sunshine #66 | 3700 HALLANDALE BEACH BLVD PEMBROKE PARK | Hist-ENF-Tanks-FL | Listed | 0.27 W | N/A |
| 523 Maps: 1, 3 | 8502110 SUNSHINE #66 | 3700 HALLANDALE BEACH BLVD PEMBROKE PARK | Lust-Open-FL | Open | 0.27 W | N/A |
| 524 Maps: 1, 3 | 8841442 MAY PLUMBING CO | 1251 S PARK RD HOLLYWOOD | Lust-Closed-FL | Closed | 0.27 NW | N/A |
| 525 Maps: 1, 3 | 8627690 HALLANDALE CITY WATER PLT | 215 NW 6TH AVE HALLANDALE | ENF-Tanks-FL | Listed | 0.29 NE | N/A |
| 526 Maps: 1, 3 | 9802437 SPRINT COMM CO LP-PEMBROKE PK CABLE HEAD | 3924 PEMBROKE RD PEMBROKE PARK | ENF-Tanks-FL | Listed | 0.3 W | N/A |
| 527 Maps: 1, 3 | 96241 CLIFFORD HARVEY | 2414 WILEY COURT HOLLYWOOD | Hist-SWF-FL | REGISTERED(R) | 0.3 NE | N/A |
| 527 Maps: 1, 3 | 96241 CLIFFORD HARVEY | 2414 WILEY COURT HOLLYWOOD | SWF-FL | Listed | 0.3 NE | N/A |



| MAP ID | ID/SITE NAME | ADDRESS | DATABASE | STATUS | DISTANCE (MILES) | ELEV DIFF (FEET) |
|----------------------|---|---|-------------------|--------------------------------|---------------------|------------------------|
| 527 Maps: 1, 3 | 00096241 CLIFFORD HARVEY | 2414 WILEY COURT HOLLYWOOD | WTC-FL | Listed | 0.3 NE | N/A |
| 528 Maps: 1, 3 | 98981 FDOT SHERIDAN STREET PARK AND RIDE | 2900 SHERIDAN STREET Hollywood | Hist-SWF-FL | INACTIVE(I) | 0.3 N | N/A |
| 528 Maps: 1, 3 | 98981 FDOT SHERIDAN STREET PARK AND RIDE | 2900 SHERIDAN STREET Hollywood | SWF-FL | Inactive | 0.3 N | N/A |
| 529 Maps: 1, 3 | 8841698 FRIENDLY GARAGE | 2311 PEMBROKE RD HOLLYWOOD | Lust-Closed-FL | Closed | 0.32 E | N/A |
| 530 Maps: 1, 3 | 9047347 BROWARD CNTY SCHOOL BD- HALLANDALE E S | 120 SW 4TH AVE HALLANDALE | Lust-Other-FL | Listed | 0.33 E | N/A |
| 531 Maps: 1, 3 | 99360 WASHINGTON STREET DUMP | EAST OF 35 AVE AT WASHINGTON STREET HOLLYWOOD | Hist-SWF-FL | NFA,NO FURTHER ACTION(F) | 0.34 S | N/A |
| 531 Maps: 1, 3 | 99360 WASHINGTON STREET DUMP | EAST OF 35 AVE AT WASHINGTON STREET HOLLYWOOD | SWF-FL | Nfa,No Further Action | 0.34 S | N/A |
| 532 Maps: 1, 3 | 9500041 INTERNATIONAL PRINTING | 3799 W HALLANDALE BCH BLVD PEMBROKE PARK | ENF-Tanks-FL | Listed | 0.35 W | N/A |
| 532 Maps: 1, 3 | 9500041 International Printing | 3799 W HALLANDALE BCH BLVD PEMBROKE PARK | Hist-ENF-Tanks-FL | Listed | 0.35 W | N/A |
| 533 Maps: 1, 3 | 24 STEVE'S TRANSMISSIONS OF HOLLYWOOD, INC | 3803 WEST HALLANDALE BEACH BOULEVARD HOLLYWOOD | Controls-FL | Listed | 0.36 W | N/A |
| 533 Maps: 1, 3 | 9802887 STEVE'S TRANSMISSIONS OF HOLLYWOOD, INC | 3803 WEST HALLANDALE BEACH BOULEVARD HOLLYWOOD | HIST-ICR-FL | Listed | 0.36 W | N/A |



| MAP ID | ID/SITE NAME | ADDRESS | DATABASE | STATUS | DISTANCE (MILES) | ELEV DIFF (FEET) |
|----------------------|---|--|-------------------|---|---------------------|------------------------|
| 533 Maps: 1, 3 | 9802887 HOLLY HILL TRANSMISSIONS | 3803 W HALLANDALE BEACH BLVD HOLLYWOOD | Lust-Other-FL | Listed | 0.36 W | N/A |
| 534 Maps: 1, 3 | 8502480 WILSON TRUCKING CORP | 3811 PEMBROKE RD HOLLYWOOD | ENF-Tanks-FL | Listed | 0.39 W | N/A |
| 534 Maps: 1, 3 | 8502480 Wilson Trucking Corp | 3811 PEMBROKE RD HOLLYWOOD | Hist-ENF-Tanks-FL | Listed | 0.39 W | N/A |
| 535 Maps: 1, 3 | 99353 HALLANDALE BEACH DUMP | 700 NW 7 STREET HALLANDALE BEACH | Hist-SWF-FL | NFA,NO FURTHER ACTION(F) | 0.41 SE | N/A |
| 535 Maps: 1, 3 | 99353 HALLANDALE BEACH DUMP | 700 NW 7 STREET HALLANDALE BEACH | SWF-FL | Nfa,No Further Action | 0.41 SE | N/A |
| 536 Maps: 1, 3 | 57134 CITY OF NORTH MIAMI BEACH OJUS LF | 20735 NE 16TH AVE @NE 214TH ST N MIAMI BEACH | Hist-SWF-FL | CLOSED, WITH GW MONITORING(K) | 0.44 SW | N/A |
| 536 Maps: 1, 3 | 57134 CITY OF NORTH MIAMI BEACH OJUS LF | 20735 NE 16TH AVE @NE 214TH ST N MIAMI BEACH | SWF-FL | Closed, With Gw Monitoring | 0.44 SW | N/A |
| 537 Maps: 1, 3 | 9809471 RACETRAC #102 | 3996 PEMBROKE RD PEMBROKE PARK | ENF-Tanks-FL | Listed | 0.44 W | N/A |
| 537 Maps: 1, 3 | 9809471 RACETRAC #102 | 3996 PEMBROKE RD PEMBROKE PARK | Lust-Closed-FL | Closed | 0.44 W | N/A |
| 538 Maps: 1, 3 | 8502641 CHEVRON- MASTERGAS | 2730 SHERIDAN ST HOLLYWOOD | ENF-Tanks-FL | Listed | 0.45 NE | N/A |
| 538 Maps: 1, 3 | 8502641 Genesis Business Usa Llc Dba Chevron | 2730 SHERIDAN ST HOLLYWOOD | Hist-ENF-Tanks-FL | Listed | 0.45 NE | N/A |
| 538 Maps: 1, 3 | 8502641 CHEVRON- MASTERGAS | 2730 SHERIDAN ST HOLLYWOOD | Lust-Closed-FL | Closed | 0.45 NE | N/A |
| 539 Maps: 1, 3 | 8622330 CEMEX - HOLLYWOOD READY-MIX | 3080 SHERIDAN ST HOLLYWOOD | ENF-Tanks-FL | Listed | 0.45 N | N/A |



| MAP ID | ID/SITE NAME | ADDRESS | DATABASE | STATUS | DISTANCE (MILES) | ELEV DIFF (FEET) |
|----------------------|---|---|-------------------------|--------|---------------------|------------------------|
| 539 Maps: 1, 3 | 8622330 Cemex - Hollywood Ready-Mix | 3080 SHERIDAN ST HOLLYWOOD | Hist-ENF-Tanks-FL | Listed | 0.45 N | N/A |
| 539 Maps: 1, 3 | 8622330 CEMEX - HOLLYWOOD READY-MIX | 3080 SHERIDAN ST HOLLYWOOD | Lust-Closed-FL | Closed | 0.45 N | N/A |
| 540 Maps: 1, 3 | 9300360 MEMORIAL REGIONAL HOSPITAL SOUTH | 3600 WASHINGTON ST HOLLYWOOD | ENF-Tanks-FL | Listed | 0.46 NW | N/A |
| 541 Maps: 1, 3 | 8731972 CIRCLE K #8526 | 3990 W HALLANDALE BCH BLVD PEMBROKE PARK | CF-FL | Listed | 0.46 W | N/A |
| 541 Maps: 1, 3 | 8840242 K-FOOD MART | 3990 W HALLANDALE BCH BLVD PEMBROKE PARK | ENF-Tanks-FL | Listed | 0.46 W | N/A |
| 541 Maps: 1, 3 | 8840242 K-Food Mart | 3990 W HALLANDALE BCH BLVD PEMBROKE PARK | Hist-ENF-Tanks-FL | Listed | 0.46 W | N/A |
| 541 Maps: 1, 3 | 8731972 CIRCLE K #8526 | 3990 W HALLANDALE BCH BLVD PEMBROKE PARK | Lust-Open-FL | Open | 0.46 W | N/A |
| 542 Maps: 1, 3 | 8501783 SHELL-LUCYS | 2851 SHERIDAN ST HOLLYWOOD | Lust-Closed-FL | Closed | 0.46 N | N/A |
| 543 Maps: 1, 3 | 8627708 SHELL-FIRST COAST ENERGY #1819 | 2600 N 29TH AVE HOLLYWOOD | ENF-Tanks-FL | Listed | 0.46 N | N/A |
| 543 Maps: 1, 3 | 8627708 Shell-First Coast Energy #1819 | 2600 N 29TH AVE HOLLYWOOD | Hist-ENF-Tanks-FL | Listed | 0.46 N | N/A |
| 543 Maps: 1, 3 | 8627708 SHELL-FIRST COAST ENERGY #1819 | 2600 N 29TH AVE HOLLYWOOD | Lust-Closed-FL | Closed | 0.46 N | N/A |
| 544 Maps: 1, 3 | FLD981477946 OJUS LANDFILL | 20735 NE 16TH AVE. MIAMI | CERCLIS-Archived- US | Listed | 0.47 SW | N/A |



| MAP ID | ID/SITE NAME | ADDRESS | DATABASE | STATUS | DISTANCE (MILES) | ELEV DIFF (FEET) |
|----------------------|---|---|-------------------|--------------------------|---------------------|------------------------|
| 545 Maps: 1, 3 | 98082 LINCOLN PARK DEBRIS STAGING AREA | LINCOLN STREET & N. 24TH AVENUE HOLLYWOOD | Hist-SWF-FL | INACTIVE(I) | 0.47 NE | N/A |
| 545 Maps: 1, 3 | 98082 LINCOLN PARK DEBRIS STAGING AREA | LINCOLN STREET & N. 24TH AVENUE HOLLYWOOD | SWF-FL | Nfa,No Further Action | 0.47 NE | N/A |
| 546 Maps: 1, 3 | 8502129 EXXON #5355- STEVES | 2801 SHERIDAN ST HOLLYWOOD | Lust-Closed-FL | Closed | 0.47 N | N/A |
| 547 Maps: 1, 3 | 8502135 FL DEPT OF TRANSPORTATIO N | 2729 SHERIDAN ST HOLLYWOOD | CF-FL | Listed | 0.49 NE | N/A |
| 547 Maps: 1, 3 | 8502135 FL DEPT OF TRANSPORTATIO N | 2729 SHERIDAN ST HOLLYWOOD | Lust-Closed-FL | Closed | 0.49 NE | N/A |
| 548 Maps: 1, 3 | 95834 FLORIDA DEPT. OF TRANSPORTATIO N | 1773 NE 205TH STREET MIAMI | Hist-SWF-FL | REGISTERED(R) | 0.5 S | N/A |
| 548 Maps: 1, 3 | 8732314 GORY ROOF TILE | 1773 NE 205TH ST NORTH MIAMI BEACH | Lust-Closed-FL | Closed | 0.5 S | N/A |
| 548 Maps: 1, 3 | 95834 FLORIDA DEPT. OF TRANSPORTATIO N | 1773 NE 205TH STREET MIAMI | SWF-FL | Listed | 0.5 S | N/A |
| 548 Maps: 1, 3 | 00095834 FLORIDA DEPT. OF TRANSPORTATIO N | 1773 NE 205TH STREET MIAMI | WTC-FL | Listed | 0.5 S | N/A |
| 549 Maps: 1, 3 | 8625860 MEMORIAL REGIONAL-S BROWARD HOSPITAL DIST | 3501 JOHNSON ST HOLLYWOOD | ENF-Tanks-FL | Listed | 0.5 N | N/A |
| 549 Maps: 1, 3 | 8625860 Memorial Regional- S Broward Hospital Dist | 3501 JOHNSON ST HOLLYWOOD | Hist-ENF-Tanks-FL | Listed | 0.5 N | N/A |



| MAP ID | ID/SITE NAME | ADDRESS | DATABASE | STATUS | DISTANCE (MILES) | ELEV DIFF (FEET) |
|----------------------|---|--|-------------------|--------|---------------------|------------------------|
| 550 Maps: 1, 3 | 9812154 JOE DIMAGGIO CHILDRENS HOSPITAL | 1005 N 35TH AVE HOLLYWOOD | ENF-Tanks-FL | Listed | 0.51 N | N/A |
| 551 Maps: 1, 3 | 8732763 BROWARD SHERIFFS OFFICE FIRE RESCUE STA #27 | 2610 SW 40TH AVE WEST PARK | ENF-Tanks-FL | Listed | 0.52 W | N/A |
| 551 Maps: 1, 3 | 8732763 Broward Sheriffs Office Fire Rescue Sta #27 | 2610 SW 40TH AVE WEST PARK | Hist-ENF-Tanks-FL | Listed | 0.52 W | N/A |
| 552 Maps: 1, 3 | 8733233 FIRESTONE #1826- 004340 | 106 N DIXIE HWY HOLLYWOOD | ENF-Tanks-FL | Listed | 0.58 E | N/A |
| 553 Maps: 1, 3 | 8622161 FL DEPT OF TRANSPORTATIO N-N DADE MAINT | 1773 NE 205TH TERRACE NORTH MIAMI BEACH | ENF-Tanks-FL | Listed | 0.59 SW | N/A |
| 553 Maps: 1, 3 | 8622161 FI Dept Of Transportation-N Dade Maint | 1773 NE 205TH TERRACE NORTH MIAMI BEACH | Hist-ENF-Tanks-FL | Listed | 0.59 SW | N/A |
| 554 Maps: 1, 3 | 9701011 MEMORIAL MEDICAL OFFICE CTR | 1150 N 35TH AVE HOLLYWOOD | ENF-Tanks-FL | Listed | 0.6 N | N/A |
| 555 Maps: 1, 3 | 9803973 CUMBERLAND FARMS #1412 | 2526 SHERIDAN ST HOLLYWOOD | ENF-Tanks-FL | Listed | 0.6 NE | N/A |
| 555 Maps: 1, 3 | 9803973 Cumberland Farms #1412 | 2526 SHERIDAN ST HOLLYWOOD | Hist-ENF-Tanks-FL | Listed | 0.6 NE | N/A |
| 556 Maps: 1, 3 | 9810984 FIVE STAR PREMIER RESIDENCES OF HOLLYWOOD | 2480 NORTH PARK RD HOLLYWOOD | ENF-Tanks-FL | Listed | 0.62 NW | N/A |
| 557 Maps: 1, 3 | 9807841 BP-SHERIDAN #605 | 2547 SHERIDAN ST HOLLYWOOD | ENF-Tanks-FL | Listed | 0.63 NE | N/A |
| 557 Maps: 1, 3 | 9807841 Bp-Sheridan #605 | 2547 SHERIDAN ST HOLLYWOOD | Hist-ENF-Tanks-FL | Listed | 0.63 NE | N/A |



| MAP ID | ID/SITE NAME | ADDRESS | DATABASE | STATUS | DISTANCE (MILES) | ELEV DIFF (FEET) |
|--------------------------------|--|--|-------------------|--------|---------------------|------------------------|
| 558 Maps: 1, 3 | 8505000 7 ELEVEN STORE #34367 | 1550 IVES DAIRY RD NORTH MIAMI BEACH | ENF-Tanks-FL | Listed | 0.64 SW | N/A |
| 558 Maps: 1, 3 | 8505000 7 Eleven Store #34367 | 1550 IVES DAIRY RD NORTH MIAMI BEACH | Hist-ENF-Tanks-FL | Listed | 0.64 SW | N/A |
| 559 Maps: 1, 3 | 9700600 HOLLYWOOD HILLS NURSING HOME | 1200 N 35TH AVE HOLLYWOOD | ENF-Tanks-FL | Listed | 0.65 N | N/A |
| <u>A3</u> Maps: <u>6</u> | 237 Hollywood Incinerator Ash Dump (HIAD) | Not Reported by Agency | Brownfield-FL | Listed | 0.66 W | N/A |
| 560 Maps: 1, 3 | 9808107 GARIC AUTOBODY CO | 513 N DIXIE HWY HALLANDALE | ENF-Tanks-FL | Listed | 0.66 SE | N/A |
| 560 Maps: 1, 3 | 9808107 Garic Autobody Co | 513 N DIXIE HWY HALLANDALE | Hist-ENF-Tanks-FL | Listed | 0.66 SE | N/A |
| 561 Maps: 1, 3 | 8502132 HOLLYWOOD SHELL | 4550 HOLLYWOOD BLVD HOLLYWOOD | ENF-Tanks-FL | Listed | 0.7 W | N/A |
| 561 Maps: 1, 3 | 8502132 Hollywood Shell | 4550 HOLLYWOOD BLVD HOLLYWOOD | Hist-ENF-Tanks-FL | Listed | 0.7 W | N/A |
| 562 Maps: 1, 3 | 8502749 BP HALLENDALE #588 | 200 E PEMBROKE RD HALLANDALE | ENF-Tanks-FL | Listed | 0.71 E | N/A |
| 562 Maps: 1, 3 | 8502749 Bp Hallendale #588 | 200 E PEMBROKE RD HALLANDALE | Hist-ENF-Tanks-FL | Listed | 0.71 E | N/A |
| 563 Maps: 1, 3 | 9201066 AMERICAN WHIRLPOOL PRODUCTS | 3050 N 29TH COURT HOLLYWOOD | ENF-Tanks-FL | Listed | 0.71 N | N/A |
| 564 Maps: 1, 3 | 9806980 Master Craft Automotive | 800 N DIXIE HWY HOLLYWOOD | Hist-ENF-Tanks-FL | Listed | 0.73 NE | N/A |
| 565 Maps: 1, 3 | 9810993 LOCAL 10-WPLG TV | 3401 W HALLANDALE BEACH BLVD PEMBROKE PINES | ENF-Tanks-FL | Listed | 0.73 W | N/A |



| MAP ID | ID/SITE NAME | ADDRESS | DATABASE | STATUS | DISTANCE (MILES) | ELEV DIFF (FEET) |
|----------------------|--|------------------------------------|-------------------|--------|---------------------|------------------------|
| 566 Maps: 1, 3 | 9806529 HILLCREST HEALTH CARE & REHAB CTR | 4200 WASHINGTON ST HOLLYWOOD | ENF-Tanks-FL | Listed | 0.75 SW | N/A |
| 567 Maps: 1, 3 | 8625855 UNITED PARCEL SERVICE | 3101 N 29TH AVE HOLLYWOOD | ENF-Tanks-FL | Listed | 0.77 N | N/A |
| 567 Maps: 1, 3 | 8625855 United Parcel Service | 3101 N 29TH AVE HOLLYWOOD | Hist-ENF-Tanks-FL | Listed | 0.77 N | N/A |
| 568 Maps: 1, 3 | 9806982 ROOFS BY CHERRY | 3901 SW 40TH AVE HOLLYWOOD | ENF-Tanks-FL | Listed | 0.78 SW | N/A |
| 568 Maps: 1, 3 | 9806982 Roofs By Cherry | 3901 SW 40TH AVE HOLLYWOOD | Hist-ENF-Tanks-FL | Listed | 0.78 SW | N/A |
| 569 Maps: 1, 3 | 8501904 7-ELEVEN FOOD STORE #34836 | 3451 SHERIDAN ST HOLLYWOOD | ENF-Tanks-FL | Listed | 0.79 NW | N/A |
| 569 Maps: 1, 3 | 8501904 7-Eleven Food Store #34836 | 3451 SHERIDAN ST HOLLYWOOD | Hist-ENF-Tanks-FL | Listed | 0.79 NW | N/A |
| 570 Maps: 1, 3 | 8627593 CVS REGIONAL OFFICE #64 | 3300 N 28TH TER HOLLYWOOD | ENF-Tanks-FL | Listed | 0.8 N | N/A |
| 570 Maps: 1, 3 | 8627593 Cvs Regional Office #64 | 3300 N 28TH TER HOLLYWOOD | Hist-ENF-Tanks-FL | Listed | 0.8 N | N/A |
| 571 Maps: 1, 3 | 9501891 3250 BLDG CORP | 3250 N 29TH AVE HOLLYWOOD | ENF-Tanks-FL | Listed | 0.8 N | N/A |
| 571 Maps: 1, 3 | 9501891 3250 Bldg Corp | 3250 N 29TH AVE HOLLYWOOD | Hist-ENF-Tanks-FL | Listed | 0.8 N | N/A |
| 572 Maps: 1, 3 | 8841545 BROWARD CNTY- TOPEEKEEGEE YUGNEE PARK | 3300 N PARK RD HOLLYWOOD | ENF-Tanks-FL | Listed | 0.84 NW | N/A |
| 572 Maps: 1, 3 | 8841545 Broward Cnty- Topeekeegee Yugnee Park | 3300 N PARK RD HOLLYWOOD | Hist-ENF-Tanks-FL | Listed | 0.84 NW | N/A |



| MAP ID | ID/SITE NAME | ADDRESS | DATABASE | STATUS | DISTANCE (MILES) | ELEV DIFF (FEET) |
|--------------------------------|---|-------------------------------------|-------------------|--------|---------------------|------------------------|
| 573 Maps: 1, 3 | 8502856 BUONO EXPRESS OF USA | 4090 SW 40TH AVE PEMBROKE PARK | ENF-Tanks-FL | Listed | 0.86 SW | N/A |
| 574 Maps: 1, 3 | 9700074 HILLCREST APTS | 901 HILLCREST DR HOLLYWOOD | ENF-Tanks-FL | Listed | 0.86 SW | N/A |
| 574 Maps: 1, 3 | 9700074 Hillcrest Apts | 901 HILLCREST DR HOLLYWOOD | Hist-ENF-Tanks-FL | Listed | 0.86 SW | N/A |
| 575 Maps: 1, 3 | 9812107 HILLCREST EAST NO. 20 | 919 HILLCREST DR HOLLYWOOD | ENF-Tanks-FL | Listed | 0.86 SW | N/A |
| 576 Maps: 1, 3 | 8501864 GULFSTREAM GARAGE | 1190 N DIXIE HWY HOLLYWOOD | ENF-Tanks-FL | Listed | 0.87 NE | N/A |
| 576 Maps: 1, 3 | 8501864 Gulfstream Garage | 1190 N DIXIE HWY HOLLYWOOD | Hist-ENF-Tanks-FL | Listed | 0.87 NE | N/A |
| 577 Maps: 1, 3 | 8503567 7-ELEVEN FOOD STORE #24640-34 | 1000 NE 215TH ST MIAMI | ENF-Tanks-FL | Listed | 0.87 SW | N/A |
| 577 Maps: 1, 3 | 8503567 7-Eleven Food Store #24640-34 | 1000 NE 215TH ST MIAMI | Hist-ENF-Tanks-FL | Listed | 0.87 SW | N/A |
| 578 Maps: 1, 3 | 9813634 ICON OFFICE BUILDING LLC | 1847 TYLER ST HOLLYWOOD | ENF-Tanks-FL | Listed | 0.89 E | N/A |
| 579 Maps: 1, 3 | 9807633 SUBWAY/SVC- FORMER | 1830 S YOUNG CIRCLE HOLLYWOOD | ENF-Tanks-FL | Listed | 0.9 E | N/A |
| 579 Maps: 1, 3 | 9807633 Subway/Svc-Former | 1830 S YOUNG CIRCLE HOLLYWOOD | Hist-ENF-Tanks-FL | Listed | 0.9 E | N/A |
| <u>A4</u> Maps: <u>6</u> | 236 Harbour Cove Brownfield Area | Not Reported by Agency | Brownfield-FL | Listed | 0.91 SE | N/A |
| 580 Maps: 1, 3 | 9400330 KINDRED HOSPITAL | 1859 VAN BUREN ST HOLLYWOOD | ENF-Tanks-FL | Listed | 0.92 E | N/A |



| MAP ID | ID/SITE NAME | ADDRESS | DATABASE | STATUS | DISTANCE (MILES) | ELEV DIFF (FEET) |
|----------------------|--|------------------------------------|-------------------|--------|---------------------|------------------------|
| 580 Maps: 1, 3 | 9400330 Kindred Hospital | 1859 VAN BUREN ST HOLLYWOOD | Hist-ENF-Tanks-FL | Listed | 0.92 E | N/A |
| 581 Maps: 1, 3 | 9813381 RADIUS PROJECT MASTER ASSOC INC | 1830 RADIUS DR HOLLYWOOD | ENF-Tanks-FL | Listed | 0.96 E | N/A |
| 582 Maps: 1, 3 | 8502180 MOBIL- HALLANDALE BCH | 26 S FEDERAL HWY HALLANDALE | ENF-Tanks-FL | Listed | 0.96 E | N/A |
| 582 Maps: 1, 3 | 8502180 Mobil-Hallandale Bch | 26 S FEDERAL HWY HALLANDALE | Hist-ENF-Tanks-FL | Listed | 0.96 E | N/A |
| 583 Maps: 1, 3 | 9047141 KELLEY CHEVROLET | 601 N FEDERAL HWY HALLANDALE | ENF-Tanks-FL | Listed | 0.96 E | N/A |
| 584 Maps: 1, 3 | 9806770 Angies Grove | 1328 S FEDERAL HWY HOLLYWOOD | Hist-ENF-Tanks-FL | Listed | 0.97 E | N/A |
| 585 Maps: 1, 3 | 8838120 MARDI GRAS RACETRACK & GAMING CENTER | 831 N FEDERAL HWY HALLANDALE | ENF-Tanks-FL | Listed | 0.98 E | N/A |
| 586 Maps: 1, 3 | 9811417 HALLANDALE CITY- CITY HALL MUNICIPAL BLDG | 400 S FEDERAL HWY HALLANDALE | ENF-Tanks-FL | Listed | 0.99 E | N/A |
| 587 Maps: 1, 3 | 8502228 AHMED CHEVRON #0202671 | 1625 S FEDERAL HWY HOLLYWOOD | ENF-Tanks-FL | Listed | 0.99 E | N/A |
| 587 Maps: 1, 3 | 8502228 Ahmed Chevron #0202671 | 1625 S FEDERAL HWY HOLLYWOOD | Hist-ENF-Tanks-FL | Listed | 0.99 E | N/A |
| 588 Maps: 1, 3 | 8502064 SUNSHINE #372 | 15 N FEDERAL HWY HALLANDALE | ENF-Tanks-FL | Listed | 0.99 E | N/A |
| 588 Maps: 1, 3 | 8502064 Sunshine #372 | 15 N FEDERAL HWY HALLANDALE | Hist-ENF-Tanks-FL | Listed | 0.99 E | N/A |
| 589 Maps: 1, 3 | 8502750 ACTUAL GAS STATION & AUTO REPAIRS | 126 N FEDERAL HWY HALLANDALE | ENF-Tanks-FL | Listed | 1 E | N/A |



| MAP ID | ID/SITE NAME | ADDRESS | DATABASE | STATUS | DISTANCE (MILES) | ELEV DIFF (FEET) |
|--------------------------------|--|------------------------------------|-------------------|--------|---------------------|------------------------|
| 589 Maps: 1, 3 | 8502750 Tel-Aviv Holding Inc | 126 N FEDERAL HWY HALLANDALE | Hist-ENF-Tanks-FL | Listed | 1 E | N/A |
| <u>A5</u> Maps: <u>6</u> | 22 OJUS DUMP / CITY OF MIAMI BEACH | Not Reported by Agency | MiamiDadeLF-FL | Listed | 1.74 S | N/A |
| <u>A6</u> Maps: <u>6</u> | 234 Liberia / Oakwood Hills Area | Not Reported by Agency | Brownfield-FL | Listed | 2.41 N | N/A |
| <u>A7</u> Maps: | 235 Dania Beach Brownfeld Area | Not Reported by Agency | Brownfield-FL | Listed | 2.56 N | N/A |
| <u>A8</u> Maps: <u>6</u> | 259 Ojus | Not Reported by Agency | Brownfield-FL | Listed | 2.74 S | N/A |



POTENTIAL AREAS OF CONCERN/CONTAMINATION SUMMARY

| DATABASE SEARCHED | SUBJECT SITE WITHIN POTENTIAL AREA OF CONCERN | AREAS FOUND WITHIN 1- MILE RADIUS |
|-------------------|---|--------------------------------------|
| Brownfield-FL | No | 5 |
| HillsboroughLF-FL | No | 0 |
| NPL-R4-US | No | 1 |
| MiamiDadeLF-FL | No | 1 |
| GWC-FL | No | 1 |

DATABASE OCCURRENCE SUMMARY

| HIGH RISK* OCCURRENCES IDENTIFIED IN REQUESTED SEARCH RADIUS | | | | |
|--|---------------------------|--------------------------------|--|--|
| DATABASE SEARCHED | DISTANCE SEARCHED (MILES) | HIGH RISK OCCURRENCES FOUND | | |
| CERCLIS-US | 0.5 | 0 | | |
| CF-FL | 0.5 | 21 | | |
| Lust-Open-FL | 0.5 | 14 | | |
| NPL-US | 1 | 0 | | |
| Proposed-NPL-US | 1 | 0 | | |
| SAA-Agreements-US | 1 | 0 | | |
| SFA-FL | 0.5 | 0 | | |
| Tribal-LUST-Open-Reg4 | 0.5 | 0 | | |
| VCP-Open-FL | 0.5 | 0 | | |

^{*} For the purposes of this report, "high risk" occurrences are those that have known contamination and have not received a "case closed" or "no further action" status from the agency that maintains the records.

| ASTM/AAI STANDARD RECORD SOURCES SUMMARY | | | | | | |
|---|---|-------------------------|----------------|--|--|--|
| STANDARD ENVIRONMENTAL RECORD SOURCES | ASTM MIN. SEARCH DIST. / ERS SEARCH DIST. (MILES) | ERS DATABASE NAME | TOTAL LISTINGS | MAP ID #'S | | |
| Federal NPL site list | 1.0 / 1.0 | NPL-US | 0 | None Listed | | |
| | | Proposed-NPL-US | 0 | None Listed | | |
| Federal Delisted NPL site list | 0.5 / 1.0 | Delisted-NPL-US | 0 | None Listed | | |
| Federal CERCLIS list | 0.5 / 0.5 | CERCLIS-US | 0 | None Listed | | |
| Federal CERCLIS NFRAP site list | 0.5 / 0.5 | CERCLIS-Archived- US | 2 | <u>474, 544</u> | | |
| Federal RCRA CORRACTS facilities list | 1.0 / 1.0 | RCRA-COR-US | 0 | None Listed | | |
| Federal RCRA non-CORRACTS TSD facilities list | 0.5 / 0.5 | RCRA-TSD-US | 0 | None Listed | | |
| Federal RCRA generators list | Property and adjoining properties / | RCRA-CESQG-US | 42 | 311, 312, 313, 314, 315, 316, 317, 318, 319, | | |



| | 1 | | 1 | _ |
|-------------------------------------|-------------------------|---------------------------|-----|---|
| | 0.25 | | | <u>320</u> , <u>321</u> , <u>322</u> , |
| | | | | <u>323</u> , <u>324</u> , <u>325</u> , |
| | | | | 402, 402, 410, |
| | | | | <u>413</u> , <u>414</u> , <u>415</u> , |
| | | | | |
| | | | | <u>418, 418, 424,</u> |
| | | | | <u>439, 445, 447,</u> |
| | | | | <u>448</u> , <u>448</u> , <u>448</u> , |
| | | | | <u>461</u> , <u>463</u> , <u>464</u> , |
| | | | | <u>466, 479, 491,</u> |
| | | | | <u>494</u> , <u>495</u> , <u>501</u> , |
| | | | | 517, 519, 519 |
| | | RCRA-LQG-US | 1 | 472 |
| | | RCRA-NON-US | 36 | <u>326, 327, 328,</u> |
| | | 11010111011-00 | 30 | |
| | | | | <u>329, 330, 331,</u> |
| | | | | <u>332</u> , <u>333</u> , <u>334</u> , |
| | | | | <u>335</u> , <u>336</u> , <u>337</u> , |
| | | | | <u>338</u> , <u>339</u> , <u>340</u> , |
| | | | | <u>402</u> , <u>412</u> , <u>421</u> , |
| | | | | <u>423, 423, 427,</u> |
| | | | | <u>429</u> , <u>438</u> , <u>443</u> , |
| | | | | <u>445, 450, 450,</u> |
| | | | | 458, 463, 483, |
| | | | | 483, 484, 487, |
| | | | | 490, 492, 504 |
| | | RCRA-SQG-US | 4 | 341, 411, 441, |
| | | 11010100000 | | <u>341, 411, 441,</u> 492 |
| Federal Inst/Eng control registries | Property Only / 0.25 | Controls-RCRA-US | 0 | None Listed |
| | | Controls-US | 0 | None Listed |
| | | Hist-US-EC | 0 | None Listed |
| | | Hist-US-IC | 0 | None Listed |
| | | LIENS-US | 0 | None Listed |
| Federal ERNS list | Property | ERNS-US | 10 | <u>223</u> , <u>224</u> , <u>413</u> , |
| | Only / | | | <u>413, 417, 417,</u> |
| | 0.0625 | | | <u>427</u> , <u>428</u> , <u>433</u> , |
| | | | | 441 |
| State and Tribal-Equivalent NPL | 1.0 / 1.0 | Not Reported by Agency | 0 | None Listed |
| State and Tribal-Equivalent | 0.5 / 0.5 | CF-FL | 21 | <u>15</u> , <u>16</u> , <u>17</u> , <u>18</u> , |
| CERCLIS | | | | 19, 20, 21, 22, |
| | | | | <u>23, 24, 402,</u> |
| | | | | <u>421</u> , <u>436</u> , <u>441</u> , |
| | | | | |
| | | | | <u>450, 450, 475,</u> |
| | | | | 494, <u>523</u> , <u>541</u> , <u>547</u> |
| | | | | |
| | | Del-HWS-FI | Ω | None Listed |
| | | Del-HWS-FL HWS-FL | 0 1 | None Listed 450 |



| solid waste disposal sites | | | | |
|----------------------------------|----------------------|-----------------------------|----|---|
| Tona made diopodal dited | | Debris-US | 0 | None Listed |
| | | Hist-Dumps-US | 0 | None Listed |
| | | Hist-SWF-FL | 18 | 253, 254, 418, |
| | | | | <u>459</u> , <u>468</u> , <u>474</u> , |
| | | | | <u>474, 485, 507,</u> |
| | | | | <u>519</u> , <u>520</u> , <u>527</u> , |
| | | | | <u>528</u> , <u>531</u> , <u>535</u> , |
| | | | | <u>536</u> , <u>545</u> , <u>548</u> |
| | | SWF-FL | 19 | 342, 343, 418, |
| | | | | <u>459</u> , <u>468</u> , <u>474</u> , |
| | | | | <u>474</u> , <u>485</u> , <u>505</u> , |
| | | | | <u>507</u> , <u>519</u> , <u>520</u> , |
| | | | | <u>527</u> , <u>528</u> , <u>531</u> |
| | | | | <u>535</u> , <u>536</u> , <u>545</u> , |
| | | | | 548 |
| | | SWLF-US | 2 | 474, 507 |
| | | Tribal-ODI-US | 0 | None Listed |
| State and Tribal Leaking Storage | 0.5 / 0.5 | Lust-Closed-FL | 35 | 282, 283, 284 |
| Tank Lists | | | | <u>285, 286, 287</u> |
| | | | | <u>288, 289, 290</u> |
| | | | | <u>291, 292, 293</u> |
| | | | | <u>294</u> , <u>295</u> , <u>296</u> |
| | | | | <u>297, 298, 299</u> |
| | | | | <u>401</u> , <u>405</u> , <u>437</u> |
| | | | | <u>441</u> , <u>448</u> , <u>474</u> |
| | | | | <u>521, 524, 529</u> |
| | | | | <u>537</u> , <u>538</u> , <u>539</u> |
| | | | | 542, 543, 546 |
| | | | | 547, 548 |
| | | Lust-Open-FL | 14 | 300, 301, 302 |
| | | | | <u>303</u> , <u>304</u> , <u>305</u> |
| | | | | <u>306, 307, 421</u> |
| | | | | <u>436</u> , <u>441</u> , <u>494</u> |
| | | | | 523, 541 |
| | | Lust-Other-FL | 10 | <u>308, 309, 423</u> |
| | | | | 435, 464, 497 |
| | | | | <u>503</u> , <u>511</u> , <u>530</u> |
| | | | | 533 |
| | | Tribal-LUST-Closed- Reg4 | 0 | None Listed |
| | | Tribal-LUST-Open- Reg4 | 0 | None Listed |
| State and Tribal Registered | Property | AST2-FL | 15 | <u>1</u> , <u>2</u> , <u>3</u> , <u>4</u> , <u>5</u> , <u>6</u> , |
| Storago Tonk Lieto | and | | | 406, 413, 424 |
| Storage Tank Lists | adiaining | 1 | 1 | |
| Storage Fallk Lists | adjoining | | | 431, 434, 437. |
| Storage Parik Lists | properties / 0.25 | | | 431, 454, 457, 467, 472, 509 |



| 12, 13, 406, 413, 423, 424, 441, 434, 457, 467, 469, 472, 474, 500, 503, 509, 510 County-AST-FL | | | | |
|---|--|---------------|-----|--|
| 413, 423, 424, 441, 454, 457, 467, 469, 472, 474, 500, 503, 500, 510 County-AST-FL | | | | 12, 13, 406, |
| 441, 454, 457, 467, 469, 472, 474, 500, 503, 509, 510 County-AST-FL | | | | |
| County-AST-FL 58 28, 29, 30, 31, 32, 33, 34, 406, 406, 413, 413, 413, 413, 413, 413, 413, 413 | | | | |
| County-AST-FL 58 28. 29. 30. 31. 32. 33. 34. 406. 406. 413. 431. | | | | |
| County-AST-FL 58 28, 29, 30, 31, 32, 33, 34, 406, 406, 406, 413, 413, 413, 413, 413, 413, 413, 413 | | | | |
| County-AST-FL 58 28, 29, 30, 31, 32, 33, 34, 406, 406, 413, 413, 413, 413, 413, 413, 413, 413 | | | | <u>474, 500, 503,</u> |
| County-AST-FL 58 28, 29, 30, 31, 32, 33, 34, 406, 406, 413, 413, 413, 413, 413, 413, 413, 413 | | | | <u>509, 510</u> |
| 32, 33, 34, 406, 406, 413, 413, 413, 413, 413, 413, 413, 413 | | County-AST-FL | 58 | 28, 29, 30, 31, |
| 406, 406, 413, 413, 413, 413, 413, 413, 413, 413 | | | | |
| 413, 413, 413, 413, 413, 413, 413, 413, | | | | |
| 413, 413, 413, 413, 413, 413, 413, 413, | | | | |
| 413, 413, 413, 413, 413, 413, 413, 413, | | | | |
| 413, 413, 413, 413, 413, 413, 413, 413, | | | | <u>413</u> , <u>413</u> , <u>413</u> , |
| 413, 413, 413, 413, 413, 413, 413, 413, | | | | <u>413, 413, 413,</u> |
| 413, 413, 413, 413, 413, 413, 413, 413, | | | | |
| 413, 413, 413, 413, 413, 413, 413, 431, 431 | | | | |
| 413, 413, 413, 424, 431, 431, 431, 431, 431, 431, 431, 43 | | | | |
| 424, 431, 431, 431, 431, 431, 431, 431, 43 | | | | |
| 431, 431, 431, 431, 431, 431, 431, 431, | | | | |
| 431, 431, 431, 431, 431, 431, 431, 431, | | | | <u>424, 431, 431,</u> |
| 431, 431, 431, 431, 431, 431, 431, 431, | | | | 431, 431, 431, |
| 431, 431, 431, 431, 431, 431, 431, 431, | | | | |
| 431, 431, 431, 441, 454, 457, 467, 472, 476, 500, 500, 503, 509, 519 | | | | |
| A31, 441, 454, 457, 467, 472, 476, 500, 500, 500, 503, 509, 519 | | | | |
| 457, 467, 472, 476, 500, 500, 503, 509, 519 | | | | |
| 476, 500, 500, 503, 509, 519 | | | | |
| County-UST-FL 116 147, 148, 149, 150, 151, 152, 153, 154, 155, 156, 157, 158, 159, 160, 161, 161, 161, 162, 163, 163, 164, 165, 166, 166, 167, 168, 169, 169, 169, 169, 169, 169, 169, 169 | | | | |
| County-UST-FL 116 147, 148, 149, 150, 151, 152, 153, 154, 155, 155, 156, 157, 158, 159, 160, 161, 161, 161, 161, 162, 163, 163, 163, 163, 164, 165, 166, 166, 167, 168, 169, 169, 169, 169, 169, 169, 169, 169 | | | | <u>476, 500, 500,</u> |
| 150, 151, 152, 153, 154, 155, 155, 156, 157, 158, 159, 160, 161, 161, 161, 161, 161, 161, 162, 163, 163, 163, 164, 165, 166, 167, 168, 169, 169, 169, 169, 169, 169, 170, 171, 172, 172, 172, 173, 174, 175, 175, 176, 177, 178, 179, 180, 181, 182, 183, 184, 184, 184, 184, 184, 184, 185, 186, 187, 188, 189, 189, | | | | <u>503, 509, 519</u> |
| 150, 151, 152, 153, 154, 155, 155, 156, 157, 158, 159, 160, 161, 161, 161, 161, 161, 162, 163, 163, 163, 163, 164, 165, 166, 166, 167, 168, 169, 169, 169, 169, 169, 169, 169, 169 | | County-UST-FL | 116 | 147, 148, 149, |
| 153, 154, 155, 156, 157, 158, 159, 160, 161, 161, 161, 161, 161, 162, 163, 163, 163, 163, 164, 165, 166, 167, 168, 169, 169, 169, 169, 169, 169, 170, 171, 172, 172, 172, 173, 174, 175, 175, 176, 177, 178, 179, 180, 181, 182, 183, 184, 184, 184, 184, 184, 184, 184, 184 | | | | |
| 155, 156, 157, 158, 159, 160, 161, 161, 161, 161, 162, 163, 163, 163, 163, 164, 165, 166, 166, 167, 168, 169, 169, 169, 169, 169, 169, 170, 171, 172, 172, 172, 173, 174, 175, 175, 176, 177, 178, 179, 180, 181, 182, 183, 184, 184, 184, 184, 184, 184, 185, 186, 187, 188, 189, 189, | | | | |
| 158, 159, 160, 161, 161, 161, 161, 162, 163, 163, 163, 163, 164, 165, 166, 166, 167, 168, 169, 169, 169, 169, 169, 170, 171, 172, 172, 172, 173, 174, 175, 175, 175, 176, 177, 178, 179, 180, 181, 182, 183, 184, 184, 184, 184, 184, 184, 185, 186, 187, 188, 189, 189, | | | | |
| 161, 161, 161, 161, 161, 163, 163, 163, | | | | |
| 161, 162, 163, 163, 164, 165, 166, 166, 167, 168, 169, 169, 169, 169, 169, 170, 171, 172, 172, 172, 173, 174, 175, 175, 176, 177, 178, 179, 180, 181, 182, 184, 184, 184, 184, 184, 184, 184, 184 | | | | |
| 163, 163, 164, 165, 166, 166, 167, 168, 169, 169, 169, 169, 169, 169, 170, 171, 172, 172, 172, 173, 174, 175, 175, 176, 177, 178, 179, 180, 181, 182, 183, 184, 184, 184, 184, 184, 184, 185, 186, 187, 188, 189, 189, | | | | |
| 165, 166, 166, 167, 168, 169, 169, 169, 169, 169, 169, 170, 171, 172, 172, 173, 174, 175, 175, 176, 177, 178, 179, 180, 181, 182, 183, 184, 184, 184, 184, 185, 186, 187, 188, 189, 189, | | | | |
| 167, 168, 169, 169, 169, 169, 169, 170, 171, 172, 172, 172, 173, 174, 175, 175, 176, 177, 178, 179, 180, 181, 182, 183, 184, 184, 184, 184, 184, 185, 186, 187, 188, 189, 189, | | | | |
| 167, 168, 169, 169, 169, 169, 169, 170, 171, 172, 172, 172, 173, 174, 175, 175, 176, 177, 178, 179, 180, 181, 182, 183, 184, 184, 184, 184, 184, 185, 186, 187, 188, 189, 189, | | | | <u>165</u> , <u>166</u> , <u>166</u> , |
| 169, 169, 169, 170, 171, 172, 172, 173, 174, 175, 175, 176, 177, 178, 179, 180, 181, 182, 183, 184, 184, 184, 184, 185, 186, 187, 188, 189, 189, | | | | |
| 169, 169, 170, 171, 172, 172, 172, 173, 174, 175, 175, 176, 177, 178, 179, 180, 181, 182, 183, 184, 184, 184, 184, 185, 186, 187, 188, 188, 189, 189, | | | | |
| 171, 172, 172, 172, 173, 174, 175, 175, 176, 177, 178, 179, 180, 181, 182, 183, 184, 184, 184, 184, 185, 186, 187, 188, 188, 189, 189, | | | | |
| 172, 173, 174, 175, 175, 176, 177, 178, 179, 180, 181, 182, 183, 184, 184, 184, 185, 186, 187, 188, 188, 189, 189, | | | | |
| 175, 176, 177, 178, 179, 180, 181, 182, 183, 184, 184, 184, 184, 185, 186, 187, 188, 188, 189, 189, | | | | |
| 177, 178, 179, 180, 181, 182, 183, 184, 184, 184, 185, 186, 187, 188, 188, 189, 189, | | | | |
| 180, 181, 182, 183, 184, 184, 184, 184, 185, 186, 187, 188, 188, 189, 189, | | | | |
| 180, 181, 182, 183, 184, 184, 184, 184, 185, 186, 187, 188, 188, 189, 189, | | | | <u>177, 178, 179,</u> |
| 183, 184, 184, 184, 184, 185, 186, 187, 188, 188, 189, 189, | | | | <u>180, 181, 182,</u> |
| 184, 184, 185, 186, 187, 188, 188, 189, 189, | | | | |
| 186, 187, 188, 188, 189, 189, | | | | |
| <u>188, 189, 189,</u> | | | | |
| | | | | |
| <u>189, 190, 191,</u> | | | | |
| | | | | <u>189, 190, 191,</u> |



| | | | | <u>192, 193, 194,</u> |
|--|--|-----------------|----|---|
| | | | | <u>194, 195, 195,</u> |
| | | | | |
| | | | | <u>196, 197, 198,</u> |
| | | | | <u>199, 200, 200,</u> |
| | | | | <u>200, 200, 401,</u> |
| | | | | <u>401, 401, 401,</u> |
| | | | | <u>401</u> , <u>401</u> , <u>401</u> , |
| | | | | |
| | | | | <u>413, 413, 421,</u> |
| | | | | <u>421</u> , <u>421</u> , <u>421</u> , |
| | | | | <u>436</u> , <u>436</u> , <u>436</u> , |
| | | | | <u>436, 436, 436,</u> |
| | | | | <u>436, 437, 437,</u> |
| | | | | <u>437</u> , <u>437</u> , <u>444</u> , |
| | | | | $\frac{137}{470}$, $\frac{137}{474}$, $\frac{111}{474}$, |
| | | | | |
| | | | | <u>474, 474, 474,</u> |
| | | | | <u>474, 519, 519,</u> |
| | | | | <u>519</u> , <u>519</u> |
| | | FEMA-UST-US | 0 | None Listed |
| | | FFTANKS-FL | 0 | None Listed |
| | | Tribal-UST-Reg4 | 0 | None Listed |
| | | UST2-FL | 22 | <u>344, 345, 346,</u> |
| | | | | <u>347</u> , <u>348</u> , <u>349</u> , |
| | | | | <u>350</u> , <u>351</u> , <u>352</u> , |
| | | | | 353, 354, 355, |
| | | | | |
| | | | | <u>356, 357, 401,</u> |
| | | | | <u>413</u> , <u>421</u> , <u>436</u> , |
| | | | | <u>437, 470, 474,</u> |
| | | | | <u>519</u> |
| | | UST-FL | 62 | <u>358, 359, 360,</u> |
| | | | | <u>361</u> , <u>362</u> , <u>363</u> , |
| | | | | |
| | | | | <u>364, 365, 366,</u> |
| | | | | <u>367</u> , <u>368</u> , <u>369</u> , |
| | | | | <u>370, 371, 372,</u> |
| | | | | <u>373</u> , <u>374</u> , <u>375</u> , |
| | | | | <u>376, 377, 378,</u> |
| | | | | <u>379</u> , <u>380</u> , <u>381</u> , |
| | | | | <u>382</u> , <u>383</u> , <u>384</u> , |
| | | | | <u>385</u> , <u>386</u> , <u>387</u> , |
| | | | | |
| | | | | <u>388, 389, 390,</u> |
| | | | | <u>391, 392, 393,</u> |
| | | | | <u>394</u> , <u>401</u> , <u>403</u> , |
| | | | | <u>405</u> , <u>413</u> , <u>416</u> , |
| | | | | <u>421</u> , <u>423</u> , <u>430</u> , |
| | | | | <u>435</u> , <u>436</u> , <u>437</u> , |
| | | | | |
| | | | | <u>441, 444, 448,</u> |
| | | | | <u>463</u> , <u>470</u> , <u>474</u> , |
| | | | | <u>477, 493, 494,</u> |



| | | | | <u>497, 509, 510,</u> <u>511, 519</u> |
|--|------------------------|---------------|---|--|
| State and Tribal Inst/Eng Control Registries | Property Only / 0.5 | Controls-FL | 4 | <u>25, 26, 27, 533</u> |
| | | Hist-ICR-FL | 4 | 250, 251, 252, 533 |
| State and Tribal Voluntary Cleanup Sites | 0.5 / 0.5 | Tribal-VCP-US | 0 | None Listed |
| | | VCP-FL | 1 | <u>395</u> |
| | | VCP-Open-FL | 0 | None Listed |
| State and Tribal Brownfield Sites | 0.5 / 0.5 | BF-FL | 1 | <u>14</u> |
| | | BF-US | 0 | None Listed |
| | | Tribal-BF-US | 0 | None Listed |

| FEDERAL ASTM/AAI DATABASES | | | | | | | | |
|----------------------------|----------------------|-----------------|----------------|---------------|--------------|--------------|-------|--|
| DATABASE SEARCHED | DISTANCE SEARCHED | SUBJECT SITE | 0.125 MILES | 0.25 MILES | 0.5 MILES | 1.0 MILES | TOTAL | |
| BF-US | 0.5 | 0 | 0 | 0 | 0 | - | 0 | |
| CERCLIS-Archived-US | 0.5 | 0 | 1 | 0 | 1 | - | 2 | |
| CERCLIS-US | 0.5 | 0 | 0 | 0 | 0 | - | 0 | |
| Controls-RCRA-US | 0.5 | 0 | 0 | 0 | 0 | - | 0 | |
| Controls-US | 0.5 | 0 | 0 | 0 | 0 | - | 0 | |
| Debris-US | 0.5 | 0 | 0 | 0 | 0 | - | 0 | |
| Delisted-NPL-US | 1 | 0 | 0 | 0 | 0 | 0 | 0 | |
| ERNS-US | 0.0625 | 2 | 8 | - | - | - | 10 | |
| FEMA-UST-US | 0.25 | 0 | 0 | 0 | - | - | 0 | |
| FTTS-ENF-US | 0.0625 | 0 | 1 | - | - | - | 1 | |
| Hist-Dumps-US | 0.5 | 0 | 0 | 0 | 0 | - | 0 | |
| Hist-US-EC | 0.5 | 0 | 0 | 0 | 0 | - | 0 | |
| Hist-US-IC | 0.5 | 0 | 0 | 0 | 0 | - | 0 | |
| HMIS-US | 0.0625 | 0 | 2 | - | - | - | 2 | |
| LIENS-US | 0.0625 | 0 | 0 | - | - | - | 0 | |
| NPL-US | 1 | 0 | 0 | 0 | 0 | 0 | 0 | |
| PADS-US | 0.0625 | 0 | 0 | - | - | - | 0 | |
| PCB-US | 0.25 | 0 | 0 | 0 | - | - | 0 | |
| Proposed-NPL-US | 1 | 0 | 0 | 0 | 0 | 0 | 0 | |
| RCRA-CESQG-US | 0.25 | 15 | 20 | 7 | - | - | 42 | |
| RCRA-COR-US | 1 | 0 | 0 | 0 | 0 | 0 | 0 | |
| RCRA-LQG-US | 0.25 | 0 | 1 | 0 | - | - | 1 | |
| RCRA-NON-US | 0.25 | 15 | 18 | 3 | - | - | 36 | |
| RCRA-SQG-US | 0.25 | 1 | 2 | 1 | - | - | 4 | |
| RCRA-TSD-US | 0.5 | 0 | 0 | 0 | 0 | - | 0 | |
| SAA-Agreements-US | 1 | 0 | 0 | 0 | 0 | 0 | 0 | |
| SWLF-US | 0.5 | 0 | 1 | 1 | 0 | - | 2 | |
| Tribal-BF-US | 0.5 | 0 | 0 | 0 | 0 | - | 0 | |
| Tribal-LUST-Closed-Reg4 | 0.5 | 0 | 0 | 0 | 0 | - | 0 | |
| Tribal-LUST-Open-Reg4 | 0.5 | 0 | 0 | 0 | 0 | - | 0 | |
| Tribal-ODI-US | 0.5 | 0 | 0 | 0 | 0 | - | 0 | |
| Tribal-UST-Reg4 | 0.25 | 0 | 0 | 0 | - | - | 0 | |
| Tribal-VCP-US | 0.5 | 0 | 0 | 0 | 0 | - | 0 | |

STATE ASTM/AAI DATABASES

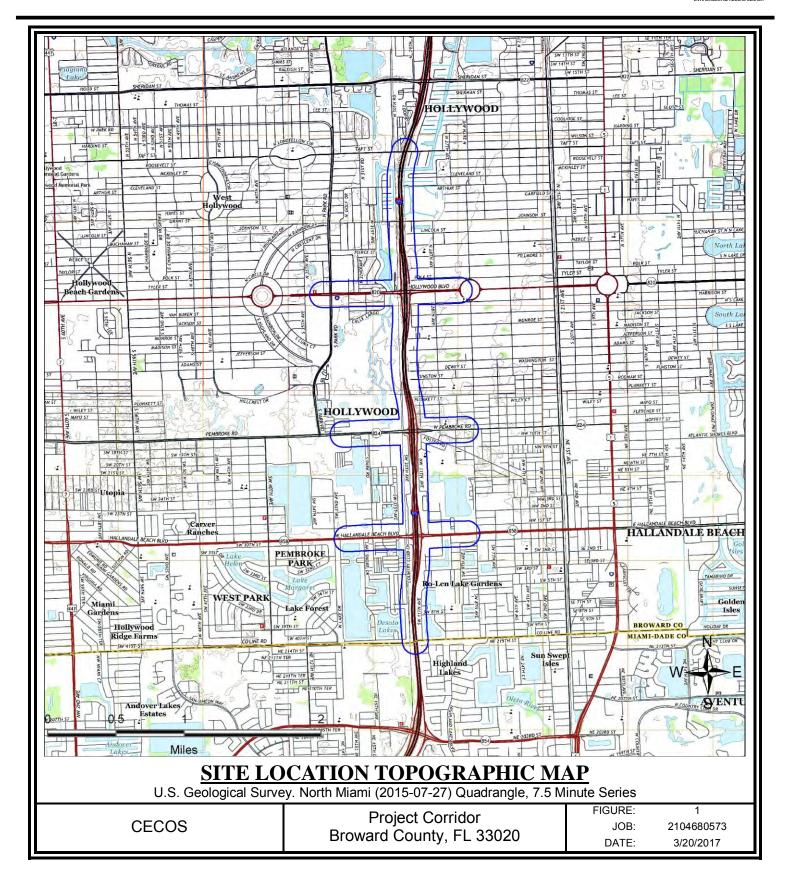


| DATABASE SEARCHED | DISTANCE SEARCHED | SUBJECT SITE | 0.125 MILES | 0.25 MILES | 0.5 MILES | 1.0 MILES | TOTAL |
|---------------------|----------------------|-----------------|----------------|---------------|--------------|--------------|-------|
| AST2-FL | 0.25 | 6 | 8 | 1 | - | - | 15 |
| AST-FL | 0.25 | 7 | 11 | 4 | - | - | 22 |
| BF-FL | 0.5 | 1 | 0 | 0 | 0 | - | 1 |
| CF-FL | 0.5 | 10 | 7 | 2 | 2 | - | 21 |
| Controls-FL | 0.5 | 3 | 0 | 0 | 1 | - | 4 |
| County-AST-FL | 0.25 | 7 | 46 | 5 | - | - | 58 |
| County-Landfills-FL | 0.5 | 0 | 0 | 0 | 0 | - | 0 |
| County-Others-FL | 0.25 | 112 | 98 | 29 | - | - | 239 |
| County-UST-FL | 0.25 | 80 | 32 | 4 | - | - | 116 |
| Del-HWS-FL | 0.5 | 0 | 0 | 0 | 0 | - | 0 |
| ENF-Tanks-FL | 1 | 22 | 14 | 5 | 13 | 36 | 90 |
| FFTANKS-FL | 0.25 | 0 | 0 | 0 | - | - | 0 |
| Hist-ENF-Tanks-FL | 1 | 17 | 8 | 3 | 8 | 24 | 60 |
| Hist-ICR-FL | 0.5 | 3 | 0 | 0 | 1 | - | 4 |
| Hist-ICR-FL | 0.5 | 3 | 0 | 0 | 1 | - | 4 |
| Hist-SWF-FL | 0.5 | 2 | 6 | 3 | 7 | - | 18 |
| HWM-FL | 0.25 | 27 | 32 | 6 | - | - | 65 |
| HWS-FL | 0.5 | 0 | 1 | 0 | 0 | - | 1 |
| Lust-Closed-FL | 0.5 | 18 | 6 | 2 | 9 | - | 35 |
| Lust-Open-FL | 0.5 | 8 | 3 | 2 | 1 | - | 14 |
| Lust-Other-FL | 0.5 | 2 | 3 | 3 | 2 | - | 10 |
| Manifest2-RI | 0.0625 | 0 | 0 | - | - | - | 0 |
| Manifest-NY | 0.0625 | 1 | 0 | - | - | - | 1 |
| SFA-FL | 0.5 | 0 | 0 | 0 | 0 | - | 0 |
| Spills-FL | 0.0625 | 0 | 0 | 1 | 1 | 1 | 0 |
| SWF-FL | 0.5 | 2 | 6 | 4 | 7 | 1 | 19 |
| SWRCY-FL | 0.5 | 0 | 0 | 0 | 0 | ı | 0 |
| UST2-FL | 0.25 | 14 | 7 | 1 | 1 | ı | 22 |
| UST-FL | 0.25 | 37 | 18 | 7 | - | - | 62 |
| VCP-FL | 0.5 | 1 | 0 | 0 | 0 | - | 1 |
| VCP-Open-FL | 0.5 | 0 | 0 | 0 | 0 | - | 0 |
| WDS-MI | 0.5 | 1 | 1 | 0 | 0 | - | 2 |
| WTC-FL | 0.5 | 0 | 0 | 2 | 2 | - | 4 |
| WTP-FL | 0.5 | 0 | 0 | 0 | 0 | - | 0 |

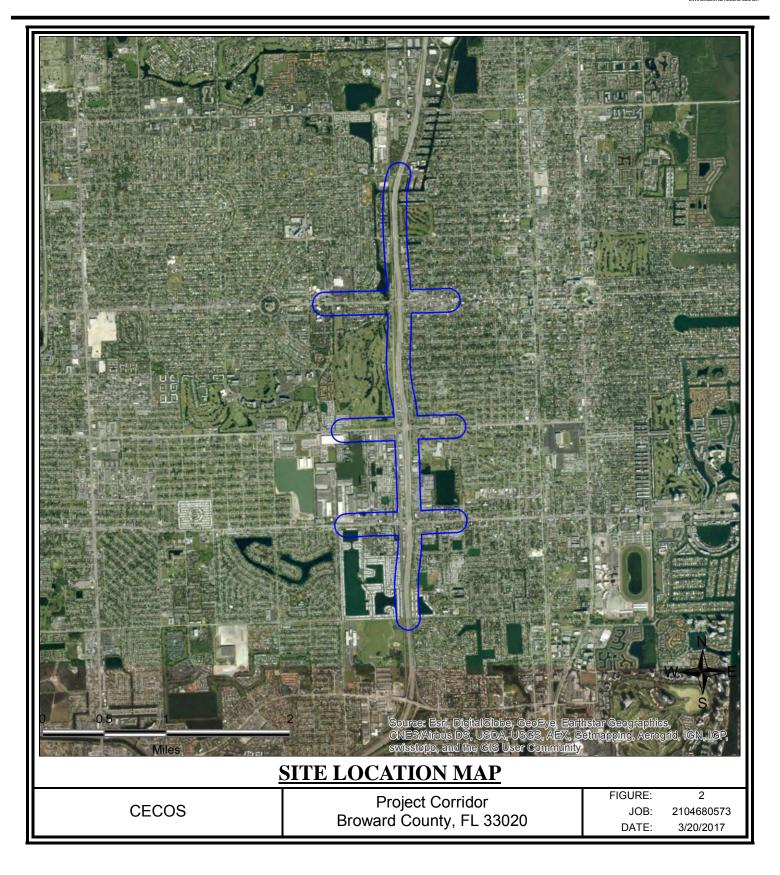
| SUPPLEMENTAL DATABASES | | | | | | | | |
|------------------------|----------------------|-----------------|----------------|---------------|--------------|--------------|-------|--|
| DATABASE SEARCHED | DISTANCE SEARCHED | SUBJECT SITE | 0.125 MILES | 0.25 MILES | 0.5 MILES | 1.0 MILES | TOTAL | |
| Not Searched | | | | | | | | |

| PROPRIETARY HISTORIC DATABASES | | | | | | | | |
|--------------------------------|----------------------|-----------------|----------------|---------------|--------------|--------------|-------|--|
| DATABASE SEARCHED | DISTANCE SEARCHED | SUBJECT SITE | 0.125 MILES | 0.25 MILES | 0.5 MILES | 1.0 MILES | TOTAL | |
| Not Searched | | | | | | | | |



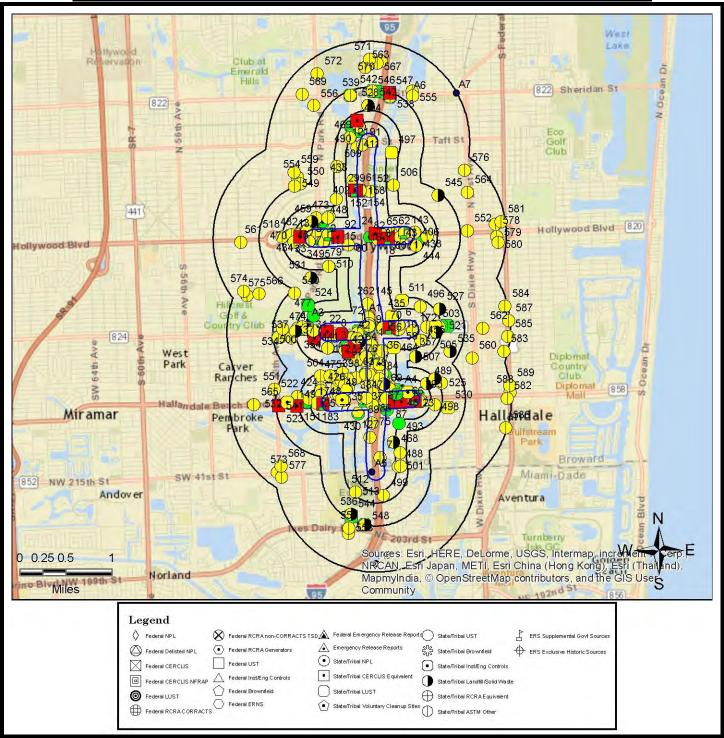






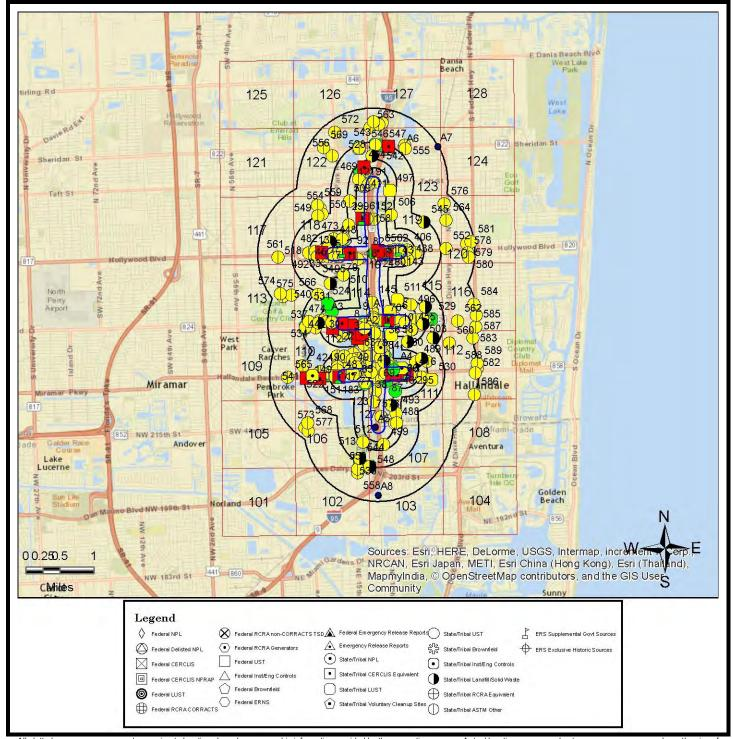


1-MILE RADIUS STREET MAP W/OCCURRENCES (MAP1)

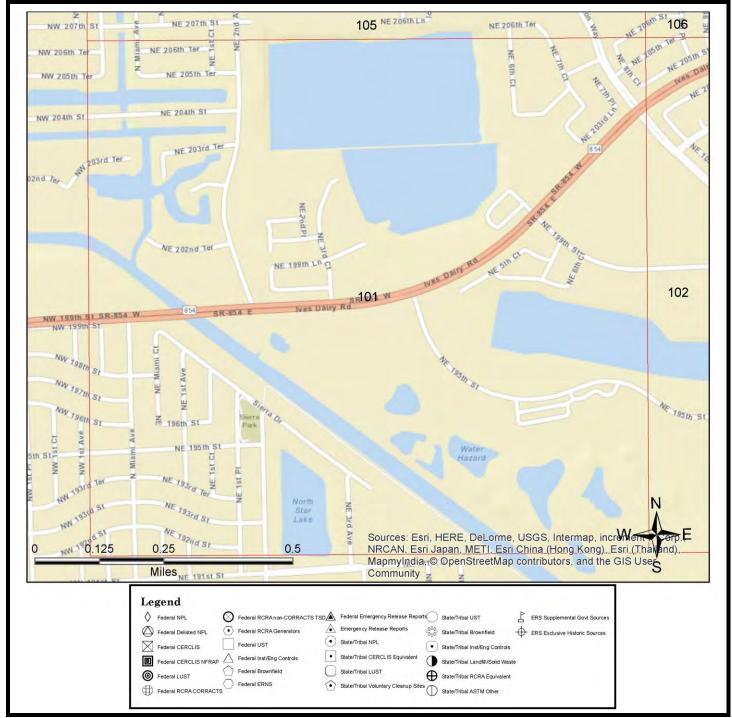




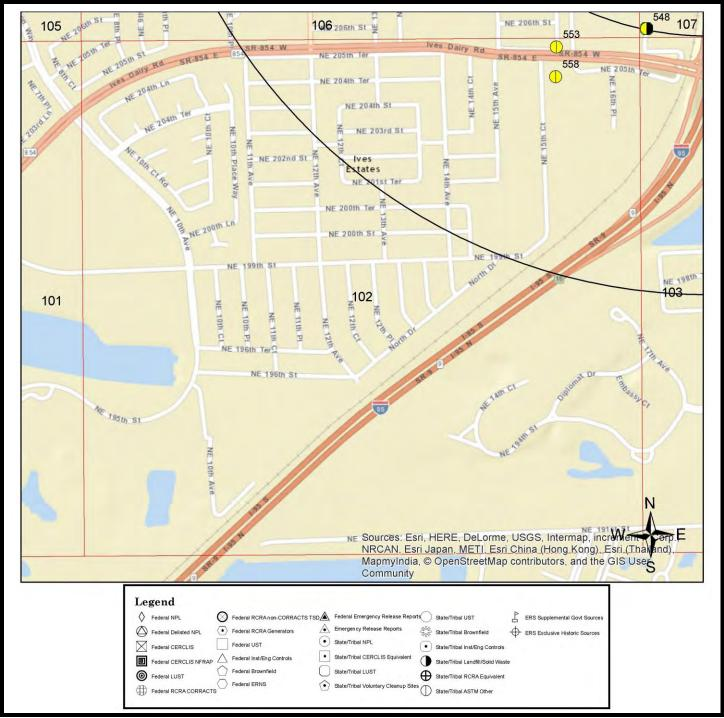
GRID LAYOUT MAP KEY



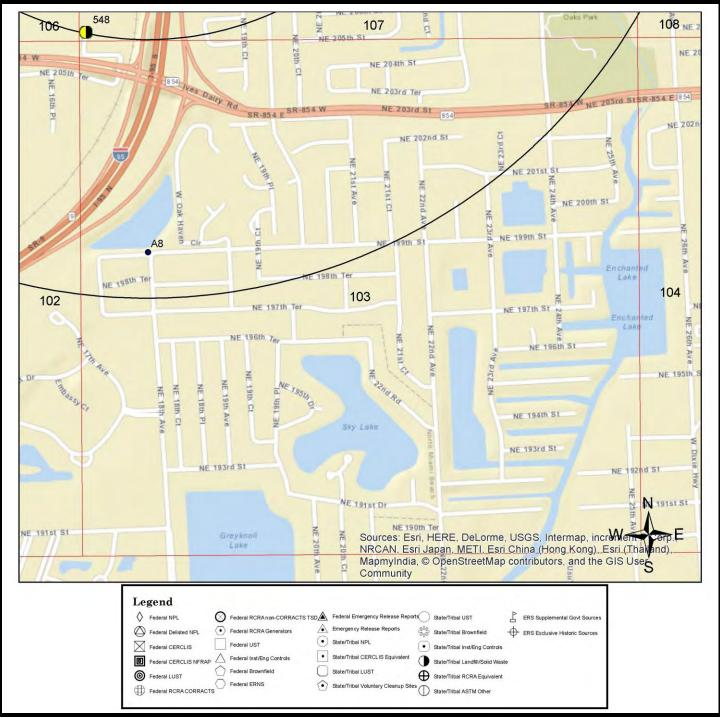












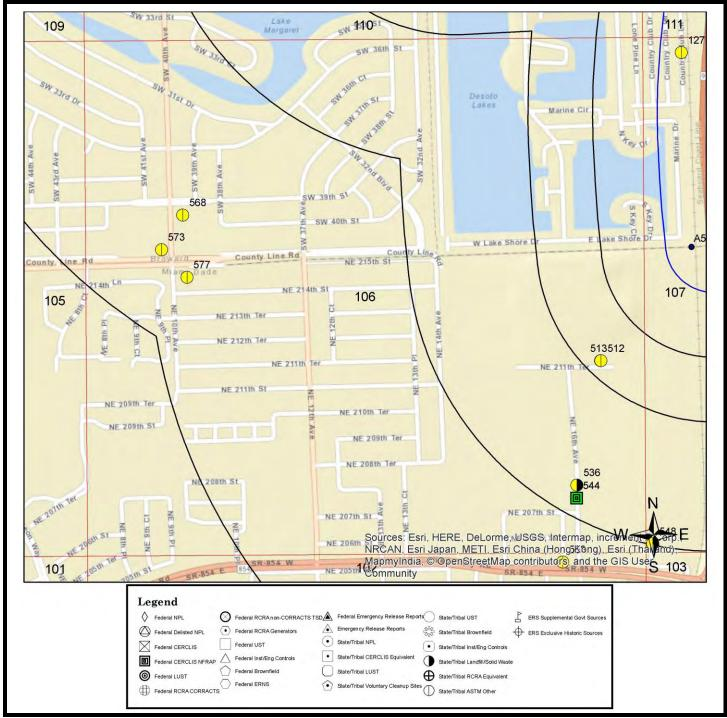




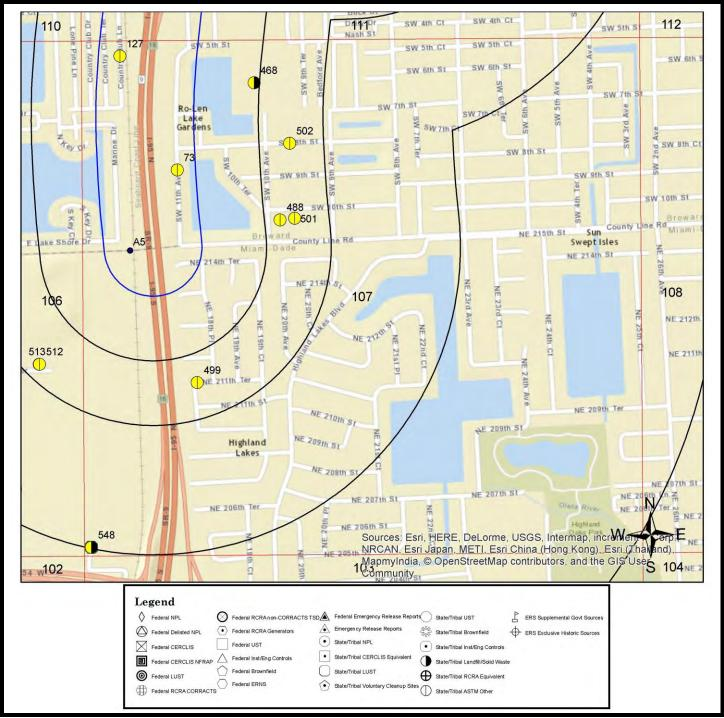












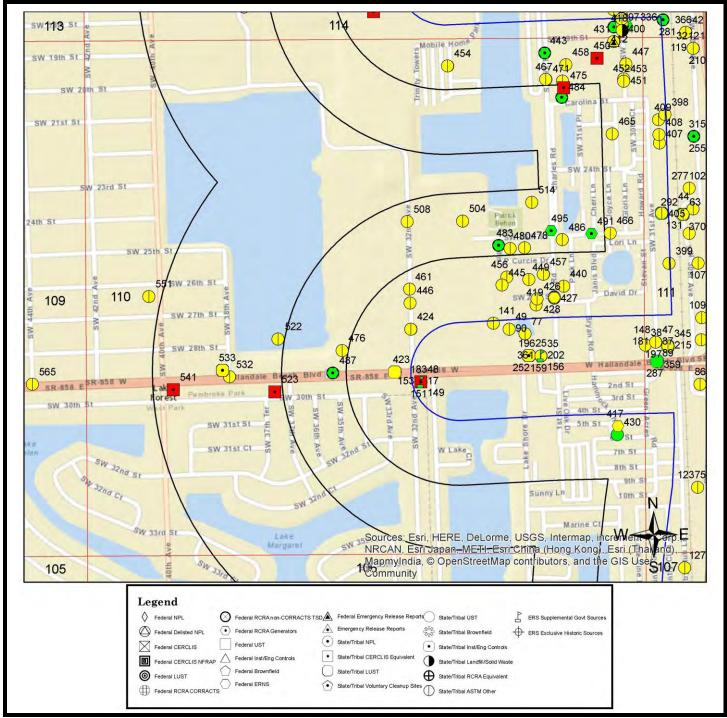




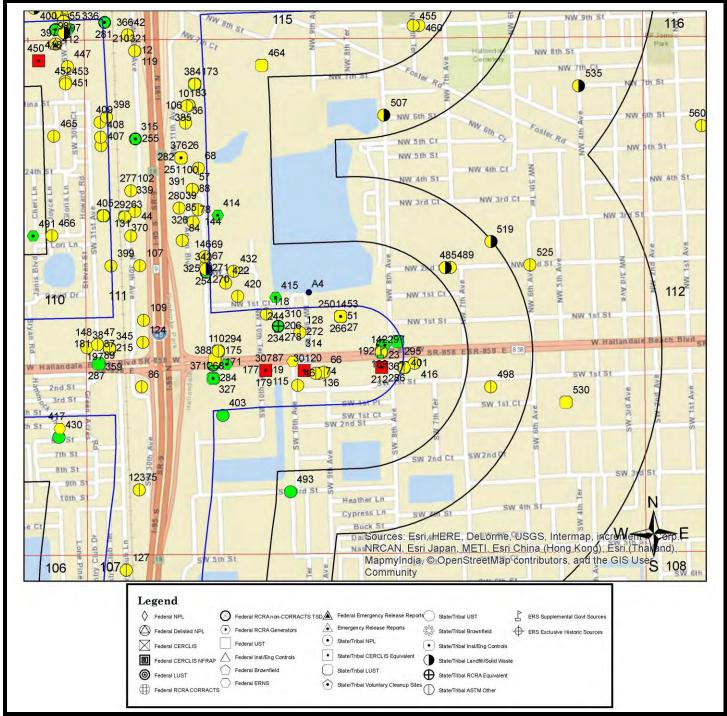








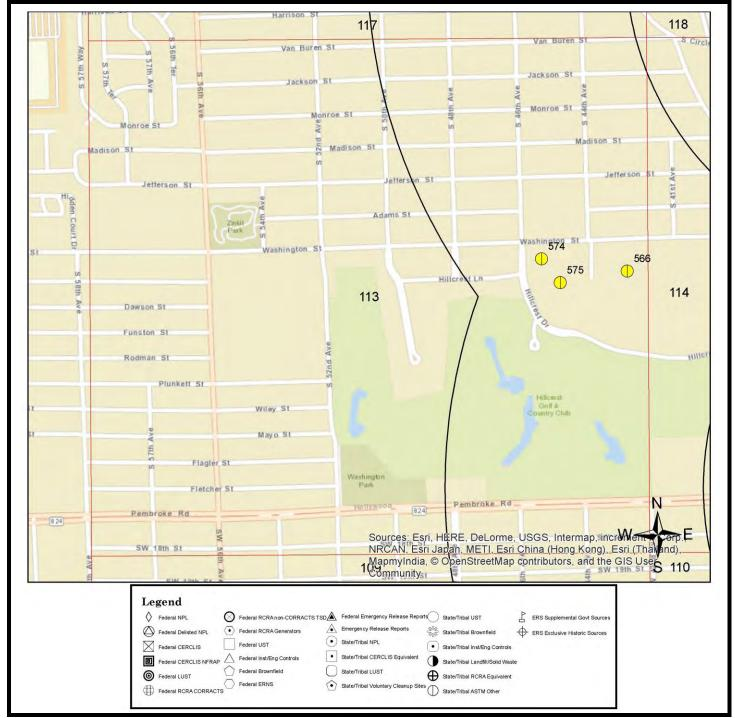




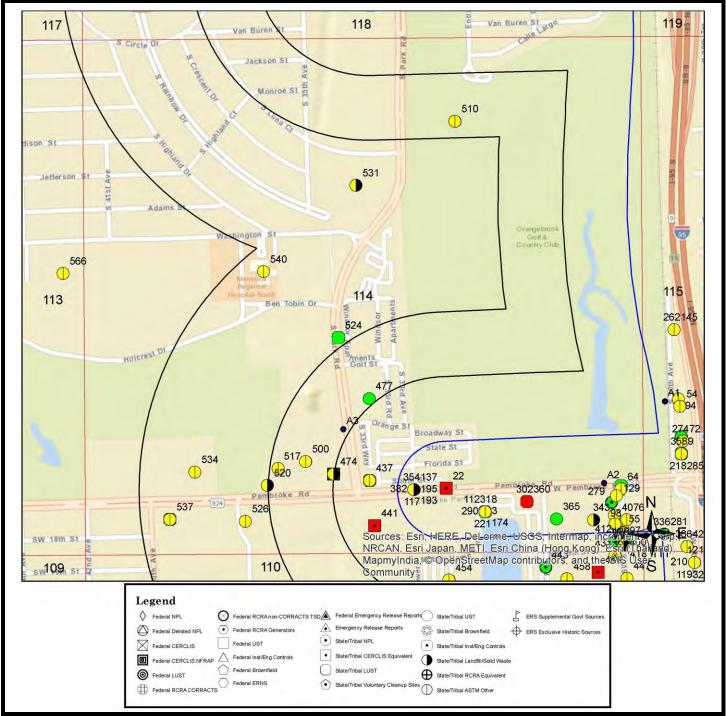




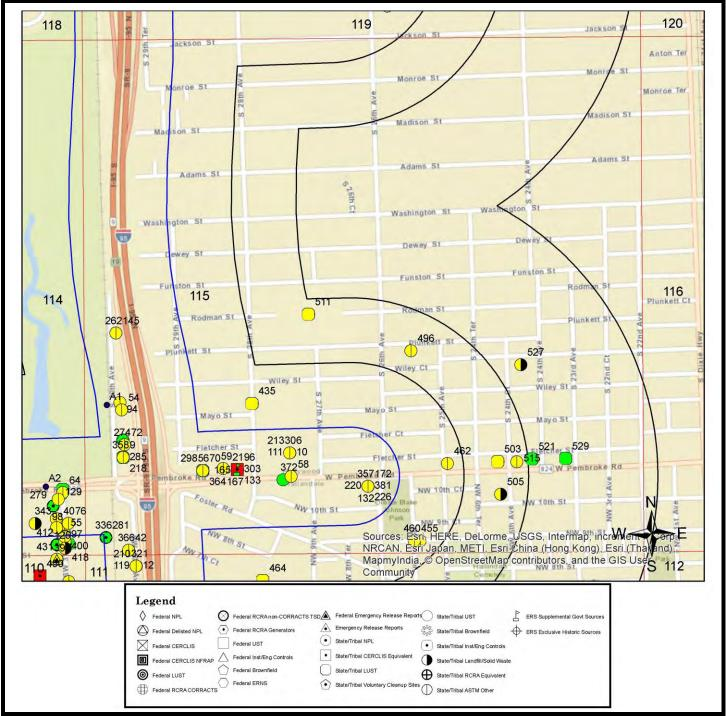








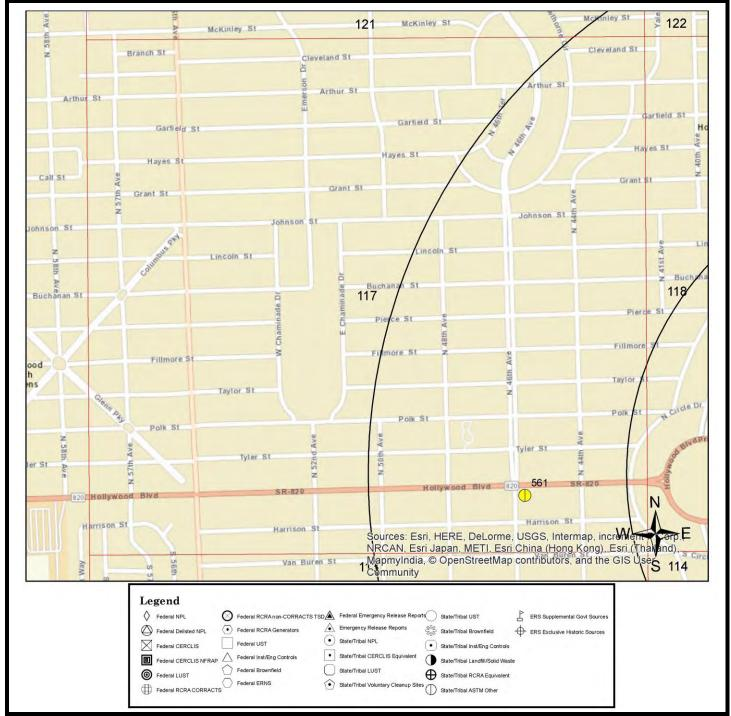




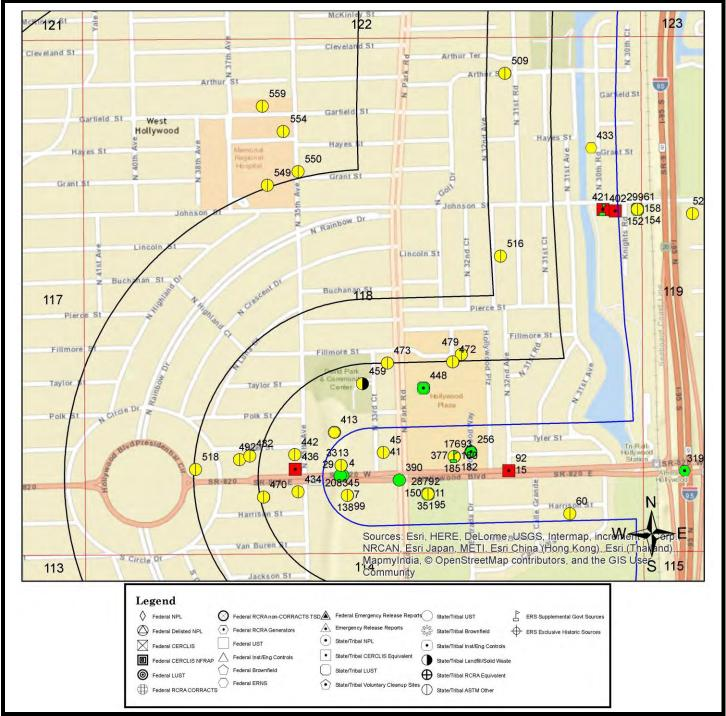




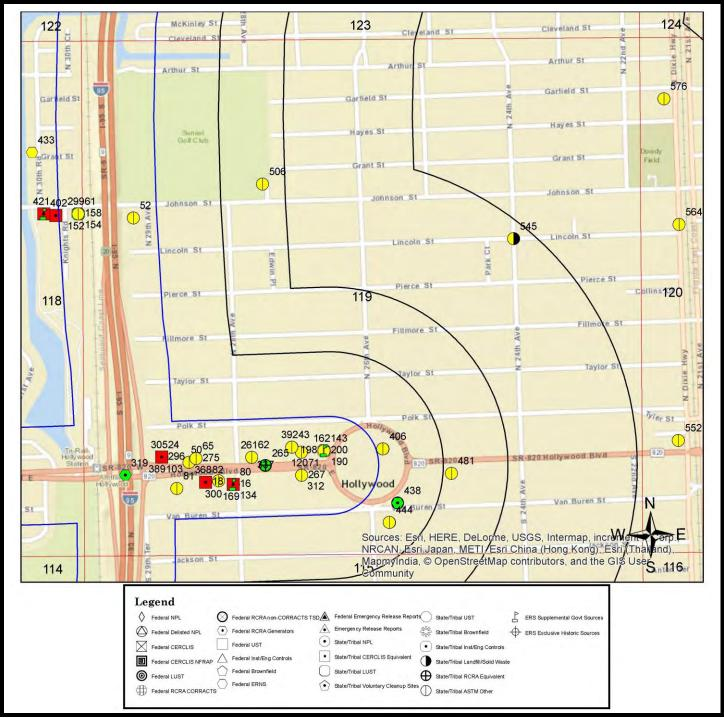




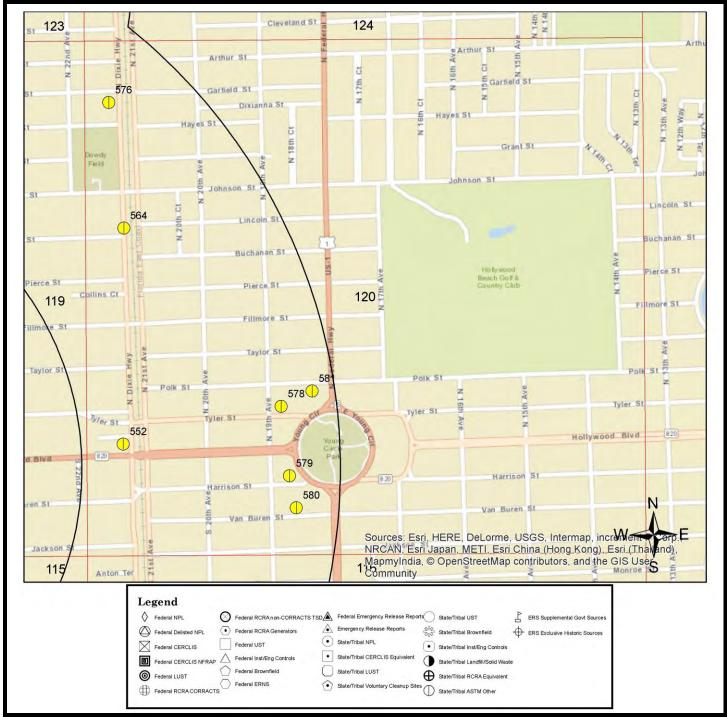




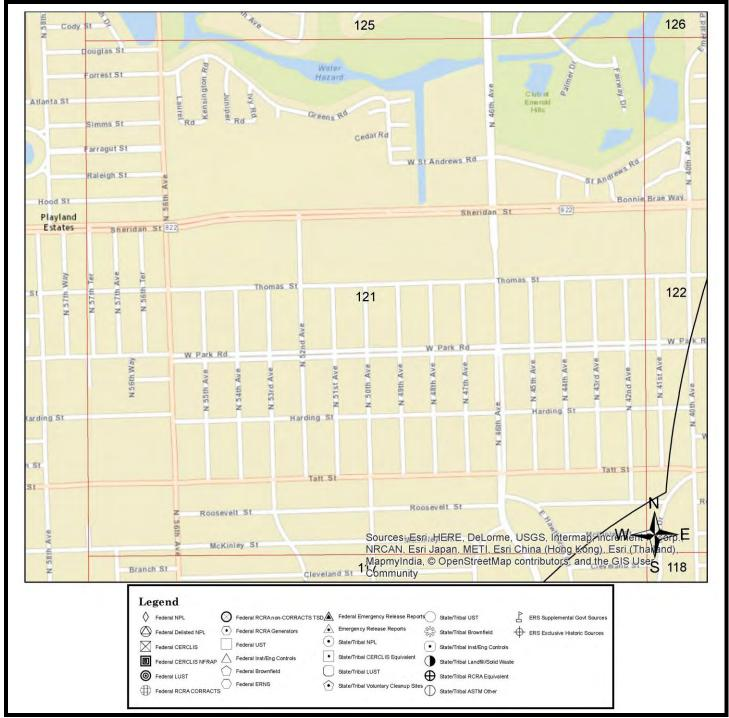




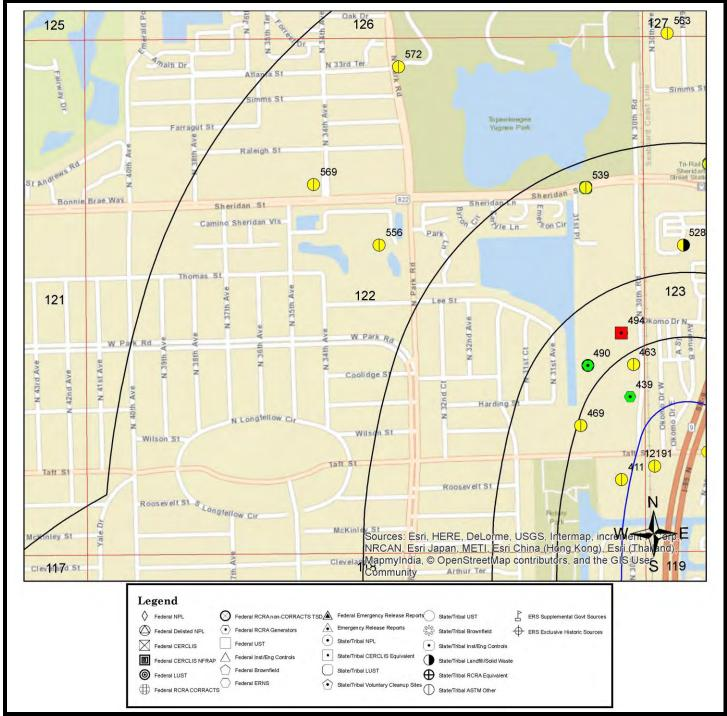




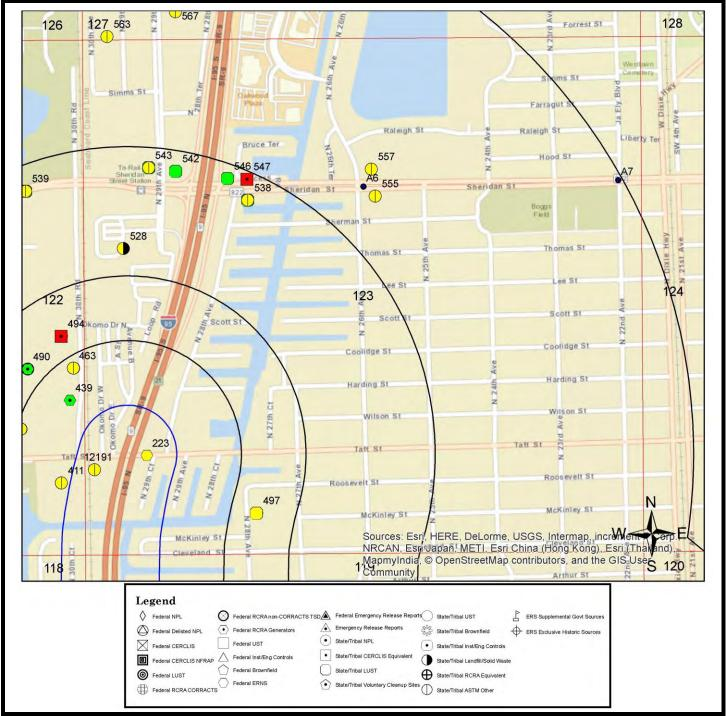




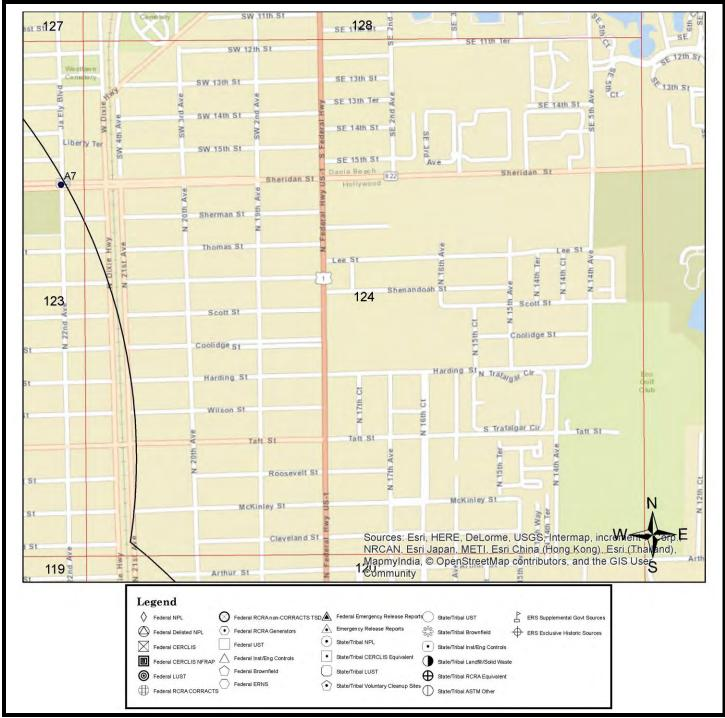












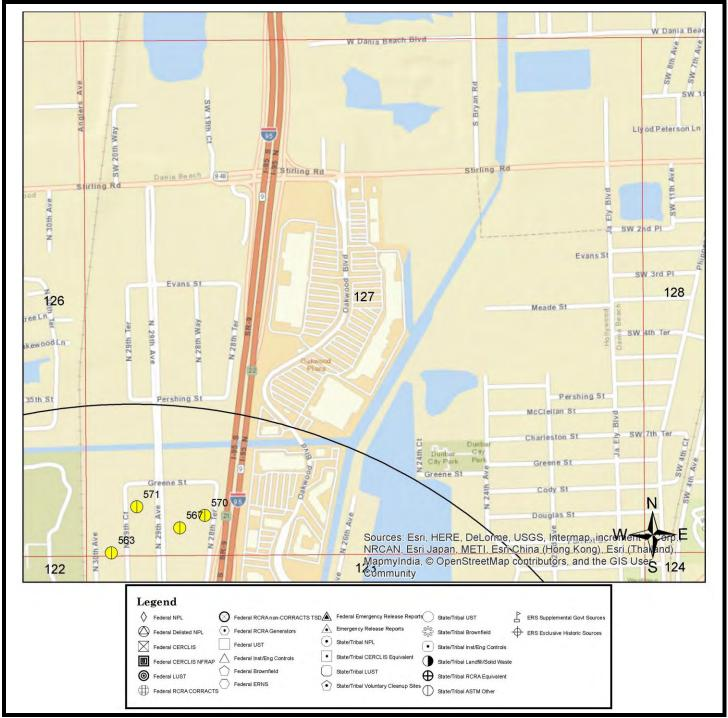














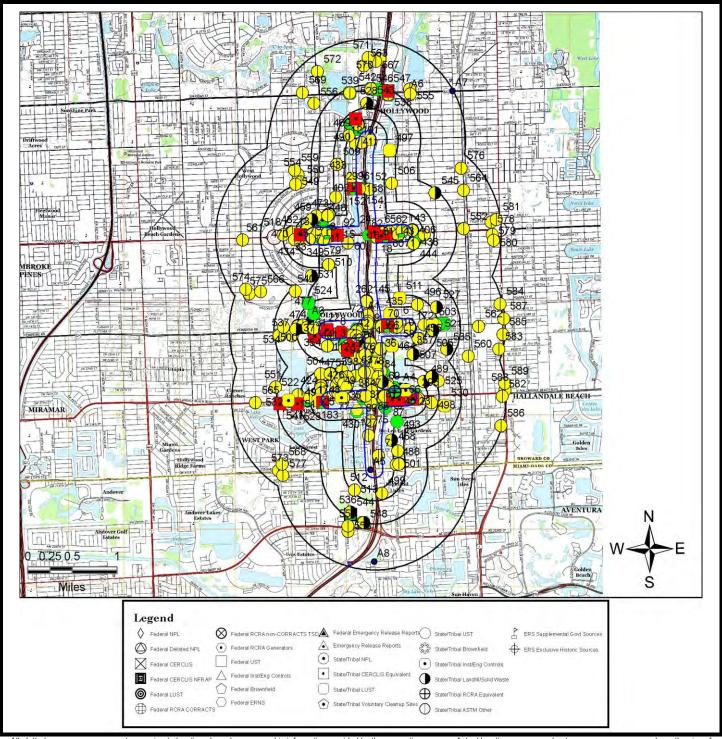
GRID MAP 128



All plotted occurrences represent approximate locations based on geographic information provided by the respective agency. Actual locations may vary due to numerous reasons such as: the size of the property, accuracy of the provided location, accuracy of the software used to determine the location, etc. Occurrences are shown in three colors to give a visual indication of the potential risk of the listed occurrence based on the type of list and the current status of the occurrence. Occurrences shown in RED are locations with known contamination that have not received a "case closed" or "no further action" status. Occurrences shown in YELLOW have been listed by the respective agency, but do not always represent an environmental risk. The detailed status information and description of the listing should be reviewed for further information. Occurrences shown in GREEN are occurrences that have active permits or have had contamination in the past but have received a "case closed" or "no further action" status and therefore, do not likely present an environmental risk.



1-MILE TOPOGRAPHIC MAP W/OCCURRENCES (MAP3)

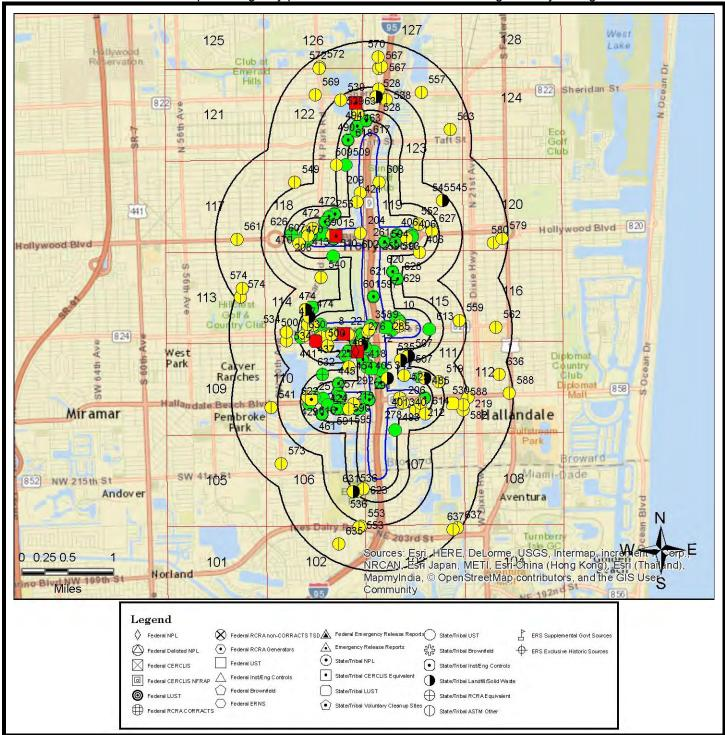


All plotted occurrences represent approximate locations based on geographic information provided by the respective agency. Actual locations may vary due to numerous reasons such as: the size of the property, accuracy of the provided location, accuracy of the software used to determine the location, etc. Occurrences are shown in three colors to give a visual indication of the potential risk of the listed occurrence based on the type of list and the current status of the occurrences shown in RED are locations with known contamination that have not received a "case closed" or "no further action" status. Occurrences shown in YELLOW have been listed by the respective agency, but do not always represent an environmental risk. The detailed status information and description of the listing should be reviewed for further information. Occurrences shown in GREEN are occurrences that have active permits or have had contamination in the past but have received a "case closed" or "no further action" status and therefore, do not likely present an environmental risk.



AGENCY DIFFERENCES IN MAPPED LOCATIONS (MAP4)

Note: Occurrences on this map have agency provided coordinates which differ significantly from geocoded locations.



This "AGENCY DIFFERENCES IN MAPPED LOCATIONS (MAP 4)" is fully protected against reproduction in any way, shape or form by ERS Environmental Record Search. ALL applicable laws, copyrights, pending copyrights, trademarks, and any and all applicable Federal and State laws apply at all times. These protections include the concept, procedures, processes, layout, vision, color scheme, mapping layout, legends, data, any and all verbiage, and the entire concept.



SUMMARY OF AGENCY DIFFERENCES

| MAP ID | ID / SITE NAME | ADDRESS / DATABASE | AGENCY COORDINATES | DISTANCE (MILES) | DIRECTION |
|--------|---|---|------------------------|---------------------|-----------|
| 8 | 9700525 PEMBROOK RADIO TOWER- WKIS | 3324 PEMBROKE RD AST-FL | -80.17382, 25.99544 | 0 | N/A |
| 9 | 8625884 TEXACO- PEMBROKE ROYAL | 2951 PEMBROKE RD AST-FL | -80.16431, 25.99649 | 0 | N/A |
| 10 | 9810015 MCNICOL MIDDLE SCHOOL | 1602 S 27TH AVE AST-FL | -80.16249, 25.99796 | 0.03 | Z |
| 12 | 9809512 HALLANDALE BEACH CITY I-95 PUMP STAT | 2001 SW 30TH AVE AST-FL | -80.16637, 25.99271 | 0 | N/A |
| 15 | 000069600136 HOLLYWOOD CLEANERS - FORMER | 3201 HOLLYWOOD BLVD BAY #448 CF-FL | -80.17292, 26.01099 | 0 | N/A |
| 22 | 8622371 FLOWERS BAKING CO | 3260 W PEMBROKE RD CF-FL | -80.1717, 25.99546 | 0 | N/A |
| 25 | 6 SHORELINE FOUNDATIONS | 3153 HALLANDALE BEACH BOULEVARD Controls-FL | -80.17736, 25.98513 | 0.13 | W |
| 201 | 8501728 HB 1000-18 LLC | 1021 W HALLANDALE BEACH BLVD ENF-Tanks-FL | -80.16194, 25.98528 | 0 | N/A |
| 203 | 8622418 HOLLYWOOD CITY-POLICE GARAGE | 3250 HOLLYWOOD BLVD ENF-Tanks-FL | -80.17361, 26.01111 | 0 | N/A |
| 204 | 8502526 SHELL-FIRST COAST ENERGY #3829 | 2800 HOLLYWOOD BLVD ENF-Tanks-FL | -80.16861, 26.01139 | 0 | N/A |
| 205 | 8502153 SHELL-FIRST COAST ENERGY #3828 | 2801 PEMBROKE RD ENF-Tanks-FL | -80.1675, 25.99583 | 0 | N/A |
| 206 | 8502072 HALLANDALE BEACH U-GAS | 990 W HALLANDALE BEACH BLVD ENF-Tanks-FL | -80.16167, 25.98444 | 0 | N/A |
| 207 | 9803165 GIANT #177 | 3250 PEMBROKE RD ENF-Tanks-FL | -80.17056, 25.99528 | 0 | N/A |



| MAP ID | ID / SITE NAME | ADDRESS / DATABASE | AGENCY COORDINATES | DISTANCE (MILES) | DIRECTION |
|--------|--|---|------------------------|---------------------|-----------|
| 208 | 8736630 CONROY, SIMBERG, GANNON, KREVANS & ABEL, PA | 3440 HOLLYWOOD BLVD ENF-Tanks-FL | -80.17778, 26.01111 | 0 | N/A |
| 209 | 8502723 SUNSHINE #30030 | 3000 JOHNSON ST ENF-Tanks-FL | -80.16861, 26.01778 | 0 | N/A |
| 211 | 8501699 RE INVESTMENT SOURCE HALLANDALE LLC | 3180 W HALLANDALE BCH BLVD ENF-Tanks-FL | -80.17, 25.98444 | 0 | N/A |
| 212 | 8732245 BRAKE & MUFFLER AUTHORITY | 801 W HALLANDALE BEACH RD ENF-Tanks-FL | -80.15833, 25.98444 | 0.01 | SE |
| 215 | 9602003 RACETRAC #491 | 3031 W HALLANDALE BEACH BLVD ENF-Tanks-FL | -80.17083, 25.98361 | 0 | N/A |
| 218 | 8625884 TEXACO- PEMBROKE ROYAL | 2951 PEMBROKE RD ENF-Tanks-FL | -80.16722, 25.99611 | 0 | N/A |
| 219 | 8502695 FIVE BROTHERS LLC | 1080 W HALLANDALE BCH BLVD ENF-Tanks-FL | -80.15, 25.98528 | 0.51 | E |
| 221 | 9700525 PEMBROOK RADIO TOWER- WKIS | 3324 PEMBROKE RD ENF-Tanks-FL | -80.17444, 25.99361 | 0.06 | S |
| 222 | 8501736 SHELL-FIRST COAST ENERGY #3826 | 2635 HOLLYWOOD BLVD ENF-Tanks-FL | -80.16056, 26.01056 | 0 | N/A |
| 231 | 9803165 Giant #177 | 3250 PEMBROKE RD Hist-ENF-Tanks-FL | -80.1708, 25.9954 | 0 | N/A |
| 233 | 9700525 Pembrook Radio Tower-Wkis | 3324 PEMBROKE RD Hist-ENF-Tanks-FL | -80.1738, 25.9954 | 0 | N/A |
| 234 | 8502072 Hallandale Beach U- Gas | 990 W HALLANDALE BEACH BLVD Hist-ENF-Tanks-FL | -80.1613, 25.9845 | 0 | N/A |
| 252 | 8622450 SHORELINE FOUNDATIONS | 3153 HALLANDALE BEACH BOULEVARD HIST-ICR-FL | -80.17736, 25.98513 | 0.13 | W |
| 254 | 53352 ANSIN BLVD DUMP | 310 ANSIN BLVD Hist-SWF-FL | -80.1641, 25.9884 | 0.01 | E |



| MAP ID | ID / SITE NAME | ADDRESS / DATABASE | AGENCY COORDINATES | DISTANCE (MILES) | DIRECTION |
|--------|--|---|------------------------|---------------------|-----------|
| 256 | FLD094063179 Hollywood Mall Cleaners | 448 Hollywood Mall HWM-FL | -80.17411, 26.01407 | 0.13 | N |
| 257 | FL0000001602 Florida Waterproof | 2840 S Park Rd HWM-FL | -80.17229, 25.98558 | 0 | N/A |
| 258 | FLR000110908 BP #79214 | 3253 Hollywood Blvd HWM-FL | -80.17306, 26.01111 | 0 | N/A |
| 259 | FLR000041939 Shell Service Center | 2635 Hollywood Blvd HWM-FL | -80.16056, 26.01056 | 0 | N/A |
| 261 | FLR000006585 Hunter Photographic Services | 2743 Hollywood Blvd HWM-FL | -80.16222, 26.01111 | 0 | N/A |
| 271 | FLD984167080 B W Recycling | 301 Ansin Blvd HWM-FL | -80.16522, 25.98775 | 0 | N/A |
| 276 | FLD981758394 Kandyland Kustom Paint & Body Shop | 1805 SW 31st Ave HWM-FL | -80.16859, 25.99553 | 0 | N/A |
| 278 | FLD984211102 Amoco Service Station #497 | 990 W Hallandale Beach Blvd HWM-FL | -80.16131, 25.98454 | 0 | N/A |
| 285 | 8625884 TEXACO- PEMBROKE ROYAL | 2951 PEMBROKE RD Lust-Closed-FL | -80.16431, 25.99649 | 0 | N/A |
| 290 | 9700525 PEMBROOK RADIO TOWER- WKIS | 3324 PEMBROKE RD Lust-Closed-FL | -80.17382, 25.99544 | 0 | N/A |
| 291 | 9803721 ENERGY DISPATCH LLC TANKER TRUCK SPILL | EAST AND WEST SIDES OF SW 31ST AVE Lust-Closed-FL | -80.16765, 25.98531 | 0 | N/A |
| 292 | 9401806 MESSINGSCHLAG ER PROPERTIES | 2514 SW 30TH AVE Lust-Closed-FL | -80.16683, 25.98996 | 0 | N/A |
| 323 | FL0000001602 FLORIDA WATERPROOF | 2840 S PARK RD RCRA-CESQG-US | -80.17229, 25.98558 | 0 | N/A |
| 325 | FLD984167080 B W RECYCLING | 301 ANSIN BLVD RCRA-CESQG-US | -80.16522, 25.98775 | 0 | N/A |
| 328 | FLD981758394 KANDYLAND KUSTOM PAINT & BODY SHOP | 1805 SW 31ST AVE RCRA-NON-US | -80.16858, 25.99553 | 0 | N/A |



| MAP ID | ID / SITE NAME | ADDRESS / DATABASE | AGENCY COORDINATES | DISTANCE (MILES) | DIRECTION |
|--------|---|---|------------------------|---------------------|-----------|
| 330 | FLR000041939 SHELL SERVICE CENTER | 2635 HOLLYWOOD BLVD RCRA-NON-US | -80.16056, 26.01056 | 0 | N/A |
| 334 | FLR000110908 BP #79214 | 3253 HOLLYWOOD BLVD RCRA-NON-US | -80.17306, 26.01111 | 0 | N/A |
| 337 | FLR000006585 HUNTER PHOTOGRAPHIC SERVICES | 2743 HOLLYWOOD BLVD RCRA-NON-US | -80.16222, 26.01111 | 0 | N/A |
| 338 | FLD094063179 HOLLYWOOD MALL CLEANERS | 448 HOLLYWOOD MALL RCRA-NON-US | -80.17412, 26.01407 | 0.13 | N |
| 340 | FLD984211102 AMOCO SERVICE STATION #497 | 990 W HALLANDALE BEACH BLVD RCRA-NON-US | -80.16131, 25.98454 | 0 | N/A |
| 342 | 53352 ANSIN BLVD DUMP | 310 ANSIN BLVD SWF-FL | -80.16405, 25.98844 | 0.01 | E |
| 358 | 8625884 TEXACO- PEMBROKE ROYAL | 2951 PEMBROKE RD UST-FL | -80.16431, 25.99649 | 0 | N/A |
| 370 | 9401806 MESSINGSCHLAG ER PROPERTIES | 2514 SW 30TH AVE UST-FL | -80.16683, 25.98996 | 0 | N/A |
| 372 | 8732177 ITALIAN HOAGIE | 1051 W PEMBROKE RD UST-FL | -80.16324, 25.99599 | 0 | N/A |
| 378 | 8628456 ALL WEATHER CONTROL INC | 1505 S 30TH AVE UST-FL | -80.16692, 25.99675 | 0 | N/A |
| 382 | 9803165 GIANT #177 | 3250 PEMBROKE RD UST-FL | -80.17078, 25.99542 | 0 | N/A |
| 390 | 8944120 SEARS #1255 | 3400 HOLLYWOOD BLVD UST-FL | -80.17495, 26.01115 | 0 | N/A |
| 391 | 9802375 WEDGEWOOD HOLDINGS INC | 400 ANSIN BLVD UST-FL | -80.16528, 25.98973 | 0 | N/A |
| 394 | 9700525 PEMBROOK RADIO TOWER- WKIS | 3324 PEMBROKE RD UST-FL | -80.17382, 25.99544 | 0 | N/A |
| 395 | 298644 HARBOUR COVE APARTMENTS BROWNFIELD SITE | 100 NW 9TH TERRACE VCP-FL | -80.15833, 25.98861 | 0.16 | N |



| MAP ID | ID / SITE NAME | ADDRESS / DATABASE | AGENCY COORDINATES | DISTANCE (MILES) | DIRECTION |
|--------|--|--|------------------------|---------------------|-----------|
| 401 | 8622586 7-ELEVEN FOOD STORE #25077-33 | 747 W HALLANDALE BEACH BLVD ENF-Tanks-FL | -80.15917, 25.98333 | 0.04 | S |
| 405 | 8942651 95 WAREHOUSE LTD | 2401 SW 31ST AVE Lust-Closed-FL | -80.16751, 25.99033 | 0.01 | W |
| 405 | 8942651 95 WAREHOUSE LTD | 2401 SW 31ST AVE UST-FL | -80.16751, 25.99033 | 0.01 | W |
| 406 | 9800046 HOLLYWOOD CITY-CITY HALL | 2600 HOLLYWOOD BLVD AST-FL | -80.15964, 26.01078 | 0 | N/A |
| 406 | 9800046 HOLLYWOOD CITY-CITY HALL | 2600 HOLLYWOOD BLVD ENF-Tanks-FL | -80.15833, 26.00833 | 0.14 | SE |
| 406 | FLD981019524 Hollywood, City Of | 2600 Hollywood Blvd HWM-FL | -80.1595, 26.01112 | 0 | N/A |
| 413 | 8622400 HOLLYWOOD CITY WATER TREATMENT PLANT | 3441 HOLLYWOOD BLVD AST-FL | -80.17834, 26.01117 | 0.02 | W |
| 413 | 8622400 HOLLYWOOD CITY WATER TREATMENT PLANT | 3441 HOLLYWOOD BLVD ENF-Tanks-FL | -80.17694, 26.01222 | 0.01 | N |
| 413 | 8622400 HOLLYWOOD CITY WATER TREATMENT PLANT | 3441 HOLLYWOOD BLVD UST-FL | -80.17834, 26.01117 | 0.02 | W |
| 418 | 55464 PEMBROKE PARK RECYCLING AND TRANSFER | 1899 SW 31 AVE Hist-SWF-FL | -80.1685, 25.9937 | 0.06 | S |
| 418 | FL0000871996 Choice Recycling Services of Broward Inc | 1899 SW 31st Ave HWM-FL | -80.16821, 25.99494 | 0 | N/A |
| 418 | FLD982124828 Choice Recycling Services of Broward Inc | 1899 SW 31st Ave HWM-FL | -80.16821, 25.99494 | 0 | N/A |



| MAP ID | ID / SITE NAME | ADDRESS / DATABASE | AGENCY COORDINATES | DISTANCE (MILES) | DIRECTION |
|--------|---|--|------------------------|---------------------|-----------|
| 418 | FL0000871996 CHOICE RECYCLING SERVICES OF BROWARD INC | 1899 SW 31ST AVE RCRA-CESQG-US | -80.16821, 25.99494 | 0 | N/A |
| 418 | 55464 PEMBROKE PARK RECYCLING AND TRANSFER | 1899 SW 31 AVE SWF-FL | -80.16855, 25.9937 | 0.06 | S |
| 421 | 8502207 SUNSHINE #165 | 3034 JOHNSON ST ENF-Tanks-FL | -80.16917, 26.01639 | 0.03 | W |
| 423 | 8622450 SHORELINE FOUNDATIONS INC | 3221 W HALLANDALE BCH BLVD AST-FL | -80.17737, 25.98514 | 0.13 | W |
| 423 | FLD984168385 Mike Hunter Inc | 3221 Hallandale Beach Blvd HWM-FL | -80.17683, 25.98552 | 0.1 | W |
| 423 | FL0000118877 Transportation Safety | 3221 Hallandale Beach Blvd HWM-FL | -80.16728, 25.985 | 0 | N/A |
| 423 | 8622450 SHORELINE FOUNDATIONS INC | 3221 W HALLANDALE BCH BLVD Lust-Other-FL | -80.17737, 25.98514 | 0.13 | W |
| 423 | FL0000118877 TRANSPORTATIO N SAFETY | 3221 HALLANDALE BEACH BLVD RCRA-NON-US | -80.16728, 25.985 | 0 | N/A |
| 423 | FLD984168385 MIKE HUNTER INC | 3221 HALLANDALE BEACH BLVD RCRA-NON-US | -80.17683, 25.98552 | 0.1 | W |
| 423 | 8622450 SHORELINE FOUNDATIONS INC | 3221 W HALLANDALE BCH BLVD UST-FL | -80.17737, 25.98514 | 0.13 | W |
| 424 | 9806061 SENECA INDUSTRIAL PARK | 2798 SW 32ND AVE AST-FL | -80.17541, 25.98526 | 0.01 | NW |
| 427 | FLR000044719 Gold Coast Chemical Products | 2790 S Park Rd HWM-FL | -80.17271, 25.98564 | 0 | N/A |
| 427 | FLR000044719 GOLD COAST CHEMICAL PRODUCTS | 2790 S PARK RD RCRA-NON-US | -80.17271, 25.98564 | 0 | N/A |
| 429 | FLD984247486 Care Auto Body Inc | 2760 S Park Rd HWM-FL | -80.17279, 25.98617 | 0 | N |



| MAP ID | ID / SITE NAME | ADDRESS / DATABASE | AGENCY COORDINATES | DISTANCE (MILES) | DIRECTION |
|--------|---|---|------------------------|---------------------|-----------|
| 429 | FLD984247486 CARE AUTO BODY INC | 2760 S PARK RD RCRA-NON-US | -80.17279, 25.98617 | 0 | N |
| 430 | 8838092 HOLIDAY MOBILE ESTATES | 3120 W HALLANDALE BEACH BLVD UST-FL | -80.17453, 25.98431 | 0 | N/A |
| 436 | 8501874 CHEVRON #202665 | 3501 HOLLYWOOD BLVD ENF-Tanks-FL | -80.17778, 26.01167 | 0.01 | NW |
| 437 | 8627628 SUNOCO-SOUTH PARK | 3325 PEMBROKE RD ENF-Tanks-FL | -80.17556, 25.995 | 0.01 | SW |
| 441 | 8622451 COCA-COLA REFRESHMENTS USA INC | 3350 PEMBROKE RD AST-FL | -80.17655, 25.99436 | 0.08 | SW |
| 441 | 8622451 COCA-COLA REFRESHMENTS USA INC | 3350 PEMBROKE RD ENF-Tanks-FL | -80.17556, 25.995 | 0.01 | SW |
| 441 | 8622451 COCA-COLA REFRESHMENTS USA INC | 3350 PEMBROKE RD Lust-Closed-FL | -80.17655, 25.99436 | 0.08 | SW |
| 441 | 8622451 COCA-COLA REFRESHMENTS USA INC | 3350 PEMBROKE RD Lust-Open-FL | -80.17655, 25.99436 | 0.08 | SW |
| 441 | 8622451 COCA-COLA REFRESHMENTS USA INC | 3350 PEMBROKE RD UST-FL | -80.17655, 25.99436 | 0.08 | SW |
| 443 | FLD980848238 W C Paint DIV | 1983 S Park Rd HWM-FL | -80.17031, 25.99283 | 0.12 | S |
| 443 | FLD980848238 W C PAINT DIV | 1983 S PARK RD RCRA-NON-US | -80.17031, 25.99283 | 0.12 | S |
| 445 | FLD107693020 Sparkle Parts Inc | 3146 John P Curcie Dr #1 HWM-FL | -80.17266, 25.98761 | 0.1 | N |
| 445 | FLD107693020 SPARKLE PARTS INC | 3146 JOHN P CURCIE DR #1 RCRA-NON-US | -80.17266, 25.98761 | 0.1 | N |
| 447 | FLD984217679 Environmental Products of Florida | 1911 SW 31st Ave Bay 2 HWM-FL | -80.16782, 25.99338 | 0.02 | W |
| 447 | FLD984217679 ENVIRONMENTAL PRODUCTS OF FLORIDA | 1911 SW 31ST AVE BAY 2 RCRA-CESQG-US | -80.16782, 25.99338 | 0.02 | W |



| MAP ID | ID / SITE NAME | ADDRESS / DATABASE | AGENCY COORDINATES | DISTANCE (MILES) | DIRECTION |
|--------|---|--------------------------------------|------------------------|---------------------|-----------|
| 448 | 8502600 SEARS ROEBUCK & CO | 300 HOLLYWOOD MALL Lust-Closed-FL | -80.17513, 26.01121 | 0 | N/A |
| 448 | 8502600 SEARS ROEBUCK & CO | 300 HOLLYWOOD MALL UST-FL | -80.17513, 26.01121 | 0 | N/A |
| 450 | 8732818 PETROLEUM PRODUCTS CORP | 3130 SW 19TH ST CF-FL | -80.16925, 25.99265 | 0.11 | W |
| 450 | FLD984188177 Pembroke Park Warehouse | 3130 SW 19th St HWM-FL | -80.16959, 25.99413 | 0.03 | S |
| 450 | FLD004124236 Glori Alan Industries Inc | 3130 SW 19th St HWM-FL | -80.16914, 25.99467 | 0 | N/A |
| 450 | FLD984188177 PEMBROKE PARK WAREHOUSE | 3130 SW 19TH ST RCRA-NON-US | -80.16959, 25.99413 | 0.03 | S |
| 450 | FLD004124236 GLORI ALAN INDUSTRIES INC | 3130 SW 19TH ST RCRA-NON-US | -80.16914, 25.99468 | 0 | N/A |
| 454 | 8840487 CLEAR CHANNEL RADIO-TRNTY TWR LOCATION | 3300 PEMBROKE RD ENF-Tanks-FL | -80.17083, 25.99028 | 0.22 | W |
| 461 | FLR000067736 HD Supply Facilities Maintenance Ltd | 2701 SW 32nd Ave HWM-FL | -80.17556, 25.98278 | 0.08 | SW |
| 461 | FLR000067736 HD SUPPLY FACILITIES MAINTENANCE LTD | 2701 SW 32ND AVE RCRA-CESQG-US | -80.17556, 25.98278 | 0.08 | SW |
| 463 | FLD984207035 Patent Scaffolding Co | 1940 N 30th Rd HWM-FL | -80.16907, 26.02839 | 0.13 | NW |
| 463 | FLD984207035 PATENT SCAFFOLDING CO | 1940 N 30TH RD RCRA-NON-US | -80.16907, 26.02839 | 0.13 | NW |
| 463 | 8628146 PATENT SCAFFOLDING CO | 1940 N 30TH RD UST-FL | -80.16927, 26.02764 | 0.1 | NW |
| 464 | FLD984201871 Broward County Hallandale High School | 720 NW 9th Ave HWM-FL | -80.17306, 25.98361 | 0 | N/A |



| MAP ID | ID / SITE NAME | ADDRESS / DATABASE | AGENCY COORDINATES | DISTANCE (MILES) | DIRECTION |
|--------|--|--|------------------------|---------------------|-----------|
| 464 | FLD984201871 BROWARD COUNTY HALLANDALE HIGH SCHOOL | 720 NW 9TH AVE RCRA-CESQG-US | -80.17306, 25.98361 | 0 | N/A |
| 467 | 9807063 PEMBROKE PARK TOWN SWPS | 2150 S PARK RD AST-FL | -80.17146, 25.99214 | 0.17 | S |
| 470 | 9102330 Broward Cnty-S Regional Courthouse | 3550 HOLLYWOOD BLVD Hist-ENF-Tanks-FL | -80.1794, 26.0099 | 0.09 | W |
| 470 | 9102330 BROWARD CNTY- S REGIONAL COURTHOUSE | 3550 HOLLYWOOD BLVD UST-FL | -80.17945, 26.00994 | 0.09 | W |
| 472 | 9809054 PUBLIX SUPER MARKET #432 | 3251 HOLLYWOOD BLVD AST-FL | -80.17324, 26.0145 | 0.16 | N |
| 472 | FLR000066753 Target #T-0877 | 3251 Hollywood Blvd HWM-FL | -80.17482, 26.01326 | 0.08 | N |
| 472 | FLR000066753 TARGET #T-0877 | 3251 HOLLYWOOD BLVD RCRA-LQG-US | -80.17482, 26.01326 | 0.08 | N |
| 474 | 8622377 HOLLYWOOD CITY-CENTRAL FUELING | 1600 S PARK RD AST-FL | -80.17799, 25.99702 | 0.15 | W |
| 474 | 8622377 HOLLYWOOD CITY-CENTRAL FUELING | 1600 S PARK RD ENF-Tanks-FL | -80.17694, 25.99694 | 0.09 | NW |
| 474 | 8622377 Hollywood City- Central Fueling | 1600 S PARK RD Hist-ENF-Tanks-FL | -80.178, 25.997 | 0.15 | W |
| 474 | 53351 CITY OF HOLLYWOOD ASH INCINERATOR | 1600 SOUTH PARK ROAD Hist-SWF-FL | -80.1783, 25.9994 | 0.26 | NW |
| 474 | 8622377 HOLLYWOOD CITY-CENTRAL FUELING | 1600 S PARK RD Lust-Closed-FL | -80.17799, 25.99702 | 0.15 | W |
| 474 | 53351 CITY OF HOLLYWOOD ASH INCINERATOR | 1600 SOUTH PARK ROAD SWF-FL | -80.17833, 25.99941 | 0.26 | NW |



| MAP ID | ID / SITE NAME | ADDRESS / DATABASE | AGENCY COORDINATES | DISTANCE (MILES) | DIRECTION |
|--------|---|----------------------------------|------------------------|---------------------|-----------|
| 474 | 3711 CITY OF HOLLYWOOD ASH INCINERATOR | 1600 SOUTH PARK ROAD SWLF-US | -80.1777, 25.9982 | 0.18 | NW |
| 474 | 8622377 HOLLYWOOD CITY-CENTRAL FUELING | 1600 S PARK RD UST-FL | -80.17799, 25.99702 | 0.15 | W |
| 477 | 8837935 ORANGEBROOK MOBILE HOME ESTATES | 1447 S PARK RD UST-FL | -80.17581, 25.99701 | 0.03 | NW |
| 479 | FLR000184374 CVS Pharmacy #5142 | 447 Hollywood Mall HWM-FL | -80.17639, 26.01122 | 0 | N/A |
| 485 | 98078 HALLANDALE BEACH DDMS | 720 NW 2 STREET Hist-SWF-FL | -80.1575, 25.9884 | 0.17 | NE |
| 485 | 98078 HALLANDALE BEACH DDMS | 720 NW 2 STREET SWF-FL | -80.15749, 25.98842 | 0.17 | NE |
| 490 | FLR000064287 Aircraft Technology Inc | 3069 Taft St HWM-FL | -80.17067, 26.02614 | 0.15 | W |
| 490 | FLR000064287 AIRCRAFT TECHNOLOGY INC | 3069 TAFT ST RCRA-NON-US | -80.17067, 26.02614 | 0.15 | W |
| 493 | 9100220 BROWARD CNTY SCHOOL BD- ADULT COMM CEN | 1000 SW 3RD ST UST-FL | -80.16278, 25.9802 | 0.1 | Е |
| 494 | 8736420 RINKER MATERIALS- HOLLYWOOD STEEL | 1954 N 30TH RD CF-FL | -80.16931, 26.03204 | 0.36 | N |
| 494 | 8736420 RINKER MATERIALS- HOLLYWOOD STEEL | 1954 N 30TH RD Lust-Open-FL | -80.16931, 26.03204 | 0.36 | N |
| 500 | 9300390 BANASZAK CONCRETE CORP | 3523 PEMBROKE RD AST-FL | -80.17569, 25.99596 | 0 | N/A |
| 500 | 9300390 BANASZAK CONCRETE CORP | 3523 PEMBROKE RD ENF-Tanks-FL | -80.17861, 25.99528 | 0.18 | W |



| MAP ID | ID / SITE NAME | ADDRESS / DATABASE | AGENCY COORDINATES | DISTANCE (MILES) | DIRECTION |
|--------|---|------------------------------------|------------------------|---------------------|-----------|
| 501 | FLD982109944 Winsted Thermographers Inc | 917 Sw 10th HWM-FL | -80.16944, 25.98361 | 0 | N/A |
| 501 | FLD982109944 WINSTED THERMOGRAPHE RS INC | 917 SW 10TH RCRA-CESQG-US | -80.16944, 25.98361 | 0 | N/A |
| 507 | 53302 CITY OF HALLANDALE TRANSFER STATION | 609 NW 8TH AVENUE Hist-SWF-FL | -80.1604, 25.9919 | 0.2 | S |
| 507 | 53302 CITY OF HALLANDALE TRANSFER STATION | 609 NW 8TH AVENUE SWF-FL | -80.16039, 25.99188 | 0.21 | S |
| 507 | 3675 CITY OF HALLANDALE TRANSFER STATION | 609 NW 8TH AVENUE SWLF-US | -80.16035, 25.99191 | 0.2 | S |
| 509 | 8622367 HOLLYWOOD CITY LIFT STATION W- 27 | 3145 ARTHUR ST AST-FL | -80.17112, 26.02224 | 0.14 | W |
| 509 | 8622367 HOLLYWOOD CITY LIFT STATION W- 27 | 3145 ARTHUR ST ENF-Tanks-FL | -80.17278, 26.02222 | 0.24 | W |
| 509 | 8622367 HOLLYWOOD CITY LIFT STATION W- 27 | 3145 ARTHUR ST UST-FL | -80.17112, 26.02224 | 0.14 | W |
| 510 | 8944879 HOLLYWOOD CITY- ORANGEBROOK GOLF COURSE | 400 ENTRADA DR AST-FL | -80.17348, 26.00776 | 0.11 | S |
| 510 | 8944879 HOLLYWOOD CITY- ORANGEBROOK GOLF COURSE | 400 ENTRADA DR UST-FL | -80.17348, 26.00776 | 0.11 | S |
| 519 | 8622375 Hallandale City - Public Works Garage | 630 NW 2ND ST Hist-ENF-Tanks-FL | -80.1551, 25.9878 | 0.25 | NE |



| MAP ID | ID / SITE NAME | ADDRESS / DATABASE | AGENCY COORDINATES | DISTANCE (MILES) | DIRECTION |
|--------|---|--|------------------------|---------------------|-----------|
| 519 | 8622375 HALLANDALE CITY - PUBLIC WORKS GARAGE | 630 NW 2ND ST UST-FL | -80.15506, 25.98783 | 0.25 | NE |
| 522 | 9804132 WESTWIND CONTRACTING INC | 3501 W HALLANDALE BEACH BLVD ENF-Tanks-FL | -80.17806, 25.98556 | 0.17 | W |
| 524 | 8841442 MAY PLUMBING CO | 1251 S PARK RD Lust-Closed-FL | -80.17717, 25.99967 | 0.23 | NW |
| 525 | 8627690 HALLANDALE CITY WATER PLT | 215 NW 6TH AVE ENF-Tanks-FL | -80.16111, 25.98889 | 0.16 | N |
| 528 | 98981 FDOT SHERIDAN STREET PARK AND RIDE | 2900 SHERIDAN STREET Hist-SWF-FL | -80.1657, 26.033 | 0.4 | N |
| 528 | 98981 FDOT SHERIDAN STREET PARK AND RIDE | 2900 SHERIDAN STREET SWF-FL | -80.16571, 26.03305 | 0.4 | N |
| 530 | 9047347 BROWARD CNTY SCHOOL BD- HALLANDALE E S | 120 SW 4TH AVE Lust-Other-FL | -80.15264, 25.9844 | 0.35 | E |
| 534 | 8502480 WILSON TRUCKING CORP | 3811 PEMBROKE RD ENF-Tanks-FL | -80.18167, 25.99444 | 0.38 | W |
| 534 | 8502480 Wilson Trucking Corp | 3811 PEMBROKE RD Hist-ENF-Tanks-FL | -80.1817, 25.9958 | 0.37 | W |
| 535 | 99353 HALLANDALE BEACH DUMP | 700 NW 7 STREET Hist-SWF-FL | -80.1617, 25.9913 | 0.16 | E |
| 535 | 99353 HALLANDALE BEACH DUMP | 700 NW 7 STREET SWF-FL | -80.16168, 25.9913 | 0.16 | E |
| 536 | 57134 CITY OF NORTH MIAMI BEACH OJUS LF | 20735 NE 16TH AVE @NE 214TH ST Hist-SWF-FL | -80.1702, 25.9705 | 0.26 | SW |
| 536 | 57134 CITY OF NORTH MIAMI BEACH OJUS LF | 20735 NE 16TH AVE @NE 214TH ST SWF-FL | -80.17021, 25.97054 | 0.26 | SW |



| MAP ID | ID / SITE NAME | ADDRESS / DATABASE | AGENCY COORDINATES | DISTANCE (MILES) | DIRECTION |
|--------|---|---|------------------------|---------------------|-----------|
| 538 | 8502641 CHEVRON- MASTERGAS | 2730 SHERIDAN ST ENF-Tanks-FL | -80.16389, 26.0325 | 0.4 | N |
| 539 | 8622330 CEMEX - HOLLYWOOD READY-MIX | 3080 SHERIDAN ST ENF-Tanks-FL | -80.17194, 26.0325 | 0.47 | NW |
| 539 | 8622330 Cemex - Hollywood Ready-Mix | 3080 SHERIDAN ST Hist-ENF-Tanks-FL | -80.169, 26.0303 | 0.24 | NW |
| 539 | 8622330 CEMEX - HOLLYWOOD READY-MIX | 3080 SHERIDAN ST Lust-Closed-FL | -80.16903, 26.03031 | 0.24 | NW |
| 540 | 9300360 MEMORIAL REGIONAL HOSPITAL SOUTH | 3600 WASHINGTON ST ENF-Tanks-FL | -80.17556, 26.00444 | 0.34 | S |
| 541 | 8840242 K-FOOD MART | 3990 W HALLANDALE BCH BLVD ENF-Tanks-FL | VD 25.98389 | | W |
| 543 | 8627708 SHELL-FIRST COAST ENERGY #1819 | 2600 N 29TH AVE ENF-Tanks-FL | , | | N |
| 545 | 98082 LINCOLN PARK DEBRIS STAGING AREA | LINCOLN STREET & N. 24TH AVENUE Hist-SWF-FL | -80.1542, 26.0165 | 0.44 | NE |
| 545 | 98082 LINCOLN PARK DEBRIS STAGING AREA | LINCOLN STREET & N. 24TH AVENUE SWF-FL | -80.15417, 26.01647 | 0.44 | NE |
| 549 | 8625860 Memorial Regional- S Broward Hospital Dist | 3501 JOHNSON ST Hist-ENF-Tanks-FL | -80.1801, 26.0195 | 0.55 | N |
| 552 | 8733233 FIRESTONE #1826- 004340 | 106 N DIXIE HWY ENF-Tanks-FL | -80.15833, 26.01278 | 0.08 | NE |
| 553 | 8622161 FL DEPT OF TRANSPORTATIO N-N DADE MAINT | 1773 NE 205TH TERRACE ENF-Tanks-FL | -80.16889, 25.965 | 0.54 | S |
| 553 | 8622161 FI Dept Of Transportation-N Dade Maint | 1773 NE 205TH TERRACE Hist-ENF-Tanks-FL | -80.1692, 25.9649 | 0.55 | S |



| MAP ID | ID / SITE NAME | ADDRESS / DATABASE | AGENCY COORDINATES | DISTANCE (MILES) | DIRECTION |
|--------|--|--|------------------------|---------------------|-----------|
| 557 | 9807841 Bp-Sheridan #605 | 2547 SHERIDAN ST Hist-ENF-Tanks-FL | -80.1578, 26.0336 | 0.68 | NE |
| 559 | 9700600 HOLLYWOOD HILLS NURSING HOME | 1200 N 35TH AVE ENF-Tanks-FL | -80.15139, 25.9975 | 0.44 | Е |
| 561 | 8502132 HOLLYWOOD SHELL | 4550 HOLLYWOOD BLVD ENF-Tanks-FL | -80.19028, 26.01056 | 0.76 | W |
| 562 | 8502749 BP HALLENDALE #588 | 200 E PEMBROKE RD ENF-Tanks-FL | -80.145, 25.99639 | 0.83 | Е |
| 563 | 9201066 AMERICAN WHIRLPOOL PRODUCTS | 3050 N 29TH COURT ENF-Tanks-FL | -80.15278, 26.02778 | 0.78 | E |
| 567 | 8625855 UNITED PARCEL SERVICE | 3101 N 29TH AVE ENF-Tanks-FL | -80.16528, 26.0375 | 0.71 | N |
| 567 | 8625855 United Parcel Service | 3101 N 29TH AVE Hist-ENF-Tanks-FL | -80.1647, 26.0378 | 0.74 | N |
| 569 | 8501904 7-ELEVEN FOOD STORE #34836 | 3451 SHERIDAN ST ENF-Tanks-FL | -80.17639, 26.03333 | 0.7 | NW |
| 570 | 8627593 Cvs Regional Office #64 | 3300 N 28TH TER Hist-ENF-Tanks-FL | -80.1653, 26.0393 | 0.83 | N |
| 572 | 8841545 BROWARD CNTY- TOPEEKEEGEE YUGNEE PARK | 3300 N PARK RD ENF-Tanks-FL | -80.17556, 26.03778 | 0.89 | NW |
| 572 | 8841545 Broward Cnty- Topeekeegee Yugnee Park | 3300 N PARK RD Hist-ENF-Tanks-FL | -80.1757, 26.0375 | 0.88 | NW |
| 573 | 8502856 BUONO EXPRESS OF USA | 4090 SW 40TH AVE ENF-Tanks-FL | -80.18278, 25.975 | 0.78 | SW |
| 574 | 9700074 HILLCREST APTS | 901 HILLCREST DR ENF-Tanks-FL | -80.18972, 26.00139 | 0.95 | SW |
| 574 | 9700074 Hillcrest Apts | 901 HILLCREST DR Hist-ENF-Tanks-FL | -80.1894, 26.0028 | 0.87 | SW |
| 579 | 9807633 Subway/Svc-Former | 1830 S YOUNG CIRCLE Hist-ENF-Tanks-FL | -80.1438, 26.0104 | 0.94 | Е |



| MAP ID | ID / SITE NAME | ADDRESS / DATABASE | AGENCY COORDINATES | DISTANCE (MILES) | DIRECTION |
|--------|--|--|---------------------------------------|---------------------|-----------|
| 580 | 9400330 KINDRED HOSPITAL | 1859 VAN BUREN ST ENF-Tanks-FL | -80.14528, 26.00972 | 0.85 | Е |
| 582 | 8502180 MOBIL- HALLANDALE BCH | 26 S FEDERAL HWY ENF-Tanks-FL | -80.15083, 25.98333 | 0.47 | E |
| 587 | 8502228 AHMED CHEVRON #0202671 | 1625 S FEDERAL HWY ENF-Tanks-FL | -80.16194, 25.99667 | 0 | N/A |
| 588 | 8502064 SUNSHINE #372 | 15 N FEDERAL HWY ENF-Tanks-FL | -80.15083, 25.98417 | 0.46 | E |
| 588 | 8502064 Sunshine #372 | 15 N FEDERAL HWY Hist-ENF-Tanks-FL | -80.1427, 25.9859 | 0.97 | E |
| 590 | FLD982140063 Humana Hospital South Broward | 5100 W Hallandale Beach Blvd HWM-FL | -80.17139, 25.98361 | 0 | N/A |
| 591 | FLD984188268 Hallandale Auto Electric | 719 N Dixie Hwy HWM-FL | -80.1725, 25.98361 | 0 | N/A |
| 592 | FLD984201806 Broward County McNicol Middle School | 1411 S 28th St HWM-FL | · · · · · · · · · · · · · · · · · · · | | N/A |
| 593 | FLD981864549 Ziv Automotive Service Center Inc | 2103 SW 59th Ter HWM-FL | -80.1625, 26.01 | 0 | N/A |
| 594 | FLD032159949 Gestetner Corp | 2801 Evans St HWM-FL | -80.16444, 26.01 | 0 | N/A |
| 595 | FLD982139271 Signature Collision & Performance | 605 N Dixie Hwy HWM-FL | -80.17111, 25.98361 | 0 | N/A |
| 596 | FLR000055905 Florida DEP DSCP D165 #069600136 | 3201 Hollywood Blvd # DC HWM-FL | -80.17333, 26.01056 | 0 | N/A |
| 597 | FLD981478845 City Wide Fabric Care | 831835 South 21st Avenue HWM-FL | -80.16639, 26.00139 | 0 | N/A |
| 598 | FLD984188268 HALLANDALE AUTO ELECTRIC | 719 N DIXIE HWY RCRA-CESQG-US | -80.1725, 25.98361 | 0 | N/A |
| 599 | FLD096084561 SUNSHINE AUTO REPAIRS | 1010 N FEDERAL HWY RCRA-CESQG-US | -80.16861, 25.98361 | 0 | N/A |
| 600 | FLD984201806 BROWARD COUNTY MCNICOL MIDDLE SCHOOL | 1411 S 28TH ST RCRA-CESQG-US | -80.1618, 25.99744 | 0 | N/A |



| MAP ID | ID / SITE NAME | ADDRESS / DATABASE | AGENCY COORDINATES | DISTANCE (MILES) | DIRECTION |
|--------|---|--|------------------------|---------------------|-----------|
| 601 | FLD981478845 CITY WIDE FABRIC CARE | 831835 SOUTH 21ST AVENUE RCRA-NON-US | -80.16639, 26.00139 | 0 | N/A |
| 602 | FLD032159949 GESTETNER CORP | 2801 EVANS ST RCRA-NON-US | -80.16444, 26.01 | 0 | N/A |
| 603 | FLD981864549 ZIV AUTOMOTIVE SERVICE CENTER INC | 2103 SW 59TH TER RCRA-NON-US | -80.1625, 26.01 | 0 | N/A |
| 604 | FLD982140063 HUMANA HOSPITAL SOUTH BROWARD | 5100 W HALLANDALE BEACH BLVD RCRA-NON-US | -80.17139, 25.98361 | 0 | N/A |
| 605 | FLR000055905 FLORIDA DEP DSCP D165 #069600136 | 3201 HOLLYWOOD BLVD # DC RCRA-SQG-US | -80.17333, 26.01056 | 0 | N/A |
| 606 | FLD982139271 SIGNATURE COLLISION & PERFORMANCE | 605 N DIXIE HWY RCRA-SQG-US | , | | N/A |
| 607 | 8627998 KMART #4243 | 670 E OAKLAND PARK BLVD UST-FL | -80.17816, 26.01023 | 0.01 | W |
| 608 | 8627599 EMERALD HILLS COUNTRY CLUB | 2900 N 40TH AVE ENF-Tanks-FL | -80.16528, 26.01944 | 0.03 | Е |
| 609 | FLR000008896 Jiffy Lube Store #634 | 735 E Hallandale Beach Blvd HWM-FL | -80.1575, 25.98528 | 0.04 | Е |
| 610 | FLR000008896 JIFFY LUBE STORE #634 | 735 E HALLANDALE BEACH BLVD RCRA-SQG-US | -80.1575, 25.98528 | 0.04 | E |
| 611 | FLR000030346 Jl Audio | 2320 Sw 23rd St HWM-FL | -80.16833, 25.99139 | 0.06 | W |
| 612 | FLR000030346 JL AUDIO | 2320 SW 23RD ST RCRA-NON-US | -80.16833, 25.99139 | 0.06 | W |
| 613 | 8945363 HARTZELL PAINTING CONTRACTORS | 2329 PEMBROKE RD UST-FL | -80.15666, 25.99616 | 0.1 | E |
| 614 | 8502640 SHELL-FIRST COAST ENERGY #3811 | 301 E SAMPLE RD (NW3RD) ENF-Tanks-FL | -80.1575, 25.98278 | 0.12 | SE |



| MAP ID | ID / SITE NAME | ADDRESS / DATABASE | AGENCY COORDINATES | DISTANCE (MILES) | DIRECTION |
|--------|---|---|------------------------|---------------------|-----------|
| 615 | FLR000041509 Seagate Auto Brokers | 1985 N Park Rd HWM-FL | -80.1709, 25.99278 | 0.12 | S |
| 615 | FLR000041509 SEAGATE AUTO BROKERS | 1985 N PARK RD RCRA-CESQG-US | -80.17091, 25.99278 | 0.12 | S |
| 616 | 9810993 LOCAL 10-WPLG TV | 3401 W HALLANDALE BEACH BLVD AST-FL | -80.17736, 25.98502 | 0.13 | W |
| 617 | FLR000035022 Banyan Bay Marina | 4491 Ravenswood Rd HWM-FL | -80.1675, 26.02917 | 0.14 | N |
| 618 | FLR000035022 BANYAN BAY MARINA | 4491 RAVENSWOOD RD RCRA-CESQG-US | -80.1675, 26.02917 | 0.14 | N |
| 619 | FLD980798698 PETROLEUM PRODUCTS CORP. | 14000 BLOCK PEMBROKE ROAD NPL-US | -80.1696, 25.9926 | 0.14 | S |
| 620 | FLD981030307 Delcor Industries Inc | 2331 Thomas St HWM-FL | -80.16306, 26.00528 | 0.15 | E |
| 621 | FLD981030307 DELCOR INDUSTRIES INC | 2331 THOMAS ST RCRA-NON-US | -80.16306, 26.00528 | 0.15 | E |
| 622 | 9804132 WESTWIND CONTRACTING INC | 3501 W HALLANDALE BEACH BLVD AST-FL | -80.17778, 25.98436 | 0.15 | W |
| 623 | PSO-0001115-MDD M-DCP&RD IVES ESTATES PARK | 20901 NE 16 AVE County-Others-FL | -80.16841, 25.97095 | 0.16 | SW |
| 624 | FLD089609606 A & A Warehousing Corp | 4200 N 29th Ave HWM-FL | -80.17306, 26.01444 | 0.16 | N |
| 625 | FLD089609606 A & A WAREHOUSING CORP | 4200 N 29TH AVE RCRA-NON-US | -80.17306, 26.01444 | 0.16 | N |
| 626 | FLR000047142 Florida DEP DSCP D099 #069500520 | 3735 Hollywood Blvd # DC HWM-FL | -80.18064, 26.01132 | 0.16 | W |
| 627 | 8502593 SHELL-FIRST COAST ENERGY #1826 | 1800 N PINE ISLAND RD ENF-Tanks-FL | -80.15611, 26.01167 | 0.18 | E |
| 628 | FLD981031719 Dry Clean USA | 12151 Taft St HWM-FL | -80.16222, 26.00417 | 0.2 | E |
| 629 | FLD981031719 DRY CLEAN USA | 12151 TAFT ST RCRA-NON-US | -80.16222, 26.00417 | 0.2 | Е |

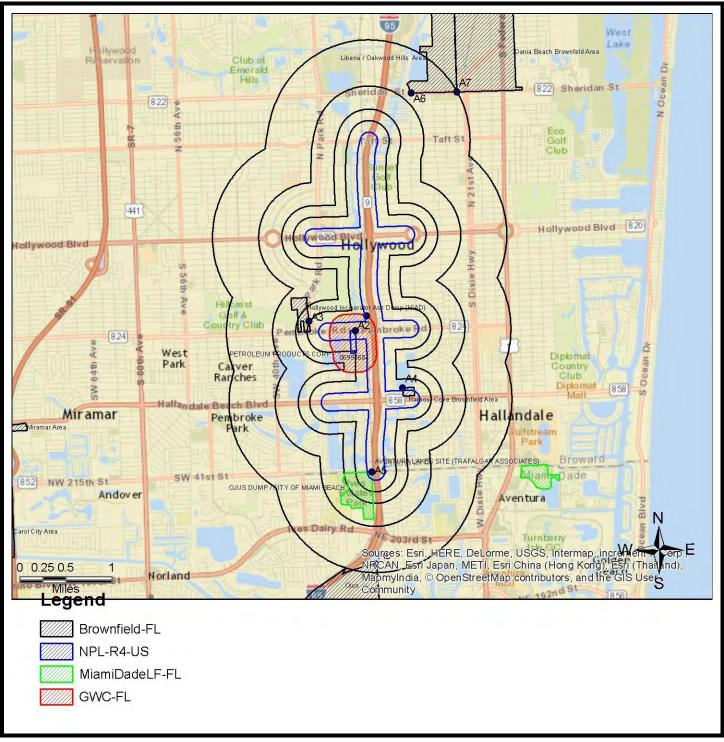


| MAP ID | MAP ID ID / SITE NAME ADDRESS / DATABASE | | AGENCY COORDINATES | DISTANCE (MILES) | DIRECTION |
|--------|--|---------------------------------------|------------------------|---------------------|-----------|
| 630 | 8622504 MEEKINS- BAMMAN PRESTRESS INC | 3700 PEMBROKE RD AST-FL | -80.17917, 25.995 | 0.22 | W |
| 630 | 8622504 MEEKINS- BAMMAN PRESTRESS INC | 3700 PEMBROKE RD UST-FL | -80.17917, 25.995 | 0.22 | W |
| 631 | GDO-0007287-MDD MIAMI-DADE COUNTY PARK & RECREATION\DBA | 20901 NE 16 AVE County-Others-FL | -80.16945, 25.97054 | 0.22 | SW |
| 631 | IW5-0019466-MDD IVES ESTATES PARK | 20901 NE 16 AVE County-Others-FL | -80.16945, 25.97054 | 0.22 | SW |
| 632 | FLR000214841 Hilti Distribution Center | 3275 SW 22nd St HWM-FL | -80.17545, 25.98908 | 0.22 | N |
| 633 | 8841442 MAY PLUMBING CO | 1251 S PARK RD UST-FL | -80.17717, 25.99967 | 0.23 | NW |
| 634 | 8622330 CEMEX - HOLLYWOOD READY-MIX | 3080 SHERIDAN ST AST-FL | -80.16903, 26.03031 | 0.24 | NW |
| 634 | 8622330 CEMEX - HOLLYWOOD READY-MIX | 3080 SHERIDAN ST UST-FL | -80.16903, 26.03031 | 0.24 | NW |
| 635 | 8504100 SEABOARD MARINE LTD | 1306 PORT BLVD ENF-Tanks-FL | -80.17278, 25.96222 | 0.81 | SW |
| 636 | 8622407 GULFSTREAM PARK RACING ASSOC | 901 S FEDERAL HWY ENF-Tanks-FL | -80.14444, 25.98889 | 0.89 | Е |
| 637 | 8628982 MIAMI DADE WATER & SEWER PUMP STA #423 | 2451 NE 203RD ST ENF-Tanks-FL | -80.15194, 25.96472 | 0.98 | SE |
| 637 | 8628982 Miami Dade Water & Sewer Pump Sta #423 | 2451 NE 203RD ST Hist-ENF-Tanks-FL | -80.1527, 25.9644 | 0.95 | SE |



POTENTIAL AREAS OF CONCERN/CONTAMINATION (MAP6)

Note: Locations shown may represent site boundaries, contamination plumes, or other information. See descriptions in the Listed Occurrence Details for more information.





LISTED OCCURRENCE DETAILS

| DATABASE | STATUS | DISTANCE | ELEVATION | MAP ID |
|---------------------------|--------|--------------|---------------------|---------|
| AST2-FL | Listed | Subject Site | 6 ft | 3 |
| SITE NAME | | | MAPS | ID |
| PEMBROOK RADIO TOWER-WKIS | | | <u>1</u> , <u>3</u> | 9700525 |
| ADDRESS | | | CITY | ZIP |
| 3324 PEMBROKE RD | | | HOLLYWOOD | 33021 |

DETAILS

Facility Information

URL: http://www.dep.state.fl.us/waste/categories/tanks/pages/first_inst.htm URL Instructions: Go to URL, Open First Portal, and Search in Cover Page Report.

Facility ID: 9700525 County: BROWARD

Facility Type: Fuel user/Non-retail (C)

DEP Contractor Owned: PND

Facility Status: OPEN

Facility Determination: Double Wall (DW)

Total Number of Tanks: 1

Total Number of Single Walled Tanks: 0
Total Number of Double Walled Tanks: 1
Total Number of Aboveground Storage Tanks: 1
Number of AST Single Walled Tanks: 0
Number of AST Double Walled Tanks: 1
Total Number of Undergro

Number of UST Single Walled Tanks: 0 Number of UST Double Walled Tanks: 0

Additional Tank Information Tank location: Aboveground

Alias: 2 Gallons: 1000

Content: Emerg Generator Diesel (${\sf G}$)

Install Date: 06/01/1999
Tank Status: In Service (U)
More Details Link



| DATABASE | STATUS | DISTANCE | ELEVATION | MAP ID | |
|-----------|------------------------------|--------------|-----------|---------|--|
| AST2-FL | Listed | Subject Site | 7 ft | 2 | |
| SITE NAME | | | MAPS | ID | |
| HOLLYWO | HOLLYWOOD CITY-POLICE GARAGE | | | 8622418 | |
| | ADDRESS | | | ZIP | |
| 325 | 3250 HOLLYWOOD BLVD | | | 33021 | |
| DETAILS | | | | | |

Facility Information

URL: http://www.dep.state.fl.us/waste/categories/tanks/pages/first_inst.htm URL Instructions: Go to URL, Open First Portal, and Search in Cover Page Report.

Facility ID: 8622418 County: BROWARD

Facility Type: Local Government (H) DEP Contractor Owned: CTY Facility Status: OPEN

Facility Determination: Double Wall (DW)

Total Number of Tanks: 2

Total Number of Single Walled Tanks: 0
Total Number of Double Walled Tanks: 2
Total Number of Aboveground Storage Tanks: 1
Number of AST Single Walled Tanks: 0
Number of AST Double Walled Tanks: 1
Total Number of Undergro

Number of UST Single Walled Tanks: 0 Number of UST Double Walled Tanks: 1

Additional Tank Information Tank location: Aboveground

Alias: 5 Gallons: 800

Content: Emerg Generator Diesel (G)

Install Date: 04/01/2009
Tank Status: In Service (U)
More Details Link



| DATABASE | STATUS | DISTANCE | ELEVATION | MAP ID |
|---------------------|---|--------------|-----------|---------|
| AST2-FL | Listed | Subject Site | 8 ft | 5 |
| SITE NAME | | | MAPS | ID |
| CONROY, SIMBER | CONROY, SIMBERG, GANNON, KREVANS & ABEL, PA | | | 8736630 |
| ADDRESS | | | CITY | ZIP |
| 3440 HOLLYWOOD BLVD | | | HOLLYWOOD | 33021 |
| 044 | O HOLLIWOOD BLVD | HOLLIWOOD | 33021 | |

Facility Information

URL: http://www.dep.state.fl.us/waste/categories/tanks/pages/first_inst.htm URL Instructions: Go to URL, Open First Portal, and Search in Cover Page Report.

Facility ID: 8736630 County: BROWARD

Facility Type: Fuel user/Non-retail (C)

DEP Contractor Owned: PND

Facility Status: OPEN

Facility Determination: Double Wall (DW)

Total Number of Tanks: 1

Total Number of Single Walled Tanks: 0
Total Number of Double Walled Tanks: 1
Total Number of Aboveground Storage Tanks: 1
Number of AST Single Walled Tanks: 0
Number of AST Double Walled Tanks: 1
Total Number of Undergro

Number of UST Single Walled Tanks: 0 Number of UST Double Walled Tanks: 0

Additional Tank Information Tank location: Aboveground

Alias: 5 Gallons: 1000

Content: Emerg Generator Diesel (G)

Install Date: 02/01/2005
Tank Status: In Service (U)
More Details Link



| DATABASE | STATUS | DISTANCE | ELEVATION | MAP ID |
|----------------------------|--------|--------------|---------------------|---------|
| AST2-FL | Listed | Subject Site | 8 ft | 4 |
| SITE NAME | | | MAPS | ID |
| HOLLYWOOD CITY -FIRE ST#31 | | | <u>1</u> , <u>3</u> | 9814352 |
| ADDRESS | | | CITY | ZIP |
| 3401 HOLLYWOOD BLVD | | | HOLLYWOOD | 33309 |

Facility Information

URL: http://www.dep.state.fl.us/waste/categories/tanks/pages/first_inst.htm URL Instructions: Go to URL, Open First Portal, and Search in Cover Page Report.

Facility ID: 9814352 County: BROWARD

Facility Type: Local Government (H) DEP Contractor Owned: PND Facility Status: OPEN

Facility Determination: Single Wall (SW)

Total Number of Tanks: 1

Total Number of Single Walled Tanks: 1
Total Number of Double Walled Tanks: 0
Total Number of Aboveground Storage Tanks: 1
Number of AST Single Walled Tanks: 1
Number of AST Double Walled Tanks: 0
Total Number of Undergro

Additional Tank Information

Number of UST Double Walled Tanks: 0

: Not Reported

| DATABASE | STATUS | DISTANCE | ELEVATION | MAP ID |
|-----------------------|--------|--------------|---------------------|---------|
| AST2-FL | Listed | Subject Site | 9 ft | 6 |
| SITE NAME | | | MAPS | ID |
| MCNICOL MIDDLE SCHOOL | | | <u>1</u> , <u>3</u> | 9810015 |
| ADDRESS | | | CITY | ZIP |
| 1602 S 27TH AVE | | | HOLLYWOOD | 33020 |



Facility Information

URL: http://www.dep.state.fl.us/waste/categories/tanks/pages/first_inst.htm URL Instructions: Go to URL, Open First Portal, and Search in Cover Page Report.

Facility ID: 9810015 County: BROWARD

Facility Type: County Government (I)
DEP Contractor Owned: PND

Facility Status: OPEN

Facility Determination: Double Wall (DW)

Total Number of Tanks: 1

Total Number of Single Walled Tanks: 0
Total Number of Double Walled Tanks: 1
Total Number of Aboveground Storage Tanks: 1
Number of AST Single Walled Tanks: 0
Number of AST Double Walled Tanks: 1
Total Number of Underground Storage Tanks: 0
Number of UST Single Walled Tanks: 0
Number of UST Double Walled Tanks: 0

Additional Tank Information Tank location: Aboveground

Alias: 1 Gallons: 5200

Content: Emerg Generator Diesel (G)

Install Date: 02/01/2008
Tank Status: In Service (U)
More Details Link

| DATABASE | STATUS | DISTANCE | ELEVATION | MAP ID |
|--------------------------------------|--------|--------------|---------------------|---------|
| AST2-FL | Listed | Subject Site | 6 ft | 1 |
| SITE NAME | | | MAPS | ID |
| HALLANDALE BEACH CITY I-95 PUMP STAT | | | <u>1</u> , <u>3</u> | 9809512 |
| ADDRESS | | | CITY | ZIP |
| 2001 SW 30TH AVE | | | HALLANDALE | 33009 |



Facility Information

URL: http://www.dep.state.fl.us/waste/categories/tanks/pages/first_inst.htm URL Instructions: Go to URL, Open First Portal, and Search in Cover Page Report.

Facility ID: 9809512 County: BROWARD

Facility Type: Local Government (H) DEP Contractor Owned: PND Facility Status: OPEN

Facility Determination: Double Wall (DW)

Total Number of Tanks: 1

Total Number of Single Walled Tanks: 0
Total Number of Double Walled Tanks: 1
Total Number of Aboveground Storage Tanks: 1
Number of AST Single Walled Tanks: 0
Number of AST Double Walled Tanks: 1
Total Number of Underground Storage Tanks: 0
Number of UST Single Walled Tanks: 0
Number of UST Double Walled Tanks: 0

Additional Tank Information Tank location: Aboveground

Alias: 1 Gallons: 5000

Content: Generator/Pump Diesel (H)

Install Date: 07/01/2007
Tank Status: In Service (U)
More Details Link

| DATABASE | STATUS | DISTANCE | ELEVATION | MAP ID |
|--------------------------------------|--------|---------------------|-----------|--------|
| AST-FL | Listed | Subject Site | 6 ft | 12 |
| SITE NAME | | MAPS | ID | |
| HALLANDALE BEACH CITY I-95 PUMP STAT | | <u>1</u> , <u>3</u> | 9809512 | |
| ADDRESS | | CITY | ZIP | |
| 2001 SW 30TH AVE | | HALLANDALE | 33009 | |



Facility and Tank

Oculus URL: http://depedms.dep.state.fl.us/Oculus/servlet/login?action=login

URL Instructions: Go to URL, Choose catalog of Storage Tanks, choose Search by Property, under Property, look for Facility-Site ID, enter Facility Id and

Search.

Facility ID: 9809512

County: 6

Facility Status: OPEN Facility Type: H

Type Description: Local Government

DEP CO: P

Score: Not Reported

Score Effective Date: Not Reported Score When Ranked: Not Reported

Operator: Not Reported Phone: Not Reported

Name Changed: Not Reported Address Changed: Not Reported

Section: Not Reported Township: Not Reported Range: Not Reported

Primary Related Party ID: Not Reported Primary RP Role: Not Reported

RP Begin Date: Not Reported
RP Name: Not Reported
RP Address1: Not Reported
RP Address2: Not Reported
RP City: Not Reported
RP State: Not Reported
More Details Link

| DATABASE | STATUS | DISTANCE | ELEVATION | MAP ID |
|---------------------------|--------|---------------------|-----------|--------|
| AST-FL | Listed | Subject Site | 6 ft | 8 |
| SITE NAME | | MAPS | ID | |
| PEMBROOK RADIO TOWER-WKIS | | <u>1</u> , <u>3</u> | 9700525 | |
| ADDRESS | | CITY | ZIP | |
| 3324 PEMBROKE RD | | HOLLYWOOD | 33021 | |



Facility and Tank

Oculus URL: http://depedms.dep.state.fl.us/Oculus/servlet/login?action=login

URL Instructions: Go to URL, Choose catalog of Storage Tanks, choose Search by Property, under Property, look for Facility-Site ID, enter Facility Id and

Search.

Facility ID: 9700525

County: 6

Facility Status: OPEN Facility Type: C

Type Description: Fuel user/Non-retail

DEP CO: P Score: 29

Score Effective Date: 7/16/2002 Score When Ranked: Not Reported Operator: GEORGE CORSO Phone: (954)815-0028 Name Changed: 3/21/2003 Address Changed: 3/21/2003 Section: Not Reported Township: Not Reported Range: Not Reported

Primary Related Party ID: 53396
Primary RP Role: ACCOUNT OWNER

RP Begin Date: 8/14/2002 RP Name: WPOW WQAM WKIS RP Address1: 194 NW 187TH ST RP Address2: Not Reported

RP City: MIAMI RP State: FL

| DATABASE | STATUS | DISTANCE | ELEVATION | MAP ID |
|-----------------------|--------|---------------------|-----------|--------|
| AST-FL | Listed | Subject Site | 9 ft | 9 |
| SITE NAME | | MAPS | ID | |
| TEXACO-PEMBROKE ROYAL | | <u>1</u> , <u>3</u> | 8625884 | |
| ADDRESS | | CITY | ZIP | |
| 2951 PEMBROKE RD | | HOLLYWOOD | 33020 | |



Facility and Tank

Oculus URL: http://depedms.dep.state.fl.us/Oculus/servlet/login?action=login

URL Instructions: Go to URL, Choose catalog of Storage Tanks, choose Search by Property, under Property, look for Facility-Site ID, enter Facility Id and

Search.

Facility ID: 8625884

County: 6

Facility Status: OPEN Facility Type: A

Type Description: Retail Station

DEP CO: P Score: 31

Score Effective Date: 11/4/1997 Score When Ranked: Not Reported Operator: PEMBROKE ROYAL TEXACO

Phone: (561)642-0100 Name Changed: Not Reported Address Changed: Not Reported

Section: Not Reported Township: Not Reported Range: Not Reported

Primary Related Party ID: 18796 Primary RP Role: ACCOUNT OWNER

RP Begin Date: 5/30/1986

RP Name: ROYAL PETROLEUM INC RP Address1: 6741 S MILITARY TRL

RP Address2: Not Reported RP City: LAKE WORTH

RP State: FL

| DATABASE | STATUS | DISTANCE | ELEVATION | MAP ID |
|------------------------------|--------|--------------|-----------|--------|
| AST-FL | Listed | Subject Site | 7 ft | 11 |
| SITE NAME | | MAPS | ID | |
| HOLLYWOOD CITY-POLICE GARAGE | | <u>1, 3</u> | 8622418 | |
| ADDRESS | | CITY | ZIP | |
| 3250 HOLLYWOOD BLVD | | HOLLYWOOD | 33021 | |



Facility and Tank

Oculus URL: http://depedms.dep.state.fl.us/Oculus/servlet/login?action=login

URL Instructions: Go to URL, Choose catalog of Storage Tanks, choose Search by Property, under Property, look for Facility-Site ID, enter Facility Id and

Search.

Facility ID: 8622418

County: 6

Facility Status: OPEN Facility Type: H

Type Description: Local Government

DEP CO: C Score: 60 Score Effective Date: 11/4/1997

Score When Ranked: Not Reported Operator: HOLLYWOOD CITY Phone: (954)921-3426 Name Changed: Not Reported Address Changed: 6/7/1999 Section: Not Reported Township: Not Reported Range: Not Reported

Primary Related Party ID: 10266
Primary RP Role: ACCOUNT OWNER

RP Begin Date: 6/24/2004 RP Name: HOLLYWOOD CITY RP Address1: PO BOX 229045

RP Address2: ATTN: JERMAINE EWING #119

RP City: HOLLYWOOD

RP State: FL

| DATABASE | STATUS | DISTANCE | ELEVATION | MAP ID |
|---|--------|---------------------|-----------|--------|
| AST-FL | Listed | Subject Site | 8 ft | 7 |
| SITE NAME | | | MAPS | ID |
| CONROY, SIMBERG, GANNON, KREVANS & ABEL, PA | | <u>1</u> , <u>3</u> | 8736630 | |
| ADDRESS | | CITY | ZIP | |
| 3440 HOLLYWOOD BLVD | | HOLLYWOOD | 33021 | |



Facility and Tank

Oculus URL: http://depedms.dep.state.fl.us/Oculus/servlet/login?action=login

URL Instructions: Go to URL, Choose catalog of Storage Tanks, choose Search by Property, under Property, look for Facility-Site ID, enter Facility Id and

Search.

Facility ID: 8736630

County: 6

Facility Status: OPEN Facility Type: C

Type Description: Fuel user/Non-retail

DEP CO: P

Score: Not Reported

Score Effective Date: Not Reported Score When Ranked: Not Reported

Operator: Not Reported Phone: Not Reported

Name Changed: Not Reported Address Changed: Not Reported

Section: Not Reported Township: Not Reported Range: Not Reported

Primary RP Role: Not Reported

Primary RP Role: Not Reported RP Begin Date: Not Reported RP Name: Not Reported RP Address1: Not Reported RP Address2: Not Reported RP City: Not Reported RP State: Not Reported More Details Link

| DATABASE | STATUS | DISTANCE | ELEVATION | MAP ID |
|----------------------------|--------|---------------------|-----------|--------|
| AST-FL | Listed | Subject Site | 10 ft | 13 |
| SITE NAME | | MAPS | ID | |
| HOLLYWOOD CITY -FIRE ST#31 | | <u>1</u> , <u>3</u> | 9814349 | |
| ADDRESS | | CITY | ZIP | |
| 3401 HOLLYWOOD BLVD | | HOLLYWOOD | 33021 | |



Facility and Tank

Oculus URL: http://depedms.dep.state.fl.us/Oculus/servlet/login?action=login

URL Instructions: Go to URL, Choose catalog of Storage Tanks, choose Search by Property, under Property, look for Facility-Site ID, enter Facility Id and

Search.

Facility ID: 9814349

County: 6

Facility Status: OPEN Facility Type: H

Type Description: Local Government

DEP CO: P

Score: Not Reported

Score Effective Date: Not Reported Score When Ranked: Not Reported

Operator: Not Reported Phone: Not Reported

Name Changed: Not Reported Address Changed: Not Reported

Section: Not Reported Township: Not Reported Range: Not Reported

Primary Related Party ID: Not Reported Primary RP Role: Not Reported

RP Role: Not Reported
RP Begin Date: Not Reported
RP Name: Not Reported
RP Address1: Not Reported
RP Address2: Not Reported
RP City: Not Reported
RP State: Not Reported
More Details Link

| DATABASE | STATUS | DISTANCE | ELEVATION | MAP ID |
|-----------------------|--------|---------------------|-----------|--------|
| AST-FL | Listed | Subject Site | 9 ft | 10 |
| SITE NAME | | MAPS | ID | |
| MCNICOL MIDDLE SCHOOL | | <u>1</u> , <u>3</u> | 9810015 | |
| ADDRESS | | CITY | ZIP | |
| 1602 S 27TH AVE | | HOLLYWOOD | 33020 | |



Facility and Tank

Oculus URL: http://depedms.dep.state.fl.us/Oculus/servlet/login?action=login

URL Instructions: Go to URL, Choose catalog of Storage Tanks, choose Search by Property, under Property, look for Facility-Site ID, enter Facility Id and

Search.

Facility ID: 9810015

County: 6

Facility Status: OPEN Facility Type: I

Type Description: County Government

DEP CO: P

Score: Not Reported

Score Effective Date: Not Reported Score When Ranked: Not Reported

Operator: Not Reported Phone: Not Reported

Name Changed: Not Reported Address Changed: Not Reported

Section: Not Reported Township: Not Reported Range: Not Reported

Primary Related Party ID: Not Reported Primary RP Role: Not Reported RP Begin Date: Not Reported

RP Name: Not Reported
RP Address1: Not Reported
RP Address2: Not Reported
RP City: Not Reported
RP State: Not Reported
More Details Link

| DATABASE | STATUS | DISTANCE | ELEVATION | MAP ID |
|---------------------------|--------|------------------|-------------|--------|
| BF-FL | BF-FL | Subject Site | 7 ft | 14 |
| SITE NAME | | MAPS | ID | |
| Harbour Cove Associates | | <u>1, 3</u> | BF060401001 | |
| ADDRESS | | CITY | ZIP | |
| 100 Northwest 9th Terrace | | HALLANDALE BEACH | 33009 | |



Brownfield Site Information

PDF URL: http://www.dep.state.fl.us/waste/quick_topics/publications/wc/brownfields/BSRAs/BF060401001_BSRA.pdf

Oculus URL: http://depedms.dep.state.fl.us/Oculus/servlet/login?action=login

Oculus URL Instructions: Go to URL, choose catalog of Waste Cleanup, choose Search by Property, under Property, look for Facility-Site ID, Enter Facility

ID and Search.

Site ID: BF060401001

Area Name: Harbour Cove Brownfield Area

Area ID: BF060401000 County: BROWARD District: Southeast CCD1 City ID: 1640 CC2 County ID: 6

DCC DEP District ID: SED Acreage: 7.181759 Remediation: ACTIVE

Verification: 2005-03-24T00:00:00.000Z

Comment: Broward County EPC wrote letter to PRFBSR rep (Mr. Michael Goldstein, Esq.) informing them the Natural Attenuation Monitoring Plan

Summary report (3rd Quarter dated Jan. 31, 2007) was reviewed. The Quarterly report was approved.

Date Stamp: 2007-07-11T00:00:00.000Z

Site Rehabilitation Completion Order (SRCO) Date: Not Reported

BSRA Issued Date: 2004-12-17T00:00:00.000Z

Comments: Broward County EPC wrote letter to PRFBSR rep (Mr. Michael Goldstein, Esq.) informing them the Natural Attenuation Monitoring Plan

Summary report (3rd Quarter dated Jan. 31, 2007) was reviewed. The Quarterly report was approved.

Source of GIS: Broward County GIS Collection Method Code: shp

GIS Collection Method: Graphic was copied and pasted from source shapefile(s).

X-Coordinate: 783789.1 Y-Coordinate: 226202.5

Agency Provided Latitude: 25.986335 Agency Provided Longitude: -80.16013

| DATABASE | STATUS | DISTANCE | ELEVATION | MAP ID |
|--------------------|--------|---------------------|-----------|--------|
| CF-FL | Listed | Subject Site | 8 ft | 22 |
| SITE NAME | | MAPS | ID | |
| FLOWERS BAKING CO | | <u>1</u> , <u>3</u> | 8622371 | |
| ADDRESS | | CITY | ZIP | |
| 3260 W PEMBROKE RD | | PEMBROKE PARK | 33009 | |



Program Site ID: 8622371 Name: FLOWERS BAKING CO Program Area: Petroleum Office / District: PCLP6 County: BROWARD Offsite Contamination: U

Project Manager: SINGLETON_D

Priority Score: 30

Remediation Status: ACTIVE
Date Known Off-Site: Not Reported

Datum: HARN

Collection Method: DPHO Program Eligible? (Y/N): Y

Program Ineligible? (Y/N): Not Reported

Agency Provided Longitude: -80.1717031388889 Agency Provided Latitude: 25.9954571666667

| DATABASE | STATUS | DISTANCE | ELEVATION | MAP ID |
|---------------------------|--------|---------------------|-----------|--------|
| CF-FL | Listed | Subject Site | 6 ft | 23 |
| SITE NAME | | | MAPS | ID |
| BRAKE & MUFFLER AUTHORITY | | <u>1</u> , <u>3</u> | 8732245 | |
| ADDRESS | | CITY | ZIP | |
| 801 W HALLANDALE BEACH RD | | HALLANDALE | 33009 | |



Program Site ID: 8732245

Name: BRAKE & MUFFLER AUTHORITY

Program Area: Petroleum Office / District: PCLP6 County: BROWARD Offsite Contamination: U Project Manager: GOMOLKA_J

Priority Score: 30

Remediation Status: ACTIVE
Date Known Off-Site: Not Reported

Datum: WGS84

Collection Method: DGPS Program Eligible? (Y/N): Y Program Ineligible? (Y/N): Y

Agency Provided Longitude: -80.15888475 Agency Provided Latitude: 25.9849461111111

| DATABASE | STATUS | DISTANCE | ELEVATION | MAP ID |
|--------------------------------|--------|---------------------|-----------|--------|
| CF-FL | Listed | Subject Site | 9 ft | 21 |
| SITE NAME | | | MAPS | ID |
| SHELL-FIRST COAST ENERGY #3828 | | <u>1</u> , <u>3</u> | 8502153 | |
| ADDRESS | | CITY | ZIP | |
| 2801 PEMBROKE RD | | HOLLYWOOD | 33020 | |



Program Site ID: 8502153

Name: SHELL-FIRST COAST ENERGY #3828

Program Area: Petroleum Office / District: PCLP6 County: BROWARD Offsite Contamination: N Project Manager: MOORE_JJ

Priority Score: 60

Remediation Status: ACTIVE Date Known Off-Site: Not Reported

Datum: HARN

Collection Method: DPHO Program Eligible? (Y/N): Y

Program Ineligible? (Y/N): Not Reported Agency Provided Longitude: -80.1630455 Agency Provided Latitude: 25.9963657222222

| DATABASE | STATUS | DISTANCE | ELEVATION | MAP ID |
|----------------------|--------|---------------------|-----------|--------|
| CF-FL | Listed | Subject Site | 6 ft | 24 |
| SITE NAME | | | MAPS | ID |
| MOBIL-HOLLYWOOD BLVD | | <u>1</u> , <u>3</u> | 8502126 | |
| ADDRESS | | CITY | ZIP | |
| 2911 HOLLYWOOD BLVD | | HOLLYWOOD | 33020 | |



Program Site ID: 8502126

Name: MOBIL-HOLLYWOOD BLVD

Program Area: Petroleum Office / District: PCLP6 County: BROWARD Offsite Contamination: U

Project Manager: FERNANDEZ_LO

Priority Score: 30

Remediation Status: ACTIVE
Date Known Off-Site: Not Reported

Datum: HARN

Collection Method: DPHO Program Eligible? (Y/N): Y Program Ineligible? (Y/N): Y

Agency Provided Longitude: -80.1656268333333 Agency Provided Latitude: 26.0114040277778

| DATABASE | STATUS | DISTANCE | ELEVATION | MAP ID |
|---------------------|--------|--------------|---------------------|---------|
| CF-FL | Listed | Subject Site | 8 ft | 18 |
| SITE NAME | | | MAPS | ID |
| DAVO AUTO CENTER | | | <u>1</u> , <u>3</u> | 8502583 |
| ADDRESS | | CITY | ZIP | |
| 2828 HOLLYWOOD BLVD | | HOLLYWOOD | 33020 | |



Program Site ID: 8502583
Name: DAVO AUTO CENTER
Program Area: Petroleum
Office / District: PCLP6
County: BROWARD
Offsite Contamination: U
Project Manager: MICKLE_FG

Priority Score: 30

Remediation Status: ACTIVE Date Known Off-Site: Not Reported

Datum: HARN

Collection Method: DPHO Program Eligible? (Y/N): Y

Program Ineligible? (Y/N): Not Reported

Agency Provided Longitude: -80.1644477777778
Agency Provided Latitude: 26.0106755277778

| DATABASE | STATUS | DISTANCE | ELEVATION | MAP ID |
|------------------------------|--------|--------------|---------------------|---------|
| CF-FL | Listed | Subject Site | 8 ft | 17 |
| SITE NAME | | | MAPS | ID |
| SUNOCO #0613-9968 | | | <u>1</u> , <u>3</u> | 8501699 |
| ADDRESS | | | CITY | ZIP |
| 3180 W HALLANDALE BEACH BLVD | | | HALLANDALE | 33009 |



Program Site ID: 8501699 Name: SUNOCO #0613-9968 Program Area: Petroleum Office / District: PCLP6 County: BROWARD Offsite Contamination: N

Project Manager: SINGLETON_D

Priority Score: 10

Remediation Status: ACTIVE
Date Known Off-Site: Not Reported

Datum: HARN

Collection Method: DPHO Program Eligible? (Y/N): Y

Program Ineligible? (Y/N): Not Reported Agency Provided Longitude: -80.1751615833333 Agency Provided Latitude: 25.9843415833333

| DATABASE | STATUS | DISTANCE | ELEVATION | MAP ID |
|--------------------------------|--------|--------------|---------------------|---------|
| CF-FL | Listed | Subject Site | 8 ft | 16 |
| SITE NAME | | | MAPS | ID |
| SHELL-FIRST COAST ENERGY #3829 | | | <u>1</u> , <u>3</u> | 8502526 |
| ADDRESS | | CITY | ZIP | |
| 2800 HOLLYWOOD BLVD | | HOLLYWOOD | 33020 | |



Program Site ID: 8502526

Name: SHELL-FIRST COAST ENERGY #3829

Program Area: Petroleum Office / District: PCLP6 County: BROWARD Offsite Contamination: U Project Manager: MOORE_JJ

Priority Score: 31

Remediation Status: ACTIVE Date Known Off-Site: Not Reported

Datum: HARN

Collection Method: DPHO Program Eligible? (Y/N): Y

Program Ineligible? (Y/N): Not Reported Agency Provided Longitude: -80.163434555556 Agency Provided Latitude: 26.0104623333333

| DATABASE | STATUS | DISTANCE | ELEVATION | MAP ID |
|------------------------------|--------|--------------|---------------------|--------------|
| CF-FL | Listed | Subject Site | 4 ft | 15 |
| SITE NAME | | | MAPS | ID |
| HOLLYWOOD CLEANERS - FORMER | | | <u>1</u> , <u>3</u> | 000069600136 |
| ADDRESS | | | CITY | ZIP |
| 3201 HOLLYWOOD BLVD BAY #448 | | | HOLLYWOOD | |



Program Site ID: 000069600136

Name: HOLLYWOOD CLEANERS - FORMER Program Area: Drycleaning (State Funded)

Office / District: SED County: Broward

Offsite Contamination: Not Reported

Project Manager: PERKINS-DAVIS, SHARONDA

Priority Score: Not Reported Remediation Status: Active Date Known Off-Site: Not Reported

Datum: 3

Collection Method: WGPS

Program Eligible? (Y/N): Not Reported Program Ineligible? (Y/N): Not Reported Agency Provided Longitude: -80.1729231944445 Agency Provided Latitude: 26.0109896388889

| DATABASE | STATUS | DISTANCE | ELEVATION | MAP ID |
|------------------------------|--------|--------------|---------------------|---------|
| CF-FL | Listed | Subject Site | 7 ft | 19 |
| SITE NAME | | | MAPS | ID |
| HB 1000-18 LLC | | | <u>1</u> , <u>3</u> | 8501728 |
| ADDRESS | | | CITY | ZIP |
| 1021 W HALLANDALE BEACH BLVD | | | HALLANDALE | 33009 |



Program Site ID: 8501728 Name: HB 1000-18 LLC Program Area: Petroleum Office / District: PCLP6 County: BROWARD Offsite Contamination: U Project Manager: MOORE_JJ

Priority Score: 30

Remediation Status: ACTIVE Date Known Off-Site: Not Reported

Datum: WGS84

Collection Method: DGPS Program Eligible? (Y/N): Y

Program Ineligible? (Y/N): Not Reported Agency Provided Longitude: -80.1624272777778 Agency Provided Latitude: 25.9846668333333

| DATABASE | STATUS | DISTANCE | ELEVATION | MAP ID |
|-----------------------------|--------|--------------|---------------------|---------|
| CF-FL | Listed | Subject Site | 6 ft | 20 |
| SITE NAME | | | MAPS | ID |
| HALLANDALE BEACH U-GAS | | | <u>1</u> , <u>3</u> | 8502072 |
| ADDRESS | | CITY | ZIP | |
| 999 W HALLANDALE BEACH BLVD | | HALLANDALE | 33009 | |



Program Site ID: 8502072

Name: HALLANDALE BEACH U-GAS

Program Area: Petroleum Office / District: PCLP6 County: BROWARD Offsite Contamination: U

Project Manager: VANLANDIN_DS

Priority Score: 27

Remediation Status: ACTIVE Date Known Off-Site: Not Reported

Datum: HARN

Collection Method: DPHO Program Eligible? (Y/N): Y

Program Ineligible? (Y/N): Not Reported

Agency Provided Longitude: -80.1613237777778 Agency Provided Latitude: 25.9845455833333

| DATABASE | STATUS | DISTANCE | ELEVATION | MAP ID |
|---------------------------|--------|---------------------|-----------|--------|
| Controls-FL | Listed | Subject Site | 7 ft | 27 |
| SITE NAME | | | MAPS | ID |
| HARBOUR COVE ASSOCIATES | | <u>1</u> , <u>3</u> | 27 | |
| ADDRESS | | CITY | ZIP | |
| 100 NORTHWEST 9TH TERRACE | | HALLANDALE BEACH | 33009 | |



Facility and Location Information

Oculus URL: http://depedms.dep.state.fl.us/Oculus/servlet/login?action=login

Oculus URL Instructions: Go to URL, choose catalog of Waste Cleanup, choose Search by Property, under Property, look for Facility-Site ID, Enter Facility

ID and Search.

Institutional Control Registry Database Site ID: 27

Foreign Key Site ID: Not Reported Foreign Key System ID: Not Reported

County Name: BROWARD Site ID: BF060401001

Section: 28 Township: 51S Range: 42E Book Number: 4651 Page Number: 1321 Parcel ID: 514228420400

GIS Acquisition Method: DPHO-DIGITAL ARIAL PHOTOGRAPHY WITH GROUND CONTROL

Legal Description: Not Reported Comments: Not Reported Latitude DMS: 25 59 10.65 Longitude DMS: 80 9 36.63 Area: Not Reported Length: Not Reported

Mechanism Information

Date Order Issued: Not Reported

Date Institutional Control Recorded: 4/21/2009 Date Institutional Control Amended: Not Reported

More Details Link

| DATABASE | STATUS | DISTANCE | ELEVATION | MAP ID |
|---------------------------------|--------|--------------|---------------|--------|
| Controls-FL | Listed | Subject Site | 9 ft | 25 |
| SITE NAME | | | MAPS | ID |
| SHORELINE FOUNDATIONS | | | <u>1, 3</u> | 6 |
| ADDRESS | | | CITY | ZIP |
| 3153 HALLANDALE BEACH BOULEVARD | | | PEMBROKE PARK | 33009 |



Facility and Location Information

Oculus URL: http://depedms.dep.state.fl.us/Oculus/servlet/login?action=login

Oculus URL Instructions: Go to URL, choose catalog of Waste Cleanup, choose Search by Property, under Property, look for Facility-Site ID, Enter Facility

ID and Search.

Institutional Control Registry Database Site ID: 6

Foreign Key Site ID: Not Reported Foreign Key System ID: Not Reported

County Name: BROWARD

Site ID: 8622450 Section: 29 Township: 51S Range: 42E

Book Number: 32863 Page Number: 1631-1635 Parcel ID: 514229100010

GIS Acquisition Method: DPHO-DIGITAL ARIAL PHOTOGRAPHY WITH GROUND CONTROL

Legal Description: The West 200 feet of the East 250 feet of the South 250 feet of the West 1/2 of the Northeast 1/4 of the Northwest of Section 20,

Township 51 South, Range 42 East less the South 50 for the easement know as State Road 824.

Comments: The use of under-ground water within the institutional control are for any purpose is prohibited

Latitude DMS: 25 59 6.48 Longitude DMS: 80 10 38.505

Area: Not Reported Length: Not Reported

Mechanism Information Date Order Issued: 4/11/2002

Date Institutional Control Recorded: 3/9/2002 Date Institutional Control Amended: Not Reported

More Details Link

| DATABASE | STATUS | DISTANCE | ELEVATION | MAP ID |
|------------------------------|--------|--------------|------------------|--------|
| Controls-FL | Listed | Subject Site | 4 ft | 26 |
| SITE NAME | | | MAPS | ID |
| GALLO MARBLE ENTERPRISES INC | | <u>1, 3</u> | 544 | |
| ADDRESS | | CITY | ZIP | |
| 500 ANSIN BOULEVARD | | | HALLANDALE BEACH | 33009 |



Facility and Location Information

Oculus URL: http://depedms.dep.state.fl.us/Oculus/servlet/login?action=login

Oculus URL Instructions: Go to URL, choose catalog of Waste Cleanup, choose Search by Property, under Property, look for Facility-Site ID, Enter Facility

ID and Search.

Institutional Control Registry Database Site ID: 544

Foreign Key Site ID: Not Reported Foreign Key System ID: Not Reported

County Name: BROWARD

Site ID: 8627989 Section: 21 Township: 51S Range: 42E

Book Number: 48292 Page Number: 1959 Parcel ID: 514221010091

GIS Acquisition Method: DPHO-DIGITAL ARIAL PHOTOGRAPHY WITH GROUND CONTROL

Legal Description: Not Reported

Comments: Ammonia contamination in groundwater.

Latitude DMS: 25 59 26.9188 Longitude DMS: 80 9 54.531

Area: Not Reported Length: Not Reported

Mechanism Information
Date Order Issued: 2/28/2012

Date Institutional Control Recorded: 11/8/2011 Date Institutional Control Amended: Not Reported

More Details Link

| DATABASE | STATUS | DISTANCE | ELEVATION | MAP ID |
|-----------------------|-----------|--------------|---------------------|--------------|
| County-AST-FL | Listed | Subject Site | 9 ft | 30 |
| | SITE NAME | | | ID |
| McNicol Middle School | | | <u>1</u> , <u>3</u> | 12247-01-BRO |
| ADDRESS | | | CITY | ZIP |
| 1602 S 27TH AVE | | | Hollywood | 33020 |



County: Broward

Responsible Agency: Pollution Prevention, Remediation and Air Quality Divisions of Broward County Website: http://dpep.broward.org/Enviros/default.aspx?PossePresentation=FacilitiesAdvancedSearch Website Instructions: Go to URL, under EPD Site Number enter Facility Number and Search.

Facility Number: 12247 DEP ID: 69810015

Alternate Location: Not Reported Tank Number: 12247-01

Install Date: 2/26/2008 6:25:21 PM

Tank Size: 5200 Construction: C. Steel

Content: G. Diesel; Emergency Generator

Status: U. In-Service Location: Above ground

| DATABASE | STATUS | DISTANCE | ELEVATION | MAP ID |
|------------------------------------|--------|--------------|---------------------|--------------|
| County-AST-FL | Listed | Subject Site | 10 ft | 33 |
| SITE NAME | | | MAPS | ID |
| City Of Hollywood-Fire Station #31 | | | <u>1</u> , <u>3</u> | 06605-01-BRO |
| ADDRESS | | CITY | ZIP | |
| 3401 HOLLYWOOD BLVD | | Hollywood | 33021 | |

DETAILS

County: Broward

Responsible Agency: Pollution Prevention, Remediation and Air Quality Divisions of Broward County Website: http://dpep.broward.org/Enviros/default.aspx?PossePresentation=FacilitiesAdvancedSearch Website Instructions: Go to URL, under EPD Site Number enter Facility Number and Search.

Facility Number: 06605 DEP ID: 69814349

Alternate Location: Not Reported Tank Number: 06605-01

Install Date: 1/2/2008 9:06:19 AM

Tank Size: 1200 Construction: C. Steel

Content: G. Diesel; Emergency Generator



| DATABASE | STATUS | DISTANCE | ELEVATION | MAP ID |
|-----------------------------|-----------|--------------|---------------------|--------------|
| County-AST-FL | Listed | Subject Site | 6 ft | 31 |
| | SITE NAME | | | ID |
| WKIS Main Transmitter Plant | | | <u>1</u> , <u>3</u> | 04706-01-BRO |
| | ADDRESS | | | ZIP |
| 3324 PEMBROKE RD | | | Pembroke Park | 33021 |
| DETAILS | | | | |

Responsible Agency: Pollution Prevention, Remediation and Air Quality Divisions of Broward County Website: http://dpep.broward.org/Enviros/default.aspx?PossePresentation=FacilitiesAdvancedSearch Website Instructions: Go to URL, under EPD Site Number enter Facility Number and Search.

Facility Number: 04706 DEP ID: 69700525

Alternate Location: Not Reported Tank Number: 04706-01 Install Date: 6/18/1999 Tank Size: 1000 Construction: C. Steel

Content: G. Diesel; Emergency Generator

| DATABASE | STATUS | DISTANCE | ELEVATION | MAP ID |
|---|-----------|--------------|---------------------|--------------|
| County-AST-FL | Listed | Subject Site | 7 ft | 28 |
| | SITE NAME | | | ID |
| City of Hollywood, Police Evidence Storage Facility | | | <u>1</u> , <u>3</u> | 00448-02-BRO |
| ADDRESS | | | CITY | ZIP |
| 3250 HOLLYWOOD BLVD | | | Hollywood | 33021 |



County: Broward

Responsible Agency: Pollution Prevention, Remediation and Air Quality Divisions of Broward County Website: http://dpep.broward.org/Enviros/default.aspx?PossePresentation=FacilitiesAdvancedSearch Website Instructions: Go to URL, under EPD Site Number enter Facility Number and Search.

Facility Number: 00448 DEP ID: 68622418

Alternate Location: Not Reported

Tank Number: 00448-02 Install Date: 4/1/2009 4:13:51 PM

Tank Size: 800 Construction: C. Steel

Content: G. Diesel; Emergency Generator

Status: U. In-Service Location: Above ground

| DATABASE | STATUS | DISTANCE | ELEVATION | MAP ID |
|------------------|--------------------------------------|--------------|------------------|--------------|
| County-AST-FL | Listed | Subject Site | 6 ft | 32 |
| | SITE NAME | | | ID |
| City of H | City of Hallandale I-95 Pump Station | | | 06111-01-BRO |
| ADDRESS | | | CITY | ZIP |
| 2001 SW 30TH AVE | | | Hallandale Beach | 33009 |

DETAILS

County: Broward

Responsible Agency: Pollution Prevention, Remediation and Air Quality Divisions of Broward County Website: http://dpep.broward.org/Enviros/default.aspx?PossePresentation=FacilitiesAdvancedSearch Website Instructions: Go to URL, under EPD Site Number enter Facility Number and Search.

Facility Number: 06111 DEP ID: 69809512

Alternate Location: N.W. Corner Of Hallandale Beach Boulevard & S.W. 30 Avenue

Tank Number: 06111-01

Install Date: 8/23/2007 6:37:53 PM

Tank Size: 5000 Construction: C. Steel

Content: G. Diesel; Emergency Generator



| DATABASE | STATUS | DISTANCE | ELEVATION | MAP ID | |
|---------------------|---|--------------|-----------|--------------|--|
| County-AST-FL | Listed | Subject Site | 8 ft | 29 | |
| | SITE NAME | | | ID | |
| City of Holly | City of Hollywood - Water Treatment Plant | | | 00591-02-BRO | |
| | ADDRESS | | | ZIP | |
| 3441 HOLLYWOOD BLVD | | | Hollywood | 33021 | |
| DETAILS | | | | | |

Responsible Agency: Pollution Prevention, Remediation and Air Quality Divisions of Broward County Website: http://dpep.broward.org/Enviros/default.aspx?PossePresentation=FacilitiesAdvancedSearch Website Instructions: Go to URL, under EPD Site Number enter Facility Number and Search.

Facility Number: 00591 DEP ID: 68622400

Alternate Location: Not Reported Tank Number: 00591-02 Install Date: 1/1/1994 Tank Size: 1000 Construction: C. Steel

Content: R. Ammonia Compound

| DATABASE | STATUS | DISTANCE | ELEVATION | MAP ID |
|--------------------------|--------|--------------|---------------------|--------------|
| County-AST-FL | Listed | Subject Site | 8 ft | 34 |
| SITE NAME | | | MAPS | ID |
| Venture Corporate Center | | | <u>1</u> , <u>3</u> | 08300-01-BRO |
| ADDRESS | | | CITY | ZIP |
| 3440 HOLLYWOOD BLVD | | | Hollywood | 33021 |



County: Broward

Responsible Agency: Pollution Prevention, Remediation and Air Quality Divisions of Broward County Website: http://dpep.broward.org/Enviros/default.aspx?PossePresentation=FacilitiesAdvancedSearch

Website Instructions: Go to URL, under EPD Site Number enter Facility Number and Search.

Facility Number: 08300 DEP ID: 68736630

Alternate Location: Not Reported Tank Number: 08300-01

Install Date: 8/31/2008 8:00:00 PM

Tank Size: 1000 Construction: C. Steel

Content: G. Diesel; Emergency Generator Status: 1. Installation / Modification; Out-of-Service

Location: Above ground

| DATABASE | STATUS | DISTANCE | ELEVATION | MAP ID |
|------------------|--|--------------|---------------|-----------|
| County-Others-FL | Listed | Subject Site | 7 ft | 98 |
| | SITE NAME | | | ID |
| Finishing Touc | Finishing Touch Paint & Body Shop Corp., The | | | 07753-BRO |
| ADDRESS | | | CITY | ZIP |
| 1859 SW 31ST AVE | | | Pembroke Park | 33009 |

DETAILS

County: Broward

Website: http://dpep.broward.org/Enviros/default.aspx?PossePresentation=FacilityNumberSearch Go to this website and search using the facility number for more site information.

Responsible Agency: Pollution Prevention, Remediation and Air Quality Division of Broward County

Type: Hazardous Material Sites

 ${\tt URL: http://dpep.broward.org/Enviros/default.aspx?PossePresentation=FacilitiesAdvancedSearch} \\$ URL Instructions: Go to URL, enter Facility Number under EPD Site Number and Click Search.

Facility Number: 07753



| DATABASE | STATUS | DISTANCE | ELEVATION | MAP ID |
|------------------|-----------------------|--------------|---------------|-----------|
| County-Others-FL | Listed | Subject Site | 3 ft | 47 |
| | SITE NAME | | | ID |
| R | Racetrac Station #491 | | | 02341-BRO |
| ADDRESS | | | CITY | ZIP |
| 3031 SW 31ST AVE | | | Pembroke Park | 33009 |

County: Broward

Website: http://dpep.broward.org/Enviros/default.aspx?PossePresentation=FacilityNumberSearch Go to this website and search using the facility number for more site information.

Responsible Agency: Pollution Prevention, Remediation and Air Quality Division of Broward County

Type: Hazardous Material Sites

URL: http://dpep.broward.org/Enviros/default.aspx?PossePresentation=FacilitiesAdvancedSearch URL Instructions: Go to URL, enter Facility Number under EPD Site Number and Click Search.

Facility Number: 02341

Alternate Location: Not Reported

| DATABASE | STATUS | DISTANCE | ELEVATION | MAP ID |
|------------------------------|-----------|--------------|---------------|-----------|
| County-Others-FL | Listed | Subject Site | 8 ft | 48 |
| | SITE NAME | | | ID |
| | Westar | | | 02305-BRO |
| ADDRESS | | | CITY | ZIP |
| 3180 W HALLANDALE BEACH BLVD | | | Pembroke Park | 33009 |

DETAILS

County: Broward

Website: http://dpep.broward.org/Enviros/default.aspx?PossePresentation=FacilityNumberSearch Go to this website and search using the facility number for more site information.

Responsible Agency: Pollution Prevention, Remediation and Air Quality Division of Broward County

Type: Hazardous Material Sites

URL: http://dpep.broward.org/Enviros/default.aspx?PossePresentation=FacilitiesAdvancedSearch URL Instructions: Go to URL, enter Facility Number under EPD Site Number and Click Search.

Facility Number: 02305



| DATABASE | STATUS | DISTANCE | ELEVATION | MAP ID |
|------------------|------------------------|--------------|-----------|-----------|
| County-Others-FL | Listed | Subject Site | 9 ft | 54 |
| | SITE NAME | | | ID |
| Ad | Advanced Systems, Inc. | | | 01571-BRO |
| ADDRESS | | | CITY | ZIP |
| 1415 S 30TH AVE | | | Hollywood | 33020 |

County: Broward

Website: http://dpep.broward.org/Enviros/default.aspx?PossePresentation=FacilityNumberSearch Go to this website and search using the facility number for more site information.

Responsible Agency: Pollution Prevention, Remediation and Air Quality Division of Broward County

Type: Hazardous Material Sites

URL: http://dpep.broward.org/Enviros/default.aspx?PossePresentation=FacilitiesAdvancedSearch URL Instructions: Go to URL, enter Facility Number under EPD Site Number and Click Search.

Facility Number: 01571

Alternate Location: Not Reported

| DATABASE | STATUS | DISTANCE | ELEVATION | MAP ID |
|-----------------------------|---------------|--------------|------------------|-----------|
| County-Others-FL | Listed | Subject Site | 6 ft | 66 |
| | SITE NAME | | | ID |
| | Brake Kingdom | | | 02767-BRO |
| ADDRESS | | | CITY | ZIP |
| 915 W HALLANDALE BEACH BLVD | | | Hallandale Beach | 33009 |

DETAILS

County: Broward

Website: http://dpep.broward.org/Enviros/default.aspx?PossePresentation=FacilityNumberSearch Go to this website and search using the facility number for more site information.

Responsible Agency: Pollution Prevention, Remediation and Air Quality Division of Broward County

Type: Hazardous Material Sites

URL: http://dpep.broward.org/Enviros/default.aspx?PossePresentation=FacilitiesAdvancedSearch URL Instructions: Go to URL, enter Facility Number under EPD Site Number and Click Search.

Facility Number: 02767

Alternate Location: Not Reported



| DATABASE | STATUS | DISTANCE | ELEVATION | MAP ID | | |
|------------------|----------------------|--------------|------------------|-----------|--|--|
| County-Others-FL | Listed | Subject Site | 5 ft | 88 | | |
| SITE NAME | | | MAPS | ID | | |
| | Cycle Race Tek, Inc. | | | 05559-BRO | | |
| | ADDRESS | | | ZIP | | |
| 400 ANSIN BLVD | | | Hallandale Beach | 33009 | | |
| | DETAILS | | | | | |

Website: http://dpep.broward.org/Enviros/default.aspx?PossePresentation=FacilityNumberSearch Go to this website and search using the facility number for more site information.

Responsible Agency: Pollution Prevention, Remediation and Air Quality Division of Broward County

Type: Hazardous Material Sites

URL: http://dpep.broward.org/Enviros/default.aspx?PossePresentation=FacilitiesAdvancedSearch URL Instructions: Go to URL, enter Facility Number under EPD Site Number and Click Search.

Facility Number: 05559

Alternate Location: Not Reported

| DATABASE | STATUS | DISTANCE | ELEVATION | MAP ID |
|------------------|------------------------------|------------------|-----------|-----------|
| County-Others-FL | Listed | Subject Site | 6 ft | 46 |
| | SITE NAME | | | ID |
| Halla | Hallandale Auto Center, Inc. | | | 02498-BRO |
| ADDRESS | | CITY | ZIP | |
| 99 SW 10TH AVE | | Hallandale Beach | 33009 | |

DETAILS

County: Broward

Website: http://dpep.broward.org/Enviros/default.aspx?PossePresentation=FacilityNumberSearch Go to this website and search using the facility number for more site information.

Responsible Agency: Pollution Prevention, Remediation and Air Quality Division of Broward County

Type: Hazardous Material Sites

URL: http://dpep.broward.org/Enviros/default.aspx?PossePresentation=FacilitiesAdvancedSearch URL Instructions: Go to URL, enter Facility Number under EPD Site Number and Click Search.

Facility Number: 02498

Alternate Location: Not Reported



| DATABASE | STATUS | DISTANCE | ELEVATION | MAP ID |
|---------------------|---------------------------------|--------------|-----------|-----------|
| County-Others-FL | Listed | Subject Site | 6 ft | 45 |
| | SITE NAME | | | ID |
| Miami H | Miami Herald Publishing Company | | | 02551-BRO |
| | ADDRESS | | | ZIP |
| 3325 HOLLYWOOD BLVD | | | Hollywood | 33021 |
| DETAILS | | | | |

Website: http://dpep.broward.org/Enviros/default.aspx?PossePresentation=FacilityNumberSearch Go to this website and search using the facility number for more site information.

Responsible Agency: Pollution Prevention, Remediation and Air Quality Division of Broward County

Type: Hazardous Material Sites

URL: http://dpep.broward.org/Enviros/default.aspx?PossePresentation=FacilitiesAdvancedSearch URL Instructions: Go to URL, enter Facility Number under EPD Site Number and Click Search.

Facility Number: 02551

Alternate Location: Not Reported

| DATABASE | STATUS | DISTANCE | ELEVATION | MAP ID |
|---------------------|-------------------------------|--------------|-----------|-----------|
| County-Others-FL | Listed | Subject Site | 7 ft | 50 |
| | SITE NAME | | | ID |
| T-Mob | T-Mobile USA, Inc - Omid Corp | | | 07834-BRO |
| ADDRESS | | | CITY | ZIP |
| 2835 HOLLYWOOD BLVD | | | Hollywood | 33021 |

DETAILS

County: Broward

Website: http://dpep.broward.org/Enviros/default.aspx?PossePresentation=FacilityNumberSearch Go to this website and search using the facility number for more site information.

Responsible Agency: Pollution Prevention, Remediation and Air Quality Division of Broward County

Type: Hazardous Material Sites

URL: http://dpep.broward.org/Enviros/default.aspx?PossePresentation=FacilitiesAdvancedSearch URL Instructions: Go to URL, enter Facility Number under EPD Site Number and Click Search.

Facility Number: 07834

Alternate Location: Not Reported



| DATABASE | STATUS | DISTANCE | ELEVATION | MAP ID |
|------------------|----------------------|--------------|------------------|-----------|
| County-Others-FL | Listed | Subject Site | 4 ft | 69 |
| SITE NAME | | | MAPS | ID |
| | Speed Injected, Inc. | | | 02746-BRO |
| | ADDRESS | | CITY | ZIP |
| 315 ANSIN BLVD | | | Hallandale Beach | 33009 |

County: Broward

Website: http://dpep.broward.org/Enviros/default.aspx?PossePresentation=FacilityNumberSearch Go to this website and search using the facility number for more site information.

Responsible Agency: Pollution Prevention, Remediation and Air Quality Division of Broward County

Type: Hazardous Material Sites

URL: http://dpep.broward.org/Enviros/default.aspx?PossePresentation=FacilitiesAdvancedSearch URL Instructions: Go to URL, enter Facility Number under EPD Site Number and Click Search.

Facility Number: 02746

Alternate Location: Not Reported

| DATABASE | STATUS | DISTANCE | ELEVATION | MAP ID |
|------------------|-----------------------------|--------------|------------------|-----------|
| County-Others-FL | Listed | Subject Site | 5 ft | 36 |
| | SITE NAME | | | ID |
| Globa | Global Supply Company, Inc. | | | 01194-BRO |
| ADDRESS | | CITY | ZIP | |
| 590 ANSIN BLVD | | | Hallandale Beach | 33009 |

DETAILS

County: Broward

Website: http://dpep.broward.org/Enviros/default.aspx?PossePresentation=FacilityNumberSearch Go to this website and search using the facility number for more site information.

Responsible Agency: Pollution Prevention, Remediation and Air Quality Division of Broward County

Type: Hazardous Material Sites

URL: http://dpep.broward.org/Enviros/default.aspx?PossePresentation=FacilitiesAdvancedSearch URL Instructions: Go to URL, enter Facility Number under EPD Site Number and Click Search.

Facility Number: 01194

Alternate Location: Not Reported



| DATABASE | STATUS | DISTANCE | ELEVATION | MAP ID |
|------------------|---|--------------|------------------|-----------|
| County-Others-FL | Listed | Subject Site | 5 ft | 106 |
| | SITE NAME | | | ID |
| T-Mobile US | T-Mobile USA, Inc - Omnipoint Switch Office | | | 07734-BRO |
| | ADDRESS | | | ZIP |
| 600 ANSIN BLVD | | | Hallandale Beach | 33009 |

County: Broward

Website: http://dpep.broward.org/Enviros/default.aspx?PossePresentation=FacilityNumberSearch Go to this website and search using the facility number for more site information.

Responsible Agency: Pollution Prevention, Remediation and Air Quality Division of Broward County

Type: Hazardous Material Sites

URL: http://dpep.broward.org/Enviros/default.aspx?PossePresentation=FacilitiesAdvancedSearch URL Instructions: Go to URL, enter Facility Number under EPD Site Number and Click Search.

Facility Number: 07734

Alternate Location: Not Reported

| DATABASE | STATUS | DISTANCE | ELEVATION | MAP ID |
|---------------------|--------------------------------------|--------------|-----------|-----------|
| County-Others-FL | Listed | Subject Site | 7 ft | 65 |
| | SITE NAME | | | ID |
| Goodyear 1 | Goodyear Tire & Rubber Company #2544 | | | 01348-BRO |
| | ADDRESS | | | ZIP |
| 2825 HOLLYWOOD BLVD | | | Hollywood | 33020 |

DETAILS

County: Broward

Website: http://dpep.broward.org/Enviros/default.aspx?PossePresentation=FacilityNumberSearch Go to this website and search using the facility number for more site information.

Responsible Agency: Pollution Prevention, Remediation and Air Quality Division of Broward County

Type: Hazardous Material Sites

URL: http://dpep.broward.org/Enviros/default.aspx?PossePresentation=FacilitiesAdvancedSearch URL Instructions: Go to URL, enter Facility Number under EPD Site Number and Click Search.

Facility Number: 01348



| DATABASE | STATUS | DISTANCE | ELEVATION | MAP ID |
|------------------|-------------------------------|------------------|-----------|-----------|
| County-Others-FL | Listed | Subject Site | 5 ft | 126 |
| SITE NAME | | | MAPS | ID |
| James | James Lanier Education Center | | | 07879-BRO |
| | ADDRESS | | CITY | ZIP |
| 1050 NW 7TH CT | | Hallandale Beach | 33009 | |

County: Broward

Website: http://dpep.broward.org/Enviros/default.aspx?PossePresentation=FacilityNumberSearch Go to this website and search using the facility number for more site information.

Responsible Agency: Pollution Prevention, Remediation and Air Quality Division of Broward County

Type: Hazardous Material Sites

URL: http://dpep.broward.org/Enviros/default.aspx?PossePresentation=FacilitiesAdvancedSearch URL Instructions: Go to URL, enter Facility Number under EPD Site Number and Click Search.

Facility Number: 07879

Alternate Location: Not Reported

| DATABASE | STATUS | DISTANCE | ELEVATION | MAP ID |
|------------------|----------------------------------|--------------|------------------|-----------|
| County-Others-FL | Listed | Subject Site | 8 ft | 58 |
| | SITE NAME | | | ID |
| Megacent | Megacenter Hallandale-SPEC SPACE | | | 16680-BRO |
| | ADDRESS | | | ZIP |
| 1000 PEMBROKE RD | | | Hallandale Beach | 33009 |

DETAILS

County: Broward

Website: http://dpep.broward.org/Enviros/default.aspx?PossePresentation=FacilityNumberSearch Go to this website and search using the facility number for more site information.

Responsible Agency: Pollution Prevention, Remediation and Air Quality Division of Broward County

Type: Hazardous Material Sites

URL: http://dpep.broward.org/Enviros/default.aspx?PossePresentation=FacilitiesAdvancedSearch URL Instructions: Go to URL, enter Facility Number under EPD Site Number and Click Search.

Facility Number: 16680

Alternate Location: Not Reported



| DATABASE | STATUS | DISTANCE | ELEVATION | MAP ID |
|------------------|------------------------------------|---------------|-----------|-----------|
| County-Others-FL | Listed | Subject Site | 5 ft | 77 |
| | SITE NAME | | | ID |
| Florida | Florida Waterproofing Supply, Inc. | | | 01343-BRO |
| | ADDRESS | | CITY | ZIP |
| 2840 S PARK RD | | Pembroke Park | 33009 | |

County: Broward

Website: http://dpep.broward.org/Enviros/default.aspx?PossePresentation=FacilityNumberSearch Go to this website and search using the facility number for more site information.

Responsible Agency: Pollution Prevention, Remediation and Air Quality Division of Broward County

Type: Hazardous Material Sites

URL: http://dpep.broward.org/Enviros/default.aspx?PossePresentation=FacilitiesAdvancedSearch URL Instructions: Go to URL, enter Facility Number under EPD Site Number and Click Search.

Facility Number: 01343

Alternate Location: Not Reported

| DATABASE | STATUS | DISTANCE | ELEVATION | MAP ID |
|---------------------|--------|--------------|---------------------|-----------|
| County-Others-FL | Listed | Subject Site | 8 ft | 43 |
| SITE NAME | | | MAPS | ID |
| Hardee's Tire | | | <u>1</u> , <u>3</u> | 01354-BRO |
| ADDRESS | | | CITY | ZIP |
| 2705 HOLLYWOOD BLVD | | | Hollywood | 33020 |

DETAILS

County: Broward

Website: http://dpep.broward.org/Enviros/default.aspx?PossePresentation=FacilityNumberSearch Go to this website and search using the facility number for more site information.

Responsible Agency: Pollution Prevention, Remediation and Air Quality Division of Broward County

Type: Hazardous Material Sites

URL: http://dpep.broward.org/Enviros/default.aspx?PossePresentation=FacilitiesAdvancedSearch URL Instructions: Go to URL, enter Facility Number under EPD Site Number and Click Search.

Facility Number: 01354



| DATABASE | STATUS | DISTANCE | ELEVATION | MAP ID |
|------------------|-----------------------------|--------------|---------------------|-----------|
| County-Others-FL | Listed | Subject Site | 8 ft | 70 |
| | SITE NAME | | | ID |
| Steve | Stevens Auto Service Center | | <u>1</u> , <u>3</u> | 01535-BRO |
| ADDRESS | | | CITY | ZIP |
| 2829 PEMBROKE RD | | Hollywood | 33020 | |

County: Broward

Website: http://dpep.broward.org/Enviros/default.aspx?PossePresentation=FacilityNumberSearch Go to this website and search using the facility number for more site information.

Responsible Agency: Pollution Prevention, Remediation and Air Quality Division of Broward County

Type: Hazardous Material Sites

URL: http://dpep.broward.org/Enviros/default.aspx?PossePresentation=FacilitiesAdvancedSearch URL Instructions: Go to URL, enter Facility Number under EPD Site Number and Click Search.

Facility Number: 01535

Alternate Location: Not Reported

| DATABASE | STATUS | DISTANCE | ELEVATION | MAP ID |
|------------------|--------------------------------|--------------|---------------|-----------|
| County-Others-FL | Listed | Subject Site | 8 ft | 76 |
| | SITE NAME | | | ID |
| Florid | Florida State Recycling Center | | | 15602-BRO |
| ADDRESS | | | CITY | ZIP |
| 1805 SW 31ST AVE | | | Pembroke Park | 33009 |

DETAILS

County: Broward

Website: http://dpep.broward.org/Enviros/default.aspx?PossePresentation=FacilityNumberSearch Go to this website and search using the facility number for more site information.

Responsible Agency: Pollution Prevention, Remediation and Air Quality Division of Broward County

Type: Hazardous Material Sites

URL: http://dpep.broward.org/Enviros/default.aspx?PossePresentation=FacilitiesAdvancedSearch URL Instructions: Go to URL, enter Facility Number under EPD Site Number and Click Search.

Facility Number: 15602



| DATABASE | STATUS | DISTANCE | ELEVATION | MAP ID | |
|-----------------------------|-------------------------|--------------|------------------|-----------|--|
| County-Others-FL | Listed | Subject Site | 6 ft | 74 | |
| | SITE NAME | | | ID | |
| Me | Mercedes Service Center | | | 15063-BRO | |
| | ADDRESS | | | ZIP | |
| 911 W HALLANDALE BEACH BLVD | | | Hallandale Beach | 33009 | |
| | DETAILS | | | | |

Website: http://dpep.broward.org/Enviros/default.aspx?PossePresentation=FacilityNumberSearch Go to this website and search using the facility number for more site information.

Responsible Agency: Pollution Prevention, Remediation and Air Quality Division of Broward County

Type: Hazardous Material Sites

URL: http://dpep.broward.org/Enviros/default.aspx?PossePresentation=FacilitiesAdvancedSearch URL Instructions: Go to URL, enter Facility Number under EPD Site Number and Click Search.

Facility Number: 15063

Alternate Location: Not Reported

| DATABASE | STATUS | DISTANCE | ELEVATION | MAP ID |
|------------------|---------------------|--------------|------------------|-----------|
| County-Others-FL | Listed | Subject Site | 5 ft | 73 |
| | SITE NAME | | | ID |
| Т | T-Mobile - 6MD1459C | | | 15260-BRO |
| | ADDRESS | | | ZIP |
| 850 SW 11TH CT | | | Hallandale Beach | 33009 |

DETAILS

County: Broward

Website: http://dpep.broward.org/Enviros/default.aspx?PossePresentation=FacilityNumberSearch Go to this website and search using the facility number for more site information.

Responsible Agency: Pollution Prevention, Remediation and Air Quality Division of Broward County

Type: Hazardous Material Sites

URL: http://dpep.broward.org/Enviros/default.aspx?PossePresentation=FacilitiesAdvancedSearch URL Instructions: Go to URL, enter Facility Number under EPD Site Number and Click Search.

Facility Number: 15260



| DATABASE | STATUS | DISTANCE | ELEVATION | MAP ID |
|---------------------|----------------------------------|--------------|-----------|-----------|
| County-Others-FL | Listed | Subject Site | 9 ft | 71 |
| | SITE NAME | | | ID |
| World E | World Best Dry Cleaning Services | | | 15445-BRO |
| | ADDRESS | | | ZIP |
| 2654 HOLLYWOOD BLVD | | | Hollywood | 33020 |
| DETAILS | | | | |

Website: http://dpep.broward.org/Enviros/default.aspx?PossePresentation=FacilityNumberSearch Go to this website and search using the facility number for more site information.

Responsible Agency: Pollution Prevention, Remediation and Air Quality Division of Broward County

Type: Hazardous Material Sites

URL: http://dpep.broward.org/Enviros/default.aspx?PossePresentation=FacilitiesAdvancedSearch URL Instructions: Go to URL, enter Facility Number under EPD Site Number and Click Search.

Facility Number: 15445

Alternate Location: Not Reported

| DATABASE | STATUS | DISTANCE | ELEVATION | MAP ID |
|---------------------|------------------------------------|--------------|-------------|-----------|
| County-Others-FL | Listed | Subject Site | 8 ft | 62 |
| | SITE NAME | | | ID |
| Hunter F | Hunter Photographic Services, Inc. | | <u>1, 3</u> | 01886-BRO |
| | ADDRESS | | CITY | ZIP |
| 2743 HOLLYWOOD BLVD | | Hollywood | 33020 | |

DETAILS

County: Broward

Website: http://dpep.broward.org/Enviros/default.aspx?PossePresentation=FacilityNumberSearch Go to this website and search using the facility number for more site information.

Responsible Agency: Pollution Prevention, Remediation and Air Quality Division of Broward County

Type: Hazardous Material Sites

URL: http://dpep.broward.org/Enviros/default.aspx?PossePresentation=FacilitiesAdvancedSearch URL Instructions: Go to URL, enter Facility Number under EPD Site Number and Click Search.

Facility Number: 01886

Alternate Location: Not Reported



| DATABASE | STATUS | DISTANCE | ELEVATION | MAP ID | |
|------------------|-------------------------|--------------|---------------|-----------|--|
| County-Others-FL | Listed | Subject Site | 5 ft | 44 | |
| | SITE NAME | | | ID | |
| Bud | Budget Equipment Rental | | | 14043-BRO | |
| | ADDRESS | | | ZIP | |
| 2512 SW 30TH AVE | | | Pembroke Park | 33009 | |
| | DETAILS | | | | |

Website: http://dpep.broward.org/Enviros/default.aspx?PossePresentation=FacilityNumberSearch Go to this website and search using the facility number for more site information.

for more site information.

Responsible Agency: Pollution Prevention, Remediation and Air Quality Division of Broward County

Type: Hazardous Material Sites

URL: http://dpep.broward.org/Enviros/default.aspx?PossePresentation=FacilitiesAdvancedSearch URL Instructions: Go to URL, enter Facility Number under EPD Site Number and Click Search.

Facility Number: 14043

Alternate Location: Not Reported

| DATABASE | STATUS | DISTANCE | ELEVATION | MAP ID |
|------------------|--------------------------|--------------|-----------|-----------|
| County-Others-FL | Listed | Subject Site | 9 ft | 59 |
| | SITE NAME | | | ID |
| Fa | Family Tire Distributors | | | 15361-BRO |
| ADDRESS | | | CITY | ZIP |
| 2817 PEMBROKE RD | | | Hollywood | 33020 |

DETAILS

County: Broward

Website: http://dpep.broward.org/Enviros/default.aspx?PossePresentation=FacilityNumberSearch Go to this website and search using the facility number for more site information.

Responsible Agency: Pollution Prevention, Remediation and Air Quality Division of Broward County

Type: Hazardous Material Sites

URL: http://dpep.broward.org/Enviros/default.aspx?PossePresentation=FacilitiesAdvancedSearch URL Instructions: Go to URL, enter Facility Number under EPD Site Number and Click Search.

Facility Number: 15361



| DATABASE | STATUS | DISTANCE | ELEVATION | MAP ID | |
|------------------|-----------------|--------------|-----------|-----------|--|
| County-Others-FL | Listed | Subject Site | 5 ft | 61 | |
| | SITE NAME | | | ID | |
| | Sunshine #30030 | | | 02119-BRO | |
| | ADDRESS | | | ZIP | |
| 3000 JOHNSON ST | | | Hollywood | 33021 | |
| | DETAILS | | | | |

Website: http://dpep.broward.org/Enviros/default.aspx?PossePresentation=FacilityNumberSearch Go to this website and search using the facility number for more site information.

Responsible Agency: Pollution Prevention, Remediation and Air Quality Division of Broward County

Type: Hazardous Material Sites

URL: http://dpep.broward.org/Enviros/default.aspx?PossePresentation=FacilitiesAdvancedSearch URL Instructions: Go to URL, enter Facility Number under EPD Site Number and Click Search.

Facility Number: 02119

| DATABASE | STATUS | DISTANCE | ELEVATION | MAP ID |
|------------------------------|-------------------|--------------|---------------|----------------|
| County-Others-FL | NOV Issued | Subject Site | 7 ft | 38 |
| SITE NAME | | | MAPS | ID |
| | 3101 Realty Corp. | | | NOV15-0021-BRO |
| ADDRESS | | | CITY | ZIP |
| 3101 W HALLANDALE BEACH BLVD | | | Pembroke Park | 33009 |



County: Broward

Responsible Agency: Pollution Prevention, Remediation and Air Quality Division of Broward County

Type: NOV Sites

URL: http://dpep.broward.org/Enviros/default.aspx?PossePresentation=FacilitiesAdvancedSearch URL Instructions: Go to URL and enter File Number under EPD Site Number and click search.

File Number: NOV15-0021

Closest Major Intersection: Not Reported

Violation: 10/24/2014

Date Completed: Not Reported Customer: 3101 Realty Corp.

Code Section: 27-405(b) Trees: Tree Removal

Status: NOV Issued

| DATABASE | STATUS | DISTANCE | ELEVATION | MAP ID |
|------------------|--------------------------|--------------|---------------------|-----------|
| County-Others-FL | Listed | Subject Site | 8 ft | 72 |
| | SITE NAME | | | ID |
| Holl | Hollywood Woodwork, Inc. | | <u>1</u> , <u>3</u> | 02073-BRO |
| ADDRESS | | CITY | ZIP | |
| 1551 S 30TH AVE | | Hollywood | 33020 | |

DETAILS

County: Broward

Website: http://dpep.broward.org/Enviros/default.aspx?PossePresentation=FacilityNumberSearch Go to this website and search using the facility number

for more site information.

Responsible Agency: Pollution Prevention, Remediation and Air Quality Division of Broward County

Type: Hazardous Material Sites

URL: http://dpep.broward.org/Enviros/default.aspx?PossePresentation=FacilitiesAdvancedSearch URL Instructions: Go to URL, enter Facility Number under EPD Site Number and Click Search.

Facility Number: 02073



| DATABASE | STATUS | DISTANCE | ELEVATION | MAP ID | |
|------------------|----------------------------------|--------------|---------------|-----------|--|
| County-Others-FL | Listed | Subject Site | 6 ft | 63 | |
| | SITE NAME | | | ID | |
| Richard | Richard Danvers Automotive, Inc. | | | 01776-BRO | |
| | ADDRESS | | | ZIP | |
| 2514 SW 30TH AVE | | | Pembroke Park | 33009 | |
| | DETAILS | | | | |

Website: http://dpep.broward.org/Enviros/default.aspx?PossePresentation=FacilityNumberSearch Go to this website and search using the facility number for more site information.

Responsible Agency: Pollution Prevention, Remediation and Air Quality Division of Broward County

Type: Hazardous Material Sites

URL: http://dpep.broward.org/Enviros/default.aspx?PossePresentation=FacilitiesAdvancedSearch URL Instructions: Go to URL, enter Facility Number under EPD Site Number and Click Search.

Facility Number: 01776

Alternate Location: Not Reported

| DATABASE | STATUS | DISTANCE | ELEVATION | MAP ID |
|------------------|--|--------------|------------------|-----------|
| County-Others-FL | Listed | Subject Site | 5 ft | 83 |
| | SITE NAME | | | ID |
| MetroPCS (MI) | MetroPCS (MIA628SW220) T-Mobile Hallandale | | | 07873-BRO |
| ADDRESS | | | CITY | ZIP |
| 600 ANSIN BLVD | | | Hallandale Beach | 33009 |

DETAILS

County: Broward

Website: http://dpep.broward.org/Enviros/default.aspx?PossePresentation=FacilityNumberSearch Go to this website and search using the facility number for more site information.

Responsible Agency: Pollution Prevention, Remediation and Air Quality Division of Broward County

Type: Hazardous Material Sites

URL: http://dpep.broward.org/Enviros/default.aspx?PossePresentation=FacilitiesAdvancedSearch URL Instructions: Go to URL, enter Facility Number under EPD Site Number and Click Search.

Facility Number: 07873

Alternate Location: Not Reported



| DATABASE | STATUS | DISTANCE | ELEVATION | MAP ID |
|------------------------------|--------|--------------|---------------------|-----------|
| County-Others-FL | Listed | Subject Site | 7 ft | 87 |
| SITE NAME | | | MAPS | ID |
| CITGO DAVID | | | <u>1</u> , <u>3</u> | 1163A-BRO |
| ADDRESS | | | CITY | ZIP |
| 1021 W HALLANDALE BEACH BLVD | | | Hallandale Beach | 33009 |
| DETAILS | | | | |

Responsible Agency: Pollution Prevention Remediation and Air Quality Division of Broward County

Report Type: Semi-Annual Inventory Report on Contaminated Locations

Site Number: 1163A Site Number Big: SF-1163A

Job ID: 16123950

DEP Facility Number: 68501728

Program Type: FDEP Facility Type: Gas Station Pollutant: Diesel; Gasoline Lead Agency: BCEPD

Active: Y

X-Coordinate: 931206.717651339 Y-Coordinate: 601029.786879963

Agency Provided Longitude: -80.1627391955 Agency Provided Latitude: -80.1627391955

| DATABASE | STATUS | DISTANCE | ELEVATION | MAP ID |
|------------------|--------|---------------------|-----------|--------|
| County-Others-FL | Listed | Subject Site | 8 ft | 56 |
| SITE NAME | | | MAPS | ID |
| Kosher Motors | | <u>1</u> , <u>3</u> | 15905-BRO | |
| ADDRESS | | CITY | ZIP | |
| 2829 PEMBROKE RD | | Hollywood | 33020 | |



County: Broward

Website: http://dpep.broward.org/Enviros/default.aspx?PossePresentation=FacilityNumberSearch Go to this website and search using the facility number

for more site information.

Responsible Agency: Pollution Prevention, Remediation and Air Quality Division of Broward County

Type: Hazardous Material Sites

URL: http://dpep.broward.org/Enviros/default.aspx?PossePresentation=FacilitiesAdvancedSearch URL Instructions: Go to URL, enter Facility Number under EPD Site Number and Click Search.

Facility Number: 15905

Alternate Location: Not Reported

| DATABASE | STATUS | DISTANCE | ELEVATION | MAP ID |
|------------------------|--------|------------------|---------------------|-----------|
| County-Others-FL | Listed | Subject Site | 8 ft | 40 |
| SITE NAME | | | MAPS | ID |
| Kandyland Kustom's LLC | | | <u>1</u> , <u>3</u> | 13588-BRO |
| ADDRESS | | | CITY | ZIP |
| 1805 SW 31ST AVE | | Hallandale Beach | 33009 | |

DETAILS

County: Broward

Website: http://dpep.broward.org/Enviros/default.aspx?PossePresentation=FacilityNumberSearch Go to this website and search using the facility number for more site information.

Responsible Agency: Pollution Prevention, Remediation and Air Quality Division of Broward County

Type: Hazardous Material Sites

URL: http://dpep.broward.org/Enviros/default.aspx?PossePresentation=FacilitiesAdvancedSearch URL Instructions: Go to URL, enter Facility Number under EPD Site Number and Click Search.

Facility Number: 13588

| DATABASE | STATUS | DISTANCE | ELEVATION | MAP ID |
|-----------------------|--------|---------------------|-----------|--------|
| County-Others-FL | Listed | Subject Site | 4 ft | 67 |
| SITE NAME | | | MAPS | ID |
| Fine Decorators, Inc. | | <u>1</u> , <u>3</u> | 01583-BRO | |
| ADDRESS | | CITY | ZIP | |
| 301 ANSIN BLVD | | Hallandale Beach | 33009 | |



County: Broward

Website: http://dpep.broward.org/Enviros/default.aspx?PossePresentation=FacilityNumberSearch Go to this website and search using the facility number for more site information.

To more site information:

Responsible Agency: Pollution Prevention, Remediation and Air Quality Division of Broward County

Type: Hazardous Material Sites

URL: http://dpep.broward.org/Enviros/default.aspx?PossePresentation=FacilitiesAdvancedSearch URL Instructions: Go to URL, enter Facility Number under EPD Site Number and Click Search.

Facility Number: 01583

Alternate Location: Not Reported

| DATABASE | STATUS | DISTANCE | ELEVATION | MAP ID |
|-----------------------------|--------|--------------|---------------------|-----------|
| County-Others-FL | Listed | Subject Site | 7 ft | 55 |
| SITE NAME | | | MAPS | ID |
| Gifted Touch Body Shop, LLC | | | <u>1</u> , <u>3</u> | 13360-BRO |
| ADDRESS | | | CITY | ZIP |
| 1859 SW 31ST AVE | | | Pembroke Park | 33009 |

DETAILS

County: Broward

Website: http://dpep.broward.org/Enviros/default.aspx?PossePresentation=FacilityNumberSearch Go to this website and search using the facility number for more site information.

Responsible Agency: Pollution Prevention, Remediation and Air Quality Division of Broward County

Type: Hazardous Material Sites

URL: http://dpep.broward.org/Enviros/default.aspx?PossePresentation=FacilitiesAdvancedSearch URL Instructions: Go to URL, enter Facility Number under EPD Site Number and Click Search.

Facility Number: 13360

| DATABASE | STATUS | DISTANCE | ELEVATION | MAP ID |
|---------------------|--------|---------------|---------------------|-----------|
| County-Others-FL | Listed | Subject Site | 6 ft | 75 |
| SITE NAME | | | MAPS | ID |
| T-Mobile - 6FB1169B | | | <u>1</u> , <u>3</u> | 14923-BRO |
| ADDRESS | | CITY | ZIP | |
| 2952 SW 30TH AVE | | Pembroke Park | 33009 | |



County: Broward

Website: http://dpep.broward.org/Enviros/default.aspx?PossePresentation=FacilityNumberSearch Go to this website and search using the facility number

for more site information.

Responsible Agency: Pollution Prevention, Remediation and Air Quality Division of Broward County

Type: Hazardous Material Sites

URL: http://dpep.broward.org/Enviros/default.aspx?PossePresentation=FacilitiesAdvancedSearch URL Instructions: Go to URL, enter Facility Number under EPD Site Number and Click Search.

Facility Number: 14923

Alternate Location: Not Reported

| DATABASE | STATUS | DISTANCE | ELEVATION | MAP ID |
|------------------|----------------------------------|--------------|------------------|-----------|
| County-Others-FL | Listed | Subject Site | 5 ft | 57 |
| SITE NAME | | | MAPS | ID |
| Comple | Complete Auto Body Repairs, Inc. | | | 16101-BRO |
| ADDRESS | | | CITY | ZIP |
| 400 ANSIN BLVD | | | Hallandale Beach | 33009 |

DETAILS

County: Broward

Website: http://dpep.broward.org/Enviros/default.aspx?PossePresentation=FacilityNumberSearch Go to this website and search using the facility number for more site information.

Responsible Agency: Pollution Prevention, Remediation and Air Quality Division of Broward County

Type: Hazardous Material Sites

URL: http://dpep.broward.org/Enviros/default.aspx?PossePresentation=FacilitiesAdvancedSearch URL Instructions: Go to URL, enter Facility Number under EPD Site Number and Click Search.

Facility Number: 16101

| DATABASE | STATUS | DISTANCE | ELEVATION | MAP ID |
|------------------|--------------------------|--------------|---------------|----------------|
| County-Others-FL | Closed | Subject Site | 3 ft | 37 |
| SITE NAME | | | MAPS | ID |
| Ra | Racetrac Petroleum, Inc. | | | NOV12-0004-BRO |
| ADDRESS | | | CITY | ZIP |
| 3031 SW 31ST AVE | | | Pembroke Park | 33009 |



County: Broward

Responsible Agency: Pollution Prevention, Remediation and Air Quality Division of Broward County

Type: NOV Sites

URL: http://dpep.broward.org/Enviros/default.aspx?PossePresentation=FacilitiesAdvancedSearch URL Instructions: Go to URL and enter File Number under EPD Site Number and click search.

File Number: NOV12-0004

Closest Major Intersection: 3031 HALLANDALE BEACH BLVD also referenced as

Violation: 09/18/2011
Date Completed: 3/8/2013
Customer: Racetrac Petroleum, Inc.

Code Section: 27-356(d)(4)h. Remediation System Construction and Operation

Status: Closed

| DATABASE | STATUS | DISTANCE | ELEVATION | MAP ID |
|----------------------|--|--------------|------------|------------------|
| County-Others-FL | Listed | Subject Site | 7 ft | 127 |
| | SITE NAME | | | ID |
| AAA AIR CONDI | AAA AIR CONDITIONING & REFRIGERATION, INC. | | | APCF-0002653-MDD |
| ADDRESS | | | CITY | ZIP |
| 3050 COUNTRY CLUB PL | | | HALLANDALE | 33008 |

DETAILS

County: Miami-Dade

Responsible Agency: Miami-Dade Regulatory and Economic Resources Department URL: http://derm.miamidade.gov/NetFYI/cgi/Net

URL Instruction: Go to URL click accept, click library search, click permitted facilities, filter work type group, search by ID

Agency ID: APCF-0002653-MDD

Facility ID: Not Reported FOLIO: Not Reported Permitted?: YES File Number: 0 Permit Status Code: 7

Permit Status: Facility no longer needs a permit or facility closed

Facility Type: Stratospheric Ozone Protection

Phone Number: Not Reported X-Coordinate: Not Reported Y-Coordinate: Not Reported

Agency Provided Longitude: Not Reported Agency Provided Latitude: Not Reported



| DATABASE | STATUS | DISTANCE | ELEVATION | MAP ID | |
|------------------------------|--------------------------|--------------|---------------|-----------|--|
| County-Others-FL | Listed | Subject Site | 6 ft | 86 | |
| | SITE NAME | | | ID | |
| Adv | Advance Auto Parts #9479 | | | 00485-BRO | |
| | ADDRESS | | | ZIP | |
| 3000 W HALLANDALE BEACH BLVD | | | Pembroke Park | 33009 | |
| | DETAILS | | | | |

Website: http://dpep.broward.org/Enviros/default.aspx?PossePresentation=FacilityNumberSearch Go to this website and search using the facility number for more site information.

Responsible Agency: Pollution Prevention, Remediation and Air Quality Division of Broward County

Type: Hazardous Material Sites

URL: http://dpep.broward.org/Enviros/default.aspx?PossePresentation=FacilitiesAdvancedSearch URL Instructions: Go to URL, enter Facility Number under EPD Site Number and Click Search.

Facility Number: 00485

Alternate Location: 8/18/03 Change city from Hallandale Beach to Pembroke Park per 8/14/03 HM renewal application and Dolph's Street Atlas. SD

| DATABASE | STATUS | DISTANCE | ELEVATION | MAP ID |
|------------------|---|--------------|---------------|----------------|
| County-Others-FL | Closed | Subject Site | 3 ft | 89 |
| | SITE NAME | | | ID |
| Environment | Environmental Consulting & Technology, Inc. | | | NOV12-0011-BRO |
| ADDRESS | | | CITY | ZIP |
| 3031 SW 31ST AVE | | | Pembroke Park | 33009 |



County: Broward

Responsible Agency: Pollution Prevention, Remediation and Air Quality Division of Broward County

Type: NOV Sites

URL: http://dpep.broward.org/Enviros/default.aspx?PossePresentation=FacilitiesAdvancedSearch URL Instructions: Go to URL and enter File Number under EPD Site Number and click search.

File Number: NOV12-0011

Closest Major Intersection: 3031 HALLANDALE BEACH BLVD also referenced as

Violation: 12/20/2011 Date Completed: 3/8/2013

Customer: Environmental Consulting & Technology, Inc. Code Section: 27-353(h) Effective 3/5/08 Haz Mat dewatering

Status: Closed

Customer: Racetrac Petroleum, Inc.

Code Section: 27-353(h) Effective 3/5/08 Haz Mat dewatering

Status: Closed

| DATABASE | STATUS | DISTANCE | ELEVATION | MAP ID |
|------------------|-----------------------|--------------|---------------|-----------|
| County-Others-FL | Listed | Subject Site | 5 ft | 64 |
| SITE NAME | | | MAPS | ID |
| ι | Doors Unlimited, Inc. | | | 03393-BRO |
| ADDRESS | | | CITY | ZIP |
| 1811 SW 31ST AVE | | | Pembroke Park | 33009 |

DETAILS

County: Broward

Website: http://dpep.broward.org/Enviros/default.aspx?PossePresentation=FacilityNumberSearch Go to this website and search using the facility number for more site information.

Responsible Agency: Pollution Prevention, Remediation and Air Quality Division of Broward County

Type: Hazardous Material Sites

URL: http://dpep.broward.org/Enviros/default.aspx?PossePresentation=FacilitiesAdvancedSearch URL Instructions: Go to URL, enter Facility Number under EPD Site Number and Click Search.

Facility Number: 03393



| DATABASE | STATUS | DISTANCE | ELEVATION | MAP ID |
|------------------|------------------------------------|--------------|---------------|-----------|
| County-Others-FL | Listed | Subject Site | 7 ft | 104 |
| | SITE NAME | | | ID |
| Electrohy | Electrohydraulic Machinery Company | | | 10400-BRO |
| | ADDRESS | | | ZIP |
| 1851 SW 31ST AVE | | | Pembroke Park | 33009 |

County: Broward

Website: http://dpep.broward.org/Enviros/default.aspx?PossePresentation=FacilityNumberSearch Go to this website and search using the facility number for more site information.

Responsible Agency: Pollution Prevention, Remediation and Air Quality Division of Broward County

Type: Hazardous Material Sites

URL: http://dpep.broward.org/Enviros/default.aspx?PossePresentation=FacilitiesAdvancedSearch URL Instructions: Go to URL, enter Facility Number under EPD Site Number and Click Search.

Facility Number: 10400

Alternate Location: Not Reported

| DATABASE | STATUS | DISTANCE | ELEVATION | MAP ID |
|------------------|-------------------------------|--------------|---------------|-----------|
| County-Others-FL | Listed | Subject Site | 5 ft | 102 |
| | SITE NAME | | | ID |
| Butch | Butch Stokes Automotive, Inc. | | | 00125-BRO |
| ADDRESS | | | CITY | ZIP |
| 2530 SW 30TH AVE | | | Pembroke Park | 33009 |

DETAILS

County: Broward

Website: http://dpep.broward.org/Enviros/default.aspx?PossePresentation=FacilityNumberSearch Go to this website and search using the facility number for more site information.

Responsible Agency: Pollution Prevention, Remediation and Air Quality Division of Broward County

Type: Hazardous Material Sites

URL: http://dpep.broward.org/Enviros/default.aspx?PossePresentation=FacilitiesAdvancedSearch URL Instructions: Go to URL, enter Facility Number under EPD Site Number and Click Search.

Facility Number: 00125

Alternate Location: Not Reported

Copyright 2017 Environmental Record Search (ERS) All Rights Reserved



| DATABASE | STATUS | DISTANCE | ELEVATION | MAP ID | |
|------------------|---------------------------|--------------|---------------------|----------|--|
| County-Others-FL | Listed | Subject Site | 5 ft | 101 | |
| SITE NAME | | | MAPS | ID | |
| HALLA | HALLANDALE SWITCH FACILIT | | <u>1</u> , <u>3</u> | 2701-BRO | |
| ADDRESS | | | CITY | ZIP | |
| 600 ANSIN BLVD | | | Hallandale Beach | 33009 | |
| | DETAILS | | | | |

Responsible Agency: Pollution Prevention Remediation and Air Quality Division of Broward County

Report Type: Semi-Annual Inventory Report on Contaminated Locations

Site Number: 2701 Site Number Big: NF-2701 Job ID: 16167978

DEP Facility Number: Not Reported

Program Type: PCR Facility Type: Electrical Pollutant: Ammonia Lead Agency: BCEPD

Active: Y

X-Coordinate: 930352.657556412 Y-Coordinate: 603104.071881371

Agency Provided Longitude: -80.1652985473 Agency Provided Latitude: -80.1652985473

| DATABASE | STATUS | DISTANCE | ELEVATION | MAP ID |
|--------------------------|--------|--------------|---------------------|-----------|
| County-Others-FL | Listed | Subject Site | 4 ft | 100 |
| SITE NAME | | | MAPS | ID |
| GALLO MARBLE ENTERPRISES | | | <u>1</u> , <u>3</u> | 3210B-BRO |
| ADDRESS | | | CITY | ZIP |
| 500 ANSIN BLVD | | | Hallandale Beach | 33009 |



County: Broward

Responsible Agency: Pollution Prevention Remediation and Air Quality Division of Broward County

Report Type: Semi-Annual Inventory Report on Contaminated Locations

Site Number: 3210B Site Number Big: NF-3210B

Job ID: 17064313

DEP Facility Number: Not Reported

Program Type: PCR Facility Type: Other Pollutant: Ammonia Lead Agency: BCEPD

Active: Y

X-Coordinate: 930653.820472971 Y-Coordinate: 602789.042088373

Agency Provided Longitude: -80.1643879272 Agency Provided Latitude: -80.1643879272

| DATABASE | STATUS | DISTANCE | ELEVATION | MAP ID |
|------------------|--------|--------------|---------------------|----------|
| County-Others-FL | Listed | Subject Site | 7 ft | 51 |
| SITE NAME | | | MAPS | ID |
| CRANE CAMS INC | | | <u>1</u> , <u>3</u> | 3135-BRO |
| ADDRESS | | | CITY | ZIP |
| 100 NW 9TH TER | | | Hallandale Beach | 33009 |



County: Broward

Responsible Agency: Pollution Prevention Remediation and Air Quality Division of Broward County

Report Type: Semi-Annual Inventory Report on Contaminated Locations

Site Number: 3135 Site Number Big: NF-3135 Job ID: 16169577

DEP Facility Number: 68732140

Program Type: PCR Facility Type: Condominium Pollutant: Petroleum Lead Agency: BCEPD

Active: Y

X-Coordinate: 931685.790084395 Y-Coordinate: 601480.90178425

Agency Provided Longitude: -80.1612721481 Agency Provided Latitude: -80.1612721481

| DATABASE | STATUS | DISTANCE | ELEVATION | MAP ID |
|------------------|--------|--------------|---------------------|-----------|
| County-Others-FL | Listed | Subject Site | 9 ft | 96 |
| SITE NAME | | | MAPS | ID |
| SHELL PAL CAP | | | <u>1</u> , <u>3</u> | 1964B-BRO |
| ADDRESS | | | CITY | ZIP |
| 2801 PEMBROKE RD | | | Hollywood | 33020 |



County: Broward

Responsible Agency: Pollution Prevention Remediation and Air Quality Division of Broward County

Report Type: Semi-Annual Inventory Report on Contaminated Locations

Site Number: 1964B Site Number Big: NF-1964B

Job ID: 16564969

DEP Facility Number: 68502153

Program Type: NF Facility Type: Gas Station Pollutant: Gasoline Lead Agency: BCEPD

Active: Y

X-Coordinate: 931158.616096718 Y-Coordinate: 605311.860858216

Agency Provided Longitude: -80.1628021438 Agency Provided Latitude: -80.1628021438

| DATABASE | STATUS | DISTANCE | ELEVATION | MAP ID |
|------------------|--------------------------|--------------|-----------|-----------|
| County-Others-FL | Listed | Subject Site | 8 ft | 94 |
| | SITE NAME | | | ID |
| Holl | Hollywood Woodwork, Inc. | | | 07279-BRO |
| ADDRESS | | | CITY | ZIP |
| 1425 S 30TH AVE | | | Hollywood | 33020 |

DETAILS

County: Broward

Website: http://dpep.broward.org/Enviros/default.aspx?PossePresentation=FacilityNumberSearch Go to this website and search using the facility number for more site information.

Responsible Agency: Pollution Prevention, Remediation and Air Quality Division of Broward County

Type: Hazardous Material Sites

URL: http://dpep.broward.org/Enviros/default.aspx?PossePresentation=FacilitiesAdvancedSearch URL Instructions: Go to URL, enter Facility Number under EPD Site Number and Click Search.

Facility Number: 07279

Alternate Location: This facility also has another address (contiguous) 1551 S. 30th Avenue



| DATABASE | STATUS | DISTANCE | ELEVATION | MAP ID | | |
|------------------|------------------------|--------------|-----------|-----------|--|--|
| County-Others-FL | Listed | Subject Site | 6 ft | 91 | | |
| | SITE NAME | | | ID | | |
| Metr | MetroPCS (MIA431SW105) | | | 06230-BRO | | |
| | ADDRESS | | | ZIP | | |
| 2960 TAFT ST | | | Hollywood | 33020 | | |
| | DETAILS | | | | | |

Website: http://dpep.broward.org/Enviros/default.aspx?PossePresentation=FacilityNumberSearch Go to this website and search using the facility number for more site information.

Responsible Agency: Pollution Prevention, Remediation and Air Quality Division of Broward County

Type: Hazardous Material Sites

URL: http://dpep.broward.org/Enviros/default.aspx?PossePresentation=FacilitiesAdvancedSearch URL Instructions: Go to URL, enter Facility Number under EPD Site Number and Click Search.

Facility Number: 06230

County: Broward

Alternate Location: Not Reported

| DATABASE | STATUS | DISTANCE | ELEVATION | MAP ID |
|---------------------|-------------------------------------|--------------|-----------|-----------|
| County-Others-FL | Listed | Subject Site | 7 ft | 113 |
| | SITE NAME | | | ID |
| Sprint Ne | Sprint Nextel FL 1666-Sunset & I-95 | | | 06175-BRO |
| ADDRESS | | | CITY | ZIP |
| 2835 HOLLYWOOD BLVD | | | Hollywood | 33020 |

DETAILS

County: Broward

Website: http://dpep.broward.org/Enviros/default.aspx?PossePresentation=FacilityNumberSearch Go to this website and search using the facility number for more site information.

Responsible Agency: Pollution Prevention, Remediation and Air Quality Division of Broward County

Type: Hazardous Material Sites

URL: http://dpep.broward.org/Enviros/default.aspx?PossePresentation=FacilitiesAdvancedSearch URL Instructions: Go to URL, enter Facility Number under EPD Site Number and Click Search.

Facility Number: 06175



| STATUS | DISTANCE | ELEVATION | MAP ID |
|--------------------------------|---|--|--|
| Listed | Subject Site | 7 ft | 124 |
| SITE NAME | | | ID |
| SLM ENGINEERING, INC. | | | APCF-0004129-MDD |
| ADDRESS | | | ZIP |
| 3001 W HALLANDALE BCH.BLVD 319 | | | 33009 |
| | Listed SITE NAME ENGINEERING, INC. ADDRESS | Listed Subject Site SITE NAME ENGINEERING, INC. ADDRESS | Listed Subject Site 7 ft SITE NAME MAPS ENGINEERING, INC. 1, 3 ADDRESS CITY |

County: Miami-Dade

Responsible Agency: Miami-Dade Regulatory and Economic Resources Department URL: http://derm.miamidade.gov/NetFYI/cgi/NetFYICgi.EXE?METHOD=ViewLogin

URL Instruction: Go to URL click accept, click library search, click permitted facilities, filter work type group, search by ID

Agency ID: APCF-0004129-MDD

Facility ID: Not Reported FOLIO: Not Reported Permitted?: YES File Number: 0 Permit Status Code: 5

Permit Status: Permit Issued Facility Type: Stratospheric Ozone Protection

Phone Number: Not Reported X-Coordinate: Not Reported Y-Coordinate: Not Reported

Agency Provided Longitude: Not Reported Agency Provided Latitude: Not Reported

| DATABASE | STATUS | DISTANCE | ELEVATION | MAP ID |
|------------------|--------------------|--------------|------------|------------------|
| County-Others-FL | Listed | Subject Site | 6 ft | 118 |
| | SITE NAME | | | ID |
| CC | COMFORT COOL, INC. | | | APCF-0001078-MDD |
| ADDRESS | | | CITY | ZIP |
| 1016 NW 1 CT | | | HALLANDALE | 33009 |



County: Miami-Dade

Responsible Agency: Miami-Dade Regulatory and Economic Resources Department URL: http://derm.miamidade.gov/NetFYI/cgi/NetFYICgi.EXE?METHOD=ViewLogin

URL Instruction: Go to URL click accept, click library search, click permitted facilities, filter work type group, search by ID

Agency ID: APCF-0001078-MDD

Facility ID: Not Reported FOLIO: Not Reported Permitted?: YES File Number: 0 Permit Status Code: 7

Permit Status: Facility no longer needs a permit or facility closed

Facility Type: Stratospheric Ozone Protection

Phone Number: Not Reported X-Coordinate: Not Reported Y-Coordinate: Not Reported

Agency Provided Longitude: Not Reported Agency Provided Latitude: Not Reported

| DATABASE | STATUS | DISTANCE | ELEVATION | MAP ID |
|-----------------------------|--------|--------------|---------------------|----------|
| County-Others-FL | Listed | Subject Site | 6 ft | 114 |
| SITE NAME | | | MAPS | ID |
| AMOCO #497 | | | <u>1</u> , <u>3</u> | 1208-BRO |
| ADDRESS | | | CITY | ZIP |
| 999 W HALLANDALE BEACH BLVD | | | Hallandale Beach | 33009 |



County: Broward

Responsible Agency: Pollution Prevention Remediation and Air Quality Division of Broward County

Report Type: Semi-Annual Inventory Report on Contaminated Locations

Site Number: 1208 Site Number Big: SF-1208 Job ID: 16126736

DEP Facility Number: 68502072

Program Type: FDEP
Facility Type: Gas Station
Pollutant: Gasoline
Lead Agency: BCEPD

Active: Y

X-Coordinate: 931544.313568311 Y-Coordinate: 601244.13817493

Agency Provided Longitude: -80.1617074106 Agency Provided Latitude: -80.1617074106

| DATABASE | STATUS | DISTANCE | ELEVATION | MAP ID |
|------------------------------|--------|--------------|---------------------|----------|
| County-Others-FL | Listed | Subject Site | 8 ft | 139 |
| SITE NAME | | | MAPS | ID |
| ECOL #9827 | | | <u>1</u> , <u>3</u> | 1008-BRO |
| ADDRESS | | | CITY | ZIP |
| 3180 W HALLANDALE BEACH BLVD | | | Pembroke Park | 33009 |



County: Broward

Responsible Agency: Pollution Prevention Remediation and Air Quality Division of Broward County

Report Type: Semi-Annual Inventory Report on Contaminated Locations

Site Number: 1008 Site Number Big: SF-1008 Job ID: 16114991

DEP Facility Number: 68501699

Program Type: FDEP Facility Type: Gas Station Pollutant: Gasoline Lead Agency: BCEPD

Active: Y

X-Coordinate: 927740.280536943 Y-Coordinate: 600890.985024759

Agency Provided Longitude: -80.1732933096 Agency Provided Latitude: -80.1732933096

| DATABASE | STATUS | DISTANCE | ELEVATION | MAP ID |
|---------------------|--------|--------------|---------------------|-----------|
| County-Others-FL | Listed | Subject Site | 6 ft | 103 |
| SITE NAME | | | MAPS | ID |
| CHEVRON | | | <u>1</u> , <u>3</u> | 1451B-BRO |
| ADDRESS | | | CITY | ZIP |
| 2911 HOLLYWOOD BLVD | | | Hollywood | 33020 |



County: Broward

Responsible Agency: Pollution Prevention Remediation and Air Quality Division of Broward County

Report Type: Semi-Annual Inventory Report on Contaminated Locations

Site Number: 1451B Site Number Big: NF-1451B Job ID: 23268299

JUD ID. 23200299

DEP Facility Number: 68502126

Program Type: NF Facility Type: Gas Station Pollutant: Gasoline; Used Oil Lead Agency: BCEPD

Active: Y

X-Coordinate: 930178.300942111 Y-Coordinate: 610710.146261198

Agency Provided Longitude: -80.1656814834 Agency Provided Latitude: -80.1656814834

| DATABASE | STATUS | DISTANCE | ELEVATION | MAP ID |
|---------------------|--------|--------------|---------------------|----------|
| County-Others-FL | Listed | Subject Site | 8 ft | 80 |
| SITE NAME | | | MAPS | ID |
| SHELL RADERSTORF'S | | | <u>1</u> , <u>3</u> | 1012-BRO |
| ADDRESS | | | CITY | ZIP |
| 2800 HOLLYWOOD BLVD | | | Hollywood | 33020 |



County: Broward

Responsible Agency: Pollution Prevention Remediation and Air Quality Division of Broward County

Report Type: Semi-Annual Inventory Report on Contaminated Locations

Site Number: 1012 Site Number Big: SF-1012

Job ID: 16115231

DEP Facility Number: 68502526

Program Type: FDEP Facility Type: Gas Station Pollutant: Gasoline Lead Agency: BCEPD

Active: Y

X-Coordinate: 930945.173136957 Y-Coordinate: 610452.178514354

Agency Provided Longitude: -80.163351717 Agency Provided Latitude: -80.163351717

| DATABASE | STATUS | DISTANCE | ELEVATION | MAP ID |
|----------------------------|--------|--------------|---------------------|----------|
| County-Others-FL | Listed | Subject Site | 4 ft | 92 |
| SITE NAME | | | MAPS | ID |
| Former Aristocrat Cleaners | | | <u>1</u> , <u>3</u> | 3677-BRO |
| ADDRESS | | | CITY | ZIP |
| 3201 HOLLYWOOD BLVD | | | Hollywood | 33021 |



County: Broward

Responsible Agency: Pollution Prevention Remediation and Air Quality Division of Broward County

Report Type: Semi-Annual Inventory Report on Contaminated Locations

Site Number: 3677

Site Number Big: OT-3677

Job ID: 16173863

DEP Facility Number: 69600136 Program Type: DRY-CLEAN Facility Type: Dry Cleaner Pollutant: Chlorinated Lead Agency: DEP

Active: Y

X-Coordinate: 928283.133166083 Y-Coordinate: 610576.899269817

Agency Provided Longitude: -80.1714540347 Agency Provided Latitude: -80.1714540347

| DATABASE | STATUS | DISTANCE | ELEVATION | MAP ID |
|-------------------|--------|--------------|---------------------|----------|
| County-Others-FL | Listed | Subject Site | 7 ft | 117 |
| SITE NAME | | | MAPS | ID |
| FLOWERS BAKING CO | | | <u>1</u> , <u>3</u> | 1263-BRO |
| ADDRESS | | | CITY | ZIP |
| 3262 PEMBROKE RD | | | Pembroke Park | 33009 |



County: Broward

Responsible Agency: Pollution Prevention Remediation and Air Quality Division of Broward County

Report Type: Semi-Annual Inventory Report on Contaminated Locations

Site Number: 1263 Site Number Big: SF-1263 Job ID: 16129650

DEP Facility Number: 68622371 Program Type: FDEP Facility Type: Not Reported Pollutant: Petroleum Lead Agency: BCEPD

Active: Y

X-Coordinate: 927317.750017925 Y-Coordinate: 604966.750021331

Agency Provided Longitude: -80.1745011092 Agency Provided Latitude: -80.1745011092

| DATABASE | STATUS | DISTANCE | ELEVATION | MAP ID |
|---------------------|--------|--------------|---------------------|----------|
| County-Others-FL | Listed | Subject Site | 8 ft | 82 |
| SITE NAME | | | MAPS | ID |
| DAVO AUTO CENTER | | | <u>1</u> , <u>3</u> | 1610-BRO |
| ADDRESS | | | CITY | ZIP |
| 2828 HOLLYWOOD BLVD | | | Hollywood | 33020 |



County: Broward

Responsible Agency: Pollution Prevention Remediation and Air Quality Division of Broward County

Report Type: Semi-Annual Inventory Report on Contaminated Locations

Site Number: 1610 Site Number Big: SF-1610 Job ID: 16147707

JOD ID. 1014/70/

DEP Facility Number: 68502583

Program Type: FDEP Facility Type: Auto Repair Pollutant: Petroleum Lead Agency: BCEPD

Active: Y

X-Coordinate: 930734.262323748 Y-Coordinate: 610443.488173962

Agency Provided Longitude: -80.1639940151 Agency Provided Latitude: -80.1639940151

| DATABASE | STATUS | DISTANCE | ELEVATION | MAP ID |
|------------------|--------|--------------|---------------------|-----------|
| County-Others-FL | Listed | Subject Site | 9 ft | 108 |
| SITE NAME | | | MAPS | ID |
| SHELL PAL CAP | | | <u>1</u> , <u>3</u> | 1964A-BRO |
| ADDRESS | | | CITY | ZIP |
| 2801 PEMBROKE RD | | | Hollywood | 33020 |



County: Broward

Responsible Agency: Pollution Prevention Remediation and Air Quality Division of Broward County

Report Type: Semi-Annual Inventory Report on Contaminated Locations

Site Number: 1964A Site Number Big: SF-1964A

Job ID: 16161259

DEP Facility Number: 68502153

Program Type: FDEP Facility Type: Gas Station Pollutant: Gasoline Lead Agency: BCEPD

Active: Y

X-Coordinate: 931152.137826542 Y-Coordinate: 605302.496543816

Agency Provided Longitude: -80.1628220474 Agency Provided Latitude: -80.1628220474

| DATABASE | STATUS | DISTANCE | ELEVATION | MAP ID |
|------------------|-------------------------------------|--------------|---------------|-----------|
| County-Others-FL | Listed | Subject Site | 8 ft | 125 |
| | SITE NAME | | | ID |
| Platinum | Platinum Autocollision Center Corp. | | | 00696-BRO |
| ADDRESS | | | CITY | ZIP |
| 1805 SW 31ST AVE | | | Pembroke Park | 33009 |

DETAILS

County: Broward

Website: http://dpep.broward.org/Enviros/default.aspx?PossePresentation=FacilityNumberSearch Go to this website and search using the facility number for more site information.

Responsible Agency: Pollution Prevention, Remediation and Air Quality Division of Broward County

Type: Hazardous Material Sites

URL: http://dpep.broward.org/Enviros/default.aspx?PossePresentation=FacilitiesAdvancedSearch URL Instructions: Go to URL, enter Facility Number under EPD Site Number and Click Search.

Facility Number: 00696



| DATABASE | STATUS | DISTANCE | ELEVATION | MAP ID |
|---------------------|-----------------------------------|--------------|-----------|-----------|
| County-Others-FL | Listed | Subject Site | 6 ft | 41 |
| | SITE NAME | | | ID |
| 3325 Ho | 3325 Hollywood Boulevard Building | | | 00986-BRO |
| | ADDRESS | | CITY | ZIP |
| 3325 HOLLYWOOD BLVD | | | Hollywood | 33021 |

County: Broward

Website: http://dpep.broward.org/Enviros/default.aspx?PossePresentation=FacilityNumberSearch Go to this website and search using the facility number for more site information.

Responsible Agency: Pollution Prevention, Remediation and Air Quality Division of Broward County

Type: Hazardous Material Sites

URL: http://dpep.broward.org/Enviros/default.aspx?PossePresentation=FacilitiesAdvancedSearch URL Instructions: Go to URL, enter Facility Number under EPD Site Number and Click Search.

Facility Number: 00986

Alternate Location: Not Reported

| DATABASE | STATUS | DISTANCE | ELEVATION | MAP ID |
|------------------|------------------------------|--------------|------------------|-----------|
| County-Others-FL | Listed | Subject Site | 7 ft | 53 |
| SITE NAME | | | MAPS | ID |
| Соро | Copo Paint & Body Shop, Inc. | | | 00985-BRO |
| ADDRESS | | | CITY | ZIP |
| 100 NW 9TH TER | | | Hallandale Beach | 33009 |

DETAILS

County: Broward

Website: http://dpep.broward.org/Enviros/default.aspx?PossePresentation=FacilityNumberSearch Go to this website and search using the facility number for more site information.

Responsible Agency: Pollution Prevention, Remediation and Air Quality Division of Broward County

Type: Hazardous Material Sites

URL: http://dpep.broward.org/Enviros/default.aspx?PossePresentation=FacilitiesAdvancedSearch URL Instructions: Go to URL, enter Facility Number under EPD Site Number and Click Search.

Facility Number: 00985



| DATABASE | STATUS | DISTANCE | ELEVATION | MAP ID | |
|------------------|-----------------------------|--------------|---------------------|-----------|--|
| County-Others-FL | Listed | Subject Site | 9 ft | 42 | |
| | SITE NAME | | | ID | |
| Orkin | Orkin Exterminating Company | | <u>1</u> , <u>3</u> | 01149-BRO | |
| | ADDRESS | | CITY | ZIP | |
| 1820 S 30TH AVE | | | Hallandale Beach | 33009 | |
| | DETAILS | | | | |

Website: http://dpep.broward.org/Enviros/default.aspx?PossePresentation=FacilityNumberSearch Go to this website and search using the facility number for more site information.

Responsible Agency: Pollution Prevention, Remediation and Air Quality Division of Broward County

Type: Hazardous Material Sites

URL: http://dpep.broward.org/Enviros/default.aspx?PossePresentation=FacilitiesAdvancedSearch URL Instructions: Go to URL, enter Facility Number under EPD Site Number and Click Search.

Facility Number: 01149

| DATABASE | STATUS | DISTANCE | ELEVATION | MAP ID |
|------------------|--------------------|--------------|-----------|------------------|
| County-Others-FL | Listed | Subject Site | 5 ft | 60 |
| SITE NAME | | | MAPS | ID |
| SE | SEGUNDO R. MIRABAL | | | APCF-0003486-MDD |
| ADDRESS | | | CITY | ZIP |
| 3126 HARRISON ST | | | HOLLYWOOD | 33021 |



County: Miami-Dade

URL Instruction: Go to URL click accept, click library search, click permitted facilities, filter work type group, search by ID

Agency ID: APCF-0003486-MDD

Facility ID: Not Reported FOLIO: Not Reported Permitted?: YES File Number: 0 Permit Status Code: 7

Permit Status: Facility no longer needs a permit or facility closed

Facility Type: Stratospheric Ozone Protection

Phone Number: Not Reported X-Coordinate: Not Reported Y-Coordinate: Not Reported

Agency Provided Longitude: Not Reported Agency Provided Latitude: Not Reported

| DATABASE | STATUS | DISTANCE | ELEVATION | MAP ID |
|----------------------------|--------|--------------|---------------------|-----------|
| County-Others-FL | Listed | Subject Site | 4 ft | 85 |
| SITE NAME | | | MAPS | ID |
| Signtex Imaging of Florida | | | <u>1</u> , <u>3</u> | 07351-BRO |
| ADDRESS | | | CITY | ZIP |
| 325 W ANSIN BLVD | | | Hallandale Beach | 33009 |

DETAILS

County: Broward

Website: http://dpep.broward.org/Enviros/default.aspx?PossePresentation=FacilityNumberSearch Go to this website and search using the facility number for more site information.

for more site information.

 $\label{eq:Responsible Agency: Pollution Prevention, Remediation and Air Quality \ Division \ of \ Broward \ County$

Type: Hazardous Material Sites

URL: http://dpep.broward.org/Enviros/default.aspx?PossePresentation=FacilitiesAdvancedSearch URL Instructions: Go to URL, enter Facility Number under EPD Site Number and Click Search.

Facility Number: 07351



| DATABASE | STATUS | DISTANCE | ELEVATION | MAP ID |
|------------------|----------------|--------------|---------------|-----------|
| County-Others-FL | Listed | Subject Site | 8 ft | 90 |
| SITE NAME | | | MAPS | ID |
| | Fastcat Marine | | | 07260-BRO |
| ADDRESS | | | CITY | ZIP |
| 2830 S PARK RD | | | Pembroke Park | 33009 |

County: Broward

Website: http://dpep.broward.org/Enviros/default.aspx?PossePresentation=FacilityNumberSearch Go to this website and search using the facility number for more site information.

Responsible Agency: Pollution Prevention, Remediation and Air Quality Division of Broward County

Type: Hazardous Material Sites

URL: http://dpep.broward.org/Enviros/default.aspx?PossePresentation=FacilitiesAdvancedSearch URL Instructions: Go to URL, enter Facility Number under EPD Site Number and Click Search.

Facility Number: 07260

Alternate Location: Not Reported

| DATABASE | STATUS | DISTANCE | ELEVATION | MAP ID |
|------------------|----------------------------------|------------------|-------------|-----------|
| County-Others-FL | Listed | Subject Site | 5 ft | 105 |
| SITE NAME | | | MAPS | ID |
| Champ | Champion Collision & Refinishing | | <u>1, 3</u> | 07151-BRO |
| ADDRESS | | CITY | ZIP | |
| 400 ANSIN BLVD | | Hallandale Beach | 33009 | |

DETAILS

County: Broward

Website: http://dpep.broward.org/Enviros/default.aspx?PossePresentation=FacilityNumberSearch Go to this website and search using the facility number for more site information.

Responsible Agency: Pollution Prevention, Remediation and Air Quality Division of Broward County

Type: Hazardous Material Sites

URL: http://dpep.broward.org/Enviros/default.aspx?PossePresentation=FacilitiesAdvancedSearch URL Instructions: Go to URL, enter Facility Number under EPD Site Number and Click Search.

Facility Number: 07151

Alternate Location: Not Reported

Copyright 2017 Environmental Record Search (ERS) All Rights Reserved



| DATABASE | STATUS | DISTANCE | ELEVATION | MAP ID | | |
|------------------|--------------------------|--------------|------------------|-----------|--|--|
| County-Others-FL | Listed | Subject Site | 4 ft | 78 | | |
| | SITE NAME | | | ID | | |
| It | Ital-Auto Services, Inc. | | | 02794-BRO | | |
| | ADDRESS | | | ZIP | | |
| 361 ANSIN BLVD | | | Hallandale Beach | 33009 | | |
| | DETAILS | | | | | |

Website: http://dpep.broward.org/Enviros/default.aspx?PossePresentation=FacilityNumberSearch Go to this website and search using the facility number for more site information.

Responsible Agency: Pollution Prevention, Remediation and Air Quality Division of Broward County

Type: Hazardous Material Sites

URL: http://dpep.broward.org/Enviros/default.aspx?PossePresentation=FacilitiesAdvancedSearch URL Instructions: Go to URL, enter Facility Number under EPD Site Number and Click Search.

Facility Number: 02794

| DATABASE | STATUS | DISTANCE | ELEVATION | MAP ID |
|------------------------|--------|--------------|-------------|------------------|
| County-Others-FL | Listed | Subject Site | 4 ft | 68 |
| SITE NAME | | | MAPS | ID |
| ALASKA BREEZE CORP. | | | <u>1, 3</u> | APCF-0003804-MDD |
| ADDRESS | | | CITY | ZIP |
| 470 ANSIN BLVD SUITE G | | | HALLANDALE | 33009 |



County: Miami-Dade

URL Instruction: Go to URL click accept, click library search, click permitted facilities, filter work type group, search by ID

Agency ID: APCF-0003804-MDD

Facility ID: Not Reported FOLIO: Not Reported Permitted?: YES File Number: 0 Permit Status Code: 7

Permit Status: Facility no longer needs a permit or facility closed

Facility Type: Stratospheric Ozone Protection

Phone Number: Not Reported X-Coordinate: Not Reported Y-Coordinate: Not Reported

Agency Provided Longitude: Not Reported Agency Provided Latitude: Not Reported

| DATABASE | STATUS | DISTANCE | ELEVATION | MAP ID |
|------------------|---------------------------------------|--------------|---------------------|-----------|
| County-Others-FL | Listed | Subject Site | 6 ft | 123 |
| | SITE NAME | | | ID |
| Sprint MI7 | Sprint MI73XC058-Lone Pine/Hallandale | | <u>1</u> , <u>3</u> | 06182-BRO |
| | ADDRESS | | | ZIP |
| 2 | 2952 SW 30TH AVE | | | 33009 |

DETAILS

County: Broward

Website: http://dpep.broward.org/Enviros/default.aspx?PossePresentation=FacilityNumberSearch Go to this website and search using the facility number

for more site information.

Responsible Agency: Pollution Prevention, Remediation and Air Quality Division of Broward County

Type: Hazardous Material Sites

URL: http://dpep.broward.org/Enviros/default.aspx?PossePresentation=FacilitiesAdvancedSearch URL Instructions: Go to URL, enter Facility Number under EPD Site Number and Click Search.

Facility Number: 06182



| DATABASE | STATUS | DISTANCE | ELEVATION | MAP ID | |
|------------------|--------------------------------|--------------|---------------------|-----------|--|
| County-Others-FL | Listed | Subject Site | 6 ft | 131 | |
| | SITE NAME | | | ID | |
| Father | Father & Sons Moving & Storage | | <u>1</u> , <u>3</u> | 07197-BRO | |
| | ADDRESS | | CITY | ZIP | |
| 2516 SW 30TH AVE | | | Pembroke Park | 33009 | |
| | DETAILS | | | | |

Website: http://dpep.broward.org/Enviros/default.aspx?PossePresentation=FacilityNumberSearch Go to this website and search using the facility number for more site information.

for more site information.

Responsible Agency: Pollution Prevention, Remediation and Air Quality Division of Broward County

Type: Hazardous Material Sites

URL: http://dpep.broward.org/Enviros/default.aspx?PossePresentation=FacilitiesAdvancedSearch URL Instructions: Go to URL, enter Facility Number under EPD Site Number and Click Search.

Facility Number: 07197

Alternate Location: Not Reported

| DATABASE | STATUS | DISTANCE | ELEVATION | MAP ID |
|---------------------|---------------------------------|--------------|-----------|-----------|
| County-Others-FL | Listed | Subject Site | 8 ft | 81 |
| | SITE NAME | | | ID |
| Hollyw | Hollywood Animal Hospital, P.A. | | | 00705-BRO |
| ADDRESS | | CITY | ZIP | |
| 2864 HOLLYWOOD BLVD | | | Hollywood | 33020 |

DETAILS

County: Broward

Website: http://dpep.broward.org/Enviros/default.aspx?PossePresentation=FacilityNumberSearch Go to this website and search using the facility number for more site information.

Responsible Agency: Pollution Prevention, Remediation and Air Quality Division of Broward County

Type: Hazardous Material Sites

URL: http://dpep.broward.org/Enviros/default.aspx?PossePresentation=FacilitiesAdvancedSearch URL Instructions: Go to URL, enter Facility Number under EPD Site Number and Click Search.

Facility Number: 00705



| STATUS | DISTANCE | ELEVATION | MAP ID |
|-----------------|----------------------------------|---|--|
| Listed | Subject Site | 10 ft | 132 |
| SITE NAME | | | ID |
| Orion Pembroke | | | 06740-BRO |
| ADDRESS | | | ZIP |
| 1011 NW 8TH AVE | | | 33009 |
| | SITE NAME Orion Pembroke ADDRESS | Listed Subject Site SITE NAME Orion Pembroke ADDRESS | Listed Subject Site 10 ft SITE NAME MAPS Orion Pembroke 1, 3 ADDRESS CITY |

County: Broward

Website: http://dpep.broward.org/Enviros/default.aspx?PossePresentation=FacilityNumberSearch Go to this website and search using the facility number for more site information.

Responsible Agency: Pollution Prevention, Remediation and Air Quality Division of Broward County

Type: Hazardous Material Sites

URL: http://dpep.broward.org/Enviros/default.aspx?PossePresentation=FacilitiesAdvancedSearch URL Instructions: Go to URL, enter Facility Number under EPD Site Number and Click Search.

Facility Number: 06740

Alternate Location: Not Reported

| DATABASE | STATUS | DISTANCE | ELEVATION | MAP ID |
|---------------------|--|--------------|-----------|-----------|
| County-Others-FL | Listed | Subject Site | 8 ft | 138 |
| | SITE NAME | | | ID |
| New Cingular \ | New Cingular Wireless #22567 Presidents FL65 | | | 06622-BRO |
| ADDRESS | | | CITY | ZIP |
| 3440 HOLLYWOOD BLVD | | | Hollywood | 33021 |

DETAILS

County: Broward

Website: http://dpep.broward.org/Enviros/default.aspx?PossePresentation=FacilityNumberSearch Go to this website and search using the facility number for more site information.

Responsible Agency: Pollution Prevention, Remediation and Air Quality Division of Broward County

Type: Hazardous Material Sites

URL: http://dpep.broward.org/Enviros/default.aspx?PossePresentation=FacilitiesAdvancedSearch URL Instructions: Go to URL, enter Facility Number under EPD Site Number and Click Search.

Facility Number: 06622



| DATABASE | STATUS | DISTANCE | ELEVATION | MAP ID | |
|------------------|--------------------------------|--------------|---------------|-----------|--|
| County-Others-FL | Listed | Subject Site | 8 ft | 49 | |
| | SITE NAME | | | ID | |
| Golder | Golden Hands of Pembroke, Inc. | | | 05135-BRO | |
| | ADDRESS | | | ZIP | |
| 2830 S PARK RD | | | Pembroke Park | 33009 | |
| | DETAILS | | | | |

Website: http://dpep.broward.org/Enviros/default.aspx?PossePresentation=FacilityNumberSearch Go to this website and search using the facility number for more site information.

Responsible Agency: Pollution Prevention, Remediation and Air Quality Division of Broward County

Type: Hazardous Material Sites

URL: http://dpep.broward.org/Enviros/default.aspx?PossePresentation=FacilitiesAdvancedSearch URL Instructions: Go to URL, enter Facility Number under EPD Site Number and Click Search.

Facility Number: 05135

Alternate Location: Not Reported

| DATABASE | STATUS | DISTANCE | ELEVATION | MAP ID |
|---------------------|------------------------------------|--------------|-----------|-----------|
| County-Others-FL | Listed | Subject Site | 10 ft | 140 |
| | SITE NAME | | | ID |
| City Of I | City Of Hollywood-Fire Station #31 | | | 06605-BRO |
| ADDRESS | | CITY | ZIP | |
| 3401 HOLLYWOOD BLVD | | | Hollywood | 33021 |

DETAILS

County: Broward

Website: http://dpep.broward.org/Enviros/default.aspx?PossePresentation=FacilityNumberSearch Go to this website and search using the facility number for more site information.

Responsible Agency: Pollution Prevention, Remediation and Air Quality Division of Broward County

Type: Hazardous Material Sites

URL: http://dpep.broward.org/Enviros/default.aspx?PossePresentation=FacilitiesAdvancedSearch URL Instructions: Go to URL, enter Facility Number under EPD Site Number and Click Search.

Facility Number: 06605



| DATABASE | STATUS | DISTANCE | ELEVATION | MAP ID | |
|------------------|------------------------|--------------|---------------|-----------|--|
| County-Others-FL | Listed | Subject Site | 8 ft | 141 | |
| | SITE NAME | | | ID | |
| М | Mechanic Masters, Inc. | | | 06342-BRO | |
| | ADDRESS | | | ZIP | |
| 2740 S PARK RD | | | Pembroke Park | 33009 | |
| | DETAILS | | | | |

Website: http://dpep.broward.org/Enviros/default.aspx?PossePresentation=FacilityNumberSearch Go to this website and search using the facility number for more site information.

Responsible Agency: Pollution Prevention, Remediation and Air Quality Division of Broward County

Type: Hazardous Material Sites

URL: http://dpep.broward.org/Enviros/default.aspx?PossePresentation=FacilitiesAdvancedSearch URL Instructions: Go to URL, enter Facility Number under EPD Site Number and Click Search.

Facility Number: 06342

Alternate Location: Not Reported

| DATABASE | STATUS | DISTANCE | ELEVATION | MAP ID |
|------------------|--------------------------|--------------|---------------|-----------|
| County-Others-FL | Listed | Subject Site | 7 ft | 122 |
| | SITE NAME | | | ID |
| An | Amin's Auto Center, Inc. | | | 06314-BRO |
| ADDRESS | | | CITY | ZIP |
| 1806 SW 31ST AVE | | | Pembroke Park | 33009 |

DETAILS

County: Broward

Website: http://dpep.broward.org/Enviros/default.aspx?PossePresentation=FacilityNumberSearch Go to this website and search using the facility number for more site information.

Responsible Agency: Pollution Prevention, Remediation and Air Quality Division of Broward County

Type: Hazardous Material Sites

URL: http://dpep.broward.org/Enviros/default.aspx?PossePresentation=FacilitiesAdvancedSearch URL Instructions: Go to URL, enter Facility Number under EPD Site Number and Click Search.

Facility Number: 06314



| STATUS | DISTANCE | ELEVATION | MAP ID |
|------------------------|---|--|--|
| Listed | Subject Site | 7 ft | 79 |
| SITE NAME | | | ID |
| Hollywood, Police Dept | | | 00683-BRO |
| ADDRESS | | CITY | ZIP |
| 3250 HOLLYWOOD BLVD | | | 33021 |
| | SITE NAME Ollywood, Police Dept ADDRESS | Listed Subject Site SITE NAME Ollywood, Police Dept ADDRESS | Listed Subject Site 7 ft SITE NAME MAPS Ollywood, Police Dept 1, 3 ADDRESS CITY |

County: Broward

Website: http://dpep.broward.org/Enviros/default.aspx?PossePresentation=FacilityNumberSearch Go to this website and search using the facility number for more site information.

Responsible Agency: Pollution Prevention, Remediation and Air Quality Division of Broward County

Type: Hazardous Material Sites

URL: http://dpep.broward.org/Enviros/default.aspx?PossePresentation=FacilitiesAdvancedSearch URL Instructions: Go to URL, enter Facility Number under EPD Site Number and Click Search.

Facility Number: 00683

Alternate Location: Not Reported

| DATABASE | STATUS | DISTANCE | ELEVATION | MAP ID |
|---------------------|---|--------------|-----------|-----------|
| County-Others-FL | Listed | Subject Site | 7 ft | 95 |
| | SITE NAME | | | ID |
| City of Hollywoo | City of Hollywood, Police Evidence Storage Facility | | | 00448-BRO |
| | ADDRESS | | | ZIP |
| 3250 HOLLYWOOD BLVD | | | Hollywood | 33021 |

DETAILS

County: Broward

Website: http://dpep.broward.org/Enviros/default.aspx?PossePresentation=FacilityNumberSearch Go to this website and search using the facility number for more site information.

Responsible Agency: Pollution Prevention, Remediation and Air Quality Division of Broward County

Type: Hazardous Material Sites

URL: http://dpep.broward.org/Enviros/default.aspx?PossePresentation=FacilitiesAdvancedSearch URL Instructions: Go to URL, enter Facility Number under EPD Site Number and Click Search.

Facility Number: 00448



| DATABASE | STATUS | DISTANCE | ELEVATION | MAP ID |
|------------------|--------------------------------------|--------------|------------------|-----------|
| County-Others-FL | Listed | Subject Site | 6 ft | 119 |
| | SITE NAME | | | ID |
| City of H | City of Hallandale I-95 Pump Station | | <u>1, 3</u> | 06111-BRO |
| | ADDRESS | | CITY | ZIP |
| 2001 SW 30TH AVE | | | Hallandale Beach | 33009 |
| DETAILS | | | | |

Website: http://dpep.broward.org/Enviros/default.aspx?PossePresentation=FacilityNumberSearch Go to this website and search using the facility number for more site information.

Responsible Agency: Pollution Prevention, Remediation and Air Quality Division of Broward County

Type: Hazardous Material Sites

URL: http://dpep.broward.org/Enviros/default.aspx?PossePresentation=FacilitiesAdvancedSearch URL Instructions: Go to URL, enter Facility Number under EPD Site Number and Click Search.

Facility Number: 06111

Alternate Location: N.W. Corner Of Hallandale Beach Boulevard & S.W. 30 Avenue

| DATABASE | STATUS | DISTANCE | ELEVATION | MAP ID |
|------------------|---------------|--------------|------------------|-----------|
| County-Others-FL | Listed | Subject Site | 4 ft | 39 |
| SITE NAME | | | MAPS | ID |
| | Sungraf, Inc. | | | 01160-BRO |
| ADDRESS | | | CITY | ZIP |
| 325 W ANSIN BLVD | | | Hallandale Beach | 33009 |

DETAILS

County: Broward

Website: http://dpep.broward.org/Enviros/default.aspx?PossePresentation=FacilityNumberSearch Go to this website and search using the facility number for more site information.

Responsible Agency: Pollution Prevention, Remediation and Air Quality Division of Broward County

Type: Hazardous Material Sites

URL: http://dpep.broward.org/Enviros/default.aspx?PossePresentation=FacilitiesAdvancedSearch URL Instructions: Go to URL, enter Facility Number under EPD Site Number and Click Search.

Facility Number: 01160



| STATUS | DISTANCE | ELEVATION | MAP ID |
|------------------------------|---|--|--|
| Listed | Subject Site | 8 ft | 35 |
| SITE NAME | | | ID |
| Pacific Coast Services, LLC | | <u>1</u> , <u>3</u> | 02181-BRO |
| ADDRESS | | CITY | ZIP |
| 3151 W HALLANDALE BEACH BLVD | | Pembroke Park | 33009 |
| | SITE NAME fic Coast Services, LLC ADDRESS | Listed Subject Site SITE NAME fic Coast Services, LLC ADDRESS | Listed Subject Site 8 ft SITE NAME MAPS fic Coast Services, LLC 1, 3 ADDRESS CITY |

County: Broward

Website: http://dpep.broward.org/Enviros/default.aspx?PossePresentation=FacilityNumberSearch Go to this website and search using the facility number for more site information.

Responsible Agency: Pollution Prevention, Remediation and Air Quality Division of Broward County

Type: Hazardous Material Sites

URL: http://dpep.broward.org/Enviros/default.aspx?PossePresentation=FacilitiesAdvancedSearch URL Instructions: Go to URL, enter Facility Number under EPD Site Number and Click Search.

Facility Number: 02181

Alternate Location: HALLANDALE BEACH BLVD

| DATABASE | STATUS | DISTANCE | ELEVATION | MAP ID |
|--------------------------------|--------|------------------|-----------|--------|
| County-Others-FL | Listed | Subject Site | 6 ft | 128 |
| SITE NAME | | | MAPS | ID |
| Hallandale Complete Auto, Inc. | | <u>1, 3</u> | 02919-BRO | |
| ADDRESS | | CITY | ZIP | |
| 26 NW 9TH TER | | Hallandale Beach | 33009 | |

DETAILS

County: Broward

Website: http://dpep.broward.org/Enviros/default.aspx?PossePresentation=FacilityNumberSearch Go to this website and search using the facility number for more site information.

Responsible Agency: Pollution Prevention, Remediation and Air Quality Division of Broward County

Type: Hazardous Material Sites

URL: http://dpep.broward.org/Enviros/default.aspx?PossePresentation=FacilitiesAdvancedSearch URL Instructions: Go to URL, enter Facility Number under EPD Site Number and Click Search.

Facility Number: 02919



| DATABASE | STATUS | DISTANCE | ELEVATION | MAP ID |
|-------------------------------------|--------|---------------------|-----------|--------|
| County-Others-FL | Listed | Subject Site | 9 ft | 135 |
| SITE NAME | | | MAPS | ID |
| Hallandale Artificial Kidney Center | | <u>1</u> , <u>3</u> | 05533-BRO | |
| ADDRESS | | CITY | ZIP | |
| 2655 HOLLYWOOD BLVD | | Hollywood | 33020 | |

County: Broward

Website: http://dpep.broward.org/Enviros/default.aspx?PossePresentation=FacilityNumberSearch Go to this website and search using the facility number for more site information.

Responsible Agency: Pollution Prevention, Remediation and Air Quality Division of Broward County

Type: Hazardous Material Sites

URL: http://dpep.broward.org/Enviros/default.aspx?PossePresentation=FacilitiesAdvancedSearch URL Instructions: Go to URL, enter Facility Number under EPD Site Number and Click Search.

Facility Number: 05533

Alternate Location: Not Reported

| DATABASE | STATUS | DISTANCE | ELEVATION | MAP ID |
|-----------------------|--------|--------------|-----------|--------|
| County-Others-FL | Listed | Subject Site | 9 ft | 111 |
| SITE NAME | | | MAPS | ID |
| McNicol Middle School | | <u>1, 3</u> | 12247-BRO | |
| ADDRESS | | CITY | ZIP | |
| 1602 S 27TH AVE | | Hollywood | 33020 | |

DETAILS

County: Broward

Website: http://dpep.broward.org/Enviros/default.aspx?PossePresentation=FacilityNumberSearch Go to this website and search using the facility number for more site information.

Responsible Agency: Pollution Prevention, Remediation and Air Quality Division of Broward County

Type: Hazardous Material Sites

URL: http://dpep.broward.org/Enviros/default.aspx?PossePresentation=FacilitiesAdvancedSearch URL Instructions: Go to URL, enter Facility Number under EPD Site Number and Click Search.

Facility Number: 12247



| DATABASE | STATUS | DISTANCE | ELEVATION | MAP ID |
|------------------------------|--------|---------------------|-----------|--------|
| County-Others-FL | Listed | Subject Site | 6 ft | 84 |
| SITE NAME | | | MAPS | ID |
| Auto Clinic of South Florida | | <u>1</u> , <u>3</u> | 04469-BRO | |
| ADDRESS | | CITY | ZIP | |
| 311 ANSIN BLVD | | Hallandale Beach | 33009 | |

County: Broward

Website: http://dpep.broward.org/Enviros/default.aspx?PossePresentation=FacilityNumberSearch Go to this website and search using the facility number for more site information.

Responsible Agency: Pollution Prevention, Remediation and Air Quality Division of Broward County

Type: Hazardous Material Sites

URL: http://dpep.broward.org/Enviros/default.aspx?PossePresentation=FacilitiesAdvancedSearch URL Instructions: Go to URL, enter Facility Number under EPD Site Number and Click Search.

Facility Number: 04469

Alternate Location: Not Reported

| DATABASE | STATUS | DISTANCE | ELEVATION | MAP ID |
|---|--------|------------------|-------------|-----------|
| County-Others-FL | Listed | Subject Site | 6 ft | 110 |
| SITE NAME | | | MAPS | ID |
| Partners Petroleum Hallandale Beach Corp. | | | <u>1, 3</u> | 04662-BRO |
| ADDRESS | | CITY | ZIP | |
| 1080 W HALLANDALE BEACH BLVD | | Hallandale Beach | 33009 | |

DETAILS

County: Broward

Website: http://dpep.broward.org/Enviros/default.aspx?PossePresentation=FacilityNumberSearch Go to this website and search using the facility number for more site information.

Responsible Agency: Pollution Prevention, Remediation and Air Quality Division of Broward County

Type: Hazardous Material Sites

URL: http://dpep.broward.org/Enviros/default.aspx?PossePresentation=FacilitiesAdvancedSearch URL Instructions: Go to URL, enter Facility Number under EPD Site Number and Click Search.

Facility Number: 04662



| DATABASE | STATUS | DISTANCE | ELEVATION | MAP ID |
|-------------------------------------|--------|---------------------|-----------|--------|
| County-Others-FL | Listed | Subject Site | 8 ft | 109 |
| SITE NAME | | | MAPS | ID |
| Pembroke Auto & Truck Service, Inc. | | <u>1</u> , <u>3</u> | 04647-BRO | |
| ADDRESS | | CITY | ZIP | |
| 2875 SW 30TH AVE | | Pembroke Park | 33009 | |

County: Broward

Website: http://dpep.broward.org/Enviros/default.aspx?PossePresentation=FacilityNumberSearch Go to this website and search using the facility number for more site information.

Responsible Agency: Pollution Prevention, Remediation and Air Quality Division of Broward County

Type: Hazardous Material Sites

URL: http://dpep.broward.org/Enviros/default.aspx?PossePresentation=FacilitiesAdvancedSearch URL Instructions: Go to URL, enter Facility Number under EPD Site Number and Click Search.

Facility Number: 04647

Alternate Location: Not Reported

| DATABASE | STATUS | DISTANCE | ELEVATION | MAP ID |
|----------------------|--------|---------------------|-----------|--------|
| County-Others-FL | Listed | Subject Site | 7 ft | 97 |
| SITE NAME | | | MAPS | ID |
| Microfilm Depot, The | | <u>1</u> , <u>3</u> | 08055-BRO | |
| ADDRESS | | CITY | ZIP | |
| 1843 SW 31ST AVE | | Pembroke Park | 33009 | |

DETAILS

County: Broward

Website: http://dpep.broward.org/Enviros/default.aspx?PossePresentation=FacilityNumberSearch Go to this website and search using the facility number for more site information.

Responsible Agency: Pollution Prevention, Remediation and Air Quality Division of Broward County

Type: Hazardous Material Sites

URL: http://dpep.broward.org/Enviros/default.aspx?PossePresentation=FacilitiesAdvancedSearch URL Instructions: Go to URL, enter Facility Number under EPD Site Number and Click Search.

Facility Number: 08055



| DATABASE | STATUS | DISTANCE | ELEVATION | MAP ID |
|---------------------|------------------------|--------------|-----------|-----------|
| County-Others-FL | Listed | Subject Site | 7 ft | 116 |
| SITE NAME | | | MAPS | ID |
| Gr | Great Bear Auto Center | | | 03426-BRO |
| ADDRESS | | | CITY | ZIP |
| 2804 HOLLYWOOD BLVD | | | Hollywood | 33020 |

County: Broward

Website: http://dpep.broward.org/Enviros/default.aspx?PossePresentation=FacilityNumberSearch Go to this website and search using the facility number for more site information.

Responsible Agency: Pollution Prevention, Remediation and Air Quality Division of Broward County

Type: Hazardous Material Sites

URL: http://dpep.broward.org/Enviros/default.aspx?PossePresentation=FacilitiesAdvancedSearch URL Instructions: Go to URL, enter Facility Number under EPD Site Number and Click Search.

Facility Number: 03426

Alternate Location: Not Reported

| DATABASE | STATUS | DISTANCE | ELEVATION | MAP ID |
|------------------|-----------------------------|--------------|---------------|-----------|
| County-Others-FL | Listed | Subject Site | 6 ft | 112 |
| | SITE NAME | | | ID |
| WKIS | WKIS Main Transmitter Plant | | | 04706-BRO |
| | ADDRESS | | | ZIP |
| 3324 PEMBROKE RD | | | Pembroke Park | 33021 |

DETAILS

County: Broward

Website: http://dpep.broward.org/Enviros/default.aspx?PossePresentation=FacilityNumberSearch Go to this website and search using the facility number for more site information.

Responsible Agency: Pollution Prevention, Remediation and Air Quality Division of Broward County

Type: Hazardous Material Sites

URL: http://dpep.broward.org/Enviros/default.aspx?PossePresentation=FacilitiesAdvancedSearch URL Instructions: Go to URL, enter Facility Number under EPD Site Number and Click Search.

Facility Number: 04706



| DATABASE | STATUS | DISTANCE | ELEVATION | MAP ID |
|---------------------|--------------------------|--------------|-----------|-----------|
| County-Others-FL | Listed | Subject Site | 8 ft | 99 |
| SITE NAME | | | MAPS | ID |
| Ver | Venture Corporate Center | | | 08300-BRO |
| ADDRESS | | CITY | ZIP | |
| 3440 HOLLYWOOD BLVD | | | Hollywood | 33021 |

County: Broward

Website: http://dpep.broward.org/Enviros/default.aspx?PossePresentation=FacilityNumberSearch Go to this website and search using the facility number for more site information.

Responsible Agency: Pollution Prevention, Remediation and Air Quality Division of Broward County

Type: Hazardous Material Sites

URL: http://dpep.broward.org/Enviros/default.aspx?PossePresentation=FacilitiesAdvancedSearch URL Instructions: Go to URL, enter Facility Number under EPD Site Number and Click Search.

Facility Number: 08300

Alternate Location: Not Reported

| DATABASE | STATUS | DISTANCE | ELEVATION | MAP ID |
|------------------|---------------------------|--------------|-----------|-----------|
| County-Others-FL | Listed | Subject Site | 4 ft | 52 |
| | SITE NAME | | | ID |
| Mic | Michel Auto Repairs, Inc. | | | 02882-BRO |
| | ADDRESS | | | ZIP |
| 2922 JOHNSON ST | | | Hollywood | 33020 |

DETAILS

County: Broward

Website: http://dpep.broward.org/Enviros/default.aspx?PossePresentation=FacilityNumberSearch Go to this website and search using the facility number for more site information.

Responsible Agency: Pollution Prevention, Remediation and Air Quality Division of Broward County

Type: Hazardous Material Sites

URL: http://dpep.broward.org/Enviros/default.aspx?PossePresentation=FacilitiesAdvancedSearch URL Instructions: Go to URL, enter Facility Number under EPD Site Number and Click Search.

Facility Number: 02882



| DATABASE | STATUS | DISTANCE | ELEVATION | MAP ID |
|---------------------|--------------------------|--------------|-----------|-----------|
| County-Others-FL | Listed | Subject Site | 7 ft | 93 |
| | SITE NAME | | | ID |
| Mara | Marathon- Hollywood #590 | | | 04206-BRO |
| ADDRESS | | | CITY | ZIP |
| 3253 HOLLYWOOD BLVD | | | Hollywood | 33021 |

County: Broward

Website: http://dpep.broward.org/Enviros/default.aspx?PossePresentation=FacilityNumberSearch Go to this website and search using the facility number for more site information.

Responsible Agency: Pollution Prevention, Remediation and Air Quality Division of Broward County

Type: Hazardous Material Sites

URL: http://dpep.broward.org/Enviros/default.aspx?PossePresentation=FacilitiesAdvancedSearch URL Instructions: Go to URL, enter Facility Number under EPD Site Number and Click Search.

Facility Number: 04206

Alternate Location: Not Reported

| DATABASE | STATUS | DISTANCE | ELEVATION | MAP ID |
|------------------|---------------------------|--------------|---------------|-----------|
| County-Others-FL | Listed | Subject Site | 7 ft | 107 |
| SITE NAME | | | MAPS | ID |
| Dav | Davis Tours & Bus Charter | | | 11102-BRO |
| | ADDRESS | | | ZIP |
| 2550 SW 30TH AVE | | | Pembroke Park | 33009 |

DETAILS

County: Broward

Website: http://dpep.broward.org/Enviros/default.aspx?PossePresentation=FacilityNumberSearch Go to this website and search using the facility number for more site information.

Responsible Agency: Pollution Prevention, Remediation and Air Quality Division of Broward County

Type: Hazardous Material Sites

URL: http://dpep.broward.org/Enviros/default.aspx?PossePresentation=FacilitiesAdvancedSearch URL Instructions: Go to URL, enter Facility Number under EPD Site Number and Click Search.

Facility Number: 11102



| DATABASE | STATUS | DISTANCE | ELEVATION | MAP ID | | |
|------------------|------------------------------|--------------|-----------|-----------|--|--|
| County-Others-FL | Listed | Subject Site | 7 ft | 115 | | |
| | SITE NAME | | | ID | | |
| Amer | Amerika - OJ Gas Corporation | | | 04094-BRO | | |
| | ADDRESS | | | ZIP | | |
| 1021 W F | 1021 W HALLANDALE BEACH BLVD | | | 33009 | | |
| | DETAILS | | | | | |

Website: http://dpep.broward.org/Enviros/default.aspx?PossePresentation=FacilityNumberSearch Go to this website and search using the facility number for more site information.

Responsible Agency: Pollution Prevention, Remediation and Air Quality Division of Broward County

Type: Hazardous Material Sites

URL: http://dpep.broward.org/Enviros/default.aspx?PossePresentation=FacilitiesAdvancedSearch URL Instructions: Go to URL, enter Facility Number under EPD Site Number and Click Search.

Facility Number: 04094

Alternate Location: Not Reported

| DATABASE | STATUS | DISTANCE | ELEVATION | MAP ID |
|-----------------------------|-------------------|--------------|------------------|-----------|
| County-Others-FL | Listed | Subject Site | 6 ft | 130 |
| SITE NAME | | | MAPS | ID |
| | Amoco, Hallandale | | | 04111-BRO |
| | ADDRESS | | | ZIP |
| 999 W HALLANDALE BEACH BLVD | | | Hallandale Beach | 33009 |

DETAILS

County: Broward

Website: http://dpep.broward.org/Enviros/default.aspx?PossePresentation=FacilityNumberSearch Go to this website and search using the facility number for more site information.

Responsible Agency: Pollution Prevention, Remediation and Air Quality Division of Broward County

Type: Hazardous Material Sites

URL: http://dpep.broward.org/Enviros/default.aspx?PossePresentation=FacilitiesAdvancedSearch URL Instructions: Go to URL, enter Facility Number under EPD Site Number and Click Search.

Facility Number: 04111



| DATABASE | STATUS | DISTANCE | ELEVATION | MAP ID |
|------------------|--|--------------|-----------|-----------|
| County-Others-FL | Listed | Subject Site | 9 ft | 120 |
| | SITE NAME | | | ID |
| Just Rite Cle | Just Rite Cleaners/World Best Dry Cleaners | | | 03648-BRO |
| | ADDRESS | | | ZIP |
| 265 | 2654 HOLLYWOOD BLVD | | | 33020 |

County: Broward

Website: http://dpep.broward.org/Enviros/default.aspx?PossePresentation=FacilityNumberSearch Go to this website and search using the facility number for more site information.

Responsible Agency: Pollution Prevention, Remediation and Air Quality Division of Broward County

Type: Hazardous Material Sites

URL: http://dpep.broward.org/Enviros/default.aspx?PossePresentation=FacilitiesAdvancedSearch URL Instructions: Go to URL, enter Facility Number under EPD Site Number and Click Search.

Facility Number: 03648

Alternate Location: Not Reported

| DATABASE | STATUS | DISTANCE | ELEVATION | MAP ID |
|------------------|----------------------------------|--------------|---------------|-----------|
| County-Others-FL | Listed | Subject Site | 7 ft | 137 |
| | SITE NAME | | | ID |
| Pembro | Pembroke Park Shell (Giant #177) | | | 03546-BRO |
| | ADDRESS | | | ZIP |
| 3250 PEMBROKE RD | | | Pembroke Park | 33009 |

DETAILS

County: Broward

Website: http://dpep.broward.org/Enviros/default.aspx?PossePresentation=FacilityNumberSearch Go to this website and search using the facility number for more site information.

Responsible Agency: Pollution Prevention, Remediation and Air Quality Division of Broward County

Type: Hazardous Material Sites

URL: http://dpep.broward.org/Enviros/default.aspx?PossePresentation=FacilitiesAdvancedSearch URL Instructions: Go to URL, enter Facility Number under EPD Site Number and Click Search.

Facility Number: 03546



| DATABASE | STATUS | DISTANCE | ELEVATION | MAP ID |
|------------------|----------------------------|--------------|------------------|-----------|
| County-Others-FL | Listed | Subject Site | 4 ft | 146 |
| SITE NAME | | | MAPS | ID |
| КВІ | KBF of South Florida, Inc. | | | 03548-BRO |
| | ADDRESS | | | ZIP |
| 319 ANSIN BLVD | | | Hallandale Beach | 33009 |

County: Broward

Website: http://dpep.broward.org/Enviros/default.aspx?PossePresentation=FacilityNumberSearch Go to this website and search using the facility number for more site information.

Responsible Agency: Pollution Prevention, Remediation and Air Quality Division of Broward County

Type: Hazardous Material Sites

URL: http://dpep.broward.org/Enviros/default.aspx?PossePresentation=FacilitiesAdvancedSearch URL Instructions: Go to URL, enter Facility Number under EPD Site Number and Click Search.

Facility Number: 03548

Alternate Location: Not Reported

| DATABASE | STATUS | DISTANCE | ELEVATION | MAP ID |
|----------------------|--------|--------------|---------------------|-----------|
| County-Others-FL | Listed | Subject Site | 9 ft | 145 |
| SITE NAME | | | MAPS | ID |
| Microfilm Depot, The | | | <u>1</u> , <u>3</u> | 03547-BRO |
| ADDRESS | | | CITY | ZIP |
| 1213 S 30TH AVE | | | Hollywood | 33020 |

DETAILS

County: Broward

Website: http://dpep.broward.org/Enviros/default.aspx?PossePresentation=FacilityNumberSearch Go to this website and search using the facility number for more site information.

Responsible Agency: Pollution Prevention, Remediation and Air Quality Division of Broward County

Type: Hazardous Material Sites

URL: http://dpep.broward.org/Enviros/default.aspx?PossePresentation=FacilitiesAdvancedSearch URL Instructions: Go to URL, enter Facility Number under EPD Site Number and Click Search.

Facility Number: 03547



| DATABASE | STATUS | DISTANCE | ELEVATION | MAP ID |
|------------------|-------------------------------|------------------|-----------|-----------|
| County-Others-FL | Listed | Subject Site | 5 ft | 144 |
| | SITE NAME | | | ID |
| Euro | Euro International Mfg., Inc. | | | 03690-BRO |
| | ADDRESS | | CITY | ZIP |
| 373 ANSIN BLVD | | Hallandale Beach | 33009 | |

County: Broward

Website: http://dpep.broward.org/Enviros/default.aspx?PossePresentation=FacilityNumberSearch Go to this website and search using the facility number for more site information.

Responsible Agency: Pollution Prevention, Remediation and Air Quality Division of Broward County

Type: Hazardous Material Sites

URL: http://dpep.broward.org/Enviros/default.aspx?PossePresentation=FacilitiesAdvancedSearch URL Instructions: Go to URL, enter Facility Number under EPD Site Number and Click Search.

Facility Number: 03690

Alternate Location: Not Reported

| DATABASE | STATUS | DISTANCE | ELEVATION | MAP ID |
|------------------|---------------------|--------------|-------------|-----------|
| County-Others-FL | Listed | Subject Site | 10 ft | 143 |
| | SITE NAME | | | ID |
| | FCE #3826 | | <u>1, 3</u> | 03942-BRO |
| | ADDRESS | | CITY | ZIP |
| 263 | 2635 HOLLYWOOD BLVD | | Hollywood | 33020 |

DETAILS

County: Broward

Website: http://dpep.broward.org/Enviros/default.aspx?PossePresentation=FacilityNumberSearch Go to this website and search using the facility number for more site information.

Responsible Agency: Pollution Prevention, Remediation and Air Quality Division of Broward County

Type: Hazardous Material Sites

URL: http://dpep.broward.org/Enviros/default.aspx?PossePresentation=FacilitiesAdvancedSearch URL Instructions: Go to URL, enter Facility Number under EPD Site Number and Click Search.

Facility Number: 03942



| STATUS | DISTANCE | ELEVATION | MAP ID |
|-----------------------------|---------------------------------------|--|---|
| Listed | Subject Site | 6 ft | 142 |
| SITE NAME | | | ID |
| FCE #3824 | | | 03806-BRO |
| ADDRESS | | | ZIP |
| 800 W HALLANDALE BEACH BLVD | | | 33009 |
| | Listed SITE NAME FCE #3824 ADDRESS | Listed Subject Site SITE NAME FCE #3824 ADDRESS | Listed Subject Site 6 ft SITE NAME MAPS FCE #3824 1, 3 ADDRESS CITY |

County: Broward

Website: http://dpep.broward.org/Enviros/default.aspx?PossePresentation=FacilityNumberSearch Go to this website and search using the facility number for more site information.

Responsible Agency: Pollution Prevention, Remediation and Air Quality Division of Broward County

Type: Hazardous Material Sites

URL: http://dpep.broward.org/Enviros/default.aspx?PossePresentation=FacilitiesAdvancedSearch URL Instructions: Go to URL, enter Facility Number under EPD Site Number and Click Search.

Facility Number: 03806

Alternate Location: Not Reported

| DATABASE | STATUS | DISTANCE | ELEVATION | MAP ID |
|------------------|-----------------------|---------------|-----------|-----------|
| County-Others-FL | Listed | Subject Site | 7 ft | 129 |
| | SITE NAME | | | ID |
| | A & B Recycling, Inc. | | | 03206-BRO |
| | ADDRESS | | CITY | ZIP |
| 1708 SW 31ST AVE | | Pembroke Park | 33009 | |

DETAILS

County: Broward

Website: http://dpep.broward.org/Enviros/default.aspx?PossePresentation=FacilityNumberSearch Go to this website and search using the facility number for more site information.

Responsible Agency: Pollution Prevention, Remediation and Air Quality Division of Broward County

Type: Hazardous Material Sites

URL: http://dpep.broward.org/Enviros/default.aspx?PossePresentation=FacilitiesAdvancedSearch URL Instructions: Go to URL, enter Facility Number under EPD Site Number and Click Search.

Facility Number: 03206



| DATABASE | STATUS | DISTANCE | ELEVATION | MAP ID |
|-----------------------------|-----------------------------|------------------|-----------|-----------|
| County-Others-FL | Listed | Subject Site | 6 ft | 136 |
| | SITE NAME | | | ID |
| Brak | Brake And Muffler Authority | | | 04115-BRO |
| | ADDRESS | | CITY | ZIP |
| 907 W HALLANDALE BEACH BLVD | | Hallandale Beach | 33009 | |

County: Broward

Website: http://dpep.broward.org/Enviros/default.aspx?PossePresentation=FacilityNumberSearch Go to this website and search using the facility number for more site information.

Responsible Agency: Pollution Prevention, Remediation and Air Quality Division of Broward County

Type: Hazardous Material Sites

URL: http://dpep.broward.org/Enviros/default.aspx?PossePresentation=FacilitiesAdvancedSearch URL Instructions: Go to URL, enter Facility Number under EPD Site Number and Click Search.

Facility Number: 04115

Alternate Location: Not Reported

| DATABASE | STATUS | DISTANCE | ELEVATION | MAP ID |
|------------------|---------------------------|--------------|-----------|-----------|
| County-Others-FL | Listed | Subject Site | 9 ft | 133 |
| | SITE NAME | | | ID |
| Shel | Shell, Iste, IncFCE #3828 | | | 03950-BRO |
| | ADDRESS | | CITY | ZIP |
| 2801 PEMBROKE RD | | Hollywood | 33020 | |

DETAILS

County: Broward

Website: http://dpep.broward.org/Enviros/default.aspx?PossePresentation=FacilityNumberSearch Go to this website and search using the facility number for more site information.

Responsible Agency: Pollution Prevention, Remediation and Air Quality Division of Broward County

Type: Hazardous Material Sites

URL: http://dpep.broward.org/Enviros/default.aspx?PossePresentation=FacilitiesAdvancedSearch URL Instructions: Go to URL, enter Facility Number under EPD Site Number and Click Search.

Facility Number: 03950



| DATABASE | STATUS | DISTANCE | ELEVATION | MAP ID |
|---------------------|-------------------------------|--------------|---------------------|-----------|
| County-Others-FL | Listed | Subject Site | 8 ft | 134 |
| | SITE NAME | | | ID |
| FCE# | FCE #3829 - Shell Gascom, Inc | | <u>1</u> , <u>3</u> | 03951-BRO |
| | ADDRESS | | CITY | ZIP |
| 2800 HOLLYWOOD BLVD | | Hollywood | 33020 | |

County: Broward

Website: http://dpep.broward.org/Enviros/default.aspx?PossePresentation=FacilityNumberSearch Go to this website and search using the facility number for more site information.

Responsible Agency: Pollution Prevention, Remediation and Air Quality Division of Broward County

Type: Hazardous Material Sites

URL: http://dpep.broward.org/Enviros/default.aspx?PossePresentation=FacilitiesAdvancedSearch URL Instructions: Go to URL, enter Facility Number under EPD Site Number and Click Search.

Facility Number: 03951

Alternate Location: Not Reported

| DATABASE | STATUS | DISTANCE | ELEVATION | MAP ID |
|------------------|----------------------------|--------------|-----------|-----------|
| County-Others-FL | Listed | Subject Site | 6 ft | 121 |
| | SITE NAME | | | ID |
| New | New Cingular Wireless EOEX | | | 03176-BRO |
| | ADDRESS | | CITY | ZIP |
| 2960 TAFT ST | | Hollywood | 33024 | |

DETAILS

County: Broward

Website: http://dpep.broward.org/Enviros/default.aspx?PossePresentation=FacilityNumberSearch Go to this website and search using the facility number for more site information.

Responsible Agency: Pollution Prevention, Remediation and Air Quality Division of Broward County

Type: Hazardous Material Sites

URL: http://dpep.broward.org/Enviros/default.aspx?PossePresentation=FacilitiesAdvancedSearch URL Instructions: Go to URL, enter Facility Number under EPD Site Number and Click Search.

Facility Number: 03176



| DATABASE | STATUS | DISTANCE | ELEVATION | MAP ID |
|---------------------|-----------|--------------|-----------|--------------|
| County-UST-FL | Listed | Subject Site | 10 ft | 162 |
| | SITE NAME | | | ID |
| | FCE #3826 | | | 03942-05-BRO |
| | ADDRESS | | | ZIP |
| 2635 HOLLYWOOD BLVD | | | Hollywood | 33020 |
| DETAILS | | | | |

Responsible Agency: Pollution Prevention, Remediation and Air Quality Divisions of Broward County Website: http://dpep.broward.org/Enviros/default.aspx?PossePresentation=FacilitiesAdvancedSearch Website Instructions: Go to URL, under EPD Site Number enter Facility Number and Search.

Facility Number: 03942 DEP ID: 68501736

Alternate Location: Not Reported Tank Number: 03942-05 Install Date: 12/31/1980 Tank Size: 10000

Construction: E. Fiberglass Content: B. Unleaded Gasoline Status: B. Removed From Site Location: Underground

| DATABASE | STATUS | DISTANCE | ELEVATION | MAP ID |
|-----------------------------|-----------|------------------|---------------------|--------------|
| County-UST-FL | Listed | Subject Site | 6 ft | 161 |
| | SITE NAME | | | ID |
| Amoco, Hallandale | | | <u>1</u> , <u>3</u> | 04111-02-BRO |
| ADDRESS | | CITY | ZIP | |
| 999 W HALLANDALE BEACH BLVD | | Hallandale Beach | 33009 | |



County: Broward

Responsible Agency: Pollution Prevention, Remediation and Air Quality Divisions of Broward County Website: http://dpep.broward.org/Enviros/default.aspx?PossePresentation=FacilitiesAdvancedSearch Website Instructions: Go to URL, under EPD Site Number enter Facility Number and Search.

Facility Number: 04111 DEP ID: 68502072

Alternate Location: Not Reported Tank Number: 04111-02 Install Date: 5/30/1984 Tank Size: 10000 Construction: C. Steel

Content: Z. E85; 85% Ethanol & 15% Gasoline

Status: U. In-Service Location: Underground

| DATABASE | STATUS | DISTANCE | ELEVATION | MAP ID |
|-----------------|-----------------|--------------|-----------|--------------|
| County-UST-FL | Listed | Subject Site | 5 ft | 158 |
| | SITE NAME | | | ID |
| | Sunshine #30030 | | | 02119-03-BRO |
| ADDRESS | | | CITY | ZIP |
| 3000 JOHNSON ST | | Hollywood | 33021 | |

DETAILS

County: Broward

Responsible Agency: Pollution Prevention, Remediation and Air Quality Divisions of Broward County Website: http://dpep.broward.org/Enviros/default.aspx?PossePresentation=FacilitiesAdvancedSearch Website Instructions: Go to URL, under EPD Site Number enter Facility Number and Search.

Facility Number: 02119 DEP ID: 68502723

Alternate Location: Not Reported Tank Number: 02119-03 Install Date: 9/4/1990 Tank Size: 550

Construction: E. Fiberglass Content: L. Waste Oil/Used Oil Status: B. Removed From Site Location: Underground



| DATABASE | STATUS | DISTANCE | ELEVATION | MAP ID |
|-----------------|-----------------|--------------|-----------|--------------|
| County-UST-FL | Listed | Subject Site | 5 ft | 154 |
| | SITE NAME | | | ID |
| | Sunshine #30030 | | | 02119-02-BRO |
| | ADDRESS | | | ZIP |
| 3000 JOHNSON ST | | | Hollywood | 33021 |
| DETAILS | | | | |

Responsible Agency: Pollution Prevention, Remediation and Air Quality Divisions of Broward County Website: http://dpep.broward.org/Enviros/default.aspx?PossePresentation=FacilitiesAdvancedSearch Website Instructions: Go to URL, under EPD Site Number enter Facility Number and Search.

Facility Number: 02119 DEP ID: 68502723

Alternate Location: Not Reported Tank Number: 02119-02 Install Date: 9/4/1990 Tank Size: 10000

Construction: E. Fiberglass Content: B. Unleaded Gasoline

| DATABASE | STATUS | DISTANCE | ELEVATION | MAP ID |
|------------------------------|--------|------------------|---------------------|--------------|
| County-UST-FL | Listed | Subject Site | 7 ft | 163 |
| SITE NAME | | | MAPS | ID |
| Amerika - OJ Gas Corporation | | | <u>1</u> , <u>3</u> | 04094-01-BRO |
| ADDRESS | | | CITY | ZIP |
| 1021 W HALLANDALE BEACH BLVD | | Hallandale Beach | 33009 | |



County: Broward

Responsible Agency: Pollution Prevention, Remediation and Air Quality Divisions of Broward County Website: http://dpep.broward.org/Enviros/default.aspx?PossePresentation=FacilitiesAdvancedSearch Website Instructions: Go to URL, under EPD Site Number enter Facility Number and Search.

Facility Number: 04094 DEP ID: 68501728

Alternate Location: Not Reported Tank Number: 04094-01 Install Date: 1/1/2001 Tank Size: 12000

Construction: E. Fiberglass Content: B. Unleaded Gasoline Status: B. Removed From Site Location: Underground

| DATABASE | STATUS | DISTANCE | ELEVATION | MAP ID |
|-----------------|----------------|------------------|---------------------|--------------|
| County-UST-FL | Listed | Subject Site | 10 ft | 172 |
| | SITE NAME | | | ID |
| | Orion Pembroke | | <u>1</u> , <u>3</u> | 06740-03-BRO |
| ADDRESS | | CITY | ZIP | |
| 1011 NW 8TH AVE | | Hallandale Beach | 33009 | |

DETAILS

County: Broward

Responsible Agency: Pollution Prevention, Remediation and Air Quality Divisions of Broward County Website: http://dpep.broward.org/Enviros/default.aspx?PossePresentation=FacilitiesAdvancedSearch Website Instructions: Go to URL, under EPD Site Number enter Facility Number and Search.

Facility Number: 06740 DEP ID: 69807438

Alternate Location: Not Reported Tank Number: 06740-03

Install Date: 12/28/2006 5:32:33 PM

Tank Size: 10000

Construction: F. Fiberglass-clad steel

Content: D. Vehicular Diesel Status: U. In-Service Location: Underground



| DATABASE | STATUS | DISTANCE | ELEVATION | MAP ID |
|-----------------------------|-------------------|--------------|------------------|--------------|
| County-UST-FL | Listed | Subject Site | 6 ft | 161 |
| | SITE NAME | | | ID |
| | Amoco, Hallandale | | | 04111-03-BRO |
| | ADDRESS | | | ZIP |
| 999 W HALLANDALE BEACH BLVD | | | Hallandale Beach | 33009 |
| DETAILS | | | | |

Responsible Agency: Pollution Prevention, Remediation and Air Quality Divisions of Broward County Website: http://dpep.broward.org/Enviros/default.aspx?PossePresentation=FacilitiesAdvancedSearch Website Instructions: Go to URL, under EPD Site Number enter Facility Number and Search.

Facility Number: 04111 DEP ID: 68502072

Alternate Location: Not Reported Tank Number: 04111-03 Install Date: 5/30/1984 Tank Size: 10000 Construction: C. Steel

Content: B. Unleaded Gasoline

| DATABASE | STATUS | DISTANCE | ELEVATION | MAP ID |
|------------------------------|------------------------------|------------------|-----------|--------------|
| County-UST-FL | Listed | Subject Site | 7 ft | 163 |
| | SITE NAME | | | ID |
| Ameri | Amerika - OJ Gas Corporation | | | 04094-03-BRO |
| ADDRESS | | CITY | ZIP | |
| 1021 W HALLANDALE BEACH BLVD | | Hallandale Beach | 33009 | |



County: Broward

Responsible Agency: Pollution Prevention, Remediation and Air Quality Divisions of Broward County Website: http://dpep.broward.org/Enviros/default.aspx?PossePresentation=FacilitiesAdvancedSearch Website Instructions: Go to URL, under EPD Site Number enter Facility Number and Search.

Facility Number: 04094 DEP ID: 68501728

Alternate Location: Not Reported Tank Number: 04094-03 Install Date: 1/1/2001 Tank Size: 12000

Construction: F. Fiberglass-clad steel Content: B. Unleaded Gasoline Status: B. Removed From Site Location: Underground

| DATABASE | STATUS | DISTANCE | ELEVATION | MAP ID |
|------------------------------|--------|--------------|---------------------|--------------|
| County-UST-FL | Listed | Subject Site | 7 ft | 163 |
| SITE NAME | | | MAPS | ID |
| Amerika - OJ Gas Corporation | | | <u>1</u> , <u>3</u> | 04094-02-BRO |
| ADDRESS | | | CITY | ZIP |
| 1021 W HALLANDALE BEACH BLVD | | | Hallandale Beach | 33009 |

DETAILS

County: Broward

Responsible Agency: Pollution Prevention, Remediation and Air Quality Divisions of Broward County Website: http://dpep.broward.org/Enviros/default.aspx?PossePresentation=FacilitiesAdvancedSearch Website Instructions: Go to URL, under EPD Site Number enter Facility Number and Search.

Facility Number: 04094 DEP ID: 68501728

Alternate Location: Not Reported Tank Number: 04094-02 Install Date: 1/1/2001 Tank Size: 12000

Construction: F. Fiberglass-clad steel Content: B. Unleaded Gasoline Status: B. Removed From Site Location: Underground



| DATABASE | STATUS | DISTANCE | ELEVATION | MAP ID |
|-----------------|-----------------|--------------|-----------|--------------|
| County-UST-FL | Listed | Subject Site | 5 ft | 152 |
| SITE NAME | | | MAPS | ID |
| | Sunshine #30030 | | | 02119-01-BRO |
| | ADDRESS | | | ZIP |
| 3000 JOHNSON ST | | | Hollywood | 33021 |
| DETAILS | | | | |

Responsible Agency: Pollution Prevention, Remediation and Air Quality Divisions of Broward County Website: http://dpep.broward.org/Enviros/default.aspx?PossePresentation=FacilitiesAdvancedSearch Website Instructions: Go to URL, under EPD Site Number enter Facility Number and Search.

Facility Number: 02119 DEP ID: 68502723

Alternate Location: Not Reported Tank Number: 02119-01 Install Date: 9/4/1990 Tank Size: 10000

Construction: E. Fiberglass Content: B. Unleaded Gasoline

| DATABASE | STATUS | DISTANCE | ELEVATION | MAP ID |
|------------------------------|--------|------------------|---------------------|--------------|
| County-UST-FL | Listed | Subject Site | 7 ft | 177 |
| SITE NAME | | | MAPS | ID |
| Amerika - OJ Gas Corporation | | | <u>1</u> , <u>3</u> | 04094-05-BRO |
| ADDRESS | | CITY | ZIP | |
| 1021 W HALLANDALE BEACH BLVD | | Hallandale Beach | 33009 | |



County: Broward

Responsible Agency: Pollution Prevention, Remediation and Air Quality Divisions of Broward County Website: http://dpep.broward.org/Enviros/default.aspx?PossePresentation=FacilitiesAdvancedSearch Website Instructions: Go to URL, under EPD Site Number enter Facility Number and Search.

Facility Number: 04094 DEP ID: 68501728

Alternate Location: Not Reported Tank Number: 04094-05 Install Date: 11/1/1977 Tank Size: 12000

Construction: E. Fiberglass Content: B. Unleaded Gasoline Status: B. Removed From Site Location: Underground

| DATABASE | STATUS | DISTANCE | ELEVATION | MAP ID |
|------------------------------|------------------------------|------------------|---------------------|--------------|
| County-UST-FL | Listed | Subject Site | 7 ft | 179 |
| | SITE NAME | | | ID |
| Ameri | Amerika - OJ Gas Corporation | | <u>1</u> , <u>3</u> | 04094-04-BRO |
| | ADDRESS | | CITY | ZIP |
| 1021 W HALLANDALE BEACH BLVD | | Hallandale Beach | 33009 | |

DETAILS

County: Broward

Responsible Agency: Pollution Prevention, Remediation and Air Quality Divisions of Broward County Website: http://dpep.broward.org/Enviros/default.aspx?PossePresentation=FacilitiesAdvancedSearch Website Instructions: Go to URL, under EPD Site Number enter Facility Number and Search.

Facility Number: 04094 DEP ID: 68501728

Alternate Location: Not Reported Tank Number: 04094-04 Install Date: 11/1/1977 Tank Size: 12000

Construction: E. Fiberglass Content: B. Unleaded Gasoline Status: B. Removed From Site Location: Underground



| DATABASE | STATUS | DISTANCE | ELEVATION | MAP ID |
|------------------------------|---|--------------|------------------|--------------|
| County-UST-FL | Listed | Subject Site | 6 ft | 171 |
| | SITE NAME | | | ID |
| Partners Pet | Partners Petroleum Hallandale Beach Corp. | | | 04662-02-BRO |
| | ADDRESS | | | ZIP |
| 1080 W HALLANDALE BEACH BLVD | | | Hallandale Beach | 33009 |
| DETAILS | | | | |

Responsible Agency: Pollution Prevention, Remediation and Air Quality Divisions of Broward County Website: http://dpep.broward.org/Enviros/default.aspx?PossePresentation=FacilitiesAdvancedSearch Website Instructions: Go to URL, under EPD Site Number enter Facility Number and Search.

Facility Number: 04662 DEP ID: 68502695

Alternate Location: Not Reported Tank Number: 04662-02 Install Date: 10/20/1999 Tank Size: 8000

Construction: F. Fiberglass-clad steel Content: B. Unleaded Gasoline

Status: 1. Installation / Modification; Out-of-Service

| DATABASE | STATUS | DISTANCE | ELEVATION | MAP ID |
|-----------------|--------|--------------|---------------------|--------------|
| County-UST-FL | Listed | Subject Site | 10 ft | 172 |
| SITE NAME | | | MAPS | ID |
| Orion Pembroke | | | <u>1</u> , <u>3</u> | 06740-02-BRO |
| ADDRESS | | | CITY | ZIP |
| 1011 NW 8TH AVE | | | Hallandale Beach | 33009 |



County: Broward

Responsible Agency: Pollution Prevention, Remediation and Air Quality Divisions of Broward County Website: http://dpep.broward.org/Enviros/default.aspx?PossePresentation=FacilitiesAdvancedSearch Website Instructions: Go to URL, under EPD Site Number enter Facility Number and Search.

Facility Number: 06740 DEP ID: 69807438

Alternate Location: Not Reported Tank Number: 06740-02

Install Date: 12/28/2006 5:32:33 PM

Tank Size: 12000

Construction: F. Fiberglass-clad steel Content: B. Unleaded Gasoline

Status: U. In-Service Location: Underground

| DATABASE | STATUS | DISTANCE | ELEVATION | MAP ID |
|-----------------|--------|--------------|---------------------|--------------|
| County-UST-FL | Listed | Subject Site | 10 ft | 172 |
| SITE NAME | | | MAPS | ID |
| Orion Pembroke | | | <u>1</u> , <u>3</u> | 06740-01-BRO |
| ADDRESS | | | CITY | ZIP |
| 1011 NW 8TH AVE | | | Hallandale Beach | 33009 |

DETAILS

County: Broward

Responsible Agency: Pollution Prevention, Remediation and Air Quality Divisions of Broward County Website: http://dpep.broward.org/Enviros/default.aspx?PossePresentation=FacilitiesAdvancedSearch Website Instructions: Go to URL, under EPD Site Number enter Facility Number and Search.

Facility Number: 06740 DEP ID: 69807438

Alternate Location: Not Reported Tank Number: 06740-01

Install Date: 12/28/2006 5:32:33 PM

Tank Size: 12000

Construction: F. Fiberglass-clad steel Content: B. Unleaded Gasoline



| DATABASE | STATUS | DISTANCE | ELEVATION | MAP ID |
|----------------|-------------------------------|--------------|------------------|--------------|
| County-UST-FL | Listed | Subject Site | 5 ft | 173 |
| | SITE NAME | | | ID |
| Jame | James Lanier Education Center | | | 07879-01-BRO |
| | ADDRESS | | | ZIP |
| 1050 NW 7TH CT | | | Hallandale Beach | 33009 |
| DETAILS | | | | |

Responsible Agency: Pollution Prevention, Remediation and Air Quality Divisions of Broward County Website: http://dpep.broward.org/Enviros/default.aspx?PossePresentation=FacilitiesAdvancedSearch Website Instructions: Go to URL, under EPD Site Number enter Facility Number and Search.

Facility Number: 07879 DEP ID: 69100221

Alternate Location: Not Reported Tank Number: 07879-01 Install Date: Not Reported Tank Size: 2500 Construction: C. Steel

Content: M. Fuel Oil: On-site Heating Oil only; USTs or ASTs < 30K gallons

Status: B. Removed From Site Location: Underground

| DATABASE | STATUS | DISTANCE | ELEVATION | MAP ID |
|-----------------------------|--------|--------------|---------------------|--------------|
| County-UST-FL | Listed | Subject Site | 6 ft | 174 |
| SITE NAME | | | MAPS | ID |
| WKIS Main Transmitter Plant | | | <u>1</u> , <u>3</u> | 04706-02-BRO |
| ADDRESS | | | CITY | ZIP |
| 3324 PEMBROKE RD | | | Pembroke Park | 33021 |



County: Broward

Responsible Agency: Pollution Prevention, Remediation and Air Quality Divisions of Broward County Website: http://dpep.broward.org/Enviros/default.aspx?PossePresentation=FacilitiesAdvancedSearch Website Instructions: Go to URL, under EPD Site Number enter Facility Number and Search.

Facility Number: 04706 DEP ID: 69700525

Alternate Location: Not Reported Tank Number: 04706-02 Install Date: 12/31/1978 Tank Size: 500 Construction: C. Steel

Content: G. Diesel; Emergency Generator

Status: B. Removed From Site Location: Underground

| DATABASE | STATUS | DISTANCE | ELEVATION | MAP ID |
|---|--------|--------------|---------------------|--------------|
| County-UST-FL | Listed | Subject Site | 6 ft | 175 |
| SITE NAME | | | MAPS | ID |
| Partners Petroleum Hallandale Beach Corp. | | | <u>1</u> , <u>3</u> | 04662-01-BRO |
| ADDRESS | | | CITY | ZIP |
| 1080 W HALLANDALE BEACH BLVD | | | Hallandale Beach | 33009 |

DETAILS

County: Broward

Responsible Agency: Pollution Prevention, Remediation and Air Quality Divisions of Broward County Website: http://dpep.broward.org/Enviros/default.aspx?PossePresentation=FacilitiesAdvancedSearch Website Instructions: Go to URL, under EPD Site Number enter Facility Number and Search.

Facility Number: 04662 DEP ID: 68502695

Alternate Location: Not Reported Tank Number: 04662-01

Install Date: 10/20/1999 Tank Size: 12000

Construction: F. Fiberglass-clad steel Content: B. Unleaded Gasoline

Status: 1. Installation / Modification; Out-of-Service



| DATABASE | STATUS | DISTANCE | ELEVATION | MAP ID |
|------------------------------|---|--------------|------------------|--------------|
| County-UST-FL | Listed | Subject Site | 6 ft | 175 |
| | SITE NAME | | | ID |
| Partners Pet | Partners Petroleum Hallandale Beach Corp. | | | 04662-03-BRO |
| | ADDRESS | | | ZIP |
| 1080 W HALLANDALE BEACH BLVD | | | Hallandale Beach | 33009 |
| DETAILS | | | | |

Responsible Agency: Pollution Prevention, Remediation and Air Quality Divisions of Broward County Website: http://dpep.broward.org/Enviros/default.aspx?PossePresentation=FacilitiesAdvancedSearch Website Instructions: Go to URL, under EPD Site Number enter Facility Number and Search.

Facility Number: 04662 DEP ID: 68502695

Alternate Location: Not Reported Tank Number: 04662-03 Install Date: 10/20/1999 Tank Size: 4000

Construction: F. Fiberglass-clad steel Content: D. Vehicular Diesel

Status: 1. Installation / Modification; Out-of-Service

| DATABASE | STATUS | DISTANCE | ELEVATION | MAP ID |
|--------------------------|--------|--------------|---------------------|--------------|
| County-UST-FL | Listed | Subject Site | 7 ft | 176 |
| SITE NAME | | | MAPS | ID |
| Marathon- Hollywood #590 | | | <u>1</u> , <u>3</u> | 04206-01-BRO |
| ADDRESS | | CITY | ZIP | |
| 3253 HOLLYWOOD BLVD | | Hollywood | 33021 | |



County: Broward

Responsible Agency: Pollution Prevention, Remediation and Air Quality Divisions of Broward County Website: http://dpep.broward.org/Enviros/default.aspx?PossePresentation=FacilitiesAdvancedSearch Website Instructions: Go to URL, under EPD Site Number enter Facility Number and Search.

Facility Number: 04206 DEP ID: 69804639

Alternate Location: Not Reported Tank Number: 04206-01

Install Date: 4/30/2002 1:58:59 PM

Tank Size: 10000

Construction: E. Fiberglass
Content: B. Unleaded Gasoline

Status: U. In-Service Location: Underground

| DATABASE | STATUS | DISTANCE | ELEVATION | MAP ID |
|-----------------------------|--------|--------------|---------------------|--------------|
| County-UST-FL | Listed | Subject Site | 6 ft | 186 |
| SITE NAME | | | MAPS | ID |
| Amoco, Hallandale | | | <u>1</u> , <u>3</u> | 04111-12-BRO |
| ADDRESS | | | CITY | ZIP |
| 999 W HALLANDALE BEACH BLVD | | | Hallandale Beach | 33009 |

DETAILS

County: Broward

Responsible Agency: Pollution Prevention, Remediation and Air Quality Divisions of Broward County Website: http://dpep.broward.org/Enviros/default.aspx?PossePresentation=FacilitiesAdvancedSearch Website Instructions: Go to URL, under EPD Site Number enter Facility Number and Search.

Facility Number: 04111 DEP ID: 68502072

Alternate Location: Not Reported Tank Number: 04111-12 Install Date: Not Reported Tank Size: 10000 Construction: C. Steel

Content: B. Unleaded Gasoline

Status: 1. Installation / Modification; Out-of-Service



| DATABASE | STATUS | DISTANCE | ELEVATION | MAP ID |
|---------------------|--------------------------|--------------|-----------|--------------|
| County-UST-FL | Listed | Subject Site | 7 ft | 180 |
| SITE NAME | | | MAPS | ID |
| Mar | Marathon- Hollywood #590 | | | 04206-03-BRO |
| | ADDRESS | | | ZIP |
| 3253 HOLLYWOOD BLVD | | | Hollywood | 33021 |
| DETAILS | | | | |

Responsible Agency: Pollution Prevention, Remediation and Air Quality Divisions of Broward County Website: http://dpep.broward.org/Enviros/default.aspx?PossePresentation=FacilitiesAdvancedSearch Website Instructions: Go to URL, under EPD Site Number enter Facility Number and Search.

Facility Number: 04206 DEP ID: 69804639

Alternate Location: Not Reported Tank Number: 04206-03

Install Date: 4/30/2002 1:58:59 PM

Tank Size: 10000

Construction: E. Fiberglass Content: B. Unleaded Gasoline

| DATABASE | STATUS | DISTANCE | ELEVATION | MAP ID |
|-----------------------------|--------|--------------|---------------------|--------------|
| County-UST-FL | Listed | Subject Site | 6 ft | 161 |
| SITE NAME | | | MAPS | ID |
| Amoco, Hallandale | | | <u>1</u> , <u>3</u> | 04111-01-BRO |
| ADDRESS | | | CITY | ZIP |
| 999 W HALLANDALE BEACH BLVD | | | Hallandale Beach | 33009 |



County: Broward

Responsible Agency: Pollution Prevention, Remediation and Air Quality Divisions of Broward County Website: http://dpep.broward.org/Enviros/default.aspx?PossePresentation=FacilitiesAdvancedSearch Website Instructions: Go to URL, under EPD Site Number enter Facility Number and Search.

Facility Number: 04111 DEP ID: 68502072

Alternate Location: Not Reported Tank Number: 04111-01 Install Date: 5/30/1984 Tank Size: 10000 Construction: C. Steel

Content: B. Unleaded Gasoline

Status: U. In-Service Location: Underground

| DATABASE | STATUS | DISTANCE | ELEVATION | MAP ID |
|-----------------------------|--------|--------------|---------------------|--------------|
| County-UST-FL | Listed | Subject Site | 6 ft | 166 |
| SITE NAME | | | MAPS | ID |
| Amoco, Hallandale | | | <u>1</u> , <u>3</u> | 04111-10-BRO |
| ADDRESS | | | CITY | ZIP |
| 999 W HALLANDALE BEACH BLVD | | | Hallandale Beach | 33009 |

DETAILS

County: Broward

Responsible Agency: Pollution Prevention, Remediation and Air Quality Divisions of Broward County Website: http://dpep.broward.org/Enviros/default.aspx?PossePresentation=FacilitiesAdvancedSearch Website Instructions: Go to URL, under EPD Site Number enter Facility Number and Search.

Facility Number: 04111 DEP ID: 68502072

Alternate Location: Not Reported Tank Number: 04111-10 Install Date: Not Reported Tank Size: 10000 Construction: C. Steel

Content: B. Unleaded Gasoline

Status: 1. Installation / Modification; Out-of-Service



| DATABASE | STATUS | DISTANCE | ELEVATION | MAP ID |
|-----------------------------|-------------------|--------------|------------------|--------------|
| County-UST-FL | Listed | Subject Site | 6 ft | 164 |
| SITE NAME | | | MAPS | ID |
| | Amoco, Hallandale | | | 04111-07-BRO |
| | ADDRESS | | | ZIP |
| 999 W HALLANDALE BEACH BLVD | | | Hallandale Beach | 33009 |
| DETAILS | | | | |

Responsible Agency: Pollution Prevention, Remediation and Air Quality Divisions of Broward County Website: http://dpep.broward.org/Enviros/default.aspx?PossePresentation=FacilitiesAdvancedSearch Website Instructions: Go to URL, under EPD Site Number enter Facility Number and Search.

Facility Number: 04111 DEP ID: 68502072

Alternate Location: Not Reported Tank Number: 04111-07 Install Date: Not Reported Tank Size: 10000

Construction: F. Fiberglass-clad steel

Content: C. Gasohol

Status: 1. Installation / Modification; Out-of-Service

| DATABASE | STATUS | DISTANCE | ELEVATION | MAP ID |
|--------------------------|--------|--------------|---------------------|--------------|
| County-UST-FL | Listed | Subject Site | 7 ft | 182 |
| SITE NAME | | | MAPS | ID |
| Marathon- Hollywood #590 | | | <u>1</u> , <u>3</u> | 04206-02-BRO |
| ADDRESS | | CITY | ZIP | |
| 3253 HOLLYWOOD BLVD | | Hollywood | 33021 | |



County: Broward

Responsible Agency: Pollution Prevention, Remediation and Air Quality Divisions of Broward County Website: http://dpep.broward.org/Enviros/default.aspx?PossePresentation=FacilitiesAdvancedSearch Website Instructions: Go to URL, under EPD Site Number enter Facility Number and Search.

Facility Number: 04206 DEP ID: 69804639

Alternate Location: Not Reported Tank Number: 04206-02

Install Date: 4/30/2002 1:58:59 PM

Tank Size: 10000

Construction: E. Fiberglass
Content: B. Unleaded Gasoline

Status: U. In-Service Location: Underground

| DATABASE | STATUS | DISTANCE | ELEVATION | MAP ID |
|--------------------------|--------|---------------------|--------------|--------|
| County-UST-FL | Listed | Subject Site | 7 ft | 185 |
| SITE NAME | | | MAPS | ID |
| Marathon- Hollywood #590 | | <u>1</u> , <u>3</u> | 04206-04-BRO | |
| ADDRESS | | CITY | ZIP | |
| 3253 HOLLYWOOD BLVD | | Hollywood | 33021 | |

DETAILS

County: Broward

Responsible Agency: Pollution Prevention, Remediation and Air Quality Divisions of Broward County Website: http://dpep.broward.org/Enviros/default.aspx?PossePresentation=FacilitiesAdvancedSearch Website Instructions: Go to URL, under EPD Site Number enter Facility Number and Search.

Facility Number: 04206 DEP ID: 69804639

Alternate Location: Not Reported Tank Number: 04206-04

Install Date: 4/30/2002 1:58:59 PM

Tank Size: 10000

Construction: E. Fiberglass Content: B. Unleaded Gasoline



| DATABASE | STATUS | DISTANCE | ELEVATION | MAP ID |
|-----------------------------|-------------------|--------------|------------------|--------------|
| County-UST-FL | Listed | Subject Site | 6 ft | 184 |
| | SITE NAME | | | ID |
| | Amoco, Hallandale | | | 04111-09-BRO |
| | ADDRESS | | | ZIP |
| 999 W HALLANDALE BEACH BLVD | | | Hallandale Beach | 33009 |
| DETAILS | | | | |

Responsible Agency: Pollution Prevention, Remediation and Air Quality Divisions of Broward County Website: http://dpep.broward.org/Enviros/default.aspx?PossePresentation=FacilitiesAdvancedSearch Website Instructions: Go to URL, under EPD Site Number enter Facility Number and Search.

Facility Number: 04111 DEP ID: 68502072

Alternate Location: Not Reported Tank Number: 04111-09 Install Date: Not Reported Tank Size: 10000 Construction: C. Steel

Content: B. Unleaded Gasoline

Status: 1. Installation / Modification; Out-of-Service

| DATABASE | STATUS | DISTANCE | ELEVATION | MAP ID |
|-----------------------------|--------|--------------|------------------|--------------|
| County-UST-FL | Listed | Subject Site | 6 ft | 184 |
| SITE NAME | | | MAPS | ID |
| Amoco, Hallandale | | | <u>1, 3</u> | 04111-08-BRO |
| ADDRESS | | | CITY | ZIP |
| 999 W HALLANDALE BEACH BLVD | | | Hallandale Beach | 33009 |



County: Broward

Responsible Agency: Pollution Prevention, Remediation and Air Quality Divisions of Broward County Website: http://dpep.broward.org/Enviros/default.aspx?PossePresentation=FacilitiesAdvancedSearch Website Instructions: Go to URL, under EPD Site Number enter Facility Number and Search.

Facility Number: 04111 DEP ID: 68502072

Alternate Location: Not Reported Tank Number: 04111-08 Install Date: Not Reported Tank Size: 10000 Construction: C. Steel

Content: B. Unleaded Gasoline

Status: 1. Installation / Modification; Out-of-Service

Location: Underground

| DATABASE | STATUS | DISTANCE | ELEVATION | MAP ID |
|-----------------------------|--------|--------------|---------------------|--------------|
| County-UST-FL | Listed | Subject Site | 6 ft | 184 |
| SITE NAME | | | MAPS | ID |
| Amoco, Hallandale | | | <u>1</u> , <u>3</u> | 04111-14-BRO |
| ADDRESS | | | CITY | ZIP |
| 999 W HALLANDALE BEACH BLVD | | | Hallandale Beach | 33009 |

DETAILS

County: Broward

Responsible Agency: Pollution Prevention, Remediation and Air Quality Divisions of Broward County Website: http://dpep.broward.org/Enviros/default.aspx?PossePresentation=FacilitiesAdvancedSearch Website Instructions: Go to URL, under EPD Site Number enter Facility Number and Search.

Facility Number: 04111 DEP ID: 68502072

Alternate Location: Not Reported Tank Number: 04111-14 Install Date: Not Reported Tank Size: 10000 Construction: C. Steel

Content: B. Unleaded Gasoline

Status: 1. Installation / Modification; Out-of-Service



| DATABASE | STATUS | DISTANCE | ELEVATION | MAP ID |
|---------------------|---|--------------|---------------------|--------------|
| County-UST-FL | Listed | Subject Site | 7 ft | 150 |
| SITE NAME | | | MAPS | ID |
| City of Hollywoo | City of Hollywood, Police Evidence Storage Facility | | <u>1</u> , <u>3</u> | 00448-01-BRO |
| ADDRESS | | CITY | ZIP | |
| 3250 HOLLYWOOD BLVD | | | Hollywood | 33021 |
| DETAILS | | | | |

Responsible Agency: Pollution Prevention, Remediation and Air Quality Divisions of Broward County Website: http://dpep.broward.org/Enviros/default.aspx?PossePresentation=FacilitiesAdvancedSearch Website Instructions: Go to URL, under EPD Site Number enter Facility Number and Search.

Facility Number: 00448 DEP ID: 68622418

Alternate Location: Not Reported Tank Number: 00448-01

Install Date: 4/1/2009 4:13:51 PM

Tank Size: 4000

Construction: E. Fiberglass

Content: G. Diesel; Emergency Generator

| DATABASE | STATUS | DISTANCE | ELEVATION | MAP ID |
|-----------------------------|--------|--------------|---------------------|--------------|
| County-UST-FL | Listed | Subject Site | 6 ft | 184 |
| SITE NAME | | | MAPS | ID |
| Amoco, Hallandale | | | <u>1</u> , <u>3</u> | 04111-13-BRO |
| ADDRESS | | | CITY | ZIP |
| 999 W HALLANDALE BEACH BLVD | | | Hallandale Beach | 33009 |



County: Broward

Responsible Agency: Pollution Prevention, Remediation and Air Quality Divisions of Broward County Website: http://dpep.broward.org/Enviros/default.aspx?PossePresentation=FacilitiesAdvancedSearch Website Instructions: Go to URL, under EPD Site Number enter Facility Number and Search.

Facility Number: 04111 DEP ID: 68502072

Alternate Location: Not Reported Tank Number: 04111-13 Install Date: Not Reported Tank Size: 10000 Construction: C. Steel

Status: 1. Installation / Modification; Out-of-Service

Location: Underground

Content: C. Gasohol

| DATABASE | STATUS | DISTANCE | ELEVATION | MAP ID |
|-----------------------------|--------|------------------|---------------------|--------------|
| County-UST-FL | Listed | Subject Site | 6 ft | 178 |
| SITE NAME | | | MAPS | ID |
| Amoco, Hallandale | | | <u>1</u> , <u>3</u> | 04111-11-BRO |
| ADDRESS | | | CITY | ZIP |
| 999 W HALLANDALE BEACH BLVD | | Hallandale Beach | 33009 | |

DETAILS

County: Broward

Responsible Agency: Pollution Prevention, Remediation and Air Quality Divisions of Broward County Website: http://dpep.broward.org/Enviros/default.aspx?PossePresentation=FacilitiesAdvancedSearch Website Instructions: Go to URL, under EPD Site Number enter Facility Number and Search.

Facility Number: 04111 DEP ID: 68502072

Alternate Location: Not Reported Tank Number: 04111-11 Install Date: Not Reported Tank Size: 10000 Construction: C. Steel

Content: B. Unleaded Gasoline

Status: 1. Installation / Modification; Out-of-Service



| DATABASE | STATUS | DISTANCE | ELEVATION | MAP ID |
|-----------------------------|--------|---------------------|------------------|--------|
| County-UST-FL | Listed | Subject Site | 6 ft | 189 |
| SITE NAME | | | MAPS | ID |
| FCE #3824 | | <u>1</u> , <u>3</u> | 03806-07-BRO | |
| ADDRESS | | CITY | ZIP | |
| 800 W HALLANDALE BEACH BLVD | | | Hallandale Beach | 33009 |
| DETAILS | | | | |

Responsible Agency: Pollution Prevention, Remediation and Air Quality Divisions of Broward County Website: http://dpep.broward.org/Enviros/default.aspx?PossePresentation=FacilitiesAdvancedSearch Website Instructions: Go to URL, under EPD Site Number enter Facility Number and Search.

Facility Number: 03806 DEP ID: 68502076

Alternate Location: Not Reported Tank Number: 03806-07 Install Date: 12/31/1981 Tank Size: 560

Construction: E. Fiberglass Content: L. Waste Oil/Used Oil Status: B. Removed From Site Location: Underground

| DATABASE | STATUS | DISTANCE | ELEVATION | MAP ID |
|-----------------------------|--------|--------------|---------------------|--------------|
| County-UST-FL | Listed | Subject Site | 6 ft | 187 |
| SITE NAME | | | MAPS | ID |
| FCE #3824 | | | <u>1</u> , <u>3</u> | 03806-03-BRO |
| ADDRESS | | | CITY | ZIP |
| 800 W HALLANDALE BEACH BLVD | | | Hallandale Beach | 33009 |



County: Broward

Responsible Agency: Pollution Prevention, Remediation and Air Quality Divisions of Broward County Website: http://dpep.broward.org/Enviros/default.aspx?PossePresentation=FacilitiesAdvancedSearch

Website Instructions: Go to URL, under EPD Site Number enter Facility Number and Search.

Facility Number: 03806 DEP ID: 68502076

Alternate Location: Not Reported Tank Number: 03806-03 Install Date: 4/9/1998 Tank Size: 12000

Construction: E. Fiberglass Content: B. Unleaded Gasoline

Status: U. In-Service Location: Underground

| DATABASE | STATUS | DISTANCE | ELEVATION | MAP ID |
|-------------------------------|--------|--------------|--------------|--------|
| County-UST-FL | Listed | Subject Site | 8 ft | 169 |
| SITE NAME | | | MAPS | ID |
| FCE #3829 - Shell Gascom, Inc | | <u>1, 3</u> | 03951-04-BRO | |
| ADDRESS | | CITY | ZIP | |
| 2800 HOLLYWOOD BLVD | | Hollywood | 33020 | |

DETAILS

Responsible Agency: Pollution Prevention, Remediation and Air Quality Divisions of Broward County Website: http://dpep.broward.org/Enviros/default.aspx?PossePresentation=FacilitiesAdvancedSearch Website Instructions: Go to URL, under EPD Site Number enter Facility Number and Search.

Facility Number: 03951 DEP ID: 68502526

Alternate Location: Not Reported Tank Number: 03951-04 Install Date: 1/1/1986 Tank Size: 10000

Construction: E. Fiberglass Content: B. Unleaded Gasoline Status: B. Removed From Site Location: Underground



| DATABASE | STATUS | DISTANCE | ELEVATION | MAP ID |
|---------------------------|--------|---------------------|--------------|--------|
| County-UST-FL | Listed | Subject Site | 9 ft | 199 |
| SITE NAME | | | MAPS | ID |
| Shell, Iste, IncFCE #3828 | | <u>1</u> , <u>3</u> | 03950-04-BRO | |
| ADDRESS | | CITY | ZIP | |
| 2801 PEMBROKE RD | | | Hollywood | 33020 |
| DETAILS | | | | |

Responsible Agency: Pollution Prevention, Remediation and Air Quality Divisions of Broward County Website: http://dpep.broward.org/Enviros/default.aspx?PossePresentation=FacilitiesAdvancedSearch Website Instructions: Go to URL, under EPD Site Number enter Facility Number and Search.

Facility Number: 03950 DEP ID: 68502153

Alternate Location: Not Reported Tank Number: 03950-04 Install Date: 11/27/1985 Tank Size: 10000

Construction: E. Fiberglass Content: B. Unleaded Gasoline Status: B. Removed From Site Location: Underground

| DATABASE | STATUS | DISTANCE | ELEVATION | MAP ID |
|-------------------------------|--------|---------------------|--------------|--------|
| County-UST-FL | Listed | Subject Site | 8 ft | 169 |
| SITE NAME | | | MAPS | ID |
| FCE #3829 - Shell Gascom, Inc | | <u>1</u> , <u>3</u> | 03951-03-BRO | |
| ADDRESS | | CITY | ZIP | |
| 2800 HOLLYWOOD BLVD | | Hollywood | 33020 | |



County: Broward

Responsible Agency: Pollution Prevention, Remediation and Air Quality Divisions of Broward County Website: http://dpep.broward.org/Enviros/default.aspx?PossePresentation=FacilitiesAdvancedSearch Website Instructions: Go to URL, under EPD Site Number enter Facility Number and Search.

Facility Number: 03951 DEP ID: 68502526

Alternate Location: Not Reported Tank Number: 03951-03 Install Date: 6/19/1998 Tank Size: 10000

Construction: E. Fiberglass
Content: B. Unleaded Gasoline

Status: U. In-Service Location: Underground

| DATABASE | STATUS | DISTANCE | ELEVATION | MAP ID |
|-------------------------------|--------|--------------|--------------|--------|
| County-UST-FL | Listed | Subject Site | 8 ft | 191 |
| SITE NAME | | | MAPS | ID |
| FCE #3829 - Shell Gascom, Inc | | <u>1, 3</u> | 03951-01-BRO | |
| ADDRESS | | CITY | ZIP | |
| 2800 HOLLYWOOD BLVD | | Hollywood | 33020 | |

DETAILS

County: Broward

Responsible Agency: Pollution Prevention, Remediation and Air Quality Divisions of Broward County Website: http://dpep.broward.org/Enviros/default.aspx?PossePresentation=FacilitiesAdvancedSearch Website Instructions: Go to URL, under EPD Site Number enter Facility Number and Search.

Facility Number: 03951 DEP ID: 68502526

Alternate Location: Not Reported Tank Number: 03951-01 Install Date: 6/19/1998 Tank Size: 10000

Construction: E. Fiberglass
Content: B. Unleaded Gasoline



| DATABASE | STATUS | DISTANCE | ELEVATION | MAP ID |
|------------------|---------------------------|--------------|-----------|--------------|
| County-UST-FL | Listed | Subject Site | 9 ft | 188 |
| SITE NAME | | | MAPS | ID |
| She | Shell, Iste, IncFCE #3828 | | | 03950-05-BRO |
| | ADDRESS | | | ZIP |
| 2801 PEMBROKE RD | | | Hollywood | 33020 |
| DETAILS | | | | |

Responsible Agency: Pollution Prevention, Remediation and Air Quality Divisions of Broward County Website: http://dpep.broward.org/Enviros/default.aspx?PossePresentation=FacilitiesAdvancedSearch Website Instructions: Go to URL, under EPD Site Number enter Facility Number and Search.

Facility Number: 03950 DEP ID: 68502153

Alternate Location: Not Reported Tank Number: 03950-05 Install Date: 11/27/1985 Tank Size: 10000

| DATABASE | STATUS | DISTANCE | ELEVATION | MAP ID |
|---------------------------|--------|--------------|---------------------|--------------|
| County-UST-FL | Listed | Subject Site | 9 ft | 188 |
| SITE NAME | | | MAPS | ID |
| Shell, Iste, IncFCE #3828 | | | <u>1</u> , <u>3</u> | 03950-03-BRO |
| ADDRESS | | | CITY | ZIP |
| 2801 PEMBROKE RD | | | Hollywood | 33020 |



County: Broward

Responsible Agency: Pollution Prevention, Remediation and Air Quality Divisions of Broward County Website: http://dpep.broward.org/Enviros/default.aspx?PossePresentation=FacilitiesAdvancedSearch Website Instructions: Go to URL, under EPD Site Number enter Facility Number and Search.

Facility Number: 03950 DEP ID: 68502153

Alternate Location: Not Reported Tank Number: 03950-03 Install Date: 11/27/1985 Tank Size: 10000

Construction: E. Fiberglass Content: B. Unleaded Gasoline Status: B. Removed From Site Location: Underground

| DATABASE | STATUS | DISTANCE | ELEVATION | MAP ID |
|-------------------------------|--------|--------------|--------------|--------|
| County-UST-FL | Listed | Subject Site | 8 ft | 169 |
| SITE NAME | | | MAPS | ID |
| FCE #3829 - Shell Gascom, Inc | | <u>1, 3</u> | 03951-02-BRO | |
| ADDRESS | | | CITY | ZIP |
| 2800 HOLLYWOOD BLVD | | Hollywood | 33020 | |

DETAILS

County: Broward

Responsible Agency: Pollution Prevention, Remediation and Air Quality Divisions of Broward County Website: http://dpep.broward.org/Enviros/default.aspx?PossePresentation=FacilitiesAdvancedSearch Website Instructions: Go to URL, under EPD Site Number enter Facility Number and Search.

Facility Number: 03951 DEP ID: 68502526

Alternate Location: Not Reported Tank Number: 03951-02 Install Date: 6/19/1998 Tank Size: 10000

Construction: E. Fiberglass
Content: B. Unleaded Gasoline



| DATABASE | STATUS | DISTANCE | ELEVATION | MAP ID |
|---------------------|--------|--------------|---------------------|--------------|
| County-UST-FL | Listed | Subject Site | 10 ft | 200 |
| SITE NAME | | | MAPS | ID |
| FCE #3826 | | | <u>1</u> , <u>3</u> | 03942-03-BRO |
| ADDRESS | | | CITY | ZIP |
| 2635 HOLLYWOOD BLVD | | | Hollywood | 33020 |
| DETAILS | | | | |

Responsible Agency: Pollution Prevention, Remediation and Air Quality Divisions of Broward County Website: http://dpep.broward.org/Enviros/default.aspx?PossePresentation=FacilitiesAdvancedSearch Website Instructions: Go to URL, under EPD Site Number enter Facility Number and Search.

Facility Number: 03942 DEP ID: 68501736

Alternate Location: Not Reported Tank Number: 03942-03 Install Date: 12/15/1997 Tank Size: 12000

Construction: E. Fiberglass Content: B. Unleaded Gasoline

| DATABASE | STATUS | DISTANCE | ELEVATION | MAP ID |
|---------------------|--------|--------------|---------------------|--------------|
| County-UST-FL | Listed | Subject Site | 10 ft | 200 |
| SITE NAME | | | MAPS | ID |
| FCE #3826 | | | <u>1</u> , <u>3</u> | 03942-04-BRO |
| ADDRESS | | | CITY | ZIP |
| 2635 HOLLYWOOD BLVD | | | Hollywood | 33020 |



County: Broward

Responsible Agency: Pollution Prevention, Remediation and Air Quality Divisions of Broward County Website: http://dpep.broward.org/Enviros/default.aspx?PossePresentation=FacilitiesAdvancedSearch Website Instructions: Go to URL, under EPD Site Number enter Facility Number and Search.

Facility Number: 03942 DEP ID: 68501736

Alternate Location: Not Reported Tank Number: 03942-04 Install Date: 12/31/1980 Tank Size: 10000

Construction: E. Fiberglass Content: B. Unleaded Gasoline Status: B. Removed From Site Location: Underground

| DATABASE | STATUS | DISTANCE | ELEVATION | MAP ID |
|------------------|-----------------------|--------------|---------------|--------------|
| County-UST-FL | Listed | Subject Site | 3 ft | 148 |
| SITE NAME | | | MAPS | ID |
| F | Racetrac Station #491 | | | 02341-03-BRO |
| ADDRESS | | | CITY | ZIP |
| 3031 SW 31ST AVE | | | Pembroke Park | 33009 |

DETAILS

County: Broward

Responsible Agency: Pollution Prevention, Remediation and Air Quality Divisions of Broward County Website: http://dpep.broward.org/Enviros/default.aspx?PossePresentation=FacilitiesAdvancedSearch Website Instructions: Go to URL, under EPD Site Number enter Facility Number and Search.

Facility Number: 02341 DEP ID: 69602003

Alternate Location: Not Reported Tank Number: 02341-03 Install Date: 9/10/1995 Tank Size: 12000 Construction: C. Steel

Content: B. Unleaded Gasoline



| DATABASE | STATUS | DISTANCE | ELEVATION | MAP ID |
|---------------------------|--------|--------------|---------------------|--------------|
| County-UST-FL | Listed | Subject Site | 9 ft | 165 |
| SITE NAME | | | MAPS | ID |
| Shell, Iste, IncFCE #3828 | | | <u>1</u> , <u>3</u> | 03950-01-BRO |
| ADDRESS | | | CITY | ZIP |
| 2801 PEMBROKE RD | | | Hollywood | 33020 |
| DETAILS | | | | |

Responsible Agency: Pollution Prevention, Remediation and Air Quality Divisions of Broward County Website: http://dpep.broward.org/Enviros/default.aspx?PossePresentation=FacilitiesAdvancedSearch Website Instructions: Go to URL, under EPD Site Number enter Facility Number and Search.

Facility Number: 03950 DEP ID: 68502153

Alternate Location: Not Reported Tank Number: 03950-01 Install Date: 8/7/1998 Tank Size: 12000

Construction: E. Fiberglass Content: B. Unleaded Gasoline

| DATABASE | STATUS | DISTANCE | ELEVATION | MAP ID |
|-----------------------|--------|--------------|---------------------|--------------|
| County-UST-FL | Listed | Subject Site | 3 ft | 197 |
| SITE NAME | | | MAPS | ID |
| Racetrac Station #491 | | | <u>1</u> , <u>3</u> | 02341-02-BRO |
| ADDRESS | | | CITY | ZIP |
| 3031 SW 31ST AVE | | | Pembroke Park | 33009 |



County: Broward

Responsible Agency: Pollution Prevention, Remediation and Air Quality Divisions of Broward County Website: http://dpep.broward.org/Enviros/default.aspx?PossePresentation=FacilitiesAdvancedSearch Website Instructions: Go to URL, under EPD Site Number enter Facility Number and Search.

Facility Number: 02341 DEP ID: 69602003

Alternate Location: Not Reported Tank Number: 02341-02 Install Date: 9/10/1995 Tank Size: 12000 Construction: C. Steel

Content: B. Unleaded Gasoline

Status: U. In-Service Location: Underground

| DATABASE | STATUS | DISTANCE | ELEVATION | MAP ID |
|-----------------------------|--------|--------------|---------------------|--------------|
| County-UST-FL | Listed | Subject Site | 6 ft | 189 |
| SITE NAME | | | MAPS | ID |
| FCE #3824 | | | <u>1</u> , <u>3</u> | 03806-06-BRO |
| ADDRESS | | | CITY | ZIP |
| 800 W HALLANDALE BEACH BLVD | | | Hallandale Beach | 33009 |

DETAILS

County: Broward

Responsible Agency: Pollution Prevention, Remediation and Air Quality Divisions of Broward County Website: http://dpep.broward.org/Enviros/default.aspx?PossePresentation=FacilitiesAdvancedSearch Website Instructions: Go to URL, under EPD Site Number enter Facility Number and Search.

Facility Number: 03806 DEP ID: 68502076

Alternate Location: Not Reported Tank Number: 03806-06 Install Date: 12/31/1981

Tank Size: 10000



| DATABASE | STATUS | DISTANCE | ELEVATION | MAP ID |
|-----------------------------|-----------|--------------|------------------|--------------|
| County-UST-FL | Listed | Subject Site | 6 ft | 189 |
| SITE NAME | | | MAPS | ID |
| | FCE #3824 | | | 03806-05-BRO |
| | ADDRESS | | | ZIP |
| 800 W HALLANDALE BEACH BLVD | | | Hallandale Beach | 33009 |
| DETAILS | | | | |

Responsible Agency: Pollution Prevention, Remediation and Air Quality Divisions of Broward County Website: http://dpep.broward.org/Enviros/default.aspx?PossePresentation=FacilitiesAdvancedSearch Website Instructions: Go to URL, under EPD Site Number enter Facility Number and Search.

Facility Number: 03806 DEP ID: 68502076

Alternate Location: Not Reported Tank Number: 03806-05 Install Date: 12/31/1981 Tank Size: 10000

| DATABASE | STATUS | DISTANCE | ELEVATION | MAP ID |
|----------------------------------|--------|--------------|---------------|--------------|
| County-UST-FL | Listed | Subject Site | 7 ft | 193 |
| SITE NAME | | | MAPS | ID |
| Pembroke Park Shell (Giant #177) | | | <u>1, 3</u> | 03546-01-BRO |
| ADDRESS | | | CITY | ZIP |
| 3250 PEMBROKE RD | | | Pembroke Park | 33009 |



County: Broward

Responsible Agency: Pollution Prevention, Remediation and Air Quality Divisions of Broward County Website: http://dpep.broward.org/Enviros/default.aspx?PossePresentation=FacilitiesAdvancedSearch Website Instructions: Go to URL, under EPD Site Number enter Facility Number and Search.

Facility Number: 03546 DEP ID: 69803165

Alternate Location: Not Reported Tank Number: 03546-01 Install Date: 1/12/2003 Tank Size: 10000

Construction: F. Fiberglass-clad steel Content: B. Unleaded Gasoline

Status: U. In-Service Location: Underground

| DATABASE | STATUS | DISTANCE | ELEVATION | MAP ID |
|---------------------|--------|--------------|---------------------|--------------|
| County-UST-FL | Listed | Subject Site | 10 ft | 190 |
| SITE NAME | | | MAPS | ID |
| FCE #3826 | | | <u>1</u> , <u>3</u> | 03942-07-BRO |
| ADDRESS | | | CITY | ZIP |
| 2635 HOLLYWOOD BLVD | | | Hollywood | 33020 |

DETAILS

County: Broward

Responsible Agency: Pollution Prevention, Remediation and Air Quality Divisions of Broward County Website: http://dpep.broward.org/Enviros/default.aspx?PossePresentation=FacilitiesAdvancedSearch Website Instructions: Go to URL, under EPD Site Number enter Facility Number and Search.

Facility Number: 03942 DEP ID: 68501736

Alternate Location: Not Reported Tank Number: 03942-07

Install Date: 12/31/1980 Tank Size: 10000



| DATABASE | STATUS | DISTANCE | ELEVATION | MAP ID |
|------------------|----------------------------------|--------------|---------------|--------------|
| County-UST-FL | Listed | Subject Site | 7 ft | 195 |
| SITE NAME | | | MAPS | ID |
| Pembro | Pembroke Park Shell (Giant #177) | | | 03546-02-BRO |
| ADDRESS | | | CITY | ZIP |
| 3250 PEMBROKE RD | | | Pembroke Park | 33009 |
| DETAILS | | | | |

Responsible Agency: Pollution Prevention, Remediation and Air Quality Divisions of Broward County Website: http://dpep.broward.org/Enviros/default.aspx?PossePresentation=FacilitiesAdvancedSearch Website Instructions: Go to URL, under EPD Site Number enter Facility Number and Search.

Facility Number: 03546 DEP ID: 69803165

Alternate Location: Not Reported Tank Number: 03546-02 Install Date: 1/12/2003 Tank Size: 10000

Construction: F. Fiberglass-clad steel

Content: D. Vehicular Diesel Status: U. In-Service Location: Underground

| DATABASE | STATUS | DISTANCE | ELEVATION | MAP ID |
|----------------------------------|--------|--------------|---------------------|--------------|
| County-UST-FL | Listed | Subject Site | 7 ft | 195 |
| SITE NAME | | | MAPS | ID |
| Pembroke Park Shell (Giant #177) | | | <u>1</u> , <u>3</u> | 03546-03-BRO |
| ADDRESS | | | CITY | ZIP |
| 3250 PEMBROKE RD | | | Pembroke Park | 33009 |



County: Broward

Responsible Agency: Pollution Prevention, Remediation and Air Quality Divisions of Broward County Website: http://dpep.broward.org/Enviros/default.aspx?PossePresentation=FacilitiesAdvancedSearch Website Instructions: Go to URL, under EPD Site Number enter Facility Number and Search.

Facility Number: 03546 DEP ID: 69803165

Alternate Location: Not Reported Tank Number: 03546-03 Install Date: 1/12/2003 Tank Size: 10000

Construction: F. Fiberglass-clad steel Content: B. Unleaded Gasoline

Status: U. In-Service Location: Underground

| DATABASE | STATUS | DISTANCE | ELEVATION | MAP ID |
|---------------------|--------|--------------|---------------------|--------------|
| County-UST-FL | Listed | Subject Site | 10 ft | 198 |
| SITE NAME | | | MAPS | ID |
| FCE #3826 | | | <u>1</u> , <u>3</u> | 03942-06-BRO |
| ADDRESS | | | CITY | ZIP |
| 2635 HOLLYWOOD BLVD | | | Hollywood | 33020 |

DETAILS

County: Broward

Responsible Agency: Pollution Prevention, Remediation and Air Quality Divisions of Broward County Website: http://dpep.broward.org/Enviros/default.aspx?PossePresentation=FacilitiesAdvancedSearch Website Instructions: Go to URL, under EPD Site Number enter Facility Number and Search.

Facility Number: 03942 DEP ID: 68501736

Alternate Location: Not Reported Tank Number: 03942-06 Install Date: 12/31/1977 Tank Size: 560

Construction: E. Fiberglass Content: L. Waste Oil/Used Oil Status: B. Removed From Site



| DATABASE | STATUS | DISTANCE | ELEVATION | MAP ID |
|-----------------------------|-----------|--------------|------------------|--------------|
| County-UST-FL | Listed | Subject Site | 6 ft | 194 |
| SITE NAME | | | MAPS | ID |
| | FCE #3824 | | | 03806-01-BRO |
| ADDRESS | | | CITY | ZIP |
| 800 W HALLANDALE BEACH BLVD | | | Hallandale Beach | 33009 |
| DETAILS | | | | |

Responsible Agency: Pollution Prevention, Remediation and Air Quality Divisions of Broward County Website: http://dpep.broward.org/Enviros/default.aspx?PossePresentation=FacilitiesAdvancedSearch Website Instructions: Go to URL, under EPD Site Number enter Facility Number and Search.

Facility Number: 03806 DEP ID: 68502076

Alternate Location: Not Reported Tank Number: 03806-01 Install Date: 4/9/1998 Tank Size: 12000

Construction: E. Fiberglass Content: B. Unleaded Gasoline

| DATABASE | STATUS | DISTANCE | ELEVATION | MAP ID |
|-----------------------------|--------|--------------|---------------------|--------------|
| County-UST-FL | Listed | Subject Site | 6 ft | 192 |
| SITE NAME | | | MAPS | ID |
| FCE #3824 | | | <u>1</u> , <u>3</u> | 03806-04-BRO |
| ADDRESS | | | CITY | ZIP |
| 800 W HALLANDALE BEACH BLVD | | | Hallandale Beach | 33009 |



County: Broward

Responsible Agency: Pollution Prevention, Remediation and Air Quality Divisions of Broward County Website: http://dpep.broward.org/Enviros/default.aspx?PossePresentation=FacilitiesAdvancedSearch Website Instructions: Go to URL, under EPD Site Number enter Facility Number and Search.

Facility Number: 03806 DEP ID: 68502076

Alternate Location: Not Reported Tank Number: 03806-04 Install Date: 12/31/1981 Tank Size: 10000

Construction: E. Fiberglass Content: B. Unleaded Gasoline Status: B. Removed From Site Location: Underground

| DATABASE | STATUS | DISTANCE | ELEVATION | MAP ID |
|-----------------------------|--------|--------------|------------------|--------------|
| County-UST-FL | Listed | Subject Site | 6 ft | 194 |
| SITE NAME | | | MAPS | ID |
| FCE #3824 | | | <u>1, 3</u> | 03806-02-BRO |
| ADDRESS | | | CITY | ZIP |
| 800 W HALLANDALE BEACH BLVD | | | Hallandale Beach | 33009 |

DETAILS

County: Broward

Responsible Agency: Pollution Prevention, Remediation and Air Quality Divisions of Broward County Website: http://dpep.broward.org/Enviros/default.aspx?PossePresentation=FacilitiesAdvancedSearch Website Instructions: Go to URL, under EPD Site Number enter Facility Number and Search.

Facility Number: 03806 DEP ID: 68502076

Alternate Location: Not Reported Tank Number: 03806-02 Install Date: 4/9/1998 Tank Size: 12000

Construction: E. Fiberglass
Content: B. Unleaded Gasoline



| DATABASE | STATUS | DISTANCE | ELEVATION | MAP ID |
|------------------------------|-----------------------------|--------------|---------------|--------------|
| County-UST-FL | Listed | Subject Site | 8 ft | 196 |
| SITE NAME | | | MAPS | ID |
| Paci | Pacific Coast Services, LLC | | | 02181-01-BRO |
| | ADDRESS | | | ZIP |
| 3151 W HALLANDALE BEACH BLVD | | | Pembroke Park | 33009 |
| DETAILS | | | | |

Responsible Agency: Pollution Prevention, Remediation and Air Quality Divisions of Broward County Website: http://dpep.broward.org/Enviros/default.aspx?PossePresentation=FacilitiesAdvancedSearch Website Instructions: Go to URL, under EPD Site Number enter Facility Number and Search.

Facility Number: 02181 DEP ID: 69800048

Alternate Location: HALLANDALE BEACH BLVD

Tank Number: 02181-01 Install Date: 1/8/1999 Tank Size: 10000

Construction: F. Fiberglass-clad steel Content: B. Unleaded Gasoline

| DATABASE | STATUS | DISTANCE | ELEVATION | MAP ID |
|------------------------------|-----------|--------------|---------------------|--------------|
| County-UST-FL | Listed | Subject Site | 8 ft | 153 |
| | SITE NAME | | | ID |
| Westar | | | <u>1</u> , <u>3</u> | 02305-07-BRO |
| ADDRESS | | | CITY | ZIP |
| 3180 W HALLANDALE BEACH BLVD | | | Pembroke Park | 33009 |



County: Broward

Responsible Agency: Pollution Prevention, Remediation and Air Quality Divisions of Broward County Website: http://dpep.broward.org/Enviros/default.aspx?PossePresentation=FacilitiesAdvancedSearch Website Instructions: Go to URL, under EPD Site Number enter Facility Number and Search.

Facility Number: 02305 DEP ID: 68501699

Alternate Location: Not Reported Tank Number: 02305-07

Install Date: 6/2/2010 4:31:07 PM

Tank Size: 6000

Construction: Not Reported Content: B. Unleaded Gasoline

Status: U. In-Service Location: Underground

| DATABASE | STATUS | DISTANCE | ELEVATION | MAP ID |
|-----------------------------|--------|--------------|---------------------|--------------|
| County-UST-FL | Listed | Subject Site | 6 ft | 170 |
| SITE NAME | | | MAPS | ID |
| Amoco, Hallandale | | | <u>1</u> , <u>3</u> | 04111-06-BRO |
| ADDRESS | | | CITY | ZIP |
| 999 W HALLANDALE BEACH BLVD | | | Hallandale Beach | 33009 |

DETAILS

County: Broward

Responsible Agency: Pollution Prevention, Remediation and Air Quality Divisions of Broward County Website: http://dpep.broward.org/Enviros/default.aspx?PossePresentation=FacilitiesAdvancedSearch Website Instructions: Go to URL, under EPD Site Number enter Facility Number and Search.

Facility Number: 04111 DEP ID: 68502072

Alternate Location: Not Reported Tank Number: 04111-06 Install Date: Not Reported Tank Size: 10000

Construction: F. Fiberglass-clad steel Content: B. Unleaded Gasoline

Status: 1. Installation / Modification; Out-of-Service

Location: Underground



| DATABASE | STATUS | DISTANCE | ELEVATION | MAP ID |
|-----------------------------|-------------------|--------------|------------------|--------------|
| County-UST-FL | Listed | Subject Site | 6 ft | 166 |
| SITE NAME | | | MAPS | ID |
| | Amoco, Hallandale | | | 04111-05-BRO |
| | ADDRESS | | | ZIP |
| 999 W HALLANDALE BEACH BLVD | | | Hallandale Beach | 33009 |
| DETAILS | | | | |

Responsible Agency: Pollution Prevention, Remediation and Air Quality Divisions of Broward County Website: http://dpep.broward.org/Enviros/default.aspx?PossePresentation=FacilitiesAdvancedSearch Website Instructions: Go to URL, under EPD Site Number enter Facility Number and Search.

Facility Number: 04111 DEP ID: 68502072

Alternate Location: Not Reported Tank Number: 04111-05 Install Date: Not Reported Tank Size: 12000

Construction: F. Fiberglass-clad steel Content: B. Unleaded Gasoline

Status: 1. Installation / Modification; Out-of-Service

Location: Underground

| DATABASE | STATUS | DISTANCE | ELEVATION | MAP ID |
|-----------------------------|--------|--------------|---------------------|--------------|
| County-UST-FL | Listed | Subject Site | 6 ft | 161 |
| SITE NAME | | | MAPS | ID |
| Amoco, Hallandale | | | <u>1</u> , <u>3</u> | 04111-04-BRO |
| ADDRESS | | | CITY | ZIP |
| 999 W HALLANDALE BEACH BLVD | | | Hallandale Beach | 33009 |



County: Broward

Responsible Agency: Pollution Prevention, Remediation and Air Quality Divisions of Broward County Website: http://dpep.broward.org/Enviros/default.aspx?PossePresentation=FacilitiesAdvancedSearch Website Instructions: Go to URL, under EPD Site Number enter Facility Number and Search.

Facility Number: 04111 DEP ID: 68502072

Alternate Location: Not Reported Tank Number: 04111-04 Install Date: 5/30/1984 Tank Size: 10000 Construction: C. Steel

Content: B. Unleaded Gasoline

Status: 1. Installation / Modification; Out-of-Service

Location: Underground

| DATABASE | STATUS | DISTANCE | ELEVATION | MAP ID |
|------------------------------|--------|--------------|---------------------|--------------|
| County-UST-FL | Listed | Subject Site | 8 ft | 159 |
| SITE NAME | | | MAPS | ID |
| Pacific Coast Services, LLC | | | <u>1</u> , <u>3</u> | 02181-02-BRO |
| ADDRESS | | | CITY | ZIP |
| 3151 W HALLANDALE BEACH BLVD | | | Pembroke Park | 33009 |

DETAILS

County: Broward

Responsible Agency: Pollution Prevention, Remediation and Air Quality Divisions of Broward County Website: http://dpep.broward.org/Enviros/default.aspx?PossePresentation=FacilitiesAdvancedSearch Website Instructions: Go to URL, under EPD Site Number enter Facility Number and Search.

Facility Number: 02181 DEP ID: 69800048

Alternate Location: HALLANDALE BEACH BLVD

Tank Number: 02181-02 Install Date: 1/8/1999 Tank Size: 10000

Construction: F. Fiberglass-clad steel Content: B. Unleaded Gasoline



| DATABASE | STATUS | DISTANCE | ELEVATION | MAP ID |
|------------------------------|-----------------------------|--------------|---------------|--------------|
| County-UST-FL | Listed | Subject Site | 8 ft | 156 |
| SITE NAME | | | MAPS | ID |
| Paci | Pacific Coast Services, LLC | | | 02181-03-BRO |
| | ADDRESS | | | ZIP |
| 3151 W HALLANDALE BEACH BLVD | | | Pembroke Park | 33009 |
| DETAILS | | | | |

Responsible Agency: Pollution Prevention, Remediation and Air Quality Divisions of Broward County Website: http://dpep.broward.org/Enviros/default.aspx?PossePresentation=FacilitiesAdvancedSearch Website Instructions: Go to URL, under EPD Site Number enter Facility Number and Search.

Facility Number: 02181 DEP ID: 69800048

Alternate Location: HALLANDALE BEACH BLVD

Tank Number: 02181-03 Install Date: 1/8/1999 Tank Size: 10000

Construction: F. Fiberglass-clad steel Content: B. Unleaded Gasoline

| DATABASE | STATUS | DISTANCE | ELEVATION | MAP ID |
|---------------------------|--------|--------------|---------------------|--------------|
| County-UST-FL | Listed | Subject Site | 9 ft | 167 |
| SITE NAME | | | MAPS | ID |
| Shell, Iste, IncFCE #3828 | | | <u>1</u> , <u>3</u> | 03950-02-BRO |
| ADDRESS | | | CITY | ZIP |
| 2801 PEMBROKE RD | | | Hollywood | 33020 |



County: Broward

Responsible Agency: Pollution Prevention, Remediation and Air Quality Divisions of Broward County Website: http://dpep.broward.org/Enviros/default.aspx?PossePresentation=FacilitiesAdvancedSearch Website Instructions: Go to URL, under EPD Site Number enter Facility Number and Search.

Facility Number: 03950 DEP ID: 68502153

Alternate Location: Not Reported Tank Number: 03950-02 Install Date: 8/7/1998 Tank Size: 12000

Construction: E. Fiberglass
Content: B. Unleaded Gasoline

Status: U. In-Service Location: Underground

| DATABASE | STATUS | DISTANCE | ELEVATION | MAP ID |
|------------------------------|--------|------------------|-------------|--------------|
| County-UST-FL | Listed | Subject Site | 7 ft | 168 |
| SITE NAME | | | MAPS | ID |
| Amerika - OJ Gas Corporation | | | <u>1, 3</u> | 04094-06-BRO |
| ADDRESS | | | CITY | ZIP |
| 1021 W HALLANDALE BEACH BLVD | | Hallandale Beach | 33009 | |

DETAILS

County: Broward

Responsible Agency: Pollution Prevention, Remediation and Air Quality Divisions of Broward County Website: http://dpep.broward.org/Enviros/default.aspx?PossePresentation=FacilitiesAdvancedSearch Website Instructions: Go to URL, under EPD Site Number enter Facility Number and Search.

Facility Number: 04094 DEP ID: 68501728

Alternate Location: Not Reported Tank Number: 04094-06

Install Date: 11/1/1977 Tank Size: 12000

Construction: E. Fiberglass Content: D. Vehicular Diesel Status: B. Removed From Site Location: Underground



| DATABASE | STATUS | DISTANCE | ELEVATION | MAP ID |
|------------------------------|--------|--------------|---------------------|--------------|
| County-UST-FL | Listed | Subject Site | 8 ft | 155 |
| SITE NAME | | | MAPS | ID |
| Westar | | | <u>1</u> , <u>3</u> | 02305-01-BRO |
| ADDRESS | | | CITY | ZIP |
| 3180 W HALLANDALE BEACH BLVD | | | Pembroke Park | 33009 |
| DETAILS | | | | |

Responsible Agency: Pollution Prevention, Remediation and Air Quality Divisions of Broward County Website: http://dpep.broward.org/Enviros/default.aspx?PossePresentation=FacilitiesAdvancedSearch Website Instructions: Go to URL, under EPD Site Number enter Facility Number and Search.

Facility Number: 02305 DEP ID: 68501699

Alternate Location: Not Reported Tank Number: 02305-01 Install Date: Not Reported Tank Size: 15000

Construction: F. Fiberglass-clad steel Content: B. Unleaded Gasoline

Status: Z. Tank No Longer Contains Regulated Substance

Location: Underground

| DATABASE | STATUS | DISTANCE | ELEVATION | MAP ID |
|------------------------------|--------|--------------|---------------------|--------------|
| County-UST-FL | Listed | Subject Site | 8 ft | 157 |
| SITE NAME | | | MAPS | ID |
| Westar | | | <u>1</u> , <u>3</u> | 02305-03-BRO |
| ADDRESS | | | CITY | ZIP |
| 3180 W HALLANDALE BEACH BLVD | | | Pembroke Park | 33009 |



County: Broward

Responsible Agency: Pollution Prevention, Remediation and Air Quality Divisions of Broward County Website: http://dpep.broward.org/Enviros/default.aspx?PossePresentation=FacilitiesAdvancedSearch Website Instructions: Go to URL, under EPD Site Number enter Facility Number and Search.

Facility Number: 02305 DEP ID: 68501699

Alternate Location: Not Reported Tank Number: 02305-03 Install Date: 12/1/1985 Tank Size: 10000 Construction: C. Steel

Content: B. Unleaded Gasoline Status: B. Removed From Site Location: Underground

| DATABASE | STATUS | DISTANCE | ELEVATION | MAP ID |
|------------------------------|--------|--------------|---------------------|--------------|
| County-UST-FL | Listed | Subject Site | 8 ft | 147 |
| SITE NAME | | | MAPS | ID |
| Westar | | | <u>1</u> , <u>3</u> | 02305-04-BRO |
| ADDRESS | | | CITY | ZIP |
| 3180 W HALLANDALE BEACH BLVD | | | Pembroke Park | 33009 |

DETAILS

County: Broward

Responsible Agency: Pollution Prevention, Remediation and Air Quality Divisions of Broward County Website: http://dpep.broward.org/Enviros/default.aspx?PossePresentation=FacilitiesAdvancedSearch Website Instructions: Go to URL, under EPD Site Number enter Facility Number and Search.

Facility Number: 02305 DEP ID: 68501699

Alternate Location: Not Reported Tank Number: 02305-04 Install Date: 12/1/1985 Tank Size: 10000 Construction: C. Steel

Content: B. Unleaded Gasoline Status: B. Removed From Site Location: Underground



| DATABASE | STATUS | DISTANCE | ELEVATION | MAP ID |
|-------------------------------|--------|---------------------|--------------|--------|
| County-UST-FL | Listed | Subject Site | 8 ft | 169 |
| SITE NAME | | | MAPS | ID |
| FCE #3829 - Shell Gascom, Inc | | <u>1</u> , <u>3</u> | 03951-05-BRO | |
| ADDRESS | | CITY | ZIP | |
| 2800 HOLLYWOOD BLVD | | | Hollywood | 33020 |
| DETAILS | | | | |

Responsible Agency: Pollution Prevention, Remediation and Air Quality Divisions of Broward County Website: http://dpep.broward.org/Enviros/default.aspx?PossePresentation=FacilitiesAdvancedSearch Website Instructions: Go to URL, under EPD Site Number enter Facility Number and Search.

Facility Number: 03951 DEP ID: 68502526

Alternate Location: Not Reported Tank Number: 03951-05 Install Date: 1/2/1986 Tank Size: 10000

| DATABASE | STATUS | DISTANCE | ELEVATION | MAP ID |
|------------------------------|--------|--------------|---------------------|--------------|
| County-UST-FL | Listed | Subject Site | 8 ft | 160 |
| SITE NAME | | | MAPS | ID |
| Westar | | | <u>1</u> , <u>3</u> | 02305-06-BRO |
| ADDRESS | | | CITY | ZIP |
| 3180 W HALLANDALE BEACH BLVD | | | Pembroke Park | 33009 |



County: Broward

Responsible Agency: Pollution Prevention, Remediation and Air Quality Divisions of Broward County Website: http://dpep.broward.org/Enviros/default.aspx?PossePresentation=FacilitiesAdvancedSearch Website Instructions: Go to URL, under EPD Site Number enter Facility Number and Search.

Facility Number: 02305 DEP ID: 68501699

Alternate Location: Not Reported Tank Number: 02305-06

Install Date: 6/2/2010 4:31:07 PM

Tank Size: 12000

Construction: Not Reported Content: B. Unleaded Gasoline

Status: U. In-Service Location: Underground

| DATABASE | STATUS | DISTANCE | ELEVATION | MAP ID |
|------------------------------|--------|--------------|---------------------|--------------|
| County-UST-FL | Listed | Subject Site | 8 ft | 151 |
| SITE NAME | | | MAPS | ID |
| Westar | | | <u>1</u> , <u>3</u> | 02305-08-BRO |
| ADDRESS | | | CITY | ZIP |
| 3180 W HALLANDALE BEACH BLVD | | | Pembroke Park | 33009 |

DETAILS

County: Broward

Responsible Agency: Pollution Prevention, Remediation and Air Quality Divisions of Broward County Website: http://dpep.broward.org/Enviros/default.aspx?PossePresentation=FacilitiesAdvancedSearch Website Instructions: Go to URL, under EPD Site Number enter Facility Number and Search.

Facility Number: 02305 DEP ID: 68501699

Alternate Location: Not Reported Tank Number: 02305-08

Install Date: 6/2/2010 4:31:07 PM

Tank Size: 6000

Construction: Not Reported Content: D. Vehicular Diesel Status: U. In-Service Location: Underground



| DATABASE | STATUS | DISTANCE | ELEVATION | MAP ID | |
|------------------------------|---------|--------------|---------------|--------------|--|
| County-UST-FL | Listed | Subject Site | 8 ft | 149 | |
| SITE NAME | | | MAPS | ID | |
| | Westar | | | 02305-09-BRO | |
| | ADDRESS | | | ZIP | |
| 3180 W HALLANDALE BEACH BLVD | | | Pembroke Park | 33009 | |
| | DETAILS | | | | |

Responsible Agency: Pollution Prevention, Remediation and Air Quality Divisions of Broward County Website: http://dpep.broward.org/Enviros/default.aspx?PossePresentation=FacilitiesAdvancedSearch Website Instructions: Go to URL, under EPD Site Number enter Facility Number and Search.

Facility Number: 02305 DEP ID: 68501699

Alternate Location: Not Reported Tank Number: 02305-09 Install Date: Not Reported

Tank Size: 500 Construction: C. Steel

Content: L. Waste Oil/Used Oil Status: A. Properly Closed In-Place

Location: Underground

| DATABASE | STATUS | DISTANCE | ELEVATION | MAP ID |
|-------------------------------|--------|--------------|---------------------|--------------|
| County-UST-FL | Listed | Subject Site | 8 ft | 169 |
| SITE NAME | | | MAPS | ID |
| FCE #3829 - Shell Gascom, Inc | | | <u>1</u> , <u>3</u> | 03951-07-BRO |
| ADDRESS | | | CITY | ZIP |
| 2800 HOLLYWOOD BLVD | | | Hollywood | 33020 |



County: Broward

Responsible Agency: Pollution Prevention, Remediation and Air Quality Divisions of Broward County Website: http://dpep.broward.org/Enviros/default.aspx?PossePresentation=FacilitiesAdvancedSearch Website Instructions: Go to URL, under EPD Site Number enter Facility Number and Search.

Facility Number: 03951 DEP ID: 68502526

Alternate Location: Not Reported Tank Number: 03951-07 Install Date: 12/31/1986 Tank Size: 1000

Construction: E. Fiberglass Content: L. Waste Oil/Used Oil Status: B. Removed From Site Location: Underground

| DATABASE | STATUS | DISTANCE | ELEVATION | MAP ID |
|-------------------------------|--------|--------------|--------------|--------|
| County-UST-FL | Listed | Subject Site | 8 ft | 169 |
| SITE NAME | | | MAPS | ID |
| FCE #3829 - Shell Gascom, Inc | | <u>1, 3</u> | 03951-06-BRO | |
| ADDRESS | | CITY | ZIP | |
| 2800 HOLLYWOOD BLVD | | Hollywood | 33020 | |

DETAILS

County: Broward

Responsible Agency: Pollution Prevention, Remediation and Air Quality Divisions of Broward County Website: http://dpep.broward.org/Enviros/default.aspx?PossePresentation=FacilitiesAdvancedSearch Website Instructions: Go to URL, under EPD Site Number enter Facility Number and Search.

Facility Number: 03951 DEP ID: 68502526

Alternate Location: Not Reported Tank Number: 03951-06 Install Date: 1/2/1986 Tank Size: 10000



| DATABASE | STATUS | DISTANCE | ELEVATION | MAP ID |
|------------------------------|---------|--------------|---------------|--------------|
| County-UST-FL | Listed | Subject Site | 8 ft | 183 |
| SITE NAME | | | MAPS | ID |
| | Westar | | | 02305-02-BRO |
| | ADDRESS | | | ZIP |
| 3180 W HALLANDALE BEACH BLVD | | | Pembroke Park | 33009 |
| DETAILS | | | | |

Responsible Agency: Pollution Prevention, Remediation and Air Quality Divisions of Broward County Website: http://dpep.broward.org/Enviros/default.aspx?PossePresentation=FacilitiesAdvancedSearch Website Instructions: Go to URL, under EPD Site Number enter Facility Number and Search.

Facility Number: 02305 DEP ID: 68501699

Alternate Location: Not Reported Tank Number: 02305-02 Install Date: Not Reported Tank Size: 10000

Construction: F. Fiberglass-clad steel Content: B. Unleaded Gasoline

Status: Z. Tank No Longer Contains Regulated Substance

Location: Underground

| DATABASE | STATUS | DISTANCE | ELEVATION | MAP ID |
|---------------------|--------|--------------|-------------|--------------|
| County-UST-FL | Listed | Subject Site | 10 ft | 200 |
| SITE NAME | | | MAPS | ID |
| FCE #3826 | | | <u>1, 3</u> | 03942-02-BRO |
| ADDRESS | | | CITY | ZIP |
| 2635 HOLLYWOOD BLVD | | | Hollywood | 33020 |



County: Broward

Responsible Agency: Pollution Prevention, Remediation and Air Quality Divisions of Broward County Website: http://dpep.broward.org/Enviros/default.aspx?PossePresentation=FacilitiesAdvancedSearch Website Instructions: Go to URL, under EPD Site Number enter Facility Number and Search.

Facility Number: 03942 DEP ID: 68501736

Alternate Location: Not Reported Tank Number: 03942-02 Install Date: 12/15/1997 Tank Size: 12000

Construction: E. Fiberglass
Content: B. Unleaded Gasoline

Status: U. In-Service Location: Underground

| DATABASE | STATUS | DISTANCE | ELEVATION | MAP ID |
|---------------------|--------|--------------|---------------------|--------------|
| County-UST-FL | Listed | Subject Site | 10 ft | 200 |
| SITE NAME | | | MAPS | ID |
| FCE #3826 | | | <u>1</u> , <u>3</u> | 03942-01-BRO |
| ADDRESS | | | CITY | ZIP |
| 2635 HOLLYWOOD BLVD | | | Hollywood | 33020 |

DETAILS

County: Broward

Responsible Agency: Pollution Prevention, Remediation and Air Quality Divisions of Broward County Website: http://dpep.broward.org/Enviros/default.aspx?PossePresentation=FacilitiesAdvancedSearch Website Instructions: Go to URL, under EPD Site Number enter Facility Number and Search.

Facility Number: 03942 DEP ID: 68501736

Alternate Location: Not Reported Tank Number: 03942-01 Install Date: 12/15/1997 Tank Size: 12000

Construction: E. Fiberglass
Content: B. Unleaded Gasoline



| DATABASE | STATUS | DISTANCE | ELEVATION | MAP ID |
|-----------------------|--------|--------------|---------------------|--------------|
| County-UST-FL | Listed | Subject Site | 3 ft | 181 |
| SITE NAME | | | MAPS | ID |
| Racetrac Station #491 | | | <u>1</u> , <u>3</u> | 02341-01-BRO |
| ADDRESS | | | CITY | ZIP |
| 3031 SW 31ST AVE | | | Pembroke Park | 33009 |
| DETAILS | | | | |

Responsible Agency: Pollution Prevention, Remediation and Air Quality Divisions of Broward County Website: http://dpep.broward.org/Enviros/default.aspx?PossePresentation=FacilitiesAdvancedSearch Website Instructions: Go to URL, under EPD Site Number enter Facility Number and Search.

Facility Number: 02341 DEP ID: 69602003

Alternate Location: Not Reported Tank Number: 02341-01 Install Date: 9/10/1995 Tank Size: 12000 Construction: C. Steel

Content: B. Unleaded Gasoline

| DATABASE | STATUS | DISTANCE | ELEVATION | MAP ID |
|------------------------------|--------|--------------|---------------|--------------|
| County-UST-FL | Listed | Subject Site | 8 ft | 155 |
| SITE NAME | | | MAPS | ID |
| Westar | | | <u>1, 3</u> | 02305-05-BRO |
| ADDRESS | | | CITY | ZIP |
| 3180 W HALLANDALE BEACH BLVD | | | Pembroke Park | 33009 |



County: Broward

Responsible Agency: Pollution Prevention, Remediation and Air Quality Divisions of Broward County Website: http://dpep.broward.org/Enviros/default.aspx?PossePresentation=FacilitiesAdvancedSearch Website Instructions: Go to URL, under EPD Site Number enter Facility Number and Search.

Facility Number: 02305 DEP ID: 68501699

Alternate Location: Not Reported Tank Number: 02305-05 Install Date: 12/1/1985 Tank Size: 10000 Construction: C. Steel

Content: B. Unleaded Gasoline Status: B. Removed From Site Location: Underground

| DATABASE | STATUS | DISTANCE | ELEVATION | MAP ID |
|-----------------------|--------|--------------|---------------------|---------|
| ENF-Tanks-FL | Listed | Subject Site | 9 ft | 218 |
| SITE NAME | | | MAPS | ID |
| TEXACO-PEMBROKE ROYAL | | | <u>1</u> , <u>3</u> | 8625884 |
| ADDRESS | | | CITY | ZIP |
| 2951 PEMBROKE RD | | | HOLLYWOOD | 33020 |



Facility ID: 8625884
County Name: Broward
Activity Office: TKBWNR
DEP Contractor Owned: N
Longitude: -80.167222222222
Latitude: 25.9961111111111

Activity Name: Emergency Preparedness Information

Activity Opened Date: 10/24/2006 Activity Closed Date: 10/24/2006 Evaluation Result: Satisfied Inspector Name: Mardis, Faye H.

Underground Storage Tank (UST): Not Reported Aboveground Storage Tank (AST): Not Reported

Mineral Acid Tank (MAT): Not Reported Project Description: Annual Compliance

Activity Name: Emergency Preparedness Information

Activity Opened Date: 2/13/2007 Activity Closed Date: 2/13/2007 Evaluation Result: Satisfied Inspector Name: Mangin, Tom

Underground Storage Tank (UST): Not Reported Aboveground Storage Tank (AST): Not Reported

Mineral Acid Tank (MAT): Not Reported Project Description: Annual Compliance

| DATABASE | STATUS | DISTANCE | ELEVATION | MAP ID |
|----------------------------|--------|--------------|-------------|---------|
| ENF-Tanks-FL | Listed | Subject Site | 6 ft | 219 |
| SITE NAME | | | MAPS | ID |
| FIVE BROTHERS LLC | | | <u>1, 3</u> | 8502695 |
| ADDRESS | | | CITY | ZIP |
| 1080 W HALLANDALE BCH BLVD | | | HALLANDALE | 33009 |



Facility ID: 8502695 County Name: Broward Activity Office: TKBWNR DEP Contractor Owned: N

Longitude: -80.15

Latitude: 25.985277777778

Activity Name: Emergency Preparedness Information

Activity Opened Date: 9/21/2006 Activity Closed Date: 9/21/2006 **Evaluation Result: Satisfied** Inspector Name: Mangin, Tom

Underground Storage Tank (UST): Not Reported Aboveground Storage Tank (AST): Not Reported

Mineral Acid Tank (MAT): Not Reported Project Description: Annual Compliance

Activity Name: Emergency Preparedness Information

Activity Opened Date: 2/14/2007 Activity Closed Date: 2/14/2007 Evaluation Result: Satisfied Inspector Name: Mangin, Tom

Underground Storage Tank (UST): Not Reported Aboveground Storage Tank (AST): Not Reported

Mineral Acid Tank (MAT): Not Reported Project Description: Annual Compliance

Activity Name: Emergency Preparedness Information

| DATABASE | STATUS | DISTANCE | ELEVATION | MAP ID |
|------------------------------|--------|--------------|---------------------|---------|
| ENF-Tanks-FL | Listed | Subject Site | 7 ft | 203 |
| SITE NAME | | | MAPS | ID |
| HOLLYWOOD CITY-POLICE GARAGE | | | <u>1</u> , <u>3</u> | 8622418 |
| ADDRESS | | | CITY | ZIP |
| 3250 HOLLYWOOD BLVD | | | HOLLYWOOD | 33021 |



Facility ID: 8622418
County Name: Broward
Activity Office: TKBWNR
DEP Contractor Owned: N
Longitude: -80.1736111111111
Latitude: 26.0111111111111

Activity Name: Electronic Communication

Activity Opened Date: 2/16/2011 Activity Closed Date: 2/16/2011 Evaluation Result: Satisfied

Inspector Name: Koenig, Eduardo J.

Underground Storage Tank (UST): Not Reported Aboveground Storage Tank (AST): Not Reported

Mineral Acid Tank (MAT): Not Reported Project Description: Annual Compliance

Activity Name: Legacy

Activity Opened Date: 11/19/1999 Activity Closed Date: 11/23/1999

Evaluation Result: Minor Out of Compliance

Inspector Name: Unknown, User Underground Storage Tank (UST): 1 Aboveground Storage Tank (AST): 0 Mineral Acid Tank (MAT): Not Reported Project Description: Annual Compliance

Activity Name: Legacy

More Details Link

| DATABASE | STATUS | DISTANCE | ELEVATION | MAP ID |
|-----------------|--------|--------------|---------------------|---------|
| ENF-Tanks-FL | Listed | Subject Site | 5 ft | 209 |
| SITE NAME | | | MAPS | ID |
| SUNSHINE #30030 | | | <u>1</u> , <u>3</u> | 8502723 |
| ADDRESS | | | CITY | ZIP |
| 3000 JOHNSON ST | | | HOLLYWOOD | 33021 |



Facility ID: 8502723
County Name: Broward
Activity Office: TKBWNR
DEP Contractor Owned: N
Longitude: -80.1686111111111
Latitude: 26.017777777778

Activity Name: Emergency Preparedness Information

Activity Opened Date: 9/20/2006 Activity Closed Date: 9/20/2006 Evaluation Result: Satisfied Inspector Name: Gillespie, Dennis

Underground Storage Tank (UST): Not Reported Aboveground Storage Tank (AST): Not Reported

Mineral Acid Tank (MAT): Not Reported Project Description: Annual Compliance

Activity Name: Emergency Preparedness Information

Activity Opened Date: 2/9/2007 Activity Closed Date: 2/9/2007 Evaluation Result: Satisfied Inspector Name: Gillespie, Dennis

Underground Storage Tank (UST): Not Reported Aboveground Storage Tank (AST): Not Reported

Mineral Acid Tank (MAT): Not Reported Project Description: Annual Compliance

Activity Name: Emergency Preparedness Information

| DATABASE | STATUS | DISTANCE | ELEVATION | MAP ID |
|----------------------------|--------|--------------|---------------------|---------|
| ENF-Tanks-FL | Listed | Subject Site | 8 ft | 202 |
| SITE NAME | | | MAPS | ID |
| PACIFIC COAST SERVICES LLC | | | <u>1</u> , <u>3</u> | 9800048 |
| ADDRESS | | | CITY | ZIP |
| 3151 HALLANDALE BEACH BLVD | | | HALLANDALE | 33009 |



Facility ID: 9800048
County Name: Broward
Activity Office: TKBWNR
DEP Contractor Owned: C
Longitude: -80.1713888888889
Latitude: 25.9847222222222

Activity Name: Electronic Communication Activity Opened Date: 8/18/2015

Activity Closed Date: 8/18/2015 Evaluation Result: Satisfied Inspector Name: Scott, Dale C

Underground Storage Tank (UST): Not Reported Aboveground Storage Tank (AST): Not Reported

Mineral Acid Tank (MAT): Not Reported Project Description: Annual Compliance

Activity Name: Emergency Preparedness Information

Activity Opened Date: 9/27/2006 Activity Closed Date: 9/27/2006 Evaluation Result: Satisfied Inspector Name: Mangin, Tom

Underground Storage Tank (UST): Not Reported Aboveground Storage Tank (AST): Not Reported

Mineral Acid Tank (MAT): Not Reported Project Description: Annual Compliance

Activity Name: Emergency Preparedness Information

| DATABASE | STATUS | DISTANCE | ELEVATION | MAP ID |
|--------------------------------|--------|--------------|---------------------|---------|
| ENF-Tanks-FL | Listed | Subject Site | 10 ft | 222 |
| SITE NAME | | | MAPS | ID |
| SHELL-FIRST COAST ENERGY #3826 | | | <u>1</u> , <u>3</u> | 8501736 |
| ADDRESS | | | CITY | ZIP |
| 2635 HOLLYWOOD BLVD | | | HOLLYWOOD | 33020 |



Facility ID: 8501736 County Name: Broward Activity Office: TKBWNR DEP Contractor Owned: N Longitude: -80.160555555556 Latitude: 26.0105555555556

Activity Name: Document Management Activity Opened Date: 12/3/2007 Activity Closed Date: 7/20/2010 Evaluation Result: Complete Inspector Name: Gomez, Alfred E.

Underground Storage Tank (UST): Not Reported Aboveground Storage Tank (AST): Not Reported

Mineral Acid Tank (MAT): Not Reported

Project Description: Discharge

Activity Name: Electronic Communication Activity Opened Date: 10/5/2015

Activity Closed Date: 10/5/2015
Evaluation Result: Satisfied
Inspector Name: Scott, Dale C

Underground Storage Tank (UST): Not Reported Aboveground Storage Tank (AST): Not Reported

Mineral Acid Tank (MAT): Not Reported Project Description: Annual Compliance

Activity Name: Emergency Preparedness Information

| DATABASE | STATUS | DISTANCE | ELEVATION | MAP ID |
|-----------------------|--------|--------------|---------------------|---------|
| ENF-Tanks-FL | Listed | Subject Site | 9 ft | 213 |
| SITE NAME | | | MAPS | ID |
| MCNICOL MIDDLE SCHOOL | | | <u>1</u> , <u>3</u> | 9810015 |
| ADDRESS | | | CITY | ZIP |
| 1602 S 27TH AVE | | | HOLLYWOOD | 33020 |



Facility ID: 9810015 County Name: Broward Activity Office: TKBWNR DEP Contractor Owned: N Longitude: Not Reported Latitude: Not Reported Activity Name: Letter

Activity Opened Date: 3/18/2009 Activity Closed Date: 3/18/2009 Evaluation Result: Satisfied Inspector Name: Mangin, Tom

Underground Storage Tank (UST): Not Reported Aboveground Storage Tank (AST): Not Reported

Mineral Acid Tank (MAT): Not Reported Project Description: Non-Compliance

Activity Name: Letter

Activity Opened Date: 1/7/2010 Activity Closed Date: 1/12/2010

Evaluation Result: Minor Out of Compliance Inspector Name: Koenig, Eduardo J.

Inspector Name: Koenig, Eduardo J.

Underground Storage Tank (UST): Not Reported Aboveground Storage Tank (AST): Not Reported

Mineral Acid Tank (MAT): Not Reported Project Description: Non-Compliance

Activity Name: Letter

More Details Link

| DATABASE | STATUS | DISTANCE | ELEVATION | MAP ID |
|--------------------------------------|--------|--------------|---------------------|---------|
| ENF-Tanks-FL | Listed | Subject Site | 6 ft | 210 |
| SITE NAME | | | MAPS | ID |
| HALLANDALE BEACH CITY I-95 PUMP STAT | | | <u>1</u> , <u>3</u> | 9809512 |
| ADDRESS | | | CITY | ZIP |
| 2001 SW 30TH AVE | | | HALLANDALE | 33009 |



Facility ID: 9809512 County Name: Broward Activity Office: TKBWNR DEP Contractor Owned: N Longitude: Not Reported Latitude: Not Reported Activity Name: Letter

Activity Opened Date: 8/6/2007 Activity Closed Date: 8/23/2007 Evaluation Result: Satisfied Inspector Name: Mangin, Tom

Underground Storage Tank (UST): Not Reported Aboveground Storage Tank (AST): Not Reported

Mineral Acid Tank (MAT): Not Reported Project Description: Non-Compliance

Activity Name: Letter

Activity Opened Date: 4/14/2009 Activity Closed Date: 4/14/2009 Evaluation Result: Satisfied Inspector Name: Mangin, Tom

Underground Storage Tank (UST): Not Reported Aboveground Storage Tank (AST): Not Reported

Mineral Acid Tank (MAT): Not Reported Project Description: Non-Compliance

Activity Name: Letter

More Details Link

| DATABASE | STATUS | DISTANCE | ELEVATION | MAP ID |
|--------------------------------|--------|--------------|---------------------|---------|
| ENF-Tanks-FL | Listed | Subject Site | 6 ft | 214 |
| SITE NAME | | | MAPS | ID |
| SHELL-FIRST COAST ENERGY #3824 | | | <u>1</u> , <u>3</u> | 8502076 |
| ADDRESS | | | CITY | ZIP |
| 800 W HALLANDALE BEACH BLVD | | | HALLANDALE | 33009 |



Facility ID: 8502076 County Name: Broward Activity Office: TKBWNR DEP Contractor Owned: N Longitude: -80.1586111111111 Latitude: 25.98555555556

Activity Name: Emergency Preparedness Information

Activity Opened Date: 9/21/2006 Activity Closed Date: 9/21/2006 Evaluation Result: Satisfied Inspector Name: Mangin, Tom

Underground Storage Tank (UST): Not Reported Aboveground Storage Tank (AST): Not Reported

Mineral Acid Tank (MAT): Not Reported Project Description: Annual Compliance

Activity Name: Emergency Preparedness Information

Activity Opened Date: 2/14/2007 Activity Closed Date: 2/14/2007 Evaluation Result: Satisfied Inspector Name: Mangin, Tom

Underground Storage Tank (UST): Not Reported Aboveground Storage Tank (AST): Not Reported

Mineral Acid Tank (MAT): Not Reported Project Description: Annual Compliance

Activity Name: Emergency Preparedness Information

| DATABASE | STATUS | DISTANCE | ELEVATION | MAP ID |
|-------------------------------------|--------|--------------|---------------------|---------|
| ENF-Tanks-FL | Listed | Subject Site | 8 ft | 211 |
| SITE NAME | | | MAPS | ID |
| RE INVESTMENT SOURCE HALLANDALE LLC | | | <u>1</u> , <u>3</u> | 8501699 |
| ADDRESS | | | CITY | ZIP |
| 3180 W HALLANDALE BCH BLVD | | | HALLANDALE | 33009 |



Facility ID: 8501699 County Name: Broward Activity Office: TKBWNR DEP Contractor Owned: N Longitude: -80.17

Latitude: 25.9844444444444

Activity Name: Document Management Activity Opened Date: 12/28/2010 Activity Closed Date: 12/28/2010 Evaluation Result: Complete Inspector Name: Gomez, Alfred E.

Underground Storage Tank (UST): Not Reported Aboveground Storage Tank (AST): Not Reported

Mineral Acid Tank (MAT): Not Reported

Project Description: Closure

Activity Name: Document Management Activity Opened Date: 12/28/2010 Activity Closed Date: 12/28/2010 Evaluation Result: Complete Inspector Name: Gomez, Alfred E.

Underground Storage Tank (UST): Not Reported Aboveground Storage Tank (AST): Not Reported

Mineral Acid Tank (MAT): Not Reported

Project Description: Closure

Activity Name: Document Management

| DATABASE | STATUS | DISTANCE | ELEVATION | MAP ID |
|---------------------------|--------|--------------|---------------------|---------|
| ENF-Tanks-FL | Listed | Subject Site | 6 ft | 212 |
| SITE NAME | | | MAPS | ID |
| BRAKE & MUFFLER AUTHORITY | | | <u>1</u> , <u>3</u> | 8732245 |
| ADDRESS | | CITY | ZIP | |
| 801 W HALLANDALE BEACH RD | | HALLANDALE | 33009 | |



Activity Opened Date: 4/29/1998 Activity Closed Date: 5/4/1998

Evaluation Result: Major Out of Compliance

Inspector Name: Unknown, User

Underground Storage Tank (UST): Not Reported Aboveground Storage Tank (AST): Not Reported

Mineral Acid Tank (MAT): Not Reported Project Description: Annual Compliance

Activity Name: Legacy Activity Opened Date: 2/8/1999 Activity Closed Date: 5/10/1999

Evaluation Result: Minor Out of Compliance

Inspector Name: Fields, Leslie Underground Storage Tank (UST): 5 Aboveground Storage Tank (AST): 0 Mineral Acid Tank (MAT): Not Reported Project Description: Annual Compliance

Activity Name: Legacy

More Details Link

| DATABASE | STATUS | DISTANCE | ELEVATION | MAP ID |
|------------------------------|--------|--------------|---------------------|---------|
| ENF-Tanks-FL | Listed | Subject Site | 6 ft | 215 |
| SITE NAME | | | MAPS | ID |
| RACETRAC #491 | | | <u>1</u> , <u>3</u> | 9602003 |
| ADDRESS | | | CITY | ZIP |
| 3031 W HALLANDALE BEACH BLVD | | | PEMBROKE PARK | 33309 |



Facility ID: 9602003 County Name: Broward Activity Office: TKBWNR DEP Contractor Owned: N Longitude: -80.170833333333 Latitude: 25.9836111111111

Activity Name: Document Management Activity Opened Date: 5/23/2008 Activity Closed Date: 7/20/2010 Evaluation Result: Complete Inspector Name: Gomez, Alfred E.

Underground Storage Tank (UST): Not Reported Aboveground Storage Tank (AST): Not Reported

Mineral Acid Tank (MAT): Not Reported

Project Description: Discharge

Activity Name: Emergency Preparedness Information

Activity Opened Date: 9/27/2006 Activity Closed Date: 9/27/2006 Evaluation Result: Satisfied Inspector Name: Mardis, Faye H.

Underground Storage Tank (UST): Not Reported Aboveground Storage Tank (AST): Not Reported

Mineral Acid Tank (MAT): Not Reported Project Description: Annual Compliance

Activity Name: Emergency Preparedness Information

| DATABASE | STATUS | DISTANCE | ELEVATION | MAP ID |
|------------------|--------|--------------|---------------------|---------|
| ENF-Tanks-FL | Listed | Subject Site | 7 ft | 207 |
| SITE NAME | | | MAPS | ID |
| GIANT #177 | | | <u>1</u> , <u>3</u> | 9803165 |
| ADDRESS | | | CITY | ZIP |
| 3250 PEMBROKE RD | | | PEMBROKE PARK | 33009 |



Facility ID: 9803165 County Name: Broward Activity Office: TKBWNR DEP Contractor Owned: N Longitude: -80.1705555555556 Latitude: 25.995277777778

Activity Name: Emergency Preparedness Information

Activity Opened Date: 9/27/2006 Activity Closed Date: 9/27/2006 Evaluation Result: Satisfied Inspector Name: Mardis, Faye H.

Underground Storage Tank (UST): Not Reported Aboveground Storage Tank (AST): Not Reported

Mineral Acid Tank (MAT): Not Reported Project Description: Annual Compliance

Activity Name: Emergency Preparedness Information

Activity Opened Date: 2/14/2007 Activity Closed Date: 2/14/2007 Evaluation Result: Satisfied Inspector Name: Mardis, Faye H.

Underground Storage Tank (UST): Not Reported Aboveground Storage Tank (AST): Not Reported

Mineral Acid Tank (MAT): Not Reported Project Description: Annual Compliance

Activity Name: Emergency Preparedness Information

| DATABASE | STATUS | DISTANCE | ELEVATION | MAP ID |
|-----------------------------|--------|--------------|---------------------|---------|
| ENF-Tanks-FL | Listed | Subject Site | 4 ft | 206 |
| SITE NAME | | | MAPS | ID |
| HALLANDALE BEACH U-GAS | | | <u>1</u> , <u>3</u> | 8502072 |
| ADDRESS | | | CITY | ZIP |
| 990 W HALLANDALE BEACH BLVD | | | HALLANDALE | 33009 |



Facility ID: 8502072 County Name: Broward Activity Office: TKBWNR DEP Contractor Owned: N Longitude: -80.161666666667 Latitude: 25.9844444444444

Activity Name: Document Management Activity Opened Date: 4/23/2010 Activity Closed Date: 4/23/2010 Evaluation Result: Complete Inspector Name: Gomez, Alfred E.

Underground Storage Tank (UST): Not Reported Aboveground Storage Tank (AST): Not Reported

Mineral Acid Tank (MAT): Not Reported

Project Description: Closure

Activity Name: Electronic Communication

Activity Opened Date: 4/22/2014 Activity Closed Date: 4/22/2014 Evaluation Result: Satisfied Inspector Name: Mangin, Tom

Underground Storage Tank (UST): Not Reported Aboveground Storage Tank (AST): Not Reported

Mineral Acid Tank (MAT): Not Reported Project Description: Non-Compliance

Activity Name: Emergency Preparedness Information

| DATABASE | STATUS | DISTANCE | ELEVATION | MAP ID |
|---|--------|--------------|---------------------|---------|
| ENF-Tanks-FL | Listed | Subject Site | 8 ft | 208 |
| SITE NAME | | | MAPS | ID |
| CONROY, SIMBERG, GANNON, KREVANS & ABEL, PA | | | <u>1</u> , <u>3</u> | 8736630 |
| ADDRESS | | | CITY | ZIP |
| 3440 HOLLYWOOD BLVD | | | HOLLYWOOD | 33021 |



Activity Opened Date: 2/4/2015 Activity Closed Date: 2/4/2015 Evaluation Result: Satisfied Inspector Name: Mangin, Tom

Underground Storage Tank (UST): Not Reported Aboveground Storage Tank (AST): Not Reported

Mineral Acid Tank (MAT): Not Reported Project Description: Non-Compliance

Activity Name: Letter

Activity Opened Date: 2/4/2015 Activity Closed Date: 2/4/2015 Evaluation Result: Satisfied Inspector Name: Mangin, Tom

Underground Storage Tank (UST): Not Reported Aboveground Storage Tank (AST): Not Reported

Mineral Acid Tank (MAT): Not Reported Project Description: Non-Compliance

Activity Name: Phone Conversation

| DATABASE | STATUS | DISTANCE | ELEVATION | MAP ID |
|--------------------------------|--------|--------------|---------------------|---------|
| ENF-Tanks-FL | Listed | Subject Site | 8 ft | 204 |
| SITE NAME | | | MAPS | ID |
| SHELL-FIRST COAST ENERGY #3829 | | | <u>1</u> , <u>3</u> | 8502526 |
| ADDRESS | | | CITY | ZIP |
| 2800 HOLLYWOOD BLVD | | | HOLLYWOOD | 33020 |



Facility ID: 8502526 County Name: Broward Activity Office: TKBWNR DEP Contractor Owned: N Longitude: -80.1686111111111 Latitude: 26.0113888888889

Activity Name: Document Management Activity Opened Date: 8/4/2008 Activity Closed Date: 7/20/2010 Evaluation Result: Complete

Inspector Name: Gomez, Alfred E.

Underground Storage Tank (UST): Not Reported Aboveground Storage Tank (AST): Not Reported

Mineral Acid Tank (MAT): Not Reported

Project Description: Discharge

Activity Name: Emergency Preparedness Information

Activity Opened Date: 9/21/2006 Activity Closed Date: 9/21/2006 Evaluation Result: Satisfied Inspector Name: Mangin, Tom

Underground Storage Tank (UST): Not Reported Aboveground Storage Tank (AST): Not Reported

Mineral Acid Tank (MAT): Not Reported Project Description: Annual Compliance

Activity Name: Emergency Preparedness Information

| DATABASE | STATUS | DISTANCE | ELEVATION | MAP ID |
|------------------------------|--------|--------------|---------------------|---------|
| ENF-Tanks-FL | Listed | Subject Site | 7 ft | 201 |
| SITE NAME | | | MAPS | ID |
| HB 1000-18 LLC | | | <u>1</u> , <u>3</u> | 8501728 |
| ADDRESS | | | CITY | ZIP |
| 1021 W HALLANDALE BEACH BLVD | | | HALLANDALE | 33009 |



Facility ID: 8501728 County Name: Broward Activity Office: TKBWNR DEP Contractor Owned: N Longitude: -80.161944444444 Latitude: 25.9852777777778

Activity Name: Document Management Activity Opened Date: 5/20/2011 Activity Closed Date: 5/20/2011 Evaluation Result: Complete Inspector Name: Gomez, Alfred E.

Underground Storage Tank (UST): Not Reported Aboveground Storage Tank (AST): Not Reported

Mineral Acid Tank (MAT): Not Reported

Project Description: Closure

Activity Name: Emergency Preparedness Information

Activity Opened Date: 9/21/2006 Activity Closed Date: 9/21/2006 Evaluation Result: Satisfied Inspector Name: Mangin, Tom

Underground Storage Tank (UST): Not Reported Aboveground Storage Tank (AST): Not Reported

Mineral Acid Tank (MAT): Not Reported Project Description: Annual Compliance

Activity Name: Emergency Preparedness Information

| DATABASE | STATUS | DISTANCE | ELEVATION | MAP ID |
|---------------------|--------|--------------|---------------------|---------|
| ENF-Tanks-FL | Listed | Subject Site | 7 ft | 217 |
| SITE NAME | | | MAPS | ID |
| BP HOLLYWOOD #590 | | | <u>1</u> , <u>3</u> | 9804639 |
| ADDRESS | | | CITY | ZIP |
| 3253 HOLLYWOOD BLVD | | | HOLLYWOOD | 33021 |



Facility ID: 9804639 County Name: Broward Activity Office: TKBWNR DEP Contractor Owned: N Longitude: -80.174111111111 Latitude: 26.0112777777778

Activity Name: Document Management Activity Opened Date: 3/7/2014 Activity Closed Date: 3/7/2014 Evaluation Result: Complete Inspector Name: Wicke, Charles J.

Underground Storage Tank (UST): Not Reported Aboveground Storage Tank (AST): Not Reported

Mineral Acid Tank (MAT): Not Reported Project Description: Annual Compliance

Activity Name: Emergency Preparedness Information

Activity Opened Date: 9/19/2006 Activity Closed Date: 9/29/2006 Evaluation Result: Satisfied Inspector Name: Gillespie, Dennis

Underground Storage Tank (UST): Not Reported Aboveground Storage Tank (AST): Not Reported

Mineral Acid Tank (MAT): Not Reported Project Description: Annual Compliance

Activity Name: Emergency Preparedness Information

| DATABASE | STATUS | DISTANCE | ELEVATION | MAP ID |
|--------------------------------|--------|--------------|---------------------|---------|
| ENF-Tanks-FL | Listed | Subject Site | 9 ft | 205 |
| SITE NAME | | | MAPS | ID |
| SHELL-FIRST COAST ENERGY #3828 | | | <u>1</u> , <u>3</u> | 8502153 |
| ADDRESS | | | CITY | ZIP |
| 2801 PEMBROKE RD | | | HOLLYWOOD | 33020 |



Facility ID: 8502153 County Name: Broward Activity Office: TKBWNR DEP Contractor Owned: N Longitude: -80.1675 Latitude: 25.9958333333333

Activity Name: Document Management Activity Opened Date: 3/19/2008 Activity Closed Date: 7/20/2010 Evaluation Result: Complete Inspector Name: Gomez, Alfred E.

Underground Storage Tank (UST): Not Reported Aboveground Storage Tank (AST): Not Reported

Mineral Acid Tank (MAT): Not Reported

Project Description: Discharge

Activity Name: Emergency Preparedness Information

Activity Opened Date: 9/21/2006 Activity Closed Date: 9/21/2006 Evaluation Result: Satisfied Inspector Name: Mangin, Tom

Underground Storage Tank (UST): Not Reported Aboveground Storage Tank (AST): Not Reported

Mineral Acid Tank (MAT): Not Reported Project Description: Annual Compliance

Activity Name: Emergency Preparedness Information

| DATABASE | STATUS | DISTANCE | ELEVATION | MAP ID |
|---------------------------|--------|--------------|---------------------|---------|
| ENF-Tanks-FL | Listed | Subject Site | 6 ft | 221 |
| SITE NAME | | | MAPS | ID |
| PEMBROOK RADIO TOWER-WKIS | | | <u>1</u> , <u>3</u> | 9700525 |
| ADDRESS | | | CITY | ZIP |
| 3324 PEMBROKE RD | | | HOLLYWOOD | 33021 |



Facility ID: 9700525 County Name: Broward Activity Office: TKBWNR DEP Contractor Owned: N Longitude: -80.174444444444 Latitude: 25.9936111111111 Activity Name: Legacy

Activity Opened Date: 2/2/1999 Activity Closed Date: 4/22/1999

Evaluation Result: Major Out of Compliance

Inspector Name: Fields, Leslie Underground Storage Tank (UST): 1 Aboveground Storage Tank (AST): 0 Mineral Acid Tank (MAT): Not Reported Project Description: Annual Compliance

Activity Name: Legacy

Activity Opened Date: 5/28/1999
Activity Closed Date: 6/2/1999
Evaluation Result: In Compliance
Inspector Name: Fields, Leslie
Underground Storage Tank (UST): 1
Aboveground Storage Tank (AST): 0
Mineral Acid Tank (MAT): Not Reported
Project Description: Annual Compliance

Activity Name: Legacy

More Details Link

| DATABASE | STATUS | DISTANCE | ELEVATION | MAP ID |
|--------------------|--------|--------------|---------------------|---------|
| ENF-Tanks-FL | Listed | Subject Site | 10 ft | 220 |
| SITE NAME | | | MAPS | ID |
| ORION PEMBROKE LLC | | | <u>1</u> , <u>3</u> | 9807438 |
| ADDRESS | | | CITY | ZIP |
| 1011 NW 8TH AVE | | | HALLANDALE | 33009 |



Facility ID: 9807438
County Name: Broward
Activity Office: TKBWNR
DEP Contractor Owned: N
Longitude: Not Reported
Latitude: Not Reported

Activity Name: Emergency Preparedness Information

Activity Opened Date: 9/27/2006 Activity Closed Date: 9/27/2006 Evaluation Result: Satisfied Inspector Name: Gillespie, Dennis

Underground Storage Tank (UST): Not Reported Aboveground Storage Tank (AST): Not Reported

Mineral Acid Tank (MAT): Not Reported Project Description: Annual Compliance

Activity Name: Emergency Preparedness Information

Activity Opened Date: 2/13/2007 Activity Closed Date: 2/13/2007 Evaluation Result: Satisfied Inspector Name: Mangin, Tom

Underground Storage Tank (UST): Not Reported Aboveground Storage Tank (AST): Not Reported

Mineral Acid Tank (MAT): Not Reported Project Description: Annual Compliance

Activity Name: Emergency Preparedness Information

| DATABASE | STATUS | DISTANCE | ELEVATION | MAP ID |
|--------------------------------------|-----------|--------------|---------------------|---------|
| ENF-Tanks-FL | Listed | Subject Site | 5 ft | 216 |
| | SITE NAME | | | ID |
| BROWARD CNTY SCHOOL BD-S AREA ED CTR | | | <u>1</u> , <u>3</u> | 9100221 |
| ADDRESS | | | CITY | ZIP |
| 1050 NW 7TH CT | | | HALLANDALE | 33009 |



Facility ID: 9100221
County Name: Broward
Activity Office: TKBWNR
DEP Contractor Owned: N
Longitude: Not Reported
Latitude: Not Reported

Activity Name: Issue Document Activity Opened Date: 6/22/2007 Activity Closed Date: 6/22/2007 Evaluation Result: Satisfied Inspector Name: Gomez, Alfred E.

Underground Storage Tank (UST): Not Reported Aboveground Storage Tank (AST): Not Reported

Mineral Acid Tank (MAT): Not Reported

Project Description: Closure

Activity Name: Site Inspection
Activity Opened Date: 4/30/2007
Activity Closed Date: 4/30/2007
Evaluation Result: In Compliance
Inspector Name: Mangin, Tom
Underground Storage Tank (UST): 1
Aboveground Storage Tank (AST): 0

Mineral Acid Tank (MAT): 0 Project Description: Closure

Activity Name: Site Inspection More Details Link

| DATABASE | STATUS | DISTANCE | ELEVATION | MAP ID |
|---------------------------------|-----------|--------------|---------------------|---------|
| ERNS-US | Listed | Subject Site | 6 ft | 224 |
| | SITE NAME | | | ID |
| Not Reported by Agency | | | <u>1</u> , <u>3</u> | 1074731 |
| ADDRESS | | | CITY | ZIP |
| 1001 WEST HALLANDALE BEACH BLVD | | | HALLANDALE BEACH | |



Incident Common Information Sequence Number: 1074731

Description of Incident: CALLER IS REPORTING A RELEASE OF APPROXIMATELY 20 GALLONS OF HYDRAULIC OIL (MOBIL EAL 224H) INTO A

LAKE FROM BROKEN LINE ON A VIBRATORY HAMMER THAT WAS ON A CONSTRUCTION CRANE INSTALLING SHEET PILING.

Type of Incident: FIXED

Cause of Incident: EQUIPMENT FAILURE Incident Date/Time: 2/17/2014 1:00:00 PM Incident Date Time Group: OCCURRED Incident Location: Not Reported

Location County: BROWARD
Distance from City: Not Reported
Distance Units of Measure: Not Reported
Direction from City: Not Reported

Lat Deg: Not Reported
Lat Min: Not Reported
Lat Sec: Not Reported
Lat Quad: Not Reported
Long Deg: Not Reported
Long Min: Not Reported
Long Sec: Not Reported
Long Quad: Not Reported
Location Section: Not Reported
Location Township: Not Reported
Location Range: Not Reported

Potential Flag: N

Specific Incident Information

More Details Link

| DATABASE | STATUS | DISTANCE | ELEVATION | MAP ID |
|--------------------------------|--------|--------------|---------------------|--------|
| ERNS-US | Listed | Subject Site | 3 ft | 223 |
| SITE NAME | | | MAPS | ID |
| NEXT DOOR TO THE BELOW ADDRESS | | | <u>1</u> , <u>3</u> | 603499 |
| ADDRESS | | | CITY | ZIP |
| 3001 TAFT STREET LOT 30B | | | HOLLYWOOD | 33021 |



Incident Common Information Sequence Number: 603499

Description of Incident: CALLER IS REPORTING A TRACTOR LEAKING DIESEL FUEL DUE TO UNKNOWN CAUSES.

Type of Incident: MOBILE Cause of Incident: UNKNOWN

Incident Date/Time: 5/11/2002 2:00:00 PM Incident Date Time Group: DISCOVERED

Incident Location: NEXT DOOR TO THE BELOW ADDRESS

Location County: BROWARD
Distance from City: Not Reported
Distance Units of Measure: Not Reported
Direction from City: Not Reported

Lat Deg: Not Reported
Lat Min: Not Reported
Lat Sec: Not Reported
Lat Quad: Not Reported
Long Deg: Not Reported
Long Min: Not Reported
Long Sec: Not Reported
Long Quad: Not Reported
Location Section: Not Reported
Location Township: Not Reported
Location Range: Not Reported
Potential Flag: Not Reported

Specific Incident Information More Details Link

| DATABASE | STATUS | DISTANCE | ELEVATION | MAP ID |
|----------------------------|-----------|---------------------|-----------|--------|
| Hist-ENF-Tanks-FL | Listed | Subject Site | 8 ft | 235 |
| | SITE NAME | | | ID |
| Sunoco #0613-9968 | | <u>1</u> , <u>3</u> | 8501699 | |
| ADDRESS | | CITY | ZIP | |
| 3180 W HALLANDALE BCH BLVD | | HALLANDALE | 33009 | |



Project Num and Description Details: 221914 Compliance Assurance Hist-ENF-Tanks-FL ID: c14a9c15-f6e4-4635-abdd-9817151a59d4

Activity Code Description Detail: CWOE Compliance W/O Formal Enforcement Action

Date Done Detail: 05-11-2006 Evaluation Detail: Not Reported Fac Name Detail: Sunoco #0613-9968

Hist-ENF-Tanks-FL ID: c14a9c15-f6e4-4635-abdd-9817151a59d4 Activity Code Description Detail: NCLI Non-Compliance Letter Issued

Date Done Detail: 05-10-2006 Evaluation Detail: Not Reported Fac Name Detail: Sunoco #0613-9968

Hist-ENF-Tanks-FL ID: c14a9c15-f6e4-4635-abdd-9817151a59d4

Activity Code Description Detail: LTR Letter

Date Done Detail: 05-11-2006 Evaluation Detail: Not Reported Fac Name Detail: Sunoco #0613-9968

Hist-ENF-Tanks-FL ID: c14a9c15-f6e4-4635-abdd-9817151a59d4 Activity Code Description Detail: TCI Tank Annual Compliance Inspection

Date Done Detail: 05-10-2006

Evaluation Detail: Minor Out-of-Compliance Fac Name Detail: Sunoco #0613-9968

Hist-ENF-Tanks-FL ID: c615c7fb-830d-4a4a-85b7-211c255568d8
Activity Code Description Detail: TCI Tank Annual Compliance Inspection

| DATABASE | STATUS | DISTANCE | ELEVATION | MAP ID |
|------------------------------|-----------|---------------------|-----------|--------|
| Hist-ENF-Tanks-FL | Listed | Subject Site | 7 ft | 236 |
| | SITE NAME | | | ID |
| Hb 1000-18 Llc | | <u>1</u> , <u>3</u> | 8501728 | |
| ADDRESS | | CITY | ZIP | |
| 1021 W HALLANDALE BEACH BLVD | | HALLANDALE | 33009 | |



Project Num and Description Details: 209769 Compliance Assurance Hist-ENF-Tanks-FL ID: c615c7fb-830d-4a4a-85b7-211c255568d8 Activity Code Description Detail: TCI Tank Annual Compliance Inspection

Date Done Detail: 10-22-2004

Evaluation Detail: Significant Out-of-Compliance

Fac Name Detail: Hb 1000-18 Llc

Hist-ENF-Tanks-FL ID: 0d15d7e6-8418-4edc-aa05-9cbc575746c2 Activity Code Description Detail: TCR Tank Compliance Re-Inspection

Date Done Detail: 06-11-2003

Evaluation Detail: Significant Out-of-Compliance

Fac Name Detail: Hb 1000-18 Llc

Hist-ENF-Tanks-FL ID: 0d15d7e6-8418-4edc-aa05-9cbc575746c2 Activity Code Description Detail: TCR Tank Compliance Re-Inspection

Date Done Detail: 06-18-2003

Evaluation Detail: Significant Out-of-Compliance

Fac Name Detail: Hb 1000-18 Llc

Hist-ENF-Tanks-FL ID: 65d3bca8-b0b9-4932-860a-b1e9467a18f2

Activity Code Description Detail: CWOE Compliance W/O Formal Enforcement Action

Date Done Detail: 11-08-2005 Evaluation Detail: Not Reported Fac Name Detail: Hb 1000-18 Llc

Hist-ENF-Tanks-FL ID: 0d15d7e6-8418-4edc-aa05-9cbc575746c2 Activity Code Description Detail: NCLI Non-Compliance Letter Issued

| DATABASE | STATUS | DISTANCE | ELEVATION | MAP ID |
|----------------------------|--------|---------------------|-----------|--------|
| Hist-ENF-Tanks-FL | Listed | Subject Site | 6 ft | 228 |
| SITE NAME | | | MAPS | ID |
| Five Brothers Llc | | <u>1</u> , <u>3</u> | 8502695 | |
| ADDRESS | | CITY | ZIP | |
| 1080 W HALLANDALE BCH BLVD | | HALLANDALE | 33009 | |



Project Num and Description Details: 221676 Compliance Assurance Hist-ENF-Tanks-FL ID: c14a9c15-f6e4-4635-abdd-9817151a59d4 Activity Code Description Detail: TCR Tank Compliance Re-Inspection

Date Done Detail: 04-10-2006 Evaluation Detail: In-Compliance Fac Name Detail: Five Brothers Llc

Hist-ENF-Tanks-FL ID: c14a9c15-f6e4-4635-abdd-9817151a59d4 Activity Code Description Detail: NCLI Non-Compliance Letter Issued

Date Done Detail: 01-11-2006 Evaluation Detail: Not Reported Fac Name Detail: Five Brothers Llc

Hist-ENF-Tanks-FL ID: c14a9c15-f6e4-4635-abdd-9817151a59d4 Activity Code Description Detail: TCI Tank Annual Compliance Inspection

Date Done Detail: 01-11-2006

Evaluation Detail: Minor Out-of-Compliance

Fac Name Detail: Five Brothers Llc

Hist-ENF-Tanks-FL ID: c14a9c15-f6e4-4635-abdd-9817151a59d4

Activity Code Description Detail: CWOE Compliance W/O Formal Enforcement Action

Date Done Detail: 04-10-2006 Evaluation Detail: Not Reported Fac Name Detail: Five Brothers Llc

Hist-ENF-Tanks-FL ID: c615c7fb-830d-4a4a-85b7-211c255568d8

Activity Code Description Detail: DCCR Discharge Confirmed - 770 Cu Required

| DATABASE | STATUS | DISTANCE | ELEVATION | MAP ID |
|--------------------------------|-----------|---------------------|-----------|--------|
| Hist-ENF-Tanks-FL | Listed | Subject Site | 10 ft | 238 |
| | SITE NAME | | | ID |
| Shell-First Coast Energy #3826 | | <u>1</u> , <u>3</u> | 8501736 | |
| ADDRESS | | CITY | ZIP | |
| 2635 HOLLYWOOD BLVD | | HOLLYWOOD | 33020 | |



Project Num and Description Details: 209772 Compliance Assurance Hist-ENF-Tanks-FL ID: c615c7fb-830d-4a4a-85b7-211c255568d8 Activity Code Description Detail: TCI Tank Annual Compliance Inspection

Date Done Detail: 12-07-2004 Evaluation Detail: In-Compliance

Fac Name Detail: Shell-First Coast Energy #3826

Hist-ENF-Tanks-FL ID: 65d3bca8-b0b9-4932-860a-b1e9467a18f2

Activity Code Description Detail: LTR Letter

Date Done Detail: 12-15-2005 Evaluation Detail: Not Reported

Fac Name Detail: Shell-First Coast Energy #3826

Hist-ENF-Tanks-FL ID: 65d3bca8-b0b9-4932-860a-b1e9467a18f2

Activity Code Description Detail: CWOE Compliance W/O Formal Enforcement Action

Date Done Detail: 12-15-2005 Evaluation Detail: Not Reported

Fac Name Detail: Shell-First Coast Energy #3826

Hist-ENF-Tanks-FL ID: 65d3bca8-b0b9-4932-860a-b1e9467a18f2 Activity Code Description Detail: NCLI Non-Compliance Letter Issued

Date Done Detail: 12-13-2005 Evaluation Detail: Not Reported

Fac Name Detail: Shell-First Coast Energy #3826

Hist-ENF-Tanks-FL ID: 65d3bca8-b0b9-4932-860a-b1e9467a18f2 Activity Code Description Detail: TCI Tank Annual Compliance Inspection

| DATABASE | STATUS | DISTANCE | ELEVATION | MAP ID |
|--------------------------------|-----------|---------------------|-----------|--------|
| Hist-ENF-Tanks-FL | Listed | Subject Site | 6 ft | 240 |
| | SITE NAME | | | ID |
| Shell-First Coast Energy #3824 | | <u>1</u> , <u>3</u> | 8502076 | |
| ADDRESS | | CITY | ZIP | |
| 800 W HALLANDALE BEACH BLVD | | HALLANDALE | 33009 | |



Project Num and Description Details: 209818 Compliance Assurance Hist-ENF-Tanks-FL ID: c14a9c15-f6e4-4635-abdd-9817151a59d4 Activity Code Description Detail: TCI Tank Annual Compliance Inspection

Date Done Detail: 04-04-2006 Evaluation Detail: In-Compliance

Fac Name Detail: Shell-First Coast Energy #3824

Hist-ENF-Tanks-FL ID: c615c7fb-830d-4a4a-85b7-211c255568d8 Activity Code Description Detail: TCI Tank Annual Compliance Inspection

Date Done Detail: 05-18-2004 Evaluation Detail: In-Compliance

Fac Name Detail: Shell-First Coast Energy #3824

Hist-ENF-Tanks-FL ID: 65d3bca8-b0b9-4932-860a-b1e9467a18f2

Activity Code Description Detail: CWOE Compliance W/O Formal Enforcement Action

Date Done Detail: 04-04-2005 Evaluation Detail: Not Reported

Fac Name Detail: Shell-First Coast Energy #3824

Hist-ENF-Tanks-FL ID: 0d15d7e6-8418-4edc-aa05-9cbc575746c2 Activity Code Description Detail: IRFR Incident Report Form Received

Date Done Detail: 03-12-2003 Evaluation Detail: Not Reported

Fac Name Detail: Shell-First Coast Energy #3824

Hist-ENF-Tanks-FL ID: 65d3bca8-b0b9-4932-860a-b1e9467a18f2
Activity Code Description Detail: TCR Tank Compliance Re-Inspection

| DATABASE | STATUS | DISTANCE | ELEVATION | MAP ID |
|-------------------|--------|---------------------|-----------|--------|
| Hist-ENF-Tanks-FL | Listed | Subject Site | 5 ft | 239 |
| SITE NAME | | | MAPS | ID |
| Sunshine #30030 | | <u>1</u> , <u>3</u> | 8502723 | |
| ADDRESS | | CITY | ZIP | |
| 3000 JOHNSON ST | | HOLLYWOOD | 33021 | |



Project Num and Description Details: 231472 Compliance Assurance Hist-ENF-Tanks-FL ID: c615c7fb-830d-4a4a-85b7-211c255568d8 Activity Code Description Detail: TCI Tank Annual Compliance Inspection

Date Done Detail: 03-22-2004 Evaluation Detail: In-Compliance Fac Name Detail: Sunshine #30030

Hist-ENF-Tanks-FL ID: 65d3bca8-b0b9-4932-860a-b1e9467a18f2 Activity Code Description Detail: NCLI Non-Compliance Letter Issued

Date Done Detail: 07-21-2005 Evaluation Detail: Not Reported Fac Name Detail: Sunshine #30030

Hist-ENF-Tanks-FL ID: 65d3bca8-b0b9-4932-860a-b1e9467a18f2 Activity Code Description Detail: TCR Tank Compliance Re-Inspection

Date Done Detail: 10-18-2005 Evaluation Detail: In-Compliance Fac Name Detail: Sunshine #30030

Hist-ENF-Tanks-FL ID: 65d3bca8-b0b9-4932-860a-b1e9467a18f2 Activity Code Description Detail: TCI Tank Annual Compliance Inspection

Date Done Detail: 07-21-2005

Evaluation Detail: Significant Out-of-Compliance

Fac Name Detail: Sunshine #30030

Hist-ENF-Tanks-FL ID: 65d3bca8-b0b9-4932-860a-b1e9467a18f2 Activity Code Description Detail: NCLI Non-Compliance Letter Issued

| DATABASE | STATUS | DISTANCE | ELEVATION | MAP ID |
|-----------------------------|-----------|--------------|---------------------|---------|
| Hist-ENF-Tanks-FL | Listed | Subject Site | 4 ft | 234 |
| | SITE NAME | | | ID |
| Hallandale Beach U-Gas | | | <u>1</u> , <u>3</u> | 8502072 |
| ADDRESS | | CITY | ZIP | |
| 990 W HALLANDALE BEACH BLVD | | HALLANDALE | 33009 | |



Project Num and Description Details: 227707 Compliance Assurance Hist-ENF-Tanks-FL ID: c615c7fb-830d-4a4a-85b7-211c255568d8 Activity Code Description Detail: TCI Tank Annual Compliance Inspection

Date Done Detail: 07-22-2004 Evaluation Detail: In-Compliance

Fac Name Detail: Hallandale Beach U-Gas

Hist-ENF-Tanks-FL ID: 65d3bca8-b0b9-4932-860a-b1e9467a18f2 Activity Code Description Detail: TCR Tank Compliance Re-Inspection

Date Done Detail: 11-09-2005 Evaluation Detail: In-Compliance

Fac Name Detail: Hallandale Beach U-Gas

Hist-ENF-Tanks-FL ID: 65d3bca8-b0b9-4932-860a-b1e9467a18f2

Activity Code Description Detail: CWOE Compliance W/O Formal Enforcement Action

Date Done Detail: 11-09-2005 Evaluation Detail: Not Reported

Fac Name Detail: Hallandale Beach U-Gas

Hist-ENF-Tanks-FL ID: 0d15d7e6-8418-4edc-aa05-9cbc575746c2 Activity Code Description Detail: TCI Tank Annual Compliance Inspection

Date Done Detail: 07-08-2003 Evaluation Detail: In-Compliance

Fac Name Detail: Hallandale Beach U-Gas

Hist-ENF-Tanks-FL ID: 65d3bca8-b0b9-4932-860a-b1e9467a18f2 Activity Code Description Detail: TCI Tank Annual Compliance Inspection

| DATABASE | STATUS | DISTANCE | ELEVATION | MAP ID |
|--------------------------------|-----------|---------------------|-----------|--------|
| Hist-ENF-Tanks-FL | Listed | Subject Site | 8 ft | 230 |
| | SITE NAME | | | ID |
| Shell-First Coast Energy #3829 | | <u>1</u> , <u>3</u> | 8502526 | |
| ADDRESS | | CITY | ZIP | |
| 2800 HOLLYWOOD BLVD | | HOLLYWOOD | 33020 | |



Project Num and Description Details: 209885 Compliance Assurance Hist-ENF-Tanks-FL ID: c615c7fb-830d-4a4a-85b7-211c255568d8 Activity Code Description Detail: TCI Tank Annual Compliance Inspection

Date Done Detail: 09-16-2004

Evaluation Detail: Minor Out-of-Compliance Fac Name Detail: Shell-First Coast Energy #3829

Hist-ENF-Tanks-FL ID: c615c7fb-830d-4a4a-85b7-211c255568d8

Activity Code Description Detail: CWOE Compliance W/O Formal Enforcement Action

Date Done Detail: 10-04-2004 Evaluation Detail: Not Reported

Fac Name Detail: Shell-First Coast Energy #3829

Hist-ENF-Tanks-FL ID: c615c7fb-830d-4a4a-85b7-211c255568d8 Activity Code Description Detail: TCR Tank Compliance Re-Inspection

Date Done Detail: 10-04-2004 Evaluation Detail: In-Compliance

Fac Name Detail: Shell-First Coast Energy #3829

Hist-ENF-Tanks-FL ID: c615c7fb-830d-4a4a-85b7-211c255568d8 Activity Code Description Detail: NCLI Non-Compliance Letter Issued

Date Done Detail: 09-16-2004 Evaluation Detail: Not Reported

Fac Name Detail: Shell-First Coast Energy #3829

Hist-ENF-Tanks-FL ID: 0d15d7e6-8418-4edc-aa05-9cbc575746c2 Activity Code Description Detail: TCI Tank Annual Compliance Inspection

| DATABASE | STATUS | DISTANCE | ELEVATION | MAP ID |
|-------------------|--------------------------------|--------------|---------------------|---------|
| Hist-ENF-Tanks-FL | Listed | Subject Site | 9 ft | 241 |
| | SITE NAME | | | ID |
| Shell-l | Shell-First Coast Energy #3828 | | <u>1</u> , <u>3</u> | 8502153 |
| ADDRESS | | CITY | ZIP | |
| 2801 PEMBROKE RD | | HOLLYWOOD | 33020 | |



Project Num and Description Details: 209830 Compliance Assurance Hist-ENF-Tanks-FL ID: c615c7fb-830d-4a4a-85b7-211c255568d8 Activity Code Description Detail: TCI Tank Annual Compliance Inspection

Date Done Detail: 09-23-2004 Evaluation Detail: In-Compliance

Fac Name Detail: Shell-First Coast Energy #3828

Hist-ENF-Tanks-FL ID: 0d15d7e6-8418-4edc-aa05-9cbc575746c2 Activity Code Description Detail: TCI Tank Annual Compliance Inspection

Date Done Detail: 09-09-2003 Evaluation Detail: In-Compliance

Fac Name Detail: Shell-First Coast Energy #3828

Hist-ENF-Tanks-FL ID: 65d3bca8-b0b9-4932-860a-b1e9467a18f2 Activity Code Description Detail: NCLI Non-Compliance Letter Issued

Date Done Detail: 09-09-2005 Evaluation Detail: Not Reported

Fac Name Detail: Shell-First Coast Energy #3828

Hist-ENF-Tanks-FL ID: 65d3bca8-b0b9-4932-860a-b1e9467a18f2 Activity Code Description Detail: TDI Tank Discharge Investigation

Date Done Detail: 05-23-2005 Evaluation Detail: In-Compliance

Fac Name Detail: Shell-First Coast Energy #3828

Hist-ENF-Tanks-FL ID: 65d3bca8-b0b9-4932-860a-b1e9467a18f2
Activity Code Description Detail: TCR Tank Compliance Re-Inspection

| DATABASE | STATUS | DISTANCE | ELEVATION | MAP ID |
|---------------------|------------------------------|--------------|---------------------|---------|
| Hist-ENF-Tanks-FL | Listed | Subject Site | 7 ft | 232 |
| SITE NAME | | | MAPS | ID |
| Holly | Hollywood City-Police Garage | | <u>1</u> , <u>3</u> | 8622418 |
| ADDRESS | | CITY | ZIP | |
| 3250 HOLLYWOOD BLVD | | HOLLYWOOD | 33021 | |



Project Num and Description Details: 232181 Compliance Assurance
Hist-ENF-Tanks-FL ID: 65d3bca8-b0b9-4932-860a-b1e9467a18f2
Activity Code Description Detail: TCI Tank Annual Compliance Inspection

Date Done Detail: 02-28-2005 Evaluation Detail: In-Compliance

Fac Name Detail: Hollywood City-Police Garage

Hist-ENF-Tanks-FL ID: 0d15d7e6-8418-4edc-aa05-9cbc575746c2 Activity Code Description Detail: TCI Tank Annual Compliance Inspection

Date Done Detail: 08-28-2003 Evaluation Detail: In-Compliance

Fac Name Detail: Hollywood City-Police Garage

Hist-ENF-Tanks-FL ID: 65d3bca8-b0b9-4932-860a-b1e9467a18f2 Activity Code Description Detail: TCI Tank Annual Compliance Inspection

Date Done Detail: 07-18-2005 Evaluation Detail: In-Compliance

Fac Name Detail: Hollywood City-Police Garage

| DATABASE | STATUS | DISTANCE | ELEVATION | MAP ID |
|---------------------------|--------|---------------------|-----------|--------|
| Hist-ENF-Tanks-FL | Listed | Subject Site | 6 ft | 233 |
| SITE NAME | | | MAPS | ID |
| Pembrook Radio Tower-Wkis | | <u>1</u> , <u>3</u> | 9700525 | |
| ADDRESS | | CITY | ZIP | |
| 3324 PEMBROKE RD | | HOLLYWOOD | 33021 | |



Project Num and Description Details: 222564 Compliance Assurance Hist-ENF-Tanks-FL ID: c615c7fb-830d-4a4a-85b7-211c255568d8 Activity Code Description Detail: NCLI Non-Compliance Letter Issued

Date Done Detail: 03-18-2004 Evaluation Detail: Not Reported

Fac Name Detail: Pembrook Radio Tower-Wkis

Hist-ENF-Tanks-FL ID: c615c7fb-830d-4a4a-85b7-211c255568d8 Activity Code Description Detail: TCI Tank Annual Compliance Inspection

Date Done Detail: 03-18-2004 Evaluation Detail: In-Compliance

Fac Name Detail: Pembrook Radio Tower-Wkis

Hist-ENF-Tanks-FL ID: c615c7fb-830d-4a4a-85b7-211c255568d8 Activity Code Description Detail: TCR Tank Compliance Re-Inspection

Date Done Detail: 04-27-2004 Evaluation Detail: In-Compliance

Fac Name Detail: Pembrook Radio Tower-Wkis

Hist-ENF-Tanks-FL ID: 0d15d7e6-8418-4edc-aa05-9cbc575746c2 Activity Code Description Detail: CALL Telephone Conversation

Date Done Detail: 01-29-2003 Evaluation Detail: Not Reported

Fac Name Detail: Pembrook Radio Tower-Wkis

Hist-ENF-Tanks-FL ID: 0d15d7e6-8418-4edc-aa05-9cbc575746c2 Activity Code Description Detail: CALL Telephone Conversation

| DATABASE | STATUS | DISTANCE | ELEVATION | MAP ID |
|-------------------|--------------------|--------------|---------------------|---------|
| Hist-ENF-Tanks-FL | Listed | Subject Site | 10 ft | 226 |
| SITE NAME | | | MAPS | ID |
| | Orion Pembroke Llc | | <u>1</u> , <u>3</u> | 9807438 |
| ADDRESS | | CITY | ZIP | |
| 1011 NW 8TH AVE | | HALLANDALE | 33009 | |



Project Num and Description Details: 297702 Compliance Assurance Hist-ENF-Tanks-FL ID: c14a9c15-f6e4-4635-abdd-9817151a59d4 Activity Code Description Detail: TIN Tank Installation - Final Inspection

Date Done Detail: 04-20-2006 Evaluation Detail: In-Compliance Fac Name Detail: Orion Pembroke Llc

| DATABASE | STATUS | DISTANCE | ELEVATION | MAP ID |
|---------------------------|--------|--------------|---------------------|---------|
| Hist-ENF-Tanks-FL | Listed | Subject Site | 6 ft | 229 |
| SITE NAME | | | MAPS | ID |
| Brake & Muffler Authority | | | <u>1</u> , <u>3</u> | 8732245 |
| ADDRESS | | | CITY | ZIP |
| 801 W HALLANDALE BEACH RD | | HALLANDALE | 33009 | |

DETAILS

Project Num and Description Details: 201003 Discharge Project Hist-ENF-Tanks-FL ID: c615c7fb-830d-4a4a-85b7-211c255568d8

Activity Code Description Detail: DCCR Discharge Confirmed - 770 Cu Required

Date Done Detail: 04-13-2004 Evaluation Detail: Not Reported

Fac Name Detail: Brake & Muffler Authority

Hist-ENF-Tanks-FL ID: 0d15d7e6-8418-4edc-aa05-9cbc575746c2 Activity Code Description Detail: CAR Contamination Assessment Report

Date Done Detail: 06-30-2003 Evaluation Detail: Not Reported

Fac Name Detail: Brake & Muffler Authority



| STATUS | DISTANCE | ELEVATION | MAP ID |
|------------------|------------------------------|---|--|
| Listed | Subject Site | 7 ft | 231 |
| SITE NAME | | | ID |
| Giant #177 | | <u>1</u> , <u>3</u> | 9803165 |
| ADDRESS | | | ZIP |
| 3250 PEMBROKE RD | | | 33009 |
| | SITE NAME Giant #177 ADDRESS | Listed Subject Site SITE NAME Giant #177 ADDRESS | Listed Subject Site 7 ft SITE NAME MAPS Giant #177 1, 3 ADDRESS CITY |

Project Num and Description Details: 246224 Compliance Assurance Hist-ENF-Tanks-FL ID: c615c7fb-830d-4a4a-85b7-211c255568d8 Activity Code Description Detail: NCLI Non-Compliance Letter Issued

Date Done Detail: 12-08-2004 Evaluation Detail: Not Reported Fac Name Detail: Giant #177

Hist-ENF-Tanks-FL ID: c615c7fb-830d-4a4a-85b7-211c255568d8
Activity Code Description Detail: TCI Tank Annual Compliance Inspection

Date Done Detail: 12-08-2004

Evaluation Detail: Minor Out-of-Compliance

Fac Name Detail: Giant #177

Hist-ENF-Tanks-FL ID: 65d3bca8-b0b9-4932-860a-b1e9467a18f2
Activity Code Description Detail: TCI Tank Annual Compliance Inspection

Date Done Detail: 07-21-2005 Evaluation Detail: In-Compliance Fac Name Detail: Giant #177

Hist-ENF-Tanks-FL ID: 0d15d7e6-8418-4edc-aa05-9cbc575746c2 Activity Code Description Detail: TCI Tank Annual Compliance Inspection

Date Done Detail: 09-29-2003 Evaluation Detail: In-Compliance Fac Name Detail: Giant #177

Hist-ENF-Tanks-FL ID: 65d3bca8-b0b9-4932-860a-b1e9467a18f2 Activity Code Description Detail: TCR Tank Compliance Re-Inspection



| STATUS | DISTANCE | ELEVATION | MAP ID |
|----------------------------|---|--|--|
| Listed | Subject Site | 8 ft | 237 |
| SITE NAME | | | ID |
| Raywood Enterprises Llc | | <u>1</u> , <u>3</u> | 9800048 |
| ADDRESS | | CITY | ZIP |
| 3151 HALLANDALE BEACH BLVD | | HALLANDALE | 33009 |
| | Listed SITE NAME /wood Enterprises Llc ADDRESS | Listed Subject Site SITE NAME /wood Enterprises Llc ADDRESS | Listed Subject Site 8 ft SITE NAME MAPS /wood Enterprises Llc 1, 3 ADDRESS CITY |

Project Num and Description Details: 229314 Compliance Assurance Hist-ENF-Tanks-FL ID: c14a9c15-f6e4-4635-abdd-9817151a59d4 Activity Code Description Detail: NCLI Non-Compliance Letter Issued

Date Done Detail: 05-01-2006 Evaluation Detail: Not Reported

Fac Name Detail: Raywood Enterprises Llc

Hist-ENF-Tanks-FL ID: c14a9c15-f6e4-4635-abdd-9817151a59d4 Activity Code Description Detail: TCI Tank Annual Compliance Inspection

Date Done Detail: 05-01-2006

Evaluation Detail: Minor Out-of-Compliance Fac Name Detail: Raywood Enterprises Llc

Hist-ENF-Tanks-FL ID: c615c7fb-830d-4a4a-85b7-211c255568d8 Activity Code Description Detail: TCI Tank Annual Compliance Inspection

Date Done Detail: 05-24-2004

Evaluation Detail: Minor Out-of-Compliance Fac Name Detail: Raywood Enterprises Llc

Hist-ENF-Tanks-FL ID: c615c7fb-830d-4a4a-85b7-211c255568d8 Activity Code Description Detail: NCLI Non-Compliance Letter Issued

Date Done Detail: 05-24-2004 Evaluation Detail: Not Reported

Fac Name Detail: Raywood Enterprises Llc

Hist-ENF-Tanks-FL ID: c615c7fb-830d-4a4a-85b7-211c255568d8

Activity Code Description Detail: CWOE Compliance W/O Formal Enforcement Action



| DATABASE | STATUS | DISTANCE | ELEVATION | MAP ID |
|---------------------|-----------|---------------------|-----------|--------|
| Hist-ENF-Tanks-FL | Listed | Subject Site | 7 ft | 225 |
| | SITE NAME | | MAPS | ID |
| Bp Hollywood #590 | | <u>1</u> , <u>3</u> | 9804639 | |
| ADDRESS | | CITY | ZIP | |
| 3253 HOLLYWOOD BLVD | | HOLLYWOOD | 33021 | |

Project Num and Description Details: 258935 Compliance Assurance Hist-ENF-Tanks-FL ID: c615c7fb-830d-4a4a-85b7-211c255568d8 Activity Code Description Detail: TCI Tank Annual Compliance Inspection

Date Done Detail: 03-11-2004 Evaluation Detail: In-Compliance Fac Name Detail: Bp Hollywood #590

Hist-ENF-Tanks-FL ID: 0d15d7e6-8418-4edc-aa05-9cbc575746c2 Activity Code Description Detail: TCI Tank Annual Compliance Inspection

Date Done Detail: 03-10-2003 Evaluation Detail: In-Compliance Fac Name Detail: Bp Hollywood #590

Hist-ENF-Tanks-FL ID: 65d3bca8-b0b9-4932-860a-b1e9467a18f2 Activity Code Description Detail: TCI Tank Annual Compliance Inspection

Date Done Detail: 08-17-2005 Evaluation Detail: In-Compliance Fac Name Detail: Bp Hollywood #590

Hist-ENF-Tanks-FL ID: 65d3bca8-b0b9-4932-860a-b1e9467a18f2
Activity Code Description Detail: IRFR Incident Report Form Received

Date Done Detail: 08-10-2005 Evaluation Detail: Not Reported Fac Name Detail: Bp Hollywood #590

Hist-ENF-Tanks-FL ID: 65d3bca8-b0b9-4932-860a-b1e9467a18f2 Activity Code Description Detail: TCI Tank Annual Compliance Inspection



| STATUS | DISTANCE | ELEVATION | MAP ID |
|------------------------------|---|--|---|
| Listed | Subject Site | 6 ft | 227 |
| SITE NAME | | | ID |
| Racetrac #491 | | <u>1</u> , <u>3</u> | 9602003 |
| ADDRESS | | | ZIP |
| 3031 W HALLANDALE BEACH BLVD | | | 33309 |
| | Listed SITE NAME Racetrac #491 ADDRESS | Listed Subject Site SITE NAME Racetrac #491 ADDRESS | Listed Subject Site 6 ft SITE NAME MAPS Racetrac #491 1, 3 ADDRESS CITY |

Project Num and Description Details: 234644 Compliance Assurance Hist-ENF-Tanks-FL ID: c14a9c15-f6e4-4635-abdd-9817151a59d4 Activity Code Description Detail: NCLI Non-Compliance Letter Issued

Date Done Detail: 05-03-2006 Evaluation Detail: Not Reported Fac Name Detail: Racetrac #491

Hist-ENF-Tanks-FL ID: c14a9c15-f6e4-4635-abdd-9817151a59d4 Activity Code Description Detail: TCI Tank Annual Compliance Inspection

Date Done Detail: 05-03-2006

Evaluation Detail: Minor Out-of-Compliance

Fac Name Detail: Racetrac #491

Hist-ENF-Tanks-FL ID: c615c7fb-830d-4a4a-85b7-211c255568d8 Activity Code Description Detail: TCI Tank Annual Compliance Inspection

Date Done Detail: 02-12-2004 Evaluation Detail: In-Compliance Fac Name Detail: Racetrac #491

Hist-ENF-Tanks-FL ID: 0d15d7e6-8418-4edc-aa05-9cbc575746c2 Activity Code Description Detail: NCLI Non-Compliance Letter Issued

Date Done Detail: 01-16-2003 Evaluation Detail: Not Reported Fac Name Detail: Racetrac #491

Hist-ENF-Tanks-FL ID: 65d3bca8-b0b9-4932-860a-b1e9467a18f2 Activity Code Description Detail: TCI Tank Annual Compliance Inspection



| DATABASE | STATUS | DISTANCE | ELEVATION | MAP ID |
|---------------------|--------------|---------------------|-----------|--------|
| Hist-FL | Name Changed | Subject Site | 7 ft | 249 |
| | SITE NAME | | MAPS | ID |
| BP HOLLYWOOD #590 | | <u>1</u> , <u>3</u> | 9804639 | |
| ADDRESS | | CITY | ZIP | |
| 3253 HOLLYWOOD BLVD | | HOLLYWOOD | 33021 | |

Original Database: UST2-FL Last Agency Status: Listed Archive Date: 12/21/15

Name Changed-Facility ID: 9804639

County: BROWARD DEP Contractor Owned: No Facility Status: OPEN

Facility Type: Retail Station (A)(A)
Facility Determination: Double Wall (DW)

Alias: 1 Gallons: 10000

Content: Unleaded Gas (B) Install Date: 03/01/2002 Tank Status: In Service (U) Tank Determination: DW

Alias: 2 Gallons: 10000

Content: Unleaded Gas (B) Install Date: 03/01/2002 Tank Status: In Service (U) Tank Determination: DW

Alias: 3 Gallons: 10000

Content: Unleaded Gas (B)
Install Date: 03/01/2002
More Details Link



| DATABASE | STATUS | DISTANCE | ELEVATION | MAP ID |
|----------------------------|-------------------|--------------|---------------------|---------|
| Hist-FL | Address Changed | Subject Site | 8 ft | 246 |
| | SITE NAME | | MAPS | ID |
| S | SUNOCO #0613-9968 | | <u>1</u> , <u>3</u> | 8501699 |
| ADDRESS | | CITY | ZIP | |
| 3180 W HALLANDALE BCH BLVD | | HALLANDALE | 33009 | |

Original Database: UST2-FL Last Agency Status: Listed Archive Date: 12/21/15

Address Changed-Facility ID: 8501699

County: BROWARD DEP Contractor Owned: No Facility Status: OPEN

Facility Type: Retail Station (A)(A)
Facility Determination: Double Wall (DW)

Alias: 11T Gallons: 12000

Content: Unleaded Gas (B) Install Date: 06/01/2010 Tank Status: In Service (U) Tank Determination: DW

Alias: 12 Gallons: 12000

Content: Vehicular Diesel (D) Install Date: 06/01/2010 Tank Status: In Service (U) Tank Determination: DW

| DATABASE | STATUS | DISTANCE | ELEVATION | MAP ID |
|-----------------------------|------------------------|--------------|---------------------|---------|
| Hist-FL | Address Changed | Subject Site | 4 ft | 244 |
| | SITE NAME | | | ID |
| HALL | HALLANDALE BEACH U-GAS | | <u>1</u> , <u>3</u> | 8502072 |
| ADDRESS | | CITY | ZIP | |
| 990 W HALLANDALE BEACH BLVD | | HALLANDALE | 33009 | |



Original Database: UST2-FL Last Agency Status: Listed Archive Date: 12/21/15

Address Changed-Facility ID: 8502072

County: BROWARD
DEP Contractor Owned: No
Facility Status: OPEN

Facility Type: Retail Station (A)(A) Facility Determination: Single Wall (SW)

Alias: 1 Gallons: 10000

Content: Unleaded Gas (B) Install Date: 05/01/1984 Tank Status: In Service (U) Tank Determination: DW

Alias: 2 Gallons: 10000

Content: Ethanol E85 (9) Install Date: 05/01/1984 Tank Status: In Service (U) Tank Determination: DW

Alias: 3 Gallons: 10000

Content: Unleaded Gas (B)
Install Date: 05/01/1984
More Details Link

| DATABASE | STATUS | DISTANCE | ELEVATION | MAP ID |
|----------------------------|--------------|---------------------|-----------|--------|
| Hist-FL | Name Changed | Subject Site | 8 ft | 243 |
| SITE NAME | | | MAPS | ID |
| RAYWOOD ENTERPRISES LLC | | <u>1</u> , <u>3</u> | 9800048 | |
| ADDRESS | | CITY | ZIP | |
| 3151 HALLANDALE BEACH BLVD | | HALLANDALE | 33009 | |



Original Database: UST2-FL Last Agency Status: Listed Archive Date: 12/21/15

Name Changed-Facility ID: 9800048

County: BROWARD DEP Contractor Owned: No Facility Status: OPEN

Facility Type: Retail Station (A)(A)
Facility Determination: Double Wall (DW)

Alias: 1 Gallons: 10000

Content: Unleaded Gas (B) Install Date: 09/01/1997 Tank Status: In Service (U) Tank Determination: DW

Alias: 2 Gallons: 10000

Content: Unleaded Gas (B) Install Date: 09/01/1997 Tank Status: In Service (U) Tank Determination: DW

Alias: 3 Gallons: 10000

Content: Vehicular Diesel (D) Install Date: 09/01/1997 More Details Link

| DATABASE | STATUS | DISTANCE | ELEVATION | MAP ID |
|--------------------------|--------------|--------------|---------------------|---------|
| Hist-FL | Name Changed | Subject Site | 10 ft | 245 |
| SITE NAME | | | MAPS | ID |
| FIRST COAST ENERGY #3826 | | | <u>1</u> , <u>3</u> | 8501736 |
| ADDRESS | | | CITY | ZIP |
| 2635 HOLLYWOOD BLVD | | | HOLLYWOOD | 33020 |



Original Database: UST2-FL Last Agency Status: Listed Archive Date: 12/21/15

Name Changed-Facility ID: 8501736

County: BROWARD DEP Contractor Owned: No Facility Status: OPEN

Facility Type: Retail Station (A)(A)
Facility Determination: Double Wall (DW)

Alias: 6 Gallons: 12000

Content: Unleaded Gas (B) Install Date: 12/01/1997 Tank Status: In Service (U) Tank Determination: DW

Alias: 7 Gallons: 12000

Content: Unleaded Gas (B) Install Date: 12/01/1997 Tank Status: In Service (U) Tank Determination: DW

Alias: 8 Gallons: 12000

Content: Unleaded Gas (B)
Install Date: 12/01/1997
More Details Link

| DATABASE | STATUS | DISTANCE | ELEVATION | MAP ID |
|--------------------------|--------------|--------------|---------------------|---------|
| Hist-FL | Name Changed | Subject Site | 9 ft | 247 |
| SITE NAME | | | MAPS | ID |
| FIRST COAST ENERGY #3828 | | | <u>1</u> , <u>3</u> | 8502153 |
| ADDRESS | | | CITY | ZIP |
| 2801 PEMBROKE RD | | | HOLLYWOOD | 33020 |



Original Database: UST2-FL Last Agency Status: Listed Archive Date: 12/21/15

Name Changed-Facility ID: 8502153

County: BROWARD DEP Contractor Owned: No Facility Status: OPEN

Facility Type: Retail Station (A)(A)
Facility Determination: Double Wall (DW)

Alias: 5 Gallons: 12000

Content: Unleaded Gas (B) Install Date: 08/01/1998 Tank Status: In Service (U) Tank Determination: DW

Alias: 6 Gallons: 12000

Content: Unleaded Gas (B) Install Date: 08/01/1998 Tank Status: In Service (U) Tank Determination: DW

| DATABASE | STATUS | DISTANCE | ELEVATION | MAP ID |
|-----------------------------|--------------|---------------------|-----------|--------|
| Hist-FL | Name Changed | Subject Site | 6 ft | 242 |
| SITE NAME | | | MAPS | ID |
| FIRST COAST ENERGY #3824 | | <u>1</u> , <u>3</u> | 8502076 | |
| ADDRESS | | CITY | ZIP | |
| 800 W HALLANDALE BEACH BLVD | | HALLANDALE | 33009 | |



Original Database: UST2-FL Last Agency Status: Listed Archive Date: 12/21/15

Name Changed-Facility ID: 8502076

County: BROWARD DEP Contractor Owned: No Facility Status: OPEN

Facility Type: Retail Station (A)(A)
Facility Determination: Double Wall (DW)

Alias: 5 Gallons: 12000

Content: Unleaded Gas (B) Install Date: 04/01/1998 Tank Status: In Service (U) Tank Determination: DW

Alias: 6 Gallons: 12000

Content: Unleaded Gas (B) Install Date: 04/01/1998 Tank Status: In Service (U) Tank Determination: DW

Alias: 7 Gallons: 12000

Content: Unleaded Gas (B)
Install Date: 04/01/1998
More Details Link

| DATABASE | STATUS | DISTANCE | ELEVATION | MAP ID |
|--------------------------|--------------|--------------|---------------------|---------|
| Hist-FL | Name Changed | Subject Site | 8 ft | 248 |
| SITE NAME | | | MAPS | ID |
| FIRST COAST ENERGY #3829 | | | <u>1</u> , <u>3</u> | 8502526 |
| ADDRESS | | | CITY | ZIP |
| 2800 HOLLYWOOD BLVD | | | HOLLYWOOD | 33020 |



Original Database: UST2-FL Last Agency Status: Listed Archive Date: 12/21/15

Name Changed-Facility ID: 8502526

County: BROWARD DEP Contractor Owned: No Facility Status: OPEN

Facility Type: Retail Station (A)(A)
Facility Determination: Double Wall (DW)

Alias: 5 Gallons: 10000

Content: Unleaded Gas (B) Install Date: 06/01/1998 Tank Status: In Service (U) Tank Determination: DW

Alias: 6 Gallons: 10000

Content: Unleaded Gas (B) Install Date: 06/01/1998 Tank Status: In Service (U) Tank Determination: DW

Alias: 7 Gallons: 10000

Content: Unleaded Gas (B)
Install Date: 06/01/1998
More Details Link

| DATABASE | STATUS | DISTANCE | ELEVATION | MAP ID |
|---------------------------|--------|--------------|---------------------|-------------|
| HIST-ICR-FL | Listed | Subject Site | 7 ft | 250 |
| SITE NAME | | | MAPS | ID |
| HARBOUR COVE ASSOCIATES | | | <u>1</u> , <u>3</u> | BF060401001 |
| ADDRESS | | | CITY | ZIP |
| 100 NORTHWEST 9TH TERRACE | | | HALLANDALE BEACH | 33009 |



Oculus URL: http://depedms.dep.state.fl.us/Oculus/servlet/login?action=login

Oculus URL Instructions: Go to URL, choose catalog of Waste Cleanup, choose Search by Property, under Property, look for Facility-Site ID, Enter Facility

ID and Search.

Site ID: BF060401001 Foreign Key Site ID: 0 Foreign Key System ID: 0

Institutional Control Registry Database Site ID: 27

County Name: BROWARD

Section: 28 Township: 51S Range: 42E Book Number: 4651 Page Number: 1321 Parcel ID: 514228420400

Lat/Long Acquisition Method: DPHO-DIGITAL ARIAL PHOTOGRAPHY WITH GROUND CONTROL

Legal Description: Not Reported Comments: Not Reported

Source Database Name: ARCSDE.DEP.BROWNFIELD_SITES

FK Mech1: 40
FK ICRSIT1: 27
Latitude Degree: 25
Latitude Minutes: 59
Latitude Seconds: 10.65
Longitude Degree: 80
Longitude Minutes: 9
Longitude Seconds: 36.63
Latitude: 25.986288999999
Longitude: -80.1601689999999
More Details Link

| DATABASE | STATUS | DISTANCE | ELEVATION | MAP ID |
|---------------------------------|--------|--------------|---------------|---------|
| HIST-ICR-FL | Listed | Subject Site | 9 ft | 252 |
| SITE NAME | | | MAPS | ID |
| SHORELINE FOUNDATIONS | | | <u>1, 3</u> | 8622450 |
| ADDRESS | | | CITY | ZIP |
| 3153 HALLANDALE BEACH BOULEVARD | | | PEMBROKE PARK | 33009 |



Oculus URL: http://depedms.dep.state.fl.us/Oculus/servlet/login?action=login

Oculus URL Instructions: Go to URL, choose catalog of Waste Cleanup, choose Search by Property, under Property, look for Facility-Site ID, Enter Facility ID and Search.

Site ID: 8622450 Foreign Key Site ID: 0 Foreign Key System ID: 0

Institutional Control Registry Database Site ID: 6

County Name: BROWARD

Section: 29 Township: 51S Range: 42E Book Number: 3

Book Number: 32863 Page Number: 1631-1635 Parcel ID: 514229100010

Lat/Long Acquisition Method: DPHO-DIGITAL ARIAL PHOTOGRAPHY WITH GROUND CONTROL

Legal Description: The West 200 feet of the East 250 feet of the South 250 feet of the West 1/2 of the Northeast 1/4 of the Northwest of Section 20,

Township 51 South, Range 42 East less the South 50 for the easement know as State Road 824.

Comments: The use of under-ground water within the institutional control are for any purpose is prohibited

Source Database Name: STCM

FK Mech1: 7
FK ICRSIT1: 6
Latitude Degree: 25
Latitude Minutes: 59
Latitude Seconds: 6.48
Longitude Degree: 80
Longitude Minutes: 10
Longitude Seconds: 38.505
Latitude: 25.985129

Longitude: -80.1773589999999 More Details Link

| DATABASE | STATUS | DISTANCE | ELEVATION | MAP ID |
|------------------------------|--------|--------------|---------------------|---------|
| HIST-ICR-FL | Listed | Subject Site | 4 ft | 251 |
| SITE NAME | | | MAPS | ID |
| GALLO MARBLE ENTERPRISES INC | | | <u>1</u> , <u>3</u> | 8627989 |
| ADDRESS | | | CITY | ZIP |
| 500 ANSIN BOULEVARD | | | HALLANDALE BEACH | 33009 |



Oculus URL: http://depedms.dep.state.fl.us/Oculus/servlet/login?action=login

Oculus URL Instructions: Go to URL, choose catalog of Waste Cleanup, choose Search by Property, under Property, look for Facility-Site ID, Enter Facility

ID and Search. Site ID: 8627989 Foreign Key Site ID: 0 Foreign Key System ID: 0

Institutional Control Registry Database Site ID: 544

County Name: BROWARD

Section: 21 Township: 51S Range: 42E Book Number: 48292

Book Number: 48292
Page Number: 1959
Parcel ID: 514221010091

Lat/Long Acquisition Method: DPHO-DIGITAL ARIAL PHOTOGRAPHY WITH GROUND CONTROL

Legal Description: Not Reported

Comments: Ammonia contamination in groundwater.

Source Database Name: STCM

FK Mech1: 582
FK ICRSIT1: 544
Latitude Degree: 25
Latitude Minutes: 59
Latitude Seconds: 26.9188
Longitude Degree: 80
Longitude Minutes: 9
Longitude Seconds: 54.531
Latitude: 25.990808999999
Longitude: -80.165149
More Details Link

| DATABASE | STATUS | DISTANCE | ELEVATION | MAP ID |
|------------------|-------------|--------------|---------------------|--------|
| Hist-SWF-FL | INACTIVE(I) | Subject Site | 7 ft | 253 |
| SITE NAME | | | MAPS | ID |
| KING TIRES INC | | | <u>1</u> , <u>3</u> | 96730 |
| ADDRESS | | | CITY | ZIP |
| 3120 PEMBROKE RD | | | HALLENDALE | 33009 |



County: BROWARD District: SED

Section: Not Reported Township: Not Reported Range: Not Reported

Responsible Authority Name: Not Reported Responsible Authority Address: Not Reported Responsible Authority City: Not Reported Responsible Authority State: Not Reported Responsible Authority Zip: Not Reported Responsible Phone Number: Not Reported

Email Address: Not Reported
Site Supervisor Name: Not Reported
Site Supervisor Address: Not Reported
Site Supervisor City: Not Reported
Site Supervisor State: Not Reported
Site Supervisor Zip: Not Reported

Site Supervisor Phone Number: Not Reported

Email Address1: Not Reported Land Owner Name: Not Reported Land Owner Address: Not Reported Land Owner City: Not Reported Land Owner State: Not Reported Land Owner Zip: Not Reported

Land Owner Phone Number: Not Reported Class Type: PROCESSING FACILITY Class Description: WASTE TIRE COLLECTOR

| DATABASE | STATUS | DISTANCE | ELEVATION | MAP ID |
|-----------------|--------------------------------|--------------|---------------------|--------|
| Hist-SWF-FL | CLOSED, NO GW MONITORING(J) | Subject Site | 4 ft | 254 |
| SITE NAME | | | MAPS | ID |
| ANSIN BLVD DUMP | | | <u>1</u> , <u>3</u> | 53352 |
| ADDRESS | | | CITY | ZIP |
| 310 ANSIN BLVD | | | HALLANDALE BEACH | 33009 |



County: BROWARD District: SED Section: 21 Township: 51S Range: 42E

Responsible Authority Name: HALLANDALE CITY PUBLIC WORKS?

Responsible Authority Address: 308 S DIXIE HWY

Responsible Authority City: HALLANDALE

Responsible Authority State: FL
Responsible Authority Zip: 33009
Responsible Phone Number: 9544583251

Email Address: Not Reported Site Supervisor Name: Not Reported Site Supervisor Address: Not Reported Site Supervisor City: Not Reported Site Supervisor State: Not Reported Site Supervisor Zip: Not Reported

Site Supervisor Phone Number: Not Reported

Email Address1: Not Reported Land Owner Name: Not Reported Land Owner Address: Not Reported Land Owner City: Not Reported Land Owner State: Not Reported Land Owner Zip: Not Reported

Land Owner Phone Number: Not Reported Class Type: GENERAL DISPOSAL Class Description: CLASS II LANDFILL

| DATABASE | STATUS | DISTANCE | ELEVATION | MAP ID |
|------------------------|--------|--------------|---------------------|--------------|
| HWM-FL | Listed | Subject Site | 8 ft | 265 |
| SITE NAME | | | MAPS | ID |
| Sherwin Williams Co | | | <u>1</u> , <u>3</u> | FLD053033189 |
| ADDRESS | | | CITY | ZIP |
| 2733-35 Hollywood Blvd | | | Hollywood | 44101 |



Status URL: Not Reported

Oculus URL: http://depedms.dep.state.fl.us/Oculus/servlet/login?action=login

Search URL Instructions: Go to URL, choose Catalog of Hazardous Waste, choose search by property, under property, look for Facility-Site ID, enter EPA

ID and search.

EPA ID: FLD053033189 Location ID: 133361 Site ID: 51777 Handler: NHR

District Office Code: SED District Office: Southeast District

County: 6

Contact: Not Reported Phone: Not Reported OOIC: HANDL

Relation Feature: VICIN

Facility Inspection Type: Not Reported Last Inspection Date: Not Reported

Status: NOT REVIEWED

Datum: NAD83

Collection Method: ADDM
Collection Name: INITIAL LOAD
Collection Date: 10/18/1996
Collection Affiliate: DEP
Collection Program: HW
Coordinate Accuracy: 4
Map Source: Not Reported

Map Scale: 0

Verification Method: Not Reported

| DATABASE | STATUS | DISTANCE | ELEVATION | MAP ID |
|------------------------|--------|--------------|---------------------|--------------|
| HWM-FL | Listed | Subject Site | 8 ft | 274 |
| SITE NAME | | | MAPS | ID |
| Hollywood Woodwork Inc | | | <u>1</u> , <u>3</u> | FLD982093874 |
| ADDRESS | | | CITY | ZIP |
| 1551 S 30th Ave | | | Hollywood | 33020 |



Status URL: https://fldeploc.dep.state.fl.us/www_rcra/reports/genhistory.asp?epaid=FLD982093874&name=Hollywood%20Woodwork%20Inc

Oculus URL: http://depedms.dep.state.fl.us/Oculus/servlet/login?action=login

Search URL Instructions: Go to URL, choose Catalog of Hazardous Waste, choose search by property, under property, look for Facility-Site ID, enter EPA

ID and search.

EPA ID: FLD982093874 Location ID: 134891 Site ID: 38886 Handler: SQG

District Office Code: SED
District Office: Southeast District

County: 6

Contact: Giles Desmarais
Phone: Not Reported
OOIC: HANDL
Relation Feature: VICIN

Facility Inspection Type: Not Reported

Last Inspection Date: Not Reported

Status: NOT REVIEWED

Datum: NAD83

Collection Method: ADDM
Collection Name: INITIAL LOAD
Collection Date: 10/18/1996
Collection Affiliate: DEP
Collection Program: HW
Coordinate Accuracy: 4
Map Source: Not Reported

Map Scale: 0

Verification Method: Not Reported

| DATABASE | STATUS | DISTANCE | ELEVATION | MAP ID |
|------------------------------|--------|--------------|---------------------|--------------|
| HWM-FL | Listed | Subject Site | 8 ft | 261 |
| SITE NAME | | | MAPS | ID |
| Hunter Photographic Services | | | <u>1</u> , <u>3</u> | FLR000006585 |
| ADDRESS | | | CITY | ZIP |
| 2743 Hollywood Blvd | | | Hollywood | 33020 |



Status URL: Not Reported

Oculus URL: http://depedms.dep.state.fl.us/Oculus/servlet/login?action=login

Search URL Instructions: Go to URL, choose Catalog of Hazardous Waste, choose search by property, under property, look for Facility-Site ID, enter EPA

ID and search.

EPA ID: FLR000006585 Location ID: 134844 Site ID: 59601 Handler: CLO

District Office Code: SED
District Office: Southeast District

County: 6

Contact: Not Reported Phone: Not Reported OOIC: HANDL

Relation Feature: VICIN

Facility Inspection Type: CLO-SV Last Inspection Date: 1/4/2011 Status: NOT REVIEWED

Datum: NAD83

Collection Method: ADDM
Collection Name: INITIAL LOAD
Collection Date: 10/18/1996
Collection Affiliate: DEP
Collection Program: HW
Coordinate Accuracy: 4
Map Source: Not Reported

Map Scale: 0

Verification Method: Not Reported

| DATABASE | STATUS | DISTANCE | ELEVATION | MAP ID |
|---------------------|--------|--------------|---------------------|--------------|
| HWM-FL | Listed | Subject Site | 7 ft | 275 |
| SITE NAME | | | MAPS | ID |
| Goodyear Tire Co | | | <u>1</u> , <u>3</u> | FLD981758634 |
| ADDRESS | | | CITY | ZIP |
| 2825 Hollywood Blvd | | | Hollywood | 33020 |



Status URL: https://fldeploc.dep.state.fl.us/www_rcra/reports/genhistory.asp?epaid=FLD981758634&name=Goodyear%20Tire%20Co

Oculus URL: http://depedms.dep.state.fl.us/Oculus/servlet/login?action=login

Search URL Instructions: Go to URL, choose Catalog of Hazardous Waste, choose search by property, under property, look for Facility-Site ID, enter EPA

ID and search.

EPA ID: FLD981758634 Location ID: 134485 Site ID: 34689 Handler: CES

District Office Code: SED District Office: Southeast District

County: 6

Contact: Luis Martinez Phone: Not Reported OOIC: HANDL

Relation Feature: VICIN

Facility Inspection Type: CESQG-CEI Last Inspection Date: 1/10/2013

Status: REVIEWED Datum: NAD83

Collection Method: DPHO Collection Name: BUCELL_B Collection Date: 9/20/2012

Collection Affiliate: DEPARTMENT OF ENVIRONMENTAL PROTECTION

Collection Program: HW Coordinate Accuracy: 3 Map Source: IMAGERY_04_09

Map Scale: 24000

| DATABASE | STATUS | DISTANCE | ELEVATION | MAP ID |
|----------------------|--------|--------------|---------------------|--------------|
| HWM-FL | Listed | Subject Site | 10 ft | 259 |
| SITE NAME | | | MAPS | ID |
| Shell Service Center | | | <u>1</u> , <u>3</u> | FLR000041939 |
| ADDRESS | | | CITY | ZIP |
| 2635 Hollywood Blvd | | | Hollywood | 33020 |



Status URL: Not Reported

Oculus URL: http://depedms.dep.state.fl.us/Oculus/servlet/login?action=login

Search URL Instructions: Go to URL, choose Catalog of Hazardous Waste, choose search by property, under property, look for Facility-Site ID, enter EPA

ID and search.

EPA ID: FLR000041939 Location ID: 155131 Site ID: 59751 Handler: CLO

District Office Code: SED
District Office: Southeast District

County: 6

Contact: Not Reported Phone: Not Reported OOIC: HANDL

Relation Feature: VICIN

Facility Inspection Type: Not Reported Last Inspection Date: Not Reported

Status: NOT REVIEWED

Datum: NAD83

Collection Method: ADDM
Collection Name: INITIAL LOAD
Collection Date: 3/31/1998
Collection Affiliate: DEP
Collection Program: HW
Coordinate Accuracy: 4
Map Source: Not Reported

Map Scale: 0

Verification Method: Not Reported

| DATABASE | STATUS | DISTANCE | ELEVATION | MAP ID |
|------------------|--------|--------------|---------------------|--------------|
| HWM-FL | Listed | Subject Site | 9 ft | 263 |
| SITE NAME | | | MAPS | ID |
| Shell Oil Co | | | <u>1</u> , <u>3</u> | FLD984184655 |
| ADDRESS | | | CITY | ZIP |
| 2801 Pembroke Rd | | | Hollywood | 33020 |



Status URL: Not Reported

Oculus URL: http://depedms.dep.state.fl.us/Oculus/servlet/login?action=login

Search URL Instructions: Go to URL, choose Catalog of Hazardous Waste, choose search by property, under property, look for Facility-Site ID, enter EPA

ID and search.

EPA ID: FLD984184655 Location ID: 132923 Site ID: 49189 Handler: CLO

District Office Code: SED
District Office: Southeast District

County: 6

Contact: Not Reported Phone: Not Reported OOIC: HANDL

Relation Feature: VICIN

Facility Inspection Type: Not Reported Last Inspection Date: Not Reported

Status: NOT REVIEWED

Datum: NAD83

Collection Method: ADDM
Collection Name: INITIAL LOAD
Collection Date: 2/22/1999
Collection Affiliate: DEP
Collection Program: HW
Coordinate Accuracy: 4
Map Source: Not Reported

Map Scale: 0

Verification Method: Not Reported

| DATABASE | STATUS | DISTANCE | ELEVATION | MAP ID |
|---------------------|--------|--------------|---------------------|--------------|
| HWM-FL | Listed | Subject Site | 7 ft | 258 |
| SITE NAME | | | MAPS | ID |
| BP #79214 | | | <u>1</u> , <u>3</u> | FLR000110908 |
| ADDRESS | | | CITY | ZIP |
| 3253 Hollywood Blvd | | | Hollywood | 33021 |



Status URL: Not Reported

Oculus URL: http://depedms.dep.state.fl.us/Oculus/servlet/login?action=login

Search URL Instructions: Go to URL, choose Catalog of Hazardous Waste, choose search by property, under property, look for Facility-Site ID, enter EPA

ID and search.

EPA ID: FLR000110908 Location ID: 160836 Site ID: 62154 Handler: CLO

District Office Code: SED District Office: Southeast District

County: 6

Contact: Not Reported Phone: Not Reported OOIC: HANDL

Relation Feature: APPRX

Facility Inspection Type: Not Reported Last Inspection Date: Not Reported

Status: NOT REVIEWED

Datum: NAD83

Collection Method: ADDM Collection Name: LAW_T Collection Date: 8/9/2004 Collection Affiliate: DEP Collection Program: HW Coordinate Accuracy: 6 Map Source: Not Reported

Map Scale: 0

Verification Method: Not Reported

| DATABASE | STATUS | DISTANCE | ELEVATION | MAP ID |
|-----------------------------|--------|---------------------|--------------|--------|
| HWM-FL | Listed | Subject Site | 6 ft | 260 |
| SITE NAME | | | MAPS | ID |
| Shell Oil Company | | <u>1</u> , <u>3</u> | FLR000022863 | |
| ADDRESS | | CITY | ZIP | |
| 800 W Hallandale Beach Blvd | | Hallandale Beach | 33009 | |



Status URL: Not Reported

Oculus URL: http://depedms.dep.state.fl.us/Oculus/servlet/login?action=login

Search URL Instructions: Go to URL, choose Catalog of Hazardous Waste, choose search by property, under property, look for Facility-Site ID, enter EPA

ID and search.

EPA ID: FLR000022863 Location ID: 135012 Site ID: 33514 Handler: CLO

District Office Code: SED
District Office: Southeast District

County: 6

Contact: Not Reported Phone: Not Reported OOIC: HANDL

Relation Feature: EXACT

Facility Inspection Type: Not Reported Last Inspection Date: Not Reported

Status: REVIEWED Datum: HARN

Collection Method: DPHO
Collection Name: HYDE_J
Collection Date: 12/29/2003
Collection Affiliate: DEP
Collection Program: HW
Coordinate Accuracy: 4
Map Source: 1999 doqs
Map Scale: 2039

| DATABASE | STATUS | DISTANCE | ELEVATION | MAP ID |
|---------------------------|--------|--------------|-------------|--------------|
| HWM-FL | Listed | Subject Site | 5 ft | 277 |
| SITE NAME | | | MAPS | ID |
| Fineline Marine Interiors | | | <u>1, 3</u> | FLD984245654 |
| ADDRESS | | | CITY | ZIP |
| 2530 SW 30th Ave | | | Hallandale | 33009 |



Status URL: Not Reported

Oculus URL: http://depedms.dep.state.fl.us/Oculus/servlet/login?action=login

Search URL Instructions: Go to URL, choose Catalog of Hazardous Waste, choose search by property, under property, look for Facility-Site ID, enter EPA

ID and search.

EPA ID: FLD984245654 Location ID: 133169 Site ID: 37670 Handler: NHR

District Office Code: SED District Office: Southeast District

County: 6

Contact: Not Reported Phone: Not Reported OOIC: HANDL

Relation Feature: EXACT Facility Inspection Type: NHR-CEI Last Inspection Date: 6/22/2010

Status: REVIEWED Datum: HARN

Collection Method: DPHO
Collection Name: HYDE_J
Collection Date: 12/30/2003
Collection Affiliate: DEP
Collection Program: HW
Coordinate Accuracy: 3
Map Source: 1999 doqs
Map Scale: 1810

| DATABASE | STATUS | DISTANCE | ELEVATION | MAP ID |
|------------------------------|--------|--------------|---------------------|--------------|
| HWM-FL | Listed | Subject Site | 7 ft | 269 |
| SITE NAME | | | MAPS | ID |
| Exxon Co USA #44893 | | | <u>1</u> , <u>3</u> | FLD984196170 |
| ADDRESS | | | CITY | ZIP |
| 1081 W Hallandale Beach Blvd | | | Hallandale Beach | 33009 |



Status URL: Not Reported

Oculus URL: http://depedms.dep.state.fl.us/Oculus/servlet/login?action=login

Search URL Instructions: Go to URL, choose Catalog of Hazardous Waste, choose search by property, under property, look for Facility-Site ID, enter EPA

ID and search.

EPA ID: FLD984196170 Location ID: 133825 Site ID: 44574 Handler: CLO

District Office Code: SED
District Office: Southeast District

County: 6

Contact: Not Reported Phone: Not Reported OOIC: HANDL

Relation Feature: EXACT

Facility Inspection Type: Not Reported Last Inspection Date: Not Reported

Status: REVIEWED Datum: WGS84

Collection Method: DGPS
Collection Name: HYDE_J
Collection Date: 12/30/2003
Collection Affiliate: DEP
Collection Program: HW
Coordinate Accuracy: 3
Map Source: 1999 doqs
Map Scale: 1358

| DATABASE | STATUS | DISTANCE | ELEVATION | MAP ID |
|---------------------|--------|--------------|---------------------|--------------|
| HWM-FL | Listed | Subject Site | 8 ft | 264 |
| SITE NAME | | | MAPS | ID |
| Shell Oil Co | | | <u>1</u> , <u>3</u> | FLD984184648 |
| ADDRESS | | | CITY | ZIP |
| 2800 Hollywood Blvd | | | Hollywood | 33020 |



Status URL: Not Reported

Oculus URL: http://depedms.dep.state.fl.us/Oculus/servlet/login?action=login

Search URL Instructions: Go to URL, choose Catalog of Hazardous Waste, choose search by property, under property, look for Facility-Site ID, enter EPA

ID and search.

EPA ID: FLD984184648 Location ID: 132924 Site ID: 39858 Handler: CLO

District Office Code: SED
District Office: Southeast District

County: 6

Contact: Not Reported Phone: Not Reported OOIC: HANDL

Relation Feature: EXACT

Facility Inspection Type: Not Reported Last Inspection Date: Not Reported

Status: REVIEWED Datum: HARN

Collection Method: DPHO
Collection Name: HYDE_J
Collection Date: 1/12/2004
Collection Affiliate: DEP
Collection Program: HW
Coordinate Accuracy: 4
Map Source: 1999 doqs
Map Scale: 2879

| DATABASE | STATUS | DISTANCE | ELEVATION | MAP ID |
|---------------------|--------|--------------|---------------------|--------------|
| HWM-FL | Listed | Subject Site | 7 ft | 266 |
| SITE NAME | | | MAPS | ID |
| Copo Auto Body Shop | | | <u>1</u> , <u>3</u> | FLD004445789 |
| ADDRESS | | | CITY | ZIP |
| 100 NW 9th Ter | | | Hallandale Beach | 33009 |



Status URL: https://fldeploc.dep.state.fl.us/www_rcra/reports/genhistory.asp?epaid=FLD004445789&name=Copo%20Auto%20Body%20Shop

Oculus URL: http://depedms.dep.state.fl.us/Oculus/servlet/login?action=login

Search URL Instructions: Go to URL, choose Catalog of Hazardous Waste, choose search by property, under property, look for Facility-Site ID, enter EPA

ID and search.

EPA ID: FLD004445789 Location ID: 134078 Site ID: 54320 Handler: CES

District Office Code: SED District Office: Southeast District

County: 6

Contact: Oronzo Nacherlilla Phone: Not Reported OOIC: HANDL

Relation Feature: VICIN Facility Inspection Type: -Last Inspection Date: 5/21/1985 Status: NOT REVIEWED

Datum: NAD83

Collection Method: ADDM
Collection Name: INITIAL LOAD
Collection Date: 9/25/1997
Collection Affiliate: DEP
Collection Program: HW
Coordinate Accuracy: 4
Map Source: Not Reported

Map Scale: 0

Verification Method: Not Reported

| DATABASE | STATUS | DISTANCE | ELEVATION | MAP ID |
|------------------|--------|--------------|---------------------|--------------|
| HWM-FL | Listed | Subject Site | 4 ft | 280 |
| SITE NAME | | | MAPS | ID |
| Sungraf Inc | | | <u>1</u> , <u>3</u> | FLD982160947 |
| ADDRESS | | | CITY | ZIP |
| 325 W Ansin Blvd | | | Hallandale Beach | 33009 |



Status URL: Not Reported

Oculus URL: http://depedms.dep.state.fl.us/Oculus/servlet/login?action=login

Search URL Instructions: Go to URL, choose Catalog of Hazardous Waste, choose search by property, under property, look for Facility-Site ID, enter EPA

ID and search.

EPA ID: FLD982160947 Location ID: 134037 Site ID: 38756 Handler: CLO

District Office Code: SED
District Office: Southeast District

County: 6

Contact: Not Reported Phone: Not Reported OOIC: HANDL

Relation Feature: EXACT Facility Inspection Type: CLO-SV Last Inspection Date: 6/1/2010

Status: REVIEWED Datum: HARN

Collection Method: DPHO
Collection Name: HYDE_J
Collection Date: 12/30/2003
Collection Affiliate: DEP
Collection Program: HW
Coordinate Accuracy: 3
Map Source: 1999 doqs
Map Scale: 1358

| DATABASE | STATUS | DISTANCE | ELEVATION | MAP ID |
|---------------------|--------|--------------|---------------------|--------------|
| HWM-FL | Listed | Subject Site | 9 ft | 262 |
| SITE NAME | | | MAPS | ID |
| Microfilm Depot Inc | | | <u>1</u> , <u>3</u> | FLR000002998 |
| ADDRESS | | | CITY | ZIP |
| 1213 S 30th Ave | | | Hollywood | 33020 |



Status URL: Not Reported

Oculus URL: http://depedms.dep.state.fl.us/Oculus/servlet/login?action=login

Search URL Instructions: Go to URL, choose Catalog of Hazardous Waste, choose search by property, under property, look for Facility-Site ID, enter EPA

ID and search.

EPA ID: FLR000002998 Location ID: 135060 Site ID: 59587 Handler: CLO

District Office Code: SED
District Office: Southeast District

County: 6

Contact: Not Reported Phone: Not Reported OOIC: HANDL

Relation Feature: VICIN

Facility Inspection Type: CLO-SV Last Inspection Date: 11/8/2011 Status: NOT REVIEWED

Datum: NAD83

Collection Method: ADDM
Collection Name: INITIAL LOAD
Collection Date: 10/18/1996
Collection Affiliate: DEP
Collection Program: HW
Coordinate Accuracy: 4
Map Source: Not Reported

Map Scale: 0

Verification Method: Not Reported

| DATABASE | STATUS | DISTANCE | ELEVATION | MAP ID |
|------------------------------------|--------|--------------|---------------------|--------------|
| HWM-FL | Listed | Subject Site | 8 ft | 276 |
| SITE NAME | | | MAPS | ID |
| Kandyland Kustom Paint & Body Shop | | | <u>1</u> , <u>3</u> | FLD981758394 |
| ADDRESS | | | CITY | ZIP |
| 1805 SW 31st Ave | | | Hallandale | 33009 |



Status URL: Not Reported

Oculus URL: http://depedms.dep.state.fl.us/Oculus/servlet/login?action=login

Search URL Instructions: Go to URL, choose Catalog of Hazardous Waste, choose search by property, under property, look for Facility-Site ID, enter EPA

ID and search.

EPA ID: FLD981758394 Location ID: 134480 Site ID: 58878 Handler: CLO

District Office Code: SED District Office: Southeast District

County: 6

Contact: Not Reported Phone: Not Reported OOIC: HANDL

Relation Feature: VICIN

Facility Inspection Type: CLO-SV Last Inspection Date: 2/25/2013

Status: REVIEWED Datum: NAD83

Collection Method: DPHO Collection Name: KNAUSS E Collection Date: 8/22/2007

Collection Affiliate: DEPARTMENT OF ENVIRONMENTAL PROTECTION

Collection Program: HW Coordinate Accuracy: 3 Map Source: 2004 DOQQS Map Scale: 24000

| DATABASE | STATUS | DISTANCE | ELEVATION | MAP ID |
|-----------------------|--------|--------------|---------------------|--------------|
| HWM-FL | Listed | Subject Site | 9 ft | 267 |
| SITE NAME | | | MAPS | ID |
| Pride French Cleaners | | | <u>1</u> , <u>3</u> | FLD981028897 |
| ADDRESS | | | CITY | ZIP |
| 2654 Hollywood Blvd | | | Hollywood | 33020 |



Status URL: https://fldeploc.dep.state.fl.us/www_rcra/reports/genhistory.asp?epaid=FLD981028897&name=Pride%20French%20Cleaners

Oculus URL: http://depedms.dep.state.fl.us/Oculus/servlet/login?action=login

Search URL Instructions: Go to URL, choose Catalog of Hazardous Waste, choose search by property, under property, look for Facility-Site ID, enter EPA

ID and search.

EPA ID: FLD981028897 Location ID: 134763 Site ID: 60394 Handler: CES

District Office Code: SED District Office: Southeast District

County: 6

Contact: Michael Fundiller Phone: Not Reported OOIC: HANDL

Relation Feature: ENTRA Facility Inspection Type: -Last Inspection Date: 10/2/2003

Status: REVIEWED Datum: WGS84

Collection Method: AGPS
Collection Name: CHAPMAN_JD
Collection Date: 10/2/2003
Collection Affiliate: DEP
Collection Program: HW
Coordinate Accuracy: 4
Map Source: 1999 doqs
Map Scale: 5000

| DATABASE | STATUS | DISTANCE | ELEVATION | MAP ID |
|-------------------------|--------|--------------|-------------|--------------|
| HWM-FL | Listed | Subject Site | 6 ft | 256 |
| SITE NAME | | | MAPS | ID |
| Hollywood Mall Cleaners | | | <u>1, 3</u> | FLD094063179 |
| ADDRESS | | | CITY | ZIP |
| 448 Hollywood Mall | | | Hollywood | 33021 |



Status URL: Not Reported

Oculus URL: http://depedms.dep.state.fl.us/Oculus/servlet/login?action=login

Search URL Instructions: Go to URL, choose Catalog of Hazardous Waste, choose search by property, under property, look for Facility-Site ID, enter EPA

ID and search.

EPA ID: FLD094063179 Location ID: 133117 Site ID: 51185 Handler: CLO

District Office Code: SED
District Office: Southeast District

County: 6

Contact: Not Reported Phone: Not Reported OOIC: HANDL

Relation Feature: APPRX Facility Inspection Type: CLO-SV Last Inspection Date: 11/1/2011

Status: REVIEWED Datum: WGS84

Collection Method: DGPS
Collection Name: HYDE_J
Collection Date: 1/13/2004
Collection Affiliate: DEP
Collection Program: HW
Coordinate Accuracy: 3
Map Source: 1999 doqs
Map Scale: 2198
Verification Method: DPHO

| DATABASE | STATUS | DISTANCE | ELEVATION | MAP ID |
|------------------|--------|--------------|---------------------|--------------|
| HWM-FL | Listed | Subject Site | 10 ft | 279 |
| SITE NAME | | | MAPS | ID |
| Jaguar Marine | | | <u>1</u> , <u>3</u> | FLD982080731 |
| ADDRESS | | | CITY | ZIP |
| 1798 SW 31st Ave | | | Hallandale | 33009 |



Status URL: Not Reported

Oculus URL: http://depedms.dep.state.fl.us/Oculus/servlet/login?action=login

Search URL Instructions: Go to URL, choose Catalog of Hazardous Waste, choose search by property, under property, look for Facility-Site ID, enter EPA

ID and search.

EPA ID: FLD982080731 Location ID: 133443 Site ID: 38369 Handler: CLO

District Office Code: SED
District Office: Southeast District

County: 6

Contact: Not Reported Phone: Not Reported OOIC: HANDL

Relation Feature: ENTRA Facility Inspection Type: CLO-SV Last Inspection Date: 3/21/2012

Status: REVIEWED Datum: WGS84

Collection Method: DGPS
Collection Name: HYDE_J
Collection Date: 12/30/2003
Collection Affiliate: DEP
Collection Program: HW
Coordinate Accuracy: 3
Map Source: 1999 doqs
Map Scale: 4828

| DATABASE | STATUS | DISTANCE | ELEVATION | MAP ID |
|----------------|--------|--------------|---------------------|--------------|
| HWM-FL | Listed | Subject Site | 4 ft | 271 |
| SITE NAME | | | MAPS | ID |
| B W Recycling | | | <u>1</u> , <u>3</u> | FLD984167080 |
| ADDRESS | | | CITY | ZIP |
| 301 Ansin Blvd | | | Hallandale | 33009 |



Status URL: https://fldeploc.dep.state.fl.us/www_rcra/reports/genhistory.asp?epaid=FLD984167080&name=B%20W%20Recycling

Oculus URL: http://depedms.dep.state.fl.us/Oculus/servlet/login?action=login

Search URL Instructions: Go to URL, choose Catalog of Hazardous Waste, choose search by property, under property, look for Facility-Site ID, enter EPA

ID and search.

EPA ID: FLD984167080 Location ID: 134554 Site ID: 38194 Handler: CES

District Office Code: SED District Office: Southeast District

County: 6

Contact: Tommy Bizaovi Phone: Not Reported OOIC: HANDL

Relation Feature: CENTR

Facility Inspection Type: CESQG-CEI Last Inspection Date: 6/11/2010

Status: REVIEWED Datum: HARN

Collection Method: DPHO
Collection Name: HYDE_J
Collection Date: 12/30/2003
Collection Affiliate: DEP
Collection Program: HW
Coordinate Accuracy: 3
Map Source: 1999 doqs
Map Scale: 2716

| DATABASE | STATUS | DISTANCE | ELEVATION | MAP ID |
|--------------------|--------|--------------|---------------------|--------------|
| HWM-FL | Listed | Subject Site | 5 ft | 257 |
| SITE NAME | | | MAPS | ID |
| Florida Waterproof | | | <u>1</u> , <u>3</u> | FL0000001602 |
| ADDRESS | | | CITY | ZIP |
| 2840 S Park Rd | | | Hallandale Beach | 33009 |



Status URL: https://fldeploc.dep.state.fl.us/www_rcra/reports/genhistory.asp?epaid=FL0000001602&name=Florida%20Waterproof

Oculus URL: http://depedms.dep.state.fl.us/Oculus/servlet/login?action=login

Search URL Instructions: Go to URL, choose Catalog of Hazardous Waste, choose search by property, under property, look for Facility-Site ID, enter EPA

ID and search.

EPA ID: FL0000001602 Location ID: 135024 Site ID: 53661 Handler: CES

District Office Code: SED District Office: Southeast District

County: 6

Contact: Garry Ventre Phone: Not Reported OOIC: HANDL

Relation Feature: ENTRA

Facility Inspection Type: Not Reported Last Inspection Date: Not Reported

Status: REVIEWED Datum: WGS84

Collection Method: DGPS
Collection Name: HYDE_J
Collection Date: 12/30/2003
Collection Affiliate: DEP
Collection Program: HW
Coordinate Accuracy: 3
Map Source: 1999 doqs
Map Scale: 2414

| DATABASE | STATUS | DISTANCE | ELEVATION | MAP ID |
|------------------|--------|--------------|-------------|--------------|
| HWM-FL | Listed | Subject Site | 6 ft | 255 |
| SITE NAME | | | MAPS | ID |
| Custom Craft | | | <u>1, 3</u> | FL0000016436 |
| ADDRESS | | | CITY | ZIP |
| 2260 SW 30th Ave | | | Hallandale | 33009 |



Status URL: https://fldeploc.dep.state.fl.us/www_rcra/reports/genhistory.asp?epaid=FL0000016436&name=Custom%20Craft

Oculus URL: http://depedms.dep.state.fl.us/Oculus/servlet/login?action=login

Search URL Instructions: Go to URL, choose Catalog of Hazardous Waste, choose search by property, under property, look for Facility-Site ID, enter EPA

ID and search.

EPA ID: FL0000016436 Location ID: 134905 Site ID: 53589 Handler: CES

District Office Code: SED
District Office: Southeast District

County: 6

Contact: Jal Lananom Phone: Not Reported OOIC: HANDL

Relation Feature: EXACT

Facility Inspection Type: Not Reported Last Inspection Date: Not Reported

Status: REVIEWED Datum: WGS84

Collection Method: DGPS
Collection Name: HYDE_J
Collection Date: 12/30/2003
Collection Affiliate: DEP
Collection Program: HW
Coordinate Accuracy: 3
Map Source: 1999 doqs
Map Scale: 3621

| DATABASE | STATUS | DISTANCE | ELEVATION | MAP ID |
|-----------------------|--------|--------------|---------------------|--------------|
| HWM-FL | Listed | Subject Site | 5 ft | 273 |
| SITE NAME | | | MAPS | ID |
| Jimi Mitchell Designs | | | <u>1</u> , <u>3</u> | FL0000228650 |
| ADDRESS | | | CITY | ZIP |
| 373 Ansin Blvd | | | Hallandale Beach | 33009 |



 $Status\ URL:\ https://fldeploc.dep.state.fl.us/www_rcra/reports/genhistory.asp?epaid=FL0000228650\&name=Jimi\%20Mitchell\%20Designs$

Oculus URL: http://depedms.dep.state.fl.us/Oculus/servlet/login?action=login

Search URL Instructions: Go to URL, choose Catalog of Hazardous Waste, choose search by property, under property, look for Facility-Site ID, enter EPA

ID and search.

EPA ID: FL0000228650 Location ID: 133667 Site ID: 53441 Handler: CES

District Office Code: SED District Office: Southeast District

County: 6

Contact: Dennis Edwards Phone: Not Reported OOIC: HANDL

Relation Feature: CENTR

Facility Inspection Type: Not Reported Last Inspection Date: Not Reported

Status: REVIEWED Datum: HARN

Collection Method: DPHO
Collection Name: HYDE_J
Collection Date: 12/30/2003
Collection Affiliate: DEP
Collection Program: HW
Coordinate Accuracy: 3
Map Source: 1999 doqs
Map Scale: 2716

| DATABASE | STATUS | DISTANCE | ELEVATION | MAP ID |
|-----------------------------|--------|--------------|------------------|--------------|
| HWM-FL | Listed | Subject Site | 4 ft | 278 |
| SITE NAME | | | MAPS | ID |
| Amoco Service Station #497 | | | <u>1, 3</u> | FLD984211102 |
| ADDRESS | | | CITY | ZIP |
| 990 W Hallandale Beach Blvd | | | Hallandale Beach | 33009 |



Status URL: Not Reported

Oculus URL: http://depedms.dep.state.fl.us/Oculus/servlet/login?action=login

Search URL Instructions: Go to URL, choose Catalog of Hazardous Waste, choose search by property, under property, look for Facility-Site ID, enter EPA

ID and search.

EPA ID: FLD984211102 Location ID: 134399 Site ID: 42564 Handler: CLO

District Office Code: SED District Office: Southeast District

County: 6

Contact: Not Reported Phone: Not Reported OOIC: HANDL

Relation Feature: EXACT

Facility Inspection Type: Not Reported Last Inspection Date: Not Reported

Status: REVIEWED Datum: HARN

Collection Method: DPHO
Collection Name: HYDE_J
Collection Date: 12/29/2003
Collection Affiliate: DEP
Collection Program: HW
Coordinate Accuracy: 4
Map Source: 1999 doqs
Map Scale: 2807

| DATABASE | STATUS | DISTANCE | ELEVATION | MAP ID |
|------------------------------|--------|--------------|------------------|--------------|
| HWM-FL | Listed | Subject Site | 6 ft | 272 |
| SITE NAME | | | MAPS | ID |
| Hallandale Complete Auto Inc | | | <u>1, 3</u> | FLD982102063 |
| ADDRESS | | | CITY | ZIP |
| 26 NW 9th Ter | | | Hallandale Beach | 33009 |



 $Status\ URL:\ https://fldeploc.dep.state.fl.us/www_rcra/reports/genhistory.asp?epaid=FLD982102063\&name=Hallandale\%20Complete\%20Auto\%20Inc$

Oculus URL: http://depedms.dep.state.fl.us/Oculus/servlet/login?action=login

Search URL Instructions: Go to URL, choose Catalog of Hazardous Waste, choose search by property, under property, look for Facility-Site ID, enter EPA

ID and search.

EPA ID: FLD982102063 Location ID: 133221 Site ID: 50065 Handler: CES

District Office Code: SED District Office: Southeast District

County: 6

Contact: Roger Gehrold Phone: Not Reported OOIC: HANDL

Relation Feature: EXACT Facility Inspection Type: -Last Inspection Date: 5/21/1985

Status: REVIEWED Datum: HARN

Collection Method: DPHO
Collection Name: HYDE_J
Collection Date: 12/30/2003
Collection Affiliate: DEP
Collection Program: HW
Coordinate Accuracy: 3
Map Source: 1999 doqs
Map Scale: 1145

| DATABASE | STATUS | DISTANCE | ELEVATION | MAP ID |
|----------------|--------|--------------|---------------------|--------------|
| HWM-FL | Listed | Subject Site | 5 ft | 270 |
| SITE NAME | | | MAPS | ID |
| Print Shop | | | <u>1</u> , <u>3</u> | FLD982146227 |
| ADDRESS | | | CITY | ZIP |
| 302 Ansin Blvd | | | Hallandale Beach | 33009 |



Status URL: Not Reported

Oculus URL: http://depedms.dep.state.fl.us/Oculus/servlet/login?action=login

Search URL Instructions: Go to URL, choose Catalog of Hazardous Waste, choose search by property, under property, look for Facility-Site ID, enter EPA

ID and search.

EPA ID: FLD982146227 Location ID: 134264 Site ID: 55393 Handler: CLO

District Office Code: SED
District Office: Southeast District

County: 6

Contact: Not Reported Phone: Not Reported OOIC: HANDL

Relation Feature: CENTR Facility Inspection Type: CLO-SV Last Inspection Date: 6/1/2010

Status: REVIEWED Datum: HARN

Collection Method: DPHO
Collection Name: HYDE_J
Collection Date: 12/30/2003
Collection Affiliate: DEP
Collection Program: HW
Coordinate Accuracy: 3
Map Source: 1999 doqs
Map Scale: 2716

| DATABASE | STATUS | DISTANCE | ELEVATION | MAP ID |
|------------------------------|--------|--------------|-------------|--------------|
| HWM-FL | Listed | Subject Site | 6 ft | 268 |
| SITE NAME | | | MAPS | ID |
| Wendy's Hallandale | | | <u>1, 3</u> | FLD000654863 |
| ADDRESS | | | CITY | ZIP |
| 1091 W Hallandale Beach Blvd | | | Hallandale | 33009 |



Status URL: Not Reported

Oculus URL: http://depedms.dep.state.fl.us/Oculus/servlet/login?action=login

Search URL Instructions: Go to URL, choose Catalog of Hazardous Waste, choose search by property, under property, look for Facility-Site ID, enter EPA

ID and search.

EPA ID: FLD000654863 Location ID: 133487 Site ID: 52628 Handler: NHR

District Office Code: SED
District Office: Southeast District

County: 6

Contact: Not Reported Phone: Not Reported OOIC: HANDL

Relation Feature: APPRX Facility Inspection Type: NHR-CEI Last Inspection Date: 6/1/2010

Status: REVIEWED Datum: WGS84

Collection Method: DGPS
Collection Name: HYDE_J
Collection Date: 12/30/2003
Collection Affiliate: DEP
Collection Program: HW
Coordinate Accuracy: 3
Map Source: 1999 doqs
Map Scale: 2291

| DATABASE | STATUS | DISTANCE | ELEVATION | MAP ID |
|----------------------------|--------|--------------|-------------|--------------|
| HWM-FL | Listed | Subject Site | 8 ft | 281 |
| SITE NAME | | | MAPS | ID |
| Metal Technology Group Inc | | | <u>1, 3</u> | FLD982102527 |
| ADDRESS | | | CITY | ZIP |
| 1821 SW 31st Ave | | | Hallandale | 33009 |



Status URL: Not Reported

Oculus URL: http://depedms.dep.state.fl.us/Oculus/servlet/login?action=login

Search URL Instructions: Go to URL, choose Catalog of Hazardous Waste, choose search by property, under property, look for Facility-Site ID, enter EPA

ID and search.

EPA ID: FLD982102527 Location ID: 133201 Site ID: 57667 Handler: CLO

District Office Code: SED
District Office: Southeast District

County: 6

Contact: Not Reported Phone: Not Reported OOIC: HANDL

Relation Feature: EXACT Facility Inspection Type: CLO-SV Last Inspection Date: 10/22/2010

Status: REVIEWED Datum: WGS84

Collection Method: DGPS
Collection Name: HYDE_J
Collection Date: 12/30/2003
Collection Affiliate: DEP
Collection Program: HW
Coordinate Accuracy: 3
Map Source: 1999 doqs
Map Scale: 2414

| DATABASE | STATUS | DISTANCE | ELEVATION | MAP ID |
|-----------------------------|--------|--------------|---------------------|---------|
| Lust-Closed-FL | Closed | Subject Site | 7 ft | 295 |
| SITE NAME | | | MAPS | ID |
| CHEVRON #47255 | | | <u>1</u> , <u>3</u> | 8502074 |
| ADDRESS | | | CITY | ZIP |
| 750 W HALLANDALE BEACH BLVD | | | HALLANDALE | 33009 |



Discharge Information

Oculus URL: http://depedms.dep.state.fl.us/Oculus/servlet/login?action=login

URL Instructions: Go to URL, Choose catalog of Storage Tanks, choose Search by Property, under Property, look for Facility-Site ID, enter Facility Id and

Search.

Facility ID: 8502074 District: SED County Code: 6

County Name: BROWARD Facility Status: CLOSED

Facility Type: A

Facility Type Description: Retail Station Discharge Combined With: Not Reported

Discharge Date: 8/15/1988

Discharge Cleanup Status: NFA - NFA COMPLETE

Discharge Cleanup Status Date: 10/7/1993 Cleanup Work Status: COMPLETED

Cleanup Required: R - CLEANUP REQUIRED

Information Source: E - EDI Other Source: Not Reported Eligibility Indicator: E - ELIGIBLE

Site Mgr: Not Reported

Site Mgr End Date: Not Reported Tank Office: Not Reported Rank: Not Reported

SCORE: 50

Score Effective Date: 11/4/1997

| DATABASE | STATUS | DISTANCE | ELEVATION | MAP ID |
|--------------------------------|--------|--------------|---------------------|---------|
| Lust-Closed-FL | Closed | Subject Site | 10 ft | 283 |
| SITE NAME | | | MAPS | ID |
| SHELL-FIRST COAST ENERGY #3826 | | | <u>1</u> , <u>3</u> | 8501736 |
| ADDRESS | | | CITY | ZIP |
| 2635 HOLLYWOOD BLVD | | | HOLLYWOOD | 33020 |



Discharge Information

Oculus URL: http://depedms.dep.state.fl.us/Oculus/servlet/login?action=login

URL Instructions: Go to URL, Choose catalog of Storage Tanks, choose Search by Property, under Property, look for Facility-Site ID, enter Facility Id and

Facility ID: 8501736 District: SED County Code: 6

County Name: BROWARD Facility Status: OPEN Facility Type: A

Facility Type Description: Retail Station Discharge Combined With: Not Reported

Discharge Date: 11/26/2007

Discharge Cleanup Status: NFA - NFA COMPLETE Discharge Cleanup Status Date: 10/22/2010 Cleanup Work Status: COMPLETED

Cleanup Required: R - CLEANUP REQUIRED

Information Source: D - DISCHARGE NOTIFICATION

Other Source: Not Reported Eligibility Indicator: I - INELIGIBLE

Site Mgr: WAITE PD

Site Mgr End Date: 10/22/2010

Tank Office: PCLP6 - BROWARD CNTY ENVIRONMENTAL PROTECTION DEPT

Rank: Not Reported

SCORE: 31

Score Effective Date: 4/21/2009

Discharge Combined With: Not Reported

| DATABASE | STATUS | DISTANCE | ELEVATION | MAP ID |
|----------------------------|--------|--------------|---------------------|---------|
| Lust-Closed-FL | Closed | Subject Site | 6 ft | 284 |
| SITE NAME | | | MAPS | ID |
| MOBIL #03 A28 | | | <u>1</u> , <u>3</u> | 8502027 |
| ADDRESS | | | CITY | ZIP |
| 1091 W HALLANDALE BCH BLVD | | | HALLANDALE | 33009 |



Discharge Information

Oculus URL: http://depedms.dep.state.fl.us/Oculus/servlet/login?action=login

URL Instructions: Go to URL, Choose catalog of Storage Tanks, choose Search by Property, under Property, look for Facility-Site ID, enter Facility Id and

Search.

Facility ID: 8502027 District: SED County Code: 6

County Name: BROWARD Facility Status: CLOSED

Facility Type: A

Facility Type Description: Retail Station Discharge Combined With: Not Reported

Discharge Date: 11/7/1988

Discharge Cleanup Status: NFA - NFA COMPLETE

Discharge Cleanup Status Date: 6/26/1996 Cleanup Work Status: COMPLETED

Cleanup Required: R - CLEANUP REQUIRED

Information Source: E - EDI Other Source: Not Reported Eligibility Indicator: E - ELIGIBLE

Site Mgr: Not Reported

Site Mgr End Date: Not Reported Tank Office: Not Reported Rank: Not Reported

SCORE: 31

Score Effective Date: 11/4/1997

| DATABASE | STATUS | DISTANCE | ELEVATION | MAP ID |
|-----------------|--------|--------------|---------------------|---------|
| Lust-Closed-FL | Closed | Subject Site | 5 ft | 299 |
| SITE NAME | | | MAPS | ID |
| SUNSHINE #30030 | | | <u>1</u> , <u>3</u> | 8502723 |
| ADDRESS | | | CITY | ZIP |
| 3000 JOHNSON ST | | | HOLLYWOOD | 33021 |



Discharge Information

Oculus URL: http://depedms.dep.state.fl.us/Oculus/servlet/login?action=login

URL Instructions: Go to URL, Choose catalog of Storage Tanks, choose Search by Property, under Property, look for Facility-Site ID, enter Facility Id and

Search.

Facility ID: 8502723 District: SED County Code: 6

County Name: BROWARD Facility Status: OPEN Facility Type: A

Facility Type Description: Retail Station
Discharge Combined With: Not Reported

Discharge Date: 1/1/1993

Discharge Cleanup Status: SRCR - SRCR COMPLETE

Discharge Cleanup Status Date: 4/7/1993 Cleanup Work Status: COMPLETED Cleanup Required: R - CLEANUP REQUIRED Information Source: D - DISCHARGE NOTIFICATION

Other Source: Not Reported Eligibility Indicator: I - INELIGIBLE Site Mgr: VANLANDIN_DS Site Mgr End Date: 4/7/1993

Tank Office: PCLP6 - BROWARD CNTY ENVIRONMENTAL PROTECTION DEPT

Rank: 1795 SCORE: 76

Score Effective Date: 1/17/2008

Discharge Combined With: Not Reported

| DATABASE | STATUS | DISTANCE | ELEVATION | MAP ID |
|---------------------------|--------|--------------|---------------------|---------|
| Lust-Closed-FL | Closed | Subject Site | 6 ft | 290 |
| SITE NAME | | | MAPS | ID |
| PEMBROOK RADIO TOWER-WKIS | | | <u>1</u> , <u>3</u> | 9700525 |
| ADDRESS | | | CITY | ZIP |
| 3324 PEMBROKE RD | | | HOLLYWOOD | 33021 |



Discharge Information

Oculus URL: http://depedms.dep.state.fl.us/Oculus/servlet/login?action=login

URL Instructions: Go to URL, Choose catalog of Storage Tanks, choose Search by Property, under Property, look for Facility-Site ID, enter Facility Id and

Search.

Facility ID: 9700525 District: SED County Code: 6

County Name: BROWARD Facility Status: OPEN Facility Type: C

Facility Type Description: Fuel user/Non-retail Discharge Combined With: Not Reported

Discharge Date: 6/23/1999

Discharge Cleanup Status: NFA - NFA COMPLETE Discharge Cleanup Status Date: 9/10/2004 Cleanup Work Status: COMPLETED

Cleanup Required: R - CLEANUP REQUIRED Information Source: D - DISCHARGE NOTIFICATION

Other Source: Not Reported
Eligibility Indicator: I - INELIGIBLE
Site Mar: VAMBRICK R

Site Mgr: YAMBRICK_R Site Mgr End Date: 9/10/2004

Tank Office: PCLP6 - BROWARD CNTY ENVIRONMENTAL PROTECTION DEPT

Rank: Not Reported

SCORE: 29

Score Effective Date: 7/16/2002

| DATABASE | STATUS | DISTANCE | ELEVATION | MAP ID |
|----------------------|--------|--------------|---------------------|---------|
| Lust-Closed-FL | Closed | Subject Site | 8 ft | 298 |
| SITE NAME | | | MAPS | ID |
| STEVENS AUTO SVC CTR | | | <u>1</u> , <u>3</u> | 9500022 |
| ADDRESS | | | CITY | ZIP |
| 2829 PEMBROKE RD | | | HOLLYWOOD | 33023 |



Discharge Information

Oculus URL: http://depedms.dep.state.fl.us/Oculus/servlet/login?action=login

URL Instructions: Go to URL, Choose catalog of Storage Tanks, choose Search by Property, under Property, look for Facility-Site ID, enter Facility Id and

searcn.

Facility ID: 9500022 District: SED County Code: 6

County Name: BROWARD Facility Status: CLOSED

Facility Type: C

Facility Type Description: Fuel user/Non-retail Discharge Combined With: Not Reported

Discharge Date: 11/8/1994

Discharge Cleanup Status: SRCR - SRCR COMPLETE

Discharge Cleanup Status Date: 1/30/2015 Cleanup Work Status: COMPLETED Cleanup Required: R - CLEANUP REQUIRED Information Source: D - DISCHARGE NOTIFICATION

Other Source: Not Reported Eligibility Indicator: E - ELIGIBLE Site Mgr: SINGLETON_D Site Mgr End Date: 1/30/2015

Tank Office: PCLP6 - BROWARD CNTY ENVIRONMENTAL PROTECTION DEPT

Rank: 674 SCORE: 74

Score Effective Date: 5/24/2012

| DATABASE | STATUS | DISTANCE | ELEVATION | MAP ID |
|----------------------|--------|--------------|---------------------|---------|
| Lust-Closed-FL | Closed | Subject Site | 6 ft | 296 |
| SITE NAME | | | MAPS | ID |
| MOBIL-HOLLYWOOD BLVD | | | <u>1</u> , <u>3</u> | 8502126 |
| ADDRESS | | | CITY | ZIP |
| 2911 HOLLYWOOD BLVD | | | HOLLYWOOD | 33020 |



Discharge Information

Oculus URL: http://depedms.dep.state.fl.us/Oculus/servlet/login?action=login

URL Instructions: Go to URL, Choose catalog of Storage Tanks, choose Search by Property, under Property, look for Facility-Site ID, enter Facility Id and

Search.

Facility ID: 8502126 District: SED County Code: 6

County Name: BROWARD Facility Status: CLOSED

Facility Type: A

Facility Type Description: Retail Station Discharge Combined With: Not Reported

Discharge Date: 7/15/1988

Discharge Cleanup Status: NFA - NFA COMPLETE

Discharge Cleanup Status Date: 9/11/1992 Cleanup Work Status: COMPLETED

Cleanup Required: R - CLEANUP REQUIRED

Information Source: E - EDI Other Source: Not Reported Eligibility Indicator: E - ELIGIBLE

Site Mgr: Not Reported

Site Mgr End Date: Not Reported Tank Office: Not Reported

Rank: 4871 SCORE: 30

Score Effective Date: 3/8/2001

| DATABASE | STATUS | DISTANCE | ELEVATION | MAP ID |
|--------------------------------|--------|--------------|---------------------|---------|
| Lust-Closed-FL | Closed | Subject Site | 6 ft | 297 |
| SITE NAME | | | MAPS | ID |
| SHELL-FIRST COAST ENERGY #3824 | | | <u>1</u> , <u>3</u> | 8502076 |
| ADDRESS | | | CITY | ZIP |
| 800 W HALLANDALE BEACH BLVD | | | HALLANDALE | 33009 |



Discharge Information

Oculus URL: http://depedms.dep.state.fl.us/Oculus/servlet/login?action=login

URL Instructions: Go to URL, Choose catalog of Storage Tanks, choose Search by Property, under Property, look for Facility-Site ID, enter Facility Id and

searcn.

Facility ID: 8502076 District: SED County Code: 6

County Name: BROWARD Facility Status: OPEN Facility Type: A

Facility Type Description: Retail Station Discharge Combined With: Not Reported

Discharge Date: 6/2/2003

Discharge Cleanup Status: SRCR - SRCR COMPLETE

Discharge Cleanup Status Date: 10/12/2010 Cleanup Work Status: COMPLETED

Cleanup Required: R - CLEANUP REQUIRED Information Source: D - DISCHARGE NOTIFICATION

Other Source: Not Reported Eligibility Indicator: E - ELIGIBLE Site Mgr: SINGLETON_D Site Mgr End Date: 10/12/2010

Tank Office: PCLP6 - BROWARD CNTY ENVIRONMENTAL PROTECTION DEPT

Rank: 4871 SCORE: 31

Score Effective Date: 2/17/2009

Discharge Combined With: 1/9/1991

| DATABASE | STATUS | DISTANCE | ELEVATION | MAP ID |
|----------------------------------|--------|--------------|---------------|---------|
| Lust-Closed-FL | Closed | Subject Site | 7 ft | 287 |
| SITE NAME | | | MAPS | ID |
| CHEVRON | | | <u>1, 3</u> | 9101088 |
| ADDRESS | | | CITY | ZIP |
| HALLANDALE BCH BLVD & NW 31ST AV | | | PEMBROKE PARK | 33009 |



Discharge Information

Oculus URL: http://depedms.dep.state.fl.us/Oculus/servlet/login?action=login

URL Instructions: Go to URL, Choose catalog of Storage Tanks, choose Search by Property, under Property, look for Facility-Site ID, enter Facility Id and

Search.

Facility ID: 9101088 District: SED County Code: 6

County Name: BROWARD Facility Status: CLOSED Facility Type: C

Facility Type Description: Fuel user/Non-retail Discharge Combined With: Not Reported

Discharge Date: 7/13/1989

Discharge Cleanup Status: SRCR - SRCR COMPLETE

Discharge Cleanup Status Date: 6/8/1994 Cleanup Work Status: COMPLETED Cleanup Required: R - CLEANUP REQUIRED

Information Source: A - ABANDONED TANK RESTORATION

Other Source: Not Reported Eligibility Indicator: E - ELIGIBLE

Site Mgr: Not Reported

Site Mgr End Date: Not Reported Tank Office: Not Reported Rank: Not Reported

SCORE: 37

Score Effective Date: 11/4/1997

| DATABASE | STATUS | DISTANCE | ELEVATION | MAP ID |
|------------------------------|--------|--------------|---------------------|---------|
| Lust-Closed-FL | Closed | Subject Site | 7 ft | 293 |
| SITE NAME | | | MAPS | ID |
| HOLLYWOOD CITY-POLICE GARAGE | | | <u>1</u> , <u>3</u> | 8622418 |
| ADDRESS | | | CITY | ZIP |
| 3250 HOLLYWOOD BLVD | | | HOLLYWOOD | 33021 |



Discharge Information

Oculus URL: http://depedms.dep.state.fl.us/Oculus/servlet/login?action=login

URL Instructions: Go to URL, Choose catalog of Storage Tanks, choose Search by Property, under Property, look for Facility-Site ID, enter Facility Id and

Search.

Facility ID: 8622418 District: SED County Code: 6

County Name: BROWARD Facility Status: OPEN Facility Type: H

Facility Type Description: Local Government Discharge Combined With: Not Reported

Discharge Date: 12/8/1987

Discharge Cleanup Status: SRCR - SRCR COMPLETE

Discharge Cleanup Status Date: 8/12/1993 Cleanup Work Status: COMPLETED

Cleanup Required: R - CLEANUP REQUIRED

Information Source: E - EDI Other Source: Not Reported Eligibility Indicator: E - ELIGIBLE

Site Mgr: Not Reported

Site Mgr End Date: Not Reported Tank Office: Not Reported Rank: Not Reported

SCORE: 60

Score Effective Date: 11/4/1997

| DATABASE | STATUS | DISTANCE | ELEVATION | MAP ID |
|-----------------------|--------|--------------|---------------------|---------|
| Lust-Closed-FL | Closed | Subject Site | 9 ft | 285 |
| SITE NAME | | | MAPS | ID |
| TEXACO-PEMBROKE ROYAL | | | <u>1</u> , <u>3</u> | 8625884 |
| ADDRESS | | | CITY | ZIP |
| 2951 PEMBROKE RD | | | HOLLYWOOD | 33020 |



Discharge Information

Oculus URL: http://depedms.dep.state.fl.us/Oculus/servlet/login?action=login

URL Instructions: Go to URL, Choose catalog of Storage Tanks, choose Search by Property, under Property, look for Facility-Site ID, enter Facility Id and

Search.

Facility ID: 8625884 District: SED County Code: 6

County Name: BROWARD Facility Status: OPEN Facility Type: A

Facility Type Description: Retail Station Discharge Combined With: Not Reported

Discharge Date: 5/22/1992

Discharge Cleanup Status: NFA - NFA COMPLETE

Discharge Cleanup Status Date: 3/26/1997 Cleanup Work Status: COMPLETED

Cleanup Required: R - CLEANUP REQUIRED Information Source: I - PLIRP (INSURANCE)

Other Source: Not Reported Eligibility Indicator: E - ELIGIBLE

Site Mgr: Not Reported

Site Mgr End Date: Not Reported Tank Office: Not Reported Rank: Not Reported

SCORE: 31

Score Effective Date: 11/4/1997

| DATABASE | STATUS | DISTANCE | ELEVATION | MAP ID |
|----------------------------|--------|--------------|---------------------|---------|
| Lust-Closed-FL | Closed | Subject Site | 6 ft | 294 |
| SITE NAME | | | MAPS | ID |
| FIVE BROTHERS LLC | | | <u>1</u> , <u>3</u> | 8502695 |
| ADDRESS | | | CITY | ZIP |
| 1080 W HALLANDALE BCH BLVD | | | HALLANDALE | 33009 |



Discharge Information

Oculus URL: http://depedms.dep.state.fl.us/Oculus/servlet/login?action=login

URL Instructions: Go to URL, Choose catalog of Storage Tanks, choose Search by Property, under Property, look for Facility-Site ID, enter Facility Id and

Search.

Facility ID: 8502695 District: SED County Code: 6

County Name: BROWARD Facility Status: OPEN Facility Type: A

Facility Type Description: Retail Station Discharge Combined With: Not Reported

Discharge Date: 12/2/2004

Discharge Cleanup Status: NFA - NFA COMPLETE

Discharge Cleanup Status Date: 8/3/2006 Cleanup Work Status: COMPLETED Cleanup Required: R - CLEANUP REQUIRED

Information Source: D - DISCHARGE NOTIFICATION

Other Source: Not Reported Eligibility Indicator: I - INELIGIBLE Site Mgr: ARRAZOLA_NR Site Mgr End Date: 8/3/2006

Tank Office: PCLP6 - BROWARD CNTY ENVIRONMENTAL PROTECTION DEPT

Rank: Not Reported

SCORE: 84

Score Effective Date: 1/6/1998

Discharge Combined With: Not Reported

| DATABASE | STATUS | DISTANCE | ELEVATION | MAP ID |
|------------------------------|--------|--------------|---------------------|---------|
| Lust-Closed-FL | Closed | Subject Site | 4 ft | 282 |
| SITE NAME | | | MAPS | ID |
| GALLO MARBLE ENTERPRISES INC | | | <u>1</u> , <u>3</u> | 8627989 |
| ADDRESS | | | CITY | ZIP |
| 500 ANSIN BLVD | | | HALLANDALE | 33009 |



Discharge Information

Oculus URL: http://depedms.dep.state.fl.us/Oculus/servlet/login?action=login

URL Instructions: Go to URL, Choose catalog of Storage Tanks, choose Search by Property, under Property, look for Facility-Site ID, enter Facility Id and

Search.

Facility ID: 8627989 District: SED County Code: 6

County Name: BROWARD Facility Status: CLOSED

Facility Type: C

Facility Type Description: Fuel user/Non-retail Discharge Combined With: Not Reported

Discharge Date: 12/22/1991

Discharge Cleanup Status: NFA - NFA COMPLETE

Discharge Cleanup Status Date: 1/20/2006 Cleanup Work Status: COMPLETED

Cleanup Required: R - CLEANUP REQUIRED Information Source: D - DISCHARGE NOTIFICATION

Other Source: Not Reported Eligibility Indicator: I - INELIGIBLE

Site Mgr: WAITE_PD Site Mgr End Date: 1/20/2006

Tank Office: PCLP6 - BROWARD CNTY ENVIRONMENTAL PROTECTION DEPT

Rank: 2150 SCORE: 59

Score Effective Date: 11/12/2001

| DATABASE | STATUS | DISTANCE | ELEVATION | MAP ID |
|----------------------------|--------|--------------|---------------------|---------|
| Lust-Closed-FL | Closed | Subject Site | 6 ft | 292 |
| SITE NAME | | | MAPS | ID |
| MESSINGSCHLAGER PROPERTIES | | | <u>1</u> , <u>3</u> | 9401806 |
| ADDRESS | | | CITY | ZIP |
| 2514 SW 30TH AVE | | | HALLANDALE | 33009 |



Discharge Information

Oculus URL: http://depedms.dep.state.fl.us/Oculus/servlet/login?action=login

URL Instructions: Go to URL, Choose catalog of Storage Tanks, choose Search by Property, under Property, look for Facility-Site ID, enter Facility Id and

Facility ID: 9401806 District: SED County Code: 6

County Name: BROWARD Facility Status: CLOSED Facility Type: C

Facility Type Description: Fuel user/Non-retail Discharge Combined With: Not Reported

Discharge Date: 9/14/1994

Discharge Cleanup Status: NFA - NFA COMPLETE Discharge Cleanup Status Date: 6/20/2005

Cleanup Work Status: COMPLETED

Cleanup Required: R - CLEANUP REQUIRED Information Source: D - DISCHARGE NOTIFICATION

Other Source: Not Reported Eligibility Indicator: E - ELIGIBLE

Site Mgr: MEEKS XS Site Mgr End Date: 6/20/2005

Tank Office: PCLP6 - BROWARD CNTY ENVIRONMENTAL PROTECTION DEPT

Rank: Not Reported

SCORE: 60

Score Effective Date: 11/3/2003

| DATABASE | STATUS | DISTANCE | ELEVATION | MAP ID |
|-----------------------------|--------|--------------|---------------------|---------|
| Lust-Closed-FL | Closed | Subject Site | 6 ft | 286 |
| SITE NAME | | | MAPS | ID |
| APRIL PROPERTIES LLC | | | <u>1</u> , <u>3</u> | 8732245 |
| ADDRESS | | | CITY | ZIP |
| 801 W HALLANDALE BEACH BLVD | | | HALLANDALE BEACH | 33009 |



Discharge Information

Oculus URL: http://depedms.dep.state.fl.us/Oculus/servlet/login?action=login

URL Instructions: Go to URL, Choose catalog of Storage Tanks, choose Search by Property, under Property, look for Facility-Site ID, enter Facility Id and

Facility ID: 8732245 District: SED County Code: 6

County Name: BROWARD Facility Status: CLOSED Facility Type: C

Facility Type Description: Fuel user/Non-retail Discharge Combined With: Not Reported

Discharge Date: 10/15/1996

Discharge Cleanup Status: NFA - NFA COMPLETE

Discharge Cleanup Status Date: 5/26/2016 Cleanup Work Status: COMPLETED

Cleanup Required: R - CLEANUP REQUIRED

Information Source: Z - OTHER

Other Source: ENV ASSESSMENT REPORT

Eligibility Indicator: E - ELIGIBLE

Site Mgr: GOMOLKA J Site Mgr End Date: 5/26/2016

Tank Office: PCLP6 - BROWARD CNTY ENVIRONMENTAL PROTECTION DEPT

Rank: 8533 SCORE: 30

Score Effective Date: 11/13/2006

Discharge Combined With: Not Reported

| DATABASE | STATUS | DISTANCE | ELEVATION | MAP ID |
|------------------------------|--------|--------------|---------------|---------|
| Lust-Closed-FL | Closed | Subject Site | 6 ft | 289 |
| SITE NAME | | | MAPS | ID |
| RACETRAC #491 | | | <u>1, 3</u> | 9602003 |
| ADDRESS | | | CITY | ZIP |
| 3031 W HALLANDALE BEACH BLVD | | | PEMBROKE PARK | 33309 |



Discharge Information

Oculus URL: http://depedms.dep.state.fl.us/Oculus/servlet/login?action=login

URL Instructions: Go to URL, Choose catalog of Storage Tanks, choose Search by Property, under Property, look for Facility-Site ID, enter Facility Id and

Facility ID: 9602003 District: SED County Code: 6

County Name: BROWARD Facility Status: OPEN Facility Type: A

Facility Type Description: Retail Station Discharge Combined With: Not Reported

Discharge Date: 5/16/2008

Discharge Cleanup Status: SRCR - SRCR COMPLETE

Discharge Cleanup Status Date: 1/29/2014 Cleanup Work Status: COMPLETED Cleanup Required: R - CLEANUP REQUIRED Information Source: D - DISCHARGE NOTIFICATION

Other Source: Not Reported Eligibility Indicator: I - INELIGIBLE

Site Mgr: JAIRAM S

Site Mgr End Date: 1/29/2014

Tank Office: PCLP6 - BROWARD CNTY ENVIRONMENTAL PROTECTION DEPT

Rank: Not Reported

SCORE: 31

Score Effective Date: 11/2/2009

| DATABASE | STATUS | DISTANCE | ELEVATION | MAP ID |
|--|--------|--------------|---------------------|---------|
| Lust-Closed-FL | Closed | Subject Site | 6 ft | 291 |
| SITE NAME | | | MAPS | ID |
| ENERGY DISPATCH LLC TANKER TRUCK SPILL | | | <u>1</u> , <u>3</u> | 9803721 |
| ADDRESS | | | CITY | ZIP |
| EAST AND WEST SIDES OF SW 31ST AVE | | | PEMBROKE PINES | 33009 |



Discharge Information

Oculus URL: http://depedms.dep.state.fl.us/Oculus/servlet/login?action=login

URL Instructions: Go to URL, Choose catalog of Storage Tanks, choose Search by Property, under Property, look for Facility-Site ID, enter Facility Id and

Search.

Facility ID: 9803721 District: SED County Code: 6

County Name: BROWARD Facility Status: CLOSED

Facility Type: Q

Facility Type Description: Emergency Response Spill Site

Discharge Combined With: Not Reported

Discharge Date: 1/26/2001

Discharge Cleanup Status: NFA - NFA COMPLETE Discharge Cleanup Status Date: 11/20/2003 Cleanup Work Status: COMPLETED

Cleanup Required: R - CLEANUP REQUIRED

Information Source: R - EMERGENCY RESPONSE REPORT

Other Source: Not Reported
Eligibility Indicator: I - INELIGIBLE
Site Mgr: YAMBRICK R

Site Mgr: YAMBRICK_R
Site Mgr End Date: 11/20/2003

Tank Office: PCLP6 - BROWARD CNTY ENVIRONMENTAL PROTECTION DEPT

Rank: Not Reported SCORE: 30

Score Effective Date: 7/23/2002

| DATABASE | STATUS | DISTANCE | ELEVATION | MAP ID |
|--------------------------------------|--------|--------------|---------------------|---------|
| Lust-Closed-FL | Closed | Subject Site | 5 ft | 288 |
| SITE NAME | | | MAPS | ID |
| BROWARD CNTY SCHOOL BD-S AREA ED CTR | | | <u>1</u> , <u>3</u> | 9100221 |
| ADDRESS | | | CITY | ZIP |
| 1050 NW 7TH CT | | | HALLANDALE | 33009 |



Discharge Information

Oculus URL: http://depedms.dep.state.fl.us/Oculus/servlet/login?action=login

URL Instructions: Go to URL, Choose catalog of Storage Tanks, choose Search by Property, under Property, look for Facility-Site ID, enter Facility Id and

Search.

Facility ID: 9100221 District: SED County Code: 6

County Name: BROWARD Facility Status: OPEN Facility Type: I

Facility Type Description: County Government Discharge Combined With: Not Reported

Discharge Date: 5/2/2007

Discharge Cleanup Status: NFA - NFA COMPLETE Discharge Cleanup Status Date: 7/10/2008

Cleanup Work Status: COMPLETED

Cleanup Required: R - CLEANUP REQUIRED Information Source: D - DISCHARGE NOTIFICATION

Other Source: Not Reported Eligibility Indicator: I - INELIGIBLE Site Mgr: LEDBETTER_HR Site Mgr End Date: 7/10/2008

Tank Office: PCLP6 - BROWARD CNTY ENVIRONMENTAL PROTECTION DEPT

Rank: Not Reported SCORE: Not Reported

Score Effective Date: Not Reported

| DATABASE | STATUS | DISTANCE | ELEVATION | MAP ID |
|----------------------|--------|--------------|---------------------|---------|
| Lust-Open-FL | Open | Subject Site | 6 ft | 305 |
| SITE NAME | | | MAPS | ID |
| MOBIL-HOLLYWOOD BLVD | | | <u>1</u> , <u>3</u> | 8502126 |
| ADDRESS | | | CITY | ZIP |
| 2911 HOLLYWOOD BLVD | | | HOLLYWOOD | 33020 |



Discharge Information

Oculus URL: http://depedms.dep.state.fl.us/Oculus/servlet/login?action=login

URL Instructions: Go to URL, Choose catalog of Storage Tanks, choose Search by Property, under Property, look for Facility-Site ID, enter Facility Id and

Search.

Facility ID: 8502126 District: SED County Code: 6

County Name: BROWARD Facility Status: CLOSED

Facility Type: A

Facility Type Description: Retail Station Discharge Combined With: Not Reported

Discharge Date: 2/15/1995

Discharge Cleanup Status: SA - SA ONGOING Discharge Cleanup Status Date: 3/5/2010

Cleanup Work Status: INACTIVE

Cleanup Required: R - CLEANUP REQUIRED

Information Source: Not Reported Other Source: Not Reported Eligibility Indicator: I - INELIGIBLE Site Mgr: FERNANDEZ_LO Site Mgr End Date: 9/28/2016

Tank Office: PCLP6 - BROWARD CNTY ENVIRONMENTAL PROTECTION DEPT

Rank: 4871 SCORE: 30

Score Effective Date: 3/8/2001

| DATABASE | STATUS | DISTANCE | ELEVATION | MAP ID |
|--------------------------------|--------|--------------|---------------------|---------|
| Lust-Open-FL | Open | Subject Site | 8 ft | 306 |
| SITE NAME | | | MAPS | ID |
| SHELL-FIRST COAST ENERGY #3829 | | | <u>1</u> , <u>3</u> | 8502526 |
| ADDRESS | | | CITY | ZIP |
| 2800 HOLLYWOOD BLVD | | | HOLLYWOOD | 33020 |



Discharge Information

Oculus URL: http://depedms.dep.state.fl.us/Oculus/servlet/login?action=login

URL Instructions: Go to URL, Choose catalog of Storage Tanks, choose Search by Property, under Property, look for Facility-Site ID, enter Facility Id and

Search.

Facility ID: 8502526 District: SED County Code: 6

County Name: BROWARD Facility Status: OPEN Facility Type: A

Facility Type Description: Retail Station Discharge Combined With: Not Reported

Discharge Date: 1/27/1986

Discharge Cleanup Status: RA - RA ONGOING Discharge Cleanup Status Date: 4/5/1995

Cleanup Work Status: INACTIVE

Cleanup Required: R - CLEANUP REQUIRED

Information Source: E - EDI Other Source: Not Reported Eligibility Indicator: E - ELIGIBLE

Site Mgr: MOORE_JJ

Site Mgr End Date: Not Reported

Tank Office: PCLP6 - BROWARD CNTY ENVIRONMENTAL PROTECTION DEPT

Rank: 4871 SCORE: 31

Score Effective Date: 6/22/2009

Discharge Combined With: Not Reported

| DATABASE | STATUS | DISTANCE | ELEVATION | MAP ID |
|--------------------------------|--------|--------------|---------------------|---------|
| Lust-Open-FL | Open | Subject Site | 9 ft | 303 |
| SITE NAME | | | MAPS | ID |
| SHELL-FIRST COAST ENERGY #3828 | | | <u>1</u> , <u>3</u> | 8502153 |
| ADDRESS | | | CITY | ZIP |
| 2801 PEMBROKE RD | | | HOLLYWOOD | 33020 |



Discharge Information

Oculus URL: http://depedms.dep.state.fl.us/Oculus/servlet/login?action=login

URL Instructions: Go to URL, Choose catalog of Storage Tanks, choose Search by Property, under Property, look for Facility-Site ID, enter Facility Id and

Search.

Facility ID: 8502153 District: SED County Code: 6

County Name: BROWARD Facility Status: OPEN Facility Type: A

Facility Type Description: Retail Station Discharge Combined With: Not Reported

Discharge Date: 3/18/2008

Discharge Cleanup Status: RA - RA ONGOING Discharge Cleanup Status Date: 10/8/2010

Cleanup Work Status: INACTIVE

Cleanup Required: R - CLEANUP REQUIRED Information Source: D - DISCHARGE NOTIFICATION

Other Source: Not Reported Eligibility Indicator: E - ELIGIBLE

Site Mgr: MOORE_JJ

Site Mgr End Date: Not Reported

Tank Office: PCLP6 - BROWARD CNTY ENVIRONMENTAL PROTECTION DEPT

Rank: 674 SCORE: 60

Score Effective Date: 7/29/2013

Discharge Combined With: Not Reported

| DATABASE | STATUS | DISTANCE | ELEVATION | MAP ID |
|-----------------------------|--------|--------------|---------------------|---------|
| Lust-Open-FL | Open | Subject Site | 6 ft | 301 |
| SITE NAME | | | MAPS | ID |
| HALLANDALE BEACH U-GAS | | | <u>1</u> , <u>3</u> | 8502072 |
| ADDRESS | | | CITY | ZIP |
| 999 W HALLANDALE BEACH BLVD | | | HALLANDALE | 33009 |



Discharge Information

Oculus URL: http://depedms.dep.state.fl.us/Oculus/servlet/login?action=login

URL Instructions: Go to URL, Choose catalog of Storage Tanks, choose Search by Property, under Property, look for Facility-Site ID, enter Facility Id and

Search.

Facility ID: 8502072 District: SED County Code: 6

County Name: BROWARD Facility Status: OPEN Facility Type: A

Facility Type Description: Retail Station
Discharge Combined With: Not Reported

Discharge Date: 10/1/1987

Discharge Cleanup Status: RA - RA ONGOING Discharge Cleanup Status Date: 1/29/1990

Cleanup Work Status: INACTIVE

Cleanup Required: R - CLEANUP REQUIRED

Information Source: E - EDI
Other Source: Not Reported
Eligibility Indicator: E - ELIGIBLE

Site Mgr: ADAK_P

Site Mgr End Date: 8/17/2016

Tank Office: PCLP6 - BROWARD CNTY ENVIRONMENTAL PROTECTION DEPT

Rank: 4871 SCORE: 27

Score Effective Date: 4/10/2009

Discharge Combined With: 10/1/1987

| DATABASE | STATUS | DISTANCE | ELEVATION | MAP ID |
|------------------------------|--------|--------------|---------------------|---------|
| Lust-Open-FL | Open | Subject Site | 7 ft | 307 |
| SITE NAME | | | MAPS | ID |
| HB 1000-18 LLC | | | <u>1</u> , <u>3</u> | 8501728 |
| ADDRESS | | | CITY | ZIP |
| 1021 W HALLANDALE BEACH BLVD | | | HALLANDALE | 33009 |



Discharge Information

Oculus URL: http://depedms.dep.state.fl.us/Oculus/servlet/login?action=login

URL Instructions: Go to URL, Choose catalog of Storage Tanks, choose Search by Property, under Property, look for Facility-Site ID, enter Facility Id and

searcn.

Facility ID: 8501728 District: SED County Code: 6

County Name: BROWARD Facility Status: CLOSED

Facility Type: A

Facility Type Description: Retail Station Discharge Combined With: 2/13/1987

Discharge Date: 2/2/2000

Discharge Cleanup Status: SA - SA ONGOING Discharge Cleanup Status Date: 7/24/2001 Cleanup Work Status: COMBINED

Cleanup Required: C - COMBINED CLEANUP REQUIRED Information Source: D - DISCHARGE NOTIFICATION

Other Source: Not Reported Eligibility Indicator: E - ELIGIBLE

Site Mgr: MOORE_JJ

Site Mgr End Date: Not Reported

Tank Office: PCLP6 - BROWARD CNTY ENVIRONMENTAL PROTECTION DEPT

Rank: 4871 SCORE: 30

Score Effective Date: 9/24/2003

Discharge Combined With: 2/2/2000

| DATABASE | STATUS | DISTANCE | ELEVATION | MAP ID |
|---------------------|--------|--------------|---------------------|---------|
| Lust-Open-FL | Open | Subject Site | 8 ft | 300 |
| SITE NAME | | | MAPS | ID |
| DAVO AUTO CENTER | | | <u>1</u> , <u>3</u> | 8502583 |
| ADDRESS | | | CITY | ZIP |
| 2828 HOLLYWOOD BLVD | | | HOLLYWOOD | 33020 |



Discharge Information

Oculus URL: http://depedms.dep.state.fl.us/Oculus/servlet/login?action=login

URL Instructions: Go to URL, Choose catalog of Storage Tanks, choose Search by Property, under Property, look for Facility-Site ID, enter Facility Id and

Search.

Facility ID: 8502583 District: SED County Code: 6

County Name: BROWARD Facility Status: CLOSED

Facility Type: A

Facility Type Description: Retail Station Discharge Combined With: Not Reported

Discharge Date: 11/16/1989

Discharge Cleanup Status: SA - SA ONGOING Discharge Cleanup Status Date: 8/19/2002

Cleanup Work Status: INACTIVE

Cleanup Required: R - CLEANUP REQUIRED

Information Source: A - ABANDONED TANK RESTORATION

Other Source: Not Reported Eligibility Indicator: E - ELIGIBLE

Site Mgr: MICKLE_FG

Site Mgr End Date: Not Reported

Tank Office: PCLP6 - BROWARD CNTY ENVIRONMENTAL PROTECTION DEPT

Rank: 4871 SCORE: 30

Score Effective Date: 9/23/2004

| DATABASE | STATUS | DISTANCE | ELEVATION | MAP ID |
|-------------------------------------|--------|--------------|---------------------|---------|
| Lust-Open-FL | Open | Subject Site | 8 ft | 304 |
| SITE NAME | | | MAPS | ID |
| RE INVESTMENT SOURCE HALLANDALE LLC | | | <u>1</u> , <u>3</u> | 8501699 |
| ADDRESS | | | CITY | ZIP |
| 3180 W HALLANDALE BEACH BLVD | | | HALLANDALE | 33009 |



Discharge Information

Oculus URL: http://depedms.dep.state.fl.us/Oculus/servlet/login?action=login

URL Instructions: Go to URL, Choose catalog of Storage Tanks, choose Search by Property, under Property, look for Facility-Site ID, enter Facility Id and

Search.

Facility ID: 8501699 District: SED County Code: 6

County Name: BROWARD Facility Status: OPEN Facility Type: A

Facility Type Description: Retail Station Discharge Combined With: Not Reported

Discharge Date: 8/7/1996

Discharge Cleanup Status: RA - RA ONGOING Discharge Cleanup Status Date: 4/2/1999

Cleanup Work Status: INACTIVE

Cleanup Required: R - CLEANUP REQUIRED Information Source: D - DISCHARGE NOTIFICATION

Other Source: Not Reported Eligibility Indicator: E - ELIGIBLE Site Mgr: SINGLETON_D Site Mgr End Date: Not Reported

Tank Office: PCLP6 - BROWARD CNTY ENVIRONMENTAL PROTECTION DEPT

Rank: 674 SCORE: 10

Score Effective Date: 3/9/2012

Discharge Combined With: Not Reported

| DATABASE | STATUS | DISTANCE | ELEVATION | MAP ID |
|--------------------|--------|--------------|---------------------|---------|
| Lust-Open-FL | Open | Subject Site | 5 ft | 302 |
| SITE NAME | | | MAPS | ID |
| FLOWERS BAKING CO | | | <u>1</u> , <u>3</u> | 8622371 |
| ADDRESS | | | CITY | ZIP |
| 3262 W PEMBROKE RD | | | PEMBROKE PARK | 33009 |



Discharge Information

Oculus URL: http://depedms.dep.state.fl.us/Oculus/servlet/login?action=login

URL Instructions: Go to URL, Choose catalog of Storage Tanks, choose Search by Property, under Property, look for Facility-Site ID, enter Facility Id and

Search.

Facility ID: 8622371 District: SED County Code: 6

County Name: BROWARD Facility Status: CLOSED

Facility Type: C

Facility Type Description: Fuel user/Non-retail Discharge Combined With: Not Reported

Discharge Date: 2/4/1988

Discharge Cleanup Status: RA - RA ONGOING Discharge Cleanup Status Date: 11/12/2015

Cleanup Work Status: INACTIVE

Cleanup Required: R - CLEANUP REQUIRED

Information Source: E - EDI Other Source: Not Reported Eligibility Indicator: E - ELIGIBLE Site Mgr: SINGLETON_D Site Mgr End Date: Not Reported

Tank Office: PCLP6 - BROWARD CNTY ENVIRONMENTAL PROTECTION DEPT

Rank: 7728 SCORE: 30

Score Effective Date: 11/13/2006

| DATABASE | STATUS | DISTANCE | ELEVATION | MAP ID |
|--------------------------------|--------|--------------|---------------------|---------|
| Lust-Other-FL | Listed | Subject Site | 10 ft | 308 |
| SITE NAME | | | MAPS | ID |
| SHELL-FIRST COAST ENERGY #3826 | | | <u>1</u> , <u>3</u> | 8501736 |
| ADDRESS | | | CITY | ZIP |
| 2635 HOLLYWOOD BLVD | | | HOLLYWOOD | 33020 |



Discharge Information

Oculus URL: http://depedms.dep.state.fl.us/Oculus/servlet/login?action=login

URL Instructions: Go to URL, Choose catalog of Storage Tanks, choose Search by Property, under Property, look for Facility-Site ID, enter Facility Id and

Search.

Facility ID: 8501736 District: SED County Code: 6

County Name: BROWARD Facility Status: OPEN Facility Type: A

Facility Type Description: Retail Station Discharge Combined With: Not Reported

Discharge Date: 11/27/1995

Discharge Cleanup Status: NREQ - CLEANUP NOT REQUIRED

Discharge Cleanup Status Date: 9/28/2010 Cleanup Work Status: COMPLETED

Cleanup Required: N - NO CLEANUP REQUIRED Information Source: D - DISCHARGE NOTIFICATION

Other Source: Not Reported Eligibility Indicator: I - INELIGIBLE

Site Mgr: Not Reported

Site Mgr End Date: Not Reported Tank Office: Not Reported Rank: Not Reported

SCORE: 31

Score Effective Date: 4/21/2009

| DATABASE | STATUS | DISTANCE | ELEVATION | MAP ID |
|------------------------------|--------|--------------|---------------------|---------|
| Lust-Other-FL | Listed | Subject Site | 6 ft | 309 |
| SITE NAME | | | MAPS | ID |
| TEXACO #021-313-FISK'S | | | <u>1</u> , <u>3</u> | 8501967 |
| ADDRESS | | | CITY | ZIP |
| 1090 W HALLANDALE BEACH BLVD | | | HALLANDALE | 33009 |



Discharge Information

Oculus URL: http://depedms.dep.state.fl.us/Oculus/servlet/login?action=login

URL Instructions: Go to URL, Choose catalog of Storage Tanks, choose Search by Property, under Property, look for Facility-Site ID, enter Facility Id and

Search.

Facility ID: 8501967 District: SED County Code: 6

County Name: BROWARD Facility Status: CLOSED

Facility Type: A

Facility Type Description: Retail Station Discharge Combined With: Not Reported

Discharge Date: 11/14/1988

Discharge Cleanup Status: NREQ - CLEANUP NOT REQUIRED

Discharge Cleanup Status Date: 5/29/2001 Cleanup Work Status: COMPLETED

Cleanup Required: N - NO CLEANUP REQUIRED

Information Source: E - EDI Other Source: Not Reported Eligibility Indicator: I - INELIGIBLE

Site Mgr: Not Reported

Site Mgr End Date: Not Reported Tank Office: Not Reported Rank: Not Reported SCORE: Not Reported

Score Effective Date: Not Reported

| DATABASE | STATUS | DISTANCE | ELEVATION | MAP ID |
|---------------------------|--------|--------------|---------------------|--------------|
| Manifest-NY | Listed | Subject Site | 4 ft | 310 |
| SITE NAME | | | MAPS | ID |
| AMOCO #497 | | | <u>1</u> , <u>3</u> | FLD984211102 |
| ADDRESS | | | CITY | ZIP |
| 990 W HALLANDALE BCH BLVD | | | HALLANDALE | |



Location Information

Handler Name: AMOCO #497

County: Not Reported

Contact Name: LARRY HERRIN

Mailing Address: 990 W HALLANDALE BCH BLVD, HALLANDALE, FL

Mailing Address 2: Not Reported

Mailing Country: USA

Business Phone Number: (407)995-9551

2000-Present Manifest Information

2016 Manifest Information

: Not Reported

2015 Manifest Information

: Not Reported

2014 Manifest Information

: Not Reported

2013 Manifest Information

: Not Reported

2012 Manifest Information

: Not Reported

1999 Manifest Information

: Not Reported

1998 Manifest Information

| DATABASE | STATUS | DISTANCE | ELEVATION | MAP ID |
|------------------------|--------|--------------|---------------------|--------------|
| RCRA-CESQG-US | Listed | Subject Site | 10 ft | 316 |
| SITE NAME | | | MAPS | ID |
| EXXON CHEMICAL COMPANY | | | <u>1</u> , <u>3</u> | FLTMP8902032 |
| ADDRESS | | | CITY | ZIP |
| 3401HOLLYWOO BLVD. | | | HOLLYWOOD | 00000 |



Additional details may be found online using the following link:

http://oaspub.epa.gov/enviro/fii_query_dtl.disp_program_facility?pgm_sys_id_in=FLTMP8902032&pgm_sys_acrnm_in=RCRAINFO

Source Type: Emergency Generator Status Universe: CEG

Generator Status: Conditionally Exempt Small Quantity Generator

Active Site Indicator: H----In Handler Universes: Y In a Universe: Y Short Term Generator: Y

Short Term Generator: Y
Importer Activity: N
Mixed Waste Generator: N
Transporter Activity: N
Transfer Facility: N
Recycler Activity: N
Onsite Burner Exemption: N

Underground Injection Activity: N Receives Waste From Off-site: N

Universal Waste: N

Furnace Exemption: N

Universal Waste Destination Facility: N Used Oil Universe: NNNNNNN

Federal Universal Waste: N

Active Site Federally Regulated TSDF: -----

Active Site Converter TSDF: ----Active Site State Regulated TSDF: ------

Federal Indicator: ---

Hazardous Secondary Material Indicator: N

| DATABASE | STATUS | DISTANCE | ELEVATION | MAP ID |
|---------------------|--------|---------------------|--------------|--------|
| RCRA-CESQG-US | Listed | Subject Site | 10 ft | 322 |
| SITE NAME | | | MAPS | ID |
| CITY HALL SHELL | | <u>1</u> , <u>3</u> | FLT980059927 | |
| ADDRESS | | CITY | ZIP | |
| 2635 HOLLYWOOD BLVD | | HOLLYWOOD | 330204840 | |



Additional details may be found online using the following link:

http://oaspub.epa.gov/enviro/fii_query_dtl.disp_program_facility?pgm_sys_id_in=FLT980059927&pgm_sys_acrnm_in=RCRAINFO

Source Type: Emergency Generator Status Universe: CEG

Generator Status: Conditionally Exempt Small Quantity Generator

Active Site Indicator: H----In Handler Universes: Y In a Universe: Y Short Term Generator: Y

Short Term Generator: Y Importer Activity: N Mixed Waste Generator: N Transporter Activity: N Transfer Facility: N Recycler Activity: N Onsite Burner Exemption: N

Furnace Exemption: N Underground Injection Activity: N Receives Waste From Off-site: N

Universal Waste: N

Universal Waste Destination Facility: N Used Oil Universe: NNNNNNN

Federal Universal Waste: N

Active Site Federally Regulated TSDF: -----

Active Site Converter TSDF: ----Active Site State Regulated TSDF: ------

Federal Indicator: ---

Hazardous Secondary Material Indicator: N

| DATABASE | STATUS | DISTANCE | ELEVATION | MAP ID |
|-----------------------|--------|--------------|---------------------|--------------|
| RCRA-CESQG-US | Listed | Subject Site | 5 ft | 313 |
| SITE NAME | | | MAPS | ID |
| JIMI MITCHELL DESIGNS | | | <u>1</u> , <u>3</u> | FL0000228650 |
| ADDRESS | | | CITY | ZIP |
| 373 ANSIN BLVD | | | HALLANDALE BEACH | 330093108 |



Additional details may be found online using the following link:

http://oaspub.epa.gov/enviro/fii_query_dtl.disp_program_facility?pgm_sys_id_in=FL0000228650&pgm_sys_acrnm_in=RCRAINFO

Source Type: Notification Generator Status Universe: CEG

Generator Status: Conditionally Exempt Small Quantity Generator

Active Site Indicator: H----

Owner Name: DENNIS EDWARDS

In Handler Universes: Y
In a Universe: Y
Short Term Generator: N

Importer Activity: N Mixed Waste Generator: N Transporter Activity: N Transfer Facility: N Recycler Activity: N

Onsite Burner Exemption: N
Furnace Exemption: N

Underground Injection Activity: N Receives Waste From Off-site: N

Universal Waste: N

Universal Waste Destination Facility: N

Used Oil Universe: NNNNNNN Federal Universal Waste: N

Active Site Federally Regulated TSDF: -----

Active Site Converter TSDF: -----

Active Site State Regulated TSDF: ------Federal Indicator: ---

| DATABASE | STATUS | DISTANCE | ELEVATION | MAP ID |
|------------------|--------|--------------|---------------------|--------------|
| RCRA-CESQG-US | Listed | Subject Site | 6 ft | 315 |
| SITE NAME | | | MAPS | ID |
| CUSTOM CRAFT | | | <u>1</u> , <u>3</u> | FL0000016436 |
| ADDRESS | | | CITY | ZIP |
| 2260 SW 30TH AVE | | | HALLANDALE | 330093017 |



Additional details may be found online using the following link:

http://oaspub.epa.gov/enviro/fii_query_dtl.disp_program_facility?pgm_sys_id_in=FL0000016436&pgm_sys_acrnm_in=RCRAINFO

Source Type: Notification Generator Status Universe: CEG

Generator Status: Conditionally Exempt Small Quantity Generator

Active Site Indicator: H----

Owner Name: SALVATORE LONANO

In Handler Universes: Y
In a Universe: Y
Short Term Generator: N

Importer Activity: N Mixed Waste Generator: N Transporter Activity: N Transfer Facility: N Recycler Activity: N

Onsite Burner Exemption: N
Furnace Exemption: N

Underground Injection Activity: N Receives Waste From Off-site: N

Universal Waste: N

Universal Waste Destination Facility: N Used Oil Universe: NNNNNNN

Federal Universal Waste: N

Active Site Federally Regulated TSDF: -----Active Site Converter TSDF: -----Active Site State Regulated TSDF: ------

Federal Indicator: ---

| DATABASE | STATUS | DISTANCE | ELEVATION | MAP ID |
|------------------------------|--------|--------------|---------------------|--------------|
| RCRA-CESQG-US | Listed | Subject Site | 5 ft | 318 |
| SITE NAME | | | MAPS | ID |
| FLORIDA WATERPROOFING SUPPLY | | | <u>1</u> , <u>3</u> | FLTMP8901961 |
| ADDRESS | | | CITY | ZIP |
| 2840 S PARK RD | | | HALLANDALE BEACH | 330093819 |



Additional details may be found online using the following link:

http://oaspub.epa.gov/enviro/fii_query_dtl.disp_program_facility?pgm_sys_id_in=FLTMP8901961&pgm_sys_acrnm_in=RCRAINFO

Source Type: Emergency Generator Status Universe: CEG

Generator Status: Conditionally Exempt Small Quantity Generator

Active Site Indicator: H----In Handler Universes: Y In a Universe: Y Short Term Generator: Y

Short Term Generator: Y Importer Activity: N Mixed Waste Generator: N Transporter Activity: N Transfer Facility: N Recycler Activity: N Onsite Burner Exemption: N

Furnace Exemption: N Underground Injection Activity: N Receives Waste From Off-site: N

Universal Waste: N

Universal Waste Destination Facility: N Used Oil Universe: NNNNNNN

Federal Universal Waste: N

Active Site Federally Regulated TSDF: -----

Active Site Converter TSDF: ----Active Site State Regulated TSDF: ------

Federal Indicator: ---

Hazardous Secondary Material Indicator: N

| DATABASE | STATUS | DISTANCE | ELEVATION | MAP ID |
|------------------------------|--------|--------------|---------------------|--------------|
| RCRA-CESQG-US | Listed | Subject Site | 6 ft | 314 |
| SITE NAME | | | MAPS | ID |
| HALLANDALE COMPLETE AUTO INC | | | <u>1</u> , <u>3</u> | FLD982102063 |
| ADDRESS | | | CITY | ZIP |
| 26 NW 9TH TER | | | HALLANDALE BEACH | 330093911 |



Additional details may be found online using the following link:

http://oaspub.epa.gov/enviro/fii_query_dtl.disp_program_facility?pgm_sys_id_in=FLD982102063&pgm_sys_acrnm_in=RCRAINFO

Source Type: Notification Generator Status Universe: CEG

Generator Status: Conditionally Exempt Small Quantity Generator

Active Site Indicator: H---Owner Name: GENE PISCOPO
In Handler Universes: Y

In a Universe: Y Short Term Generator: N

Importer Activity: N Mixed Waste Generator: N Transporter Activity: N Transfer Facility: N

Recycler Activity: N Onsite Burner Exemption: N Furnace Exemption: N

Underground Injection Activity: N Receives Waste From Off-site: N

Universal Waste: N

Universal Waste Destination Facility: N

Used Oil Universe: NNNNNNN Federal Universal Waste: N

Active Site Federally Regulated TSDF: -----

Active Site Converter TSDF: -----

Active Site State Regulated TSDF: ------Federal Indicator: ---

| DATABASE | STATUS | DISTANCE | ELEVATION | MAP ID |
|------------------------------|--------|--------------|---------------------|--------------|
| RCRA-CESQG-US | Listed | Subject Site | 6 ft | 324 |
| SITE NAME | | | MAPS | ID |
| COMKE INC | | | <u>1</u> , <u>3</u> | FLT950051250 |
| ADDRESS | | | CITY | ZIP |
| 1045 W HALLANDALE BEACH BLVD | | | HALLANDALE | 330095252 |



Additional details may be found online using the following link:

http://oaspub.epa.gov/enviro/fii_query_dtl.disp_program_facility?pgm_sys_id_in=FLT950051250&pgm_sys_acrnm_in=RCRAINFO

Source Type: Emergency Generator Status Universe: CEG

Generator Status: Conditionally Exempt Small Quantity Generator

Active Site Indicator: H----In Handler Universes: Y In a Universe: Y Short Term Generator: Y

Short Term Generator: Y Importer Activity: N Mixed Waste Generator: N Transporter Activity: N Transfer Facility: N Recycler Activity: N Onsite Burner Exemption: N

Underground Injection Activity: N Receives Waste From Off-site: N

Universal Waste: N

Furnace Exemption: N

Universal Waste Destination Facility: N Used Oil Universe: NNNNNNN

Federal Universal Waste: N

Active Site Federally Regulated TSDF: -----

Active Site Converter TSDF: ----Active Site State Regulated TSDF: ------

Federal Indicator: ---

Hazardous Secondary Material Indicator: N

| DATABASE | STATUS | DISTANCE | ELEVATION | MAP ID |
|-----------------------|--------|---------------------|--------------|--------|
| RCRA-CESQG-US | Listed | Subject Site | 9 ft | 312 |
| SITE NAME | | | MAPS | ID |
| PRIDE FRENCH CLEANERS | | <u>1</u> , <u>3</u> | FLD981028897 | |
| ADDRESS | | CITY | ZIP | |
| 2654 HOLLYWOOD BLVD | | HOLLYWOOD | 330204807 | |



Additional details may be found online using the following link:

http://oaspub.epa.gov/enviro/fii_query_dtl.disp_program_facility?pgm_sys_id_in=FLD981028897&pgm_sys_acrnm_in=RCRAINFO

Source Type: Implementer Generator Status Universe: CEG

Generator Status: Conditionally Exempt Small Quantity Generator

NAICS1: DRYCLEANING AND LAUNDRY SERVICES (EXCEPT COIN-OPERATED)

Active Site Indicator: H----

Owner Name: MICHAEL FUNDILLER

In Handler Universes: Y
In a Universe: Y

Short Term Generator: N Importer Activity: N Mixed Waste Generator: N Transporter Activity: N Transfer Facility: N Recycler Activity: N Onsite Burner Exemption: N

Furnace Exemption: N Underground Injection Activity: N Receives Waste From Off-site: N

Universal Waste: N

Universal Waste Destination Facility: N

Used Oil Universe: NNNNNNN Federal Universal Waste: N

Active Site Federally Regulated TSDF: -----

Active Site Converter TSDF: ----Active Site State Regulated TSDF: ------

| DATABASE | STATUS | DISTANCE | ELEVATION | MAP ID |
|---------------------|--------|--------------|---------------------|--------------|
| RCRA-CESQG-US | Listed | Subject Site | 8 ft | 317 |
| SITE NAME | | | MAPS | ID |
| ALL WEATHER CONTROL | | | <u>1</u> , <u>3</u> | FLTMP9304300 |
| ADDRESS | | | CITY | ZIP |
| 1505 S 30TH AVE | | | HOLLYWOOD | 330205637 |



Additional details may be found online using the following link:

http://oaspub.epa.gov/enviro/fii_query_dtl.disp_program_facility?pgm_sys_id_in=FLTMP9304300&pgm_sys_acrnm_in=RCRAINFO

Source Type: Emergency Generator Status Universe: CEG

Generator Status: Conditionally Exempt Small Quantity Generator

Active Site Indicator: H----In Handler Universes: Y In a Universe: Y Short Term Generator: Y

Importer Activity: N Mixed Waste Generator: N Transporter Activity: N Transfer Facility: N Recycler Activity: N Onsite Burner Exemption: N

Furnace Exemption: N Underground Injection Activity: N

Receives Waste From Off-site: N

Universal Waste: N

Universal Waste Destination Facility: N Used Oil Universe: NNNNNNN

Federal Universal Waste: N

Active Site Federally Regulated TSDF: -----Active Site Converter TSDF: -----

Active Site State Regulated TSDF: ------

Federal Indicator: ---

Hazardous Secondary Material Indicator: N

| DATABASE | STATUS | DISTANCE | ELEVATION | MAP ID |
|------------------|--------|--------------|---------------------|--------------|
| RCRA-CESQG-US | Listed | Subject Site | 5 ft | 321 |
| SITE NAME | | | MAPS | ID |
| KELSEY GROUP | | | <u>1</u> , <u>3</u> | FLT990064057 |
| ADDRESS | | | CITY | ZIP |
| 1851 SW 31ST AVE | | | HALLANDALE | 330092021 |



Additional details may be found online using the following link:

http://oaspub.epa.gov/enviro/fii_query_dtl.disp_program_facility?pgm_sys_id_in=FLT990064057&pgm_sys_acrnm_in=RCRAINFO

Source Type: Emergency Generator Status Universe: CEG

Generator Status: Conditionally Exempt Small Quantity Generator

Active Site Indicator: H---In Handler Universes: Y
In a Universe: Y
Short Term Generator: Y

Importer Activity: N
Mixed Waste Generator: N
Transporter Activity: N
Transfer Facility: N
Recycler Activity: N
Onsite Burner Exemption: N
Furnace Exemption: N

Underground Injection Activity: N Receives Waste From Off-site: N

Universal Waste: N

Universal Waste Destination Facility: N Used Oil Universe: NNNNNNN

Used Oil Universe: NNNNNN Federal Universal Waste: N

Active Site Federally Regulated TSDF: -----

Active Site Converter TSDF: ----Active Site State Regulated TSDF: ------

Federal Indicator: ---

Hazardous Secondary Material Indicator: N

| DATABASE | STATUS | DISTANCE | ELEVATION | MAP ID |
|--------------------|--------|--------------|---------------------|--------------|
| RCRA-CESQG-US | Listed | Subject Site | 5 ft | 323 |
| SITE NAME | | | MAPS | ID |
| FLORIDA WATERPROOF | | | <u>1</u> , <u>3</u> | FL0000001602 |
| ADDRESS | | | CITY | ZIP |
| 2840 S PARK RD | | | HALLANDALE BEACH | 330093819 |



Additional details may be found online using the following link:

http://oaspub.epa.gov/enviro/fii_query_dtl.disp_program_facility?pgm_sys_id_in=FL0000001602&pgm_sys_acrnm_in=RCRAINFO

Source Type: Notification Generator Status Universe: CEG

Generator Status: Conditionally Exempt Small Quantity Generator

Active Site Indicator: H---Owner Name: GARRY VENTRE
In Handler Universes: Y

In a Universe: Y

Short Term Generator: N Importer Activity: N Mixed Waste Generator:

Mixed Waste Generator: N Transporter Activity: N Transfer Facility: N Recycler Activity: N Onsite Burner Exemption: N Furnace Exemption: N

Underground Injection Activity: N Receives Waste From Off-site: N

Universal Waste: N

Universal Waste Destination Facility: N

Used Oil Universe: NNNNNNN Federal Universal Waste: N

Active Site Federally Regulated TSDF: -----

Active Site Converter TSDF: -----

Active Site State Regulated TSDF: ------

| DATABASE | STATUS | DISTANCE | ELEVATION | MAP ID |
|--------------------------------------|--------|--------------|---------------------|--------------|
| RCRA-CESQG-US | Listed | Subject Site | 7 ft | 319 |
| SITE NAME | | | MAPS | ID |
| FDOT DIST IV, HOLLYWOOD RAIL STATION | | | <u>1</u> , <u>3</u> | FLT970058780 |
| ADDRESS | | | CITY | ZIP |
| I-95 AND HOLLYWOOD BLVD. | | | HOLLYWOOD | 33021 |



Additional details may be found online using the following link:

http://oaspub.epa.gov/enviro/fii_query_dtl.disp_program_facility?pgm_sys_id_in=FLT970058780&pgm_sys_acrnm_in=RCRAINFO

Source Type: Emergency Generator Status Universe: CEG

Generator Status: Conditionally Exempt Small Quantity Generator

Active Site Indicator: H----In Handler Universes: Y In a Universe: Y Short Term Generator: Y

Short Term Generator: Y Importer Activity: N Mixed Waste Generator: N Transporter Activity: N Transfer Facility: N Recycler Activity: N Onsite Burner Exemption: N

Furnace Exemption: N Underground Injection Activity: N Receives Waste From Off-site: N

Universal Waste: N

Universal Waste Destination Facility: N Used Oil Universe: NNNNNNN

Federal Universal Waste: N

Active Site Converter TSDF:

Active Site Converter TSDF: ----Active Site State Regulated TSDF: ------

Federal Indicator: ---

Hazardous Secondary Material Indicator: N

| DATABASE | STATUS | DISTANCE | ELEVATION | MAP ID |
|-----------------------|--------|--------------|---------------------|--------------|
| RCRA-CESQG-US | Listed | Subject Site | 8 ft | 311 |
| SITE NAME | | | MAPS | ID |
| HARDEE'S TIRE COMPANY | | | <u>1</u> , <u>3</u> | FLT990064073 |
| ADDRESS | | | CITY | ZIP |
| 2705 HOLLYWOOD BLVD | | | HOLLYWOOD | 330204821 |



Additional details may be found online using the following link:

http://oaspub.epa.gov/enviro/fii_query_dtl.disp_program_facility?pgm_sys_id_in=FLT990064073&pgm_sys_acrnm_in=RCRAINFO

Source Type: Emergency Generator Status Universe: CEG

Generator Status: Conditionally Exempt Small Quantity Generator

Active Site Indicator: H----In Handler Universes: Y In a Universe: Y Short Term Generator: Y

Short Term Generator: Y Importer Activity: N Mixed Waste Generator: N Transporter Activity: N Transfer Facility: N Recycler Activity: N Onsite Burner Exemption: N

Underground Injection Activity: N Receives Waste From Off-site: N

Universal Waste: N

Furnace Exemption: N

Universal Waste Destination Facility: N Used Oil Universe: NNNNNNN

Federal Universal Waste: N

Active Site Converter TSDF:

Active Site Converter TSDF: ----Active Site State Regulated TSDF: ------

Federal Indicator: ---

Hazardous Secondary Material Indicator: N

| DATABASE | STATUS | DISTANCE | ELEVATION | MAP ID |
|----------------------------|--------|--------------|---------------------|--------------|
| RCRA-CESQG-US | Listed | Subject Site | 6 ft | 320 |
| SITE NAME | | | MAPS | ID |
| MUFFLER AUTHORITY | | | <u>1</u> , <u>3</u> | FLT990064461 |
| ADDRESS | | | CITY | ZIP |
| 801 HALLANDALE BEACH BLVD. | | | HOLLYWOOD | 33009 |



Additional details may be found online using the following link:

http://oaspub.epa.gov/enviro/fii_query_dtl.disp_program_facility?pgm_sys_id_in=FLT990064461&pgm_sys_acrnm_in=RCRAINFO

Source Type: Emergency Generator Status Universe: CEG

Generator Status: Conditionally Exempt Small Quantity Generator

Active Site Indicator: H----In Handler Universes: Y In a Universe: Y Short Term Generator: Y

Short Term Generator: Y Importer Activity: N Mixed Waste Generator: N Transporter Activity: N Transfer Facility: N Recycler Activity: N Onsite Burner Exemption: N

Furnace Exemption: N Underground Injection Activity: N Receives Waste From Off-site: N

Universal Waste: N

Universal Waste Destination Facility: N Used Oil Universe: NNNNNNN

Federal Universal Waste: N

Active Site Federally Regulated TSDF: -----

Active Site Converter TSDF: ----Active Site State Regulated TSDF: ------

Federal Indicator: ---

Hazardous Secondary Material Indicator: N

| DATABASE | STATUS | DISTANCE | ELEVATION | MAP ID |
|----------------|--------|--------------|---------------------|--------------|
| RCRA-CESQG-US | Listed | Subject Site | 4 ft | 325 |
| SITE NAME | | | MAPS | ID |
| B W RECYCLING | | | <u>1</u> , <u>3</u> | FLD984167080 |
| ADDRESS | | | CITY | ZIP |
| 301 ANSIN BLVD | | | HALLANDALE | 330093108 |



Additional details may be found online using the following link:

http://oaspub.epa.gov/enviro/fii_query_dtl.disp_program_facility?pgm_sys_id_in=FLD984167080&pgm_sys_acrnm_in=RCRAINFO

Source Type: Implementer Generator Status Universe: CEG

Generator Status: Conditionally Exempt Small Quantity Generator NAICS1: BUSINESS TO BUSINESS ELECTRONIC MARKETS

Active Site Indicator: H---Owner Name: JERRY WEBB
In Handler Universes: Y
In a Universe: Y

Short Term Generator: N
Importer Activity: N
Mixed Waste Generator: N
Transporter Activity: N
Transfer Facility: N
Recycler Activity: N
Onsite Burner Exemption: N
Furnace Exemption: N

Underground Injection Activity: N Receives Waste From Off-site: N

Universal Waste: N

Universal Waste Destination Facility: N

Used Oil Universe: NNNNNNN Federal Universal Waste: N

Active Site Federally Regulated TSDF: -----

Active Site Converter TSDF: ----Active Site State Regulated TSDF: ------

| DATABASE | STATUS | DISTANCE | ELEVATION | MAP ID |
|------------------------------|--------|--------------|---------------------|--------------|
| RCRA-NON-US | Listed | Subject Site | 8 ft | 337 |
| SITE NAME | | | MAPS | ID |
| HUNTER PHOTOGRAPHIC SERVICES | | | <u>1</u> , <u>3</u> | FLR000006585 |
| ADDRESS | | | CITY | ZIP |
| 2743 HOLLYWOOD BLVD | | | HOLLYWOOD | 33020 |



Additional details may be found online using the following link:

http://oaspub.epa.gov/enviro/fii_query_dtl.disp_program_facility?pgm_sys_id_in=FLR000006585&pgm_sys_acrnm_in=RCRAINFO

Source Type: Implementer Generator Status Universe: N Generator Status: Non-Generator Active Site Indicator: ----

Active Site Indicator: ----Owner Name: DON HUNTER
In Handler Universes: N

In a Universe: N

Short Term Generator: N Importer Activity: N Mixed Waste Generator: N Transporter Activity: N Transfer Facility: N Recycler Activity: N

Onsite Burner Exemption: N Furnace Exemption: N Underground Injection Activity: N

Receives Waste From Off-site: N

Universal Waste: N

Universal Waste Destination Facility: N

Used Oil Universe: NNNNNNN Federal Universal Waste: N

Active Site Federally Regulated TSDF: -----Active Site Converter TSDF: -----

Active Site State Regulated TSDF: ------

| DATABASE | STATUS | DISTANCE | ELEVATION | MAP ID |
|-----------------------------|--------|--------------|---------------------|--------------|
| RCRA-NON-US | Listed | Subject Site | 6 ft | 332 |
| SITE NAME | | | MAPS | ID |
| SHELL OIL COMPANY | | | <u>1</u> , <u>3</u> | FLR000022863 |
| ADDRESS | | | CITY | ZIP |
| 800 W HALLANDALE BEACH BLVD | | | HALLANDALE BEACH | 33009 |



Additional details may be found online using the following link:

http://oaspub.epa.gov/enviro/fii_query_dtl.disp_program_facility?pgm_sys_id_in=FLR000022863&pgm_sys_acrnm_in=RCRAINFO

Source Type: Notification Generator Status Universe: N Generator Status: Non-Generator

NAICS1: ALL OTHER MISCELLANEOUS WASTE MANAGEMENT SERVICES

Active Site Indicator: -----

Owner Name: MOTIVA ENTERPRISES LLC

Operator Name: DAVID ZABCIK

In Handler Universes: N
In a Universe: N

In a Universe: N

Short Term Generator: N Importer Activity: N Mixed Waste Generator: N Transporter Activity: N Transfer Facility: N Recycler Activity: N Onsite Burner Exemption: N Furnace Exemption: N

Underground Injection Activity: N Receives Waste From Off-site: N

Universal Waste: N

Universal Waste Destination Facility: N

Used Oil Universe: NNNNNNN Federal Universal Waste: N

Active Site Federally Regulated TSDF: -----

Active Site Converter TSDF: -----

| DATABASE | STATUS | DISTANCE | ELEVATION | MAP ID |
|------------------------------|--------|--------------|---------------------|--------------|
| RCRA-NON-US | Listed | Subject Site | 7 ft | 331 |
| SITE NAME | | | MAPS | ID |
| EXXON CO USA #44893 | | | <u>1</u> , <u>3</u> | FLD984196170 |
| ADDRESS | | | CITY | ZIP |
| 1081 W HALLANDALE BEACH BLVD | | | HALLANDALE BEACH | 33009 |



Additional details may be found online using the following link:

http://oaspub.epa.gov/enviro/fii_query_dtl.disp_program_facility?pgm_sys_id_in=FLD984196170&pgm_sys_acrnm_in=RCRAINFO

Source Type: Notification Generator Status Universe: N Generator Status: Non-Generator

Active Site Indicator: ----Owner Name: ALDA POOL
In Handler Universes: N
In a Universe: N

Short Term Generator: N

Importer Activity: N Mixed Waste Generator: N Transporter Activity: N Transfer Facility: N Recycler Activity: N Onsite Burner Exemption: N

Furnace Exemption: N Underground Injection Activity: N

Receives Waste From Off-site: N

Universal Waste: N

Universal Waste Destination Facility: N Used Oil Universe: NNNNNNN

Federal Universal Waste: N

Active Site Federally Regulated TSDF: -----Active Site Converter TSDF: -----

Active Site State Regulated TSDF: ------Federal Indicator: ---

| DATABASE | STATUS | DISTANCE | ELEVATION | MAP ID |
|------------------|--------|--------------|---------------------|--------------|
| RCRA-NON-US | Listed | Subject Site | 4 ft | 326 |
| SITE NAME | | | MAPS | ID |
| SUNGRAF INC | | | <u>1</u> , <u>3</u> | FLD982160947 |
| ADDRESS | | | CITY | ZIP |
| 325 W ANSIN BLVD | | | HALLANDALE BEACH | 33009 |



Additional details may be found online using the following link:

http://oaspub.epa.gov/enviro/fii_query_dtl.disp_program_facility?pgm_sys_id_in=FLD982160947&pgm_sys_acrnm_in=RCRAINFO

Source Type: Implementer Generator Status Universe: N Generator Status: Non-Generator Active Site Indicator: -----

Active Oile Indicator.

Owner Name: JOSEPH CESAROTTI

In Handler Universes: N
In a Universe: N
Short Term Generator: N

Importer Activity: N
Mixed Waste Generator: N
Transporter Activity: N
Transfer Facility: N
Recycler Activity: N
Onsite Burner Exemption: N

Onsite Burner Exemption: N
Furnace Exemption: N

Underground Injection Activity: N Receives Waste From Off-site: N

Universal Waste: N

Universal Waste Destination Facility: N Used Oil Universe: NNNNNNN

Federal Universal Waste: N

Active Site Federally Regulated TSDF: -----Active Site Converter TSDF: -----Active Site State Regulated TSDF: ------

| DATABASE | STATUS | DISTANCE | ELEVATION | MAP ID |
|---------------------|--------|--------------|---------------------|--------------|
| RCRA-NON-US | Listed | Subject Site | 7 ft | 334 |
| SITE NAME | | | MAPS | ID |
| BP #79214 | | | <u>1</u> , <u>3</u> | FLR000110908 |
| ADDRESS | | | CITY | ZIP |
| 3253 HOLLYWOOD BLVD | | | HOLLYWOOD | 33021 |



Additional details may be found online using the following link:

http://oaspub.epa.gov/enviro/fii_query_dtl.disp_program_facility?pgm_sys_id_in=FLR000110908&pgm_sys_acrnm_in=RCRAINFO

Source Type: Notification Generator Status Universe: N Generator Status: Non-Generator

NAICS1: ALL OTHER MISCELLANEOUS WASTE MANAGEMENT SERVICES

Active Site Indicator: -----

Owner Name: BP PRODUCTS NORTH AMERICA INC

Operator Name: JACKIE DOUGHERTY

In Handler Universes: N In a Universe: N

Short Term Generator: N
Importer Activity: N
Mixed Waste Generator: N
Transporter Activity: N
Transfer Facility: N
Recycler Activity: N
Onsite Burner Exemption: N
Furnace Exemption: N

Underground Injection Activity: N Receives Waste From Off-site: N

Universal Waste: N

Universal Waste Destination Facility: N

Used Oil Universe: NNNNNNN Federal Universal Waste: N

Active Site Federally Regulated TSDF: -----

Active Site Converter TSDF: -----

| DATABASE | STATUS | DISTANCE | ELEVATION | MAP ID |
|----------------------------|-----------|---------------------|--------------|--------|
| RCRA-NON-US | Listed | Subject Site | 8 ft | 336 |
| | SITE NAME | | | ID |
| METAL TECHNOLOGY GROUP INC | | <u>1</u> , <u>3</u> | FLD982102527 | |
| ADDRESS | | CITY | ZIP | |
| 1821 SW 31ST AVE | | HALLANDALE | 33009 | |



Additional details may be found online using the following link:

http://oaspub.epa.gov/enviro/fii_query_dtl.disp_program_facility?pgm_sys_id_in=FLD982102527&pgm_sys_acrnm_in=RCRAINFO

Source Type: Implementer Generator Status Universe: N Generator Status: Non-Generator

Active Site Indicator: -----

Owner Name: WILLIAM MATTHEWS

In Handler Universes: N
In a Universe: N
Short Term Generator: N

Importer Activity: N Mixed Waste Generator: N Transporter Activity: N Transfer Facility: N Recycler Activity: N

Onsite Burner Exemption: N
Furnace Exemption: N

Underground Injection Activity: N Receives Waste From Off-site: N

Universal Waste: N

Universal Waste Destination Facility: N

Used Oil Universe: NNNNNNN Federal Universal Waste: N

Active Site Federally Regulated TSDF: -----Active Site Converter TSDF: -----

Active Site State Regulated TSDF: ------

| DATABASE | STATUS | DISTANCE | ELEVATION | MAP ID |
|-----------------------------|--------|--------------|---------------------|--------------|
| RCRA-NON-US | Listed | Subject Site | 4 ft | 340 |
| SITE NAME | | | MAPS | ID |
| AMOCO SERVICE STATION #497 | | | <u>1</u> , <u>3</u> | FLD984211102 |
| ADDRESS | | | CITY | ZIP |
| 990 W HALLANDALE BEACH BLVD | | | HALLANDALE BEACH | 33009 |



Additional details may be found online using the following link:

http://oaspub.epa.gov/enviro/fii_query_dtl.disp_program_facility?pgm_sys_id_in=FLD984211102&pgm_sys_acrnm_in=RCRAINFO

Source Type: Notification Generator Status Universe: N Generator Status: Non-Generator

NAICS1: ALL OTHER MISCELLANEOUS WASTE MANAGEMENT SERVICES

Active Site Indicator: -----

Owner Name: IGNACIO URBIETA Operator Name: JACKIE DOUGHERTY

In Handler Universes: N
In a Universe: N

Short Term Generator: N Importer Activity: N

Mixed Waste Generator: N Transporter Activity: N Transfer Facility: N Recycler Activity: N Onsite Burner Exemption: N

Furnace Exemption: N Underground Injection Activity: N Receives Waste From Off-site: N

Universal Waste: N

Universal Waste Destination Facility: N

Used Oil Universe: NNNNNNN Federal Universal Waste: N

Active Site Federally Regulated TSDF: -----

Active Site Converter TSDF: -----

| DATABASE | STATUS | DISTANCE | ELEVATION | MAP ID |
|---------------------------|--------|---------------------|--------------|--------|
| RCRA-NON-US | Listed | Subject Site | 5 ft | 339 |
| SITE NAME | | | MAPS | ID |
| FINELINE MARINE INTERIORS | | <u>1</u> , <u>3</u> | FLD984245654 | |
| ADDRESS | | CITY | ZIP | |
| 2530 SW 30TH AVE | | HALLANDALE | 33009 | |



Additional details may be found online using the following link:

http://oaspub.epa.gov/enviro/fii_query_dtl.disp_program_facility?pgm_sys_id_in=FLD984245654&pgm_sys_acrnm_in=RCRAINFO

Source Type: Implementer Generator Status Universe: N Generator Status: Non-Generator

NAICS1: OTHER PERSONAL AND HOUSEHOLD GOODS REPAIR AND MAINTENANCE

Active Site Indicator: ----Owner Name: ABNER STOKES
In Handler Universes: N

In a Universe: N

Short Term Generator: N Importer Activity: N Mixed Waste Generator: N Transporter Activity: N Transfer Facility: N Recycler Activity: N Onsite Burner Exemption: N Furnace Exemption: N

Underground Injection Activity: N Receives Waste From Off-site: N

Universal Waste: N

Universal Waste Destination Facility: N

Used Oil Universe: NNNNNNN Federal Universal Waste: N

Active Site Federally Regulated TSDF: -----

Active Site Converter TSDF: ----Active Site State Regulated TSDF: ------

| DATABASE | STATUS | DISTANCE | ELEVATION | MAP ID |
|----------------|--------|--------------|---------------------|--------------|
| RCRA-NON-US | Listed | Subject Site | 5 ft | 335 |
| SITE NAME | | | MAPS | ID |
| PRINT SHOP | | | <u>1</u> , <u>3</u> | FLD982146227 |
| ADDRESS | | | CITY | ZIP |
| 302 ANSIN BLVD | | | HALLANDALE BEACH | 33009 |



Additional details may be found online using the following link:

http://oaspub.epa.gov/enviro/fii_query_dtl.disp_program_facility?pgm_sys_id_in=FLD982146227&pgm_sys_acrnm_in=RCRAINFO

Source Type: Implementer Generator Status Universe: N Generator Status: Non-Generator Active Site Indicator: -----

Owner Name: TASHA WEIGER In Handler Universes: N

In a Universe: N

Short Term Generator: N Importer Activity: N Mixed Waste Generator: N Transporter Activity: N Transfer Facility: N Recycler Activity: N Onsite Burner Exemption: N

Furnace Exemption: N Underground Injection Activity: N Receives Waste From Off-site: N

Universal Waste: N

Universal Waste Destination Facility: N

Used Oil Universe: NNNNNNN Federal Universal Waste: N

Active Site Federally Regulated TSDF: -----

Active Site Converter TSDF: -----

Active Site State Regulated TSDF: ------

| DATABASE | STATUS | DISTANCE | ELEVATION | MAP ID |
|----------------------|--------|--------------|---------------------|--------------|
| RCRA-NON-US | Listed | Subject Site | 10 ft | 330 |
| SITE NAME | | | MAPS | ID |
| SHELL SERVICE CENTER | | | <u>1</u> , <u>3</u> | FLR000041939 |
| ADDRESS | | | CITY | ZIP |
| 2635 HOLLYWOOD BLVD | | HOLLYWOOD | 33020 | |



Additional details may be found online using the following link:

http://oaspub.epa.gov/enviro/fii_query_dtl.disp_program_facility?pgm_sys_id_in=FLR000041939&pgm_sys_acrnm_in=RCRAINFO

Source Type: Notification Generator Status Universe: N Generator Status: Non-Generator

NAICS1: ALL OTHER MISCELLANEOUS WASTE MANAGEMENT SERVICES

Active Site Indicator: -----

Owner Name: SHELL OIL PRODUCTS CO

Operator Name: DAVID ZABCIK

In Handler Universes: N

In a Universe: N

Short Term Generator: N Importer Activity: N Mixed Waste Generator: N Transporter Activity: N Transfer Facility: N Recycler Activity: N Onsite Burner Exemption: N Furnace Exemption: N

Underground Injection Activity: N Receives Waste From Off-site: N

Universal Waste: N

Universal Waste Destination Facility: N

Used Oil Universe: NNNNNNN Federal Universal Waste: N

Active Site Federally Regulated TSDF: -----

Active Site Converter TSDF: -----

| DATABASE | STATUS | DISTANCE | ELEVATION | MAP ID |
|-------------------------|--------|--------------|---------------------|--------------|
| RCRA-NON-US | Listed | Subject Site | 6 ft | 338 |
| SITE NAME | | | MAPS | ID |
| HOLLYWOOD MALL CLEANERS | | | <u>1</u> , <u>3</u> | FLD094063179 |
| ADDRESS | | CITY | ZIP | |
| 448 HOLLYWOOD MALL | | | HOLLYWOOD | 33021 |



Additional details may be found online using the following link:

http://oaspub.epa.gov/enviro/fii_query_dtl.disp_program_facility?pgm_sys_id_in=FLD094063179&pgm_sys_acrnm_in=RCRAINFO

Source Type: Implementer Generator Status Universe: N Generator Status: Non-Generator

Active Site Indicator: -----

Owner Name: HARRY SOSNOWICZ

In Handler Universes: N
In a Universe: N
Short Term Generator: N

Importer Activity: N Mixed Waste Generator: N Transporter Activity: N Transfer Facility: N Recycler Activity: N

Onsite Burner Exemption: N
Furnace Exemption: N

Underground Injection Activity: N Receives Waste From Off-site: N

Universal Waste: N

Universal Waste Destination Facility: N

Used Oil Universe: NNNNNNN Federal Universal Waste: N

Active Site Federally Regulated TSDF: -----

Active Site Converter TSDF: ----Active Site State Regulated TSDF: ------

| DATABASE | STATUS | DISTANCE | ELEVATION | MAP ID |
|------------------------------------|-----------|--------------|---------------------|--------------|
| RCRA-NON-US | Listed | Subject Site | 8 ft | 328 |
| | SITE NAME | | | ID |
| KANDYLAND KUSTOM PAINT & BODY SHOP | | | <u>1</u> , <u>3</u> | FLD981758394 |
| ADDRESS | | | CITY | ZIP |
| 1805 SW 31ST AVE | | | HALLANDALE | 33009 |



Additional details may be found online using the following link:

http://oaspub.epa.gov/enviro/fii_query_dtl.disp_program_facility?pgm_sys_id_in=FLD981758394&pgm_sys_acrnm_in=RCRAINFO

Source Type: Implementer Generator Status Universe: N Generator Status: Non-Generator

Active Site Indicator: ---Owner Name: MILLER RICH
In Handler Universes: N

In a Universe: N Short Term Generator: N

Importer Activity: N
Mixed Waste Generator: N
Transporter Activity: N
Transfer Facility: N
Recycler Activity: N
Onsite Burner Exemption: N

Onsite Burner Exemption: N
Furnace Exemption: N
Underground Injection Activity

Underground Injection Activity: N Receives Waste From Off-site: N

Universal Waste: N

Universal Waste Destination Facility: N

Used Oil Universe: NNNNNNN Federal Universal Waste: N

Active Site Converter TSDF:

Active Site Converter TSDF: ----Active Site State Regulated TSDF: ------

| DATABASE | STATUS | DISTANCE | ELEVATION | MAP ID |
|---------------------|--------|--------------|---------------------|--------------|
| RCRA-NON-US | Listed | Subject Site | 8 ft | 329 |
| SITE NAME | | | MAPS | ID |
| SHELL OIL CO | | | <u>1</u> , <u>3</u> | FLD984184648 |
| ADDRESS | | | CITY | ZIP |
| 2800 HOLLYWOOD BLVD | | HOLLYWOOD | 33020 | |



Additional details may be found online using the following link:

http://oaspub.epa.gov/enviro/fii_query_dtl.disp_program_facility?pgm_sys_id_in=FLD984184648&pgm_sys_acrnm_in=RCRAINFO

Source Type: Notification Generator Status Universe: N Generator Status: Non-Generator

NAICS1: ALL OTHER MISCELLANEOUS WASTE MANAGEMENT SERVICES

Active Site Indicator: ---Owner Name: JAMES IATOUT
Operator Name: DAVID ZABCIK

In Handler Universes: N

In a Universe: N

Short Term Generator: N
Importer Activity: N
Mixed Waste Generator: N
Transporter Activity: N
Transfer Facility: N
Recycler Activity: N
Onsite Burner Exemption: N
Furnace Exemption: N

Underground Injection Activity: N Receives Waste From Off-site: N

Universal Waste: N

Universal Waste Destination Facility: N

Used Oil Universe: NNNNNNN Federal Universal Waste: N

Active Site Federally Regulated TSDF: -----

Active Site Converter TSDF: -----

| DATABASE | STATUS | DISTANCE | ELEVATION | MAP ID |
|------------------------------|--------|---------------------|--------------|--------|
| RCRA-NON-US | Listed | Subject Site | 6 ft | 327 |
| SITE NAME | | | MAPS | ID |
| WENDY'S HALLANDALE | | <u>1</u> , <u>3</u> | FLD000654863 | |
| ADDRESS | | CITY | ZIP | |
| 1091 W HALLANDALE BEACH BLVD | | HALLANDALE | 33009 | |



Additional details may be found online using the following link:

http://oaspub.epa.gov/enviro/fii_query_dtl.disp_program_facility?pgm_sys_id_in=FLD000654863&pgm_sys_acrnm_in=RCRAINFO

Source Type: Implementer Generator Status Universe: N Generator Status: Non-Generator

NAICS1: FOOD SERVICE CONTRACTORS

Active Site Indicator: -----

Owner Name: DIANNE ROBINSON

In Handler Universes: N
In a Universe: N

Short Term Generator: N Importer Activity: N Mixed Waste Generator: N Transporter Activity: N Transfer Facility: N Recycler Activity: N Onsite Burner Exemption: N

Furnace Exemption: N Underground Injection Activity: N Receives Waste From Off-site: N

Universal Waste: N

Universal Waste Destination Facility: N

Used Oil Universe: NNNNNNN Federal Universal Waste: N

Active Site Federally Regulated TSDF: -----

Active Site Converter TSDF: ----Active Site State Regulated TSDF: ------

| DATABASE | STATUS | DISTANCE | ELEVATION | MAP ID |
|------------------|--------|--------------|---------------------|--------------|
| RCRA-NON-US | Listed | Subject Site | 10 ft | 333 |
| SITE NAME | | | MAPS | ID |
| JAGUAR MARINE | | | <u>1</u> , <u>3</u> | FLD982080731 |
| ADDRESS | | | CITY | ZIP |
| 1798 SW 31ST AVE | | | HALLANDALE | 33009 |



Additional details may be found online using the following link:

http://oaspub.epa.gov/enviro/fii_query_dtl.disp_program_facility?pgm_sys_id_in=FLD982080731&pgm_sys_acrnm_in=RCRAINFO

Source Type: Implementer Generator Status Universe: N Generator Status: Non-Generator Active Site Indicator: ----

Active Site Indicator: ---Owner Name: BRUCE SCHELL
In Handler Universes: N

Short Term Generator: N Importer Activity: N Mixed Waste Generator: N Transporter Activity: N

In a Universe: N

Transfer Facility: N
Recycler Activity: N
Onsite Burner Exemption: N
Furnace Exemption: N

Underground Injection Activity: N Receives Waste From Off-site: N

Universal Waste: N

Universal Waste Destination Facility: N Used Oil Universe: NNNNNNN

Federal Universal Waste: N

Active Site Federally Regulated TSDF: -----Active Site Converter TSDF: -----

Active Site State Regulated TSDF: ------

| DATABASE | STATUS | DISTANCE | ELEVATION | MAP ID |
|------------------------|--------|---------------------|--------------|--------|
| RCRA-SQG-US | Listed | Subject Site | 8 ft | 341 |
| SITE NAME | | | MAPS | ID |
| HOLLYWOOD WOODWORK INC | | <u>1</u> , <u>3</u> | FLD982093874 | |
| ADDRESS | | CITY | ZIP | |
| 1551 S 30TH AVE | | HOLLYWOOD | 330205698 | |



Additional details may be found online using the following link:

http://oaspub.epa.gov/enviro/fii_query_dtl.disp_program_facility?pgm_sys_id_in=FLD982093874&pgm_sys_acrnm_in=RCRAINFO

Source Type: Notification Generator Status Universe: SQG

Generator Status: Small Quantity Generator

Active Site Indicator: H----

Owner Name: GILES DESMARAIS

In Handler Universes: Y
In a Universe: Y
Short Term Generator: N

Importer Activity: N Mixed Waste Generator: N Transporter Activity: N Transfer Facility: N Recycler Activity: N

Onsite Burner Exemption: N
Furnace Exemption: N

Underground Injection Activity: N Receives Waste From Off-site: N

Universal Waste: N

Universal Waste Destination Facility: N

Used Oil Universe: NNNNNNN Federal Universal Waste: N

Active Site Federally Regulated TSDF: -----

Active Site Converter TSDF: ----Active Site State Regulated TSDF: ------

| DATABASE | STATUS | DISTANCE | ELEVATION | MAP ID |
|------------------|--------|--------------|---------------------|--------|
| SWF-FL | Listed | Subject Site | 5 ft | 343 |
| SITE NAME | | | MAPS | ID |
| KING TIRES INC | | | <u>1</u> , <u>3</u> | 96730 |
| ADDRESS | | | CITY | ZIP |
| 3120 PEMBROKE RD | | HALLENDALE | 33009 | |



URL:

DETAILS

Solid Waste Facilities URL Links

 $Test \ Site \ Inventory \ Report \ URL: \ https://fldeploc.dep.state.fl.us/www_wacs/Reports/SW_Testsite_Inventory_Options.asp?txtFacility=96730$

Test Site Result URL: https://fldeploc.dep.state.fl.us/www_wacs/Reports/SW_Facility_Testsite_Results_Date.asp?txtFacility=96730

Regulatory Comparison Report

https://fldeploc.dep.state.fl.us/www_wacs/Reports/SW_Facility_Testsite_Results_Analysis_Compliance_Main_2.asp?facilityid=96730

Facility Activities URL: https://fldeploc.dep.state.fl.us/www_wacs/Reports/SW_Facility_Activity.asp?wacsid=96730

GIS Map URL: http://ca.dep.state.fl.us/mapdirect/?focus=solidwaste&zoom=query&querytype=swacs&queryvalues=96730 Documents in OCULUS URL: https://fldeploc.dep.state.fl.us/WWW_WACS/REPORTS/SW_Facility_Docs.asp?wacsid=96730 PA Permits URL: https://fldeploc.dep.state.fl.us/www_wacs/Reports/SW_Facility_PA_Permit_Inventory.asp?facilityid=96730

Search URL: http://depedms.dep.state.fl.us/Oculus/servlet/login

Search URL Instructions: Go to URL, Click on Public Log in, Search by Solid Waste and Enter ID for Facility.

Solid Waste Facilities Information

County: BROWARD
District: SED
Facility ID: 96730
Section: Not Reported
Township: Not Reported
Range: Not Reported

Responsible Authority Name: Not Reported Responsible Authority Address: Not Reported Responsible Authority City: Not Reported Responsible Authority State: Not Reported Responsible Authority Zip: Not Reported Responsible Authority Phone Number: Responsible Authority Email Address: Site Supervisor Name: Not Reported

| DATABASE | STATUS | DISTANCE | ELEVATION | MAP ID |
|-----------------|--------------------------|--------------|------------------|--------|
| SWF-FL | Closed, No Gw Monitoring | Subject Site | 4 ft | 342 |
| SITE NAME | | | MAPS | ID |
| ANSIN BLVD DUMP | | | <u>1, 3</u> | 53352 |
| ADDRESS | | | CITY | ZIP |
| 310 ANSIN BLVD | | | HALLANDALE BEACH | 33009 |



URL:

DETAILS

Solid Waste Facilities URL Links

Test Site Inventory Report URL: https://fldeploc.dep.state.fl.us/www_wacs/Reports/SW_Testsite_Inventory_Options.asp?txtFacility=53352

Test Site Result URL: https://fldeploc.dep.state.fl.us/www wacs/Reports/SW Facility Testsite Results Date.asp?txtFacility=53352

Comparison Report

https://fldeploc.dep.state.fl.us/www_wacs/Reports/SW_Facility_Testsite_Results_Analysis_Compliance_Main_2.asp?facilityid=53352 Facility Activities URL: https://fldeploc.dep.state.fl.us/www_wacs/Reports/SW_Facility_Activity.asp?wacsid=53352

GIS Map URL: http://ca.dep.state.fl.us/mapdirect/?focus=solidwaste&zoom=query&querytype=swacs&queryvalues=53352

Documents in OCULUS URL: https://fldeploc.dep.state.fl.us/WWW WACS/REPORTS/SW Facility Docs.asp?wacsid=53352

PA Permits URL: https://fldeploc.dep.state.fl.us/www_wacs/Reports/SW_Facility_PA_Permit_Inventory.asp?facilityid=53352

Search URL: http://depedms.dep.state.fl.us/Oculus/servlet/login

Search URL Instructions: Go to URL, Click on Public Log in, Search by Solid Waste and Enter ID for Facility.

Solid Waste Facilities Information

County: BROWARD

District: SED Facility ID: 53352 Section: 21

Township: 51S Range: 42E

Responsible Authority Name: HALLANDALE CITY PUBLIC WORKS?

Responsible Authority Address: 308 S DIXIE HWY

Responsible Authority City: HALLANDALE

Responsible Authority State: FL Responsible Authority Zip: 33009

Responsible Authority Phone Number: 9544583251

Responsible Authority Email Address: Site Supervisor Name: Not Reported

| DATABASE | STATUS | DISTANCE | ELEVATION | MAP ID |
|------------------|--------|--------------|---------------------|---------|
| UST2-FL | Listed | Subject Site | 7 ft | 354 |
| SITE NAME | | | MAPS | ID |
| GIANT #177 | | | <u>1</u> , <u>3</u> | 9803165 |
| ADDRESS | | | CITY | ZIP |
| 3250 PEMBROKE RD | | | PEMBROKE PARK | 33009 |



Facility Information

URL: http://www.dep.state.fl.us/waste/categories/tanks/pages/first_inst.htm URL Instructions: Go to URL, Open First Portal, and Search in Cover Page Report.

Facility ID: 9803165 County: BROWARD

Facility Type: Retail Station (A) DEP Contractor Owned: PND Facility Status: OPEN

Facility Determination: Double Wall (DW)

Total Number of Tanks: 3

Total Number of Single Walled Tanks: 0
Total Number of Double Walled Tanks: 3
Total Number of Aboveground Storage Tanks: 0
Number of AST Single Walled Tanks: 0
Number of AST Double Walled Tanks: 0
Total Number of Underground Storage Tanks: 3
Number of UST Single Walled Tanks: 0

Number of UST Double Walled Tanks: 3

Additional Tank Information Tank location: Underground

Alias: 1 Gallons: 10000

Content: Unleaded Gas (B)
Install Date: 12/01/2000
Tank Status: In Service (U)
More Details Link

| DATABASE | STATUS | DISTANCE | ELEVATION | MAP ID |
|-------------------------|--------|---------------------|-----------|--------|
| UST2-FL | Listed | Subject Site | 7 ft | 356 |
| SITE NAME | | | MAPS | ID |
| MARATHON-HOLLYWOOD #590 | | <u>1</u> , <u>3</u> | 9804639 | |
| ADDRESS | | | CITY | ZIP |
| 3253 HOLLYWOOD BLVD | | HOLLYWOOD | 33021 | |



Facility Information

URL: http://www.dep.state.fl.us/waste/categories/tanks/pages/first_inst.htm URL Instructions: Go to URL, Open First Portal, and Search in Cover Page Report.

Facility ID: 9804639 County: BROWARD

Facility Type: Retail Station (A) DEP Contractor Owned: CTY Facility Status: OPEN

Facility Determination: Double Wall (DW)

Total Number of Tanks: 4

Total Number of Single Walled Tanks: 0
Total Number of Double Walled Tanks: 4
Total Number of Aboveground Storage Tanks: 0
Number of AST Single Walled Tanks: 0
Number of AST Double Walled Tanks: 0
Total Number of Underground Storage Tanks: 4
Number of UST Single Walled Tanks: 0
Number of UST Double Walled Tanks: 4

Additional Tank Information Tank location: Underground

Alias: 1 Gallons: 10000

Content: Unleaded Gas (B)
Install Date: 03/01/2002
Tank Status: In Service (U)
More Details Link

| DATABASE | STATUS | DISTANCE | ELEVATION | MAP ID |
|----------------------------|--------|--------------|---------------------|---------|
| UST2-FL | Listed | Subject Site | 8 ft | 347 |
| SITE NAME | | | MAPS | ID |
| PACIFIC COAST SERVICES LLC | | | <u>1</u> , <u>3</u> | 9800048 |
| ADDRESS | | | CITY | ZIP |
| 3151 HALLANDALE BEACH BLVD | | | HALLANDALE | 33009 |



Facility Information

URL: http://www.dep.state.fl.us/waste/categories/tanks/pages/first_inst.htm URL Instructions: Go to URL, Open First Portal, and Search in Cover Page Report.

Facility ID: 9800048 County: BROWARD

Facility Type: Retail Station (A) DEP Contractor Owned: PND Facility Status: OPEN

Facility Determination: Double Wall (DW)

Total Number of Tanks: 3

Total Number of Single Walled Tanks: 0
Total Number of Double Walled Tanks: 3
Total Number of Aboveground Storage Tanks: 0
Number of AST Single Walled Tanks: 0
Number of AST Double Walled Tanks: 0
Total Number of Underground Storage Tanks: 3
Number of UST Single Walled Tanks: 0
Number of UST Double Walled Tanks: 3

Additional Tank Information Tank location: Underground

Alias: 1 Gallons: 10000

Content: Unleaded Gas (B)
Install Date: 09/01/1997
Tank Status: In Service (U)
More Details Link

| DATABASE | STATUS | DISTANCE | ELEVATION | MAP ID |
|------------------------------|--------|--------------|---------------------|---------|
| UST2-FL | Listed | Subject Site | 6 ft | 345 |
| SITE NAME | | | MAPS | ID |
| RACETRAC #491 | | | <u>1</u> , <u>3</u> | 9602003 |
| ADDRESS | | | CITY | ZIP |
| 3031 W HALLANDALE BEACH BLVD | | | PEMBROKE PARK | 33309 |



Facility Information

URL: http://www.dep.state.fl.us/waste/categories/tanks/pages/first_inst.htm URL Instructions: Go to URL, Open First Portal, and Search in Cover Page Report.

Facility ID: 9602003 County: BROWARD

Facility Type: Retail Station (A) DEP Contractor Owned: CTY Facility Status: OPEN

Facility Determination: Double Wall (DW)

Total Number of Tanks: 3

Total Number of Single Walled Tanks: 0
Total Number of Double Walled Tanks: 3
Total Number of Aboveground Storage Tanks: 0
Number of AST Single Walled Tanks: 0
Number of AST Double Walled Tanks: 0
Total Number of Undergro

Number of UST Double Walled Tanks: 3

Additional Tank Information

Tank location: Underground

Alias: 1 Gallons: 12000

Content: Unleaded Gas (B)
Install Date: 05/01/1995
Tank Status: In Service (U)
More Details Link

| DATABASE | STATUS | DISTANCE | ELEVATION | MAP ID |
|----------------------------|--------|--------------|---------------------|---------|
| UST2-FL | Listed | Subject Site | 6 ft | 346 |
| SITE NAME | | | MAPS | ID |
| FIVE BROTHERS LLC | | | <u>1</u> , <u>3</u> | 8502695 |
| ADDRESS | | | CITY | ZIP |
| 1080 W HALLANDALE BCH BLVD | | | HALLANDALE | 33009 |



Facility Information

URL: http://www.dep.state.fl.us/waste/categories/tanks/pages/first_inst.htm URL Instructions: Go to URL, Open First Portal, and Search in Cover Page Report.

Facility ID: 8502695 County: BROWARD

Facility Type: Retail Station (A) DEP Contractor Owned: PND Facility Status: OPEN

Facility Determination: Double Wall (DW)

Total Number of Tanks: 3

Total Number of Single Walled Tanks: 0
Total Number of Double Walled Tanks: 3
Total Number of Aboveground Storage Tanks: 0
Number of AST Single Walled Tanks: 0
Number of AST Double Walled Tanks: 0
Total Number of Underground Storage Tanks: 3
Number of UST Single Walled Tanks: 0
Number of UST Double Walled Tanks: 3

Additional Tank Information Tank location: Underground

Alias: 7 Gallons: 12000

Content: Unleaded Gas (B)
Install Date: 04/01/1999
Tank Status: In Service (U)
More Details Link

| DATABASE | STATUS | DISTANCE | ELEVATION | MAP ID |
|--------------------------------|--------|--------------|---------------------|---------|
| UST2-FL | Listed | Subject Site | 8 ft | 344 |
| SITE NAME | | | MAPS | ID |
| SHELL-FIRST COAST ENERGY #3829 | | | <u>1</u> , <u>3</u> | 8502526 |
| ADDRESS | | | CITY | ZIP |
| 2800 HOLLYWOOD BLVD | | | HOLLYWOOD | 33020 |



Facility Information

URL: http://www.dep.state.fl.us/waste/categories/tanks/pages/first_inst.htm URL Instructions: Go to URL, Open First Portal, and Search in Cover Page Report.

Facility ID: 8502526 County: BROWARD

Facility Type: Retail Station (A) DEP Contractor Owned: PND Facility Status: OPEN

Facility Determination: Double Wall (DW)

Total Number of Tanks: 3

Total Number of Single Walled Tanks: 0
Total Number of Double Walled Tanks: 3
Total Number of Aboveground Storage Tanks: 0
Number of AST Single Walled Tanks: 0
Number of AST Double Walled Tanks: 0
Total Number of Undergro

Number of UST Double Walled Tanks: 3

Additional Tank Information
Tank location: Underground

Alias: 5 Gallons: 10000

Content: Unleaded Gas (B)
Install Date: 06/01/1998
Tank Status: In Service (U)
More Details Link

| DATABASE | STATUS | DISTANCE | ELEVATION | MAP ID |
|------------------------------|--------|--------------|---------------------|---------|
| UST2-FL | Listed | Subject Site | 8 ft | 355 |
| SITE NAME | | | MAPS | ID |
| SUNOCO #0613-9968 | | | <u>1</u> , <u>3</u> | 8501699 |
| ADDRESS | | | CITY | ZIP |
| 3180 W HALLANDALE BEACH BLVD | | | HALLANDALE | 33009 |



Facility Information

URL: http://www.dep.state.fl.us/waste/categories/tanks/pages/first_inst.htm URL Instructions: Go to URL, Open First Portal, and Search in Cover Page Report.

Facility ID: 8501699 County: BROWARD

Facility Type: Retail Station (A) DEP Contractor Owned: CTY Facility Status: OPEN

Facility Determination: Double Wall (DW)

Total Number of Tanks: 2

Total Number of Single Walled Tanks: 0
Total Number of Double Walled Tanks: 2
Total Number of Aboveground Storage Tanks: 0
Number of AST Single Walled Tanks: 0
Number of AST Double Walled Tanks: 0
Total Number of Undergro

Number of UST Double Walled Tanks: 2

Additional Tank Information Tank location: Underground

Alias: 11T Gallons: 12000

Content: Unleaded Gas (B)
Install Date: 06/01/2010
Tank Status: In Service (U)
More Details Link

| DATABASE | STATUS | DISTANCE | ELEVATION | MAP ID |
|--------------------------------|--------|--------------|---------------------|---------|
| UST2-FL | Listed | Subject Site | 9 ft | 353 |
| SITE NAME | | | MAPS | ID |
| SHELL-FIRST COAST ENERGY #3828 | | | <u>1</u> , <u>3</u> | 8502153 |
| ADDRESS | | | CITY | ZIP |
| 2801 PEMBROKE RD | | | HOLLYWOOD | 33020 |



Facility Information

URL: http://www.dep.state.fl.us/waste/categories/tanks/pages/first_inst.htm URL Instructions: Go to URL, Open First Portal, and Search in Cover Page Report.

Facility ID: 8502153 County: BROWARD

Facility Type: Retail Station (A) DEP Contractor Owned: CTY Facility Status: OPEN

Facility Determination: Double Wall (DW)

Total Number of Tanks: 2

Total Number of Single Walled Tanks: 0
Total Number of Double Walled Tanks: 2
Total Number of Aboveground Storage Tanks: 0
Number of AST Single Walled Tanks: 0
Number of AST Double Walled Tanks: 0
Total Number of Undergro

Number of UST Double Walled Tanks: 2

Additional Tank Information Tank location: Underground

Alias: 5 Gallons: 12000

Content: Unleaded Gas (B)
Install Date: 08/01/1998
Tank Status: In Service (U)
More Details Link

| DATABASE | STATUS | DISTANCE | ELEVATION | MAP ID |
|--------------------------------|--------|--------------|---------------------|---------|
| UST2-FL | Listed | Subject Site | 10 ft | 352 |
| SITE NAME | | | MAPS | ID |
| SHELL-FIRST COAST ENERGY #3826 | | | <u>1</u> , <u>3</u> | 8501736 |
| ADDRESS | | | CITY | ZIP |
| 2635 HOLLYWOOD BLVD | | | HOLLYWOOD | 33020 |



Facility Information

URL: http://www.dep.state.fl.us/waste/categories/tanks/pages/first_inst.htm URL Instructions: Go to URL, Open First Portal, and Search in Cover Page Report.

Facility ID: 8501736 County: BROWARD

Facility Type: Retail Station (A) DEP Contractor Owned: PND Facility Status: OPEN

Facility Determination: Double Wall (DW)

Total Number of Tanks: 3

Total Number of Single Walled Tanks: 0
Total Number of Double Walled Tanks: 3
Total Number of Aboveground Storage Tanks: 0
Number of AST Single Walled Tanks: 0
Number of AST Double Walled Tanks: 0
Total Number of Underground Storage Tanks: 3
Number of UST Single Walled Tanks: 0
Number of UST Double Walled Tanks: 3

Additional Tank Information Tank location: Underground

Alias: 6 Gallons: 12000

Content: Unleaded Gas (B)
Install Date: 12/01/1997
Tank Status: In Service (U)
More Details Link

| DATABASE | STATUS | DISTANCE | ELEVATION | MAP ID |
|-----------------------------|--------|--------------|---------------------|---------|
| UST2-FL | Listed | Subject Site | 6 ft | 350 |
| SITE NAME | | | MAPS | ID |
| HALLANDALE BEACH U-GAS | | | <u>1</u> , <u>3</u> | 8502072 |
| ADDRESS | | | CITY | ZIP |
| 999 W HALLANDALE BEACH BLVD | | | HALLANDALE | 33009 |



Facility Information

URL: http://www.dep.state.fl.us/waste/categories/tanks/pages/first_inst.htm URL Instructions: Go to URL, Open First Portal, and Search in Cover Page Report.

Facility ID: 8502072 County: BROWARD

Facility Type: Retail Station (A) DEP Contractor Owned: PND Facility Status: OPEN

Facility Determination: Double Wall (DW)

Total Number of Tanks: 3

Total Number of Single Walled Tanks: 0
Total Number of Double Walled Tanks: 3
Total Number of Aboveground Storage Tanks: 0
Number of AST Single Walled Tanks: 0
Number of AST Double Walled Tanks: 0
Total Number of Undergro

Number of UST Single Walled Tanks: 0 Number of UST Double Walled Tanks: 3

Additional Tank Information Tank location: Underground

Alias: 1 Gallons: 10000

Content: Unleaded Gas (B)
Install Date: 05/01/1984
Tank Status: In Service (U)
More Details Link

| DATABASE | STATUS | DISTANCE | ELEVATION | MAP ID |
|--------------------------------|--------|--------------|---------------------|---------|
| UST2-FL | Listed | Subject Site | 6 ft | 349 |
| SITE NAME | | | MAPS | ID |
| SHELL-FIRST COAST ENERGY #3824 | | | <u>1</u> , <u>3</u> | 8502076 |
| ADDRESS | | | CITY | ZIP |
| 800 W HALLANDALE BEACH BLVD | | | HALLANDALE | 33009 |



Facility Information

URL: http://www.dep.state.fl.us/waste/categories/tanks/pages/first_inst.htm URL Instructions: Go to URL, Open First Portal, and Search in Cover Page Report.

Facility ID: 8502076 County: BROWARD

Facility Type: Retail Station (A) DEP Contractor Owned: CTY Facility Status: OPEN

Facility Determination: Double Wall (DW)

Total Number of Tanks: 3

Total Number of Single Walled Tanks: 0
Total Number of Double Walled Tanks: 3
Total Number of Aboveground Storage Tanks: 0
Number of AST Single Walled Tanks: 0
Number of AST Double Walled Tanks: 0
Total Number of Underground Storage Tanks: 3
Number of UST Single Walled Tanks: 0
Number of UST Double Walled Tanks: 3

Additional Tank Information Tank location: Underground

Alias: 5 Gallons: 12000

Content: Unleaded Gas (B)
Install Date: 04/01/1998
Tank Status: In Service (U)
More Details Link

| DATABASE | STATUS | DISTANCE | ELEVATION | MAP ID |
|-----------------|--------|--------------|---------------------|---------|
| UST2-FL | Listed | Subject Site | 5 ft | 348 |
| SITE NAME | | | MAPS | ID |
| SUNSHINE #30030 | | | <u>1</u> , <u>3</u> | 8502723 |
| ADDRESS | | | CITY | ZIP |
| 3000 JOHNSON ST | | | HOLLYWOOD | 33021 |



Facility Information

URL: http://www.dep.state.fl.us/waste/categories/tanks/pages/first_inst.htm URL Instructions: Go to URL, Open First Portal, and Search in Cover Page Report.

Facility ID: 8502723 County: BROWARD

Facility Type: Retail Station (A) DEP Contractor Owned: PND Facility Status: OPEN

Facility Determination: Double Wall (DW)

Total Number of Tanks: 2

Total Number of Single Walled Tanks: 0
Total Number of Double Walled Tanks: 2
Total Number of Aboveground Storage Tanks: 0
Number of AST Single Walled Tanks: 0
Number of AST Double Walled Tanks: 0
Total Number of Underground Storage Tanks: 2
Number of UST Single Walled Tanks: 0
Number of UST Double Walled Tanks: 2

Additional Tank Information Tank location: Underground

Alias: 1R1 Gallons: 10000

Content: Unleaded Gas (B)
Install Date: 08/01/1990
Tank Status: In Service (U)
More Details Link

| DATABASE | STATUS | DISTANCE | ELEVATION | MAP ID |
|------------------------------|--------|--------------|---------------------|---------|
| UST2-FL | Listed | Subject Site | 7 ft | 351 |
| SITE NAME | | | MAPS | ID |
| HOLLYWOOD CITY-POLICE GARAGE | | | <u>1</u> , <u>3</u> | 8622418 |
| ADDRESS | | | CITY | ZIP |
| 3250 HOLLYWOOD BLVD | | | HOLLYWOOD | 33021 |



Facility Information

URL: http://www.dep.state.fl.us/waste/categories/tanks/pages/first_inst.htm URL Instructions: Go to URL, Open First Portal, and Search in Cover Page Report.

Facility ID: 8622418 County: BROWARD

Facility Type: Local Government (H)
DEP Contractor Owned: CTY

Facility Status: OPEN

Facility Determination: Double Wall (DW)

Total Number of Tanks: 2

Total Number of Single Walled Tanks: 0
Total Number of Double Walled Tanks: 2
Total Number of Aboveground Storage Tanks: 1
Number of AST Single Walled Tanks: 0
Number of AST Double Walled Tanks: 1
Total Number of Underground Storage Tanks: 1
Number of UST Single Walled Tanks: 0
Number of UST Double Walled Tanks: 1

Additional Tank Information Tank location: Underground

Alias: 4 Gallons: 4000

Content: Generator/Pump Diesel (H)

Install Date: 03/01/1989
Tank Status: In Service (U)
More Details Link

| DATABASE | STATUS | DISTANCE | ELEVATION | MAP ID |
|--------------------|--------|--------------|---------------------|---------|
| UST2-FL | Listed | Subject Site | 10 ft | 357 |
| SITE NAME | | | MAPS | ID |
| ORION PEMBROKE LLC | | | <u>1</u> , <u>3</u> | 9807438 |
| ADDRESS | | | CITY | ZIP |
| 1011 NW 8TH AVE | | | HALLANDALE | 33009 |



Facility Information

URL: http://www.dep.state.fl.us/waste/categories/tanks/pages/first_inst.htm URL Instructions: Go to URL, Open First Portal, and Search in Cover Page Report.

Facility ID: 9807438 County: BROWARD

Facility Type: Retail Station (A) DEP Contractor Owned: CTY Facility Status: OPEN

Facility Determination: Double Wall (DW)

Total Number of Tanks: 3

Total Number of Single Walled Tanks: 0
Total Number of Double Walled Tanks: 3
Total Number of Aboveground Storage Tanks: 0
Number of AST Single Walled Tanks: 0
Number of AST Double Walled Tanks: 0
Total Number of Undergro

Number of UST Double Walled Tanks: 3

Additional Tank Information Tank location: Underground

Alias: 1 Gallons: 12000

Content: Unleaded Gas (B)
Install Date: 06/01/2005
Tank Status: In Service (U)
More Details Link

| DATABASE | STATUS | DISTANCE | ELEVATION | MAP ID |
|-----------------------------|--------|--------------|---------------------|---------|
| UST-FL | Listed | Subject Site | 7 ft | 374 |
| SITE NAME | | | MAPS | ID |
| CHEVRON #47255 | | | <u>1</u> , <u>3</u> | 8502074 |
| ADDRESS | | | CITY | ZIP |
| 750 W HALLANDALE BEACH BLVD | | | HALLANDALE | 33009 |



Facility and Tank

Oculus URL: http://depedms.dep.state.fl.us/Oculus/servlet/login?action=login

URL Instructions: Go to URL, Choose catalog of Storage Tanks, choose Search by Property, under Property, look for Facility-Site ID, enter Facility Id and

Search.

Facility ID: 8502074 COUNTY: 6

Facility Status: CLOSED

Facility Type: A

Type Description: Retail Station

DEP CO: P Score: 50

Score Effective Date: 11/4/1997 Score When Ranked: Not Reported

Operator: KHADARAN R Phone: Not Reported

Name Changed: Not Reported Address Changed: Not Reported

Section: 28 Township: 51S Range: 42E

Primary Related Party ID: 3941 Primary RP Role: ACCOUNT OWNER

RP Begin Date: 5/20/1994

RP Name: CHEVRON PRODUCTS CO

RP Address1: PO BOX 6004

RP Address2: ATTN: PERMIT DESK

RP City: SAN RAMON

RP State: CA

| DATABASE | STATUS | DISTANCE | ELEVATION | MAP ID |
|----------------------------------|--------|--------------|---------------|---------|
| UST-FL | Listed | Subject Site | 7 ft | 359 |
| SITE NAME | | | MAPS | ID |
| CHEVRON | | | <u>1, 3</u> | 9101088 |
| ADDRESS | | | CITY | ZIP |
| HALLANDALE BCH BLVD & NW 31ST AV | | | PEMBROKE PARK | 33009 |



Facility and Tank

Oculus URL: http://depedms.dep.state.fl.us/Oculus/servlet/login?action=login

URL Instructions: Go to URL, Choose catalog of Storage Tanks, choose Search by Property, under Property, look for Facility-Site ID, enter Facility Id and

Search.

Facility ID: 9101088

COUNTY: 6

Facility Status: CLOSED

Facility Type: C

Type Description: Fuel user/Non-retail

DEP CO: P Score: 37

Score Effective Date: 11/4/1997 Score When Ranked: Not Reported

Operator: CAPITAL BANK Phone: (305)525-3111 Name Changed: Not Reported Address Changed: Not Reported

Section: 29 Township: 51S Range: 42E

Primary Related Party ID: 3329 Primary RP Role: ACCOUNT OWNER

RP Begin Date: 3/25/1991

RP Name: CAPITAL BANK-PLATT HAAS & ASSOC RP Address1: 500 E BROWARD BLVD STE #1850

RP Address2: Not Reported RP City: FORT LAUDERDALE

RP State: FL

| DATABASE | STATUS | DISTANCE | ELEVATION | MAP ID |
|---------------------|--------|--------------|---------------------|---------|
| UST-FL | Listed | Subject Site | 8 ft | 392 |
| SITE NAME | | | MAPS | ID |
| HARDEE TIRE CO INC | | | <u>1</u> , <u>3</u> | 8733178 |
| ADDRESS | | | CITY | ZIP |
| 2705 HOLLYWOOD BLVD | | | HOLLYWOOD | 33020 |



Facility and Tank

Oculus URL: http://depedms.dep.state.fl.us/Oculus/servlet/login?action=login

URL Instructions: Go to URL, Choose catalog of Storage Tanks, choose Search by Property, under Property, look for Facility-Site ID, enter Facility Id and

Search.

Facility ID: 8733178 COUNTY: 6

Facility Status: CLOSED

Facility Type: C

Type Description: Fuel user/Non-retail

DEP CO: P

Score: Not Reported

Score Effective Date: Not Reported Score When Ranked: Not Reported

Operator: Not Reported Phone: Not Reported

Name Changed: Not Reported Address Changed: Not Reported

Section: Not Reported Township: Not Reported Range: Not Reported

Primary Related Party ID: Not Reported Primary RP Role: Not Reported

RP Begin Date: Not Reported
RP Name: Not Reported
RP Address1: Not Reported
RP Address2: Not Reported
RP City: Not Reported
RP State: Not Reported
More Details Link

| DATABASE | STATUS | DISTANCE | ELEVATION | MAP ID |
|------------------------|--------|---------------------|-----------|--------|
| UST-FL | Listed | Subject Site | 5 ft | 365 |
| SITE NAME | | | MAPS | ID |
| BROWARD ROOFING SUPPLY | | <u>1</u> , <u>3</u> | 8627995 | |
| ADDRESS | | CITY | ZIP | |
| 1751 S PARK RD | | HALLANDALE | 33009 | |



Facility and Tank

Oculus URL: http://depedms.dep.state.fl.us/Oculus/servlet/login?action=login

URL Instructions: Go to URL, Choose catalog of Storage Tanks, choose Search by Property, under Property, look for Facility-Site ID, enter Facility Id and

Search.

Facility ID: 8627995 COUNTY: 6

Facility Status: CLOSED

Facility Type: C

Type Description: Fuel user/Non-retail

DEP CO: P

Score: Not Reported

Score Effective Date: Not Reported Score When Ranked: Not Reported

Operator: Not Reported Phone: Not Reported

Name Changed: Not Reported Address Changed: Not Reported

Section: Not Reported Township: Not Reported Range: Not Reported

Primary Related Party ID: Not Reported Primary RP Role: Not Reported

Primary RP Role: Not Reported
RP Begin Date: Not Reported
RP Name: Not Reported
RP Address1: Not Reported
RP Address2: Not Reported
RP City: Not Reported
RP State: Not Reported
More Details Link

| DATABASE | STATUS | DISTANCE | ELEVATION | MAP ID |
|------------------------------|--------|--------------|---------------------|---------|
| UST-FL | Listed | Subject Site | 6 ft | 369 |
| SITE NAME | | | MAPS | ID |
| TEXACO #021-313-FISK'S | | | <u>1</u> , <u>3</u> | 8501967 |
| ADDRESS | | | CITY | ZIP |
| 1090 W HALLANDALE BEACH BLVD | | | HALLANDALE | 33009 |



Facility and Tank

Oculus URL: http://depedms.dep.state.fl.us/Oculus/servlet/login?action=login

URL Instructions: Go to URL, Choose catalog of Storage Tanks, choose Search by Property, under Property, look for Facility-Site ID, enter Facility Id and

Search.

Facility ID: 8501967 COUNTY: 6

Facility Status: CLOSED

Facility Type: A

Type Description: Retail Station

DEP CO: P

Score: Not Reported

Score Effective Date: Not Reported Score When Ranked: Not Reported

Operator: ROBERT FISK Phone: (305)458-7640 Name Changed: Not Reported Address Changed: Not Reported

Section: Not Reported Township: Not Reported Range: Not Reported

Primary Related Party ID: 7197 Primary RP Role: ACCOUNT OWNER

RP Begin Date: 3/11/1986 RP Name: FISK, ROBERT RP Address1: 830 SE 2ND AVE RP Address2: Not Reported RP City: POMPANO BEACH

RP State: FL

| DATABASE | STATUS | DISTANCE | ELEVATION | MAP ID |
|----------------------------|--------|--------------|-------------|---------|
| UST-FL | Listed | Subject Site | 6 ft | 370 |
| SITE NAME | | | MAPS | ID |
| MESSINGSCHLAGER PROPERTIES | | | <u>1, 3</u> | 9401806 |
| ADDRESS | | | CITY | ZIP |
| 2514 SW 30TH AVE | | | HALLANDALE | 33009 |



Facility and Tank

Oculus URL: http://depedms.dep.state.fl.us/Oculus/servlet/login?action=login

URL Instructions: Go to URL, Choose catalog of Storage Tanks, choose Search by Property, under Property, look for Facility-Site ID, enter Facility Id and

Search.

Facility ID: 9401806 COUNTY: 6

Facility Status: CLOSED

Facility Type: C

Type Description: Fuel user/Non-retail

DEP CO: P Score: 60

Score Effective Date: 11/3/2003 Score When Ranked: Not Reported

Operator: Not Reported Phone: (954)456-7800 Name Changed: Not Reported Address Changed: 9/8/1999 Section: Not Reported Township: Not Reported Range: Not Reported

Primary Related Party ID: 37808 Primary RP Role: ACCOUNT OWNER

RP Begin Date: 9/27/1994

RP Name: MESSINGSCHLAGER ROBERT & PEGGY

RP Address1: 2512 S 30TH AVE RP Address2: Not Reported RP City: HALLANDALE

RP State: FL

| DATABASE | STATUS | DISTANCE | ELEVATION | MAP ID |
|--------------------------------|--------|--------------|-------------|---------|
| UST-FL | Listed | Subject Site | 6 ft | 373 |
| SITE NAME | | | MAPS | ID |
| SHELL-FIRST COAST ENERGY #3824 | | | <u>1, 3</u> | 8502076 |
| ADDRESS | | | CITY | ZIP |
| 800 W HALLANDALE BEACH BLVD | | | HALLANDALE | 33009 |



Facility and Tank

Oculus URL: http://depedms.dep.state.fl.us/Oculus/servlet/login?action=login

URL Instructions: Go to URL, Choose catalog of Storage Tanks, choose Search by Property, under Property, look for Facility-Site ID, enter Facility Id and

Search.

Facility ID: 8502076 COUNTY: 6

Facility Status: OPEN Facility Type: A

Type Description: Retail Station

DEP CO: C Score: 31

Score Effective Date: 2/17/2009 Score When Ranked: 30

Operator: ENVIRONMENTAL DIRECTOR

Phone: (904)596-3200 Name Changed: 4/8/2014 Address Changed: 10/5/2010 Section: Not Reported Township: Not Reported Range: Not Reported

Primary Related Party ID: 45875
Primary RP Role: ACCOUNT OWNER

RP Begin Date: 7/30/2009

RP Name: FIRST COAST ENERGY LLP

RP Address1: 7014 A C SKINNER PKWY STE 290 RP Address2: ATTN: STORAGE TANK REGISTRATION

RP City: JACKSONVILLE

RP State: FL

| DATABASE | STATUS | DISTANCE | ELEVATION | MAP ID |
|----------------------|--------|--------------|-------------|---------|
| UST-FL | Listed | Subject Site | 8 ft | 364 |
| SITE NAME | | | MAPS | ID |
| STEVENS AUTO SVC CTR | | | <u>1, 3</u> | 9500022 |
| ADDRESS | | | CITY | ZIP |
| 2829 PEMBROKE RD | | | HOLLYWOOD | 33023 |



Facility and Tank

Oculus URL: http://depedms.dep.state.fl.us/Oculus/servlet/login?action=login

URL Instructions: Go to URL, Choose catalog of Storage Tanks, choose Search by Property, under Property, look for Facility-Site ID, enter Facility Id and

Search.

Facility ID: 9500022 COUNTY: 6

Facility Status: CLOSED

Facility Type: C

Type Description: Fuel user/Non-retail

DEP CO: P Score: 74

Score Effective Date: 5/24/2012 Score When Ranked: 75 Operator: MICHALE HANAN Phone: (954)923-4113 Name Changed: Not Reported Address Changed: Not Reported

Section: Not Reported Township: Not Reported Range: Not Reported

Primary Related Party ID: 38234 Primary RP Role: ACCOUNT OWNER

RP Begin Date: 1/17/1995

RP Name: STEVENS, JAMES L JR & PATRICIA A

RP Address1: 2829 PEMBROKE RD RP Address2: Not Reported RP City: HOLLYWOOD

RP State: FL

| DATABASE | STATUS | DISTANCE | ELEVATION | MAP ID |
|------------------------------|--------|--------------|-------------|---------|
| UST-FL | Listed | Subject Site | 4 ft | 376 |
| SITE NAME | | | MAPS | ID |
| GALLO MARBLE ENTERPRISES INC | | | <u>1, 3</u> | 8627989 |
| ADDRESS | | | CITY | ZIP |
| 500 ANSIN BLVD | | | HALLANDALE | 33009 |



Facility and Tank

Oculus URL: http://depedms.dep.state.fl.us/Oculus/servlet/login?action=login

URL Instructions: Go to URL, Choose catalog of Storage Tanks, choose Search by Property, under Property, look for Facility-Site ID, enter Facility Id and

Search.

Facility ID: 8627989 COUNTY: 6

Facility Status: CLOSED

Facility Type: C

Type Description: Fuel user/Non-retail

DEP CO: P Score: 59

Score Effective Date: 11/12/2001

Score When Ranked: 59

Operator: GALLO MARBLE ENTERPRISES, INC.

Phone: (954)457-7823 Name Changed: 5/27/2005 Address Changed: Not Reported

Section: Not Reported Township: Not Reported Range: Not Reported

Primary Related Party ID: 8057 Primary RP Role: ACCOUNT OWNER

RP Begin Date: 12/29/1987

RP Name: GALLO MARBLE ENTERPRISES INC

RP Address1: 500 ANSIN BLVD RP Address2: Not Reported RP City: HALLANDALE

RP State: FL

| DATABASE | STATUS | DISTANCE | ELEVATION | MAP ID |
|--------------------|--------|--------------|---------------------|---------|
| UST-FL | Listed | Subject Site | 9 ft | 372 |
| SITE NAME | | | MAPS | ID |
| ITALIAN HOAGIE | | | <u>1</u> , <u>3</u> | 8732177 |
| ADDRESS | | | CITY | ZIP |
| 1051 W PEMBROKE RD | | | HALLANDALE | 33009 |



Facility and Tank

Oculus URL: http://depedms.dep.state.fl.us/Oculus/servlet/login?action=login

URL Instructions: Go to URL, Choose catalog of Storage Tanks, choose Search by Property, under Property, look for Facility-Site ID, enter Facility Id and

Search.

Facility ID: 8732177 COUNTY: 6

Facility Status: CLOSED

Facility Type: A

Type Description: Retail Station

DEP CO: P

Score: Not Reported

Score Effective Date: Not Reported Score When Ranked: Not Reported

Operator: Not Reported Phone: Not Reported

Name Changed: Not Reported Address Changed: Not Reported

Section: Not Reported Township: Not Reported Range: Not Reported

Primary Related Party ID: Not Reported Primary RP Role: Not Reported

RP Begin Date: Not Reported
RP Name: Not Reported
RP Address1: Not Reported
RP Address2: Not Reported
RP City: Not Reported
RP State: Not Reported
More Details Link

| DATABASE | STATUS | DISTANCE | ELEVATION | MAP ID |
|------------------------------|--------|--------------|-----------|--------|
| UST-FL | Listed | Subject Site | 7 ft | 387 |
| SITE NAME | | | MAPS | ID |
| HOLLYWOOD CITY-POLICE GARAGE | | <u>1, 3</u> | 8622418 | |
| ADDRESS | | CITY | ZIP | |
| 3250 HOLLYWOOD BLVD | | HOLLYWOOD | 33021 | |



Facility and Tank

Oculus URL: http://depedms.dep.state.fl.us/Oculus/servlet/login?action=login

URL Instructions: Go to URL, Choose catalog of Storage Tanks, choose Search by Property, under Property, look for Facility-Site ID, enter Facility Id and

Search.

Facility ID: 8622418 COUNTY: 6

Facility Status: OPEN Facility Type: H

Type Description: Local Government

DEP CO: C Score: 60

Score Effective Date: 11/4/1997 Score When Ranked: Not Reported Operator: HOLLYWOOD CITY Phone: (954)921-3426 Name Changed: Not Reported Address Changed: 6/7/1999 Section: Not Reported Township: Not Reported Range: Not Reported

Primary Related Party ID: 10266
Primary RP Role: ACCOUNT OWNER

RP Begin Date: 6/24/2004 RP Name: HOLLYWOOD CITY RP Address1: PO BOX 229045

RP Address2: ATTN: JERMAINE EWING #119

RP City: HOLLYWOOD

RP State: FL

| DATABASE | STATUS | DISTANCE | ELEVATION | MAP ID |
|-----------------------|--------|--------------|---------------------|---------|
| UST-FL | Listed | Subject Site | 9 ft | 358 |
| SITE NAME | | | MAPS | ID |
| TEXACO-PEMBROKE ROYAL | | | <u>1</u> , <u>3</u> | 8625884 |
| ADDRESS | | CITY | ZIP | |
| 2951 PEMBROKE RD | | | HOLLYWOOD | 33020 |



Facility and Tank

Oculus URL: http://depedms.dep.state.fl.us/Oculus/servlet/login?action=login

URL Instructions: Go to URL, Choose catalog of Storage Tanks, choose Search by Property, under Property, look for Facility-Site ID, enter Facility Id and

Search.

Facility ID: 8625884 COUNTY: 6

Facility Status: OPEN Facility Type: A

Type Description: Retail Station

DEP CO: P Score: 31

Score Effective Date: 11/4/1997 Score When Ranked: Not Reported Operator: PEMBROKE ROYAL TEXACO

Phone: (561)642-0100
Name Changed: Not Reported
Address Changed: Not Reported

Section: Not Reported Township: Not Reported Range: Not Reported

Primary Related Party ID: 18796 Primary RP Role: ACCOUNT OWNER

RP Begin Date: 5/30/1986

RP Name: ROYAL PETROLEUM INC RP Address1: 6741 S MILITARY TRL

RP Address2: Not Reported RP City: LAKE WORTH

RP State: FL

| DATABASE | STATUS | DISTANCE | ELEVATION | MAP ID |
|--------------------|--------|--------------|---------------------|---------|
| UST-FL | Listed | Subject Site | 5 ft | 360 |
| SITE NAME | | | MAPS | ID |
| FLOWERS BAKING CO | | | <u>1</u> , <u>3</u> | 8622371 |
| ADDRESS | | | CITY | ZIP |
| 3262 W PEMBROKE RD | | | PEMBROKE PARK | 33009 |



Facility and Tank

Oculus URL: http://depedms.dep.state.fl.us/Oculus/servlet/login?action=login

URL Instructions: Go to URL, Choose catalog of Storage Tanks, choose Search by Property, under Property, look for Facility-Site ID, enter Facility Id and

Search.

Facility ID: 8622371 COUNTY: 6

Facility Status: CLOSED

Facility Type: C

Type Description: Fuel user/Non-retail

DEP CO: P Score: 30

Score Effective Date: 11/13/2006 Score When Ranked: 12

Score When Ranked: 12

Operator: FLOWERS BAKING CO. OF MIAMI, INC.

Phone: (954)652-3416 Name Changed: 5/26/2005 Address Changed: 3/28/2016 Section: Not Reported Township: Not Reported Range: Not Reported

Primary Related Party ID: 7506 Primary RP Role: ACCOUNT OWNER

RP Begin Date: 2/1/1987

RP Name: FLOWERS BAKING CO MIAMI RP Address1: 17800 NW MIAMI CT

RP Address2: Not Reported

RP City: MIAMI RP State: FL

| DATABASE | STATUS | DISTANCE | ELEVATION | MAP ID |
|-----------------------------|--------|--------------|------------------|---------|
| UST-FL | Listed | Subject Site | 6 ft | 367 |
| SITE NAME | | | MAPS | ID |
| APRIL PROPERTIES LLC | | | <u>1, 3</u> | 8732245 |
| ADDRESS | | | CITY | ZIP |
| 801 W HALLANDALE BEACH BLVD | | | HALLANDALE BEACH | 33009 |



Facility and Tank

Oculus URL: http://depedms.dep.state.fl.us/Oculus/servlet/login?action=login

URL Instructions: Go to URL, Choose catalog of Storage Tanks, choose Search by Property, under Property, look for Facility-Site ID, enter Facility Id and

Search.

Facility ID: 8732245 COUNTY: 6

Facility Status: CLOSED

Facility Type: C

Type Description: Fuel user/Non-retail

DEP CO: P Score: 30

Score Effective Date: 11/13/2006 Score When Ranked: 10

Operator: SEBASTIAN GUEJMAN

Phone: (305)494-8481 Name Changed: 4/28/2016 Address Changed: 3/22/2016 Section: Not Reported Township: Not Reported Range: Not Reported

Primary Related Party ID: 72904 Primary RP Role: ACCOUNT OWNER

RP Begin Date: 4/28/2016

RP Name: APRIL PROPERTIES LLC

RP Address1: 17701 BISCAYNE BLVD STE 300

RP Address2: Not Reported RP City: AVENTURA

RP State: FL

| DATABASE | STATUS | DISTANCE | ELEVATION | MAP ID |
|---------------------------|--------|--------------|-------------|---------|
| UST-FL | Listed | Subject Site | 6 ft | 394 |
| SITE NAME | | | MAPS | ID |
| PEMBROOK RADIO TOWER-WKIS | | | <u>1, 3</u> | 9700525 |
| ADDRESS | | | CITY | ZIP |
| 3324 PEMBROKE RD | | | HOLLYWOOD | 33021 |



Facility and Tank

Oculus URL: http://depedms.dep.state.fl.us/Oculus/servlet/login?action=login

URL Instructions: Go to URL, Choose catalog of Storage Tanks, choose Search by Property, under Property, look for Facility-Site ID, enter Facility Id and

Search.

Facility ID: 9700525 COUNTY: 6

Facility Status: OPEN Facility Type: C

Type Description: Fuel user/Non-retail

DEP CO: P Score: 29

Score Effective Date: 7/16/2002 Score When Ranked: Not Reported Operator: GEORGE CORSO Phone: (954)815-0028 Name Changed: 3/21/2003 Address Changed: 3/21/2003 Section: Not Reported Township: Not Reported Range: Not Reported

Primary Related Party ID: 53396
Primary RP Role: ACCOUNT OWNER

RP Begin Date: 8/14/2002 RP Name: WPOW WQAM WKIS RP Address1: 194 NW 187TH ST RP Address2: Not Reported

RP City: MIAMI RP State: FL

| DATABASE | STATUS | DISTANCE | ELEVATION | MAP ID |
|--------------------|--------|--------------|---------------------|---------|
| UST-FL | Listed | Subject Site | 10 ft | 381 |
| SITE NAME | | | MAPS | ID |
| ORION PEMBROKE LLC | | | <u>1</u> , <u>3</u> | 9807438 |
| ADDRESS | | CITY | ZIP | |
| 1011 NW 8TH AVE | | | HALLANDALE | 33009 |



Facility and Tank

Oculus URL: http://depedms.dep.state.fl.us/Oculus/servlet/login?action=login

URL Instructions: Go to URL, Choose catalog of Storage Tanks, choose Search by Property, under Property, look for Facility-Site ID, enter Facility Id and

Search.

Facility ID: 9807438 COUNTY: 6

Facility Status: OPEN Facility Type: A

Type Description: Retail Station

DEP CO: C

Score: Not Reported

Score Effective Date: Not Reported Score When Ranked: Not Reported

Operator: Not Reported Phone: Not Reported

Name Changed: Not Reported Address Changed: Not Reported

Section: Not Reported Township: Not Reported Range: Not Reported

Primary RP Role: Not Reported

Primary RP Role: Not Reported RP Begin Date: Not Reported RP Name: Not Reported RP Address1: Not Reported RP Address2: Not Reported RP City: Not Reported RP State: Not Reported More Details Link

| DATABASE | STATUS | DISTANCE | ELEVATION | MAP ID |
|-------------------------|--------|--------------|---------------------|---------|
| UST-FL | Listed | Subject Site | 7 ft | 377 |
| SITE NAME | | | MAPS | ID |
| MARATHON-HOLLYWOOD #590 | | | <u>1</u> , <u>3</u> | 9804639 |
| ADDRESS | | CITY | ZIP | |
| 3253 HOLLYWOOD BLVD | | HOLLYWOOD | 33021 | |



Facility and Tank

Oculus URL: http://depedms.dep.state.fl.us/Oculus/servlet/login?action=login

URL Instructions: Go to URL, Choose catalog of Storage Tanks, choose Search by Property, under Property, look for Facility-Site ID, enter Facility Id and

Search.

Facility ID: 9804639 COUNTY: 6

Facility Status: OPEN Facility Type: A

Type Description: Retail Station

DEP CO: C

Score: Not Reported

Score Effective Date: Not Reported Score When Ranked: Not Reported

Operator: Not Reported Phone: Not Reported

Name Changed: Not Reported Address Changed: Not Reported

Section: Not Reported Township: Not Reported Range: Not Reported

Primary Related Party ID: Not Reported Primary RP Role: Not Reported

RP Begin Date: Not Reported
RP Name: Not Reported
RP Address1: Not Reported
RP Address2: Not Reported
RP City: Not Reported
RP State: Not Reported
More Details Link

| DATABASE | STATUS | DISTANCE | ELEVATION | MAP ID |
|---------------------|--------|---------------------|-----------|--------|
| UST-FL | Listed | Subject Site | 5 ft | 390 |
| SITE NAME | | | MAPS | ID |
| SEARS #1255 | | <u>1</u> , <u>3</u> | 8944120 | |
| ADDRESS | | CITY | ZIP | |
| 3400 HOLLYWOOD BLVD | | HOLLYWOOD | 33021 | |



Facility and Tank

Oculus URL: http://depedms.dep.state.fl.us/Oculus/servlet/login?action=login

URL Instructions: Go to URL, Choose catalog of Storage Tanks, choose Search by Property, under Property, look for Facility-Site ID, enter Facility Id and

Search.

Facility ID: 8944120 COUNTY: 6

Facility Status: CLOSED

Facility Type: C

Type Description: Fuel user/Non-retail

DEP CO: P

Score: Not Reported

Score Effective Date: Not Reported Score When Ranked: Not Reported

Operator: Not Reported Phone: Not Reported

Name Changed: Not Reported Address Changed: Not Reported

Section: Not Reported Township: Not Reported Range: Not Reported

Primary Related Party ID: Not Reported Primary RP Role: Not Reported

RP Begin Date: Not Reported
RP Name: Not Reported
RP Address1: Not Reported
RP Address2: Not Reported
RP City: Not Reported
RP State: Not Reported
More Details Link

| DATABASE | STATUS | DISTANCE | ELEVATION | MAP ID |
|--------------------------------------|--------|--------------|---------------------|---------|
| UST-FL | Listed | Subject Site | 5 ft | 384 |
| SITE NAME | | | MAPS | ID |
| BROWARD CNTY SCHOOL BD-S AREA ED CTR | | | <u>1</u> , <u>3</u> | 9100221 |
| ADDRESS | | | CITY | ZIP |
| 1050 NW 7TH CT | | | HALLANDALE | 33009 |



Facility and Tank

Oculus URL: http://depedms.dep.state.fl.us/Oculus/servlet/login?action=login

URL Instructions: Go to URL, Choose catalog of Storage Tanks, choose Search by Property, under Property, look for Facility-Site ID, enter Facility Id and

Search.

Facility ID: 9100221 COUNTY: 6

Facility Status: OPEN Facility Type: I

Type Description: County Government

DEP CO: P

Score: Not Reported

Score Effective Date: Not Reported Score When Ranked: Not Reported Operator: BROWARD CNTY SCHOOL BD

Phone: (305)765-6390 Name Changed: Not Reported Address Changed: Not Reported

Section: 21 Township: 51S Range: 42E

Primary Related Party ID: 2784 Primary RP Role: ACCOUNT OWNER

RP Begin Date: 5/20/1994

RP Name: BROWARD CNTY SCHOOL BD

RP Address1: 600 SE THIRD AVE RP Address2: Not Reported RP City: FORT LAUDERDALE

RP State: FL

| DATABASE | STATUS | DISTANCE | ELEVATION | MAP ID |
|----------------------------|--------|--------------|---------------------|---------|
| UST-FL | Listed | Subject Site | 6 ft | 371 |
| SITE NAME | | | MAPS | ID |
| MOBIL #03 A28 | | | <u>1</u> , <u>3</u> | 8502027 |
| ADDRESS | | | CITY | ZIP |
| 1091 W HALLANDALE BCH BLVD | | | HALLANDALE | 33009 |



Facility and Tank

Oculus URL: http://depedms.dep.state.fl.us/Oculus/servlet/login?action=login

URL Instructions: Go to URL, Choose catalog of Storage Tanks, choose Search by Property, under Property, look for Facility-Site ID, enter Facility Id and

Search.

Facility ID: 8502027 COUNTY: 6

Facility Status: CLOSED

Facility Type: A

Type Description: Retail Station

DEP CO: P Score: 31

Score Effective Date: 11/4/1997 Score When Ranked: Not Reported Operator: GINGOLD JOSEPH Phone: (305)457-3760 Name Changed: 10/25/2001

Address Changed: 9/24/2003

Section: 28 Township: 51S Range: 42E

Primary Related Party ID: 14745
Primary RP Role: ACCOUNT OWNER

RP Begin Date: 5/20/1994

RP Name: EXXONMOBIL OIL CORP RP Address1: 7300 W FRIENDLY AVE

RP Address2: GILBARCO VEEDER-ROOT INC MS F-76

RP City: GREENSBORO

RP State: NC

| DATABASE | STATUS | DISTANCE | ELEVATION | MAP ID |
|-------------------------|--------|--------------|-------------|---------|
| UST-FL | Listed | Subject Site | 8 ft | 378 |
| SITE NAME | | | MAPS | ID |
| ALL WEATHER CONTROL INC | | | <u>1, 3</u> | 8628456 |
| ADDRESS | | CITY | ZIP | |
| 1505 S 30TH AVE | | | HOLLYWOOD | 33020 |



Facility and Tank

Oculus URL: http://depedms.dep.state.fl.us/Oculus/servlet/login?action=login

URL Instructions: Go to URL, Choose catalog of Storage Tanks, choose Search by Property, under Property, look for Facility-Site ID, enter Facility Id and

Search.

Facility ID: 8628456

COUNTY: 6

Facility Status: CLOSED

Facility Type: C

Type Description: Fuel user/Non-retail

DEP CO: P

Score: Not Reported

Score Effective Date: Not Reported Score When Ranked: Not Reported

Operator: Not Reported Phone: Not Reported

Name Changed: Not Reported Address Changed: Not Reported

Section: Not Reported Township: Not Reported Range: Not Reported

Primary Related Party ID: Not Reported Primary RP Role: Not Reported

RP Begin Date: Not Reported
RP Name: Not Reported
RP Address1: Not Reported
RP Address2: Not Reported
RP City: Not Reported
RP State: Not Reported

| DATABASE | STATUS | DISTANCE | ELEVATION | MAP ID |
|-------------------------------------|--------|--------------|---------------------|---------|
| UST-FL | Listed | Subject Site | 8 ft | 363 |
| SITE NAME | | | MAPS | ID |
| RE INVESTMENT SOURCE HALLANDALE LLC | | | <u>1</u> , <u>3</u> | 8501699 |
| ADDRESS | | | CITY | ZIP |
| 3180 W HALLANDALE BEACH BLVD | | | HALLANDALE | 33009 |



Facility and Tank

Oculus URL: http://depedms.dep.state.fl.us/Oculus/servlet/login?action=login

URL Instructions: Go to URL, Choose catalog of Storage Tanks, choose Search by Property, under Property, look for Facility-Site ID, enter Facility Id and

Search.

Facility ID: 8501699 COUNTY: 6

Facility Status: OPEN Facility Type: A

Type Description: Retail Station

DEP CO: C Score: 10

Score Effective Date: 3/9/2012 Score When Ranked: 75 Operator: JHON JAIRO OBANDO

Phone: (786)290-0541 Name Changed: 6/30/2016 Address Changed: 6/30/2015

Section: 11 Township: 19S Range: 82E

Primary Related Party ID: 66853 Primary RP Role: ACCOUNT OWNER

RP Begin Date: 3/30/2011

RP Name: RE INVESTMENT SOURCE HALLANDALE LLC

RP Address1: 3180 W HALLANDALE BCH BLVD

RP Address2: Not Reported RP City: HALLANDALE

RP State: FL

| DATABASE | STATUS | DISTANCE | ELEVATION | MAP ID |
|------------------|--------|--------------|---------------|---------|
| UST-FL | Listed | Subject Site | 7 ft | 382 |
| SITE NAME | | | MAPS | ID |
| GIANT #177 | | | <u>1, 3</u> | 9803165 |
| ADDRESS | | | CITY | ZIP |
| 3250 PEMBROKE RD | | | PEMBROKE PARK | 33009 |



Facility and Tank

Oculus URL: http://depedms.dep.state.fl.us/Oculus/servlet/login?action=login

URL Instructions: Go to URL, Choose catalog of Storage Tanks, choose Search by Property, under Property, look for Facility-Site ID, enter Facility Id and

Search.

Facility ID: 9803165 COUNTY: 6

Facility Status: OPEN Facility Type: A

Type Description: Retail Station

DEP CO: P

Score: Not Reported

Score Effective Date: Not Reported Score When Ranked: Not Reported

Operator: Not Reported Phone: Not Reported

Name Changed: Not Reported Address Changed: Not Reported

Section: Not Reported Township: Not Reported Range: Not Reported

Primary Related Party ID: Not Reported Primary RP Role: Not Reported RP Begin Date: Not Reported

RP Name: Not Reported
RP Address1: Not Reported
RP Address2: Not Reported
RP City: Not Reported
RP State: Not Reported
More Details Link

| DATABASE | STATUS | DISTANCE | ELEVATION | MAP ID |
|----------------|---------------------------|--------------|-------------|---------|
| UST-FL | Listed | Subject Site | 5 ft | 385 |
| | SITE NAME | | | ID |
| IMPERI | IMPERIAL MARINE EQUIPMENT | | <u>1, 3</u> | 9700906 |
| ADDRESS | | CITY | ZIP | |
| 600 ANSIN BLVD | | HALLANDALE | 33009 | |



Facility and Tank

Oculus URL: http://depedms.dep.state.fl.us/Oculus/servlet/login?action=login

URL Instructions: Go to URL, Choose catalog of Storage Tanks, choose Search by Property, under Property, look for Facility-Site ID, enter Facility Id and

Search.

Facility ID: 9700906 COUNTY: 6

Facility Status: CLOSED

Facility Type: C

Type Description: Fuel user/Non-retail

DEP CO: P

Score: Not Reported

Score Effective Date: Not Reported Score When Ranked: Not Reported

Operator: Not Reported Phone: Not Reported

Name Changed: Not Reported Address Changed: Not Reported

Section: Not Reported Township: Not Reported Range: Not Reported

Primary Related Party ID: Not Reported Primary RP Role: Not Reported

Primary RP Role: Not Reported RP Begin Date: Not Reported RP Name: Not Reported RP Address1: Not Reported RP Address2: Not Reported RP City: Not Reported RP State: Not Reported More Details Link

| DATABASE | STATUS | DISTANCE | ELEVATION | MAP ID |
|----------------------------|--------|---------------------|-----------|--------|
| UST-FL | Listed | Subject Site | 8 ft | 361 |
| SITE NAME | | | MAPS | ID |
| PACIFIC COAST SERVICES LLC | | <u>1</u> , <u>3</u> | 9800048 | |
| ADDRESS | | CITY | ZIP | |
| 3151 HALLANDALE BEACH BLVD | | HALLANDALE | 33009 | |



Facility and Tank

Oculus URL: http://depedms.dep.state.fl.us/Oculus/servlet/login?action=login

URL Instructions: Go to URL, Choose catalog of Storage Tanks, choose Search by Property, under Property, look for Facility-Site ID, enter Facility Id and

Search.

Facility ID: 9800048 COUNTY: 6

Facility Status: OPEN Facility Type: A

Type Description: Retail Station

DEP CO: P

Score: Not Reported

Score Effective Date: Not Reported Score When Ranked: Not Reported

Operator: Not Reported Phone: Not Reported

Name Changed: Not Reported Address Changed: Not Reported

Section: Not Reported Township: Not Reported Range: Not Reported

Primary Related Party ID: Not Reported Primary RP Role: Not Reported

Primary RP Role: Not Reported RP Begin Date: Not Reported RP Name: Not Reported RP Address1: Not Reported RP Address2: Not Reported RP City: Not Reported RP State: Not Reported More Details Link

| DATABASE | STATUS | DISTANCE | ELEVATION | MAP ID |
|-----------------------------|--------|--------------|-----------|--------|
| UST-FL | Listed | Subject Site | 6 ft | 386 |
| SITE NAME | | | MAPS | ID |
| HALLANDALE BEACH U-GAS | | <u>1, 3</u> | 8502072 | |
| ADDRESS | | CITY | ZIP | |
| 999 W HALLANDALE BEACH BLVD | | HALLANDALE | 33009 | |



Facility and Tank

Oculus URL: http://depedms.dep.state.fl.us/Oculus/servlet/login?action=login

URL Instructions: Go to URL, Choose catalog of Storage Tanks, choose Search by Property, under Property, look for Facility-Site ID, enter Facility Id and

Search.

Facility ID: 8502072 COUNTY: 6 Facility Status: OPEN

Facility Status: OPEN Facility Type: A

Type Description: Retail Station

DEP CO: P Score: 27

Score Effective Date: 4/10/2009 Score When Ranked: 30 Operator: FREDDY LAVERDE Phone: (305)884-0008 Name Changed: 7/17/2007 Address Changed: 9/24/2015 Section: Not Reported Township: Not Reported Range: Not Reported

Primary Related Party ID: 52949
Primary RP Role: ACCOUNT OWNER

RP Begin Date: 7/17/2007 RP Name: URBIETA OIL INC RP Address1: 9701 NW 89TH AVE

RP Address2: ATTN: STORAGE TANKS REGIS

RP City: MEDLEY RP State: FL

| DATABASE | STATUS | DISTANCE | ELEVATION | MAP ID |
|--------------------------------|--------|--------------|-------------|---------|
| UST-FL | Listed | Subject Site | 10 ft | 380 |
| SITE NAME | | | MAPS | ID |
| SHELL-FIRST COAST ENERGY #3826 | | | <u>1, 3</u> | 8501736 |
| ADDRESS | | | CITY | ZIP |
| 2635 HOLLYWOOD BLVD | | | HOLLYWOOD | 33020 |



Facility and Tank

Oculus URL: http://depedms.dep.state.fl.us/Oculus/servlet/login?action=login

URL Instructions: Go to URL, Choose catalog of Storage Tanks, choose Search by Property, under Property, look for Facility-Site ID, enter Facility Id and

Search.

Facility ID: 8501736 COUNTY: 6

Facility Status: OPEN Facility Type: A

Type Description: Retail Station

DEP CO: P Score: 31

Score Effective Date: 4/21/2009 Score When Ranked: Not Reported Operator: ENVIRONMENTAL DIRECTOR

Phone: (904)596-3200 Name Changed: 4/8/2014 Address Changed: 10/5/2010 Section: Not Reported Township: Not Reported Range: Not Reported

Primary Related Party ID: 45875 Primary RP Role: ACCOUNT OWNER

RP Begin Date: 11/7/2012

RP Name: FIRST COAST ENERGY LLP

RP Address1: 7014 A C SKINNER PKWY STE 290 RP Address2: ATTN: STORAGE TANK REGISTRATION

RP City: JACKSONVILLE

RP State: FL

| DATABASE | STATUS | DISTANCE | ELEVATION | MAP ID |
|------------------------------|--------|--------------|---------------------|---------|
| UST-FL | Listed | Subject Site | 6 ft | 362 |
| SITE NAME | | | MAPS | ID |
| RACETRAC #491 | | | <u>1</u> , <u>3</u> | 9602003 |
| ADDRESS | | | CITY | ZIP |
| 3031 W HALLANDALE BEACH BLVD | | | PEMBROKE PARK | 33309 |



Facility and Tank

Oculus URL: http://depedms.dep.state.fl.us/Oculus/servlet/login?action=login

URL Instructions: Go to URL, Choose catalog of Storage Tanks, choose Search by Property, under Property, look for Facility-Site ID, enter Facility Id and

Search.

Facility ID: 9602003 COUNTY: 6

Facility Status: OPEN Facility Type: A

Type Description: Retail Station

DEP CO: C Score: 31

Score Effective Date: 11/2/2009 Score When Ranked: Not Reported

Operator: LISA CIOTOLI
Phone: (770)431-7600
Name Changed: Not Reported
Address Changed: 10/11/2013
Section: Not Reported
Township: Not Reported
Range: Not Reported

Primary Related Party ID: 17748
Primary RP Role: ACCOUNT OWNER

RP Begin Date: 9/12/1996

RP Name: RACETRAC PETROLEUM INC RP Address1: 3225 CUMBERLAND BLVD #100

RP Address2: ATTN: LISA CIOTOLI

RP City: ATLANTA RP State: GA

| DATABASE | STATUS | DISTANCE | ELEVATION | MAP ID |
|------------------------------|--------|--------------|-------------|---------|
| UST-FL | Listed | Subject Site | 7 ft | 379 |
| SITE NAME | | | MAPS | ID |
| HB 1000-18 LLC | | | <u>1, 3</u> | 8501728 |
| ADDRESS | | | CITY | ZIP |
| 1021 W HALLANDALE BEACH BLVD | | | HALLANDALE | 33009 |



Facility and Tank

Oculus URL: http://depedms.dep.state.fl.us/Oculus/servlet/login?action=login

URL Instructions: Go to URL, Choose catalog of Storage Tanks, choose Search by Property, under Property, look for Facility-Site ID, enter Facility Id and

Search.

Facility ID: 8501728 COUNTY: 6

Facility Status: CLOSED

Facility Type: A

Type Description: Retail Station

DEP CO: P Score: 30

Score Effective Date: 9/24/2003 Score When Ranked: 30 Operator: AURELIO PIEDRA Phone: (305)671-0003 Name Changed: 3/26/2007 Address Changed: 3/26/2007

Section: 28 Township: 51S Range: 42E

Primary Related Party ID: 61018
Primary RP Role: ACCOUNT OWNER

RP Begin Date: 3/26/2007 RP Name: HB 1000-18 LLC RP Address1: 138 PARK DR RP Address2: Not Reported RP City: BAL HARBOUR FL

RP State: FL

| DATABASE | STATUS | DISTANCE | ELEVATION | MAP ID |
|------------------------|--------|--------------|------------|--------|
| UST-FL | Listed | Subject Site | 5 ft | 391 |
| SITE NAME | | | MAPS | ID |
| WEDGEWOOD HOLDINGS INC | | <u>1, 3</u> | 9802375 | |
| ADDRESS | | CITY | ZIP | |
| 400 ANSIN BLVD | | | HALLANDALE | 33009 |



Facility and Tank

Oculus URL: http://depedms.dep.state.fl.us/Oculus/servlet/login?action=login

URL Instructions: Go to URL, Choose catalog of Storage Tanks, choose Search by Property, under Property, look for Facility-Site ID, enter Facility Id and

Search.

Facility ID: 9802375 COUNTY: 6

Facility Status: CLOSED

Facility Type: C

Type Description: Fuel user/Non-retail

DEP CO: P

Score: Not Reported

Score Effective Date: Not Reported Score When Ranked: Not Reported

Operator: Not Reported Phone: Not Reported

Name Changed: Not Reported Address Changed: Not Reported

Section: Not Reported Township: Not Reported Range: Not Reported

Primary Related Party ID: Not Reported Primary RP Role: Not Reported

Primary RP Role: Not Reported
RP Begin Date: Not Reported
RP Name: Not Reported
RP Address1: Not Reported
RP Address2: Not Reported
RP City: Not Reported
RP State: Not Reported
More Details Link

| DATABASE | STATUS | DISTANCE | ELEVATION | MAP ID |
|--------------------------------|--------|--------------|---------------------|---------|
| UST-FL | Listed | Subject Site | 9 ft | 393 |
| SITE NAME | | | MAPS | ID |
| SHELL-FIRST COAST ENERGY #3828 | | | <u>1</u> , <u>3</u> | 8502153 |
| ADDRESS | | | CITY | ZIP |
| 2801 PEMBROKE RD | | | HOLLYWOOD | 33020 |



Facility and Tank

Oculus URL: http://depedms.dep.state.fl.us/Oculus/servlet/login?action=login

URL Instructions: Go to URL, Choose catalog of Storage Tanks, choose Search by Property, under Property, look for Facility-Site ID, enter Facility Id and

Search.

Facility ID: 8502153 COUNTY: 6

Facility Status: OPEN Facility Type: A

Type Description: Retail Station

DEP CO: C Score: 60

Score Effective Date: 7/29/2013 Score When Ranked: 75

Operator: ENVIRONMENTAL DIRECTOR

Phone: (904)596-3200 Name Changed: 4/8/2014 Address Changed: 10/5/2010 Section: Not Reported Township: Not Reported Range: Not Reported

Primary Related Party ID: 45875 Primary RP Role: ACCOUNT OWNER

RP Begin Date: 7/30/2009

RP Name: FIRST COAST ENERGY LLP

RP Address1: 7014 A C SKINNER PKWY STE 290 RP Address2: ATTN: STORAGE TANK REGISTRATION

RP City: JACKSONVILLE

RP State: FL

| DATABASE | STATUS | DISTANCE | ELEVATION | MAP ID |
|-----------------|--------|--------------|-------------|---------|
| UST-FL | Listed | Subject Site | 5 ft | 383 |
| SITE NAME | | | MAPS | ID |
| SUNSHINE #30030 | | | <u>1, 3</u> | 8502723 |
| ADDRESS | | | CITY | ZIP |
| 3000 JOHNSON ST | | | HOLLYWOOD | 33021 |



Facility and Tank

Oculus URL: http://depedms.dep.state.fl.us/Oculus/servlet/login?action=login

URL Instructions: Go to URL, Choose catalog of Storage Tanks, choose Search by Property, under Property, look for Facility-Site ID, enter Facility Id and

Search.

Facility ID: 8502723 COUNTY: 6 Facility Status: OPEN

Facility Status: OPEN Facility Type: A

Type Description: Retail Station

DEP CO: P Score: 76

Score Effective Date: 1/17/2008 Score When Ranked: 60 Operator: MAXIMO ALVAREZ Phone: (305)477-5800 Name Changed: 9/19/2005 Address Changed: 9/19/2005 Section: Not Reported Township: Not Reported Range: Not Reported

Primary Related Party ID: 21275
Primary RP Role: ACCOUNT OWNER

RP Begin Date: 9/19/2005

RP Name: SUNSHINE GASOLINE DIST INC

RP Address1: 1650 NW 87TH AVE RP Address2: ATTN: MAXIMO ALVAREZ

RP City: MIAMI RP State: FL

| DATABASE | STATUS | DISTANCE | ELEVATION | MAP ID |
|----------------------------|--------|---------------------|-----------|--------|
| UST-FL | Listed | Subject Site | 9 ft | 366 |
| SITE NAME | | | MAPS | ID |
| ORKIN EXTERMINATING CO INC | | <u>1</u> , <u>3</u> | 8502427 | |
| ADDRESS | | CITY | ZIP | |
| 1820 SW 30TH AVE | | HALLANDALE | 33009 | |



Facility and Tank

Oculus URL: http://depedms.dep.state.fl.us/Oculus/servlet/login?action=login

URL Instructions: Go to URL, Choose catalog of Storage Tanks, choose Search by Property, under Property, look for Facility-Site ID, enter Facility Id and

Search.

Facility ID: 8502427 COUNTY: 6

Facility Status: CLOSED

Facility Type: C

Type Description: Fuel user/Non-retail

DEP CO: P

Score: Not Reported

Score Effective Date: Not Reported Score When Ranked: Not Reported

Operator: Not Reported Phone: Not Reported

Name Changed: Not Reported Address Changed: Not Reported

Section: Not Reported Township: Not Reported Range: Not Reported

Primary Related Party ID: Not Reported Primary RP Role: Not Reported

RP Begin Date: Not Reported
RP Name: Not Reported
RP Address1: Not Reported
RP Address2: Not Reported
RP City: Not Reported
RP State: Not Reported
More Details Link

| DATABASE | STATUS | DISTANCE | ELEVATION | MAP ID |
|---------------------|--------|--------------|---------------------|---------|
| UST-FL | Listed | Subject Site | 8 ft | 368 |
| SITE NAME | | | MAPS | ID |
| DAVO AUTO CENTER | | | <u>1</u> , <u>3</u> | 8502583 |
| ADDRESS | | | CITY | ZIP |
| 2828 HOLLYWOOD BLVD | | | HOLLYWOOD | 33020 |



Facility and Tank

Oculus URL: http://depedms.dep.state.fl.us/Oculus/servlet/login?action=login

URL Instructions: Go to URL, Choose catalog of Storage Tanks, choose Search by Property, under Property, look for Facility-Site ID, enter Facility Id and

Search.

Facility ID: 8502583 COUNTY: 6

Facility Status: CLOSED

Facility Type: A

Type Description: Retail Station

DEP CO: P Score: 30

Score Effective Date: 9/23/2004 Score When Ranked: 30 Operator: ORLANDO VEGA Phone: (305)923-4380 Name Changed: Not Reported Address Changed: Not Reported

Section: 16 Township: 51S Range: 42E

Primary Related Party ID: 16868
Primary RP Role: ACCOUNT OWNER

RP Begin Date: 7/1/1985

RP Name: PETROLEUM LTD INC RP Address1: 2820 HOLLYWOOD BLVD

RP Address2: Not Reported RP City: HOLLYWOOD

RP State: FL

| DATABASE | STATUS | DISTANCE | ELEVATION | MAP ID |
|----------------------------|--------|--------------|-------------|---------|
| UST-FL | Listed | Subject Site | 6 ft | 388 |
| SITE NAME | | | MAPS | ID |
| FIVE BROTHERS LLC | | | <u>1, 3</u> | 8502695 |
| ADDRESS | | | CITY | ZIP |
| 1080 W HALLANDALE BCH BLVD | | | HALLANDALE | 33009 |



Facility and Tank

Oculus URL: http://depedms.dep.state.fl.us/Oculus/servlet/login?action=login

URL Instructions: Go to URL, Choose catalog of Storage Tanks, choose Search by Property, under Property, look for Facility-Site ID, enter Facility Id and

Search.

Facility ID: 8502695 COUNTY: 6

Facility Status: OPEN Facility Type: A

Type Description: Retail Station

DEP CO: P Score: 84

Score Effective Date: 1/6/1998 Score When Ranked: Not Reported

Operator: TONY DYAME Phone: (954)455-3100 Name Changed: 3/6/2006 Address Changed: 10/18/2001 Section: Not Reported Township: Not Reported Range: Not Reported

Primary Related Party ID: 59529 Primary RP Role: ACCOUNT OWNER

RP Begin Date: 3/6/2006

RP Name: FIVE BROTHERS LLC

RP Address1: 1080 W HALLANDALE BEACH BLVD

RP Address2: Not Reported RP City: HALLANDALE

RP State: FL

| DATABASE | STATUS | DISTANCE | ELEVATION | MAP ID |
|----------------------|--------|--------------|-------------|---------|
| UST-FL | Listed | Subject Site | 6 ft | 389 |
| SITE NAME | | | MAPS | ID |
| MOBIL-HOLLYWOOD BLVD | | | <u>1, 3</u> | 8502126 |
| ADDRESS | | | CITY | ZIP |
| 2911 HOLLYWOOD BLVD | | | HOLLYWOOD | 33020 |



Facility and Tank

Oculus URL: http://depedms.dep.state.fl.us/Oculus/servlet/login?action=login

URL Instructions: Go to URL, Choose catalog of Storage Tanks, choose Search by Property, under Property, look for Facility-Site ID, enter Facility Id and

Search.

Facility ID: 8502126 COUNTY: 6

Facility Status: CLOSED

Facility Type: A

Type Description: Retail Station

DEP CO: P Score: 30

Score Effective Date: 3/8/2001 Score When Ranked: 30 Operator: ARNIEL CRESCENZO

Phone: (305)923-5962 Name Changed: Not Reported Address Changed: Not Reported

Section: 16 Township: 51S Range: 42E

Primary Related Party ID: 4962 Primary RP Role: ACCOUNT OWNER

RP Begin Date: 11/14/1991 RP Name: CRESCENZO, ARNIEL RP Address1: 2911 HOLLYWOOD BLVD

RP Address2: Not Reported RP City: HOLLYWOOD

RP State: FL

| DATABASE | STATUS | DISTANCE | ELEVATION | MAP ID |
|--------------------------------|--------|--------------|-------------|---------|
| UST-FL | Listed | Subject Site | 8 ft | 375 |
| SITE NAME | | | MAPS | ID |
| SHELL-FIRST COAST ENERGY #3829 | | | <u>1, 3</u> | 8502526 |
| ADDRESS | | | CITY | ZIP |
| 2800 HOLLYWOOD BLVD | | | HOLLYWOOD | 33020 |



Facility and Tank

Oculus URL: http://depedms.dep.state.fl.us/Oculus/servlet/login?action=login

URL Instructions: Go to URL, Choose catalog of Storage Tanks, choose Search by Property, under Property, look for Facility-Site ID, enter Facility Id and

Search.

Facility ID: 8502526 COUNTY: 6

Facility Status: OPEN Facility Type: A

Type Description: Retail Station

DEP CO: P Score: 31

Score Effective Date: 6/22/2009 Score When Ranked: 30

Operator: ENVIRONMENTAL DIRECTOR

Phone: (904)596-3200 Name Changed: 4/8/2014 Address Changed: 10/5/2010 Section: Not Reported Township: Not Reported Range: Not Reported

Primary Related Party ID: 45875 Primary RP Role: ACCOUNT OWNER

RP Begin Date: 7/30/2009

RP Name: FIRST COAST ENERGY LLP

RP Address1: 7014 A C SKINNER PKWY STE 290 RP Address2: ATTN: STORAGE TANK REGISTRATION

RP City: JACKSONVILLE

RP State: FL

| DATABASE | STATUS | DISTANCE | ELEVATION | MAP ID |
|---|-----------|--------------|---------------------|--------|
| VCP-FL | CLOSED | Subject Site | 7 ft | 395 |
| | SITE NAME | | | ID |
| HARBOUR COVE APARTMENTS BROWNFIELD SITE | | | <u>1</u> , <u>3</u> | 298644 |
| ADDRESS | | | CITY | ZIP |
| 100 NW 9TH TERRACE | | | HALLANDALE | |



COMET Site ID: 298644

District: SED
County: 6 - Broward
Method: Not Reported
Datum: Not Reported
Point Proximity: APPRX
Accuracy: Not Reported
Address 2: Not Reported
Zip +4 Digits: Not Reported

Agency Provided Latitude: 25.9886111111111 Agency Provided Longitude: -80.1583333333333

Object of Interest: CAP_RAP SITE

Open Date: 12/15/2009 Activity Code: BSRA

Activity Description: Brownfields Site Rehabilitation Agreement

Verification Method: Not Reported Verification Date: Not Reported System ID: BF060401001

System: BF

| DATABASE | STATUS | DISTANCE | ELEVATION | MAP ID |
|--------------|--------|--------------|---------------------|--------|
| WDS-MI | Listed | Subject Site | 8 ft | 396 |
| SITE NAME | | | MAPS | ID |
| KELSEY GROUP | | | <u>1</u> , <u>3</u> | 461118 |
| ADDRESS | | | CITY | ZIP |
| 1812 SW 31ST | | | PEMBROOK PARK | 33009 |



URL: http://www.deq.state.mi.us/wdspi/Dashboard.aspx?w=461118

WDS ID: 461118 Site ID: FLG000045599 Legal Name: KELSEY GROUP County: BROWARD

District Type: Not Reported
Mailing Address: 1812 SW 31ST
Mailing City: PEMBROOK PARK

Mailing State: FL Mailing Zip: 33009

Mailing County: BROWARD
Mailing District Type: Not Reported
Agency Provided Latitude: Not Reported
Agency Provided Longitude: Not Reported
Horizontal Collection Method: Not Reported

Is Indian Land (Y/N)?: No Receives All Waste (Y/N)?: No Tires Acres: Not Reported Is Railroad (Y/N)?: No

| DATABASE | STATUS | DISTANCE | ELEVATION | MAP ID |
|------------------------|--------|----------------|---------------------|-----------|
| County-Others-FL | Listed | < 0.01 miles S | 7 ft | 397 |
| SITE NAME | | | MAPS | ID |
| Mark's Body Shop, Inc. | | | <u>1</u> , <u>3</u> | 14152-BRO |
| ADDRESS | | | CITY | ZIP |
| 1853 SW 31ST AVE | | | Pembroke Park | 33009 |

DETAILS

County: Broward

Website: http://dpep.broward.org/Enviros/default.aspx?PossePresentation=FacilityNumberSearch Go to this website and search using the facility number for more site information.

Responsible Agency: Pollution Prevention, Remediation and Air Quality Division of Broward County

Type: Hazardous Material Sites

URL: http://dpep.broward.org/Enviros/default.aspx?PossePresentation=FacilitiesAdvancedSearch URL Instructions: Go to URL, enter Facility Number under EPD Site Number and Click Search.

Facility Number: 14152



| STATUS | DISTANCE | ELEVATION | MAP ID |
|------------------|--|---|-------------------------------|
| Listed | < 0.01 miles W | 7 ft | 398 |
| SITE NAME | | | ID |
| Bob's Barricades | | <u>1</u> , <u>3</u> | 16755-BRO |
| ADDRESS | | CITY | ZIP |
| 2101 SW 31ST AVE | | Hallandale Beach | 33009 |
| | Listed SITE NAME Bob's Barricades ADDRESS | Listed < 0.01 miles W SITE NAME Bob's Barricades ADDRESS | Listed < 0.01 miles W |

County: Broward

Website: http://dpep.broward.org/Enviros/default.aspx?PossePresentation=FacilityNumberSearch Go to this website and search using the facility number for more site information.

Responsible Agency: Pollution Prevention, Remediation and Air Quality Division of Broward County

Type: Hazardous Material Sites

URL: http://dpep.broward.org/Enviros/default.aspx?PossePresentation=FacilitiesAdvancedSearch URL Instructions: Go to URL, enter Facility Number under EPD Site Number and Click Search.

Facility Number: 16755

Alternate Location: 2101 John P. Lyons Lane

| DATABASE | STATUS | DISTANCE | ELEVATION | MAP ID |
|------------------|-----------------------|----------------|---------------|-----------|
| County-Others-FL | Listed | < 0.01 miles W | 7 ft | 398 |
| | SITE NAME | | | ID |
| | Marc Industries, Inc. | | | 03449-BRO |
| ADDRESS | | | CITY | ZIP |
| 2101 SW 31ST AVE | | | Pembroke Park | 33009 |

DETAILS

County: Broward

Website: http://dpep.broward.org/Enviros/default.aspx?PossePresentation=FacilityNumberSearch Go to this website and search using the facility number for more site information.

Responsible Agency: Pollution Prevention, Remediation and Air Quality Division of Broward County

Type: Hazardous Material Sites

URL: http://dpep.broward.org/Enviros/default.aspx?PossePresentation=FacilitiesAdvancedSearch URL Instructions: Go to URL, enter Facility Number under EPD Site Number and Click Search.

Facility Number: 03449



| DATABASE | STATUS | DISTANCE | ELEVATION | MAP ID |
|------------------|-------------------------------------|----------------|---------------------|-----------|
| County-Others-FL | Listed | < 0.01 miles W | 6 ft | 399 |
| | SITE NAME | | | ID |
| Electro Hy | Electro Hydraulic Machinery Company | | <u>1</u> , <u>3</u> | 15822-BRO |
| | ADDRESS | | CITY | ZIP |
| 2501 SW 31ST AVE | | Pembroke Park | 33009 | |

County: Broward

Website: http://dpep.broward.org/Enviros/default.aspx?PossePresentation=FacilityNumberSearch Go to this website and search using the facility number for more site information.

Responsible Agency: Pollution Prevention, Remediation and Air Quality Division of Broward County

Type: Hazardous Material Sites

URL: http://dpep.broward.org/Enviros/default.aspx?PossePresentation=FacilitiesAdvancedSearch URL Instructions: Go to URL, enter Facility Number under EPD Site Number and Click Search.

Facility Number: 15822

Alternate Location: 2501 John P Lyons Lane

| DATABASE | STATUS | DISTANCE | ELEVATION | MAP ID |
|------------------|----------------------|----------------|---------------|-----------|
| County-Others-FL | Listed | < 0.01 miles S | 7 ft | 400 |
| | SITE NAME | | | ID |
| | Interstate Batteries | | | 00832-BRO |
| ADDRESS | | | CITY | ZIP |
| 1855 SW 31ST AVE | | | Pembroke Park | 33009 |

DETAILS

County: Broward

Website: http://dpep.broward.org/Enviros/default.aspx?PossePresentation=FacilityNumberSearch Go to this website and search using the facility number for more site information.

Responsible Agency: Pollution Prevention, Remediation and Air Quality Division of Broward County

Type: Hazardous Material Sites

URL: http://dpep.broward.org/Enviros/default.aspx?PossePresentation=FacilitiesAdvancedSearch URL Instructions: Go to URL, enter Facility Number under EPD Site Number and Click Search.

Facility Number: 00832



| DATABASE | STATUS | DISTANCE | ELEVATION | MAP ID | |
|-----------------------------|-----------------------|----------------|------------------|-----------|--|
| County-Others-FL | Listed | < 0.01 miles E | 5 ft | 401 | |
| | SITE NAME | | | ID | |
| 7- | 7-Eleven Store #25077 | | | 02232-BRO | |
| | ADDRESS | | | ZIP | |
| 747 W HALLANDALE BEACH BLVD | | | Hallandale Beach | 33009 | |
| | DETAILS | | | | |

County: Broward

Website: http://dpep.broward.org/Enviros/default.aspx?PossePresentation=FacilityNumberSearch Go to this website and search using the facility number for more site information.

Responsible Agency: Pollution Prevention, Remediation and Air Quality Division of Broward County

Type: Hazardous Material Sites

URL: http://dpep.broward.org/Enviros/default.aspx?PossePresentation=FacilitiesAdvancedSearch URL Instructions: Go to URL, enter Facility Number under EPD Site Number and Click Search.

Facility Number: 02232

| DATABASE | STATUS | DISTANCE | ELEVATION | MAP ID |
|-----------------------------|--------|----------------|------------------|--------------|
| County-UST-FL | Listed | < 0.01 miles E | 5 ft | 401 |
| SITE NAME | | | MAPS | ID |
| 7-Eleven Store #25077 | | | <u>1, 3</u> | 02232-04-BRO |
| ADDRESS | | | CITY | ZIP |
| 747 W HALLANDALE BEACH BLVD | | | Hallandale Beach | 33009 |



County: Broward

Responsible Agency: Pollution Prevention, Remediation and Air Quality Divisions of Broward County Website: http://dpep.broward.org/Enviros/default.aspx?PossePresentation=FacilitiesAdvancedSearch Website Instructions: Go to URL, under EPD Site Number enter Facility Number and Search.

Facility Number: 02232 DEP ID: 68622586

Alternate Location: Not Reported Tank Number: 02232-04 Install Date: 10/1/1985 Tank Size: 6000

Construction: E. Fiberglass Content: D. Vehicular Diesel Status: B. Removed From Site Location: Underground

| DATABASE | STATUS | DISTANCE | ELEVATION | MAP ID |
|-----------------------------|-----------------------|----------------|------------------|--------------|
| County-UST-FL | Listed | < 0.01 miles E | 5 ft | 401 |
| SITE NAME | | | MAPS | ID |
| 7- | 7-Eleven Store #25077 | | | 02232-03-BRO |
| ADDRESS | | | CITY | ZIP |
| 747 W HALLANDALE BEACH BLVD | | | Hallandale Beach | 33009 |

DETAILS

County: Broward

Responsible Agency: Pollution Prevention, Remediation and Air Quality Divisions of Broward County Website: http://dpep.broward.org/Enviros/default.aspx?PossePresentation=FacilitiesAdvancedSearch Website Instructions: Go to URL, under EPD Site Number enter Facility Number and Search.

Facility Number: 02232 DEP ID: 68622586

Alternate Location: Not Reported Tank Number: 02232-03 Install Date: 10/1/1985 Tank Size: 6000

Construction: E. Fiberglass Content: B. Unleaded Gasoline Status: B. Removed From Site Location: Underground



| DATABASE | STATUS | DISTANCE | ELEVATION | MAP ID |
|-----------------------------|-----------------------|----------------|---------------------|--------------|
| County-UST-FL | Listed | < 0.01 miles E | 5 ft | 401 |
| SITE NAME | | | MAPS | ID |
| 7- | 7-Eleven Store #25077 | | <u>1</u> , <u>3</u> | 02232-02-BRO |
| ADDRESS | | CITY | ZIP | |
| 747 W HALLANDALE BEACH BLVD | | | Hallandale Beach | 33009 |
| DETAILS | | | | |

County: Broward

Responsible Agency: Pollution Prevention, Remediation and Air Quality Divisions of Broward County Website: http://dpep.broward.org/Enviros/default.aspx?PossePresentation=FacilitiesAdvancedSearch Website Instructions: Go to URL, under EPD Site Number enter Facility Number and Search.

Facility Number: 02232 DEP ID: 68622586

Alternate Location: Not Reported Tank Number: 02232-02 Install Date: 10/1/1985 Tank Size: 10000

Construction: E. Fiberglass Content: B. Unleaded Gasoline Status: B. Removed From Site Location: Underground

| DATABASE | STATUS | DISTANCE | ELEVATION | MAP ID |
|-----------------------------|--------|----------------|---------------------|--------------|
| County-UST-FL | Listed | < 0.01 miles E | 5 ft | 401 |
| SITE NAME | | | MAPS | ID |
| 7-Eleven Store #25077 | | | <u>1</u> , <u>3</u> | 02232-01-BRO |
| ADDRESS | | | CITY | ZIP |
| 747 W HALLANDALE BEACH BLVD | | | Hallandale Beach | 33009 |



County: Broward

Responsible Agency: Pollution Prevention, Remediation and Air Quality Divisions of Broward County Website: http://dpep.broward.org/Enviros/default.aspx?PossePresentation=FacilitiesAdvancedSearch Website Instructions: Go to URL, under EPD Site Number enter Facility Number and Search.

Facility Number: 02232 DEP ID: 68622586

Alternate Location: Not Reported Tank Number: 02232-01 Install Date: 10/1/1985 Tank Size: 10000

Construction: E. Fiberglass Content: B. Unleaded Gasoline Status: B. Removed From Site Location: Underground

| DATABASE | STATUS | DISTANCE | ELEVATION | MAP ID |
|-----------------------------|--------|----------------|------------------|--------------|
| County-UST-FL | Listed | < 0.01 miles E | 5 ft | 401 |
| SITE NAME | | | MAPS | ID |
| 7-Eleven Store #25077 | | | <u>1, 3</u> | 02232-07-BRO |
| ADDRESS | | | CITY | ZIP |
| 747 W HALLANDALE BEACH BLVD | | | Hallandale Beach | 33009 |

DETAILS

County: Broward

Responsible Agency: Pollution Prevention, Remediation and Air Quality Divisions of Broward County Website: http://dpep.broward.org/Enviros/default.aspx?PossePresentation=FacilitiesAdvancedSearch Website Instructions: Go to URL, under EPD Site Number enter Facility Number and Search.

Facility Number: 02232 DEP ID: 68622586

Alternate Location: Not Reported Tank Number: 02232-07

Install Date: 7/29/2005
Tank Size: 10000
Construction: E. Fiberglass

Construction: E. Fiberglass
Content: B. Unleaded Gasoline

Status: 1. Installation / Modification; Out-of-Service

Location: Underground



| DATABASE | STATUS | DISTANCE | ELEVATION | MAP ID |
|-----------------------------|-----------------------|----------------|---------------------|--------------|
| County-UST-FL | Listed | < 0.01 miles E | 5 ft | 401 |
| SITE NAME | | | MAPS | ID |
| 7- | 7-Eleven Store #25077 | | <u>1</u> , <u>3</u> | 02232-06-BRO |
| ADDRESS | | CITY | ZIP | |
| 747 W HALLANDALE BEACH BLVD | | | Hallandale Beach | 33009 |
| DETAILS | | | | |

County: Broward

Responsible Agency: Pollution Prevention, Remediation and Air Quality Divisions of Broward County Website: http://dpep.broward.org/Enviros/default.aspx?PossePresentation=FacilitiesAdvancedSearch Website Instructions: Go to URL, under EPD Site Number enter Facility Number and Search.

Facility Number: 02232 DEP ID: 68622586

Alternate Location: Not Reported Tank Number: 02232-06 Install Date: 7/29/2005 Tank Size: 10000

Construction: E. Fiberglass Content: B. Unleaded Gasoline

Status: 1. Installation / Modification; Out-of-Service

Location: Underground

| DATABASE | STATUS | DISTANCE | ELEVATION | MAP ID |
|-----------------------------|--------|----------------|------------------|--------------|
| County-UST-FL | Listed | < 0.01 miles E | 5 ft | 401 |
| SITE NAME | | | MAPS | ID |
| 7-Eleven Store #25077 | | | <u>1, 3</u> | 02232-05-BRO |
| ADDRESS | | | CITY | ZIP |
| 747 W HALLANDALE BEACH BLVD | | | Hallandale Beach | 33009 |



County: Broward

Responsible Agency: Pollution Prevention, Remediation and Air Quality Divisions of Broward County Website: http://dpep.broward.org/Enviros/default.aspx?PossePresentation=FacilitiesAdvancedSearch Website Instructions: Go to URL, under EPD Site Number enter Facility Number and Search.

Facility Number: 02232 DEP ID: 68622586

Alternate Location: Not Reported Tank Number: 02232-05 Install Date: 7/29/2005 Tank Size: 10000

Construction: E. Fiberglass Content: B. Unleaded Gasoline

Status: 1. Installation / Modification; Out-of-Service

Location: Underground

| DATABASE | STATUS | DISTANCE | ELEVATION | MAP ID |
|-------------------------------|-----------|----------------|-------------|---------|
| ENF-Tanks-FL | Listed | < 0.01 miles E | 5 ft | 401 |
| | SITE NAME | | MAPS | ID |
| 7-ELEVEN FOOD STORE #25077-33 | | | <u>1, 3</u> | 8622586 |
| ADDRESS | | | CITY | ZIP |
| 747 W HALLANDALE BEACH BLVD | | | HALLANDALE | 33009 |



Facility ID: 8622586 County Name: Broward Activity Office: TKBWNR DEP Contractor Owned: N Longitude: -80.159166666667 Latitude: 25.983333333333333

Activity Name: Document Management Activity Opened Date: 4/22/2010 Activity Closed Date: 4/22/2010 Evaluation Result: Complete Inspector Name: Gomez, Alfred E.

Underground Storage Tank (UST): Not Reported Aboveground Storage Tank (AST): Not Reported

Mineral Acid Tank (MAT): Not Reported

Project Description: Incident

Activity Name: Document Management Activity Opened Date: 4/27/2010 Activity Closed Date: 4/27/2010 Evaluation Result: Complete Inspector Name: Gomez, Alfred E.

Underground Storage Tank (UST): Not Reported Aboveground Storage Tank (AST): Not Reported

Mineral Acid Tank (MAT): Not Reported

Project Description: Incident

Activity Name: Document Management

| DATABASE | STATUS | DISTANCE | ELEVATION | MAP ID |
|-------------------------------|--------|----------------|---------------------|---------|
| Hist-ENF-Tanks-FL | Listed | < 0.01 miles E | 5 ft | 401 |
| SITE NAME | | | MAPS | ID |
| 7-Eleven Food Store #25077-33 | | | <u>1</u> , <u>3</u> | 8622586 |
| ADDRESS | | | CITY | ZIP |
| 747 W HALLANDALE BEACH BLVD | | | HALLANDALE | 33009 |



Project Num and Description Details: 256992 Discharge Project
Hist-ENF-Tanks-FL ID: c615c7fb-830d-4a4a-85b7-211c255568d8
Activity Code Description Detail: IRFR Incident Report Form Received

Date Done Detail: 09-10-2004 Evaluation Detail: Not Reported

Fac Name Detail: 7-Eleven Food Store #25077-33

Hist-ENF-Tanks-FL ID: c615c7fb-830d-4a4a-85b7-211c255568d8 Activity Code Description Detail: TCI Tank Annual Compliance Inspection

Date Done Detail: 03-16-2004 Evaluation Detail: In-Compliance

Fac Name Detail: 7-Eleven Food Store #25077-33

Hist-ENF-Tanks-FL ID: 65d3bca8-b0b9-4932-860a-b1e9467a18f2
Activity Code Description Detail: DRFR Discharge Report Form Received

Date Done Detail: 09-21-2005 Evaluation Detail: Not Reported

Fac Name Detail: 7-Eleven Food Store #25077-33

Hist-ENF-Tanks-FL ID: 65d3bca8-b0b9-4932-860a-b1e9467a18f2

Activity Code Description Detail: DCCR Discharge Confirmed - 770 Cu Required

Date Done Detail: 09-22-2005 Evaluation Detail: Not Reported

Fac Name Detail: 7-Eleven Food Store #25077-33

Hist-ENF-Tanks-FL ID: 65d3bca8-b0b9-4932-860a-b1e9467a18f2

Activity Code Description Detail: TCDI Tank Compliance/Discharge Inpsection

| DATABASE | STATUS | DISTANCE | ELEVATION | MAP ID |
|-------------------------------|--------|----------------|---------------------|---------|
| Lust-Closed-FL | Closed | < 0.01 miles E | 5 ft | 401 |
| SITE NAME | | | MAPS | ID |
| 7-ELEVEN FOOD STORE #25077-33 | | | <u>1</u> , <u>3</u> | 8622586 |
| ADDRESS | | CITY | ZIP | |
| 747 W HALLANDALE BEACH BLVD | | HALLANDALE | 33009 | |



Discharge Information

Oculus URL: http://depedms.dep.state.fl.us/Oculus/servlet/login?action=login

URL Instructions: Go to URL, Choose catalog of Storage Tanks, choose Search by Property, under Property, look for Facility-Site ID, enter Facility Id and

Search.

Facility ID: 8622586 District: SED County Code: 6

County Name: BROWARD Facility Status: OPEN Facility Type: A

Facility Type Description: Retail Station Discharge Combined With: Not Reported

Discharge Date: 1/15/1987

Discharge Cleanup Status: SRCR - SRCR COMPLETE

Discharge Cleanup Status Date: 4/22/1996 Cleanup Work Status: COMPLETED Cleanup Required: R - CLEANUP REQUIRED

Information Source: E - EDI

Other Source: Not Reported
Eligibility Indicator: E - ELIGIBLE

Site Mgr: Not Reported

Site Mgr End Date: Not Reported Tank Office: Not Reported Rank: Not Reported

SCORE: 30

Score Effective Date: 5/16/2006

Discharge Combined With: Not Reported

| DATABASE | STATUS | DISTANCE | ELEVATION | MAP ID |
|-------------------------------|--------|----------------|---------------------|---------|
| UST2-FL | Listed | < 0.01 miles E | 5 ft | 401 |
| SITE NAME | | | MAPS | ID |
| 7-ELEVEN FOOD STORE #25077-33 | | | <u>1</u> , <u>3</u> | 8622586 |
| ADDRESS | | | CITY | ZIP |
| 747 W HALLANDALE BEACH BLVD | | | HALLANDALE | 33009 |



Facility Information

URL: http://www.dep.state.fl.us/waste/categories/tanks/pages/first_inst.htm URL Instructions: Go to URL, Open First Portal, and Search in Cover Page Report.

Facility ID: 8622586 County: BROWARD

Facility Type: Retail Station (A) DEP Contractor Owned: CTY Facility Status: OPEN

Facility Determination: Double Wall (DW)

Total Number of Tanks: 3

Total Number of Single Walled Tanks: 0
Total Number of Double Walled Tanks: 3
Total Number of Aboveground Storage Tanks: 0
Number of AST Single Walled Tanks: 0
Number of AST Double Walled Tanks: 0
Total Number of Underground Storage Tanks: 3
Number of UST Single Walled Tanks: 0
Number of UST Double Walled Tanks: 3

Additional Tank Information Tank location: Underground

Alias: 5 Gallons: 10000

Content: Unleaded Gas (B)
Install Date: 07/01/2005
Tank Status: In Service (U)
More Details Link

| DATABASE | STATUS | DISTANCE | ELEVATION | MAP ID |
|-------------------------------|--------|----------------|---------------------|---------|
| UST-FL | Listed | < 0.01 miles E | 5 ft | 401 |
| SITE NAME | | | MAPS | ID |
| 7-ELEVEN FOOD STORE #25077-33 | | | <u>1</u> , <u>3</u> | 8622586 |
| ADDRESS | | | CITY | ZIP |
| 747 W HALLANDALE BEACH BLVD | | | HALLANDALE | 33009 |



Facility and Tank

Oculus URL: http://depedms.dep.state.fl.us/Oculus/servlet/login?action=login

URL Instructions: Go to URL, Choose catalog of Storage Tanks, choose Search by Property, under Property, look for Facility-Site ID, enter Facility Id and

Search.

Facility ID: 8622586 COUNTY: 6

Facility Status: OPEN Facility Type: A

Type Description: Retail Station

DEP CO: C Score: 30

Score Effective Date: 5/16/2006 Score When Ranked: Not Reported

Operator: CATHY WISE Phone: (407)532-2037 Name Changed: 4/23/2008 Address Changed: 8/30/2006

Section: 28 Township: 23 Range: 42

Primary Related Party ID: 20385 Primary RP Role: ACCOUNT OWNER

RP Begin Date: 5/20/1994

RP Name: 7-ELEVEN INC - GASOLINE COMP DEPT 0148

RP Address1: PO BOX 711

RP Address2: ATTN: FL REGION COMPLIANCE MGR

RP City: DALLAS RP State: TX

| DATABASE | STATUS | DISTANCE | ELEVATION | MAP ID |
|------------------|--------|--------------|---------------------|--------------|
| CF-FL | Listed | 0.01 miles W | 5 ft | 402 |
| SITE NAME | | | MAPS | ID |
| MARVINS CLEANERS | | | <u>1</u> , <u>3</u> | 000069501066 |
| ADDRESS | | | CITY | ZIP |
| 3030 JOHNSON ST | | | HOLLYWOOD | |



Program Site ID: 000069501066 Name: MARVINS CLEANERS

Program Area: Drycleaning (State Funded)

Office / District: SED County: Broward Offsite Contamination: Y

Project Manager: JEANBAPTISTE, WALSTA

Priority Score: Not Reported Remediation Status: Active Date Known Off-Site: Not Reported

Datum: 3

Collection Method: WGPS

Program Eligible? (Y/N): Not Reported Program Ineligible? (Y/N): Not Reported Agency Provided Longitude: -80.1688859444445 Agency Provided Latitude: 26.0182886944444

| DATABASE | STATUS | DISTANCE | ELEVATION | MAP ID |
|------------------|-------------------|--------------|---------------------|-----------|
| County-Others-FL | Listed | 0.01 miles W | 5 ft | 402 |
| | SITE NAME | | | ID |
| | Marvin's Cleaners | | <u>1</u> , <u>3</u> | 01888-BRO |
| ADDRESS | | | CITY | ZIP |
| 3030 JOHNSON ST | | Hollywood | 33021 | |

DETAILS

County: Broward

Website: http://dpep.broward.org/Enviros/default.aspx?PossePresentation=FacilityNumberSearch Go to this website and search using the facility number for more site information.

Responsible Agency: Pollution Prevention, Remediation and Air Quality Division of Broward County

Type: Hazardous Material Sites

URL: http://dpep.broward.org/Enviros/default.aspx?PossePresentation=FacilitiesAdvancedSearch URL Instructions: Go to URL, enter Facility Number under EPD Site Number and Click Search.

Facility Number: 01888



| STATUS | DISTANCE | ELEVATION | MAP ID |
|------------------|---|--|--|
| Listed | 0.01 miles W | 5 ft | 402 |
| SITE NAME | | | ID |
| MARVINS CLEANERS | | | 0017-BRO |
| ADDRESS | | | ZIP |
| 3030 JOHNSON ST | | | 33021 |
| | Listed SITE NAME ARVINS CLEANERS ADDRESS | Listed 0.01 miles W SITE NAME ARVINS CLEANERS ADDRESS | Listed 0.01 miles W 5 ft SITE NAME MAPS ARVINS CLEANERS 1, 3 ADDRESS CITY |

County: Broward

Responsible Agency: Pollution Prevention Remediation and Air Quality Division of Broward County

Report Type: Semi-Annual Inventory Report on Contaminated Locations

Site Number: 0017 Site Number Big: OT-0017 Job ID: Not Reported

DEP Facility Number: 069501066 Program Type: DRY-CLEAN Facility Type: DRY CLEANER Pollutant: CHLORINATED Lead Agency: DEP

Active: Y

X-Coordinate: Not Reported Y-Coordinate: Not Reported

Agency Provided Longitude: Not Reported Agency Provided Latitude: Not Reported

| DATABASE | STATUS | DISTANCE | ELEVATION | MAP ID |
|------------------|-----------|--------------|---------------------|--------|
| County-Others-FL | Listed | 0.01 miles W | 5 ft | 402 |
| | SITE NAME | | | ID |
| MARVINS CLEANERS | | | <u>1</u> , <u>3</u> | 17-BRO |
| ADDRESS | | CITY | ZIP | |
| 3030 JOHNSON ST | | | Hollywood | 33021 |



County: Broward

Responsible Agency: Pollution Prevention Remediation and Air Quality Division of Broward County

Report Type: Semi-Annual Inventory Report on Contaminated Locations

Site Number: 17

Site Number Big: OT-0017

Job ID: 16104039

DEP Facility Number: 69501066 Program Type: DRY-CLEAN Facility Type: Dry Cleaner Pollutant: Chlorinated Lead Agency: DEP

Active: Y

X-Coordinate: 929171.443107158 Y-Coordinate: 613135.082569882

Agency Provided Longitude: -80.1686999497 Agency Provided Latitude: -80.1686999497

| DATABASE | STATUS | DISTANCE | ELEVATION | MAP ID |
|------------------|--------|--------------|---------------------|--------------|
| HWM-FL | Listed | 0.01 miles W | 5 ft | 402 |
| SITE NAME | | | MAPS | ID |
| Marvins Cleaners | | | <u>1</u> , <u>3</u> | FLD059858167 |
| ADDRESS | | | CITY | ZIP |
| 3030 Johnson St | | | Hollywood | 33021 |



Status URL: Not Reported

Oculus URL: http://depedms.dep.state.fl.us/Oculus/servlet/login?action=login

Search URL Instructions: Go to URL, choose Catalog of Hazardous Waste, choose search by property, under property, look for Facility-Site ID, enter EPA

ID and search.

EPA ID: FLD059858167 Location ID: 133736 Site ID: 51650 Handler: NHR

District Office Code: SED District Office: Southeast District

County: 6

Contact: Not Reported Phone: Not Reported OOIC: HANDL

Relation Feature: APPRX Facility Inspection Type: NHR-CEI Last Inspection Date: 6/21/2011 Status: NOT REVIEWED

Datum: NAD83

Collection Method: GGPS
Collection Name: INITIAL LOAD
Collection Date: 12/18/1997
Collection Affiliate: DEP
Collection Program: HW
Coordinate Accuracy: 4
Map Source: Not Reported

Map Scale: 0

Verification Method: Not Reported

| DATABASE | STATUS | DISTANCE | ELEVATION | MAP ID |
|----------------------------------|--------|--------------|---------------------|--------------|
| HWM-FL | Listed | 0.01 miles W | 5 ft | 402 |
| SITE NAME | | | MAPS | ID |
| Florida DEP DSCP D061 #069501066 | | | <u>1</u> , <u>3</u> | FLR000031617 |
| ADDRESS | | | CITY | ZIP |
| 3030 Johnson St # DC | | | Hollywood | 33021 |



 $Status\ URL:\ https://fldeploc.dep.state.fl.us/www_rcra/reports/genhistory.asp?epaid=FLR000031617\&name=Florida\%20DEP\%20DSCP\%20D061\%20Berner (Status) asp?epaid=FLR000031617\&name=Florida\%20DEP\%20DSCP\%20D061\%20Berner (Status) asp?epaid=FLR000031617\&name=Florida\%20DEP\%20DSCP\%20D061\%20Berner (Status) asp?epaid=FLR000031617\&name=Florida\%20DEP\%20DSCP\%20D061\%20Berner (Status) asp?epaid=FLR000031617\&name=Florida\%20DEP\%20DSCP\%20D061\%20Berner (Status) asp?epaid=FLR000031617\&name=Florida\%20DEP\%20DSCP\%20D061\%20Berner (Status) asp. A status asp. A status$

Oculus URL: http://depedms.dep.state.fl.us/Oculus/servlet/login?action=login

Search URL Instructions: Go to URL, choose Catalog of Hazardous Waste, choose search by property, under property, look for Facility-Site ID, enter EPA

ID and search.

EPA ID: FLR000031617 Location ID: 154263 Site ID: 36524 Handler: CES

District Office Code: SED District Office: Southeast District

County: 6

Contact: William Linn Phone: Not Reported OOIC: HANDL Relation Feature: VICIN

Relation Feature: VICIN

Facility Inspection Type: Not Reported Last Inspection Date: Not Reported

Status: NOT REVIEWED

Datum: NAD83

Collection Method: ADDM
Collection Name: INITIAL LOAD
Collection Date: 6/10/1997
Collection Affiliate: DEP
Collection Program: HW
Coordinate Accuracy: 4
Map Source: Not Reported

Map Scale: 0

Verification Method: Not Reported

| DATABASE | STATUS | DISTANCE | ELEVATION | MAP ID |
|----------------------|--------|--------------|---------------------|--------------|
| RCRA-CESQG-US | Listed | 0.01 miles W | 5 ft | 402 |
| SITE NAME | | | MAPS | ID |
| AUTOMOTIVE ART STORE | | | <u>1</u> , <u>3</u> | FLT060076585 |
| ADDRESS | | | CITY | ZIP |
| 3030 JOHNSON ST | | | HOLLYWOOD | 330215537 |



Additional details may be found online using the following link:

http://oaspub.epa.gov/enviro/fii_query_dtl.disp_program_facility?pgm_sys_id_in=FLT060076585&pgm_sys_acrnm_in=RCRAINFO

Source Type: Emergency Generator Status Universe: CEG

Generator Status: Conditionally Exempt Small Quantity Generator

Active Site Indicator: H----In Handler Universes: Y In a Universe: Y Short Term Generator: Y

Short Term Generator: Y
Importer Activity: N
Mixed Waste Generator: N
Transporter Activity: N
Transfer Facility: N
Recycler Activity: N
Onsite Burner Exemption: N

Furnace Exemption: N Underground Injection Activity: N Receives Waste From Off-site: N

Universal Waste: N

Universal Waste Destination Facility: N

Used Oil Universe: NNNNNNN Federal Universal Waste: N

Active Site Federally Regulated TSDF: -----

Active Site Converter TSDF: ----Active Site State Regulated TSDF: ------

Federal Indicator: ---

Hazardous Secondary Material Indicator: N

| DATABASE | STATUS | DISTANCE | ELEVATION | MAP ID |
|----------------------------------|--------|--------------|---------------------|--------------|
| RCRA-CESQG-US | Listed | 0.01 miles W | 5 ft | 402 |
| SITE NAME | | | MAPS | ID |
| FLORIDA DEP DSCP D061 #069501066 | | | <u>1</u> , <u>3</u> | FLR000031617 |
| ADDRESS | | | CITY | ZIP |
| 3030 JOHNSON ST # DC | | | HOLLYWOOD | 330215537 |



Additional details may be found online using the following link:

http://oaspub.epa.gov/enviro/fii_query_dtl.disp_program_facility?pgm_sys_id_in=FLR000031617&pgm_sys_acrnm_in=RCRAINFO

Source Type: Notification Generator Status Universe: CEG

Generator Status: Conditionally Exempt Small Quantity Generator

NAICS1: DRYCLEANING AND LAUNDRY SERVICES (EXCEPT COIN-OPERATED)

Active Site Indicator: H----

Owner Name: RMS PROPERTY IN C/O GREENBERG

Operator Name: FLORIDA DEP

In Handler Universes: Y

In a Universe: Y

Short Term Generator: N Importer Activity: N Mixed Waste Generator: N Transporter Activity: N Transfer Facility: N Recycler Activity: N Onsite Burner Exemption: N Furnace Exemption: N

Underground Injection Activity: N Receives Waste From Off-site: N

Universal Waste: N

Universal Waste Destination Facility: N Used Oil Universe: NNNNNNN

Federal Universal Waste: N

Active Site Federally Regulated TSDF: -----

Active Site Converter TSDF: -----

| DATABASE | STATUS | DISTANCE | ELEVATION | MAP ID |
|------------------|-----------|--------------|---------------------|--------------|
| RCRA-NON-US | Listed | 0.01 miles W | 5 ft | 402 |
| | SITE NAME | | | ID |
| MARVINS CLEANERS | | | <u>1</u> , <u>3</u> | FLD059858167 |
| ADDRESS | | | CITY | ZIP |
| 3030 JOHNSON ST | | | HOLLYWOOD | 33021 |



Additional details may be found online using the following link:

http://oaspub.epa.gov/enviro/fii_query_dtl.disp_program_facility?pgm_sys_id_in=FLD059858167&pgm_sys_acrnm_in=RCRAINFO

Source Type: Implementer Generator Status Universe: N Generator Status: Non-Generator Active Site Indicator: ----Owner Name: MARVIN SMITH

In Handler Universes: N

Short Term Generator: N

In a Universe: N

Importer Activity: N Mixed Waste Generator: N Transporter Activity: N Transfer Facility: N Recycler Activity: N

Onsite Burner Exemption: N
Furnace Exemption: N

Underground Injection Activity: N Receives Waste From Off-site: N

Universal Waste: N

Universal Waste Destination Facility: N

Used Oil Universe: NNNNNNN Federal Universal Waste: N

Active Site Converter TSDF:

Active Site Converter TSDF: ----Active Site State Regulated TSDF: ------

Federal Indicator: --More Details Link

| DATABASE | STATUS | DISTANCE | ELEVATION | MAP ID |
|----------------------------|--------|--------------|---------------------|---------|
| UST-FL | Listed | 0.01 miles S | 5 ft | 403 |
| SITE NAME | | | MAPS | ID |
| WINN DIXIE MARKET PLACE | | | <u>1</u> , <u>3</u> | 8733107 |
| ADDRESS | | | CITY | ZIP |
| 1055 W HALLANDALE BCH BLVD | | | HALLANDALE | 33009 |



Facility and Tank

Oculus URL: http://depedms.dep.state.fl.us/Oculus/servlet/login?action=login

URL Instructions: Go to URL, Choose catalog of Storage Tanks, choose Search by Property, under Property, look for Facility-Site ID, enter Facility Id and

Search.

Facility ID: 8733107 COUNTY: 6

Facility Status: CLOSED

Facility Type: C

Type Description: Fuel user/Non-retail

DEP CO: P

Score: Not Reported

Score Effective Date: Not Reported Score When Ranked: Not Reported

Operator: Not Reported Phone: Not Reported

Name Changed: Not Reported Address Changed: Not Reported

Section: Not Reported Township: Not Reported Range: Not Reported

Primary Related Party ID: Not Reported Primary RP Role: Not Reported

RP Begin Date: Not Reported
RP Name: Not Reported
RP Address1: Not Reported
RP Address2: Not Reported
RP City: Not Reported
RP State: Not Reported
More Details Link

| DATABASE | STATUS | DISTANCE | ELEVATION | MAP ID |
|------------------|------------------------|--------------|---------------|-----------|
| County-Others-FL | Listed | 0.01 miles S | 7 ft | 404 |
| | SITE NAME | | | ID |
| EI | El Camino Auto Service | | | 13047-BRO |
| ADDRESS | | | CITY | ZIP |
| 1873 SW 31ST AVE | | | Pembroke Park | 33009 |



County: Broward

Website: http://dpep.broward.org/Enviros/default.aspx?PossePresentation=FacilityNumberSearch Go to this website and search using the facility number

for more site information.

Responsible Agency: Pollution Prevention, Remediation and Air Quality Division of Broward County

Type: Hazardous Material Sites

URL: http://dpep.broward.org/Enviros/default.aspx?PossePresentation=FacilitiesAdvancedSearch URL Instructions: Go to URL, enter Facility Number under EPD Site Number and Click Search.

Facility Number: 13047

Alternate Location: Not Reported

| DATABASE | STATUS | DISTANCE | ELEVATION | MAP ID |
|----------------------------------|-----------|--------------|---------------------|-----------|
| County-Others-FL | Listed | 0.01 miles W | 5 ft | 405 |
| | SITE NAME | | | ID |
| A Florida Radiator Service, Inc. | | | <u>1</u> , <u>3</u> | 10526-BRO |
| ADDRESS | | CITY | ZIP | |
| 2401 SW 31ST AVE | | | Pembroke Park | 33009 |

DETAILS

County: Broward

Website: http://dpep.broward.org/Enviros/default.aspx?PossePresentation=FacilityNumberSearch Go to this website and search using the facility number for more site information.

Responsible Agency: Pollution Prevention, Remediation and Air Quality Division of Broward County

Type: Hazardous Material Sites

URL: http://dpep.broward.org/Enviros/default.aspx?PossePresentation=FacilitiesAdvancedSearch URL Instructions: Go to URL, enter Facility Number under EPD Site Number and Click Search.

Facility Number: 10526

| DATABASE | STATUS | DISTANCE | ELEVATION | MAP ID |
|------------------|--------|---------------------|-----------|--------|
| County-Others-FL | Listed | 0.01 miles W | 5 ft | 405 |
| SITE NAME | | | MAPS | ID |
| Eurodreams, Inc. | | <u>1</u> , <u>3</u> | 10730-BRO | |
| ADDRESS | | CITY | ZIP | |
| 2401 SW 31ST AVE | | Pembroke Park | 33009 | |



County: Broward

Website: http://dpep.broward.org/Enviros/default.aspx?PossePresentation=FacilityNumberSearch Go to this website and search using the facility number

for more site information.

Responsible Agency: Pollution Prevention, Remediation and Air Quality Division of Broward County

Type: Hazardous Material Sites

URL: http://dpep.broward.org/Enviros/default.aspx?PossePresentation=FacilitiesAdvancedSearch URL Instructions: Go to URL, enter Facility Number under EPD Site Number and Click Search.

Facility Number: 10730

Alternate Location: Not Reported

| DATABASE | STATUS | DISTANCE | ELEVATION | MAP ID |
|---------------------------------|--------|---------------------|-----------|--------|
| County-Others-FL | Listed | 0.01 miles W | 5 ft | 405 |
| SITE NAME | | | MAPS | ID |
| Chuck's Paint & Body Shop, Inc. | | <u>1</u> , <u>3</u> | 02528-BRO | |
| ADDRESS | | CITY | ZIP | |
| 2401 SW 31ST AVE | | Pembroke Park | 33009 | |

DETAILS

County: Broward

Website: http://dpep.broward.org/Enviros/default.aspx?PossePresentation=FacilityNumberSearch Go to this website and search using the facility number for more site information.

Responsible Agency: Pollution Prevention, Remediation and Air Quality Division of Broward County

Type: Hazardous Material Sites

URL: http://dpep.broward.org/Enviros/default.aspx?PossePresentation=FacilitiesAdvancedSearch URL Instructions: Go to URL, enter Facility Number under EPD Site Number and Click Search.

Facility Number: 02528

| DATABASE | STATUS | DISTANCE | ELEVATION | MAP ID |
|--------------------|--------|---------------|-----------|--------|
| County-Others-FL | Listed | 0.01 miles W | 5 ft | 405 |
| SITE NAME | | | MAPS | ID |
| Carlos D Caprirolo | | <u>1, 3</u> | 15100-BRO | |
| ADDRESS | | CITY | ZIP | |
| 2401 SW 31ST AVE | | Pembroke Park | 33009 | |



County: Broward

Website: http://dpep.broward.org/Enviros/default.aspx?PossePresentation=FacilityNumberSearch Go to this website and search using the facility number

for more site information.

Responsible Agency: Pollution Prevention, Remediation and Air Quality Division of Broward County

Type: Hazardous Material Sites

URL: http://dpep.broward.org/Enviros/default.aspx?PossePresentation=FacilitiesAdvancedSearch URL Instructions: Go to URL, enter Facility Number under EPD Site Number and Click Search.

Facility Number: 15100

Alternate Location: 2401 JOHN P LYONS LN, B 17-18

| DATABASE | STATUS | DISTANCE | ELEVATION | MAP ID |
|--------------------|--------|---------------------|-----------|--------|
| County-Others-FL | Listed | 0.01 miles W | 5 ft | 405 |
| SITE NAME | | | MAPS | ID |
| Osborne Automotive | | <u>1</u> , <u>3</u> | 10732-BRO | |
| ADDRESS | | CITY | ZIP | |
| 2401 SW 31ST AVE | | Pembroke Park | 33009 | |

DETAILS

County: Broward

Website: http://dpep.broward.org/Enviros/default.aspx?PossePresentation=FacilityNumberSearch Go to this website and search using the facility number for more site information.

Responsible Agency: Pollution Prevention, Remediation and Air Quality Division of Broward County

Type: Hazardous Material Sites

URL: http://dpep.broward.org/Enviros/default.aspx?PossePresentation=FacilitiesAdvancedSearch URL Instructions: Go to URL, enter Facility Number under EPD Site Number and Click Search.

Facility Number: 10732

| DATABASE | STATUS | DISTANCE | ELEVATION | MAP ID |
|------------------|--------|---------------|-----------|--------|
| Lust-Closed-FL | Closed | 0.01 miles W | 5 ft | 405 |
| SITE NAME | | | MAPS | ID |
| 95 WAREHOUSE LTD | | <u>1, 3</u> | 8942651 | |
| ADDRESS | | CITY | ZIP | |
| 2401 SW 31ST AVE | | PEMBROKE PARK | 33009 | |



Discharge Information

Oculus URL: http://depedms.dep.state.fl.us/Oculus/servlet/login?action=login

URL Instructions: Go to URL, Choose catalog of Storage Tanks, choose Search by Property, under Property, look for Facility-Site ID, enter Facility Id and

Search.

Facility ID: 8942651 District: SED County Code: 6

County Name: BROWARD Facility Status: CLOSED

Facility Type: C

Facility Type Description: Fuel user/Non-retail Discharge Combined With: Not Reported

Discharge Date: 12/1/1988

Discharge Cleanup Status: SRCR - SRCR COMPLETE

Discharge Cleanup Status Date: 11/19/2010 Cleanup Work Status: COMPLETED Cleanup Required: R - CLEANUP REQUIRED

Information Source: E - EDI

Other Source: Not Reported Eligibility Indicator: E - ELIGIBLE

Site Mgr: MICKLE_FG Site Mgr End Date: 11/19/2010

Tank Office: PCLP6 - BROWARD CNTY ENVIRONMENTAL PROTECTION DEPT

Rank: 1795 SCORE: 60

Score Effective Date: 11/10/2003

| DATABASE | STATUS | DISTANCE | ELEVATION | MAP ID |
|------------------|--------|--------------|---------------------|---------|
| UST-FL | Listed | 0.01 miles W | 5 ft | 405 |
| SITE NAME | | | MAPS | ID |
| 95 WAREHOUSE LTD | | | <u>1</u> , <u>3</u> | 8942651 |
| ADDRESS | | | CITY | ZIP |
| 2401 SW 31ST AVE | | | PEMBROKE PARK | 33009 |



Facility and Tank

Oculus URL: http://depedms.dep.state.fl.us/Oculus/servlet/login?action=login

URL Instructions: Go to URL, Choose catalog of Storage Tanks, choose Search by Property, under Property, look for Facility-Site ID, enter Facility Id and

Search.

Facility ID: 8942651 COUNTY: 6

Facility Status: CLOSED

Facility Type: C

Type Description: Fuel user/Non-retail

DEP CO: P Score: 60

Score Effective Date: 11/10/2003 Score When Ranked: 60 Operator: 95 WAREHOUSE LTD

Phone: Not Reported

Name Changed: Not Reported Address Changed: Not Reported

Section: 29 Township: 51S Range: 42E

Primary Related Party ID: 47

Primary RP Role: ACCOUNT OWNER

RP Begin Date: 5/20/1994

RP Name: BERGER 95 WAREHOUSE LTD

RP Address1: 5850 SW 94TH ST RP Address2: Not Reported

RP City: MIAMI RP State: FL

| DATABASE | STATUS | DISTANCE | ELEVATION | MAP ID |
|--------------------------|--------|--------------|-----------|--------|
| AST2-FL | Listed | 0.01 miles E | 12 ft | 406 |
| SITE NAME | | | MAPS | ID |
| HOLLYWOOD CITY-CITY HALL | | <u>1, 3</u> | 9800046 | |
| ADDRESS | | CITY | ZIP | |
| 2600 HOLLYWOOD BLVD | | HOLLYWOOD | 33020 | |



Facility Information

URL: http://www.dep.state.fl.us/waste/categories/tanks/pages/first_inst.htm URL Instructions: Go to URL, Open First Portal, and Search in Cover Page Report.

Facility ID: 9800046 County: BROWARD

Facility Type: Local Government (H)
DEP Contractor Owned: PND

Facility Status: OPEN

Facility Determination: Double Wall (DW)

Total Number of Tanks: 2

Total Number of Single Walled Tanks: 0
Total Number of Double Walled Tanks: 2
Total Number of Aboveground Storage Tanks: 2
Number of AST Single Walled Tanks: 0
Number of AST Double Walled Tanks: 2
Total Number of Underground Storage Tanks: 0
Number of UST Single Walled Tanks: 0
Number of UST Double Walled Tanks: 0

Additional Tank Information Tank location: Aboveground

Alias: 1 Gallons: 2000

Content: Emerg Generator Diesel (G)

Install Date: 10/01/1997
Tank Status: In Service (U)
More Details Link

| DATABASE | STATUS | DISTANCE | ELEVATION | MAP ID |
|--------------------------|--------|---------------------|-----------|--------|
| AST-FL | Listed | 0.01 miles E | 12 ft | 406 |
| SITE NAME | | | MAPS | ID |
| HOLLYWOOD CITY-CITY HALL | | <u>1</u> , <u>3</u> | 9800046 | |
| ADDRESS | | CITY | ZIP | |
| 2600 HOLLYWOOD BLVD | | HOLLYWOOD | 33020 | |



Facility and Tank

Oculus URL: http://depedms.dep.state.fl.us/Oculus/servlet/login?action=login

URL Instructions: Go to URL, Choose catalog of Storage Tanks, choose Search by Property, under Property, look for Facility-Site ID, enter Facility Id and

Search.

Facility ID: 9800046

County: 6

Facility Status: OPEN Facility Type: H

Type Description: Local Government

DEP CO: P

Score: Not Reported

Score Effective Date: Not Reported Score When Ranked: Not Reported

Operator: Not Reported Phone: Not Reported

Name Changed: Not Reported Address Changed: Not Reported

Section: Not Reported Township: Not Reported Range: Not Reported

Primary Related Party ID: Not Reported Primary RP Role: Not Reported

RP Begin Date: Not Reported
RP Name: Not Reported
RP Address1: Not Reported
RP Address2: Not Reported
RP City: Not Reported
RP State: Not Reported
More Details Link

| DATABASE | STATUS | DISTANCE | ELEVATION | MAP ID |
|-------------------------------|--------|---------------------|--------------|--------|
| County-AST-FL | Listed | 0.01 miles E | 12 ft | 406 |
| SITE NAME | | | MAPS | ID |
| City of Hollywood - City Hall | | <u>1</u> , <u>3</u> | 02127-01-BRO | |
| ADDRESS | | CITY | ZIP | |
| 2600 HOLLYWOOD BLVD | | Hollywood | 33020 | |



County: Broward

Responsible Agency: Pollution Prevention, Remediation and Air Quality Divisions of Broward County Website: http://dpep.broward.org/Enviros/default.aspx?PossePresentation=FacilitiesAdvancedSearch Website Instructions: Go to URL, under EPD Site Number enter Facility Number and Search.

Facility Number: 02127 DEP ID: 69800046

Alternate Location: Not Reported Tank Number: 02127-01 Install Date: Not Reported Tank Size: 2000 Construction: C. Steel

Content: G. Diesel; Emergency Generator

Status: U. In-Service Location: Above ground

| DATABASE | STATUS | DISTANCE | ELEVATION | MAP ID |
|-------------------------------|--------|--------------|---------------------|--------------|
| County-AST-FL | Listed | 0.01 miles E | 12 ft | 406 |
| SITE NAME | | | MAPS | ID |
| City of Hollywood - City Hall | | | <u>1</u> , <u>3</u> | 02127-02-BRO |
| ADDRESS | | | CITY | ZIP |
| 2600 HOLLYWOOD BLVD | | | Hollywood | 33020 |

DETAILS

County: Broward

Responsible Agency: Pollution Prevention, Remediation and Air Quality Divisions of Broward County Website: http://dpep.broward.org/Enviros/default.aspx?PossePresentation=FacilitiesAdvancedSearch Website Instructions: Go to URL, under EPD Site Number enter Facility Number and Search.

Facility Number: 02127 DEP ID: 69800046

Alternate Location: Not Reported Tank Number: 02127-02 Install Date: Not Reported Tank Size: 2000 Construction: C. Steel

Content: G. Diesel; Emergency Generator

Status: U. In-Service Location: Above ground



| DATABASE | STATUS | DISTANCE | ELEVATION | MAP ID |
|---------------------|-------------------------------|--------------|-----------|-----------|
| County-Others-FL | Listed | 0.01 miles E | 12 ft | 406 |
| SITE NAME | | | MAPS | ID |
| City | City of Hollywood - City Hall | | | 02127-BRO |
| ADDRESS | | CITY | ZIP | |
| 2600 HOLLYWOOD BLVD | | | Hollywood | 33020 |

County: Broward

Website: http://dpep.broward.org/Enviros/default.aspx?PossePresentation=FacilityNumberSearch Go to this website and search using the facility number for more site information.

Responsible Agency: Pollution Prevention, Remediation and Air Quality Division of Broward County

Type: Hazardous Material Sites

URL: http://dpep.broward.org/Enviros/default.aspx?PossePresentation=FacilitiesAdvancedSearch URL Instructions: Go to URL, enter Facility Number under EPD Site Number and Click Search.

Facility Number: 02127

Alternate Location: Not Reported

| DATABASE | STATUS | DISTANCE | ELEVATION | MAP ID |
|---------------------|---|--------------|-----------|-----------|
| County-Others-FL | Listed | 0.01 miles E | 12 ft | 406 |
| | SITE NAME | | | ID |
| MetroPCS (FI | MetroPCS (FL801SW502) Hollywood City Hall | | | 11645-BRO |
| | ADDRESS | | | ZIP |
| 2600 HOLLYWOOD BLVD | | | Hollywood | 33020 |

DETAILS

County: Broward

Website: http://dpep.broward.org/Enviros/default.aspx?PossePresentation=FacilityNumberSearch Go to this website and search using the facility number for more site information.

Responsible Agency: Pollution Prevention, Remediation and Air Quality Division of Broward County

Type: Hazardous Material Sites

URL: http://dpep.broward.org/Enviros/default.aspx?PossePresentation=FacilitiesAdvancedSearch URL Instructions: Go to URL, enter Facility Number under EPD Site Number and Click Search.

Facility Number: 11645

Alternate Location: Not Reported



| DATABASE | STATUS | DISTANCE | ELEVATION | MAP ID |
|--------------------------|---------|--------------|-----------|--------|
| ENF-Tanks-FL | Listed | 0.01 miles E | 12 ft | 406 |
| SITE NAME | | | MAPS | ID |
| HOLLYWOOD CITY-CITY HALL | | <u>1, 3</u> | 9800046 | |
| | ADDRESS | | CITY | ZIP |
| 2600 HOLLYWOOD BLVD | | HOLLYWOOD | 33020 | |
| DETAILS | | | | |

Facility ID: 9800046 County Name: Broward Activity Office: TKBWNR DEP Contractor Owned: C Longitude: -80.158333333333 Latitude: 26.0083333333333

Activity Name: Electronic Communication

Activity Opened Date: 8/7/2015 Activity Closed Date: 8/7/2015 Evaluation Result: Satisfied Inspector Name: Scott, Dale C

Underground Storage Tank (UST): Not Reported Aboveground Storage Tank (AST): Not Reported

Mineral Acid Tank (MAT): Not Reported Project Description: Annual Compliance

Activity Name: Legacy

Activity Opened Date: 10/8/1997 Activity Closed Date: 2/10/1998

Evaluation Result: Minor Out of Compliance

Inspector Name: Unknown, User

Underground Storage Tank (UST): Not Reported Aboveground Storage Tank (AST): Not Reported

Mineral Acid Tank (MAT): Not Reported Project Description: Annual Compliance

Activity Name: Legacy

More Details Link



| DATABASE | STATUS | DISTANCE | ELEVATION | MAP ID |
|---------------------|--------|--------------|---------------------|--------------|
| HWM-FL | Listed | 0.01 miles E | 12 ft | 406 |
| SITE NAME | | | MAPS | ID |
| Hollywood, City Of | | | <u>1</u> , <u>3</u> | FLD981019524 |
| ADDRESS | | | CITY | ZIP |
| 2600 Hollywood Blvd | | | Hollywood | 33020 |
| | | DETAILO | | |

Status URL: Not Reported

Oculus URL: http://depedms.dep.state.fl.us/Oculus/servlet/login?action=login

Search URL Instructions: Go to URL, choose Catalog of Hazardous Waste, choose search by property, under property, look for Facility-Site ID, enter EPA

ID and search.

EPA ID: FLD981019524 Location ID: 134320 Site ID: 50629 Handler: NHR

District Office Code: SED
District Office: Southeast District

County: 6

Contact: Not Reported Phone: Not Reported OOIC: HANDL

Relation Feature: VICIN

Facility Inspection Type: CESQG-CASV Last Inspection Date: 12/27/2011

Status: REVIEWED Datum: NAD83

Collection Method: DPHO Collection Name: CARMAN_R Collection Date: 1/10/2012

Collection Affiliate: DEPARTMENT OF ENVIRONMENTAL PROTECTION

Collection Program: HW Coordinate Accuracy: 3 Map Source: IMAGERY_04_09

Map Scale: 24000

Verification Method: DPHO More Details Link



| DATABASE | STATUS | DISTANCE | ELEVATION | MAP ID |
|------------------|------------------|--------------|---------------|-----------|
| County-Others-FL | Listed | 0.01 miles W | 5 ft | 407 |
| SITE NAME | | | MAPS | ID |
| | Bird Depot, Inc. | | | 00115-BRO |
| ADDRESS | | | CITY | ZIP |
| 2301 SW 31ST AVE | | | Pembroke Park | 33009 |

County: Broward

Website: http://dpep.broward.org/Enviros/default.aspx?PossePresentation=FacilityNumberSearch Go to this website and search using the facility number for more site information.

Responsible Agency: Pollution Prevention, Remediation and Air Quality Division of Broward County

Type: Hazardous Material Sites

URL: http://dpep.broward.org/Enviros/default.aspx?PossePresentation=FacilitiesAdvancedSearch URL Instructions: Go to URL, enter Facility Number under EPD Site Number and Click Search.

Facility Number: 00115

Alternate Location: Not Reported

| DATABASE | STATUS | DISTANCE | ELEVATION | MAP ID |
|------------------|--------------------|--------------|---------------|-----------|
| County-Others-FL | Listed | 0.01 miles W | 5 ft | 408 |
| SITE NAME | | | MAPS | ID |
| | Tan Printing, Inc. | | | 03128-BRO |
| ADDRESS | | | CITY | ZIP |
| 2211 SW 31ST AVE | | | Pembroke Park | 33009 |

DETAILS

County: Broward

Website: http://dpep.broward.org/Enviros/default.aspx?PossePresentation=FacilityNumberSearch Go to this website and search using the facility number for more site information.

Responsible Agency: Pollution Prevention, Remediation and Air Quality Division of Broward County

Type: Hazardous Material Sites

URL: http://dpep.broward.org/Enviros/default.aspx?PossePresentation=FacilitiesAdvancedSearch URL Instructions: Go to URL, enter Facility Number under EPD Site Number and Click Search.

Facility Number: 03128

Alternate Location: Not Reported



| DATABASE | STATUS | DISTANCE | ELEVATION | MAP ID | |
|------------------|-------------------------------|--------------|---------------------|-----------|--|
| County-Others-FL | Listed | 0.01 miles W | 6 ft | 409 | |
| | SITE NAME | | | ID | |
| Aspha | Asphalt Seal Coating Products | | <u>1</u> , <u>3</u> | 01145-BRO | |
| | ADDRESS | | CITY | ZIP | |
| 2111 SW 31ST AVE | | | Pembroke Park | 33009 | |
| | DETAILS | | | | |

Website: http://dpep.broward.org/Enviros/default.aspx?PossePresentation=FacilityNumberSearch Go to this website and search using the facility number for more site information.

Responsible Agency: Pollution Prevention, Remediation and Air Quality Division of Broward County

Type: Hazardous Material Sites

URL: http://dpep.broward.org/Enviros/default.aspx?PossePresentation=FacilitiesAdvancedSearch URL Instructions: Go to URL, enter Facility Number under EPD Site Number and Click Search.

Facility Number: 01145

Alternate Location: Not Reported

| DATABASE | STATUS | DISTANCE | ELEVATION | MAP ID |
|------------------|--------|--------------|-------------|--------------|
| RCRA-CESQG-US | Listed | 0.02 miles S | 8 ft | 410 |
| SITE NAME | | | MAPS | ID |
| KELSEY GROUP | | | <u>1, 3</u> | FLT970058863 |
| ADDRESS | | | CITY | ZIP |
| 1841 SW 31ST AVE | | | HALLANDALE | 330092021 |



Additional details may be found online using the following link:

http://oaspub.epa.gov/enviro/fii_query_dtl.disp_program_facility?pgm_sys_id_in=FLT970058863&pgm_sys_acrnm_in=RCRAINFO

Source Type: Emergency Generator Status Universe: CEG

Generator Status: Conditionally Exempt Small Quantity Generator

Active Site Indicator: H----In Handler Universes: Y In a Universe: Y Short Term Generator: Y

Importer Activity: N
Mixed Waste Generator: N
Transporter Activity: N
Transfer Facility: N
Recycler Activity: N
Onsite Burner Exemption: N

Underground Injection Activity: N Receives Waste From Off-site: N

Universal Waste: N

Furnace Exemption: N

Universal Waste Destination Facility: N

Used Oil Universe: NNNNNNN Federal Universal Waste: N

Active Site Federally Regulated TSDF: -----

Active Site Converter TSDF: ----Active Site State Regulated TSDF: ------

Federal Indicator: ---

Hazardous Secondary Material Indicator: N

More Details Link

| DATABASE | STATUS | DISTANCE | ELEVATION | MAP ID |
|------------------|-----------------------------|--------------|-----------|-----------|
| County-Others-FL | Listed | 0.02 miles W | 7 ft | 411 |
| | SITE NAME | | | ID |
| Heico | Heico Aerospace Corporation | | | 01584-BRO |
| ADDRESS | | | CITY | ZIP |
| 3000 TAFT ST | | | Hollywood | 33021 |



County: Broward

Website: http://dpep.broward.org/Enviros/default.aspx?PossePresentation=FacilityNumberSearch Go to this website and search using the facility number for more site information.

Responsible Agency: Pollution Prevention, Remediation and Air Quality Division of Broward County

Type: Hazardous Material Sites

URL: http://dpep.broward.org/Enviros/default.aspx?PossePresentation=FacilitiesAdvancedSearch URL Instructions: Go to URL, enter Facility Number under EPD Site Number and Click Search.

Facility Number: 01584

Alternate Location: Not Reported

| DATABASE | STATUS | DISTANCE | ELEVATION | MAP ID |
|----------------------|--------|--------------|---------------------|--------------|
| HWM-FL | Listed | 0.02 miles W | 7 ft | 411 |
| SITE NAME | | | MAPS | ID |
| Heico Aerospace Corp | | | <u>1</u> , <u>3</u> | FLD044117455 |
| ADDRESS | | | CITY | ZIP |
| 3000 Taft St | | | Hollywood | 33021 |



Status URL: https://fldeploc.dep.state.fl.us/www_rcra/reports/genhistory.asp?epaid=FLD044117455&name=Heico%20Aerospace%20Corp

Oculus URL: http://depedms.dep.state.fl.us/Oculus/servlet/login?action=login

Search URL Instructions: Go to URL, choose Catalog of Hazardous Waste, choose search by property, under property, look for Facility-Site ID, enter EPA

ID and search.

EPA ID: FLD044117455 Location ID: 163329 Site ID: 21468 Handler: SQG

District Office Code: SED District Office: Southeast District

County: 6

Contact: Sean Kennedy Phone: 9547447836 OOIC: HANDL

Relation Feature: CENTR Facility Inspection Type: LQG-CEI Last Inspection Date: 12/16/2008

Status: REVIEWED Datum: HARN

Collection Method: DPHO
Collection Name: HARRIS_J
Collection Date: 9/26/2003
Collection Affiliate: DEP
Collection Program: HW
Coordinate Accuracy: 4
Map Source: 1994 doqs
Map Scale: 2398

Verification Method: DPHO More Details Link

| DATABASE | STATUS | DISTANCE | ELEVATION | MAP ID |
|----------------------|--------|--------------|---------------------|--------------|
| RCRA-SQG-US | Listed | 0.02 miles W | 7 ft | 411 |
| SITE NAME | | | MAPS | ID |
| HEICO AEROSPACE CORP | | | <u>1</u> , <u>3</u> | FLD044117455 |
| ADDRESS | | | CITY | ZIP |
| 3000 TAFT ST | | | HOLLYWOOD | 330214441 |



Additional details may be found online using the following link:

http://oaspub.epa.gov/enviro/fii_query_dtl.disp_program_facility?pgm_sys_id_in=FLD044117455&pgm_sys_acrnm_in=RCRAINFO

Source Type: Notification Generator Status Universe: SQG

Generator Status: Small Quantity Generator

NAICS1: OTHER AIRCRAFT PARTS AND AUXILIARY EQUIPMENT MANUFACTURING

Active Site Indicator: H----Owner Name: PAUL ROADE Operator Name: HEICO CORP In Handler Universes: Y

In a Universe: Y

Short Term Generator: N Importer Activity: N Mixed Waste Generator: N Transporter Activity: N Transfer Facility: N Recycler Activity: N Onsite Burner Exemption: N Furnace Exemption: N

Underground Injection Activity: N Receives Waste From Off-site: N

Universal Waste: N

Universal Waste Destination Facility: N

Used Oil Universe: NNNNNNN Federal Universal Waste: N

Active Site Federally Regulated TSDF: -----

Active Site Converter TSDF: -----

More Details Link

| DATABASE | STATUS | DISTANCE | ELEVATION | MAP ID |
|-----------------------------|--------|--------------|---------------------|--------------|
| HWM-FL | Listed | 0.02 miles S | 8 ft | 412 |
| SITE NAME | | | MAPS | ID |
| Service Station Maintenance | | | <u>1</u> , <u>3</u> | FLD982079899 |
| ADDRESS | | | CITY | ZIP |
| 1818 SW 31st Ave | | | Hallandale | 33009 |



Status URL: Not Reported

Oculus URL: http://depedms.dep.state.fl.us/Oculus/servlet/login?action=login

Search URL Instructions: Go to URL, choose Catalog of Hazardous Waste, choose search by property, under property, look for Facility-Site ID, enter EPA

ID and search.

EPA ID: FLD982079899 Location ID: 133971 Site ID: 60494 Handler: CLO

District Office Code: SED
District Office: Southeast District

County: 6

Contact: Not Reported Phone: Not Reported OOIC: HANDL

Relation Feature: CENTR Facility Inspection Type: CLO-SV Last Inspection Date: 10/22/2010

Status: REVIEWED Datum: HARN

Collection Method: DPHO
Collection Name: HYDE_J
Collection Date: 12/30/2003
Collection Affiliate: DEP
Collection Program: HW
Coordinate Accuracy: 3
Map Source: 1999 doqs
Map Scale: 2414

Verification Method: DPHO More Details Link

| DATABASE | STATUS | DISTANCE | ELEVATION | MAP ID |
|-----------------------------|--------|--------------|---------------------|--------------|
| RCRA-NON-US | Listed | 0.02 miles S | 8 ft | 412 |
| SITE NAME | | | MAPS | ID |
| SERVICE STATION MAINTENANCE | | | <u>1</u> , <u>3</u> | FLD982079899 |
| ADDRESS | | | CITY | ZIP |
| 1818 SW 31ST AVE | | | HALLANDALE | 33009 |



Additional details may be found online using the following link:

http://oaspub.epa.gov/enviro/fii_query_dtl.disp_program_facility?pgm_sys_id_in=FLD982079899&pgm_sys_acrnm_in=RCRAINFO

Source Type: Implementer Generator Status Universe: N Generator Status: Non-Generator

Active Site Indicator: ---Owner Name: W LEONARD
In Handler Universes: N
In a Universe: N

Short Term Generator: N Importer Activity: N

Importer Activity: N
Mixed Waste Generator: N
Transporter Activity: N
Transfer Facility: N
Recycler Activity: N
Onsite Burner Exemption: N
Furnace Exemption: N

Underground Injection Activity: N Receives Waste From Off-site: N

Universal Waste: N

Universal Waste Destination Facility: N

Used Oil Universe: NNNNNNN Federal Universal Waste: N

Active Site Federally Regulated TSDF: -----

Active Site Converter TSDF: ----Active Site State Regulated TSDF: ------

Federal Indicator: --More Details Link

| DATABASE | STATUS | DISTANCE | ELEVATION | MAP ID |
|--------------------------------------|--------|---------------|---------------------|---------|
| AST2-FL | Listed | 0.02 miles NW | 11 ft | 413 |
| SITE NAME | | | MAPS | ID |
| HOLLYWOOD CITY WATER TREATMENT PLANT | | | <u>1</u> , <u>3</u> | 8622400 |
| ADDRESS | | | CITY | ZIP |
| 3441 HOLLYWOOD BLVD | | | HOLLYWOOD | 33021 |



Facility Information

URL: http://www.dep.state.fl.us/waste/categories/tanks/pages/first_inst.htm URL Instructions: Go to URL, Open First Portal, and Search in Cover Page Report.

Facility ID: 8622400 County: BROWARD

Facility Type: Local Government (H) DEP Contractor Owned: CTY

Facility Status: OPEN

Facility Determination: Double Wall (DW)

Total Number of Tanks: 4

Total Number of Single Walled Tanks: 0
Total Number of Double Walled Tanks: 4
Total Number of Aboveground Storage Tanks: 4
Number of AST Single Walled Tanks: 0
Number of AST Double Walled Tanks: 4
Total Number of Underground Storage Tanks: 0
Number of UST Single Walled Tanks: 0
Number of UST Double Walled Tanks: 0

Additional Tank Information Tank location: Aboveground

Alias: 12 Gallons: 11000

Content: Mineral Acid (U)
Install Date: 07/01/1995
Tank Status: In Service (U)
More Details Link

| DATABASE | STATUS | DISTANCE | ELEVATION | MAP ID |
|--------------------------------------|-----------|---------------|---------------------|---------|
| AST-FL | Listed | 0.02 miles NW | 11 ft | 413 |
| | SITE NAME | | | ID |
| HOLLYWOOD CITY WATER TREATMENT PLANT | | | <u>1</u> , <u>3</u> | 8622400 |
| ADDRESS | | | CITY | ZIP |
| 3441 HOLLYWOOD BLVD | | | HOLLYWOOD | 33021 |



Facility and Tank

Oculus URL: http://depedms.dep.state.fl.us/Oculus/servlet/login?action=login

URL Instructions: Go to URL, Choose catalog of Storage Tanks, choose Search by Property, under Property, look for Facility-Site ID, enter Facility Id and

Search.

Facility ID: 8622400

County: 6

Facility Status: OPEN Facility Type: H

Type Description: Local Government

DEP CO: C

Score: Not Reported

Score Effective Date: Not Reported Score When Ranked: Not Reported

Operator: Not Reported Phone: Not Reported

Name Changed: Not Reported Address Changed: Not Reported

Section: Not Reported Township: Not Reported Range: Not Reported

Primary Related Party ID: Not Reported Primary RP Role: Not Reported

RP Begin Date: Not Reported
RP Name: Not Reported
RP Address1: Not Reported
RP Address2: Not Reported
RP City: Not Reported
RP State: Not Reported
More Details Link

| DATABASE | STATUS | DISTANCE | ELEVATION | MAP ID |
|---|--------|---------------|---------------------|--------------|
| County-AST-FL | Listed | 0.02 miles NW | 11 ft | 413 |
| SITE NAME | | | MAPS | ID |
| City of Hollywood - Water Treatment Plant | | | <u>1</u> , <u>3</u> | 00591-08-BRO |
| ADDRESS | | | CITY | ZIP |
| 3441 HOLLYWOOD BLVD | | | Hollywood | 33021 |



County: Broward

Responsible Agency: Pollution Prevention, Remediation and Air Quality Divisions of Broward County Website: http://dpep.broward.org/Enviros/default.aspx?PossePresentation=FacilitiesAdvancedSearch Website Instructions: Go to URL, under EPD Site Number enter Facility Number and Search.

Facility Number: 00591 DEP ID: 68622400

Alternate Location: Not Reported Tank Number: 00591-08 Install Date: 1/1/1977 Tank Size: 165

Construction: Z. Other DEP Approved Tank Material

Content: U. Mineral Acid Status: U. In-Service Location: Above ground

| DATABASE | STATUS | DISTANCE | ELEVATION | MAP ID |
|-------------------------|--------|---------------|---------------------|--------------|
| County-AST-FL | Listed | 0.02 miles NW | 11 ft | 413 |
| SITE NAME | | | MAPS | ID |
| City of Hollywood - WTP | | | <u>1</u> , <u>3</u> | 00591-18-BRO |
| ADDRESS | | | CITY | ZIP |
| 3441 HOLLYWOOD BLVD | | | Hollywood | 33021 |

DETAILS

County: Broward

Responsible Agency: Pollution Prevention, Remediation and Air Quality Divisions of Broward County Website: http://dpep.broward.org/Enviros/default.aspx?PossePresentation=FacilitiesAdvancedSearch Website Instructions: Go to URL, under EPD Site Number enter Facility Number and Search.

Facility Number: 00591 DEP ID: 68622400

Alternate Location: Not Reported Tank Number: 00591-18 Install Date: 11/30/2003 Tank Size: 10000

Construction: E. Fiberglass Content: S. Chlorine Compound

Status: Z. Tank No Longer Contains Regulated Substance



| DATABASE | STATUS | DISTANCE | ELEVATION | MAP ID |
|---------------------|-------------------------|---------------|-----------|--------------|
| County-AST-FL | Listed | 0.02 miles NW | 11 ft | 413 |
| SITE NAME | | | MAPS | ID |
| Ci | City of Hollywood - WTP | | | 00591-17-BRO |
| | ADDRESS | | CITY | ZIP |
| 3441 HOLLYWOOD BLVD | | | Hollywood | 33021 |
| DETAILS | | | | |

Responsible Agency: Pollution Prevention, Remediation and Air Quality Divisions of Broward County Website: http://dpep.broward.org/Enviros/default.aspx?PossePresentation=FacilitiesAdvancedSearch Website Instructions: Go to URL, under EPD Site Number enter Facility Number and Search.

Facility Number: 00591 DEP ID: 68622400

Alternate Location: Not Reported Tank Number: 00591-17 Install Date: 11/30/2003 Tank Size: 10000

Construction: E. Fiberglass Content: S. Chlorine Compound

Status: Z. Tank No Longer Contains Regulated Substance

| DATABASE | STATUS | DISTANCE | ELEVATION | MAP ID |
|---|--------|---------------|---------------------|--------------|
| County-AST-FL | Listed | 0.02 miles NW | 11 ft | 413 |
| SITE NAME | | | MAPS | ID |
| City of Hollywood - Water Treatment Plant | | | <u>1</u> , <u>3</u> | 00591-11-BRO |
| ADDRESS | | | CITY | ZIP |
| 3441 HOLLYWOOD BLVD | | | Hollywood | 33021 |



County: Broward

Responsible Agency: Pollution Prevention, Remediation and Air Quality Divisions of Broward County Website: http://dpep.broward.org/Enviros/default.aspx?PossePresentation=FacilitiesAdvancedSearch Website Instructions: Go to URL, under EPD Site Number enter Facility Number and Search.

Facility Number: 00591 DEP ID: 68622400

Alternate Location: Not Reported Tank Number: 00591-11 Install Date: 3/1/2002

Tank Size: 12000 Construction: C. Steel

Content: M. Fuel Oil: On-site Heating Oil only; USTs or ASTs < 30K gallons

Status: U. In-Service Location: Above ground

| DATABASE | STATUS | DISTANCE | ELEVATION | MAP ID |
|-------------------------|--------|---------------|---------------------|--------------|
| County-AST-FL | Listed | 0.02 miles NW | 11 ft | 413 |
| SITE NAME | | | MAPS | ID |
| City of Hollywood - WTP | | | <u>1</u> , <u>3</u> | 00591-16-BRO |
| ADDRESS | | | CITY | ZIP |
| 3441 HOLLYWOOD BLVD | | | Hollywood | 33021 |

DETAILS

County: Broward

Responsible Agency: Pollution Prevention, Remediation and Air Quality Divisions of Broward County Website: http://dpep.broward.org/Enviros/default.aspx?PossePresentation=FacilitiesAdvancedSearch Website Instructions: Go to URL, under EPD Site Number enter Facility Number and Search.

Facility Number: 00591 DEP ID: 68622400

Alternate Location: Not Reported Tank Number: 00591-16 Install Date: 11/30/2003 Tank Size: 12000

Construction: E. Fiberglass

Content: Z. Hazardous Material (Chapter 27) Not Otherwise Listed Status: Z. Tank No Longer Contains Regulated Substance



| DATABASE | STATUS | DISTANCE | ELEVATION | MAP ID |
|---------------------|---|---------------|-----------|--------------|
| County-AST-FL | Listed | 0.02 miles NW | 11 ft | 413 |
| | SITE NAME | | | ID |
| City of Holly | City of Hollywood - Water Treatment Plant | | | 00591-12-BRO |
| | ADDRESS | | | ZIP |
| 3441 HOLLYWOOD BLVD | | | Hollywood | 33021 |
| DETAILS | | | | |

Responsible Agency: Pollution Prevention, Remediation and Air Quality Divisions of Broward County Website: http://dpep.broward.org/Enviros/default.aspx?PossePresentation=FacilitiesAdvancedSearch Website Instructions: Go to URL, under EPD Site Number enter Facility Number and Search.

Facility Number: 00591 DEP ID: 68622400

Alternate Location: Not Reported Tank Number: 00591-12

Install Date: 7/16/2002 7:55:03 AM

Tank Size: 12000 Construction: C. Steel

Content: M. Fuel Oil: On-site Heating Oil only; USTs or ASTs < 30K gallons

Status: U. In-Service Location: Above ground

| DATABASE | STATUS | DISTANCE | ELEVATION | MAP ID |
|---------------------|---|---------------|-----------|--------------|
| County-AST-FL | Listed | 0.02 miles NW | 11 ft | 413 |
| | SITE NAME | | | ID |
| City of Holly | City of Hollywood - Water Treatment Plant | | | 00591-01-BRO |
| ADDRESS | | | CITY | ZIP |
| 3441 HOLLYWOOD BLVD | | | Hollywood | 33021 |



County: Broward

Responsible Agency: Pollution Prevention, Remediation and Air Quality Divisions of Broward County Website: http://dpep.broward.org/Enviros/default.aspx?PossePresentation=FacilitiesAdvancedSearch

Website Instructions: Go to URL, under EPD Site Number enter Facility Number and Search.

Facility Number: 00591 DEP ID: 68622400

Alternate Location: Not Reported Tank Number: 00591-01 Install Date: 1/1/1977 Tank Size: 6500

Construction: Z. Other DEP Approved Tank Material

Content: Z. Hazardous Material (Chapter 27) Not Otherwise Listed

Status: U. In-Service Location: Above ground

| DATABASE | STATUS | DISTANCE | ELEVATION | MAP ID |
|---|--------|---------------|---------------------|--------------|
| County-AST-FL | Listed | 0.02 miles NW | 11 ft | 413 |
| SITE NAME | | | MAPS | ID |
| City of Hollywood - Water Treatment Plant | | | <u>1</u> , <u>3</u> | 00591-15-BRO |
| ADDRESS | | | CITY | ZIP |
| 3441 HOLLYWOOD BLVD | | | Hollywood | 33021 |

DETAILS

Responsible Agency: Pollution Prevention, Remediation and Air Quality Divisions of Broward County Website: http://dpep.broward.org/Enviros/default.aspx?PossePresentation=FacilitiesAdvancedSearch Website Instructions: Go to URL, under EPD Site Number enter Facility Number and Search.

Facility Number: 00591 DEP ID: 68622400

Alternate Location: Not Reported Tank Number: 00591-15

Install Date: 1/1/1995 Tank Size: 11060

Construction: E. Fiberglass Content: U. Mineral Acid Status: U. In-Service Location: Above ground



| DATABASE | STATUS | DISTANCE | ELEVATION | MAP ID |
|-------------------------|--------|---------------------|--------------|--------|
| County-AST-FL | Listed | 0.02 miles NW | 11 ft | 413 |
| SITE NAME | | | MAPS | ID |
| City of Hollywood - WTP | | <u>1</u> , <u>3</u> | 00591-23-BRO | |
| ADDRESS | | CITY | ZIP | |
| 3441 HOLLYWOOD BLVD | | | Hollywood | 33021 |
| DETAILS | | | | |

Responsible Agency: Pollution Prevention, Remediation and Air Quality Divisions of Broward County Website: http://dpep.broward.org/Enviros/default.aspx?PossePresentation=FacilitiesAdvancedSearch Website Instructions: Go to URL, under EPD Site Number enter Facility Number and Search.

Facility Number: 00591 DEP ID: 68622400

Alternate Location: Not Reported Tank Number: 00591-23 Install Date: 11/30/2003 Tank Size: 10000

Construction: E. Fiberglass Content: S. Chlorine Compound

Status: Z. Tank No Longer Contains Regulated Substance

| DATABASE | STATUS | DISTANCE | ELEVATION | MAP ID |
|---|--------|---------------|-------------|--------------|
| County-AST-FL | Listed | 0.02 miles NW | 11 ft | 413 |
| SITE NAME | | | MAPS | ID |
| City of Hollywood - Water Treatment Plant | | | <u>1, 3</u> | 00591-03-BRO |
| ADDRESS | | | CITY | ZIP |
| 3441 HOLLYWOOD BLVD | | | Hollywood | 33021 |



County: Broward

Responsible Agency: Pollution Prevention, Remediation and Air Quality Divisions of Broward County Website: http://dpep.broward.org/Enviros/default.aspx?PossePresentation=FacilitiesAdvancedSearch Website Instructions: Go to URL, under EPD Site Number enter Facility Number and Search.

Facility Number: 00591 DEP ID: 68622400

Alternate Location: Not Reported Tank Number: 00591-03 Install Date: 1/1/1994 Tank Size: 1000 Construction: C. Steel

Content: R. Ammonia Compound

Status: U. In-Service Location: Above ground

| DATABASE | STATUS | DISTANCE | ELEVATION | MAP ID |
|---|-----------|---------------|---------------------|--------------|
| County-AST-FL | Listed | 0.02 miles NW | 11 ft | 413 |
| | SITE NAME | | | ID |
| City of Hollywood - Water Treatment Plant | | | <u>1</u> , <u>3</u> | 00591-04-BRO |
| ADDRESS | | | CITY | ZIP |
| 3441 HOLLYWOOD BLVD | | | Hollywood | 33021 |

DETAILS

County: Broward

Responsible Agency: Pollution Prevention, Remediation and Air Quality Divisions of Broward County Website: http://dpep.broward.org/Enviros/default.aspx?PossePresentation=FacilitiesAdvancedSearch Website Instructions: Go to URL, under EPD Site Number enter Facility Number and Search.

Facility Number: 00591 DEP ID: 68622400

Alternate Location: Not Reported Tank Number: 00591-04 Install Date: 1/1/1995 Tank Size: 3500

Construction: E. Fiberglass

Content: Z. Hazardous Material (Chapter 27) Not Otherwise Listed

Status: U. In-Service Location: Above ground



| DATABASE | STATUS | DISTANCE | ELEVATION | MAP ID |
|---------------------|---|---------------|-----------|--------------|
| County-AST-FL | Listed | 0.02 miles NW | 11 ft | 413 |
| | SITE NAME | | | ID |
| City of Holly | City of Hollywood - Water Treatment Plant | | | 00591-05-BRO |
| | ADDRESS | | | ZIP |
| 3441 HOLLYWOOD BLVD | | | Hollywood | 33021 |
| DETAILS | | | | |

Responsible Agency: Pollution Prevention, Remediation and Air Quality Divisions of Broward County Website: http://dpep.broward.org/Enviros/default.aspx?PossePresentation=FacilitiesAdvancedSearch Website Instructions: Go to URL, under EPD Site Number enter Facility Number and Search.

Facility Number: 00591 DEP ID: 68622400

Alternate Location: Not Reported Tank Number: 00591-05

Install Date: 7/16/2002 7:55:03 AM

Tank Size: 6000

Construction: E. Fiberglass

Content: Z. Hazardous Material (Chapter 27) Not Otherwise Listed

Status: U. In-Service Location: Above ground

| DATABASE | STATUS | DISTANCE | ELEVATION | MAP ID |
|-------------------------|-----------|---------------|---------------------|--------------|
| County-AST-FL | Listed | 0.02 miles NW | 11 ft | 413 |
| | SITE NAME | | | ID |
| City of Hollywood - WTP | | | <u>1</u> , <u>3</u> | 00591-06-BRO |
| ADDRESS | | | CITY | ZIP |
| 3441 HOLLYWOOD BLVD | | Hollywood | 33021 | |



County: Broward

Responsible Agency: Pollution Prevention, Remediation and Air Quality Divisions of Broward County Website: http://dpep.broward.org/Enviros/default.aspx?PossePresentation=FacilitiesAdvancedSearch Website Instructions: Go to URL, under EPD Site Number enter Facility Number and Search.

Facility Number: 00591 DEP ID: 68622400

Alternate Location: Not Reported Tank Number: 00591-06 Install Date: 1/1/1995 Tank Size: 10000

Construction: E. Fiberglass Content: S. Chlorine Compound

Status: Z. Tank No Longer Contains Regulated Substance

Location: Above ground

| DATABASE | STATUS | DISTANCE | ELEVATION | MAP ID |
|-------------------------|--------|---------------|-------------|--------------|
| County-AST-FL | Listed | 0.02 miles NW | 11 ft | 413 |
| SITE NAME | | | MAPS | ID |
| City of Hollywood - WTP | | | <u>1, 3</u> | 00591-22-BRO |
| ADDRESS | | CITY | ZIP | |
| 3441 HOLLYWOOD BLVD | | Hollywood | 33021 | |

DETAILS

County: Broward

Responsible Agency: Pollution Prevention, Remediation and Air Quality Divisions of Broward County Website: http://dpep.broward.org/Enviros/default.aspx?PossePresentation=FacilitiesAdvancedSearch Website Instructions: Go to URL, under EPD Site Number enter Facility Number and Search.

Facility Number: 00591 DEP ID: 68622400

Alternate Location: Not Reported Tank Number: 00591-22 Install Date: 11/30/2003 Tank Size: 10000

Construction: E. Fiberglass Content: S. Chlorine Compound

Status: Z. Tank No Longer Contains Regulated Substance



| DATABASE | STATUS | DISTANCE | ELEVATION | MAP ID |
|-------------------------|--------|---------------------|--------------|--------|
| County-AST-FL | Listed | 0.02 miles NW | 11 ft | 413 |
| SITE NAME | | | MAPS | ID |
| City of Hollywood - WTP | | <u>1</u> , <u>3</u> | 00591-07-BRO | |
| ADDRESS | | CITY | ZIP | |
| 3441 HOLLYWOOD BLVD | | Hollywood | 33021 | |
| DETAILS | | | | |

Responsible Agency: Pollution Prevention, Remediation and Air Quality Divisions of Broward County Website: http://dpep.broward.org/Enviros/default.aspx?PossePresentation=FacilitiesAdvancedSearch Website Instructions: Go to URL, under EPD Site Number enter Facility Number and Search.

Facility Number: 00591 DEP ID: 68622400

Alternate Location: Not Reported Tank Number: 00591-07 Install Date: 1/1/1995 Tank Size: 10000 Construction: C. Steel

Content: S. Chlorine Compound

Status: Z. Tank No Longer Contains Regulated Substance

| DATABASE | STATUS | DISTANCE | ELEVATION | MAP ID |
|---|-----------|---------------|---------------------|--------------|
| County-AST-FL | Listed | 0.02 miles NW | 11 ft | 413 |
| | SITE NAME | | | ID |
| City of Hollywood - Water Treatment Plant | | | <u>1</u> , <u>3</u> | 00591-14-BRO |
| ADDRESS | | CITY | ZIP | |
| 3441 HOLLYWOOD BLVD | | Hollywood | 33021 | |



County: Broward

Responsible Agency: Pollution Prevention, Remediation and Air Quality Divisions of Broward County Website: http://dpep.broward.org/Enviros/default.aspx?PossePresentation=FacilitiesAdvancedSearch Website Instructions: Go to URL, under EPD Site Number enter Facility Number and Search.

Facility Number: 00591 DEP ID: 68622400

Alternate Location: Not Reported Tank Number: 00591-14 Install Date: 1/1/1995 Tank Size: 11060

Construction: E. Fiberglass Content: U. Mineral Acid Status: U. In-Service Location: Above ground

| DATABASE | STATUS | DISTANCE | ELEVATION | MAP ID |
|-------------------------|--------|---------------|---------------------|--------------|
| County-AST-FL | Listed | 0.02 miles NW | 11 ft | 413 |
| SITE NAME | | | MAPS | ID |
| City of Hollywood - WTP | | | <u>1</u> , <u>3</u> | 00591-21-BRO |
| ADDRESS | | CITY | ZIP | |
| 3441 HOLLYWOOD BLVD | | Hollywood | 33021 | |

DETAILS

County: Broward

Responsible Agency: Pollution Prevention, Remediation and Air Quality Divisions of Broward County Website: http://dpep.broward.org/Enviros/default.aspx?PossePresentation=FacilitiesAdvancedSearch Website Instructions: Go to URL, under EPD Site Number enter Facility Number and Search.

Facility Number: 00591 DEP ID: 68622400

Alternate Location: Not Reported Tank Number: 00591-21 Install Date: 11/30/2003

Tank Size: 7000

Construction: E. Fiberglass Content: S. Chlorine Compound

Status: Z. Tank No Longer Contains Regulated Substance



| DATABASE | STATUS | DISTANCE | ELEVATION | MAP ID | |
|---------------------|---|---------------|-----------|--------------|--|
| County-AST-FL | Listed | 0.02 miles NW | 11 ft | 413 | |
| | SITE NAME | | | ID | |
| City of Holly | City of Hollywood - Water Treatment Plant | | | 00591-10-BRO | |
| | ADDRESS | | | ZIP | |
| 3441 HOLLYWOOD BLVD | | | Hollywood | 33021 | |
| | DETAILS | | | | |

Responsible Agency: Pollution Prevention, Remediation and Air Quality Divisions of Broward County Website: http://dpep.broward.org/Enviros/default.aspx?PossePresentation=FacilitiesAdvancedSearch Website Instructions: Go to URL, under EPD Site Number enter Facility Number and Search.

Facility Number: 00591 DEP ID: 68622400

Alternate Location: Not Reported Tank Number: 00591-10 Install Date: 3/1/2012 Tank Size: 600 Construction: C. Steel

Content: G. Diesel; Emergency Generator

Status: U. In-Service Location: Above ground

| DATABASE | STATUS | DISTANCE | ELEVATION | MAP ID |
|-------------------------|-----------|---------------|---------------------|--------------|
| County-AST-FL | Listed | 0.02 miles NW | 11 ft | 413 |
| | SITE NAME | | | ID |
| City of Hollywood - WTP | | | <u>1</u> , <u>3</u> | 00591-25-BRO |
| ADDRESS | | | CITY | ZIP |
| 3441 HOLLYWOOD BLVD | | | Hollywood | 33021 |



County: Broward

Responsible Agency: Pollution Prevention, Remediation and Air Quality Divisions of Broward County Website: http://dpep.broward.org/Enviros/default.aspx?PossePresentation=FacilitiesAdvancedSearch Website Instructions: Go to URL, under EPD Site Number enter Facility Number and Search.

Facility Number: 00591 DEP ID: 68622400

Alternate Location: Not Reported Tank Number: 00591-25 Install Date: 11/30/2003 Tank Size: 10000

Construction: E. Fiberglass Content: R. Ammonia Compound

Status: Z. Tank No Longer Contains Regulated Substance

Location: Above ground

| DATABASE | STATUS | DISTANCE | ELEVATION | MAP ID |
|-------------------------|--------|---------------|---------------------|--------------|
| County-AST-FL | Listed | 0.02 miles NW | 11 ft | 413 |
| SITE NAME | | | MAPS | ID |
| City of Hollywood - WTP | | | <u>1</u> , <u>3</u> | 00591-24-BRO |
| ADDRESS | | CITY | ZIP | |
| 3441 HOLLYWOOD BLVD | | Hollywood | 33021 | |

DETAILS

County: Broward

Responsible Agency: Pollution Prevention, Remediation and Air Quality Divisions of Broward County Website: http://dpep.broward.org/Enviros/default.aspx?PossePresentation=FacilitiesAdvancedSearch Website Instructions: Go to URL, under EPD Site Number enter Facility Number and Search.

Facility Number: 00591 DEP ID: 68622400

Alternate Location: Not Reported Tank Number: 00591-24 Install Date: 11/30/2003 Tank Size: 10000

Construction: E. Fiberglass
Content: S. Chlorine Compound

Status: Z. Tank No Longer Contains Regulated Substance



| DATABASE | STATUS | DISTANCE | ELEVATION | MAP ID |
|-------------------------|--------|---------------------|--------------|--------|
| County-AST-FL | Listed | 0.02 miles NW | 11 ft | 413 |
| SITE NAME | | | MAPS | ID |
| City of Hollywood - WTP | | <u>1</u> , <u>3</u> | 00591-19-BRO | |
| ADDRESS | | CITY | ZIP | |
| 3441 HOLLYWOOD BLVD | | Hollywood | 33021 | |
| DETAILS | | | | |

Responsible Agency: Pollution Prevention, Remediation and Air Quality Divisions of Broward County Website: http://dpep.broward.org/Enviros/default.aspx?PossePresentation=FacilitiesAdvancedSearch Website Instructions: Go to URL, under EPD Site Number enter Facility Number and Search.

Facility Number: 00591 DEP ID: 68622400

Alternate Location: Not Reported Tank Number: 00591-19 Install Date: 11/30/2003 Tank Size: 10000

Construction: E. Fiberglass Content: S. Chlorine Compound

Status: Z. Tank No Longer Contains Regulated Substance

| DATABASE | STATUS | DISTANCE | ELEVATION | MAP ID |
|-------------------------|--------|---------------------|--------------|--------|
| County-AST-FL | Listed | 0.02 miles NW | 11 ft | 413 |
| SITE NAME | | | MAPS | ID |
| City of Hollywood - WTP | | <u>1</u> , <u>3</u> | 00591-20-BRO | |
| ADDRESS | | CITY | ZIP | |
| 3441 HOLLYWOOD BLVD | | Hollywood | 33021 | |



County: Broward

Responsible Agency: Pollution Prevention, Remediation and Air Quality Divisions of Broward County Website: http://dpep.broward.org/Enviros/default.aspx?PossePresentation=FacilitiesAdvancedSearch Website Instructions: Go to URL, under EPD Site Number enter Facility Number and Search.

Facility Number: 00591 DEP ID: 68622400

Alternate Location: Not Reported Tank Number: 00591-20 Install Date: 11/30/2003 Tank Size: 7000

Construction: E. Fiberglass Content: S. Chlorine Compound

Status: Z. Tank No Longer Contains Regulated Substance

Location: Above ground

| DATABASE | STATUS | DISTANCE | ELEVATION | MAP ID |
|---|--------|---------------------|-----------|--------|
| County-Others-FL | Listed | 0.02 miles NW | 11 ft | 413 |
| SITE NAME | | | MAPS | ID |
| City of Hollywood - Water Treatment Plant | | <u>1</u> , <u>3</u> | 00591-BRO | |
| ADDRESS | | CITY | ZIP | |
| 3441 HOLLYWOOD BLVD | | Hollywood | 33021 | |

DETAILS

County: Broward

Website: http://dpep.broward.org/Enviros/default.aspx?PossePresentation=FacilityNumberSearch Go to this website and search using the facility number for more site information.

Responsible Agency: Pollution Prevention, Remediation and Air Quality Division of Broward County

Type: Hazardous Material Sites

URL: http://dpep.broward.org/Enviros/default.aspx?PossePresentation=FacilitiesAdvancedSearch URL Instructions: Go to URL, enter Facility Number under EPD Site Number and Click Search.

Facility Number: 00591

Alternate Location: Not Reported



| DATABASE | STATUS | DISTANCE | ELEVATION | MAP ID |
|---|--------|---------------------|--------------|--------|
| County-UST-FL | Listed | 0.02 miles NW | 11 ft | 413 |
| SITE NAME | | | MAPS | ID |
| City of Hollywood - Water Treatment Plant | | <u>1</u> , <u>3</u> | 00591-09-BRO | |
| ADDRESS | | | CITY | ZIP |
| 3441 HOLLYWOOD BLVD | | | Hollywood | 33021 |
| DETAILS | | | | |

Responsible Agency: Pollution Prevention, Remediation and Air Quality Divisions of Broward County Website: http://dpep.broward.org/Enviros/default.aspx?PossePresentation=FacilitiesAdvancedSearch Website Instructions: Go to URL, under EPD Site Number enter Facility Number and Search.

Facility Number: 00591 DEP ID: 68622400

Alternate Location: Not Reported Tank Number: 00591-09 Install Date: 7/1/1985 Tank Size: 15000

Construction: E. Fiberglass

Content: G. Diesel; Emergency Generator

Status: B. Removed From Site Location: Underground

| DATABASE | STATUS | DISTANCE | ELEVATION | MAP ID |
|---|--------|---------------|---------------------|--------------|
| County-UST-FL | Listed | 0.02 miles NW | 11 ft | 413 |
| SITE NAME | | | MAPS | ID |
| City of Hollywood - Water Treatment Plant | | | <u>1</u> , <u>3</u> | 00591-13-BRO |
| ADDRESS | | CITY | ZIP | |
| 3441 HOLLYWOOD BLVD | | Hollywood | 33021 | |



County: Broward

Responsible Agency: Pollution Prevention, Remediation and Air Quality Divisions of Broward County Website: http://dpep.broward.org/Enviros/default.aspx?PossePresentation=FacilitiesAdvancedSearch

Website Instructions: Go to URL, under EPD Site Number enter Facility Number and Search.

Facility Number: 00591 DEP ID: 68622400

Alternate Location: Not Reported Tank Number: 00591-13

Install Date: 7/16/2002 7:55:03 AM

Tank Size: 4000 Construction: C. Steel

Content: G. Diesel; Emergency Generator

Status: B. Removed From Site Location: Underground

| DATABASE | STATUS | DISTANCE | ELEVATION | MAP ID |
|--------------------------------------|--------|---------------------|-----------|--------|
| ENF-Tanks-FL | Listed | 0.02 miles NW | 11 ft | 413 |
| SITE NAME | | | MAPS | ID |
| HOLLYWOOD CITY WATER TREATMENT PLANT | | <u>1</u> , <u>3</u> | 8622400 | |
| ADDRESS | | CITY | ZIP | |
| 3441 HOLLYWOOD BLVD | | HOLLYWOOD | 33021 | |



Facility ID: 8622400 County Name: Broward Activity Office: TKBWNR DEP Contractor Owned: N Longitude: -80.1769444444444 Latitude: 26.01222222222222

Activity Name: Document Management Activity Opened Date: 4/29/2014 Activity Closed Date: 4/29/2014 Evaluation Result: Complete Inspector Name: Gomez, Alfred E.

Underground Storage Tank (UST): Not Reported Aboveground Storage Tank (AST): Not Reported

Mineral Acid Tank (MAT): Not Reported

Project Description: Closure

Activity Name: Legacy

Activity Opened Date: 5/27/1999
Activity Closed Date: 9/26/2005
Evaluation Result: In Compliance
Inspector Name: Unknown, User
Underground Storage Tank (UST): 1
Aboveground Storage Tank (AST): 0
Mineral Acid Tank (MAT): Not Reported
Project Description: Annual Compliance

Activity Name: Legacy

More Details Link

| DATABASE | STATUS | DISTANCE | ELEVATION | MAP ID |
|------------------------|--------|---------------------|-----------|--------|
| ERNS-US | Listed | 0.02 miles NW | 11 ft | 413 |
| SITE NAME | | | MAPS | ID |
| Not Reported by Agency | | <u>1</u> , <u>3</u> | 300804 | |
| ADDRESS | | CITY | ZIP | |
| 3441 HOLLYWOOD BLVD | | HOLLYWOOD | 33021 | |



Incident Common Information Sequence Number: 300804

Description of Incident: 2000LB CYLINDER / PIGTAIL TUBE FAILED ALLOWING MATERIALS TO BE RELEASEDTHROUGH VALVE

Type of Incident: FIXED

Cause of Incident: EQUIPMENT FAILURE Incident Date/Time: 7/21/1995 8:45:00 AM Incident Date Time Group: OCCURRED Incident Location: Not Reported Location County: BROWARD

Distance Units of Measure: Not Reported

Direction from City: Not Reported

Distance from City: Not Reported

Lat Deg: Not Reported
Lat Min: Not Reported
Lat Sec: Not Reported
Lat Quad: Not Reported
Long Deg: Not Reported
Long Min: Not Reported
Long Sec: Not Reported
Long Quad: Not Reported
Location Section: Not Reported
Location Township: Not Reported
Location Range: Not Reported
Potential Flag: Not Reported

Specific Incident Information More Details Link

| DATABASE | STATUS | DISTANCE | ELEVATION | MAP ID |
|---|--------|---------------------|-----------|--------|
| ERNS-US | Listed | 0.02 miles NW | 11 ft | 413 |
| SITE NAME | | | MAPS | ID |
| CITY OF HOLLYWOOD WATER TREATMENT PLANT | | <u>1</u> , <u>3</u> | 548841 | |
| ADDRESS | | CITY | ZIP | |
| 3441 HOLLYWOOD BLVD. | | HOLLYWOOD | 33019 | |



Incident Common Information Sequence Number: 548841

Description of Incident: VALVE CONTROLLER LEAKED MERCURY DUE TO A BROKEN COPPER TUBING

Type of Incident: FIXED

Cause of Incident: EQUIPMENT FAILURE Incident Date/Time: 11/21/2000 11:30:00 AM Incident Date Time Group: OCCURRED

Incident Location: CITY OF HOLLYWOOD WATER TREATMENT PLANT

Location County: BROWARD
Distance from City: Not Reported
Distance Units of Measure: Not Reported
Direction from City: Not Reported

Lat Deg: Not Reported
Lat Min: Not Reported
Lat Sec: Not Reported
Lat Quad: Not Reported
Long Deg: Not Reported
Long Min: Not Reported
Long Sec: Not Reported
Long Quad: Not Reported
Location Section: Not Reported
Location Township: Not Reported
Location Range: Not Reported
Potential Flag: Not Reported

Specific Incident Information More Details Link

| DATABASE | STATUS | DISTANCE | ELEVATION | MAP ID |
|--------------------------------------|--------|---------------------|-----------|--------|
| Hist-ENF-Tanks-FL | Listed | 0.02 miles NW | 11 ft | 413 |
| SITE NAME | | | MAPS | ID |
| Hollywood City Water Treatment Plant | | <u>1</u> , <u>3</u> | 8622400 | |
| ADDRESS | | CITY | ZIP | |
| 3441 HOLLYWOOD BLVD | | HOLLYWOOD | 33021 | |



Project Num and Description Details: 225130 Compliance Assurance
Hist-ENF-Tanks-FL ID: 65d3bca8-b0b9-4932-860a-b1e9467a18f2
Activity Code Description Detail: TCI Tank Annual Compliance Inspection

Date Done Detail: 08-24-2005 Evaluation Detail: In-Compliance

Fac Name Detail: Hollywood City Water Treatment Plant

Hist-ENF-Tanks-FL ID: 0d15d7e6-8418-4edc-aa05-9cbc575746c2 Activity Code Description Detail: TCI Tank Annual Compliance Inspection

Date Done Detail: 11-18-2003 Evaluation Detail: In-Compliance

Fac Name Detail: Hollywood City Water Treatment Plant

Hist-ENF-Tanks-FL ID: 65d3bca8-b0b9-4932-860a-b1e9467a18f2 Activity Code Description Detail: TCI Tank Annual Compliance Inspection

Date Done Detail: 01-10-2005 Evaluation Detail: In-Compliance

Fac Name Detail: Hollywood City Water Treatment Plant

| DATABASE | STATUS | DISTANCE | ELEVATION | MAP ID |
|------------------------|--------|---------------|--------------|--------|
| RCRA-CESQG-US | Listed | 0.02 miles NW | 11 ft | 413 |
| SITE NAME | | MAPS | ID | |
| HOLLYWOOD WTP, CITY OF | | <u>1, 3</u> | FLT000066894 | |
| ADDRESS | | CITY | ZIP | |
| 3441 HOLLYWOOD BLVD | | HOLLYWOOD | 330216910 | |



Additional details may be found online using the following link:

http://oaspub.epa.gov/enviro/fii_query_dtl.disp_program_facility?pgm_sys_id_in=FLT000066894&pgm_sys_acrnm_in=RCRAINFO

Source Type: Emergency Generator Status Universe: CEG

Generator Status: Conditionally Exempt Small Quantity Generator

Active Site Indicator: H----In Handler Universes: Y In a Universe: Y Short Term Generator: Y

Short Term Generator: Y
Importer Activity: N
Mixed Waste Generator: N
Transporter Activity: N
Transfer Facility: N
Recycler Activity: N
Onsite Burner Exemption: N

Furnace Exemption: N Underground Injection Activity: N Receives Waste From Off-site: N

Receives Waste From Off Universal Waste: N

Universal Waste: N

Universal Waste Destination Facility: N Used Oil Universe: NNNNNNN

Federal Universal Waste: N

Active Site Federally Regulated TSDF: ------ Active Site Converter TSDF: ------

Active Site Converter TSDF: ----Active Site State Regulated TSDF: ------

Federal Indicator: ---

Hazardous Secondary Material Indicator: N

More Details Link

| DATABASE | STATUS | DISTANCE | ELEVATION | MAP ID |
|--------------------------------------|--------|---------------|---------------------|---------|
| UST2-FL | Listed | 0.02 miles NW | 11 ft | 413 |
| SITE NAME | | | MAPS | ID |
| HOLLYWOOD CITY WATER TREATMENT PLANT | | | <u>1</u> , <u>3</u> | 8622400 |
| ADDRESS | | | CITY | ZIP |
| 3441 HOLLYWOOD BLVD | | HOLLYWOOD | 33021 | |



Facility Information : Not Reported

Additional Tank Information Tank location: Underground

Alias: 3 Gallons: 15000

Content: Emerg Generator Diesel (G)

Install Date: 07/01/1985 Tank Status: In Service (U) Tank Determination: DW

| DATABASE | STATUS | DISTANCE | ELEVATION | MAP ID |
|--------------------------------------|--------|---------------|-------------|---------|
| UST-FL | Listed | 0.02 miles NW | 11 ft | 413 |
| SITE NAME | | | MAPS | ID |
| HOLLYWOOD CITY WATER TREATMENT PLANT | | | <u>1, 3</u> | 8622400 |
| ADDRESS | | | CITY | ZIP |
| 3441 HOLLYWOOD BLVD | | | HOLLYWOOD | 33021 |



Facility and Tank

Oculus URL: http://depedms.dep.state.fl.us/Oculus/servlet/login?action=login

URL Instructions: Go to URL, Choose catalog of Storage Tanks, choose Search by Property, under Property, look for Facility-Site ID, enter Facility Id and

Search.

Facility ID: 8622400 COUNTY: 6

Facility Status: OPEN Facility Type: H

Type Description: Local Government

DEP CO: C

Score: Not Reported

Score Effective Date: Not Reported Score When Ranked: Not Reported

Operator: Not Reported Phone: Not Reported

Name Changed: Not Reported Address Changed: Not Reported

Section: Not Reported Township: Not Reported Range: Not Reported

Primary Related Party ID: Not Reported Primary RP Role: Not Reported RP Begin Date: Not Reported RP Name: Not Reported RP Address1: Not Reported RP Address2: Not Reported

RP City: Not Reported RP State: Not Reported More Details Link

| DATABASE | STATUS | DISTANCE | ELEVATION | MAP ID |
|----------------|--------|--------------|---------------------|--------------|
| RCRA-CESQG-US | Listed | 0.02 miles E | 5 ft | 414 |
| SITE NAME | | | MAPS | ID |
| FILPAK | | | <u>1</u> , <u>3</u> | FLT060077500 |
| ADDRESS | | | CITY | ZIP |
| 370 ANSIN BLVD | | | HALLANDALE BEACH | 33009 |



Additional details may be found online using the following link:

http://oaspub.epa.gov/enviro/fii_query_dtl.disp_program_facility?pgm_sys_id_in=FLT060077500&pgm_sys_acrnm_in=RCRAINFO

Source Type: Emergency Generator Status Universe: CEG

Generator Status: Conditionally Exempt Small Quantity Generator

Active Site Indicator: H----In Handler Universes: Y In a Universe: Y Short Term Generator: Y

Snort Ferm Generator: Y
Importer Activity: N
Mixed Waste Generator: N
Transporter Activity: N
Transfer Facility: N
Recycler Activity: N
Onsite Burner Exemption: N

Furnace Exemption: N Underground Injection Activity: N

Receives Waste From Off-site: N

Universal Waste: N

Universal Waste Destination Facility: N Used Oil Universe: NNNNNNN

Federal Universal Waste: N

Active Site Federally Regulated TSDF: -----

Active Site Converter TSDF: ----Active Site State Regulated TSDF: ------

Federal Indicator: ---

Hazardous Secondary Material Indicator: N

| DATABASE | STATUS | DISTANCE | ELEVATION | MAP ID |
|-----------------|--------|--------------|---------------------|--------------|
| RCRA-CESQG-US | Listed | 0.02 miles N | 6 ft | 415 |
| SITE NAME | | | MAPS | ID |
| SUN PRINTING CO | | | <u>1</u> , <u>3</u> | FLTMP9203493 |
| ADDRESS | | | CITY | ZIP |
| 1020 NW 1ST CT | | | HALLANDALE BEACH | 330093904 |



Additional details may be found online using the following link:

http://oaspub.epa.gov/enviro/fii_query_dtl.disp_program_facility?pgm_sys_id_in=FLTMP9203493&pgm_sys_acrnm_in=RCRAINFO

Source Type: Emergency Generator Status Universe: CEG

Generator Status: Conditionally Exempt Small Quantity Generator

Active Site Indicator: H----In Handler Universes: Y In a Universe: Y Short Term Generator: Y

Short Term Generator: Y
Importer Activity: N
Mixed Waste Generator: N
Transporter Activity: N
Transfer Facility: N
Recycler Activity: N
Onsite Burner Exemption: N

Furnace Exemption: N
Underground Injection Activity: N

Underground Injection Activity: N Receives Waste From Off-site: N

Universal Waste: N

Universal Waste Destination Facility: N Used Oil Universe: NNNNNNN

Federal Universal Waste: N

Active Site Federally Regulated TSDF: -----

Active Site Converter TSDF: ----Active Site State Regulated TSDF: ------

Federal Indicator: ---

Hazardous Secondary Material Indicator: N

| DATABASE | STATUS | DISTANCE | ELEVATION | MAP ID |
|-----------------------------|--------|------------------|---------------------|-----------|
| County-Others-FL | Listed | 0.02 miles E | 7 ft | 416 |
| SITE NAME | | | MAPS | ID |
| Jiffy Lube #0634 | | | <u>1</u> , <u>3</u> | 01531-BRO |
| ADDRESS | | | CITY | ZIP |
| 735 W HALLANDALE BEACH BLVD | | Hallandale Beach | 33009 | |



County: Broward

Website: http://dpep.broward.org/Enviros/default.aspx?PossePresentation=FacilityNumberSearch Go to this website and search using the facility number for more site information.

Responsible Agency: Pollution Prevention, Remediation and Air Quality Division of Broward County

Type: Hazardous Material Sites

URL: http://dpep.broward.org/Enviros/default.aspx?PossePresentation=FacilitiesAdvancedSearch URL Instructions: Go to URL, enter Facility Number under EPD Site Number and Click Search.

Facility Number: 01531

Alternate Location: Not Reported

| DATABASE | STATUS | DISTANCE | ELEVATION | MAP ID |
|---------------------------|--------|--------------|---------------------|---------|
| UST-FL | Listed | 0.02 miles E | 7 ft | 416 |
| SITE NAME | | | MAPS | ID |
| JIFFY LUBE #634 | | | <u>1</u> , <u>3</u> | 8943836 |
| ADDRESS | | | CITY | ZIP |
| 735 W HALLANDALE BCH BLVD | | | HALLANDALE | 33009 |



Facility and Tank

Oculus URL: http://depedms.dep.state.fl.us/Oculus/servlet/login?action=login

URL Instructions: Go to URL, Choose catalog of Storage Tanks, choose Search by Property, under Property, look for Facility-Site ID, enter Facility Id and

Search.

Facility ID: 8943836 COUNTY: 6

Facility Status: CLOSED

Facility Type: A

Type Description: Retail Station

DEP CO: P

Score: Not Reported

Score Effective Date: Not Reported Score When Ranked: Not Reported

Operator: Not Reported Phone: Not Reported

Name Changed: Not Reported Address Changed: Not Reported

Section: Not Reported Township: Not Reported Range: Not Reported

Primary Related Party ID: Not Reported Primary RP Role: Not Reported

RP Begin Date: Not Reported
RP Name: Not Reported
RP Address1: Not Reported
RP Address2: Not Reported
RP City: Not Reported
RP State: Not Reported
More Details Link

| DATABASE | STATUS | DISTANCE | ELEVATION | MAP ID |
|-------------------------|--------|--------------|---------------------|--------|
| ERNS-US | Listed | 0.02 miles S | 9 ft | 417 |
| SITE NAME | | | MAPS | ID |
| Not Reported by Agency | | | <u>1</u> , <u>3</u> | 480940 |
| ADDRESS | | | CITY | ZIP |
| 3140 W HALLANDALE BEACH | | | HALLANDALE | |



Incident Common Information Sequence Number: 480940

Description of Incident: PACKAGES/UNKNOWN TENANTS ARE THROWING MOTHBALLS UNDER THE TRAILERSIN THE TRAILER PARK AND

PUTTING IT INTO THE SOIL
Type of Incident: FIXED
Cause of Incident: UNKNOWN

Incident Date/Time: 4/17/1999 2:00:00 PM Incident Date Time Group: DISCOVERED

Incident Location: Not Reported Location County: BROWARD Distance from City: Not Reported Distance Units of Measure: Not Reported Direction from City: Not Reported

Lat Deg: Not Reported
Lat Min: Not Reported
Lat Sec: Not Reported
Lat Quad: Not Reported
Long Deg: Not Reported
Long Min: Not Reported
Long Sec: Not Reported
Long Quad: Not Reported
Location Section: Not Reported
Location Township: Not Reported
Location Range: Not Reported
Potential Flag: Not Reported

Specific Incident Information

More Details Link

| DATABASE | STATUS | DISTANCE | ELEVATION | MAP ID |
|-------------------------|--------|---------------------|-----------|--------|
| ERNS-US | Listed | 0.02 miles S | 9 ft | 417 |
| SITE NAME | | | MAPS | ID |
| Not Reported by Agency | | <u>1</u> , <u>3</u> | 526374 | |
| ADDRESS | | CITY | ZIP | |
| 3140 W HALLANDALE BEACH | | HALLANDALE | 33009 | |



Incident Common Information Sequence Number: 526374

Description of Incident: CALLER SAYS THE SRP IS PLACING MOTH BALLS AND PESTICIDES AROUND THEIR PROPERTY IN ORDER TO MAKE

THE CALLER MOVE
Type of Incident: FIXED
Cause of Incident: OTHER

Incident Date/Time: 4/17/2000 5:30:00 PM Incident Date Time Group: DISCOVERED

Incident Location: Not Reported Location County: BROWARD Distance from City: Not Reported Distance Units of Measure: Not Reported Direction from City: Not Reported

Lat Deg: Not Reported
Lat Min: Not Reported
Lat Sec: Not Reported
Lat Quad: Not Reported
Long Deg: Not Reported
Long Min: Not Reported
Long Sec: Not Reported
Long Quad: Not Reported
Location Section: Not Reported
Location Township: Not Reported
Location Range: Not Reported
Potential Flag: Not Reported

Specific Incident Information

More Details Link

| DATABASE | STATUS | DISTANCE | ELEVATION | MAP ID |
|------------------------------------|--------|--------------|---------------------|-----------|
| County-Others-FL | Listed | 0.02 miles S | 7 ft | 418 |
| SITE NAME | | | MAPS | ID |
| Pembroke Park Recycling & Transfer | | | <u>1</u> , <u>3</u> | 00014-BRO |
| ADDRESS | | CITY | ZIP | |
| 1899 SW 31ST AVE | | | Pembroke Park | 33009 |



County: Broward

Website: http://dpep.broward.org/Enviros/default.aspx?PossePresentation=FacilityNumberSearch Go to this website and search using the facility number for more site information.

Responsible Agency: Pollution Prevention, Remediation and Air Quality Division of Broward County

Type: Hazardous Material Sites

URL: http://dpep.broward.org/Enviros/default.aspx?PossePresentation=FacilitiesAdvancedSearch URL Instructions: Go to URL, enter Facility Number under EPD Site Number and Click Search.

Facility Number: 00014

Alternate Location: Not Reported

| DATABASE | STATUS | DISTANCE | ELEVATION | MAP ID |
|--------------------------------------|-----------|--------------|---------------------|--------|
| Hist-SWF-FL | ACTIVE(A) | 0.02 miles S | 7 ft | 418 |
| SITE NAME | | | MAPS | ID |
| PEMBROKE PARK RECYCLING AND TRANSFER | | | <u>1</u> , <u>3</u> | 55464 |
| ADDRESS | | | CITY | ZIP |
| 1899 SW 31 AVE | | | PEMBROKE PARK | 33009 |



County: BROWARD District: SED Section: 20 Township: 51S Range: 42E

Responsible Authority Name: PROGRESSIVE WASTE SOLUTIONS OF FL, INC.

Responsible Authority Address: 3840 NW 37TH CT

Responsible Authority City: MIAMI Responsible Authority State: FL Responsible Authority Zip: 33142

Responsible Phone Number: Not Reported

Email Address: Not Reported Site Supervisor Name: Not Reported Site Supervisor Address: Not Reported Site Supervisor City: Not Reported Site Supervisor State: Not Reported Site Supervisor Zip: Not Reported

Site Supervisor Phone Number: Not Reported

Email Address1: Not Reported Land Owner Name: Not Reported Land Owner Address: Not Reported Land Owner City: Not Reported Land Owner State: Not Reported Land Owner Zip: Not Reported

Land Owner Phone Number: Not Reported Class Type: PROCESSING FACILITY

Class Description: DISASTER DEBRIS MANAGEMENT SITE

| DATABASE | STATUS | DISTANCE | ELEVATION | MAP ID |
|--|-----------|--------------|---------------------|--------------|
| HWM-FL | Listed | 0.02 miles S | 7 ft | 418 |
| | SITE NAME | | | ID |
| Choice Recycling Services of Broward Inc | | | <u>1</u> , <u>3</u> | FLD982124828 |
| ADDRESS | | | CITY | ZIP |
| 1899 SW 31st Ave | | | Hallandale | 33009 |



Status URL: Not Reported

Oculus URL: http://depedms.dep.state.fl.us/Oculus/servlet/login?action=login

Search URL Instructions: Go to URL, choose Catalog of Hazardous Waste, choose search by property, under property, look for Facility-Site ID, enter EPA

ID and search.

EPA ID: FLD982124828 Location ID: 133394 Site ID: 53067 Handler: Not Reported District Office Code: SED District Office: Southeast District

County: 6

Contact: Not Reported Phone: Not Reported OOIC: HANDL

Relation Feature: VICIN

Facility Inspection Type: Not Reported Last Inspection Date: Not Reported

Status: REVIEWED Datum: NAD83

Collection Method: DPHO Collection Name: KNAUSS_E Collection Date: 8/22/2007

Collection Affiliate: DEPARTMENT OF ENVIRONMENTAL PROTECTION

Collection Program: HW Coordinate Accuracy: 3 Map Source: 2004 DOQQS Map Scale: 24000

Verification Method: DPHO More Details Link

| DATABASE | STATUS | DISTANCE | ELEVATION | MAP ID |
|--|--------|--------------|---------------------|--------------|
| HWM-FL | Listed | 0.02 miles S | 7 ft | 418 |
| SITE NAME | | | MAPS | ID |
| Choice Recycling Services of Broward Inc | | | <u>1</u> , <u>3</u> | FL0000871996 |
| ADDRESS | | | CITY | ZIP |
| 1899 SW 31st Ave | | | Hallandale | 33009 |



Status URL:

https://fldeploc.dep.state.fl.us/www_rcra/reports/genhistory.asp?epaid=FL0000871996&name=Choice%20Recycling%20Services%20of%20Broward%20Inc Oculus URL: http://depedms.dep.state.fl.us/Oculus/servlet/login?action=login

Search URL Instructions: Go to URL, choose Catalog of Hazardous Waste, choose search by property, under property, look for Facility-Site ID, enter EPA

ID and search.

EPA ID: FL0000871996 Location ID: 133394 Site ID: 53067 Handler: CES

District Office Code: SED District Office: Southeast District

County: 6

Contact: Joey Quinter Phone: Not Reported OOIC: HANDL

Relation Feature: VICIN

Facility Inspection Type: CESQG-CEI; UOG-CI

Last Inspection Date: 1/12/2012

Status: REVIEWED Datum: NAD83

Collection Method: DPHO Collection Name: KNAUSS_E Collection Date: 8/22/2007

Collection Affiliate: DEPARTMENT OF ENVIRONMENTAL PROTECTION

Collection Program: HW Coordinate Accuracy: 3 Map Source: 2004 DOQQS

Map Scale: 24000

Verification Method: DPHO More Details Link

| DATABASE | STATUS | DISTANCE | ELEVATION | MAP ID |
|--------------------|--------|---------------------|--------------|--------|
| RCRA-CESQG-US | Listed | 0.02 miles S | 7 ft | 418 |
| SITE NAME | | | MAPS | ID |
| V PONTE & SONS L C | | <u>1</u> , <u>3</u> | FLT970057527 | |
| ADDRESS | | CITY | ZIP | |
| 1899 SW 31ST AVE | | HALLANDALE | 330092021 | |



Additional details may be found online using the following link:

http://oaspub.epa.gov/enviro/fii_query_dtl.disp_program_facility?pgm_sys_id_in=FLT970057527&pgm_sys_acrnm_in=RCRAINFO

Source Type: Emergency Generator Status Universe: CEG

Generator Status: Conditionally Exempt Small Quantity Generator

Active Site Indicator: H----In Handler Universes: Y In a Universe: Y Short Term Generator: Y

Short Term Generator: Y
Importer Activity: N
Mixed Waste Generator: N
Transporter Activity: N
Transfer Facility: N
Recycler Activity: N
Onsite Burner Exemption: N

Furnace Exemption: N Underground Injection Activity: N Receives Waste From Off-site: N

Universal Waste: N

Universal Waste Destination Facility: N Used Oil Universe: NNNNNNN

Federal Universal Waste: N

Active Site Federally Regulated TSDF: -----

Active Site Converter TSDF: ----Active Site State Regulated TSDF: ------

Federal Indicator: ---

Hazardous Secondary Material Indicator: N

| DATABASE | STATUS | DISTANCE | ELEVATION | MAP ID |
|--|--------|--------------|---------------------|--------------|
| RCRA-CESQG-US | Listed | 0.02 miles S | 7 ft | 418 |
| SITE NAME | | | MAPS | ID |
| CHOICE RECYCLING SERVICES OF BROWARD INC | | | <u>1</u> , <u>3</u> | FL0000871996 |
| ADDRESS | | | CITY | ZIP |
| 1899 SW 31ST AVE | | | HALLANDALE | 330092021 |



Additional details may be found online using the following link:

http://oaspub.epa.gov/enviro/fii_query_dtl.disp_program_facility?pgm_sys_id_in=FL0000871996&pgm_sys_acrnm_in=RCRAINFO

Source Type: Implementer Generator Status Universe: CEG

Generator Status: Conditionally Exempt Small Quantity Generator

NAICS1: SOLID WASTE COLLECTION

Active Site Indicator: H---Owner Name: NON NOTIFIED

Operator Name: CHOICE RECYCLING SERVICES OF BROWARD INC

In Handler Universes: Y

In a Universe: Y

Short Term Generator: N
Importer Activity: N
Mixed Waste Generator: N
Transporter Activity: N
Transfer Facility: N
Recycler Activity: N
Onsite Burner Exemption: N
Furnace Exemption: N

Underground Injection Activity: N Receives Waste From Off-site: N

Universal Waste: N

Universal Waste Destination Facility: N

Used Oil Universe: NNNNNNN Federal Universal Waste: N

Active Site Federally Regulated TSDF: -----

Active Site Converter TSDF: -----

| DATABASE | STATUS | DISTANCE | ELEVATION | MAP ID |
|--------------------------------------|--------|--------------|---------------------|--------|
| SWF-FL | Active | 0.02 miles S | 7 ft | 418 |
| SITE NAME | | | MAPS | ID |
| PEMBROKE PARK RECYCLING AND TRANSFER | | | <u>1</u> , <u>3</u> | 55464 |
| ADDRESS | | | CITY | ZIP |
| 1899 SW 31 AVE | | | HALLANDALE | 33009 |



URL:

DETAILS

Solid Waste Facilities URL Links

Test Site Inventory Report URL: https://fldeploc.dep.state.fl.us/www wacs/Reports/SW Testsite Inventory Options.asp?txtFacility=55464

Test Site Result URL: https://fideploc.dep.state.fl.us/www wacs/Reports/SW Facility Testsite Results Date.asp?txtFacility=55464

Comparison Report https://fldeploc.dep.state.fl.us/www_wacs/Reports/SW_Facility_Testsite_Results_Analysis_Compliance_Main_2.asp?facilityid=55464

Facility Activities URL: https://fldeploc.dep.state.fl.us/www_wacs/Reports/SW_Facility_Activity.asp?wacsid=55464

GIS Map URL: http://ca.dep.state.fl.us/mapdirect/?focus=solidwaste&zoom=query&querytype=swacs&queryvalues=55464 Documents in OCULUS URL: https://fldeploc.dep.state.fl.us/WWW WACS/REPORTS/SW Facility Docs.asp?wacsid=55464

PA Permits URL: https://fldeploc.dep.state.fl.us/www_wacs/Reports/SW_Facility_PA_Permit_Inventory.asp?facilityid=55464

Search URL: http://depedms.dep.state.fl.us/Oculus/servlet/login

Search URL Instructions: Go to URL, Click on Public Log in, Search by Solid Waste and Enter ID for Facility.

Solid Waste Facilities Information

County: BROWARD District: SED Facility ID: 55464 Section: 20 Township: 51S

Range: 42E

Responsible Authority Name: PROGRESSIVE WASTE SOLUTIONS OF FL, INC.

Responsible Authority Address: 3840 NW 37TH CT

Responsible Authority City: MIAMI Responsible Authority State: FL Responsible Authority Zip: 33142 Responsible Authority Phone Number: Responsible Authority Email Address:

| DATABASE | STATUS | DISTANCE | ELEVATION | MAP ID |
|---------------------------|--------|--------------|---------------------|-----------|
| County-Others-FL | Listed | 0.03 miles N | 6 ft | 419 |
| SITE NAME | | | MAPS | ID |
| Town of Pembroke Park MLS | | | <u>1</u> , <u>3</u> | 12266-BRO |
| ADDRESS | | | CITY | ZIP |
| 2700 S PARK RD | | | Pembroke Park | 33009 |



County: Broward

Website: http://dpep.broward.org/Enviros/default.aspx?PossePresentation=FacilityNumberSearch Go to this website and search using the facility number

for more site information.

Responsible Agency: Pollution Prevention, Remediation and Air Quality Division of Broward County

Type: Hazardous Material Sites

URL: http://dpep.broward.org/Enviros/default.aspx?PossePresentation=FacilitiesAdvancedSearch URL Instructions: Go to URL, enter Facility Number under EPD Site Number and Click Search.

Facility Number: 12266

Alternate Location: Not Reported

| DATABASE | STATUS | DISTANCE | ELEVATION | MAP ID |
|--|-----------|--------------|---------------------|--------------|
| FTTS-ENF-US | Listed | 0.03 miles N | 6 ft | 420 |
| | SITE NAME | | | ID |
| SUPERIOR CLEANING SUPPLY ENTERPRISES, INC. | | | <u>1</u> , <u>3</u> | 110017714231 |
| ADDRESS | | | CITY | ZIP |
| 1061 NW 1ST COURT | | | HALLANDALE | 33009-3903 |



Enforcement Action Identifier: 04-2004-3027

Enforcement Action Name: SUPERIOR CLEANING SUPPLY ENTERPRISES, INC.

Achieved Date: Not Reported

Complaint/Proposed Order Actual Dat: 8/24/2004

EFA Region: 04

Enforcement Action Status: Closed Enforcement Agency Type: Not Reported

Final Order Type: Not Reported

Final Ordr Iss/Final Ordr Enter Dte: Not Reported

Forum: Administrative - Formal

Primary Law: Federal Insecticide, Fungicide, and Rodenticide Act

Enforcement Action Identifier: 04-2004-3424

Enforcement Action Name: SUPERIOR CLEANING SUPPLY ENTERPRISES, INC.

Achieved Date: Not Reported

Complaint/Proposed Order Actual Dat: Not Reported

EFA Region: 04

Enforcement Action Status: Closed Enforcement Agency Type: Not Reported

Final Order Type: Administrative Compliance Orders Final Ordr Iss/Final Ordr Enter Dte: 3/12/2004

Forum: Administrative - Formal

Primary Law: Federal Insecticide, Fungicide, and Rodenticide Act

Enforcement Action Identifier: 04-2005-3010

Enforcement Action Name: SUPERIOR CLEANING SUPPLY ENTERPRISES, INC.

Achieved Date: Not Reported More Details Link

| DATABASE | STATUS | DISTANCE | ELEVATION | MAP ID |
|-----------------|--------|--------------|---------------------|---------|
| CF-FL | Listed | 0.03 miles W | 4 ft | 421 |
| SITE NAME | | | MAPS | ID |
| SUNSHINE #165 | | | <u>1</u> , <u>3</u> | 8502207 |
| ADDRESS | | | CITY | ZIP |
| 3034 JOHNSON ST | | | HOLLYWOOD | 33021 |



Program Site ID: 8502207 Name: SUNSHINE #165 Program Area: Petroleum Office / District: PCLP6 County: BROWARD Offsite Contamination: N Project Manager: MICKLE_FG

Priority Score: 61

Remediation Status: ACTIVE Date Known Off-Site: Not Reported

Datum: HARN

Collection Method: DPHO Program Eligible? (Y/N): Y

Program Ineligible? (Y/N): Not Reported Agency Provided Longitude: -80.1692776944444 Agency Provided Latitude: 26.0181350277778

| DATABASE | STATUS | DISTANCE | ELEVATION | MAP ID |
|------------------|--------|--------------|---------------------|-----------|
| County-Others-FL | Listed | 0.03 miles W | 4 ft | 421 |
| SITE NAME | | | MAPS | ID |
| AMOCO OIL CO | | | <u>1</u> , <u>3</u> | 1511A-BRO |
| ADDRESS | | | CITY | ZIP |
| 3034 JOHNSON ST | | | Hollywood | 33021 |



County: Broward

Responsible Agency: Pollution Prevention Remediation and Air Quality Division of Broward County

Report Type: Semi-Annual Inventory Report on Contaminated Locations

Site Number: 1511A Site Number Big: SF-1511A

Job ID: 16141996

DEP Facility Number: 68502207

Program Type: FDEP
Facility Type: Gas Station
Pollutant: Gasoline
Lead Agency: BCEPD

Active: Y

X-Coordinate: 929122.097069408 Y-Coordinate: 613134.715569671

Agency Provided Longitude: -80.168850203 Agency Provided Latitude: -80.168850203

| DATABASE | STATUS | DISTANCE | ELEVATION | MAP ID |
|------------------|-----------------|--------------|-----------|-----------|
| County-Others-FL | Listed | 0.03 miles W | 4 ft | 421 |
| | SITE NAME | | | ID |
| | Marathon #165 | | | 02631-BRO |
| ADDRESS | | | CITY | ZIP |
| | 3034 JOHNSON ST | | Hollywood | 33021 |

DETAILS

County: Broward

Website: http://dpep.broward.org/Enviros/default.aspx?PossePresentation=FacilityNumberSearch Go to this website and search using the facility number for more site information.

Responsible Agency: Pollution Prevention, Remediation and Air Quality Division of Broward County

Type: Hazardous Material Sites

URL: http://dpep.broward.org/Enviros/default.aspx?PossePresentation=FacilitiesAdvancedSearch URL Instructions: Go to URL, enter Facility Number under EPD Site Number and Click Search.

Facility Number: 02631

Alternate Location: Not Reported



| STATUS | DISTANCE | ELEVATION | MAP ID |
|-----------------|---|--|---|
| Closed | 0.03 miles W | 4 ft | 421 |
| SITE NAME | | | ID |
| AMO Group, Inc. | | | NOV04-0023-BRO |
| ADDRESS | | | ZIP |
| 3034 JOHNSON ST | | | 33021 |
| | Closed SITE NAME AMO Group, Inc. ADDRESS | Closed 0.03 miles W SITE NAME AMO Group, Inc. ADDRESS | Closed 0.03 miles W 4 ft SITE NAME MAPS AMO Group, Inc. 1, 3 ADDRESS CITY |

County: Broward

Responsible Agency: Pollution Prevention, Remediation and Air Quality Division of Broward County

Type: NOV Sites

URL: http://dpep.broward.org/Enviros/default.aspx?PossePresentation=FacilitiesAdvancedSearch URL Instructions: Go to URL and enter File Number under EPD Site Number and click search.

File Number: NOV04-0023

Closest Major Intersection: Not Reported

Violation: 01/08/2004 Date Completed: 4/28/2006 Customer: AMO Group, Inc.

Code Section: 27-309(a)(3)a. Storage Tanks: Operation and Maintenance

Status: Closed

Customer: AMO Group, Inc.

Code Section: 27-310 Before 5/24/05 Storage Tanks: Financial Responsibility

Status: Closed

Customer: AMO Group, Inc.

Code Section: 27-311(b) Recordkeeping

Status: Closed

Customer: AMO Group, Inc.

Code Section: 27-308(a)(1)a.2. Storage Tanks: Release Detection Standards

Status: Closed

Customer: AMO Group, Inc.

Code Section: 27-308(a)(1)a.1. Release Detection Standards



| DATABASE | STATUS | DISTANCE | ELEVATION | MAP ID |
|-----------------|---------------|--------------|-----------|--------------|
| County-UST-FL | Listed | 0.03 miles W | 4 ft | 421 |
| | SITE NAME | | | ID |
| | Marathon #165 | | | 02631-02-BRO |
| | ADDRESS | | | ZIP |
| 3034 JOHNSON ST | | | Hollywood | 33021 |
| DETAILS | | | | |

County: Broward

Responsible Agency: Pollution Prevention, Remediation and Air Quality Divisions of Broward County Website: http://dpep.broward.org/Enviros/default.aspx?PossePresentation=FacilitiesAdvancedSearch Website Instructions: Go to URL, under EPD Site Number enter Facility Number and Search.

Facility Number: 02631 DEP ID: 68502207

Alternate Location: Not Reported Tank Number: 02631-02 Install Date: 11/30/1989 Tank Size: 10000 Construction: C. Steel

Content: B. Unleaded Gasoline

Status: 1. Installation / Modification; Out-of-Service

Location: Underground

| DATABASE | STATUS | DISTANCE | ELEVATION | MAP ID |
|-----------------|--------|--------------|---------------------|--------------|
| County-UST-FL | Listed | 0.03 miles W | 4 ft | 421 |
| SITE NAME | | | MAPS | ID |
| Marathon #165 | | | <u>1</u> , <u>3</u> | 02631-01-BRO |
| ADDRESS | | | CITY | ZIP |
| 3034 JOHNSON ST | | | Hollywood | 33021 |



County: Broward

Responsible Agency: Pollution Prevention, Remediation and Air Quality Divisions of Broward County Website: http://dpep.broward.org/Enviros/default.aspx?PossePresentation=FacilitiesAdvancedSearch Website Instructions: Go to URL, under EPD Site Number enter Facility Number and Search.

Facility Number: 02631 DEP ID: 68502207

Alternate Location: Not Reported Tank Number: 02631-01 Install Date: 11/30/1989 Tank Size: 10000 Construction: C. Steel

Content: B. Unleaded Gasoline

Status: 1. Installation / Modification; Out-of-Service

Location: Underground

| DATABASE | STATUS | DISTANCE | ELEVATION | MAP ID |
|-----------------|--------|--------------|---------------------|--------------|
| County-UST-FL | Listed | 0.03 miles W | 4 ft | 421 |
| SITE NAME | | | MAPS | ID |
| Marathon #165 | | | <u>1</u> , <u>3</u> | 02631-04-BRO |
| ADDRESS | | | CITY | ZIP |
| 3034 JOHNSON ST | | | Hollywood | 33021 |

DETAILS

County: Broward

Responsible Agency: Pollution Prevention, Remediation and Air Quality Divisions of Broward County Website: http://dpep.broward.org/Enviros/default.aspx?PossePresentation=FacilitiesAdvancedSearch Website Instructions: Go to URL, under EPD Site Number enter Facility Number and Search.

Facility Number: 02631 DEP ID: 68502207

Alternate Location: Not Reported Tank Number: 02631-04 Install Date: 11/30/1989 Tank Size: 550 Construction: C. Steel

Content: L. Waste Oil/Used Oil

Status: T. Temporarily Out-of-Service, Locked and Monitored

Location: Underground



| DATABASE | STATUS | DISTANCE | ELEVATION | MAP ID | |
|-----------------|---------------|--------------|-----------|--------------|--|
| County-UST-FL | Listed | 0.03 miles W | 4 ft | 421 | |
| | SITE NAME | | | ID | |
| | Marathon #165 | | | 02631-03-BRO | |
| | ADDRESS | | | ZIP | |
| 3034 JOHNSON ST | | | Hollywood | 33021 | |
| DETAILS | | | | | |

County: Broward

Responsible Agency: Pollution Prevention, Remediation and Air Quality Divisions of Broward County Website: http://dpep.broward.org/Enviros/default.aspx?PossePresentation=FacilitiesAdvancedSearch Website Instructions: Go to URL, under EPD Site Number enter Facility Number and Search.

Facility Number: 02631 DEP ID: 68502207

Alternate Location: Not Reported Tank Number: 02631-03 Install Date: 11/30/1989 Tank Size: 10000 Construction: C. Steel

Content: B. Unleaded Gasoline

Status: 1. Installation / Modification; Out-of-Service

Location: Underground

| DATABASE | STATUS | DISTANCE | ELEVATION | MAP ID |
|-----------------|--------|--------------|---------------------|---------|
| ENF-Tanks-FL | Listed | 0.03 miles W | 4 ft | 421 |
| SITE NAME | | | MAPS | ID |
| SUNSHINE #165 | | | <u>1</u> , <u>3</u> | 8502207 |
| ADDRESS | | | CITY | ZIP |
| 3034 JOHNSON ST | | | HOLLYWOOD | 33021 |



Facility ID: 8502207 County Name: Broward Activity Office: TKBWNR DEP Contractor Owned: N Longitude: -80.1691666666667 Latitude: 26.01638888888889

Activity Name: Electronic Communication Activity Opened Date: 12/20/2013 Activity Closed Date: 12/20/2013 Evaluation Result: Satisfied Inspector Name: Wicke, Charles J.

Underground Storage Tank (UST): Not Reported Aboveground Storage Tank (AST): Not Reported

Mineral Acid Tank (MAT): Not Reported Project Description: Annual Compliance

Activity Name: Electronic Communication

Activity Opened Date: 8/4/2015 Activity Closed Date: 8/4/2015 Evaluation Result: Satisfied Inspector Name: Mangin, Tom

Underground Storage Tank (UST): Not Reported Aboveground Storage Tank (AST): Not Reported

Mineral Acid Tank (MAT): Not Reported Project Description: Non-Compliance

Activity Name: Emergency Preparedness Information

| DATABASE | STATUS | DISTANCE | ELEVATION | MAP ID |
|---------------------|--------|--------------|---------------------|---------|
| Hist-ENF-Tanks-FL | Listed | 0.03 miles W | 4 ft | 421 |
| SITE NAME | | | MAPS | ID |
| Marathon Johnson St | | | <u>1</u> , <u>3</u> | 8502207 |
| ADDRESS | | | CITY | ZIP |
| 3034 JOHNSON ST | | | HOLLYWOOD | 33021 |



Project Num and Description Details: 204141 Compliance Assurance Hist-ENF-Tanks-FL ID: c14a9c15-f6e4-4635-abdd-9817151a59d4

Activity Code Description Detail: CWOE Compliance W/O Formal Enforcement Action

Date Done Detail: 01-27-2006 Evaluation Detail: Not Reported Fac Name Detail: Marathon Johnson St

Hist-ENF-Tanks-FL ID: c14a9c15-f6e4-4635-abdd-9817151a59d4 Activity Code Description Detail: TCR Tank Compliance Re-Inspection

Date Done Detail: 01-27-2006 Evaluation Detail: In-Compliance Fac Name Detail: Marathon Johnson St

Hist-ENF-Tanks-FL ID: c14a9c15-f6e4-4635-abdd-9817151a59d4 Activity Code Description Detail: NCLI Non-Compliance Letter Issued

Date Done Detail: 01-05-2006
Evaluation Detail: Not Reported
Fac Name Detail: Marathon Johnson St

Hist-ENF-Tanks-FL ID: c14a9c15-f6e4-4635-abdd-9817151a59d4 Activity Code Description Detail: TCI Tank Annual Compliance Inspection

Date Done Detail: 01-05-2006

Evaluation Detail: Minor Out-of-Compliance Fac Name Detail: Marathon Johnson St

Hist-ENF-Tanks-FL ID: c14a9c15-f6e4-4635-abdd-9817151a59d4 Activity Code Description Detail: IRFR Incident Report Form Received

| DATABASE | STATUS | DISTANCE | ELEVATION | MAP ID |
|---------------------|--------------|---------------------|-----------|--------|
| Hist-FL | Name Changed | 0.03 miles W | 4 ft | 421 |
| SITE NAME | | | MAPS | ID |
| MARATHON JOHNSON ST | | <u>1</u> , <u>3</u> | 8502207 | |
| ADDRESS | | CITY | ZIP | |
| 3034 JOHNSON ST | | HOLLYWOOD | 33021 | |



Original Database: UST2-FL Last Agency Status: Listed Archive Date: 12/21/15

Name Changed-Facility ID: 8502207

County: BROWARD
DEP Contractor Owned: No
Facility Status: OPEN

Facility Type: Retail Station (A)(A)
Facility Determination: Double Wall (DW)

Alias: 1R1 Gallons: 10000

Content: Unleaded Gas (B) Install Date: 11/01/1989 Tank Status: In Service (U) Tank Determination: DW

Alias: 2R1 Gallons: 10000

Content: Unleaded Gas (B) Install Date: 11/01/1989 Tank Status: In Service (U) Tank Determination: DW

Alias: 3R1 Gallons: 10000

Content: Unleaded Gas (B)
Install Date: 11/01/1989
More Details Link

| DATABASE | STATUS | DISTANCE | ELEVATION | MAP ID |
|-----------------------------|--------|--------------|---------------------|--------------|
| HWM-FL | Listed | 0.03 miles W | 4 ft | 421 |
| SITE NAME | | | MAPS | ID |
| Amoco Service Station #1982 | | | <u>1</u> , <u>3</u> | FLD984212324 |
| ADDRESS | | | CITY | ZIP |
| 3034 Johnson St | | | Hollywood | 33021 |



Status URL: Not Reported

Oculus URL: http://depedms.dep.state.fl.us/Oculus/servlet/login?action=login

Search URL Instructions: Go to URL, choose Catalog of Hazardous Waste, choose search by property, under property, look for Facility-Site ID, enter EPA

ID and search.

EPA ID: FLD984212324 Location ID: 134401 Site ID: 44253 Handler: NHR

District Office Code: SED
District Office: Southeast District

County: 6

Contact: Not Reported Phone: Not Reported OOIC: HANDL

Relation Feature: EXACT Facility Inspection Type: NHR-CEI Last Inspection Date: 6/7/2011

Status: REVIEWED Datum: HARN

Collection Method: DPHO
Collection Name: HYDE_J
Collection Date: 1/12/2004
Collection Affiliate: DEP
Collection Program: HW
Coordinate Accuracy: 4
Map Source: 1999 doqs
Map Scale: 3310

Verification Method: DPHO More Details Link

| DATABASE | STATUS | DISTANCE | ELEVATION | MAP ID |
|-----------------|--------|--------------|---------------------|---------|
| Lust-Open-FL | Open | 0.03 miles W | 4 ft | 421 |
| SITE NAME | | | MAPS | ID |
| SUNSHINE #165 | | | <u>1</u> , <u>3</u> | 8502207 |
| ADDRESS | | | CITY | ZIP |
| 3034 JOHNSON ST | | | HOLLYWOOD | 33021 |



Discharge Information

Oculus URL: http://depedms.dep.state.fl.us/Oculus/servlet/login?action=login

URL Instructions: Go to URL, Choose catalog of Storage Tanks, choose Search by Property, under Property, look for Facility-Site ID, enter Facility Id and

Search.

Facility ID: 8502207 District: SED County Code: 6

County Name: BROWARD Facility Status: OPEN Facility Type: A

Facility Type Description: Retail Station
Discharge Combined With: Not Reported

Discharge Date: 12/16/1988

Discharge Cleanup Status: RA - RA ONGOING Discharge Cleanup Status Date: 6/7/2002

Cleanup Work Status: INACTIVE

Cleanup Required: R - CLEANUP REQUIRED

Information Source: E - EDI Other Source: Not Reported Eligibility Indicator: E - ELIGIBLE

Site Mgr: MICKLE_FG

Site Mgr End Date: Not Reported

Tank Office: PCLP6 - BROWARD CNTY ENVIRONMENTAL PROTECTION DEPT

Rank: 674 SCORE: 61

Score Effective Date: 1/22/2007

Discharge Combined With: Not Reported

| DATABASE | STATUS | DISTANCE | ELEVATION | MAP ID |
|-----------------------------|--------|--------------|---------------------|--------------|
| RCRA-NON-US | Listed | 0.03 miles W | 4 ft | 421 |
| SITE NAME | | | MAPS | ID |
| AMOCO SERVICE STATION #1982 | | | <u>1</u> , <u>3</u> | FLD984212324 |
| ADDRESS | | | CITY | ZIP |
| 3034 JOHNSON ST | | | HOLLYWOOD | 33021 |



Additional details may be found online using the following link:

http://oaspub.epa.gov/enviro/fii_query_dtl.disp_program_facility?pgm_sys_id_in=FLD984212324&pgm_sys_acrnm_in=RCRAINFO

Source Type: Implementer Generator Status Universe: N Generator Status: Non-Generator

NAICS1: GASOLINE STATIONS WITH CONVENIENCE STORES

Active Site Indicator: -----

Owner Name: SHLOMO SLOTWINER

In Handler Universes: N In a Universe: N

Short Term Generator: N Importer Activity: N Mixed Waste Generator: N Transporter Activity: N Transfer Facility: N Recycler Activity: N Onsite Burner Exemption: N

Furnace Exemption: N Underground Injection Activity: N Receives Waste From Off-site: N

Universal Waste: N

Universal Waste Destination Facility: N

Used Oil Universe: NNNNNNN Federal Universal Waste: N

Active Site Federally Regulated TSDF: -----

Active Site Converter TSDF: ----Active Site State Regulated TSDF: ------

| DATABASE | STATUS | DISTANCE | ELEVATION | MAP ID |
|-----------------|--------|---------------------|-----------|--------|
| UST2-FL | Listed | 0.03 miles W | 4 ft | 421 |
| SITE NAME | | | MAPS | ID |
| SUNSHINE #165 | | <u>1</u> , <u>3</u> | 8502207 | |
| ADDRESS | | CITY | ZIP | |
| 3034 JOHNSON ST | | HOLLYWOOD | 33021 | |



Facility Information

URL: http://www.dep.state.fl.us/waste/categories/tanks/pages/first_inst.htm URL Instructions: Go to URL, Open First Portal, and Search in Cover Page Report.

Facility ID: 8502207 County: BROWARD

Facility Type: Retail Station (A) DEP Contractor Owned: PND Facility Status: OPEN

Facility Determination: Double Wall (DW)

Total Number of Tanks: 4

Total Number of Single Walled Tanks: 0
Total Number of Double Walled Tanks: 4
Total Number of Aboveground Storage Tanks: 0
Number of AST Single Walled Tanks: 0
Number of AST Double Walled Tanks: 0
Total Number of Underground Storage Tanks: 4
Number of UST Single Walled Tanks: 0
Number of UST Double Walled Tanks: 4

Additional Tank Information Tank location: Underground

Alias: 1R1 Gallons: 10000

Content: Unleaded Gas (B)
Install Date: 11/01/1989
Tank Status: In Service (U)
More Details Link

| DATABASE | STATUS | DISTANCE | ELEVATION | MAP ID |
|-----------------|--------|--------------|---------------------|---------|
| UST-FL | Listed | 0.03 miles W | 4 ft | 421 |
| SITE NAME | | | MAPS | ID |
| SUNSHINE #165 | | | <u>1</u> , <u>3</u> | 8502207 |
| ADDRESS | | | CITY | ZIP |
| 3034 JOHNSON ST | | | HOLLYWOOD | 33021 |



Facility and Tank

Oculus URL: http://depedms.dep.state.fl.us/Oculus/servlet/login?action=login

URL Instructions: Go to URL, Choose catalog of Storage Tanks, choose Search by Property, under Property, look for Facility-Site ID, enter Facility Id and

Search.

Facility ID: 8502207 COUNTY: 6

Facility Status: OPEN Facility Type: A

Type Description: Retail Station

DEP CO: P Score: 61

Score Effective Date: 1/22/2007 Score When Ranked: 75 Operator: MAXIMO ALVAREZ Phone: (305)477-5800 Name Changed: 4/22/2015 Address Changed: 4/22/2015 Section: Not Reported Township: Not Reported Range: Not Reported

Primary Related Party ID: 21275
Primary RP Role: ACCOUNT OWNER

RP Begin Date: 4/22/2015

RP Name: SUNSHINE GASOLINE DIST INC

RP Address1: 1650 NW 87TH AVE RP Address2: ATTN: MAXIMO ALVAREZ

RP City: MIAMI RP State: FL

| DATABASE | STATUS | DISTANCE | ELEVATION | MAP ID |
|------------------|--------------|------------------|---------------------|-----------|
| County-Others-FL | Listed | 0.03 miles E | 5 ft | 422 |
| SITE NAME | | | MAPS | ID |
| | Filpak, Inc. | | <u>1</u> , <u>3</u> | 00324-BRO |
| ADDRESS | | CITY | ZIP | |
| 1060 NW 3RD ST | | Hallandale Beach | 33009 | |



County: Broward

Website: http://dpep.broward.org/Enviros/default.aspx?PossePresentation=FacilityNumberSearch Go to this website and search using the facility number for more site information.

Responsible Agency: Pollution Prevention, Remediation and Air Quality Division of Broward County

Type: Hazardous Material Sites

URL: http://dpep.broward.org/Enviros/default.aspx?PossePresentation=FacilitiesAdvancedSearch URL Instructions: Go to URL, enter Facility Number under EPD Site Number and Click Search.

Facility Number: 00324

Alternate Location: Not Reported

| DATABASE | STATUS | DISTANCE | ELEVATION | MAP ID |
|----------------------------|--------|---------------------|---------------|--------|
| AST-FL | Listed | 0.03 miles W | 8 ft | 423 |
| SITE NAME | | | MAPS | ID |
| SHORELINE FOUNDATIONS INC | | <u>1</u> , <u>3</u> | 8622450 | |
| ADDRESS | | | CITY | ZIP |
| 3221 W HALLANDALE BCH BLVD | | | PEMBROKE PARK | 33084 |



Facility and Tank

Oculus URL: http://depedms.dep.state.fl.us/Oculus/servlet/login?action=login

URL Instructions: Go to URL, Choose catalog of Storage Tanks, choose Search by Property, under Property, look for Facility-Site ID, enter Facility Id and

Search.

Facility ID: 8622450

County: 6

Facility Status: CLOSED

Facility Type: C

Type Description: Fuel user/Non-retail

DEP CO: P Score: 10

Score Effective Date: 11/4/1997 Score When Ranked: 10

Operator: WEEKLEY ASPHALT PAVING, INC.

Phone: (954)983-4636 Name Changed: Not Reported Address Changed: Not Reported

Section: 29 Township: 51S Range: 42E

Primary Related Party ID: 23619
Primary RP Role: ACCOUNT OWNER

RP Begin Date: 5/20/1994

RP Name: WEEKLEY ASPHALT PAVING INC

RP Address1: PO BOX 820010 RP Address2: Not Reported RP City: SOUTH FLORIDA

RP State: FL

| DATABASE | STATUS | DISTANCE | ELEVATION | MAP ID |
|------------------------------|--------|--------------|-------------|---------------|
| County-Others-FL | Listed | 0.03 miles W | 8 ft | 423 |
| SITE NAME | | | MAPS | ID |
| SHORELINE FOUNDATION INC | | | <u>1, 3</u> | 31107-ENF-MDD |
| ADDRESS | | | CITY | ZIP |
| 3221 W HALLANDALE BEACH BLVD | | | PEMBROKE PK | |



County: Miami-Dade

Responsible Agency: Miami-Dade Regulatory and Economic Resources Department

Note: This ID has been assigned by ERS

URL: http://derm.miamidade.gov/NetFYI/cgi/NetFYICgi.EXE?METHOD=ViewLogin

URL Instruction: Go to URL click accept, click library search, click permitted facilities, filter work type group, search by ID

Facility Type: Enforcement FOLIO: 2.3232006075e+011

Division Enforcement Officer: RAMDIJ

Case Type Code: COA
Case Type: Coastal
Case Status Code: C
Case Status: Closed
Case Status Level Code: T
Case Status Level: Ticket Issued
Case Status Date: 3/17/1992

| DATABASE | STATUS | DISTANCE | ELEVATION | MAP ID |
|------------------------------|--------|--------------|---------------------|----------|
| County-Others-FL | Listed | 0.03 miles W | 8 ft | 423 |
| SITE NAME | | | MAPS | ID |
| SHORELINE FOUNTAINS INC | | | <u>1</u> , <u>3</u> | 1710-BRO |
| ADDRESS | | | CITY | ZIP |
| 3221 W HALLANDALE BEACH BLVD | | | Pembroke Park | 33023 |

DETAILS

County: Broward

Responsible Agency: Pollution Prevention Remediation and Air Quality Division of Broward County

Report Type: Semi-Annual Inventory Report on Contaminated Locations

Site Number: 1710 Site Number Big: SF-1710 Job ID: 16151409

DEP Facility Number: 68622450

Program Type: PCR Facility Type: Vacant Lot Pollutant: Petroleum Lead Agency: BCEPD

Active: Y

X-Coordinate: 927011.103526978 Y-Coordinate: 601062.188299791

Agency Provided Longitude: -80.1755095534 Agency Provided Latitude: -80.1755095534



| DATABASE | STATUS | DISTANCE | ELEVATION | MAP ID |
|----------------------------|--------|--------------|---------------------|--------------|
| HWM-FL | Listed | 0.03 miles W | 8 ft | 423 |
| SITE NAME | | | MAPS | ID |
| Mike Hunter Inc | | | <u>1</u> , <u>3</u> | FLD984168385 |
| ADDRESS | | | CITY | ZIP |
| 3221 Hallandale Beach Blvd | | | Pembroke Park | 33023 |

Status URL: Not Reported

Oculus URL: http://depedms.dep.state.fl.us/Oculus/servlet/login?action=login

Search URL Instructions: Go to URL, choose Catalog of Hazardous Waste, choose search by property, under property, look for Facility-Site ID, enter EPA

ID and search.

EPA ID: FLD984168385 Location ID: 134522 Site ID: 45368 Handler: CLO

District Office Code: SED
District Office: Southeast District

County: 6

Contact: Not Reported Phone: Not Reported OOIC: HANDL

Relation Feature: VICIN

Facility Inspection Type: CLO-SV Last Inspection Date: 6/11/2010

Status: REVIEWED Datum: NAD83

Collection Method: DPHO Collection Name: KNAUSS_E Collection Date: 8/22/2007

Collection Affiliate: DEPARTMENT OF ENVIRONMENTAL PROTECTION

Collection Program: HW
Coordinate Accuracy: 3
Map Source: 2004 DOQQS
Map Scale: 24000

Verification Method: DPHO More Details Link



| DATABASE | STATUS | DISTANCE | ELEVATION | MAP ID | | |
|----------------------------|--------|--------------|---------------------|--------------|--|--|
| HWM-FL | Listed | 0.03 miles W | 8 ft | 423 | | |
| SITE NAME | | | MAPS | ID | | |
| Transportation Safety | | | <u>1</u> , <u>3</u> | FL0000118877 | | |
| ADDRESS | | | CITY | ZIP | | |
| 3221 Hallandale Beach Blvd | | | Hallandale | 33023 | | |
| DETAILS | | | | | | |

Status URL: Not Reported

Oculus URL: http://depedms.dep.state.fl.us/Oculus/servlet/login?action=login

Search URL Instructions: Go to URL, choose Catalog of Hazardous Waste, choose search by property, under property, look for Facility-Site ID, enter EPA

ID and search.

EPA ID: FL0000118877 Location ID: 133659 Site ID: 53490 Handler: CLO

District Office Code: SED
District Office: Southeast District

County: 6

Contact: Not Reported Phone: Not Reported OOIC: HANDL

Relation Feature: VICIN

Facility Inspection Type: CLO-SV Last Inspection Date: 6/11/2010 Status: NOT REVIEWED

Datum: NAD83

Collection Method: ADDM
Collection Name: INITIAL LOAD
Collection Date: 5/6/1997
Collection Affiliate: DEP
Collection Program: HW
Coordinate Accuracy: 4
Map Source: Not Reported

Map Scale: 0

Verification Method: Not Reported



| STATUS | DISTANCE | ELEVATION | MAP ID |
|----------------------------|---|--|---|
| Listed | 0.03 miles W | 8 ft | 423 |
| SITE NAME | | | ID |
| SHORELINE FOUNDATIONS INC | | | 8622450 |
| ADDRESS | | | ZIP |
| 3221 W HALLANDALE BCH BLVD | | | 33084 |
| | Listed SITE NAME ELINE FOUNDATIONS INC ADDRESS | Listed 0.03 miles W SITE NAME ELINE FOUNDATIONS INC ADDRESS | Listed 0.03 miles W 8 ft SITE NAME MAPS ELINE FOUNDATIONS INC 1, 3 ADDRESS CITY |

Discharge Information

Oculus URL: http://depedms.dep.state.fl.us/Oculus/servlet/login?action=login

URL Instructions: Go to URL, Choose catalog of Storage Tanks, choose Search by Property, under Property, look for Facility-Site ID, enter Facility Id and Search.

Facility ID: 8622450 District: SED County Code: 6

County Name: BROWARD Facility Status: CLOSED

Facility Type: C

Facility Type Description: Fuel user/Non-retail Discharge Combined With: Not Reported

Discharge Date: 6/12/1992

Discharge Cleanup Status: NFAC - NO FURTHER ACTION WITH CONDITIONS

Discharge Cleanup Status Date: 4/11/2002 Cleanup Work Status: COMPLETED Cleanup Required: R - CLEANUP REQUIRED

Information Source: A - ABANDONED TANK RESTORATION

Other Source: Not Reported Eligibility Indicator: E - ELIGIBLE

Site Mgr: CUMBER_A Site Mgr End Date: 4/11/2002

Tank Office: PCLP6 - BROWARD CNTY ENVIRONMENTAL PROTECTION DEPT

Rank: 8533 SCORE: 10

Score Effective Date: 11/4/1997

More Details Link



| DATABASE | STATUS | DISTANCE | ELEVATION | MAP ID |
|----------------------------|--------|--------------|---------------------|--------------|
| RCRA-NON-US | Listed | 0.03 miles W | 8 ft | 423 |
| SITE NAME | | | MAPS | ID |
| MIKE HUNTER INC | | | <u>1</u> , <u>3</u> | FLD984168385 |
| ADDRESS | | | CITY | ZIP |
| 3221 HALLANDALE BEACH BLVD | | | PEMBROKE PARK | 33023 |

Additional details may be found online using the following link:

 $http://oaspub.epa.gov/enviro/fii_query_dtl.disp_program_facility?pgm_sys_id_in=FLD984168385\&pgm_sys_acrnm_in=RCRAINFO$

Source Type: Implementer Generator Status Universe: N Generator Status: Non-Generator

Active Site Indicator: ----Owner Name: JOHN COYNE
In Handler Universes: N
In a Universe: N

Short Term Generator: N Importer Activity: N Mixed Waste Generator: N Transporter Activity: N Transfer Facility: N Recycler Activity: N

Onsite Burner Exemption: N
Furnace Exemption: N

Underground Injection Activity: N Receives Waste From Off-site: N

Universal Waste: N

Universal Waste Destination Facility: N Used Oil Universe: NNNNNNN

Federal Universal Waste: N

Active Site Federally Regulated TSDF: -----

Active Site Converter TSDF: -----

Active Site State Regulated TSDF: ------

Federal Indicator: --More Details Link



| DATABASE | STATUS | DISTANCE | ELEVATION | MAP ID |
|----------------------------|--------|--------------|-------------|--------------|
| RCRA-NON-US | Listed | 0.03 miles W | 8 ft | 423 |
| SITE NAME | | | MAPS | ID |
| TRANSPORTATION SAFETY | | | <u>1, 3</u> | FL0000118877 |
| ADDRESS | | | CITY | ZIP |
| 3221 HALLANDALE BEACH BLVD | | | HALLANDALE | 33023 |

Additional details may be found online using the following link:

 $http://oaspub.epa.gov/enviro/fii_query_dtl.disp_program_facility?pgm_sys_id_in=FL0000118877\&pgm_sys_acrnm_in=RCRAINFO$

Source Type: Implementer Generator Status Universe: N Generator Status: Non-Generator Active Site Indicator: ----

Owner Name: MAJED ABDUL In Handler Universes: N

In a Universe: N

Short Term Generator: N Importer Activity: N Mixed Waste Generator: N Transporter Activity: N Transfer Facility: N Recycler Activity: N Onsite Burner Exemption: N

Furnace Exemption: N Underground Injection Activity: N Receives Waste From Off-site: N

Universal Waste: N

Universal Waste Destination Facility: N

Used Oil Universe: NNNNNNN Federal Universal Waste: N

Active Site Federally Regulated TSDF: -----

Active Site Converter TSDF: -----

Active Site State Regulated TSDF: ------

Federal Indicator: --More Details Link



| DATABASE | STATUS | DISTANCE | ELEVATION | MAP ID |
|----------------------------|--------|--------------|---------------------|---------|
| UST-FL | Listed | 0.03 miles W | 8 ft | 423 |
| SITE NAME | | | MAPS | ID |
| SHORELINE FOUNDATIONS INC | | | <u>1</u> , <u>3</u> | 8622450 |
| ADDRESS | | | CITY | ZIP |
| 3221 W HALLANDALE BCH BLVD | | | PEMBROKE PARK | 33084 |

Facility and Tank

Oculus URL: http://depedms.dep.state.fl.us/Oculus/servlet/login?action=login

URL Instructions: Go to URL, Choose catalog of Storage Tanks, choose Search by Property, under Property, look for Facility-Site ID, enter Facility Id and

Search.

Facility ID: 8622450 COUNTY: 6

Facility Status: CLOSED

Facility Type: C

Type Description: Fuel user/Non-retail

DEP CO: P Score: 10

Score Effective Date: 11/4/1997 Score When Ranked: 10

Operator: WEEKLEY ASPHALT PAVING, INC.

Phone: (954)983-4636 Name Changed: Not Reported Address Changed: Not Reported

Section: 29 Township: 51S Range: 42E

Primary Related Party ID: 23619 Primary RP Role: ACCOUNT OWNER

RP Begin Date: 5/20/1994

RP Name: WEEKLEY ASPHALT PAVING INC

RP Address1: PO BOX 820010 RP Address2: Not Reported RP City: SOUTH FLORIDA

RP State: FL

More Details Link



| DATABASE | STATUS | DISTANCE | ELEVATION | MAP ID |
|------------------------|--------|---------------|---------------------|---------|
| AST2-FL | Listed | 0.03 miles NW | 6 ft | 424 |
| SITE NAME | | | MAPS | ID |
| SENECA INDUSTRIAL PARK | | | <u>1</u> , <u>3</u> | 9806061 |
| ADDRESS | | | CITY | ZIP |
| 2798 SW 32ND AVE | | PEMBROKE PARK | 33023 | |

Facility Information

URL: http://www.dep.state.fl.us/waste/categories/tanks/pages/first_inst.htm URL Instructions: Go to URL, Open First Portal, and Search in Cover Page Report.

Facility ID: 9806061 County: BROWARD

Facility Type: Fuel user/Non-retail (C)

DEP Contractor Owned: CTY Facility Status: OPEN

Facility Determination: Double Wall (DW)

Total Number of Tanks: 1

Total Number of Single Walled Tanks: 0
Total Number of Double Walled Tanks: 1
Total Number of Aboveground Storage Tanks: 1
Number of AST Single Walled Tanks: 0
Number of AST Double Walled Tanks: 1

Total Number of Underground Storage Tanks: 0 Number of UST Single Walled Tanks: 0 Number of UST Double Walled Tanks: 0

Additional Tank Information Tank location: Aboveground

Alias: 1 Gallons: 1100

Content: Emerg Generator Diesel (G)

Install Date: 05/01/2003
Tank Status: In Service (U)
More Details Link



| STATUS | DISTANCE | ELEVATION | MAP ID |
|------------------------|--|--|---|
| Listed | 0.03 miles NW | 6 ft | 424 |
| SITE NAME | | | ID |
| SENECA INDUSTRIAL PARK | | | 9806061 |
| ADDRESS | | | ZIP |
| 2798 SW 32ND AVE | | | 33023 |
| | Listed SITE NAME CA INDUSTRIAL PARK ADDRESS | Listed 0.03 miles NW SITE NAME CA INDUSTRIAL PARK ADDRESS | Listed 0.03 miles NW 6 ft SITE NAME MAPS CCA INDUSTRIAL PARK 1, 3 ADDRESS CITY |

Facility and Tank

Oculus URL: http://depedms.dep.state.fl.us/Oculus/servlet/login?action=login

URL Instructions: Go to URL, Choose catalog of Storage Tanks, choose Search by Property, under Property, look for Facility-Site ID, enter Facility Id and

Search.

Facility ID: 9806061

County: 6

Facility Status: CLOSED

Facility Type: C

Type Description: Fuel user/Non-retail

DEP CO: P

Score: Not Reported

Score Effective Date: Not Reported Score When Ranked: Not Reported

Operator: Not Reported Phone: Not Reported

Name Changed: Not Reported Address Changed: Not Reported

Section: Not Reported Township: Not Reported Range: Not Reported

Primary Related Party ID: Not Reported Primary RP Role: Not Reported

RP Begin Date: Not Reported RP Name: Not Reported RP Address1: Not Reported RP Address2: Not Reported RP City: Not Reported RP State: Not Reported More Details Link



| DATABASE | STATUS | DISTANCE | ELEVATION | MAP ID | |
|------------------|---------------------|---------------|---------------|--------------|--|
| County-AST-FL | Listed | 0.03 miles NW | 6 ft | 424 | |
| SITE NAME | | | MAPS | ID | |
| | Seneca - Building D | | | 04408-01-BRO | |
| | ADDRESS | | | ZIP | |
| 2798 SW 32ND AVE | | | Pembroke Park | 33023 | |
| | DETAILS | | | | |

County: Broward

Responsible Agency: Pollution Prevention, Remediation and Air Quality Divisions of Broward County Website: http://dpep.broward.org/Enviros/default.aspx?PossePresentation=FacilitiesAdvancedSearch Website Instructions: Go to URL, under EPD Site Number enter Facility Number and Search.

Facility Number: 04408 DEP ID: 69806061

Alternate Location: 9/4/03 Change facility address from 2701 to 2798 per Tom Mangin inspection comments on 8/11/03. SD

Tank Number: 04408-01

Install Date: 12/10/2003 3:34:17 PM

Tank Size: 1100 Construction: C. Steel

Content: G. Diesel; Emergency Generator

| DATABASE | STATUS | DISTANCE | ELEVATION | MAP ID |
|------------------|------------------|---------------|-----------|-----------|
| County-Others-FL | Listed | 0.03 miles NW | 6 ft | 424 |
| | SITE NAME | | | ID |
| | Cusano's Bakery | | | 15600-BRO |
| ADDRESS | | | CITY | ZIP |
| 2 | 2798 SW 32ND AVE | | | 33023 |



County: Broward

Website: http://dpep.broward.org/Enviros/default.aspx?PossePresentation=FacilityNumberSearch Go to this website and search using the facility number

for more site information.

Responsible Agency: Pollution Prevention, Remediation and Air Quality Division of Broward County

Type: Hazardous Material Sites

URL: http://dpep.broward.org/Enviros/default.aspx?PossePresentation=FacilitiesAdvancedSearch URL Instructions: Go to URL, enter Facility Number under EPD Site Number and Click Search.

Facility Number: 15600

Alternate Location: Not Reported

| DATABASE | STATUS | DISTANCE | ELEVATION | MAP ID |
|---------------------|--------|---------------|---------------------|-----------|
| County-Others-FL | Listed | 0.03 miles NW | 6 ft | 424 |
| SITE NAME | | | MAPS | ID |
| Seneca - Building D | | | <u>1</u> , <u>3</u> | 04408-BRO |
| ADDRESS | | | CITY | ZIP |
| 2798 SW 32ND AVE | | | Pembroke Park | 33023 |

DETAILS

County: Broward

Website: http://dpep.broward.org/Enviros/default.aspx?PossePresentation=FacilityNumberSearch Go to this website and search using the facility number for more site information.

Responsible Agency: Pollution Prevention, Remediation and Air Quality Division of Broward County

Type: Hazardous Material Sites

URL: http://dpep.broward.org/Enviros/default.aspx?PossePresentation=FacilitiesAdvancedSearch URL Instructions: Go to URL, enter Facility Number under EPD Site Number and Click Search.

Facility Number: 04408

Alternate Location: 9/4/03 Change facility address from 2701 to 2798 per Tom Mangin inspection comments on 8/11/03. SD

| DATABASE | STATUS | DISTANCE | ELEVATION | MAP ID |
|------------------------|--------|---------------|---------------|---------|
| ENF-Tanks-FL | Listed | 0.03 miles NW | 6 ft | 424 |
| SITE NAME | | | MAPS | ID |
| SENECA INDUSTRIAL PARK | | | <u>1, 3</u> | 9806061 |
| ADDRESS | | CITY | ZIP | |
| 2798 SW 32ND AVE | | | PEMBROKE PARK | 33023 |



Facility ID: 9806061
County Name: Broward
Activity Office: TKBWNR
DEP Contractor Owned: N
Longitude: Not Reported
Latitude: Not Reported
Activity Name: Legacy

Activity Opened Date: 8/11/2003 Activity Closed Date: 9/26/2005

Evaluation Result: Major Out of Compliance

Inspector Name: Unknown, User Underground Storage Tank (UST): 0 Aboveground Storage Tank (AST): 1 Mineral Acid Tank (MAT): Not Reported Project Description: Annual Compliance

Activity Name: Legacy

Activity Opened Date: 11/6/2003 Activity Closed Date: 9/26/2005

Evaluation Result: Minor Out of Compliance

Inspector Name: Unknown, User Underground Storage Tank (UST): 0 Aboveground Storage Tank (AST): 1 Mineral Acid Tank (MAT): Not Reported Project Description: Annual Compliance

Activity Name: Legacy

More Details Link

| DATABASE | STATUS | DISTANCE | ELEVATION | MAP ID |
|----------------------------------|--------|---------------|---------------------|--------------|
| RCRA-CESQG-US | Listed | 0.03 miles NW | 6 ft | 424 |
| SITE NAME | | | MAPS | ID |
| ROYAL CARIBBEAN LOGISTICS CENTER | | | <u>1</u> , <u>3</u> | FLT000066670 |
| ADDRESS | | | CITY | ZIP |
| 2798 SW 32ND AVE | | | PEMBROKE PARK | 330237702 |



Additional details may be found online using the following link:

http://oaspub.epa.gov/enviro/fii_query_dtl.disp_program_facility?pgm_sys_id_in=FLT000066670&pgm_sys_acrnm_in=RCRAINFO

Source Type: Emergency Generator Status Universe: CEG

Generator Status: Conditionally Exempt Small Quantity Generator

Active Site Indicator: H----In Handler Universes: Y In a Universe: Y Short Term Generator: Y

Importer Activity: N
Mixed Waste Generator: N
Transporter Activity: N
Transfer Facility: N
Recycler Activity: N
Onsite Burner Exemption: N
Furnace Exemption: N

Underground Injection Activity: N Receives Waste From Off-site: N

Universal Waste: N

Universal Waste Destination Facility: N

Used Oil Universe: NNNNNNN Federal Universal Waste: N

Active Site Federally Regulated TSDF: -----

Active Site Converter TSDF: ----Active Site State Regulated TSDF: ------

Federal Indicator: ---

Hazardous Secondary Material Indicator: N

More Details Link

| DATABASE | STATUS | DISTANCE | ELEVATION | MAP ID |
|-------------------------|--------|---------------------|-----------|--------|
| County-Others-FL | Listed | 0.04 miles N | 5 ft | 425 |
| SITE NAME | | | MAPS | ID |
| Xtreme Bumper To Bumper | | <u>1</u> , <u>3</u> | 07661-BRO | |
| ADDRESS | | CITY | ZIP | |
| 2826 S PARK RD | | Pembroke Park | 33009 | |



County: Broward

Website: http://dpep.broward.org/Enviros/default.aspx?PossePresentation=FacilityNumberSearch Go to this website and search using the facility number for more site information.

Tor more site information.

Responsible Agency: Pollution Prevention, Remediation and Air Quality Division of Broward County

Type: Hazardous Material Sites

URL: http://dpep.broward.org/Enviros/default.aspx?PossePresentation=FacilitiesAdvancedSearch URL Instructions: Go to URL, enter Facility Number under EPD Site Number and Click Search.

Facility Number: 07661

Alternate Location: Not Reported

| DATABASE | STATUS | DISTANCE | ELEVATION | MAP ID |
|----------------------|--------|--------------|---------------------|-----------|
| County-Others-FL | Listed | 0.04 miles N | 5 ft | 426 |
| SITE NAME | | | MAPS | ID |
| Cottman Transmission | | | <u>1</u> , <u>3</u> | 04991-BRO |
| ADDRESS | | | CITY | ZIP |
| 2690 S PARK RD | | | Pembroke Park | 33009 |

DETAILS

County: Broward

Website: http://dpep.broward.org/Enviros/default.aspx?PossePresentation=FacilityNumberSearch Go to this website and search using the facility number for more site information.

Responsible Agency: Pollution Prevention, Remediation and Air Quality Division of Broward County

Type: Hazardous Material Sites

URL: http://dpep.broward.org/Enviros/default.aspx?PossePresentation=FacilitiesAdvancedSearch URL Instructions: Go to URL, enter Facility Number under EPD Site Number and Click Search.

Facility Number: 04991

| DATABASE | STATUS | DISTANCE | ELEVATION | MAP ID |
|----------------------------------|--------|---------------|-----------|--------|
| County-Others-FL | Listed | 0.04 miles N | 5 ft | 426 |
| SITE NAME | | | MAPS | ID |
| Prestige Mercedes Services, Inc. | | <u>1, 3</u> | 11697-BRO | |
| ADDRESS | | CITY | ZIP | |
| 2690 S PARK RD | | Pembroke Park | 33009 | |



County: Broward

Website: http://dpep.broward.org/Enviros/default.aspx?PossePresentation=FacilityNumberSearch Go to this website and search using the facility number

for more site information.

Responsible Agency: Pollution Prevention, Remediation and Air Quality Division of Broward County

Type: Hazardous Material Sites

URL: http://dpep.broward.org/Enviros/default.aspx?PossePresentation=FacilitiesAdvancedSearch URL Instructions: Go to URL, enter Facility Number under EPD Site Number and Click Search.

Facility Number: 11697

Alternate Location: Not Reported

| DATABASE | STATUS | DISTANCE | ELEVATION | MAP ID |
|------------------|---------------------------------|---------------|-----------|-----------|
| County-Others-FL | Listed | 0.04 miles N | 5 ft | 426 |
| | SITE NAME | | | ID |
| U-Fix- | U-Fix-It of Pembroke Park, Inc. | | | 06520-BRO |
| ADDRESS | | CITY | ZIP | |
| 2690 S PARK RD | | Pembroke Park | 33009 | |

DETAILS

County: Broward

Website: http://dpep.broward.org/Enviros/default.aspx?PossePresentation=FacilityNumberSearch Go to this website and search using the facility number for more site information.

Responsible Agency: Pollution Prevention, Remediation and Air Quality Division of Broward County

Type: Hazardous Material Sites

URL: http://dpep.broward.org/Enviros/default.aspx?PossePresentation=FacilitiesAdvancedSearch URL Instructions: Go to URL, enter Facility Number under EPD Site Number and Click Search.

Facility Number: 06520

| DATABASE | STATUS | DISTANCE | ELEVATION | MAP ID |
|------------------------------|--------|---------------------|-----------|--------|
| County-Others-FL | Listed | 0.04 miles N | 5 ft | 427 |
| SITE NAME | | | MAPS | ID |
| Gold Coast Chemical Products | | <u>1</u> , <u>3</u> | 03392-BRO | |
| ADDRESS | | CITY | ZIP | |
| 2790 S PARK RD | | Pembroke Park | 33009 | |



County: Broward

Website: http://dpep.broward.org/Enviros/default.aspx?PossePresentation=FacilityNumberSearch Go to this website and search using the facility number for more site information.

Responsible Agency: Pollution Prevention, Remediation and Air Quality Division of Broward County

Type: Hazardous Material Sites

URL: http://dpep.broward.org/Enviros/default.aspx?PossePresentation=FacilitiesAdvancedSearch URL Instructions: Go to URL, enter Facility Number under EPD Site Number and Click Search.

Facility Number: 03392

| DATABASE | STATUS | DISTANCE | ELEVATION | MAP ID |
|------------------------|--------|--------------|---------------------|--------|
| ERNS-US | Listed | 0.04 miles N | 5 ft | 427 |
| SITE NAME | | | MAPS | ID |
| LAKESIDE BUSINESS PARK | | | <u>1</u> , <u>3</u> | 540380 |
| ADDRESS | | | CITY | ZIP |
| 2790 SOUTH PARK ROAD | | | PEMBROOKE PARK | |



Incident Common Information Sequence Number: 540380

Description of Incident: THE CALLER IS REPORTING THAT SHE THINKS THE SUSPECTED RESPONSIBLE PARTY IS DUMPING CHEMICALS INTO

A TRASH DUMPSTER.
Type of Incident: FIXED
Cause of Incident: UNKNOWN

Incident Date/Time: 8/29/2000 4:00:00 PM Incident Date Time Group: DISCOVERED Incident Location: LAKESIDE BUSINESS PARK

Location County: BROWARD
Distance from City: Not Reported
Distance Units of Measure: Not Reported
Direction from City: Not Reported

Lat Deg: Not Reported
Lat Min: Not Reported
Lat Sec: Not Reported
Lat Quad: Not Reported
Long Deg: Not Reported
Long Min: Not Reported
Long Sec: Not Reported
Long Quad: Not Reported
Location Section: Not Reported
Location Township: Not Reported
Location Range: Not Reported
Potential Flag: Not Reported

Specific Incident Information

More Details Link

| DATABASE | STATUS | DISTANCE | ELEVATION | MAP ID |
|------------------------------|--------|--------------|---------------------|--------------|
| HWM-FL | Listed | 0.04 miles N | 5 ft | 427 |
| SITE NAME | | | MAPS | ID |
| Gold Coast Chemical Products | | | <u>1</u> , <u>3</u> | FLR000044719 |
| ADDRESS | | | CITY | ZIP |
| 2790 S Park Rd | | | Hallandale Beach | 33009 |



Status URL: Not Reported

Oculus URL: http://depedms.dep.state.fl.us/Oculus/servlet/login?action=login

Search URL Instructions: Go to URL, choose Catalog of Hazardous Waste, choose search by property, under property, look for Facility-Site ID, enter EPA

ID and search.

EPA ID: FLR000044719 Location ID: 155376 Site ID: 35227 Handler: NHR

District Office Code: SED
District Office: Southeast District

County: 6

Contact: Not Reported Phone: Not Reported OOIC: HANDL

Relation Feature: EXACT

Facility Inspection Type: Not Reported Last Inspection Date: Not Reported

Status: REVIEWED Datum: HARN

Collection Method: DPHO
Collection Name: HYDE_J
Collection Date: 12/30/2003
Collection Affiliate: DEP
Collection Program: HW
Coordinate Accuracy: 3
Map Source: 1999 doqs
Map Scale: 1207

Verification Method: DPHO More Details Link

| DATABASE | STATUS | DISTANCE | ELEVATION | MAP ID |
|------------------------------|--------|--------------|---------------------|--------------|
| RCRA-NON-US | Listed | 0.04 miles N | 5 ft | 427 |
| SITE NAME | | | MAPS | ID |
| GOLD COAST CHEMICAL PRODUCTS | | | <u>1</u> , <u>3</u> | FLR000044719 |
| ADDRESS | | | CITY | ZIP |
| 2790 S PARK RD | | | HALLANDALE BEACH | 33009 |



Additional details may be found online using the following link:

http://oaspub.epa.gov/enviro/fii_query_dtl.disp_program_facility?pgm_sys_id_in=FLR000044719&pgm_sys_acrnm_in=RCRAINFO

Source Type: Notification Generator Status Universe: N Generator Status: Non-Generator Active Site Indicator: -----

Owner Name: I-95 REALTY INC

In Handler Universes: N

Short Term Generator: N

In a Universe: N

Importer Activity: N Mixed Waste Generator: N Transporter Activity: N Transfer Facility: N Recycler Activity: N

Onsite Burner Exemption: N
Furnace Exemption: N
Linderground Injection Activity

Underground Injection Activity: N Receives Waste From Off-site: N

Universal Waste: N

Universal Waste Destination Facility: N

Used Oil Universe: NNNNNNN Federal Universal Waste: N

Active Site Federally Regulated TSDF: -----

Active Site Converter TSDF: -----

Active Site State Regulated TSDF: ------Federal Indicator: ---

More Details Link

| DATABASE | STATUS | DISTANCE | ELEVATION | MAP ID |
|------------------------|--------|--------------|---------------------|--------|
| ERNS-US | Listed | 0.04 miles N | 5 ft | 428 |
| SITE NAME | | | MAPS | ID |
| Not Reported by Agency | | | <u>1</u> , <u>3</u> | 543977 |
| ADDRESS | | | CITY | ZIP |
| 2780 SOUTH PARK RD | | | PEMBROKE PARK | |



Incident Common Information Sequence Number: 543977

Description of Incident: 15 55 GALLON DRUMS WERE DISCOVERED LEAKING POLY VINYL ACETATE ONTO THE CONCRETE IN A WAREHOUSE.

Type of Incident: STORAGE TANK
Cause of Incident: EQUIPMENT FAILURE
Incident Date/Time: 10/2/2000 4:30:00 PM
Incident Date Time Group: DISCOVERED

Incident Location: Not Reported
Location County: BROWARD
Distance from City: Not Reported
Distance Units of Measure: Not Reported
Direction from City: Not Reported

Lat Deg: Not Reported
Lat Min: Not Reported
Lat Sec: Not Reported
Lat Quad: Not Reported
Long Deg: Not Reported
Long Min: Not Reported
Long Sec: Not Reported
Long Quad: Not Reported
Location Section: Not Reported
Location Township: Not Reported
Location Range: Not Reported
Potential Flag: Not Reported

Specific Incident Information More Details Link

| DATABASE | STATUS | DISTANCE | ELEVATION | MAP ID |
|--------------------|--------|--------------|---------------------|--------------|
| HWM-FL | Listed | 0.04 miles N | 5 ft | 429 |
| SITE NAME | | | MAPS | ID |
| Care Auto Body Inc | | | <u>1</u> , <u>3</u> | FLD984247486 |
| ADDRESS | | | CITY | ZIP |
| 2760 S Park Rd | | | Hallandale Beach | 33009 |



Status URL: Not Reported

Oculus URL: http://depedms.dep.state.fl.us/Oculus/servlet/login?action=login

Search URL Instructions: Go to URL, choose Catalog of Hazardous Waste, choose search by property, under property, look for Facility-Site ID, enter EPA

ID and search.

EPA ID: FLD984247486 Location ID: 133176 Site ID: 38994 Handler: CLO

District Office Code: SED
District Office: Southeast District

County: 6

Contact: Not Reported Phone: Not Reported OOIC: HANDL

Relation Feature: CENTR Facility Inspection Type: CLO-SV Last Inspection Date: 10/22/2010

Status: REVIEWED Datum: HARN

Collection Method: DPHO
Collection Name: HYDE_J
Collection Date: 12/30/2003
Collection Affiliate: DEP
Collection Program: HW
Coordinate Accuracy: 3
Map Source: 1999 doqs
Map Scale: 2414

Verification Method: DPHO More Details Link

| DATABASE | STATUS | DISTANCE | ELEVATION | MAP ID |
|--------------------|--------|--------------|------------------|--------------|
| RCRA-NON-US | Listed | 0.04 miles N | 5 ft | 429 |
| SITE NAME | | | MAPS | ID |
| CARE AUTO BODY INC | | | <u>1, 3</u> | FLD984247486 |
| ADDRESS | | | CITY | ZIP |
| 2760 S PARK RD | | | HALLANDALE BEACH | 33009 |



Additional details may be found online using the following link:

http://oaspub.epa.gov/enviro/fii_query_dtl.disp_program_facility?pgm_sys_id_in=FLD984247486&pgm_sys_acrnm_in=RCRAINFO

Source Type: Implementer Generator Status Universe: N Generator Status: Non-Generator Active Site Indicator: -----

Owner Name: FITZLOY SMITH
In Handler Universes: N

In a Universe: N

Importer Activity: N Mixed Waste Generator: N Transporter Activity: N Transfer Facility: N Recycler Activity: N

Short Term Generator: N

Onsite Burner Exemption: N
Furnace Exemption: N

Underground Injection Activity: N Receives Waste From Off-site: N

Universal Waste: N

Universal Waste Destination Facility: N

Used Oil Universe: NNNNNNN Federal Universal Waste: N

Active Site Federally Regulated TSDF: -----Active Site Converter TSDF: -----

Active Site State Regulated TSDF: ------

Federal Indicator: --More Details Link

| DATABASE | STATUS | DISTANCE | ELEVATION | MAP ID |
|------------------------------|--------|--------------|---------------------|---------|
| UST-FL | Listed | 0.04 miles S | 8 ft | 430 |
| SITE NAME | | | MAPS | ID |
| HOLIDAY MOBILE ESTATES | | | <u>1</u> , <u>3</u> | 8838092 |
| ADDRESS | | | CITY | ZIP |
| 3120 W HALLANDALE BEACH BLVD | | | HALLANDALE | 33009 |



Facility and Tank

Oculus URL: http://depedms.dep.state.fl.us/Oculus/servlet/login?action=login

URL Instructions: Go to URL, Choose catalog of Storage Tanks, choose Search by Property, under Property, look for Facility-Site ID, enter Facility Id and

Search.

Facility ID: 8838092 COUNTY: 13 Facility Status: OPEN Facility Type: C

Type Description: Fuel user/Non-retail

DEP CO: P

Score: Not Reported

Score Effective Date: Not Reported Score When Ranked: Not Reported

Operator: Not Reported Phone: Not Reported

Name Changed: Not Reported Address Changed: Not Reported

Section: Not Reported Township: Not Reported Range: Not Reported

Primary Related Party ID: Not Reported Primary RP Role: Not Reported RP Begin Date: Not Reported

RP Begin Date: Not Reported
RP Name: Not Reported
RP Address1: Not Reported
RP Address2: Not Reported
RP City: Not Reported
RP State: Not Reported
More Details Link

| DATABASE | STATUS | DISTANCE | ELEVATION | MAP ID |
|--------------------------------|--------|--------------|---------------------|---------|
| AST2-FL | Listed | 0.04 miles S | 8 ft | 431 |
| SITE NAME | | | MAPS | ID |
| TROPICAL ROOFING PRODUCTS CORP | | | <u>1</u> , <u>3</u> | 9201404 |
| ADDRESS | | | CITY | ZIP |
| 1904 SW 31ST AVE | | | HALLANDALE | 33009 |



Facility Information

URL: http://www.dep.state.fl.us/waste/categories/tanks/pages/first_inst.htm URL Instructions: Go to URL, Open First Portal, and Search in Cover Page Report.

Facility ID: 9201404 County: BROWARD

Facility Type: Industrial Plant (E) DEP Contractor Owned: PND Facility Status: OPEN

Facility Determination: Double Wall (DW)

Total Number of Tanks: 4

Total Number of Single Walled Tanks: 0
Total Number of Double Walled Tanks: 4
Total Number of Aboveground Storage Tanks: 4
Number of AST Single Walled Tanks: 0
Number of AST Double Walled Tanks: 4
Total Number of Undergro

Number of UST Double Walled Tanks: 0

Additional Tank Information
Tank location: Aboveground

Alias: 1 Gallons: 3000

Content: Petroleum Additive (W)

Install Date: 08/01/1988
Tank Status: In Service (U)
More Details Link

| DATABASE | STATUS | DISTANCE | ELEVATION | MAP ID |
|---------------------------------------|-----------|--------------|---------------------|--------------|
| County-AST-FL | Listed | 0.04 miles S | 8 ft | 431 |
| | SITE NAME | | | ID |
| Tropical Asphalt Products Corporation | | | <u>1</u> , <u>3</u> | 01779-15-BRO |
| ADDRESS | | | CITY | ZIP |
| 1904 SW 31ST AVE | | | Pembroke Park | 33009 |



County: Broward

Responsible Agency: Pollution Prevention, Remediation and Air Quality Divisions of Broward County Website: http://dpep.broward.org/Enviros/default.aspx?PossePresentation=FacilitiesAdvancedSearch Website Instructions: Go to URL, under EPD Site Number enter Facility Number and Search.

Facility Number: 01779 DEP ID: 69201404

Alternate Location: S 31 AVE Tank Number: 01779-15

Install Date: 9/19/2008 3:46:43 PM

Tank Size: 4500

Construction: Y. Polyethylene Content: R. Ammonia Compound

Status: 1. Installation / Modification; Out-of-Service

Location: Above ground

| DATABASE | STATUS | DISTANCE | ELEVATION | MAP ID |
|---------------------------------------|--------|--------------|---------------------|--------------|
| County-AST-FL | Listed | 0.04 miles S | 8 ft | 431 |
| SITE NAME | | | MAPS | ID |
| Tropical Asphalt Products Corporation | | | <u>1</u> , <u>3</u> | 01779-13-BRO |
| ADDRESS | | | CITY | ZIP |
| 1904 SW 31ST AVE | | | Pembroke Park | 33009 |

DETAILS

County: Broward

Responsible Agency: Pollution Prevention, Remediation and Air Quality Divisions of Broward County Website: http://dpep.broward.org/Enviros/default.aspx?PossePresentation=FacilitiesAdvancedSearch Website Instructions: Go to URL, under EPD Site Number enter Facility Number and Search.

Facility Number: 01779 DEP ID: 69201404

Alternate Location: S 31 AVE Tank Number: 01779-13 Install Date: 8/1/1992 Tank Size: 500 Construction: C. Steel

Content: Z. Hazardous Material (Chapter 27) Not Otherwise Listed



| DATABASE | STATUS | DISTANCE | ELEVATION | MAP ID |
|-------------------|---------------------------------------|--------------|---------------|--------------|
| County-AST-FL | Listed | 0.04 miles S | 8 ft | 431 |
| | SITE NAME | | | ID |
| Tropical <i>I</i> | Tropical Asphalt Products Corporation | | | 01779-01-BRO |
| | ADDRESS | | | ZIP |
| 1904 SW 31ST AVE | | | Pembroke Park | 33009 |
| DETAILS | | | | |

County: Broward

Responsible Agency: Pollution Prevention, Remediation and Air Quality Divisions of Broward County Website: http://dpep.broward.org/Enviros/default.aspx?PossePresentation=FacilitiesAdvancedSearch Website Instructions: Go to URL, under EPD Site Number enter Facility Number and Search.

Facility Number: 01779 DEP ID: 69201404

Alternate Location: S 31 AVE Tank Number: 01779-01 Install Date: 8/30/1988 Tank Size: 3000 Construction: C. Steel

Content: Z. Hazardous Material (Chapter 27) Not Otherwise Listed

| DATABASE | STATUS | DISTANCE | ELEVATION | MAP ID |
|---------------------------------------|-----------|--------------|---------------------|--------------|
| County-AST-FL | Listed | 0.04 miles S | 8 ft | 431 |
| | SITE NAME | | | ID |
| Tropical Asphalt Products Corporation | | | <u>1</u> , <u>3</u> | 01779-02-BRO |
| ADDRESS | | | CITY | ZIP |
| 1904 SW 31ST AVE | | | Pembroke Park | 33009 |



County: Broward

Responsible Agency: Pollution Prevention, Remediation and Air Quality Divisions of Broward County Website: http://dpep.broward.org/Enviros/default.aspx?PossePresentation=FacilitiesAdvancedSearch Website Instructions: Go to URL, under EPD Site Number enter Facility Number and Search.

Facility Number: 01779 DEP ID: 69201404

Alternate Location: S 31 AVE Tank Number: 01779-02 Install Date: 8/1/1992 Tank Size: 20000 Construction: C. Steel

Content: Z. Hazardous Material (Chapter 27) Not Otherwise Listed

Status: U. In-Service Location: Above ground

| DATABASE | STATUS | DISTANCE | ELEVATION | MAP ID |
|---------------------------------------|--------|--------------|---------------------|--------------|
| County-AST-FL | Listed | 0.04 miles S | 8 ft | 431 |
| SITE NAME | | | MAPS | ID |
| Tropical Asphalt Products Corporation | | | <u>1</u> , <u>3</u> | 01779-03-BRO |
| ADDRESS | | | CITY | ZIP |
| 1904 SW 31ST AVE | | | Pembroke Park | 33009 |

DETAILS

County: Broward

Responsible Agency: Pollution Prevention, Remediation and Air Quality Divisions of Broward County Website: http://dpep.broward.org/Enviros/default.aspx?PossePresentation=FacilitiesAdvancedSearch Website Instructions: Go to URL, under EPD Site Number enter Facility Number and Search.

Facility Number: 01779 DEP ID: 69201404

Alternate Location: S 31 AVE Tank Number: 01779-03 Install Date: 8/30/1988 Tank Size: 2000 Construction: C. Steel

Content: Z. Hazardous Material (Chapter 27) Not Otherwise Listed



| DATABASE | STATUS | DISTANCE | ELEVATION | MAP ID |
|-------------------|---------------------------------------|--------------|---------------|--------------|
| County-AST-FL | Listed | 0.04 miles S | 8 ft | 431 |
| | SITE NAME | | | ID |
| Tropical <i>I</i> | Tropical Asphalt Products Corporation | | | 01779-04-BRO |
| | ADDRESS | | | ZIP |
| 1904 SW 31ST AVE | | | Pembroke Park | 33009 |
| DETAILS | | | | |

County: Broward

Responsible Agency: Pollution Prevention, Remediation and Air Quality Divisions of Broward County Website: http://dpep.broward.org/Enviros/default.aspx?PossePresentation=FacilitiesAdvancedSearch Website Instructions: Go to URL, under EPD Site Number enter Facility Number and Search.

Facility Number: 01779 DEP ID: 69201404

Alternate Location: S 31 AVE Tank Number: 01779-04 Install Date: 8/30/1988 Tank Size: 6000 Construction: C. Steel

Content: Z. Hazardous Material (Chapter 27) Not Otherwise Listed

| DATABASE | STATUS | DISTANCE | ELEVATION | MAP ID |
|---------------------------------------|-----------|--------------|---------------------|--------------|
| County-AST-FL | Listed | 0.04 miles S | 8 ft | 431 |
| | SITE NAME | | | ID |
| Tropical Asphalt Products Corporation | | | <u>1</u> , <u>3</u> | 01779-08-BRO |
| ADDRESS | | | CITY | ZIP |
| 1904 SW 31ST AVE | | | Pembroke Park | 33009 |



County: Broward

Responsible Agency: Pollution Prevention, Remediation and Air Quality Divisions of Broward County Website: http://dpep.broward.org/Enviros/default.aspx?PossePresentation=FacilitiesAdvancedSearch Website Instructions: Go to URL, under EPD Site Number enter Facility Number and Search.

Facility Number: 01779 DEP ID: 69201404

Alternate Location: S 31 AVE Tank Number: 01779-08 Install Date: 8/30/1988 Tank Size: 6000 Construction: C. Steel

Content: Z. Hazardous Material (Chapter 27) Not Otherwise Listed

Status: U. In-Service Location: Above ground

| DATABASE | STATUS | DISTANCE | ELEVATION | MAP ID |
|---------------------------------------|-----------|--------------|---------------------|--------------|
| County-AST-FL | Listed | 0.04 miles S | 8 ft | 431 |
| | SITE NAME | | | ID |
| Tropical Asphalt Products Corporation | | | <u>1</u> , <u>3</u> | 01779-11-BRO |
| ADDRESS | | | CITY | ZIP |
| 1904 SW 31ST AVE | | | Pembroke Park | 33009 |

DETAILS

County: Broward

Responsible Agency: Pollution Prevention, Remediation and Air Quality Divisions of Broward County Website: http://dpep.broward.org/Enviros/default.aspx?PossePresentation=FacilitiesAdvancedSearch Website Instructions: Go to URL, under EPD Site Number enter Facility Number and Search.

Facility Number: 01779 DEP ID: 69201404

Alternate Location: S 31 AVE Tank Number: 01779-11 Install Date: 8/30/1988 Tank Size: 3000 Construction: C. Steel

Content: Z. Hazardous Material (Chapter 27) Not Otherwise Listed



| DATABASE | STATUS | DISTANCE | ELEVATION | MAP ID |
|------------------|---------------------------------------|--------------|---------------|--------------|
| County-AST-FL | Listed | 0.04 miles S | 8 ft | 431 |
| | SITE NAME | | | ID |
| Tropical A | Tropical Asphalt Products Corporation | | | 01779-09-BRO |
| | ADDRESS | | | ZIP |
| 1904 SW 31ST AVE | | | Pembroke Park | 33009 |
| DETAILS | | | | |

County: Broward

Responsible Agency: Pollution Prevention, Remediation and Air Quality Divisions of Broward County Website: http://dpep.broward.org/Enviros/default.aspx?PossePresentation=FacilitiesAdvancedSearch Website Instructions: Go to URL, under EPD Site Number enter Facility Number and Search.

Facility Number: 01779 DEP ID: 69201404

Alternate Location: S 31 AVE Tank Number: 01779-09 Install Date: 8/30/1988 Tank Size: 4000 Construction: C. Steel

Content: Z. Hazardous Material (Chapter 27) Not Otherwise Listed

| DATABASE | STATUS | DISTANCE | ELEVATION | MAP ID |
|---------------------------------------|-----------|--------------|---------------------|--------------|
| County-AST-FL | Listed | 0.04 miles S | 8 ft | 431 |
| | SITE NAME | | | ID |
| Tropical Asphalt Products Corporation | | | <u>1</u> , <u>3</u> | 01779-10-BRO |
| ADDRESS | | | CITY | ZIP |
| 1904 SW 31ST AVE | | | Pembroke Park | 33009 |



County: Broward

Responsible Agency: Pollution Prevention, Remediation and Air Quality Divisions of Broward County Website: http://dpep.broward.org/Enviros/default.aspx?PossePresentation=FacilitiesAdvancedSearch Website Instructions: Go to URL, under EPD Site Number enter Facility Number and Search.

Facility Number: 01779 DEP ID: 69201404

Alternate Location: S 31 AVE Tank Number: 01779-10 Install Date: 8/30/1988 Tank Size: 3000 Construction: C. Steel

Content: Z. Hazardous Material (Chapter 27) Not Otherwise Listed

Status: U. In-Service Location: Above ground

| DATABASE | STATUS | DISTANCE | ELEVATION | MAP ID |
|---------------------------------------|--------|--------------|---------------------|--------------|
| County-AST-FL | Listed | 0.04 miles S | 8 ft | 431 |
| SITE NAME | | | MAPS | ID |
| Tropical Asphalt Products Corporation | | | <u>1</u> , <u>3</u> | 01779-07-BRO |
| ADDRESS | | | CITY | ZIP |
| 1904 SW 31ST AVE | | | Pembroke Park | 33009 |

DETAILS

County: Broward

Responsible Agency: Pollution Prevention, Remediation and Air Quality Divisions of Broward County Website: http://dpep.broward.org/Enviros/default.aspx?PossePresentation=FacilitiesAdvancedSearch Website Instructions: Go to URL, under EPD Site Number enter Facility Number and Search.

Facility Number: 01779 DEP ID: 69201404

Alternate Location: S 31 AVE Tank Number: 01779-07 Install Date: 8/30/1988 Tank Size: 6000 Construction: C. Steel

Content: Z. Hazardous Material (Chapter 27) Not Otherwise Listed



| DATABASE | STATUS | DISTANCE | ELEVATION | MAP ID |
|------------------|---------------------------------------|--------------|---------------|--------------|
| County-AST-FL | Listed | 0.04 miles S | 8 ft | 431 |
| | SITE NAME | | | ID |
| Tropical / | Tropical Asphalt Products Corporation | | | 01779-14-BRO |
| | ADDRESS | | | ZIP |
| 1904 SW 31ST AVE | | | Pembroke Park | 33009 |
| DETAILS | | | | |

County: Broward

Responsible Agency: Pollution Prevention, Remediation and Air Quality Divisions of Broward County Website: http://dpep.broward.org/Enviros/default.aspx?PossePresentation=FacilitiesAdvancedSearch Website Instructions: Go to URL, under EPD Site Number enter Facility Number and Search.

Facility Number: 01779 DEP ID: 69201404

Alternate Location: S 31 AVE Tank Number: 01779-14 Install Date: 4/1/1997 Tank Size: 12000 Construction: C. Steel

Content: Z. Hazardous Material (Chapter 27) Not Otherwise Listed

| DATABASE | STATUS | DISTANCE | ELEVATION | MAP ID |
|---------------------------------------|--------|---------------------|--------------|--------|
| County-AST-FL | Listed | 0.04 miles S | 8 ft | 431 |
| SITE NAME | | | MAPS | ID |
| Tropical Asphalt Products Corporation | | <u>1</u> , <u>3</u> | 01779-06-BRO | |
| ADDRESS | | CITY | ZIP | |
| 1904 SW 31ST AVE | | Pembroke Park | 33009 | |



County: Broward

Responsible Agency: Pollution Prevention, Remediation and Air Quality Divisions of Broward County Website: http://dpep.broward.org/Enviros/default.aspx?PossePresentation=FacilitiesAdvancedSearch Website Instructions: Go to URL, under EPD Site Number enter Facility Number and Search.

Facility Number: 01779 DEP ID: 69201404

Alternate Location: S 31 AVE Tank Number: 01779-06 Install Date: 8/30/1988 Tank Size: 800 Construction: C. Steel

Content: Z. Hazardous Material (Chapter 27) Not Otherwise Listed

Status: U. In-Service Location: Above ground

| DATABASE | STATUS | DISTANCE | ELEVATION | MAP ID |
|---------------------------------------|--------|---------------------|--------------|--------|
| County-AST-FL | Listed | 0.04 miles S | 8 ft | 431 |
| SITE NAME | | | MAPS | ID |
| Tropical Asphalt Products Corporation | | <u>1</u> , <u>3</u> | 01779-12-BRO | |
| ADDRESS | | CITY | ZIP | |
| 1904 SW 31ST AVE | | Pembroke Park | 33009 | |

DETAILS

County: Broward

Responsible Agency: Pollution Prevention, Remediation and Air Quality Divisions of Broward County Website: http://dpep.broward.org/Enviros/default.aspx?PossePresentation=FacilitiesAdvancedSearch Website Instructions: Go to URL, under EPD Site Number enter Facility Number and Search.

Facility Number: 01779 DEP ID: 69201404

Alternate Location: S 31 AVE Tank Number: 01779-12 Install Date: 8/1/1992 Tank Size: 500 Construction: C. Steel Content: K. Kerosene Status: U. In-Service Location: Above ground



| DATABASE | STATUS | DISTANCE | ELEVATION | MAP ID |
|---------------------------------------|--------|---------------------|--------------|--------|
| County-AST-FL | Listed | 0.04 miles S | 8 ft | 431 |
| SITE NAME | | | MAPS | ID |
| Tropical Asphalt Products Corporation | | <u>1</u> , <u>3</u> | 01779-05-BRO | |
| ADDRESS | | CITY | ZIP | |
| 1904 SW 31ST AVE | | Pembroke Park | 33009 | |
| DETAILS | | | | |

County: Broward

Responsible Agency: Pollution Prevention, Remediation and Air Quality Divisions of Broward County Website: http://dpep.broward.org/Enviros/default.aspx?PossePresentation=FacilitiesAdvancedSearch Website Instructions: Go to URL, under EPD Site Number enter Facility Number and Search.

Facility Number: 01779 DEP ID: 69201404

Alternate Location: S 31 AVE Tank Number: 01779-05 Install Date: 8/30/1988 Tank Size: 6000 Construction: C. Steel

Content: Z. Hazardous Material (Chapter 27) Not Otherwise Listed

| DATABASE | STATUS | DISTANCE | ELEVATION | MAP ID |
|---------------------------------------|--------|---------------------|-----------|--------|
| County-Others-FL | Listed | 0.04 miles S | 8 ft | 431 |
| SITE NAME | | | MAPS | ID |
| Tropical Asphalt Products Corporation | | <u>1</u> , <u>3</u> | 01779-BRO | |
| ADDRESS | | CITY | ZIP | |
| 1904 SW 31ST AVE | | Pembroke Park | 33009 | |



County: Broward

Website: http://dpep.broward.org/Enviros/default.aspx?PossePresentation=FacilityNumberSearch Go to this website and search using the facility number for more site information.

Responsible Agency: Pollution Prevention, Remediation and Air Quality Division of Broward County

Type: Hazardous Material Sites

URL: http://dpep.broward.org/Enviros/default.aspx?PossePresentation=FacilitiesAdvancedSearch URL Instructions: Go to URL, enter Facility Number under EPD Site Number and Click Search.

Facility Number: 01779 Alternate Location: S 31 AVE

| DATABASE | STATUS | DISTANCE | ELEVATION | MAP ID |
|---------------------|--------|---------------------|--------------|--------|
| HMIS-US | Listed | 0.04 miles S | 8 ft | 431 |
| SITE NAME | | | MAPS | ID |
| UNIVAR USA INC. | | <u>1</u> , <u>3</u> | E-2014060182 | |
| ADDRESS | | CITY | ZIP | |
| 1904 S.W. 31st Ave. | | HALLANDALE BEACH | | |



Report Number: E-2014060182
Date of Incident: 6/10/2014
Time of Incident: 0800
Total Hazmat Fatalities: 0
Total Hazmat Hosp Injuries: 0
Total Hazmat NonHosp Injuries: 0
Mode of Transportation: Highway

Description of Events: Driver was unloading Aromatic 100 at customer location when the hose connection blew off the pump. Internal tanker valve was

closed and pump tuned off immediately following the connection failure. Customer had absorbent material at the unloading area and

HMIS Serious Incident Ind: No HMIS Serious Evacuations: No HMIS Serious Fatality: No HMIS Serious Flight Plan: No HMIS Serious Injury: No HMIS Serious Major Artery: No

HMIS Serious Marine Pollutant: No HMIS Serious Radioactive: No

Quantity Released: 32 Unit of Measure: LGA

Identification Number: UN1268

Commodity Long Name: PETROLEUM DISTILLATES N.O.S. OR PETROLEUM PRODUCTS N.O.S.

Hazardous Class: FLAMMABLE - COMBUSTIBLE LIQUID

Total Amount of Damages: 0 Shipper Name: UNIVAR USA INC.

Origin City: TAMPA Origin State: FLORIDA

Identification Markings: DOT 406 Cont1 Pkg Number in Shipment: 1

More Details Link

| DATABASE | STATUS | DISTANCE | ELEVATION | MAP ID |
|------------------------|--------|---------------------|--------------|--------|
| HMIS-US | Listed | 0.04 miles S | 8 ft | 431 |
| SITE NAME | | | MAPS | ID |
| FLEET TRANSPORT CO INC | | <u>1</u> , <u>3</u> | I-1991120504 | |
| ADDRESS | | CITY | ZIP | |
| 1904 S 31ST AVE | | HALLANDALE | | |



Report Number: I-1991120504
Date of Incident: 11/21/1991
Time of Incident: 1030
Total Hazmat Fatalities: 0
Total Hazmat Hosp Injuries: 0
Total Hazmat NonHosp Injuries: 0
Mode of Transportation: Highway

Description of Events: AFTER UNLOADING THE DRIVER DRAINED HOSE AND THEN PICKED UP HOSE. A SMALL AMOUNT OF PRODUCT WAS

LEFT IN THE HOSE AND SPILLED OUT. THE SPILL WAS CONTAINED AND CLEANED UP.

HMIS Serious Incident Ind: No HMIS Serious Evacuations: No HMIS Serious Fatality: No HMIS Serious Flight Plan: No HMIS Serious Injury: No HMIS Serious Major Artery: No HMIS Serious Marine Pollutant: No HMIS Serious Radioactive: No

Quantity Released: 2 Unit of Measure: LGA

Identification Number: UN1255

Commodity Long Name: NAPHTHA PETROLEUM Hazardous Class: FLAMMABLE - COMBUSTIBLE LIQUID

Total Amount of Damages: 55

Shipper Name: IPC-SMITH/STRATFORD

Origin City: TAMPA
Origin State: FLORIDA
Cont1 Package Capacity: 9200
Cont1 Package Capacity UOM: LGA

More Details Link

| DATABASE | STATUS | DISTANCE | ELEVATION | MAP ID |
|------------------|--------------------|------------------|-------------|-----------|
| County-Others-FL | Listed | 0.05 miles E | 5 ft | 432 |
| SITE NAME | | | MAPS | ID |
| | TDI Millwork, Inc. | | <u>1, 3</u> | 16835-BRO |
| ADDRESS | | CITY | ZIP | |
| 1044 NW 3RD ST | | Hallandale Beach | 33009 | |



County: Broward

Website: http://dpep.broward.org/Enviros/default.aspx?PossePresentation=FacilityNumberSearch Go to this website and search using the facility number for more site information.

Responsible Agency: Pollution Prevention, Remediation and Air Quality Division of Broward County

Type: Hazardous Material Sites

URL: http://dpep.broward.org/Enviros/default.aspx?PossePresentation=FacilitiesAdvancedSearch URL Instructions: Go to URL, enter Facility Number under EPD Site Number and Click Search.

Facility Number: 16835

| DATABASE | STATUS | DISTANCE | ELEVATION | MAP ID |
|------------------------|--------|---------------------|-----------|--------|
| ERNS-US | Listed | 0.05 miles W | 5 ft | 433 |
| SITE NAME | | | MAPS | ID |
| UNKNOWN SHEEN INCIDENT | | <u>1</u> , <u>3</u> | 772638 | |
| ADDRESS | | CITY | ZIP | |
| 1006 N. 30TH RD | | HOLLYWOOD | | |



Incident Common Information Sequence Number: 772638

Description of Incident: REPORTING A MATERIAL RELEASE DISCOVERY FROM AN UNKNWOWN SOURCE DUE TO IMPROPER DUMPING.

CALLER STATES A LOCAL CONTRACTOR (UNKNOWN EXACTLY WHICH ONE) MAY BE RESPONSIBLE FOR THE RELEASE.

Type of Incident: UNKNOWN SHEEN Cause of Incident: UNKNOWN

Incident Date/Time: 9/15/2005 6:00:00 PM
Incident Date Time Group: DISCOVERED
Incident Location: UNKNOWN SHEEN INCIDENT

Location County: BROWARD
Distance from City: Not Reported
Distance Units of Measure: Not Reported
Direction from City: Not Reported

Lat Deg: Not Reported
Lat Min: Not Reported
Lat Sec: Not Reported
Lat Quad: Not Reported
Long Deg: Not Reported
Long Min: Not Reported
Long Sec: Not Reported
Long Quad: Not Reported
Location Section: Not Reported
Location Township: Not Reported
Location Range: Not Reported
Potential Flag: Not Reported

Specific Incident Information

More Details Link

| DATABASE | STATUS | DISTANCE | ELEVATION | MAP ID |
|----------------------|--------|---------------------|-----------|--------|
| County-Others-FL | Listed | 0.05 miles W | 10 ft | 434 |
| SITE NAME | | MAPS | ID | |
| MRI of South Broward | | <u>1</u> , <u>3</u> | 11657-BRO | |
| ADDRESS | | CITY | ZIP | |
| 3500 HOLLYWOOD BLVD | | Hollywood | 33021 | |



County: Broward

Website: http://dpep.broward.org/Enviros/default.aspx?PossePresentation=FacilityNumberSearch Go to this website and search using the facility number for more site information.

Responsible Agency: Pollution Prevention, Remediation and Air Quality Division of Broward County

Type: Hazardous Material Sites

URL: http://dpep.broward.org/Enviros/default.aspx?PossePresentation=FacilitiesAdvancedSearch URL Instructions: Go to URL, enter Facility Number under EPD Site Number and Click Search.

Facility Number: 11657

Alternate Location: Not Reported

| DATABASE | STATUS | DISTANCE | ELEVATION | MAP ID |
|------------------------------------|--------|--------------|---------------------|---------|
| Lust-Other-FL | Listed | 0.05 miles N | 9 ft | 435 |
| SITE NAME | | | MAPS | ID |
| BROWARD CNTY SCHOOL BD-MCNICHOL MS | | | <u>1</u> , <u>3</u> | 9047361 |
| ADDRESS | | | CITY | ZIP |
| 1411 S 28TH AVE | | | HOLLYWOOD | 33020 |



Discharge Information

Oculus URL: http://depedms.dep.state.fl.us/Oculus/servlet/login?action=login

URL Instructions: Go to URL, Choose catalog of Storage Tanks, choose Search by Property, under Property, look for Facility-Site ID, enter Facility Id and

Search.

Facility ID: 9047361 District: SED County Code: 6

County Name: BROWARD Facility Status: OPEN Facility Type: I

Facility Type Description: County Government Discharge Combined With: Not Reported

Discharge Date: 3/12/1987

Discharge Cleanup Status: NREQ - CLEANUP NOT REQUIRED

Discharge Cleanup Status Date: 3/7/2007 Cleanup Work Status: COMPLETED

Cleanup Required: N - NO CLEANUP REQUIRED

Information Source: E - EDI Other Source: Not Reported Eligibility Indicator: I - INELIGIBLE

Site Mgr: Not Reported

Site Mgr End Date: Not Reported Tank Office: Not Reported

Rank: 936

SCORE: Not Reported

Score Effective Date: 2/26/2002

| DATABASE | STATUS | DISTANCE | ELEVATION | MAP ID |
|------------------------------------|--------|--------------|---------------------|---------|
| UST-FL | Listed | 0.05 miles N | 9 ft | 435 |
| SITE NAME | | | MAPS | ID |
| BROWARD CNTY SCHOOL BD-MCNICHOL MS | | | <u>1</u> , <u>3</u> | 9047361 |
| ADDRESS | | | CITY | ZIP |
| 1411 S 28TH AVE | | | HOLLYWOOD | 33020 |



Facility and Tank

Oculus URL: http://depedms.dep.state.fl.us/Oculus/servlet/login?action=login

URL Instructions: Go to URL, Choose catalog of Storage Tanks, choose Search by Property, under Property, look for Facility-Site ID, enter Facility Id and

Search.

Facility ID: 9047361 COUNTY: 6

Facility Status: OPEN Facility Type: I

Type Description: County Government

DEP CO: P

Score: Not Reported

Score Effective Date: 2/26/2002 Score When Ranked: 74

Operator: BROWARD CNTY SCHOOL BD

Phone: (954)765-6390 Name Changed: Not Reported Address Changed: Not Reported

Section: 21 Township: 51S Range: 42E

Primary Related Party ID: 2784 Primary RP Role: ACCOUNT OWNER

RP Begin Date: 5/20/1994

RP Name: BROWARD CNTY SCHOOL BD

RP Address1: 600 SE THIRD AVE RP Address2: Not Reported RP City: FORT LAUDERDALE

RP State: FL

| DATABASE | STATUS | DISTANCE | ELEVATION | MAP ID |
|---------------------|--------|--------------|---------------------|---------|
| CF-FL | Listed | 0.05 miles W | 10 ft | 436 |
| SITE NAME | | | MAPS | ID |
| CHEVRON #202665 | | | <u>1</u> , <u>3</u> | 8501874 |
| ADDRESS | | | CITY | ZIP |
| 3501 HOLLYWOOD BLVD | | | HOLLYWOOD | 33021 |



Program Site ID: 8501874 Name: CHEVRON #202665 Program Area: Petroleum Office / District: PCLP6 County: BROWARD Offsite Contamination: N

Project Manager: THEISEN_MM

Priority Score: 75

Remediation Status: ACTIVE Date Known Off-Site: Not Reported

Datum: HARN

Collection Method: DPHO Program Eligible? (Y/N): Y

Program Ineligible? (Y/N): Not Reported Agency Provided Longitude: -80.1788658055556 Agency Provided Latitude: 26.0109939722222

| DATABASE | STATUS | DISTANCE | ELEVATION | MAP ID |
|----------------------|--------|--------------|---------------------|----------|
| County-Others-FL | Listed | 0.05 miles W | 10 ft | 436 |
| SITE NAME | | | MAPS | ID |
| EXXON #4-5278 DYER'S | | | <u>1</u> , <u>3</u> | 1051-BRO |
| ADDRESS | | | CITY | ZIP |
| 3501 HOLLYWOOD BLVD | | | Hollywood | 33021 |



County: Broward

Responsible Agency: Pollution Prevention Remediation and Air Quality Division of Broward County

Report Type: Semi-Annual Inventory Report on Contaminated Locations

Site Number: 1051 Site Number Big: SF-1051 Job ID: 16118636

DEP Facility Number: 68501874

Program Type: FDEP Facility Type: Gas Station Pollutant: Gasoline Lead Agency: BCEPD

Active: Y

X-Coordinate: 925930.369682219 Y-Coordinate: 610504.989689873

Agency Provided Longitude: -80.1786185653 Agency Provided Latitude: -80.1786185653

| DATABASE | STATUS | DISTANCE | ELEVATION | MAP ID |
|---------------------|----------------------------|--------------|---------------------|-----------|
| County-Others-FL | Listed | 0.05 miles W | 10 ft | 436 |
| | SITE NAME | | | ID |
| Pro \ | Pro Wash and Car Detailing | | <u>1</u> , <u>3</u> | 10625-BRO |
| ADDRESS | | CITY | ZIP | |
| 3501 HOLLYWOOD BLVD | | Hollywood | 33021 | |

DETAILS

County: Broward

Website: http://dpep.broward.org/Enviros/default.aspx?PossePresentation=FacilityNumberSearch Go to this website and search using the facility number for more site information.

Responsible Agency: Pollution Prevention, Remediation and Air Quality Division of Broward County

Type: Hazardous Material Sites

URL: http://dpep.broward.org/Enviros/default.aspx?PossePresentation=FacilitiesAdvancedSearch URL Instructions: Go to URL, enter Facility Number under EPD Site Number and Click Search.

Facility Number: 10625

Alternate Location: Not Reported



| DATABASE | STATUS | DISTANCE | ELEVATION | MAP ID | |
|---------------------|--------------------|--------------|-----------|-----------|--|
| County-Others-FL | Listed | 0.05 miles W | 10 ft | 436 | |
| | SITE NAME | | | ID | |
| | Courthouse Chevron | | | 00479-BRO | |
| | ADDRESS | | | ZIP | |
| 3501 HOLLYWOOD BLVD | | | Hollywood | 33021 | |
| | DETAILS | | | | |

County: Broward

Website: http://dpep.broward.org/Enviros/default.aspx?PossePresentation=FacilityNumberSearch Go to this website and search using the facility number for more site information.

Responsible Agency: Pollution Prevention, Remediation and Air Quality Division of Broward County

Type: Hazardous Material Sites

URL: http://dpep.broward.org/Enviros/default.aspx?PossePresentation=FacilitiesAdvancedSearch URL Instructions: Go to URL, enter Facility Number under EPD Site Number and Click Search.

Facility Number: 00479

Alternate Location: Not Reported

| DATABASE | STATUS | DISTANCE | ELEVATION | MAP ID |
|---------------------|--------|--------------|---------------------|--------------|
| County-UST-FL | Listed | 0.05 miles W | 10 ft | 436 |
| SITE NAME | | | MAPS | ID |
| Courthouse Chevron | | | <u>1</u> , <u>3</u> | 00479-03-BRO |
| ADDRESS | | | CITY | ZIP |
| 3501 HOLLYWOOD BLVD | | | Hollywood | 33021 |



County: Broward

Responsible Agency: Pollution Prevention, Remediation and Air Quality Divisions of Broward County Website: http://dpep.broward.org/Enviros/default.aspx?PossePresentation=FacilitiesAdvancedSearch Website Instructions: Go to URL, under EPD Site Number enter Facility Number and Search.

Facility Number: 00479 DEP ID: 68501874

Alternate Location: Not Reported Tank Number: 00479-03 Install Date: 11/1/1983 Tank Size: 10000

Construction: E. Fiberglass Content: B. Unleaded Gasoline

Status: 1. Installation / Modification; Out-of-Service

Location: Underground

| DATABASE | STATUS | DISTANCE | ELEVATION | MAP ID |
|---------------------|--------|--------------|---------------------|--------------|
| County-UST-FL | Listed | 0.05 miles W | 10 ft | 436 |
| SITE NAME | | | MAPS | ID |
| Courthouse Chevron | | | <u>1</u> , <u>3</u> | 00479-04-BRO |
| ADDRESS | | | CITY | ZIP |
| 3501 HOLLYWOOD BLVD | | | Hollywood | 33021 |

DETAILS

County: Broward

Responsible Agency: Pollution Prevention, Remediation and Air Quality Divisions of Broward County Website: http://dpep.broward.org/Enviros/default.aspx?PossePresentation=FacilitiesAdvancedSearch Website Instructions: Go to URL, under EPD Site Number enter Facility Number and Search.

Facility Number: 00479 DEP ID: 68501874

Alternate Location: Not Reported Tank Number: 00479-04 Install Date: 11/1/1983 Tank Size: 1000

Construction: E. Fiberglass Content: L. Waste Oil/Used Oil Status: B. Removed From Site Location: Underground



| DATABASE | STATUS | DISTANCE | ELEVATION | MAP ID |
|---------------------|--------------------|--------------|-----------|--------------|
| County-UST-FL | Listed | 0.05 miles W | 10 ft | 436 |
| SITE NAME | | | MAPS | ID |
| | Courthouse Chevron | | | 00479-07-BRO |
| | ADDRESS | | | ZIP |
| 3501 HOLLYWOOD BLVD | | | Hollywood | 33021 |
| DETAILS | | | | |

County: Broward

Responsible Agency: Pollution Prevention, Remediation and Air Quality Divisions of Broward County Website: http://dpep.broward.org/Enviros/default.aspx?PossePresentation=FacilitiesAdvancedSearch Website Instructions: Go to URL, under EPD Site Number enter Facility Number and Search.

Facility Number: 00479 DEP ID: 68501874

Alternate Location: Not Reported Tank Number: 00479-07

Install Date: 6/2/2008 9:26:48 AM

Tank Size: 10000

Construction: E. Fiberglass Content: B. Unleaded Gasoline

Status: U. In-Service Location: Underground

| DATABASE | STATUS | DISTANCE | ELEVATION | MAP ID |
|---------------------|--------------------|--------------|-----------|--------------|
| County-UST-FL | Listed | 0.05 miles W | 10 ft | 436 |
| SITE NAME | | | MAPS | ID |
| | Courthouse Chevron | | | 00479-05-BRO |
| ADDRESS | | | CITY | ZIP |
| 3501 HOLLYWOOD BLVD | | Hollywood | 33021 | |



County: Broward

Responsible Agency: Pollution Prevention, Remediation and Air Quality Divisions of Broward County Website: http://dpep.broward.org/Enviros/default.aspx?PossePresentation=FacilitiesAdvancedSearch Website Instructions: Go to URL, under EPD Site Number enter Facility Number and Search.

Facility Number: 00479 DEP ID: 68501874

Alternate Location: Not Reported Tank Number: 00479-05

Install Date: 6/2/2008 9:26:48 AM

Tank Size: 12000 Construction: E. Fiberglass Content: B. Unleaded Gasoline

Status: U. In-Service Location: Underground

| DATABASE | STATUS | DISTANCE | ELEVATION | MAP ID |
|---------------------|--------------------|--------------|-----------|--------------|
| County-UST-FL | Listed | 0.05 miles W | 10 ft | 436 |
| | SITE NAME | | | ID |
| | Courthouse Chevron | | | 00479-01-BRO |
| ADDRESS | | | CITY | ZIP |
| 3501 HOLLYWOOD BLVD | | | Hollywood | 33021 |

DETAILS

County: Broward

Responsible Agency: Pollution Prevention, Remediation and Air Quality Divisions of Broward County Website: http://dpep.broward.org/Enviros/default.aspx?PossePresentation=FacilitiesAdvancedSearch Website Instructions: Go to URL, under EPD Site Number enter Facility Number and Search.

Facility Number: 00479 DEP ID: 68501874

Alternate Location: Not Reported

Tank Number: 00479-01 Install Date: 11/1/1983 Tank Size: 8000

Construction: E. Fiberglass Content: B. Unleaded Gasoline

Status: 1. Installation / Modification; Out-of-Service

Location: Underground



| DATABASE | STATUS | DISTANCE | ELEVATION | MAP ID |
|---------------------|--------------------|--------------|-----------|--------------|
| County-UST-FL | Listed | 0.05 miles W | 10 ft | 436 |
| SITE NAME | | | MAPS | ID |
| | Courthouse Chevron | | | 00479-02-BRO |
| | ADDRESS | | | ZIP |
| 3501 HOLLYWOOD BLVD | | | Hollywood | 33021 |
| DETAILS | | | | |

County: Broward

Responsible Agency: Pollution Prevention, Remediation and Air Quality Divisions of Broward County Website: http://dpep.broward.org/Enviros/default.aspx?PossePresentation=FacilitiesAdvancedSearch Website Instructions: Go to URL, under EPD Site Number enter Facility Number and Search.

Facility Number: 00479 DEP ID: 68501874

Alternate Location: Not Reported Tank Number: 00479-02 Install Date: 11/1/1983 Tank Size: 8000

Construction: E. Fiberglass Content: B. Unleaded Gasoline

Status: 1. Installation / Modification; Out-of-Service

Location: Underground

| DATABASE | STATUS | DISTANCE | ELEVATION | MAP ID |
|---------------------|--------|--------------|---------------------|--------------|
| County-UST-FL | Listed | 0.05 miles W | 10 ft | 436 |
| SITE NAME | | | MAPS | ID |
| Courthouse Chevron | | | <u>1</u> , <u>3</u> | 00479-06-BRO |
| ADDRESS | | | CITY | ZIP |
| 3501 HOLLYWOOD BLVD | | Hollywood | 33021 | |



County: Broward

Responsible Agency: Pollution Prevention, Remediation and Air Quality Divisions of Broward County Website: http://dpep.broward.org/Enviros/default.aspx?PossePresentation=FacilitiesAdvancedSearch Website Instructions: Go to URL, under EPD Site Number enter Facility Number and Search.

Facility Number: 00479 DEP ID: 68501874

Alternate Location: Not Reported Tank Number: 00479-06

Install Date: 6/2/2008 9:26:48 AM

Tank Size: 12000

Construction: E. Fiberglass Content: B. Unleaded Gasoline

Status: U. In-Service Location: Underground

| DATABASE | STATUS | DISTANCE | ELEVATION | MAP ID |
|---------------------|--------|---------------------|-----------|--------|
| ENF-Tanks-FL | Listed | 0.05 miles W | 10 ft | 436 |
| SITE NAME | | | MAPS | ID |
| CHEVRON #202665 | | <u>1</u> , <u>3</u> | 8501874 | |
| ADDRESS | | CITY | ZIP | |
| 3501 HOLLYWOOD BLVD | | HOLLYWOOD | 33021 | |



Facility ID: 8501874
County Name: Broward
Activity Office: TKBWNR
DEP Contractor Owned: N
Longitude: -80.177777777778
Latitude: 26.0116666666667

Activity Name: Emergency Preparedness Information

Activity Opened Date: 9/19/2006 Activity Closed Date: 9/19/2006 Evaluation Result: Satisfied Inspector Name: Gillespie, Dennis

Underground Storage Tank (UST): Not Reported Aboveground Storage Tank (AST): Not Reported

Mineral Acid Tank (MAT): Not Reported Project Description: Annual Compliance

Activity Name: Emergency Preparedness Information

Activity Opened Date: 2/9/2007 Activity Closed Date: 2/9/2007 Evaluation Result: Satisfied Inspector Name: Gillespie, Dennis

Underground Storage Tank (UST): Not Reported Aboveground Storage Tank (AST): Not Reported

Mineral Acid Tank (MAT): Not Reported Project Description: Annual Compliance

Activity Name: Emergency Preparedness Information

| DATABASE | STATUS | DISTANCE | ELEVATION | MAP ID |
|---------------------|--------|---------------------|-----------|--------|
| Hist-ENF-Tanks-FL | Listed | 0.05 miles W | 10 ft | 436 |
| SITE NAME | | | MAPS | ID |
| Chevron #202665 | | <u>1</u> , <u>3</u> | 8501874 | |
| ADDRESS | | CITY | ZIP | |
| 3501 HOLLYWOOD BLVD | | HOLLYWOOD | 33021 | |



Project Num and Description Details: 209794 Compliance Assurance Hist-ENF-Tanks-FL ID: c14a9c15-f6e4-4635-abdd-9817151a59d4 Activity Code Description Detail: TCI Tank Annual Compliance Inspection

Date Done Detail: 01-20-2006 Evaluation Detail: In-Compliance Fac Name Detail: Chevron #202665

Hist-ENF-Tanks-FL ID: c615c7fb-830d-4a4a-85b7-211c255568d8 Activity Code Description Detail: TCI Tank Annual Compliance Inspection

Date Done Detail: 04-27-2004 Evaluation Detail: In-Compliance Fac Name Detail: Chevron #202665

Hist-ENF-Tanks-FL ID: 65d3bca8-b0b9-4932-860a-b1e9467a18f2 Activity Code Description Detail: TCI Tank Annual Compliance Inspection

Date Done Detail: 04-19-2005 Evaluation Detail: In-Compliance Fac Name Detail: Chevron #202665

| DATABASE | STATUS | DISTANCE | ELEVATION | MAP ID |
|---------------------|--------|---------------------|--------------|--------|
| HWM-FL | Listed | 0.05 miles W | 10 ft | 436 |
| SITE NAME | | | MAPS | ID |
| Chevron #202665 | | <u>1</u> , <u>3</u> | FLD982162398 | |
| ADDRESS | | | CITY | ZIP |
| 3501 Hollywood Blvd | | | Hollywood | 33021 |



Status URL: Not Reported

Oculus URL: http://depedms.dep.state.fl.us/Oculus/servlet/login?action=login

Search URL Instructions: Go to URL, choose Catalog of Hazardous Waste, choose search by property, under property, look for Facility-Site ID, enter EPA

ID and search.

EPA ID: FLD982162398 Location ID: 133700 Site ID: 40931 Handler: CLO

District Office Code: SED
District Office: Southeast District

County: 6

Contact: Not Reported Phone: Not Reported OOIC: HANDL

Relation Feature: VICIN

Facility Inspection Type: Not Reported Last Inspection Date: Not Reported

Status: NOT REVIEWED

Datum: NAD83

Collection Method: ADDM
Collection Name: INITIAL LOAD
Collection Date: 10/24/1996
Collection Affiliate: DEP
Collection Program: HW
Coordinate Accuracy: 4
Map Source: Not Reported

Map Scale: 0

Verification Method: Not Reported

| DATABASE | STATUS | DISTANCE | ELEVATION | MAP ID |
|---------------------|--------|--------------|---------------------|---------|
| Lust-Open-FL | Open | 0.05 miles W | 10 ft | 436 |
| SITE NAME | | | MAPS | ID |
| CHEVRON #202665 | | | <u>1</u> , <u>3</u> | 8501874 |
| ADDRESS | | | CITY | ZIP |
| 3501 HOLLYWOOD BLVD | | | HOLLYWOOD | 33021 |



Discharge Information

Oculus URL: http://depedms.dep.state.fl.us/Oculus/servlet/login?action=login

URL Instructions: Go to URL, Choose catalog of Storage Tanks, choose Search by Property, under Property, look for Facility-Site ID, enter Facility Id and

Facility ID: 8501874 District: SED County Code: 6

County Name: BROWARD Facility Status: OPEN Facility Type: A

Facility Type Description: Retail Station Discharge Combined With: Not Reported

Discharge Date: 7/7/1988

Discharge Cleanup Status: RA - RA ONGOING Discharge Cleanup Status Date: 9/9/2004

Cleanup Work Status: INACTIVE

Cleanup Required: R - CLEANUP REQUIRED

Information Source: E - EDI Other Source: Not Reported Eligibility Indicator: E - ELIGIBLE

Site Mgr: THEISEN MM

Site Mgr End Date: Not Reported

Tank Office: PCLP6 - BROWARD CNTY ENVIRONMENTAL PROTECTION DEPT

Rank: 556 SCORE: 75

Score Effective Date: 5/16/2005

Discharge Combined With: Not Reported

| DATABASE | STATUS | DISTANCE | ELEVATION | MAP ID |
|---------------------|--------|--------------|---------------------|---------|
| UST2-FL | Listed | 0.05 miles W | 10 ft | 436 |
| SITE NAME | | | MAPS | ID |
| CHEVRON #202665 | | | <u>1</u> , <u>3</u> | 8501874 |
| ADDRESS | | | CITY | ZIP |
| 3501 HOLLYWOOD BLVD | | | HOLLYWOOD | 33021 |



Facility Information

URL: http://www.dep.state.fl.us/waste/categories/tanks/pages/first_inst.htm URL Instructions: Go to URL, Open First Portal, and Search in Cover Page Report.

Facility ID: 8501874 County: BROWARD

Facility Type: Retail Station (A) DEP Contractor Owned: PND Facility Status: OPEN

Facility Determination: Double Wall (DW)

Total Number of Tanks: 3

Total Number of Single Walled Tanks: 0
Total Number of Double Walled Tanks: 3
Total Number of Aboveground Storage Tanks: 0
Number of AST Single Walled Tanks: 0
Number of AST Double Walled Tanks: 0
Total Number of Underground Storage Tanks: 3
Number of UST Single Walled Tanks: 0
Number of UST Double Walled Tanks: 3

Additional Tank Information Tank location: Underground

Alias: 5 Gallons: 10000

Content: Unleaded Gas (B)
Install Date: 04/01/2008
Tank Status: In Service (U)
More Details Link

| DATABASE | STATUS | DISTANCE | ELEVATION | MAP ID |
|---------------------|--------|--------------|---------------------|---------|
| UST-FL | Listed | 0.05 miles W | 10 ft | 436 |
| SITE NAME | | | MAPS | ID |
| CHEVRON #202665 | | | <u>1</u> , <u>3</u> | 8501874 |
| ADDRESS | | | CITY | ZIP |
| 3501 HOLLYWOOD BLVD | | HOLLYWOOD | 33021 | |



Facility and Tank

Oculus URL: http://depedms.dep.state.fl.us/Oculus/servlet/login?action=login

URL Instructions: Go to URL, Choose catalog of Storage Tanks, choose Search by Property, under Property, look for Facility-Site ID, enter Facility Id and

Search.

Facility ID: 8501874 COUNTY: 6

Facility Status: OPEN Facility Type: A

Type Description: Retail Station

DEP CO: P Score: 75

Score Effective Date: 5/16/2005 Score When Ranked: 76 Operator: MOHAMMAD BUTT Phone: (954)987-4510 Name Changed: Not Reported Address Changed: 1/9/2004 Section: Not Reported Township: Not Reported Range: Not Reported

Primary Related Party ID: 55618
Primary RP Role: ACCOUNT OWNER

RP Begin Date: 12/31/2003 RP Name: BUTT, MOHAMMAD RP Address1: 12731 SW 8 TH CT RP Address2: Not Reported

RP City: DAVIE RP State: FL

| DATABASE | STATUS | DISTANCE | ELEVATION | MAP ID |
|------------------|--|--------------|---------------------|-----------|
| County-Others-FL | Listed | 0.05 miles W | 8 ft | 437 |
| | SITE NAME | | | ID |
| South Park M | South Park Marathon/South Park Auto Repair | | <u>1</u> , <u>3</u> | 02548-BRO |
| ADDRESS | | CITY | ZIP | |
| 3325 PEMBROKE RD | | Hollywood | 33021 | |



County: Broward

Website: http://dpep.broward.org/Enviros/default.aspx?PossePresentation=FacilityNumberSearch Go to this website and search using the facility number

for more site information.

Responsible Agency: Pollution Prevention, Remediation and Air Quality Division of Broward County

Type: Hazardous Material Sites

URL: http://dpep.broward.org/Enviros/default.aspx?PossePresentation=FacilitiesAdvancedSearch URL Instructions: Go to URL, enter Facility Number under EPD Site Number and Click Search.

Facility Number: 02548

Alternate Location: Not Reported

| DATABASE | STATUS | DISTANCE | ELEVATION | MAP ID |
|--|--------|--------------|---------------------|--------------|
| County-UST-FL | Listed | 0.05 miles W | 8 ft | 437 |
| SITE NAME | | | MAPS | ID |
| South Park Marathon/South Park Auto Repair | | | <u>1</u> , <u>3</u> | 02548-01-BRO |
| ADDRESS | | | CITY | ZIP |
| 3325 PEMBROKE RD | | | Hollywood | 33021 |

DETAILS

County: Broward

Responsible Agency: Pollution Prevention, Remediation and Air Quality Divisions of Broward County Website: http://dpep.broward.org/Enviros/default.aspx?PossePresentation=FacilitiesAdvancedSearch Website Instructions: Go to URL, under EPD Site Number enter Facility Number and Search.

Facility Number: 02548

DEP ID: 68627628

Alternate Location: Not Reported Tank Number: 02548-01 Install Date: 1/7/1989 Tank Size: 10000

Construction: E. Fiberglass Content: B. Unleaded Gasoline

Status: U. In-Service Location: Underground



| DATABASE | STATUS | DISTANCE | ELEVATION | MAP ID |
|------------------|--|--------------|-----------|--------------|
| County-UST-FL | Listed | 0.05 miles W | 8 ft | 437 |
| | SITE NAME | | | ID |
| South Park M | South Park Marathon/South Park Auto Repair | | | 02548-02-BRO |
| | ADDRESS | | | ZIP |
| 3325 PEMBROKE RD | | | Hollywood | 33021 |
| DETAILS | | | | |

County: Broward

Responsible Agency: Pollution Prevention, Remediation and Air Quality Divisions of Broward County Website: http://dpep.broward.org/Enviros/default.aspx?PossePresentation=FacilitiesAdvancedSearch Website Instructions: Go to URL, under EPD Site Number enter Facility Number and Search.

Facility Number: 02548 DEP ID: 68627628

Alternate Location: Not Reported Tank Number: 02548-02 Install Date: 1/7/1989 Tank Size: 10000

Construction: E. Fiberglass Content: B. Unleaded Gasoline

Status: U. In-Service Location: Underground

| DATABASE | STATUS | DISTANCE | ELEVATION | MAP ID |
|--|--------|--------------|---------------------|--------------|
| County-UST-FL | Listed | 0.05 miles W | 8 ft | 437 |
| SITE NAME | | | MAPS | ID |
| South Park Marathon/South Park Auto Repair | | | <u>1</u> , <u>3</u> | 02548-03-BRO |
| ADDRESS | | | CITY | ZIP |
| 3325 PEMBROKE RD | | | Hollywood | 33021 |



County: Broward

Responsible Agency: Pollution Prevention, Remediation and Air Quality Divisions of Broward County Website: http://dpep.broward.org/Enviros/default.aspx?PossePresentation=FacilitiesAdvancedSearch

Website Instructions: Go to URL, under EPD Site Number enter Facility Number and Search.

Facility Number: 02548 DEP ID: 68627628

Alternate Location: Not Reported Tank Number: 02548-03 Install Date: 1/7/1989 Tank Size: 10000

Construction: E. Fiberglass Content: D. Vehicular Diesel Status: U. In-Service Location: Underground

| DATABASE | STATUS | DISTANCE | ELEVATION | MAP ID |
|------------------|--|--------------|-----------|--------------|
| County-UST-FL | Listed | 0.05 miles W | 8 ft | 437 |
| SITE NAME | | | MAPS | ID |
| South Park M | South Park Marathon/South Park Auto Repair | | | 02548-04-BRO |
| ADDRESS | | | CITY | ZIP |
| 3325 PEMBROKE RD | | | Hollywood | 33021 |

DETAILS

County: Broward

Responsible Agency: Pollution Prevention, Remediation and Air Quality Divisions of Broward County Website: http://dpep.broward.org/Enviros/default.aspx?PossePresentation=FacilitiesAdvancedSearch Website Instructions: Go to URL, under EPD Site Number enter Facility Number and Search.

Facility Number: 02548 DEP ID: 68627628

Alternate Location: Not Reported Tank Number: 02548-04 Install Date: 1/7/1989 Tank Size: 550

Construction: E. Fiberglass Content: L. Waste Oil/Used Oil

Status: U. In-Service Location: Underground



| DATABASE | STATUS | DISTANCE | ELEVATION | MAP ID |
|-------------------|-----------|---------------------|-----------|--------|
| ENF-Tanks-FL | Listed | 0.05 miles W | 8 ft | 437 |
| | SITE NAME | | | ID |
| SUNOCO-SOUTH PARK | | <u>1</u> , <u>3</u> | 8627628 | |
| ADDRESS | | CITY | ZIP | |
| 3325 PEMBROKE RD | | HOLLYWOOD | 33021 | |

Facility ID: 8627628 County Name: Broward Activity Office: TKBWNR DEP Contractor Owned: N Longitude: -80.175555555556

Latitude: 25.995

Activity Name: Emergency Preparedness Information

Activity Opened Date: 9/20/2006 Activity Closed Date: 9/20/2006 Evaluation Result: Satisfied Inspector Name: Gillespie, Dennis

Underground Storage Tank (UST): Not Reported Aboveground Storage Tank (AST): Not Reported

Mineral Acid Tank (MAT): Not Reported Project Description: Annual Compliance

Activity Name: Emergency Preparedness Information

Activity Opened Date: 2/7/2007 Activity Closed Date: 2/7/2007 Evaluation Result: Satisfied Inspector Name: Gillespie, Dennis

Underground Storage Tank (UST): Not Reported Aboveground Storage Tank (AST): Not Reported

Mineral Acid Tank (MAT): Not Reported Project Description: Annual Compliance

Activity Name: Emergency Preparedness Information



| DATABASE | STATUS | DISTANCE | ELEVATION | MAP ID |
|-------------------|-------------------|--------------|---------------------|---------|
| Hist-ENF-Tanks-FL | Listed | 0.05 miles W | 8 ft | 437 |
| | SITE NAME | | | ID |
| | Sunoco-South Park | | <u>1</u> , <u>3</u> | 8627628 |
| | ADDRESS | | CITY | ZIP |
| 3325 PEMBROKE RD | | | HOLLYWOOD | 33021 |
| DETAILS | | | | |

Project Num and Description Details: 230306 Compliance Assurance Hist-ENF-Tanks-FL ID: c615c7fb-830d-4a4a-85b7-211c255568d8 Activity Code Description Detail: TCI Tank Annual Compliance Inspection

Date Done Detail: 03-01-2004 Evaluation Detail: In-Compliance Fac Name Detail: Sunoco-South Park

Hist-ENF-Tanks-FL ID: 65d3bca8-b0b9-4932-860a-b1e9467a18f2 Activity Code Description Detail: TCI Tank Annual Compliance Inspection

Date Done Detail: 02-28-2005 Evaluation Detail: In-Compliance Fac Name Detail: Sunoco-South Park

Hist-ENF-Tanks-FL ID: 65d3bca8-b0b9-4932-860a-b1e9467a18f2
Activity Code Description Detail: TCI Tank Annual Compliance Inspection

Date Done Detail: 11-10-2005 Evaluation Detail: In-Compliance Fac Name Detail: Sunoco-South Park

| DATABASE | STATUS | DISTANCE | ELEVATION | MAP ID |
|-------------------|--------------|---------------------|-----------|--------|
| Hist-FL | Name Changed | 0.05 miles W | 8 ft | 437 |
| | SITE NAME | | | ID |
| SUNOCO-SOUTH PARK | | <u>1</u> , <u>3</u> | 8627628 | |
| ADDRESS | | CITY | ZIP | |
| 3325 PEMBROKE RD | | HOLLYWOOD | 33021 | |



Original Database: UST2-FL Last Agency Status: Listed Archive Date: 12/21/15

Name Changed-Facility ID: 8627628

County: BROWARD DEP Contractor Owned: No Facility Status: OPEN

Facility Type: Retail Station (A)(A)
Facility Determination: Double Wall (DW)

Alias: 10 Gallons: 550

Content: Waste Oil (L)
Install Date: 12/01/1988
Tank Status: In Service (U)
Tank Determination: DW

Alias: 7 Gallons: 10000

Content: Unleaded Gas (B) Install Date: 12/01/1988 Tank Status: In Service (U) Tank Determination: DW

Alias: 8 Gallons: 10000

Content: Vehicular Diesel (D) Install Date: 12/01/1988 More Details Link

| DATABASE | STATUS | DISTANCE | ELEVATION | MAP ID |
|---------------------|--------|---------------------|-----------|--------|
| Lust-Closed-FL | Closed | 0.05 miles W | 8 ft | 437 |
| SITE NAME | | | MAPS | ID |
| SOUTH PARK MARATHON | | <u>1</u> , <u>3</u> | 8627628 | |
| ADDRESS | | CITY | ZIP | |
| 3325 PEMBROKE RD | | HOLLYWOOD | 33021 | |



Discharge Information

Oculus URL: http://depedms.dep.state.fl.us/Oculus/servlet/login?action=login

URL Instructions: Go to URL, Choose catalog of Storage Tanks, choose Search by Property, under Property, look for Facility-Site ID, enter Facility Id and

Search.

Facility ID: 8627628 District: SED County Code: 6

County Name: BROWARD Facility Status: OPEN Facility Type: A

Facility Type Description: Retail Station Discharge Combined With: Not Reported

Discharge Date: 12/23/1988

Discharge Cleanup Status: NFA - NFA COMPLETE

Discharge Cleanup Status Date: 8/30/2001 Cleanup Work Status: COMPLETED

Cleanup Required: R - CLEANUP REQUIRED

Information Source: E - EDI Other Source: Not Reported Eligibility Indicator: E - ELIGIBLE

Site Mgr: LOPEZ_B

Site Mgr End Date: 8/15/2001

Tank Office: PCLP6 - BROWARD CNTY ENVIRONMENTAL PROTECTION DEPT

Rank: Not Reported SCORE: 30

Score Effective Date: 6/23/2000

| DATABASE | STATUS | DISTANCE | ELEVATION | MAP ID |
|---------------------|-----------|--------------|---------------------|---------|
| UST2-FL | Listed | 0.05 miles W | 8 ft | 437 |
| | SITE NAME | | MAPS | ID |
| SOUTH PARK MARATHON | | | <u>1</u> , <u>3</u> | 8627628 |
| ADDRESS | | CITY | ZIP | |
| 3325 PEMBROKE RD | | HOLLYWOOD | 33021 | |



Facility Information

URL: http://www.dep.state.fl.us/waste/categories/tanks/pages/first_inst.htm URL Instructions: Go to URL, Open First Portal, and Search in Cover Page Report.

Facility ID: 8627628 County: BROWARD

Facility Type: Retail Station (A) DEP Contractor Owned: PND Facility Status: OPEN

Facility Determination: Double Wall (DW)

Total Number of Tanks: 4

Total Number of Single Walled Tanks: 0
Total Number of Double Walled Tanks: 4
Total Number of Aboveground Storage Tanks: 0
Number of AST Single Walled Tanks: 0
Number of AST Double Walled Tanks: 0
Total Number of Underground Storage Tanks: 4
Number of UST Single Walled Tanks: 0
Number of UST Double Walled Tanks: 4

Additional Tank Information Tank location: Underground

Alias: 10 Gallons: 550

Content: Waste Oil (L)
Install Date: 12/01/1988
Tank Status: In Service (U)
More Details Link

| DATABASE | STATUS | DISTANCE | ELEVATION | MAP ID |
|---------------------|-----------|--------------|---------------------|---------|
| UST-FL | Listed | 0.05 miles W | 8 ft | 437 |
| | SITE NAME | | | ID |
| SOUTH PARK MARATHON | | | <u>1</u> , <u>3</u> | 8627628 |
| ADDRESS | | CITY | ZIP | |
| 3325 PEMBROKE RD | | HOLLYWOOD | 33021 | |



Facility and Tank

Oculus URL: http://depedms.dep.state.fl.us/Oculus/servlet/login?action=login

URL Instructions: Go to URL, Choose catalog of Storage Tanks, choose Search by Property, under Property, look for Facility-Site ID, enter Facility Id and

Search.

Facility ID: 8627628 COUNTY: 6

Facility Status: OPEN Facility Type: A

Type Description: Retail Station

DEP CO: P Score: 30

Score Effective Date: 6/23/2000 Score When Ranked: Not Reported Operator: FREDDY LAVERDE X 207

Name Changed: 9/10/2015 Address Changed: Not Reported Section: Not Reported

Township: Not Reported
Range: Not Reported

Phone: (305)884-0008

Primary Related Party ID: 52949
Primary RP Role: ACCOUNT OWNER

RP Begin Date: 9/10/2015 RP Name: URBIETA OIL INC RP Address1: 9701 NW 89TH AVE

RP Address2: ATTN: STORAGE TANKS REGIS

RP City: MEDLEY RP State: FL

| DATABASE | STATUS | DISTANCE | ELEVATION | MAP ID |
|--------------------|--------|--------------|-----------|--------|
| WDS-MI | Listed | 0.05 miles W | 8 ft | 437 |
| SITE NAME | | | MAPS | ID |
| SOUTH PARK SERVICE | | <u>1, 3</u> | 461271 | |
| ADDRESS | | CITY | ZIP | |
| 3325 PEMBROKE ROAD | | HOLLYWOOD | 33021 | |



URL: http://www.deq.state.mi.us/wdspi/Dashboard.aspx?w=461271

WDS ID: 461271 Site ID: FLG000040824

Legal Name: SOUTH PARK SERVICE

County: BROWARD
District Type: Not Reported

Mailing Address: 3325 PEMBROKE ROAD

Mailing City: HOLLYWOOD

Mailing State: FL Mailing Zip: 33021

Mailing County: BROWARD
Mailing District Type: Not Reported
Agency Provided Latitude: Not Reported
Agency Provided Longitude: Not Reported
Horizontal Collection Method: Not Reported

Is Indian Land (Y/N)?: No Receives All Waste (Y/N)?: No Tires Acres: Not Reported Is Railroad (Y/N)?: No

| DATABASE | STATUS | DISTANCE | ELEVATION | MAP ID |
|-------------------|--------|---------------|---------------------|--------------|
| HWM-FL | Listed | 0.06 miles SE | 11 ft | 438 |
| SITE NAME | | | MAPS | ID |
| Creme De Coconuts | | | <u>1</u> , <u>3</u> | FLD101961746 |
| ADDRESS | | CITY | ZIP | |
| 260 Sw 58 Way | | Hollywood | 33023 | |



Status URL: Not Reported

Oculus URL: http://depedms.dep.state.fl.us/Oculus/servlet/login?action=login

Search URL Instructions: Go to URL, choose Catalog of Hazardous Waste, choose search by property, under property, look for Facility-Site ID, enter EPA

ID and search.

EPA ID: FLD101961746 Location ID: 135038 Site ID: 58755 Handler: CLO

District Office Code: SED
District Office: Southeast District

County: 6

Contact: Not Reported Phone: Not Reported OOIC: HANDL

Relation Feature: VICIN

Facility Inspection Type: Not Reported Last Inspection Date: Not Reported

Status: NOT REVIEWED

Datum: NAD83

Collection Method: ADDM
Collection Name: INITIAL LOAD
Collection Date: 10/18/1996
Collection Affiliate: DEP
Collection Program: HW
Coordinate Accuracy: 4
Map Source: Not Reported

Map Scale: 0

Verification Method: Not Reported

| DATABASE | STATUS | DISTANCE | ELEVATION | MAP ID |
|-------------------|-----------|---------------|---------------------|--------------|
| RCRA-NON-US | Listed | 0.06 miles SE | 11 ft | 438 |
| | SITE NAME | | MAPS | ID |
| CREME DE COCONUTS | | | <u>1</u> , <u>3</u> | FLD101961746 |
| ADDRESS | | | CITY | ZIP |
| 260 SW 58 WAY | | | HOLLYWOOD | 33023 |



Additional details may be found online using the following link:

http://oaspub.epa.gov/enviro/fii_query_dtl.disp_program_facility?pgm_sys_id_in=FLD101961746&pgm_sys_acrnm_in=RCRAINFO

Source Type: Notification Generator Status Universe: N Generator Status: Non-Generator Active Site Indicator: -----

Owner Name: SAMUEL DELLILO Operator Name: ROBERT LOY In Handler Universes: N

In Handler Universes: N In a Universe: N

Short Term Generator: N Importer Activity: N Mixed Waste Generator: N Transporter Activity: N Transfer Facility: N Recycler Activity: N Onsite Burner Exemption: N Furnace Exemption: N

Underground Injection Activity: N Receives Waste From Off-site: N

Universal Waste: N

Universal Waste Destination Facility: N

Used Oil Universe: NNNNNNN Federal Universal Waste: N

Active Site Federally Regulated TSDF: -----

Active Site Converter TSDF: ----Active Site State Regulated TSDF: ------

| DATABASE | STATUS | DISTANCE | ELEVATION | MAP ID |
|------------------------|-----------|---------------|-----------|-----------|
| GWC-FL | Listed | 0.06 miles SW | N/A | A1 |
| | SITE NAME | | | ID |
| Not Reported by Agency | | <u>6</u> | 353 | |
| ADDRESS | | CITY | ZIP | |
| Not Reported by Agency | | | | |



Zone ID: 06993684 USGS Quads: 1602 County Name: BROWARD Florida WM: SFWMD

Info: Values below 1=Yes, 0 = No

ARSENIC: 0 BARIUM: 0 CADMIUM: 0 CHROMIUM: 1 FLOURIDE: 0 LEAD: 1 MERCURY: 0 NITRATE_AS: 0 SELENIUM: 0 SILVER: 0 SODIUM: 0 ENDRIN: 0 LINDANE: 0 METHOXYCHL: 0 TOXAPHENE: 0 D_2_4: 0 SILVEX: 0

Trihalomethanes Total: 0 Trichlorethylene: 0 Tetrachloroethylene: 0 Carbon Terachloride: 0 Vinyl Chloride: 0

| DATABASE | STATUS | DISTANCE | ELEVATION | MAP ID |
|----------------------------|--------|---------------|---------------------|--------------|
| RCRA-CESQG-US | Listed | 0.06 miles NW | 7 ft | 439 |
| SITE NAME | | | MAPS | ID |
| SWERDLOW REAL ESTATE GROUP | | | <u>1</u> , <u>3</u> | FLT990064453 |
| ADDRESS | | | CITY | ZIP |
| 1930 N 30TH RD | | | HOLLYWOOD | 330214401 |



Additional details may be found online using the following link:

http://oaspub.epa.gov/enviro/fii_query_dtl.disp_program_facility?pgm_sys_id_in=FLT990064453&pgm_sys_acrnm_in=RCRAINFO

Source Type: Emergency Generator Status Universe: CEG

Generator Status: Conditionally Exempt Small Quantity Generator

Active Site Indicator: H----In Handler Universes: Y In a Universe: Y Short Term Generator: Y

Short Term Generator: Y Importer Activity: N Mixed Waste Generator: N Transporter Activity: N Transfer Facility: N Recycler Activity: N Onsite Burner Exemption: N

Furnace Exemption: N Underground Injection Activity: N

Receives Waste From Off-site: N

Universal Waste: N

Universal Waste Destination Facility: N Used Oil Universe: NNNNNNN

Federal Universal Waste: N

Active Site Federally Regulated TSDF: ------ Active Site Converter TSDF: ------

Active Site State Regulated TSDF: ------Federal Indicator: ---

Hazardous Secondary Material Indicator: N

| DATABASE | STATUS | DISTANCE | ELEVATION | MAP ID |
|------------------|------------------------|---------------|---------------------|-----------|
| County-Others-FL | Listed | 0.06 miles N | 4 ft | 440 |
| | SITE NAME | | | ID |
| RJ | RJ Transmission Center | | <u>1</u> , <u>3</u> | 11242-BRO |
| ADDRESS | | CITY | ZIP | |
| 2649 S PARK RD | | Pembroke Park | 33009 | |



County: Broward

Website: http://dpep.broward.org/Enviros/default.aspx?PossePresentation=FacilityNumberSearch Go to this website and search using the facility number for more site information.

Responsible Agency: Pollution Prevention, Remediation and Air Quality Division of Broward County

Type: Hazardous Material Sites

URL: http://dpep.broward.org/Enviros/default.aspx?PossePresentation=FacilitiesAdvancedSearch URL Instructions: Go to URL, enter Facility Number under EPD Site Number and Click Search.

Facility Number: 11242

Alternate Location: Not Reported

| DATABASE | STATUS | DISTANCE | ELEVATION | MAP ID |
|--------------------------------|--------|---------------|---------------------|---------|
| AST-FL | Listed | 0.06 miles SW | 6 ft | 441 |
| SITE NAME | | | MAPS | ID |
| COCA-COLA REFRESHMENTS USA INC | | | <u>1</u> , <u>3</u> | 8622451 |
| ADDRESS | | | CITY | ZIP |
| 3350 PEMBROKE RD | | | PEMBROKE PARK | 33021 |



Facility and Tank

Oculus URL: http://depedms.dep.state.fl.us/Oculus/servlet/login?action=login

URL Instructions: Go to URL, Choose catalog of Storage Tanks, choose Search by Property, under Property, look for Facility-Site ID, enter Facility Id and

Search.

Facility ID: 8622451

County: 6

Facility Status: OPEN Facility Type: C

Type Description: Fuel user/Non-retail

DEP CO: P Score: 29

Score Effective Date: 8/3/2012 Score When Ranked: 13 Operator: TROY CUMMINS Phone: (954)985-5040 Name Changed: 7/18/2011 Address Changed: 7/18/2011

Section: 20 Township: 51S Range: 42E

Primary Related Party ID: 4346 Primary RP Role: ACCOUNT OWNER

RP Begin Date: 11/12/1992

RP Name: COCA COLA REFRESHMENTS USA INC

RP Address1: 521 LAKE KATHY DR RP Address2: ATTN: BUSINESS LIC DEPT

RP City: BRANDON RP State: FL

| DATABASE | STATUS | DISTANCE | ELEVATION | MAP ID |
|--------------------------------|--------|---------------|---------------------|---------|
| CF-FL | Listed | 0.06 miles SW | 6 ft | 441 |
| SITE NAME | | | MAPS | ID |
| COCA-COLA REFRESHMENTS USA INC | | | <u>1</u> , <u>3</u> | 8622451 |
| ADDRESS | | | CITY | ZIP |
| 3350 PEMBROKE RD | | | PEMBROKE PARK | 33021 |



Program Site ID: 8622451

Name: COCA-COLA REFRESHMENTS USA INC

Program Area: Petroleum Office / District: PCLP6 County: BROWARD Offsite Contamination: U Project Manager: Not Reported

Priority Score: 29

Remediation Status: WAITING
Date Known Off-Site: Not Reported

Datum: HARN

Collection Method: DPHO Program Eligible? (Y/N): Y Program Ineligible? (Y/N): Y

Agency Provided Longitude: -80.17655 Agency Provided Latitude: 25.994357

| DATABASE | STATUS | DISTANCE | ELEVATION | MAP ID |
|-----------------------------|--------|---------------|---------------------|--------------|
| County-AST-FL | Listed | 0.06 miles SW | 6 ft | 441 |
| SITE NAME | | | MAPS | ID |
| Coca-Cola Enterprises, Inc. | | | <u>1</u> , <u>3</u> | 02592-01-BRO |
| ADDRESS | | | CITY | ZIP |
| 3350 PEMBROKE RD | | | Pembroke Park | 33021 |

DETAILS

County: Broward

Responsible Agency: Pollution Prevention, Remediation and Air Quality Divisions of Broward County Website: http://dpep.broward.org/Enviros/default.aspx?PossePresentation=FacilitiesAdvancedSearch Website Instructions: Go to URL, under EPD Site Number enter Facility Number and Search.

Facility Number: 02592 DEP ID: 68622451

Alternate Location: Not Reported Tank Number: 02592-01 Install Date: 1/1/1990 Tank Size: 7147

Tank Size: 7147 Construction: C. Steel

Content: R. Ammonia Compound

Status: Z. Tank No Longer Contains Regulated Substance

Location: Above ground



| DATABASE | STATUS | DISTANCE | ELEVATION | MAP ID |
|-----------------------------|--------|---------------|---------------|-----------|
| County-Others-FL | Listed | 0.06 miles SW | 6 ft | 441 |
| SITE NAME | | | MAPS | ID |
| Coca-Cola Enterprises, Inc. | | | <u>1, 3</u> | 02592-BRO |
| ADDRESS | | | CITY | ZIP |
| 3350 PEMBROKE RD | | | Pembroke Park | 33021 |
| DETAILS | | | | |

County: Broward

Website: http://dpep.broward.org/Enviros/default.aspx?PossePresentation=FacilityNumberSearch Go to this website and search using the facility number for more site information.

Responsible Agency: Pollution Prevention, Remediation and Air Quality Division of Broward County

Type: Hazardous Material Sites

URL: http://dpep.broward.org/Enviros/default.aspx?PossePresentation=FacilitiesAdvancedSearch URL Instructions: Go to URL, enter Facility Number under EPD Site Number and Click Search.

Facility Number: 02592

Alternate Location: Not Reported

| DATABASE | STATUS | DISTANCE | ELEVATION | MAP ID |
|--|--------|---------------|---------------|--------|
| County-Others-FL | Listed | 0.06 miles SW | 6 ft | 441 |
| SITE NAME | | | MAPS | ID |
| Town of Pembroke Park Lift Station #19 | | <u>1, 3</u> | 12946-BRO | |
| ADDRESS | | | CITY | ZIP |
| 3350 PEMBROKE RD | | | Pembroke Park | 33009 |

DETAILS

County: Broward

Website: http://dpep.broward.org/Enviros/default.aspx?PossePresentation=FacilityNumberSearch Go to this website and search using the facility number for more site information.

Responsible Agency: Pollution Prevention, Remediation and Air Quality Division of Broward County

Type: Hazardous Material Sites

URL: http://dpep.broward.org/Enviros/default.aspx?PossePresentation=FacilitiesAdvancedSearch URL Instructions: Go to URL, enter Facility Number under EPD Site Number and Click Search.

Facility Number: 12946

Alternate Location: Not Reported

Copyright 2017 Environmental Record Search (ERS) All Rights Reserved



| DATABASE | STATUS | DISTANCE | ELEVATION | MAP ID |
|--------------------|--------|---------------------|---------------|--------|
| County-Others-FL | Listed | 0.06 miles SW | 6 ft | 441 |
| SITE NAME | | | MAPS | ID |
| COCA-COLA BOTTLING | | <u>1</u> , <u>3</u> | 1009A-BRO | |
| ADDRESS | | | CITY | ZIP |
| 3350 PEMBROKE RD | | | Pembroke Park | 33021 |
| DETAILS | | | | |

County: Broward

Responsible Agency: Pollution Prevention Remediation and Air Quality Division of Broward County

Report Type: Semi-Annual Inventory Report on Contaminated Locations

Site Number: 1009A Site Number Big: SF-1009A

Job ID: 16115164

DEP Facility Number: 68622451

Program Type: FDEP Facility Type: Non-retail Pollutant: Petroleum Lead Agency: BCEPD

Active: Y

X-Coordinate: 926787.914859175 Y-Coordinate: 604893.160218118

Agency Provided Longitude: -80.1761154309 Agency Provided Latitude: -80.1761154309

| DATABASE | STATUS | DISTANCE | ELEVATION | MAP ID |
|--------------------------------|--------|---------------|---------------------|---------|
| ENF-Tanks-FL | Listed | 0.06 miles SW | 6 ft | 441 |
| SITE NAME | | | MAPS | ID |
| COCA-COLA REFRESHMENTS USA INC | | | <u>1</u> , <u>3</u> | 8622451 |
| ADDRESS | | | CITY | ZIP |
| 3350 PEMBROKE RD | | | PEMBROKE PARK | 33021 |



Facility ID: 8622451 County Name: Broward Activity Office: TKBWNR DEP Contractor Owned: N Longitude: -80.1755555555556

Latitude: 25.995 Activity Name: Legacy

Activity Opened Date: 5/14/1999
Activity Closed Date: 5/28/1999
Evaluation Result: In Compliance
Inspector Name: Fields, Leslie
Underground Storage Tank (UST): 0
Aboveground Storage Tank (AST): 0
Mineral Acid Tank (MAT): Not Reported
Project Description: Annual Compliance

Activity Name: Legacy

Activity Opened Date: 11/16/1999
Activity Closed Date: 12/10/1999
Evaluation Result: In Compliance
Inspector Name: Unknown, User
Underground Storage Tank (UST): 0
Aboveground Storage Tank (AST): 1
Mineral Acid Tank (MAT): Not Reported
Project Description: Annual Compliance

Activity Name: Legacy

More Details Link

| DATABASE | STATUS | DISTANCE | ELEVATION | MAP ID |
|------------------------|--------|---------------|---------------------|---------|
| ERNS-US | Listed | 0.06 miles SW | 6 ft | 441 |
| SITE NAME | | | MAPS | ID |
| Not Reported by Agency | | | <u>1</u> , <u>3</u> | 1163389 |
| ADDRESS | | | CITY | ZIP |
| 3350 PEMBROKE ROAD | | HOLLYWOOD | 33021 | |



Incident Common Information Sequence Number: 1163389

Description of Incident: AN UNKNOWN AMOUNT OF WASTE WATER RELEASED FROM THE WASTE WATER HOLDING TANK AT THE FACILITY, DUE TO A STATION MALFUNCTION (SUMP FAILED AND CAUSED AN OVERFLOW). AN ESTIMATED 100-200 GALLONS IMPACTED NEARBY

STORM DRAINS.

Type of Incident: FIXED

Cause of Incident: EQUIPMENT FAILURE Incident Date/Time: 11/5/2016 6:00:00 PM Incident Date Time Group: OCCURRED

Incident Location: Not Reported Location County: BROWARD Distance from City: Not Reported Distance Units of Measure: Not Reported Direction from City: Not Reported

Lat Deg: Not Reported
Lat Min: Not Reported
Lat Sec: Not Reported
Lat Quad: Not Reported
Long Deg: Not Reported
Long Min: Not Reported
Long Sec: Not Reported
Long Quad: Not Reported
Location Section: Not Reported
Location Township: Not Reported
Location Range: Not Reported

Potential Flag: N

Specific Incident Information

More Details Link

| DATABASE | STATUS | DISTANCE | ELEVATION | MAP ID |
|--------------------------------|--------|---------------|---------------------|---------|
| Hist-ENF-Tanks-FL | Listed | 0.06 miles SW | 6 ft | 441 |
| SITE NAME | | | MAPS | ID |
| Coca-Cola Refreshments Usa Inc | | | <u>1</u> , <u>3</u> | 8622451 |
| ADDRESS | | | CITY | ZIP |
| 3350 PEMBROKE RD | | | PEMBROKE PARK | 33021 |



Project Num and Description Details: 224958 Compliance Assurance Hist-ENF-Tanks-FL ID: c615c7fb-830d-4a4a-85b7-211c255568d8 Activity Code Description Detail: TCI Tank Annual Compliance Inspection

Date Done Detail: 11-16-2004 Evaluation Detail: In-Compliance

Fac Name Detail: Coca-Cola Refreshments Usa Inc

Hist-ENF-Tanks-FL ID: 0d15d7e6-8418-4edc-aa05-9cbc575746c2 Activity Code Description Detail: TCI Tank Annual Compliance Inspection

Date Done Detail: 11-05-2003 Evaluation Detail: In-Compliance

Fac Name Detail: Coca-Cola Refreshments Usa Inc

Hist-ENF-Tanks-FL ID: 65d3bca8-b0b9-4932-860a-b1e9467a18f2
Activity Code Description Detail: TCI Tank Annual Compliance Inspection

Date Done Detail: 12-15-2005 Evaluation Detail: In-Compliance

Fac Name Detail: Coca-Cola Refreshments Usa Inc

| DATABASE | STATUS | DISTANCE | ELEVATION | MAP ID |
|-------------------------------------|--------|---------------|---------------------|--------------|
| HWM-FL | Listed | 0.06 miles SW | 6 ft | 441 |
| SITE NAME | | | MAPS | ID |
| Coca Cola Bottling Company Of Miami | | | <u>1</u> , <u>3</u> | FLD004132726 |
| ADDRESS | | | CITY | ZIP |
| 3350 Pembroke Rd | | | Hollywood | 33021 |



Status URL:

https://fldeploc.dep.state.fl.us/www_rcra/reports/genhistory.asp?epaid=FLD004132726&name=Coca%20Cola%20Bottling%20Company%20Of%20Miami Oculus URL: http://depedms.dep.state.fl.us/Oculus/servlet/login?action=login

Search URL Instructions: Go to URL, choose Catalog of Hazardous Waste, choose search by property, under property, look for Facility-Site ID, enter EPA

ID and search.

EPA ID: FLD004132726 Location ID: 134098 Site ID: 52376 Handler: SQG

District Office Code: SED District Office: Southeast District

County: 6

Contact: Troy Cummins Phone: Not Reported OOIC: HANDL

Relation Feature: VICIN Facility Inspection Type: -Last Inspection Date: 2/18/1998 Status: NOT REVIEWED

Datum: NAD83

Collection Method: ADDM
Collection Name: INITIAL LOAD
Collection Date: 10/18/1996
Collection Affiliate: DEP
Collection Program: HW
Coordinate Accuracy: 4
Map Source: Not Reported

Map Scale: 0

Verification Method: Not Reported

| DATABASE | STATUS | DISTANCE | ELEVATION | MAP ID |
|------------------|--------------------------------|---------------|---------------|---------|
| Lust-Closed-FL | Closed | 0.06 miles SW | 6 ft | 441 |
| SITE NAME | | | MAPS | ID |
| COCA-COL | COCA-COLA REFRESHMENTS USA INC | | | 8622451 |
| ADDRESS | | | CITY | ZIP |
| 3350 PEMBROKE RD | | | PEMBROKE PARK | 33021 |



Discharge Information

Oculus URL: http://depedms.dep.state.fl.us/Oculus/servlet/login?action=login

URL Instructions: Go to URL, Choose catalog of Storage Tanks, choose Search by Property, under Property, look for Facility-Site ID, enter Facility Id and

Search.

Facility ID: 8622451 District: SED County Code: 6

County Name: BROWARD Facility Status: OPEN Facility Type: C

Facility Type Description: Fuel user/Non-retail Discharge Combined With: Not Reported

Discharge Date: 11/6/2012

Discharge Cleanup Status: NFA - NFA COMPLETE Discharge Cleanup Status Date: 8/29/2013

Cleanup Work Status: COMPLETED

Cleanup Required: R - CLEANUP REQUIRED Information Source: D - DISCHARGE NOTIFICATION

Other Source: Not Reported Eligibility Indicator: I - INELIGIBLE Site Mgr: THUMMADI_AB Site Mgr End Date: 9/6/2013

Tank Office: PCLP6 - BROWARD CNTY ENVIRONMENTAL PROTECTION DEPT

Rank: 7562 SCORE: 29

Score Effective Date: 8/3/2012

| DATABASE | STATUS | DISTANCE | ELEVATION | MAP ID |
|--------------------------------|--------|---------------|---------------------|---------|
| Lust-Open-FL | Open | 0.06 miles SW | 6 ft | 441 |
| SITE NAME | | | MAPS | ID |
| COCA-COLA REFRESHMENTS USA INC | | | <u>1</u> , <u>3</u> | 8622451 |
| ADDRESS | | | CITY | ZIP |
| 3350 PEMBROKE RD | | | PEMBROKE PARK | 33021 |



Discharge Information

Oculus URL: http://depedms.dep.state.fl.us/Oculus/servlet/login?action=login

URL Instructions: Go to URL, Choose catalog of Storage Tanks, choose Search by Property, under Property, look for Facility-Site ID, enter Facility Id and

Search.

Facility ID: 8622451 District: SED County Code: 6

County Name: BROWARD Facility Status: OPEN Facility Type: C

Facility Type Description: Fuel user/Non-retail Discharge Combined With: Not Reported

Discharge Date: 11/20/1985

Discharge Cleanup Status: RA - RA ONGOING Discharge Cleanup Status Date: 11/12/1986

Cleanup Work Status: INACTIVE

Cleanup Required: R - CLEANUP REQUIRED

Information Source: E - EDI Other Source: Not Reported Eligibility Indicator: E - ELIGIBLE

Site Mgr: Not Reported

Site Mgr End Date: Not Reported Tank Office: Not Reported

Rank: 7562 SCORE: 29

Score Effective Date: 8/3/2012

| DATABASE | STATUS | DISTANCE | ELEVATION | MAP ID |
|-------------------------------------|--------|---------------|---------------------|--------------|
| RCRA-SQG-US | Listed | 0.06 miles SW | 6 ft | 441 |
| SITE NAME | | | MAPS | ID |
| COCA COLA BOTTLING COMPANY OF MIAMI | | | <u>1</u> , <u>3</u> | FLD004132726 |
| ADDRESS | | | CITY | ZIP |
| 3350 PEMBROKE RD | | | HOLLYWOOD | 330218200 |



Additional details may be found online using the following link:

http://oaspub.epa.gov/enviro/fii_query_dtl.disp_program_facility?pgm_sys_id_in=FLD004132726&pgm_sys_acrnm_in=RCRAINFO

Source Type: Notification Generator Status Universe: SQG

Generator Status: Small Quantity Generator NAICS1: BOTTLED WATER MANUFACTURING

NAICS2: GENERAL FREIGHT TRUCKING, LONG-DISTANCE, TRUCKLOAD

Active Site Indicator: H----

Owner Name: WAYNE RABERGE

Operator Name: COCA-COLA REFRESHMENTS USA, INC

In Handler Universes: Y

In a Universe: Y

Short Term Generator: N Importer Activity: N Mixed Waste Generator: N Transporter Activity: N Transfer Facility: N Recycler Activity: N Onsite Burner Exemption: N Furnace Exemption: N

Underground Injection Activity: N Receives Waste From Off-site: N

Universal Waste: N

Universal Waste Destination Facility: N Used Oil Universe: NNNNNN Federal Universal Waste: N

Active Site Federally Regulated TSDF: -----

| DATABASE | STATUS | DISTANCE | ELEVATION | MAP ID |
|--------------------------------|--------|---------------|---------------------|---------|
| UST-FL | Listed | 0.06 miles SW | 6 ft | 441 |
| SITE NAME | | | MAPS | ID |
| COCA-COLA REFRESHMENTS USA INC | | | <u>1</u> , <u>3</u> | 8622451 |
| ADDRESS | | | CITY | ZIP |
| 3350 PEMBROKE RD | | | PEMBROKE PARK | 33021 |



Facility and Tank

Oculus URL: http://depedms.dep.state.fl.us/Oculus/servlet/login?action=login

URL Instructions: Go to URL, Choose catalog of Storage Tanks, choose Search by Property, under Property, look for Facility-Site ID, enter Facility Id and

Search.

Facility ID: 8622451 COUNTY: 6

Facility Status: OPEN Facility Type: C

Type Description: Fuel user/Non-retail

DEP CO: P Score: 29

Score Effective Date: 8/3/2012 Score When Ranked: 13 Operator: TROY CUMMINS Phone: (954)985-5040 Name Changed: 7/18/2011 Address Changed: 7/18/2011

Section: 20 Township: 51S Range: 42E

Primary Related Party ID: 4346 Primary RP Role: ACCOUNT OWNER

RP Begin Date: 11/12/1992

RP Name: COCA COLA REFRESHMENTS USA INC

RP Address1: 521 LAKE KATHY DR RP Address2: ATTN: BUSINESS LIC DEPT

RP City: BRANDON RP State: FL

| DATABASE | STATUS | DISTANCE | ELEVATION | MAP ID |
|------------------|-----------------------------------|--------------|-----------|-----------|
| County-Others-FL | Listed | 0.06 miles W | 10 ft | 442 |
| | SITE NAME | | | ID |
| A. F. F | A. F. Petti, M.D., P.A., F.A.C.S. | | | 00183-BRO |
| ADDRESS | | | CITY | ZIP |
| 3500 TYLER ST | | | Hollywood | 33021 |



County: Broward

Website: http://dpep.broward.org/Enviros/default.aspx?PossePresentation=FacilityNumberSearch Go to this website and search using the facility number for more site information.

Responsible Agency: Pollution Prevention, Remediation and Air Quality Division of Broward County

Type: Hazardous Material Sites

URL: http://dpep.broward.org/Enviros/default.aspx?PossePresentation=FacilitiesAdvancedSearch URL Instructions: Go to URL, enter Facility Number under EPD Site Number and Click Search.

Facility Number: 00183

Alternate Location: Not Reported

| DATABASE | STATUS | DISTANCE | ELEVATION | MAP ID |
|----------------|--------|--------------|---------------------|--------------|
| HWM-FL | Listed | 0.06 miles S | 4 ft | 443 |
| SITE NAME | | | MAPS | ID |
| W C Paint DIV | | | <u>1</u> , <u>3</u> | FLD980848238 |
| ADDRESS | | | CITY | ZIP |
| 1983 S Park Rd | | | Hallandale | 33009 |



Status URL: Not Reported

Oculus URL: http://depedms.dep.state.fl.us/Oculus/servlet/login?action=login

Search URL Instructions: Go to URL, choose Catalog of Hazardous Waste, choose search by property, under property, look for Facility-Site ID, enter EPA

ID and search.

EPA ID: FLD980848238 Location ID: 134317 Site ID: 57517 Handler: CLO

District Office Code: SED
District Office: Southeast District

County: 6

Contact: Not Reported Phone: Not Reported OOIC: HANDL

Relation Feature: EXACT Facility Inspection Type: CLO-SV Last Inspection Date: 10/20/2011

Status: REVIEWED Datum: WGS84

Collection Method: DGPS
Collection Name: HYDE_J
Collection Date: 12/30/2003
Collection Affiliate: DEP
Collection Program: HW
Coordinate Accuracy: 3
Map Source: 1999 doqs
Map Scale: 2414

Verification Method: DPHO More Details Link

| DATABASE | STATUS | DISTANCE | ELEVATION | MAP ID |
|----------------|--------|--------------|-------------|--------------|
| RCRA-NON-US | Listed | 0.06 miles S | 4 ft | 443 |
| SITE NAME | | | MAPS | ID |
| W C PAINT DIV | | | <u>1, 3</u> | FLD980848238 |
| ADDRESS | | | CITY | ZIP |
| 1983 S PARK RD | | | HALLANDALE | 33009 |



Additional details may be found online using the following link:

http://oaspub.epa.gov/enviro/fii_query_dtl.disp_program_facility?pgm_sys_id_in=FLD980848238&pgm_sys_acrnm_in=RCRAINFO

Source Type: Implementer Generator Status Universe: N Generator Status: Non-Generator

Active Site Indicator: ----

Owner Name: RAY COLANTUONI

In Handler Universes: N
In a Universe: N
Short Term Generator: N

Importer Activity: N Mixed Waste Generator: N Transporter Activity: N Transfer Facility: N Recycler Activity: N

Onsite Burner Exemption: N Furnace Exemption: N

Underground Injection Activity: N Receives Waste From Off-site: N

Universal Waste: N

Universal Waste Destination Facility: N

Used Oil Universe: NNNNNNN Federal Universal Waste: N

Active Site Federally Regulated TSDF: ----Active Site Converter TSDF: -----

Active Site State Regulated TSDF: ------

Federal Indicator: --More Details Link

| DATABASE | STATUS | DISTANCE | ELEVATION | MAP ID |
|-------------------|-----------|---------------|---------------------|-----------|
| County-Others-FL | Listed | 0.07 miles SE | 13 ft | 444 |
| | SITE NAME | | | ID |
| Wilkirk, LLC | | | <u>1</u> , <u>3</u> | 12307-BRO |
| ADDRESS | | | CITY | ZIP |
| 2536 VAN BUREN ST | | | Hollywood | 33020 |



County: Broward

Website: http://dpep.broward.org/Enviros/default.aspx?PossePresentation=FacilityNumberSearch Go to this website and search using the facility number

for more site information.

Responsible Agency: Pollution Prevention, Remediation and Air Quality Division of Broward County

Type: Hazardous Material Sites

URL: http://dpep.broward.org/Enviros/default.aspx?PossePresentation=FacilitiesAdvancedSearch URL Instructions: Go to URL, enter Facility Number under EPD Site Number and Click Search.

Facility Number: 12307

Alternate Location: Not Reported

| DATABASE | STATUS | DISTANCE | ELEVATION | MAP ID |
|-------------------|--------|---------------|---------------------|--------------|
| County-UST-FL | Listed | 0.07 miles SE | 13 ft | 444 |
| SITE NAME | | | MAPS | ID |
| Wilkirk, LLC | | | <u>1</u> , <u>3</u> | 12307-01-BRO |
| ADDRESS | | | CITY | ZIP |
| 2536 VAN BUREN ST | | | Hollywood | 33020 |

DETAILS

County: Broward

Responsible Agency: Pollution Prevention, Remediation and Air Quality Divisions of Broward County Website: http://dpep.broward.org/Enviros/default.aspx?PossePresentation=FacilitiesAdvancedSearch Website Instructions: Go to URL, under EPD Site Number enter Facility Number and Search.

Facility Number: 12307 DEP ID: Not Reported

Alternate Location: Not Reported

Tank Number: 12307-01 Install Date: Not Reported

Tank Size: 275

Construction: 6. Concrete Content: D. Vehicular Diesel Status: B. Removed From Site Location: Underground



| DATABASE | STATUS | DISTANCE | ELEVATION | MAP ID |
|---------------------------|--------|---------------------|-----------|--------|
| UST-FL | Listed | 0.07 miles SE | 13 ft | 444 |
| SITE NAME | | | MAPS | ID |
| PETER PAUL APARTMENTS LTD | | <u>1</u> , <u>3</u> | 8840516 | |
| ADDRESS | | CITY | ZIP | |
| 2536 VAN BUREN ST | | HOLLYWOOD | 33020 | |

Facility and Tank

Oculus URL: http://depedms.dep.state.fl.us/Oculus/servlet/login?action=login

URL Instructions: Go to URL, Choose catalog of Storage Tanks, choose Search by Property, under Property, look for Facility-Site ID, enter Facility Id and

Search.

Facility ID: 8840516 COUNTY: 6

Facility Status: OPEN Facility Type: C

Type Description: Fuel user/Non-retail

DEP CO: P

Score: Not Reported

Score Effective Date: Not Reported Score When Ranked: Not Reported

Operator: Not Reported Phone: Not Reported

Name Changed: Not Reported Address Changed: Not Reported

Section: Not Reported Township: Not Reported Range: Not Reported

Primary Related Party ID: Not Reported Primary RP Role: Not Reported

RP Begin Date: Not Reported
RP Name: Not Reported
RP Address1: Not Reported
RP Address2: Not Reported
RP City: Not Reported
RP State: Not Reported
More Details Link



| DATABASE | STATUS | DISTANCE | ELEVATION | MAP ID |
|------------------|---------------------|--------------|---------------|----------------|
| County-Others-FL | Listed | 0.07 miles N | 5 ft | 445 |
| | SITE NAME | | | ID |
| SPA | SPARKLE CORPORATION | | | LW-0000072-MDD |
| ADDRESS | | | CITY | ZIP |
| 3146 CURCI RD | | | PEMBROKE PARK | 0 |
| DETAILS | | | | |

County: Miami-Dade

URL Instruction: Go to URL click accept, click library search, click permitted facilities, filter work type group, search by ID

Agency ID: LW-0000072

Facility Type: Liquid Waste Transporters

Permitted?: YES File Number: 0 Permit Status Code: 7

Permit Status: Facility no longer needs a permit or facility closed

Agency Provided Latitude: Not Reported Agency Provided Longitude: Not Reported

| DATABASE | STATUS | DISTANCE | ELEVATION | MAP ID |
|--------------------------|--------|---------------------|--------------|--------|
| HWM-FL | Listed | 0.07 miles N | 5 ft | 445 |
| SITE NAME | | | MAPS | ID |
| Sparkle Parts Inc | | <u>1</u> , <u>3</u> | FLD107693020 | |
| ADDRESS | | CITY | ZIP | |
| 3146 John P Curcie Dr #1 | | Pembroke Park | 33394 | |



Status URL: Not Reported

Oculus URL: http://depedms.dep.state.fl.us/Oculus/servlet/login?action=login

Search URL Instructions: Go to URL, choose Catalog of Hazardous Waste, choose search by property, under property, look for Facility-Site ID, enter EPA

ID and search.

EPA ID: FLD107693020 Location ID: 133572 Site ID: 51032 Handler: CLO

District Office Code: SED
District Office: Southeast District

County: 6

Contact: Not Reported Phone: Not Reported OOIC: HANDL

Relation Feature: ENTRA Facility Inspection Type: -Last Inspection Date: 12/11/1991

Status: REVIEWED Datum: WGS84

Collection Method: DGPS
Collection Name: HYDE_J
Collection Date: 12/30/2003
Collection Affiliate: DEP
Collection Program: HW
Coordinate Accuracy: 3
Map Source: 1999 doqs
Map Scale: 2414

Verification Method: DPHO More Details Link

| DATABASE | STATUS | DISTANCE | ELEVATION | MAP ID |
|-----------------------------|--------|---------------------|--------------|--------|
| HWM-FL | Listed | 0.07 miles N | 5 ft | 445 |
| SITE NAME | | | MAPS | ID |
| Laviano's Marine Service | | <u>1</u> , <u>3</u> | FLD982147399 | |
| ADDRESS | | CITY | ZIP | |
| 3146 John P Curcie Dr Bay 2 | | Pembroke Park | 33009 | |



Status URL: Not Reported

Oculus URL: http://depedms.dep.state.fl.us/Oculus/servlet/login?action=login

Search URL Instructions: Go to URL, choose Catalog of Hazardous Waste, choose search by property, under property, look for Facility-Site ID, enter EPA

ID and search.

EPA ID: FLD982147399 Location ID: 134276 Site ID: 55399 Handler: CES

District Office Code: SED District Office: Southeast District

County: 6

Contact: David Mackay Phone: Not Reported OOIC: HANDL

Relation Feature: EXACT Facility Inspection Type: -Last Inspection Date: 4/12/2005

Status: REVIEWED Datum: WGS84

Collection Method: DGPS
Collection Name: HYDE_J
Collection Date: 12/30/2003
Collection Affiliate: DEP
Collection Program: HW
Coordinate Accuracy: 3
Map Source: 1999 doqs
Map Scale: 2414

Verification Method: DPHO More Details Link

| DATABASE | STATUS | DISTANCE | ELEVATION | MAP ID |
|-----------------------------|--------|---------------|-------------|--------------|
| RCRA-CESQG-US | Listed | 0.07 miles N | 5 ft | 445 |
| SITE NAME | | | MAPS | ID |
| LAVIANO'S MARINE SERVICE | | | <u>1, 3</u> | FLD982147399 |
| ADDRESS | | CITY | ZIP | |
| 3146 JOHN P CURCIE DR BAY 2 | | PEMBROKE PARK | 330090000 | |



Additional details may be found online using the following link:

http://oaspub.epa.gov/enviro/fii_query_dtl.disp_program_facility?pgm_sys_id_in=FLD982147399&pgm_sys_acrnm_in=RCRAINFO

Source Type: Implementer Generator Status Universe: CEG

Generator Status: Conditionally Exempt Small Quantity Generator NAICS1: SUPPORT ACTIVITIES FOR ANIMAL PRODUCTION

NAICS2: PLUMBING, HEATING, AND AIR-CONDITIONING CONTRACTORS

Active Site Indicator: H---Owner Name: DAVID MACKAY

Operator Name: LAVIANO'S MARINE SERVICE

In Handler Universes: Y

In a Universe: Y

Short Term Generator: N Importer Activity: N Mixed Waste Generator: N Transporter Activity: N Transfer Facility: N Recycler Activity: N Onsite Burner Exemption: N Furnace Exemption: N

Underground Injection Activity: N Receives Waste From Off-site: N

Universal Waste: N

Universal Waste Destination Facility: N Used Oil Universe: NNNNNNN

Federal Universal Waste: N

Active Site Federally Regulated TSDF: -----

| DATABASE | STATUS | DISTANCE | ELEVATION | MAP ID |
|--------------------------|--------|---------------------|--------------|--------|
| RCRA-NON-US | Listed | 0.07 miles N | 5 ft | 445 |
| SITE NAME | | | MAPS | ID |
| SPARKLE PARTS INC | | <u>1</u> , <u>3</u> | FLD107693020 | |
| ADDRESS | | CITY | ZIP | |
| 3146 JOHN P CURCIE DR #1 | | PEMBROKE PARK | 33394 | |



Additional details may be found online using the following link:

http://oaspub.epa.gov/enviro/fii_query_dtl.disp_program_facility?pgm_sys_id_in=FLD107693020&pgm_sys_acrnm_in=RCRAINFO

Source Type: Notification Generator Status Universe: N Generator Status: Non-Generator

NAICS1: ALL OTHER MISCELLANEOUS WASTE MANAGEMENT SERVICES

Active Site Indicator: -----

Owner Name: GEORGE ATKINS
Operator Name: GEORGE ATKINS

In Handler Universes: N
In a Universe: N

Short Term Generator: N
Importer Activity: N
Mixed Waste Generator: N
Transporter Activity: N
Transfer Facility: N
Recycler Activity: N
Onsite Burner Exemption: N
Furnace Exemption: N

Underground Injection Activity: N Receives Waste From Off-site: N

Universal Waste: N

Universal Waste Destination Facility: N Used Oil Universe: NNNNNNN

Federal Universal Waste: N

Active Site Federally Regulated TSDF: -----

Active Site Converter TSDF: -----

| DATABASE | STATUS | DISTANCE | ELEVATION | MAP ID |
|------------------|---|---------------|---------------------|-----------|
| County-Others-FL | Listed | 0.07 miles NW | 6 ft | 446 |
| | SITE NAME | | | ID |
| Coca-Cola R | Coca-Cola Refreshments USA, Inc. Seneca | | <u>1</u> , <u>3</u> | 16243-BRO |
| ADDRESS | | CITY | ZIP | |
| 2700 SW 32ND AVE | | Pembroke Park | 33023 | |



County: Broward

Website: http://dpep.broward.org/Enviros/default.aspx?PossePresentation=FacilityNumberSearch Go to this website and search using the facility number

for more site information.

Responsible Agency: Pollution Prevention, Remediation and Air Quality Division of Broward County

Type: Hazardous Material Sites

URL: http://dpep.broward.org/Enviros/default.aspx?PossePresentation=FacilitiesAdvancedSearch URL Instructions: Go to URL, enter Facility Number under EPD Site Number and Click Search.

Facility Number: 16243

Alternate Location: Not Reported

| DATABASE | STATUS | DISTANCE | ELEVATION | MAP ID |
|---|-----------|--------------|---------------------|-----------|
| County-Others-FL | Listed | 0.07 miles W | 8 ft | 447 |
| | SITE NAME | | | ID |
| Environmental Products of Florida Corporation | | | <u>1</u> , <u>3</u> | 11313-BRO |
| ADDRESS | | | CITY | ZIP |
| 1911 SW 31ST AVE | | | Pembroke Park | 33009 |

DETAILS

County: Broward

Website: http://dpep.broward.org/Enviros/default.aspx?PossePresentation=FacilityNumberSearch Go to this website and search using the facility number for more site information.

Responsible Agency: Pollution Prevention, Remediation and Air Quality Division of Broward County

Type: Hazardous Material Sites

URL: http://dpep.broward.org/Enviros/default.aspx?PossePresentation=FacilitiesAdvancedSearch URL Instructions: Go to URL, enter Facility Number under EPD Site Number and Click Search.

Facility Number: 11313

Alternate Location: Not Reported

| DATABASE | STATUS | DISTANCE | ELEVATION | MAP ID |
|-----------------------------------|--------|--------------|--------------|--------|
| HWM-FL | Listed | 0.07 miles W | 8 ft | 447 |
| SITE NAME | | MAPS | ID | |
| Environmental Products of Florida | | <u>1, 3</u> | FLD984217679 | |
| ADDRESS | | CITY | ZIP | |
| 1911 SW 31st Ave Bay 2 | | Hallandale | 33009 | |



Status URL: https://fldeploc.dep.state.fl.us/www_rcra/reports/genhistory.asp?epaid=FLD984217679&name=Environmental%20Products %20of%20Florida Oculus URL: http://depedms.dep.state.fl.us/Oculus/servlet/login?action=login

Search URL Instructions: Go to URL, choose Catalog of Hazardous Waste, choose search by property, under property, look for Facility-Site ID, enter EPA ID and search.

EPA ID: FLD984217679 Location ID: 134299 Site ID: 44271 Handler: CES

District Office Code: SED
District Office: Southeast District

County: 6

Contact: Non Notifier Phone: Not Reported OOIC: HANDL

Relation Feature: ENTRA

Facility Inspection Type: CESQG-CEI Last Inspection Date: 6/22/2010

Status: REVIEWED Datum: WGS84

Collection Method: DGPS
Collection Name: HYDE_J
Collection Date: 12/30/2003
Collection Affiliate: DEP
Collection Program: HW
Coordinate Accuracy: 3
Map Source: 1999 doqs
Map Scale: 2414

Verification Method: DPHO More Details Link

| DATABASE | STATUS | DISTANCE | ELEVATION | MAP ID |
|-----------------------------------|--------|--------------|---------------------|--------------|
| RCRA-CESQG-US | Listed | 0.07 miles W | 8 ft | 447 |
| SITE NAME | | | MAPS | ID |
| ENVIRONMENTAL PRODUCTS OF FLORIDA | | | <u>1</u> , <u>3</u> | FLD984217679 |
| ADDRESS | | | CITY | ZIP |
| 1911 SW 31ST AVE BAY 2 | | | HALLANDALE | 330092025 |



Additional details may be found online using the following link:

http://oaspub.epa.gov/enviro/fii_query_dtl.disp_program_facility?pgm_sys_id_in=FLD984217679&pgm_sys_acrnm_in=RCRAINFO

Source Type: Implementer Generator Status Universe: CEG

Generator Status: Conditionally Exempt Small Quantity Generator

NAICS1: COMMERCIAL AND INDUSTRIAL MACHINERY AND EQUIPMENT (EXCEPT AUTOMOTIVE AND ELECTRONIC) REPAIR AND

MAINTENANCE

Active Site Indicator: H----Owner Name: NON NOTIFIER In Handler Universes: Y In a Universe: Y

Short Term Generator: N Importer Activity: N

Importer Activity: N
Mixed Waste Generator: N
Transporter Activity: N
Transfer Facility: N
Recycler Activity: N
Onsite Burner Exemption: N
Furnace Exemption: N

Underground Injection Activity: N Receives Waste From Off-site: N

Universal Waste: N

Universal Waste Destination Facility: N Used Oil Universe: NNNNNNN

Federal Universal Waste: N

Active Site Federally Regulated TSDF: -----

Active Site Converter TSDF: ----Active Site State Regulated TSDF: ------

| DATABASE | STATUS | DISTANCE | ELEVATION | MAP ID |
|--------------------|--------|--------------|---------------------|---------|
| Lust-Closed-FL | Closed | 0.07 miles N | 8 ft | 448 |
| SITE NAME | | | MAPS | ID |
| SEARS ROEBUCK & CO | | | <u>1</u> , <u>3</u> | 8502600 |
| ADDRESS | | | CITY | ZIP |
| 300 HOLLYWOOD MALL | | HOLLYWOOD | 33021 | |



Discharge Information

Oculus URL: http://depedms.dep.state.fl.us/Oculus/servlet/login?action=login

URL Instructions: Go to URL, Choose catalog of Storage Tanks, choose Search by Property, under Property, look for Facility-Site ID, enter Facility Id and

Facility ID: 8502600 District: SED County Code: 6

County Name: BROWARD Facility Status: CLOSED

Facility Type: A

Facility Type Description: Retail Station Discharge Combined With: Not Reported

Discharge Date: 4/23/1991

Discharge Cleanup Status: SRCR - SRCR COMPLETE

Discharge Cleanup Status Date: 4/29/2002 Cleanup Work Status: COMPLETED Cleanup Required: R - CLEANUP REQUIRED

Information Source: A - ABANDONED TANK RESTORATION

Other Source: Not Reported Eligibility Indicator: E - ELIGIBLE Site Mgr: SINGLETON_D Site Mgr End Date: 4/29/2002

Tank Office: PCLP6 - BROWARD CNTY ENVIRONMENTAL PROTECTION DEPT

Rank: Not Reported

SCORE: 60

Score Effective Date: 11/4/1997

Discharge Combined With: 4/23/1991

| DATABASE | STATUS | DISTANCE | ELEVATION | MAP ID |
|--------------------|--------|---------------------|--------------|--------|
| RCRA-CESQG-US | Listed | 0.07 miles N | 8 ft | 448 |
| SITE NAME | | | MAPS | ID |
| SEARS ROEBUCK & CO | | <u>1</u> , <u>3</u> | FLTMP8901799 | |
| ADDRESS | | CITY | ZIP | |
| 300 HOLLYWOOD MALL | | HOLLYWOOD | 330216904 | |



Additional details may be found online using the following link:

http://oaspub.epa.gov/enviro/fii_query_dtl.disp_program_facility?pgm_sys_id_in=FLTMP8901799&pgm_sys_acrnm_in=RCRAINFO

Source Type: Emergency Generator Status Universe: CEG

Generator Status: Conditionally Exempt Small Quantity Generator

Active Site Indicator: H----In Handler Universes: Y In a Universe: Y Short Term Generator: Y

Short Term Generator: Y Importer Activity: N Mixed Waste Generator: N Transporter Activity: N Transfer Facility: N Recycler Activity: N Onsite Burner Exemption: N

Underground Injection Activity: N Receives Waste From Off-site: N

Universal Waste: N

Furnace Exemption: N

Universal Waste Destination Facility: N Used Oil Universe: NNNNNNN

Federal Universal Waste: N

Active Site Federally Regulated TSDF: -----

Active Site Converter TSDF: ----Active Site State Regulated TSDF: ------

Federal Indicator: ---

Hazardous Secondary Material Indicator: N

| DATABASE | STATUS | DISTANCE | ELEVATION | MAP ID |
|--------------------|-----------|---------------------|--------------|--------|
| RCRA-CESQG-US | Listed | 0.07 miles N | 8 ft | 448 |
| | SITE NAME | | MAPS | ID |
| SEARS UNIT 1255 | | <u>1</u> , <u>3</u> | FLTMP9203859 | |
| ADDRESS | | CITY | ZIP | |
| 300 HOLLYWOOD MALL | | HOLLYWOOD | 330216904 | |



Additional details may be found online using the following link:

http://oaspub.epa.gov/enviro/fii_query_dtl.disp_program_facility?pgm_sys_id_in=FLTMP9203859&pgm_sys_acrnm_in=RCRAINFO

Source Type: Emergency Generator Status Universe: CEG

Generator Status: Conditionally Exempt Small Quantity Generator

Active Site Indicator: H----In Handler Universes: Y In a Universe: Y Short Term Generator: Y

Short Term Generator: Y Importer Activity: N Mixed Waste Generator: N Transporter Activity: N Transfer Facility: N Recycler Activity: N Onsite Burner Exemption: N

Underground Injection Activity: N Receives Waste From Off-site: N

Universal Waste: N

Furnace Exemption: N

Universal Waste Destination Facility: N Used Oil Universe: NNNNNNN

Federal Universal Waste: N

Active Site Federally Regulated TSDF: -----

Active Site Converter TSDF: ----Active Site State Regulated TSDF: ------

Federal Indicator: ---

Hazardous Secondary Material Indicator: N

| DATABASE | STATUS | DISTANCE | ELEVATION | MAP ID |
|--------------------|--------|--------------|---------------------|--------------|
| RCRA-CESQG-US | Listed | 0.07 miles N | 8 ft | 448 |
| SITE NAME | | | MAPS | ID |
| TARGET STORE #877A | | | <u>1</u> , <u>3</u> | FLT000065714 |
| ADDRESS | | | CITY | ZIP |
| 300 HOLLYWOOD MALL | | | HOLLYWOOD | 330216904 |



Additional details may be found online using the following link:

http://oaspub.epa.gov/enviro/fii_query_dtl.disp_program_facility?pgm_sys_id_in=FLT000065714&pgm_sys_acrnm_in=RCRAINFO

Source Type: Emergency Generator Status Universe: CEG

Generator Status: Conditionally Exempt Small Quantity Generator

Active Site Indicator: H----In Handler Universes: Y In a Universe: Y Short Term Generator: Y

Importer Activity: N Mixed Waste Generator: N Transporter Activity: N Transfer Facility: N Recycler Activity: N Onsite Burner Exemption: N

Furnace Exemption: N Underground Injection Activity: N

Receives Waste From Off-site: N

Universal Waste: N

Universal Waste Destination Facility: N Used Oil Universe: NNNNNNN

Federal Universal Waste: N

Active Site Federally Regulated TSDF: -----

Active Site Converter TSDF: -----Active Site State Regulated TSDF: ------

Federal Indicator: ---

Hazardous Secondary Material Indicator: N

| DATABASE | STATUS | DISTANCE | ELEVATION | MAP ID |
|--------------------|-----------|---------------------|-----------|--------|
| UST-FL | Listed | 0.07 miles N | 8 ft | 448 |
| | SITE NAME | | MAPS | ID |
| SEARS ROEBUCK & CO | | <u>1</u> , <u>3</u> | 8502600 | |
| ADDRESS | | CITY | ZIP | |
| 300 HOLLYWOOD MALL | | HOLLYWOOD | 33021 | |



Facility and Tank

Oculus URL: http://depedms.dep.state.fl.us/Oculus/servlet/login?action=login

URL Instructions: Go to URL, Choose catalog of Storage Tanks, choose Search by Property, under Property, look for Facility-Site ID, enter Facility Id and

Search.

Facility ID: 8502600 COUNTY: 6

Facility Status: CLOSED

Facility Type: A

Type Description: Retail Station

DEP CO: P Score: 60

Score Effective Date: 11/4/1997 Score When Ranked: Not Reported

Operator: H.A. GELLMAN Phone: (305)987-6211 Name Changed: 5/26/2005 Address Changed: Not Reported

Section: Not Reported Township: Not Reported Range: Not Reported

Primary Related Party ID: 19440 Primary RP Role: ACCOUNT OWNER

RP Begin Date: 1/14/1992

RP Name: SEARS ROEBUCK & CO RP Address1: 7500 NW 25TH ST RP Address2: Not Reported

RP City: MIAMI RP State: FL

| DATABASE | STATUS | DISTANCE | ELEVATION | MAP ID |
|-----------------------|--------|--------------|---------------------|-----------|
| County-Others-FL | Listed | 0.08 miles N | 5 ft | 449 |
| SITE NAME | | | MAPS | ID |
| SeaKing, Inc. | | | <u>1</u> , <u>3</u> | 07464-BRO |
| ADDRESS | | | CITY | ZIP |
| 3126 JOHN P CURCIE DR | | | Pembroke Park | 33009 |



County: Broward

Website: http://dpep.broward.org/Enviros/default.aspx?PossePresentation=FacilityNumberSearch Go to this website and search using the facility number

for more site information.

Responsible Agency: Pollution Prevention, Remediation and Air Quality Division of Broward County

Type: Hazardous Material Sites

URL: http://dpep.broward.org/Enviros/default.aspx?PossePresentation=FacilitiesAdvancedSearch URL Instructions: Go to URL, enter Facility Number under EPD Site Number and Click Search.

Facility Number: 07464

Alternate Location: Not Reported

| DATABASE | STATUS | DISTANCE | ELEVATION | MAP ID |
|-------------------------|--------|--------------|---------------------|-------------|
| CF-FL | Listed | 0.08 miles S | 6 ft | 450 |
| SITE NAME | | | MAPS | ID |
| PETROLEUM PRODUCTS CORP | | | <u>1</u> , <u>3</u> | 00000000023 |
| ADDRESS | | | CITY | ZIP |
| 3130 SW 19TH ST | | | PEMBROKE PARK | |

DETAILS

Program Site ID: 000000000023

Name: PETROLEUM PRODUCTS CORP Program Area: Superfund (NPL Enforcement)

Office / District: SED County: Broward Offsite Contamination: Y

Project Manager: HELTON, KELSEY Priority Score: Not Reported Remediation Status: Active

Date Known Off-Site: Not Reported

Datum: UNKNOWN Collection Method: CALC

Program Eligible? (Y/N): Not Reported Program Ineligible? (Y/N): Not Reported

Agency Provided Longitude: -80.1695718333333 Agency Provided Latitude: 25.9932337777778



| DATABASE | STATUS | DISTANCE | ELEVATION | MAP ID |
|-------------------------|--------|---------------------|---------------|--------|
| CF-FL | Listed | 0.08 miles S | 6 ft | 450 |
| SITE NAME | | | MAPS | ID |
| PETROLEUM PRODUCTS CORP | | <u>1</u> , <u>3</u> | 8732818 | |
| ADDRESS | | CITY | ZIP | |
| 3130 SW 19TH ST | | | PEMBROKE PARK | 33009 |
| DETAILS | | | | |

Program Site ID: 8732818

Name: PETROLEUM PRODUCTS CORP

Program Area: Petroleum Office / District: PCTM2 County: BROWARD Offsite Contamination: Y Project Manager: RAY_JA Priority Score: 59

Remediation Status: ACTIVE
Date Known Off-Site: Not Reported

Datum: HARN

Collection Method: DPHO Program Eligible? (Y/N): Y

Program Ineligible? (Y/N): Not Reported Agency Provided Longitude: -80.16924775 Agency Provided Latitude: 25.9926476388889

| DATABASE | STATUS | DISTANCE | ELEVATION | MAP ID |
|------------------|-------------------------|--------------|---------------------|-----------|
| County-Others-FL | Listed | 0.08 miles S | 6 ft | 450 |
| SITE NAME | | | MAPS | ID |
| PETRO | PETROLEUM PRODUCTS CORP | | <u>1</u> , <u>3</u> | 1080B-BRO |
| ADDRESS | | CITY | ZIP | |
| 3130 SW 19TH ST | | | Pembroke Park | 33009 |



County: Broward

Responsible Agency: Pollution Prevention Remediation and Air Quality Division of Broward County

Report Type: Semi-Annual Inventory Report on Contaminated Locations

Site Number: 1080B Site Number Big: OT-1080B

Job ID: 16120761

DEP Facility Number: Not Reported

Program Type: USEPA Facility Type: Non-retail Pollutant: Used Oil Lead Agency: EPA

Active: Y

X-Coordinate: 928638.577195343 Y-Coordinate: 604304.178579813

Agency Provided Longitude: -80.1704930858 Agency Provided Latitude: -80.1704930858

| DATABASE | STATUS | DISTANCE | ELEVATION | MAP ID |
|-------------------------|--------|---------------|---------------------|-----------|
| County-Others-FL | Listed | 0.08 miles S | 6 ft | 450 |
| SITE NAME | | | MAPS | ID |
| PETROLEUM PRODUCTS CORP | | | <u>1</u> , <u>3</u> | 1080A-BRO |
| ADDRESS | | CITY | ZIP | |
| 3130 SW 19TH ST | | Pembroke Park | 33009 | |



County: Broward

Responsible Agency: Pollution Prevention Remediation and Air Quality Division of Broward County

Report Type: Semi-Annual Inventory Report on Contaminated Locations

Site Number: 1080A Site Number Big: SF-1080A

Job ID: 16120749

DEP Facility Number: 68732818

Program Type: FDEP Facility Type: Other Pollutant: Petroleum Lead Agency: DEP

Active: Y

X-Coordinate: 928638.577195343 Y-Coordinate: 604304.178579813

Agency Provided Longitude: -80.1704930858 Agency Provided Latitude: -80.1704930858

| DATABASE | STATUS | DISTANCE | ELEVATION | MAP ID |
|---------------------------|--------|--------------|---------------------|--------------|
| HWM-FL | Listed | 0.08 miles S | 6 ft | 450 |
| SITE NAME | | | MAPS | ID |
| Glori Alan Industries Inc | | | <u>1</u> , <u>3</u> | FLD004124236 |
| ADDRESS | | | CITY | ZIP |
| 3130 SW 19th St | | | Hallandale Beach | 33009 |



Status URL: Not Reported

Oculus URL: http://depedms.dep.state.fl.us/Oculus/servlet/login?action=login

Search URL Instructions: Go to URL, choose Catalog of Hazardous Waste, choose search by property, under property, look for Facility-Site ID, enter EPA

ID and search.

EPA ID: FLD004124236 Location ID: 134968 Site ID: 57414 Handler: CLO

District Office Code: SED District Office: Southeast District

County: 6

Contact: Not Reported Phone: Not Reported OOIC: HANDL

Relation Feature: APPRX Facility Inspection Type: CLO-SV Last Inspection Date: 10/22/2010

Status: REVIEWED Datum: NAD83

Collection Method: DPHO
Collection Name: KANTOR_KE
Collection Date: 7/8/2005
Collection Affiliate: DEP
Collection Program: HW
Coordinate Accuracy: 4
Map Source: Not Reported

Map Scale: 0

Verification Method: DPHO More Details Link

| DATABASE | STATUS | DISTANCE | ELEVATION | MAP ID |
|-------------------------|--------|------------------|---------------------|--------------|
| HWM-FL | Listed | 0.08 miles S | 6 ft | 450 |
| SITE NAME | | | MAPS | ID |
| Pembroke Park Warehouse | | | <u>1</u> , <u>3</u> | FLD984188177 |
| ADDRESS | | CITY | ZIP | |
| 3130 SW 19th St | | Hallandale Beach | 33009 | |



Status URL: Not Reported

Oculus URL: http://depedms.dep.state.fl.us/Oculus/servlet/login?action=login

Search URL Instructions: Go to URL, choose Catalog of Hazardous Waste, choose search by property, under property, look for Facility-Site ID, enter EPA

ID and search.

EPA ID: FLD984188177 Location ID: 133077 Site ID: 48824 Handler: CLO

District Office Code: SED
District Office: Southeast District

County: 6

Contact: Not Reported Phone: Not Reported OOIC: HANDL

Relation Feature: CENTR Facility Inspection Type: CLO-SV Last Inspection Date: 10/22/2010

Status: REVIEWED Datum: WGS84

Collection Method: DGPS
Collection Name: HYDE_J
Collection Date: 12/30/2003
Collection Affiliate: DEP
Collection Program: HW
Coordinate Accuracy: 3
Map Source: 1999 doqs
Map Scale: 2414

Verification Method: DPHO More Details Link

| DATABASE | STATUS | DISTANCE | ELEVATION | MAP ID |
|-------------------------|--------|--------------|---------------------|-------------|
| HWS-FL | Listed | 0.08 miles S | 6 ft | 450 |
| SITE NAME | | | MAPS | ID |
| Petroleum Products Corp | | | <u>1</u> , <u>3</u> | 00000000023 |
| ADDRESS | | | CITY | ZIP |
| 3130 SW 19th St | | | Hallandale Beach | |



URL: http://depedms.dep.state.fl.us/Oculus/servlet/login

URL Instructions: Go to URL, Log in as Public. In Catalog select Hazardous Waste and then enter ID, use Site ID but remove 3 leading zeros, should only be 9 digits all together.

Document URL: http://webapps.dep.state.fl.us/DepNexus/public/electronic-documents/ERIC_3796/gis-facility!search

Site ID: 0000000000023 ERIC ID: ERIC_3796 County: BROWARD District: SED Program: Superfund

Status: ACTIVE Manager: Kelsey Helton Horizontal Datum: ADDM

Object ID: 15

Agency Provided Longitude: -80.1695745128 Agency Provided Latitude: 25.9932385199

| DATABASE | STATUS | DISTANCE | ELEVATION | MAP ID |
|---------------------------|--------|--------------|------------------|--------------|
| RCRA-NON-US | Listed | 0.08 miles S | 6 ft | 450 |
| SITE NAME | | | MAPS | ID |
| GLORI ALAN INDUSTRIES INC | | | <u>1, 3</u> | FLD004124236 |
| ADDRESS | | | CITY | ZIP |
| 3130 SW 19TH ST | | | HALLANDALE BEACH | 33009 |



Additional details may be found online using the following link:

http://oaspub.epa.gov/enviro/fii_query_dtl.disp_program_facility?pgm_sys_id_in=FLD004124236&pgm_sys_acrnm_in=RCRAINFO

Source Type: Implementer Generator Status Universe: N Generator Status: Non-Generator

Active Site Indicator: -----Owner Name: J BLAIR In Handler Universes: N In a Universe: N

Short Term Generator: N Importer Activity: N Mixed Waste Generator: N Transporter Activity: N Transfer Facility: N Recycler Activity: N Onsite Burner Exemption: N

Onsite Burner Exemption: N Furnace Exemption: N Underground Injection Activity: N

Underground Injection Activity: N Receives Waste From Off-site: N

Universal Waste: N

Universal Waste Destination Facility: N Used Oil Universe: NNNNNNN

Federal Universe: NNNNNNN
Federal Universal Waste: N

Active Site Federally Regulated TSDF: -----Active Site Converter TSDF: -----Active Site State Regulated TSDF: ------

Federal Indicator: --More Details Link

| DATABASE | STATUS | DISTANCE | ELEVATION | MAP ID |
|-------------------------|--------|--------------|---------------------|--------------|
| RCRA-NON-US | Listed | 0.08 miles S | 6 ft | 450 |
| SITE NAME | | | MAPS | ID |
| PEMBROKE PARK WAREHOUSE | | | <u>1</u> , <u>3</u> | FLD984188177 |
| ADDRESS | | | CITY | ZIP |
| 3130 SW 19TH ST | | | HALLANDALE BEACH | 33009 |



Additional details may be found online using the following link:

http://oaspub.epa.gov/enviro/fii_query_dtl.disp_program_facility?pgm_sys_id_in=FLD984188177&pgm_sys_acrnm_in=RCRAINFO

Source Type: Implementer Generator Status Universe: N Generator Status: Non-Generator Active Site Indicator: -----

Owner Name: NON NOTIFIED In Handler Universes: N

In a Universe: N

Short Term Generator: N Importer Activity: N Mixed Waste Generator: N Transporter Activity: N Transfer Facility: N Recycler Activity: N Onsite Burner Exemption: N

Furnace Exemption: N
Underground Injection Activity: N

Receives Waste From Off-site: N

Universal Waste: N

Universal Waste Destination Facility: N

Used Oil Universe: NNNNNNN Federal Universal Waste: N

Active Site Converter TSDE:

Active Site Converter TSDF: ----Active Site State Regulated TSDF: ------

Federal Indicator: --More Details Link

| DATABASE | STATUS | DISTANCE | ELEVATION | MAP ID |
|-----------------------------|--------|--------------|---------------------|-----------|
| County-Others-FL | Listed | 0.08 miles W | 6 ft | 451 |
| SITE NAME | | | MAPS | ID |
| Mark's Auto Body Shop, Inc. | | | <u>1</u> , <u>3</u> | 06553-BRO |
| ADDRESS | | | CITY | ZIP |
| 2009 SW 31ST AVE | | | Pembroke Park | 33009 |



County: Broward

Website: http://dpep.broward.org/Enviros/default.aspx?PossePresentation=FacilityNumberSearch Go to this website and search using the facility number for more site information.

Responsible Agency: Pollution Prevention, Remediation and Air Quality Division of Broward County

Type: Hazardous Material Sites

URL: http://dpep.broward.org/Enviros/default.aspx?PossePresentation=FacilitiesAdvancedSearch URL Instructions: Go to URL, enter Facility Number under EPD Site Number and Click Search.

Facility Number: 06553

Alternate Location: Not Reported

| DATABASE | STATUS | DISTANCE | ELEVATION | MAP ID |
|------------------------|--------|--------------|---------------------|--------------|
| HWM-FL | Listed | 0.08 miles W | 6 ft | 452 |
| SITE NAME | | | MAPS | ID |
| Tycoon (FDOT Nor) Corp | | | <u>1</u> , <u>3</u> | FLD981930316 |
| ADDRESS | | | CITY | ZIP |
| 2021 SW 31st Ave | | | Hallandale | 33009 |



Status URL: Not Reported

Oculus URL: http://depedms.dep.state.fl.us/Oculus/servlet/login?action=login

Search URL Instructions: Go to URL, choose Catalog of Hazardous Waste, choose search by property, under property, look for Facility-Site ID, enter EPA

ID and search.

EPA ID: FLD981930316 Location ID: 133961 Site ID: 57631 Handler: CLO

District Office Code: SED
District Office: Southeast District

County: 6

Contact: Not Reported Phone: Not Reported OOIC: HANDL

Relation Feature: VICIN

Facility Inspection Type: CLO-SV Last Inspection Date: 10/22/2010

Status: NOT REVIEWED

Datum: NAD83

Collection Method: ADDM
Collection Name: INITIAL LOAD
Collection Date: 10/18/1996
Collection Affiliate: DEP
Collection Program: HW
Coordinate Accuracy: 4
Map Source: Not Reported

Map Scale: 0

Verification Method: Not Reported

| DATABASE | STATUS | DISTANCE | ELEVATION | MAP ID |
|------------------------------------|--------|--------------|---------------------|------------------|
| County-Others-FL | Listed | 0.08 miles W | 6 ft | 453 |
| SITE NAME | | | MAPS | ID |
| DESIGN REFRIGERATION & A/C COMPANY | | | <u>1</u> , <u>3</u> | APCF-0002837-MDD |
| ADDRESS | | | CITY | ZIP |
| 2027 SW 31 AVE | | | PEMBROKE PARK | 33009 |



County: Miami-Dade

URL Instruction: Go to URL click accept, click library search, click permitted facilities, filter work type group, search by ID

Agency ID: APCF-0002837-MDD

Facility ID: Not Reported FOLIO: Not Reported Permitted?: YES File Number: 0 Permit Status Code: 5 Permit Status: Permit Issued

Facility Type: Stratospheric Ozone Protection

Phone Number: Not Reported X-Coordinate: Not Reported Y-Coordinate: Not Reported

Agency Provided Longitude: Not Reported Agency Provided Latitude: Not Reported

| DATABASE | STATUS | DISTANCE | ELEVATION | MAP ID |
|--|--------|--------------|---------------------|---------|
| AST2-FL | Listed | 0.08 miles S | 4 ft | 454 |
| SITE NAME | | | MAPS | ID |
| CLEAR CHANNEL RADIO-TRNTY TWR LOCATION | | | <u>1</u> , <u>3</u> | 8840487 |
| ADDRESS | | | CITY | ZIP |
| 3300 PEMBROKE RD | | | PEMBROKE PARK | 33021 |



Facility Information

URL: http://www.dep.state.fl.us/waste/categories/tanks/pages/first_inst.htm URL Instructions: Go to URL, Open First Portal, and Search in Cover Page Report.

Facility ID: 8840487 County: BROWARD

Facility Type: Fuel user/Non-retail (C)

DEP Contractor Owned: PND

Facility Status: OPEN

Facility Determination: Double Wall (DW)

Total Number of Tanks: 1

Total Number of Single Walled Tanks: 0
Total Number of Double Walled Tanks: 1
Total Number of Aboveground Storage Tanks: 1
Number of AST Single Walled Tanks: 0
Number of AST Double Walled Tanks: 1
Total Number of Underground Storage Tanks: 0
Number of UST Single Walled Tanks: 0
Number of UST Double Walled Tanks: 0

Additional Tank Information Tank location: Aboveground

Alias: 2 Gallons: 1000

Content: Emerg Generator Diesel (G)

Install Date: 04/01/2011
Tank Status: In Service (U)
More Details Link

| DATABASE | STATUS | DISTANCE | ELEVATION | MAP ID |
|--|--------|--------------|---------------------|---------|
| AST-FL | Listed | 0.08 miles S | 4 ft | 454 |
| SITE NAME | | | MAPS | ID |
| CLEAR CHANNEL RADIO-TRNTY TWR LOCATION | | | <u>1</u> , <u>3</u> | 8840487 |
| ADDRESS | | | CITY | ZIP |
| 3300 PEMBROKE RD | | | PEMBROKE PARK | 33021 |



Facility and Tank

Oculus URL: http://depedms.dep.state.fl.us/Oculus/servlet/login?action=login

URL Instructions: Go to URL, Choose catalog of Storage Tanks, choose Search by Property, under Property, look for Facility-Site ID, enter Facility Id and

Search.

Facility ID: 8840487

County: 6

Facility Status: OPEN Facility Type: C

Type Description: Fuel user/Non-retail

DEP CO: P

Score: Not Reported

Score Effective Date: Not Reported Score When Ranked: Not Reported

Operator: Not Reported Phone: Not Reported

Name Changed: Not Reported Address Changed: Not Reported

Section: Not Reported Township: Not Reported Range: Not Reported

Primary Related Party ID: Not Reported Primary RP Role: Not Reported

RP Begin Date: Not Reported
RP Name: Not Reported
RP Address1: Not Reported
RP Address2: Not Reported
RP City: Not Reported
RP State: Not Reported
More Details Link

| DATABASE | STATUS | DISTANCE | ELEVATION | MAP ID |
|------------------|--|--------------|---------------|--------------|
| County-AST-FL | Listed | 0.08 miles S | 4 ft | 454 |
| | SITE NAME | | | ID |
| Clear Channe | Clear Channel Radio / Trinity Tower Location | | | 13818-01-BRO |
| ADDRESS | | | CITY | ZIP |
| 3300 PEMBROKE RD | | | Pembroke Park | 33021 |



County: Broward

Responsible Agency: Pollution Prevention, Remediation and Air Quality Divisions of Broward County Website: http://dpep.broward.org/Enviros/default.aspx?PossePresentation=FacilitiesAdvancedSearch Website Instructions: Go to URL, under EPD Site Number enter Facility Number and Search.

Facility Number: 13818 DEP ID: 68840487

Alternate Location: Not Reported Tank Number: 13818-01

Install Date: 4/28/2011 12:10:21 PM

Tank Size: 1000 Construction: C. Steel

Content: G. Diesel; Emergency Generator

Status: U. In-Service Location: Above ground

| DATABASE | STATUS | DISTANCE | ELEVATION | MAP ID |
|------------------|--|---------------|---------------------|-----------|
| County-Others-FL | Listed | 0.08 miles S | 4 ft | 454 |
| | SITE NAME | | | ID |
| Clear Chann | Clear Channel Radio / Trinity Tower Location | | <u>1</u> , <u>3</u> | 13818-BRO |
| | ADDRESS | | | ZIP |
| 3300 PEMBROKE RD | | Pembroke Park | 33021 | |

DETAILS

County: Broward

Website: http://dpep.broward.org/Enviros/default.aspx?PossePresentation=FacilityNumberSearch Go to this website and search using the facility number for more site information.

Responsible Agency: Pollution Prevention, Remediation and Air Quality Division of Broward County

Type: Hazardous Material Sites

URL: http://dpep.broward.org/Enviros/default.aspx?PossePresentation=FacilitiesAdvancedSearch URL Instructions: Go to URL, enter Facility Number under EPD Site Number and Click Search.

Facility Number: 13818



| DATABASE | STATUS | DISTANCE | ELEVATION | MAP ID | |
|------------------|-------------------------------------|--------------|---------------|-----------|--|
| County-Others-FL | Listed | 0.08 miles S | 4 ft | 454 | |
| | SITE NAME | | | ID | |
| Sprint Ne. | Sprint Nextel FL 1832-Pembroke Park | | | 04390-BRO | |
| | ADDRESS | | | ZIP | |
| 3300 PEMBROKE RD | | | Pembroke Park | 33023 | |
| | DETAILS | | | | |

County: Broward

Website: http://dpep.broward.org/Enviros/default.aspx?PossePresentation=FacilityNumberSearch Go to this website and search using the facility number for more site information.

Responsible Agency: Pollution Prevention, Remediation and Air Quality Division of Broward County

Type: Hazardous Material Sites

URL: http://dpep.broward.org/Enviros/default.aspx?PossePresentation=FacilitiesAdvancedSearch URL Instructions: Go to URL, enter Facility Number under EPD Site Number and Click Search.

Facility Number: 04390

| DATABASE | STATUS | DISTANCE | ELEVATION | MAP ID |
|--|--------|--------------|---------------------|---------|
| ENF-Tanks-FL | Listed | 0.08 miles S | 4 ft | 454 |
| SITE NAME | | | MAPS | ID |
| CLEAR CHANNEL RADIO-TRNTY TWR LOCATION | | | <u>1</u> , <u>3</u> | 8840487 |
| ADDRESS | | | CITY | ZIP |
| 3300 PEMBROKE RD | | | PEMBROKE PARK | 33021 |



Facility ID: 8840487 County Name: Broward Activity Office: TKBWNR DEP Contractor Owned: N Longitude: -80.170833333333 Latitude: 25.990277777778 Activity Name: Letter

Activity Opened Date: 7/13/2011 Activity Closed Date: 7/13/2011 Evaluation Result: Satisfied

Inspector Name: Koenig, Eduardo J.

Underground Storage Tank (UST): Not Reported Aboveground Storage Tank (AST): Not Reported

Mineral Acid Tank (MAT): Not Reported Project Description: Non-Compliance

Activity Name: Letter

Activity Opened Date: 7/13/2011 Activity Closed Date: 7/13/2011 Evaluation Result: Satisfied Inspector Name: Koenig, Eduardo J.

Underground Storage Tank (UST): Not Reported Aboveground Storage Tank (AST): Not Reported

Mineral Acid Tank (MAT): Not Reported Project Description: Non-Compliance

Activity Name: Letter

More Details Link

| DATABASE | STATUS | DISTANCE | ELEVATION | MAP ID |
|-----------------------------------|--------|---------------|---------------------|-----------|
| County-Others-FL | Listed | 0.08 miles SE | 9 ft | 455 |
| SITE NAME | | | MAPS | ID |
| City of Hallandale - Johnson Park | | | <u>1</u> , <u>3</u> | 00801-BRO |
| ADDRESS | | | CITY | ZIP |
| 745 NW 9TH ST | | | Hallandale Beach | 33009 |



County: Broward

Website: http://dpep.broward.org/Enviros/default.aspx?PossePresentation=FacilityNumberSearch Go to this website and search using the facility number

for more site information.

Responsible Agency: Pollution Prevention, Remediation and Air Quality Division of Broward County

Type: Hazardous Material Sites

URL: http://dpep.broward.org/Enviros/default.aspx?PossePresentation=FacilitiesAdvancedSearch URL Instructions: Go to URL, enter Facility Number under EPD Site Number and Click Search.

Facility Number: 00801

Alternate Location: Not Reported

| DATABASE | STATUS | DISTANCE | ELEVATION | MAP ID |
|---|-----------|--------------|---------------------|-----------|
| County-Others-FL | Listed | 0.08 miles N | 7 ft | 456 |
| | SITE NAME | | | ID |
| Interstate Batteries of Fort Lauderdale | | | <u>1</u> , <u>3</u> | 07450-BRO |
| ADDRESS | | | CITY | ZIP |
| 3136 JOHN P CURCIE DR | | | Pembroke Park | 33009 |

DETAILS

County: Broward

Website: http://dpep.broward.org/Enviros/default.aspx?PossePresentation=FacilityNumberSearch Go to this website and search using the facility number for more site information.

Responsible Agency: Pollution Prevention, Remediation and Air Quality Division of Broward County

Type: Hazardous Material Sites

URL: http://dpep.broward.org/Enviros/default.aspx?PossePresentation=FacilitiesAdvancedSearch URL Instructions: Go to URL, enter Facility Number under EPD Site Number and Click Search.

Facility Number: 07450

| DATABASE | STATUS | DISTANCE | ELEVATION | MAP ID |
|--------------------|--------|--------------|---------------------|---------|
| AST2-FL | Listed | 0.08 miles N | 6 ft | 457 |
| SITE NAME | | | MAPS | ID |
| AMERICAN AMBULANCE | | | <u>1</u> , <u>3</u> | 9812125 |
| ADDRESS | | | CITY | ZIP |
| 2570 S PARK RD | | | PEMBROKE PARK | 33009 |



Facility Information

URL: http://www.dep.state.fl.us/waste/categories/tanks/pages/first_inst.htm URL Instructions: Go to URL, Open First Portal, and Search in Cover Page Report.

Facility ID: 9812125 County: BROWARD

Facility Type: Fuel user/Non-retail (C)

DEP Contractor Owned: CTY

Facility Status: OPEN

Facility Determination: Double Wall (DW)

Total Number of Tanks: 1

Total Number of Single Walled Tanks: 0
Total Number of Double Walled Tanks: 1
Total Number of Aboveground Storage Tanks: 1
Number of AST Single Walled Tanks: 0
Number of AST Double Walled Tanks: 1
Total Number of Underground Storage Tanks: 0
Number of UST Single Walled Tanks: 0
Number of UST Double Walled Tanks: 0

Additional Tank Information Tank location: Aboveground

Alias: 1 Gallons: 10000

Content: Vehicular Diesel (D)
Install Date: 05/01/2010
Tank Status: In Service (U)
More Details Link

| DATABASE | STATUS | DISTANCE | ELEVATION | MAP ID |
|--------------------|--------|--------------|---------------------|---------|
| AST-FL | Listed | 0.08 miles N | 6 ft | 457 |
| SITE NAME | | | MAPS | ID |
| AMERICAN AMBULANCE | | | <u>1</u> , <u>3</u> | 9812125 |
| ADDRESS | | | CITY | ZIP |
| 2570 S PARK RD | | | PEMBROKE PARK | 33009 |



Facility and Tank

Oculus URL: http://depedms.dep.state.fl.us/Oculus/servlet/login?action=login

URL Instructions: Go to URL, Choose catalog of Storage Tanks, choose Search by Property, under Property, look for Facility-Site ID, enter Facility Id and

Search.

Facility ID: 9812125

County: 6

Facility Status: OPEN Facility Type: C

Type Description: Fuel user/Non-retail

DEP CO: C

Score: Not Reported

Score Effective Date: Not Reported Score When Ranked: Not Reported

Operator: Not Reported Phone: Not Reported

Name Changed: Not Reported Address Changed: Not Reported

Section: Not Reported Township: Not Reported Range: Not Reported

Primary Related Party ID: Not Reported Primary RP Role: Not Reported

RP Begin Date: Not Reported
RP Name: Not Reported
RP Address1: Not Reported
RP Address2: Not Reported
RP City: Not Reported
RP State: Not Reported
More Details Link

| DATABASE | STATUS | DISTANCE | ELEVATION | MAP ID |
|--------------------|--------|--------------|---------------------|--------------|
| County-AST-FL | Listed | 0.08 miles N | 6 ft | 457 |
| SITE NAME | | | MAPS | ID |
| American Ambulance | | | <u>1</u> , <u>3</u> | 13304-01-BRO |
| ADDRESS | | | CITY | ZIP |
| 2570 S PARK RD | | | Pembroke Park | 33009 |



County: Broward

Responsible Agency: Pollution Prevention, Remediation and Air Quality Divisions of Broward County Website: http://dpep.broward.org/Enviros/default.aspx?PossePresentation=FacilitiesAdvancedSearch Website Instructions: Go to URL, under EPD Site Number enter Facility Number and Search.

Facility Number: 13304 DEP ID: 69812125

Alternate Location: Not Reported Tank Number: 13304-01

Install Date: 6/4/2010 3:11:02 PM

Tank Size: 10000 Construction: C. Steel Content: D. Vehicular Diesel Status: U. In-Service Location: Above ground

| DATABASE | STATUS | DISTANCE | ELEVATION | MAP ID |
|------------------|--------------------|---------------|---------------------|-----------|
| County-Others-FL | Listed | 0.08 miles N | 6 ft | 457 |
| | SITE NAME | | | ID |
| А | American Ambulance | | <u>1</u> , <u>3</u> | 13304-BRO |
| ADDRESS | | CITY | ZIP | |
| 2570 S PARK RD | | Pembroke Park | 33009 | |

DETAILS

County: Broward

Website: http://dpep.broward.org/Enviros/default.aspx?PossePresentation=FacilityNumberSearch Go to this website and search using the facility number for more site information.

Responsible Agency: Pollution Prevention, Remediation and Air Quality Division of Broward County

Type: Hazardous Material Sites

URL: http://dpep.broward.org/Enviros/default.aspx?PossePresentation=FacilitiesAdvancedSearch URL Instructions: Go to URL, enter Facility Number under EPD Site Number and Click Search.

Facility Number: 13304



| DATABASE | STATUS | DISTANCE | ELEVATION | MAP ID |
|--------------------|--------|---------------------|---------------|--------|
| ENF-Tanks-FL | Listed | 0.08 miles N | 6 ft | 457 |
| SITE NAME | | | MAPS | ID |
| AMERICAN AMBULANCE | | <u>1</u> , <u>3</u> | 9812125 | |
| ADDRESS | | CITY | ZIP | |
| 2570 S PARK RD | | | PEMBROKE PARK | 33009 |
| DETAILS | | | | |

Facility ID: 9812125
County Name: Broward
Activity Office: TKBWNR
DEP Contractor Owned: N
Longitude: Not Reported
Latitude: Not Reported
Activity Name: Letter

Activity Opened Date: 10/8/2014 Activity Closed Date: 10/8/2014 Evaluation Result: Satisfied Inspector Name: Mangin, Tom

Underground Storage Tank (UST): Not Reported Aboveground Storage Tank (AST): Not Reported

Mineral Acid Tank (MAT): Not Reported Project Description: Non-Compliance

Activity Name: Letter

Activity Opened Date: 10/17/2016 Activity Closed Date: 10/17/2016 Evaluation Result: Satisfied Inspector Name: Mangin, Tom

Underground Storage Tank (UST): Not Reported Aboveground Storage Tank (AST): Not Reported

Mineral Acid Tank (MAT): Not Reported Project Description: Non-Compliance

Activity Name: Phone Conversation



| DATABASE | STATUS | DISTANCE | ELEVATION | MAP ID | |
|------------------|----------------------------|--------------|------------------|-----------|--|
| County-Others-FL | Listed | 0.09 miles S | 7 ft | 458 | |
| | SITE NAME | | | ID | |
| Atla | Atlantic Generator Service | | | 00695-BRO | |
| | ADDRESS | | CITY | ZIP | |
| 1971 S PARK RD | | | Hallandale Beach | 33009 | |
| | DETAILS | | | | |

County: Broward

Website: http://dpep.broward.org/Enviros/default.aspx?PossePresentation=FacilityNumberSearch Go to this website and search using the facility number for more site information.

Responsible Agency: Pollution Prevention, Remediation and Air Quality Division of Broward County

Type: Hazardous Material Sites

URL: http://dpep.broward.org/Enviros/default.aspx?PossePresentation=FacilitiesAdvancedSearch URL Instructions: Go to URL, enter Facility Number under EPD Site Number and Click Search.

Facility Number: 00695

| DATABASE | STATUS | DISTANCE | ELEVATION | MAP ID |
|--------------------------------|--------|--------------|-------------|--------------|
| HWM-FL | Listed | 0.09 miles S | 7 ft | 458 |
| SITE NAME | | | MAPS | ID |
| Atlantic Generator Service Inc | | | <u>1, 3</u> | FLD004133864 |
| ADDRESS | | | CITY | ZIP |
| 1971 S Park Rd | | | Hallandale | 33009 |



Status URL: Not Reported

Oculus URL: http://depedms.dep.state.fl.us/Oculus/servlet/login?action=login

Search URL Instructions: Go to URL, choose Catalog of Hazardous Waste, choose search by property, under property, look for Facility-Site ID, enter EPA

ID and search.

EPA ID: FLD004133864 Location ID: 134097 Site ID: 58635 Handler: CLO

District Office Code: SED
District Office: Southeast District

County: 6

Contact: Not Reported Phone: Not Reported OOIC: HANDL

Relation Feature: CENTR Facility Inspection Type: CLO-SV Last Inspection Date: 4/23/2010

Status: REVIEWED Datum: HARN

Collection Method: DPHO
Collection Name: HYDE_J
Collection Date: 12/30/2003
Collection Affiliate: DEP
Collection Program: HW
Coordinate Accuracy: 3
Map Source: 1999 doqs
Map Scale: 2414

Verification Method: DPHO More Details Link

| DATABASE | STATUS | DISTANCE | ELEVATION | MAP ID |
|--------------------------------|--------|--------------|---------------------|--------------|
| RCRA-NON-US | Listed | 0.09 miles S | 7 ft | 458 |
| SITE NAME | | | MAPS | ID |
| ATLANTIC GENERATOR SERVICE INC | | | <u>1</u> , <u>3</u> | FLD004133864 |
| ADDRESS | | | CITY | ZIP |
| 1971 S PARK RD | | | HALLANDALE | 33009 |



Additional details may be found online using the following link:

http://oaspub.epa.gov/enviro/fii_query_dtl.disp_program_facility?pgm_sys_id_in=FLD004133864&pgm_sys_acrnm_in=RCRAINFO

Source Type: Implementer Generator Status Universe: N Generator Status: Non-Generator

Active Site Indicator: ----Owner Name: DAN KOLT
In Handler Universes: N
In a Universe: N

Short Term Generator: N Importer Activity: N Mixed Waste Generator: N Transporter Activity: N Transfer Facility: N Recycler Activity: N

Onsite Burner Exemption: N
Furnace Exemption: N

Underground Injection Activity: N Receives Waste From Off-site: N

Universal Waste: N

Universal Waste Destination Facility: N

Used Oil Universe: NNNNNNN Federal Universal Waste: N

Active Site Federally Regulated TSDF: -----Active Site Converter TSDF: -----

Active Site State Regulated TSDF: ------Federal Indicator: ---

| DATABASE | STATUS | DISTANCE | ELEVATION | MAP ID |
|---|-----------|--------------|---------------------|-----------|
| County-Others-FL | Listed | 0.09 miles N | 9 ft | 459 |
| | SITE NAME | | | ID |
| City of Hollywood, David Park Tennis Center | | | <u>1</u> , <u>3</u> | 00684-BRO |
| ADDRESS | | | CITY | ZIP |
| 510 N 33RD CT | | | Hollywood | 33021 |



County: Broward

Website: http://dpep.broward.org/Enviros/default.aspx?PossePresentation=FacilityNumberSearch Go to this website and search using the facility number for more site information.

Responsible Agency: Pollution Prevention, Remediation and Air Quality Division of Broward County

Type: Hazardous Material Sites

URL: http://dpep.broward.org/Enviros/default.aspx?PossePresentation=FacilitiesAdvancedSearch URL Instructions: Go to URL, enter Facility Number under EPD Site Number and Click Search.

Facility Number: 00684

| DATABASE | STATUS | DISTANCE | ELEVATION | MAP ID |
|--------------------|-----------------------------|--------------|---------------------|--------|
| Hist-SWF-FL | NFA,NO FURTHER ACTION(F) | 0.09 miles N | 9 ft | 459 |
| SITE NAME | | | MAPS | ID |
| DAVID PARK DUMP | | | <u>1</u> , <u>3</u> | 99366 |
| ADDRESS | | | CITY | ZIP |
| 510 NORTH 33 COURT | | | HOLLYWOOD | |



County: BROWARD District: SED

Section: Not Reported Township: Not Reported Range: Not Reported

Responsible Authority Name: Not Reported Responsible Authority Address: Not Reported Responsible Authority City: Not Reported Responsible Authority State: Not Reported Responsible Authority Zip: Not Reported Responsible Phone Number: Not Reported

Email Address: Not Reported
Site Supervisor Name: Not Reported
Site Supervisor Address: Not Reported
Site Supervisor City: Not Reported
Site Supervisor State: Not Reported
Site Supervisor Zip: Not Reported

Site Supervisor Phone Number: Not Reported

Email Address1: Not Reported Land Owner Name: Not Reported Land Owner Address: Not Reported Land Owner City: Not Reported Land Owner State: Not Reported Land Owner Zip: Not Reported

Land Owner Phone Number: Not Reported
Class Type: GENERAL DISPOSAL
Class Description: OLD DUMP
More Details Link

| DATABASE | STATUS | DISTANCE | ELEVATION | MAP ID |
|--------------------|-----------------------|--------------|---------------------|--------|
| SWF-FL | Nfa,No Further Action | 0.09 miles N | 9 ft | 459 |
| SITE NAME | | | MAPS | ID |
| DAVID PARK DUMP | | | <u>1</u> , <u>3</u> | 99366 |
| ADDRESS | | | CITY | ZIP |
| 510 NORTH 33 COURT | | | HOLLYWOOD | |



URL:

DETAILS

Solid Waste Facilities URL Links

Test Site Inventory Report URL: https://fldeploc.dep.state.fl.us/www_wacs/Reports/SW_Testsite_Inventory_Options.asp?txtFacility=99366

Test Site Result URL: https://fldeploc.dep.state.fl.us/www_wacs/Reports/SW_Facility_Testsite_Results_Date.asp?txtFacility=99366

Regulatory Comparison Report

https://fldeploc.dep.state.fl.us/www_wacs/Reports/SW_Facility_Testsite_Results_Analysis_Compliance_Main_2.asp?facilityid=99366

Facility Activities URL: https://fldeploc.dep.state.fl.us/www_wacs/Reports/SW_Facility_Activity.asp?wacsid=99366

GIS Map URL: http://ca.dep.state.fl.us/mapdirect/?focus=solidwaste&zoom=query&querytype=swacs&queryvalues=99366
Documents in OCULUS URL: https://fldeploc.dep.state.fl.us/WWW_WACS/REPORTS/SW_Facility_Docs.asp?wacsid=99366
PA Permits URL: https://fldeploc.dep.state.fl.us/www_wacs/Reports/SW_Facility_PA_Permit_Inventory.asp?facilityid=99366

Search URL: http://depedms.dep.state.fl.us/Oculus/servlet/login

Search URL Instructions: Go to URL, Click on Public Log in, Search by Solid Waste and Enter ID for Facility.

Solid Waste Facilities Information

County: BROWARD
District: SED
Facility ID: 99366
Section: Not Reported
Township: Not Reported
Range: Not Reported

Responsible Authority Name: Not Reported
Responsible Authority Address: Not Reported
Responsible Authority City: Not Reported
Responsible Authority State: Not Reported
Responsible Authority Zip: Not Reported
Responsible Authority Phone Number:
Responsible Authority Email Address:
Site Supervisor Name: Not Reported

| DATABASE | STATUS | DISTANCE | ELEVATION | MAP ID |
|--|--------|---------------|---------------------|-----------|
| County-Others-FL | Listed | 0.09 miles SE | 9 ft | 460 |
| SITE NAME | | | MAPS | ID |
| New Cingular Wireless #16087 Orangebrook | | | <u>1</u> , <u>3</u> | 05939-BRO |
| ADDRESS | | | CITY | ZIP |
| 720 NW 9TH ST | | | Hallandale Beach | 33009 |



County: Broward

Website: http://dpep.broward.org/Enviros/default.aspx?PossePresentation=FacilityNumberSearch Go to this website and search using the facility number for more site information.

ioi more site imormation.

Responsible Agency: Pollution Prevention, Remediation and Air Quality Division of Broward County

Type: Hazardous Material Sites

URL: http://dpep.broward.org/Enviros/default.aspx?PossePresentation=FacilitiesAdvancedSearch URL Instructions: Go to URL, enter Facility Number under EPD Site Number and Click Search.

Facility Number: 05939

Alternate Location: Not Reported

| DATABASE | STATUS | DISTANCE | ELEVATION | MAP ID |
|----------------------------------|--------|---------------|---------------------|-----------|
| County-Others-FL | Listed | 0.09 miles NW | 5 ft | 461 |
| SITE NAME | | | MAPS | ID |
| HD Supply Facilities Maintenance | | | <u>1</u> , <u>3</u> | 15756-BRO |
| ADDRESS | | | CITY | ZIP |
| 2701 SW 32ND AVE | | | Pembroke Park | 33023 |

DETAILS

County: Broward

Website: http://dpep.broward.org/Enviros/default.aspx?PossePresentation=FacilityNumberSearch Go to this website and search using the facility number for more site information.

Responsible Agency: Pollution Prevention, Remediation and Air Quality Division of Broward County

Type: Hazardous Material Sites

URL: http://dpep.broward.org/Enviros/default.aspx?PossePresentation=FacilitiesAdvancedSearch URL Instructions: Go to URL, enter Facility Number under EPD Site Number and Click Search.

Facility Number: 15756

| DATABASE | STATUS | DISTANCE | ELEVATION | MAP ID |
|--------------------------------------|--------|---------------|---------------|--------|
| HWM-FL | Listed | 0.09 miles NW | 5 ft | 461 |
| SITE NAME | | | MAPS | ID |
| HD Supply Facilities Maintenance Ltd | | <u>1, 3</u> | FLR000067736 | |
| ADDRESS | | CITY | ZIP | |
| 2701 SW 32nd Ave | | | Pembroke Park | 33023 |



Status URL:

https://fldeploc.dep.state.fl.us/www_rcra/reports/genhistory.asp?epaid=FLR000067736&name=HD%20Supply%20Facilities%20Maintenance%20Ltd Oculus URL: http://depedms.dep.state.fl.us/Oculus/servlet/login?action=login

Search URL Instructions: Go to URL, choose Catalog of Hazardous Waste, choose search by property, under property, look for Facility-Site ID, enter EPA

ID and search.

EPA ID: FLR000067736 Location ID: 157319 Site ID: 62068 Handler: CES

District Office Code: SED
District Office: Southeast District

County: 6

Contact: Adrienne Fontaine Phone: Not Reported OOIC: HANDL

Relation Feature: VICIN

Facility Inspection Type: Not Reported Last Inspection Date: Not Reported

Status: NOT REVIEWED

Datum: NAD83

Collection Method: ADDM
Collection Name: INITIAL LOAD
Collection Date: 8/15/2000
Collection Affiliate: DEP
Collection Program: HW
Coordinate Accuracy: 4
Map Source: Not Reported

Map Scale: 0

Verification Method: Not Reported

| DATABASE | STATUS | DISTANCE | ELEVATION | MAP ID |
|--------------------------------------|--------|---------------|---------------|--------------|
| RCRA-CESQG-US | Listed | 0.09 miles NW | 5 ft | 461 |
| SITE NAME | | | MAPS | ID |
| HD SUPPLY FACILITIES MAINTENANCE LTD | | | <u>1, 3</u> | FLR000067736 |
| ADDRESS | | | CITY | ZIP |
| 2701 SW 32ND AVE | | | PEMBROKE PARK | 330237700 |



Additional details may be found online using the following link:

http://oaspub.epa.gov/enviro/fii_query_dtl.disp_program_facility?pgm_sys_id_in=FLR000067736&pgm_sys_acrnm_in=RCRAINFO

Source Type: Notification Generator Status Universe: CEG

Generator Status: Conditionally Exempt Small Quantity Generator

NAICS1: MAIL-ORDER HOUSES

Active Site Indicator: H----

Owner Name: MAINTENANCE WAREHOUSE

Operator Name: HD SUPPLY FACILITIES MAINTENANCE LTD

In Handler Universes: Y

In a Universe: Y

Short Term Generator: N Importer Activity: N Mixed Waste Generator: N Transporter Activity: N Transfer Facility: N Recycler Activity: N Onsite Burner Exemption: N Furnace Exemption: N

Underground Injection Activity: N Receives Waste From Off-site: N

Universal Waste: N

Universal Waste Destination Facility: N

Used Oil Universe: NNNNNNN Federal Universal Waste: N

Active Site Federally Regulated TSDF: -----

Active Site Converter TSDF: -----

| DATABASE | STATUS | DISTANCE | ELEVATION | MAP ID |
|------------------|---|-------------|-----------|----------------|
| County-Others-FL | Closed | 0.1 miles E | 11 ft | 462 |
| | SITE NAME | | | ID |
| Anchor Towing | Anchor Towing & Marine Transport of Brow., Inc. | | | NOV03-0020-BRO |
| ADDRESS | | | CITY | ZIP |
| 2467 PEMBROKE RD | | | Hollywood | 33020 |



County: Broward

Responsible Agency: Pollution Prevention, Remediation and Air Quality Division of Broward County

Type: NOV Sites

URL: http://dpep.broward.org/Enviros/default.aspx?PossePresentation=FacilitiesAdvancedSearch URL Instructions: Go to URL and enter File Number under EPD Site Number and click search.

File Number: NOV03-0020

Closest Major Intersection: Not Reported

Violation: 01/22/2003 Date Completed: 1/8/2004

Customer: Anchor Towing & Marine Transport of Brow., Inc. Code Section: 27-353(g)(2) Before 3/5/08 Haz Mat discharge

Status: Closed

| DATABASE | STATUS | DISTANCE | ELEVATION | MAP ID |
|------------------|---|-------------|-----------|-----------|
| County-Others-FL | Listed | 0.1 miles E | 11 ft | 462 |
| | SITE NAME | | | ID |
| Anchor Towing | Anchor Towing & Marine Transport of Brow., Inc. | | | 05670-BRO |
| ADDRESS | | | CITY | ZIP |
| 2467 PEMBROKE RD | | | Hollywood | 33020 |

DETAILS

County: Broward

Website: http://dpep.broward.org/Enviros/default.aspx?PossePresentation=FacilityNumberSearch Go to this website and search using the facility number

for more site information.

Responsible Agency: Pollution Prevention, Remediation and Air Quality Division of Broward County

Type: Hazardous Material Sites

URL: http://dpep.broward.org/Enviros/default.aspx?PossePresentation=FacilitiesAdvancedSearch URL Instructions: Go to URL, enter Facility Number under EPD Site Number and Click Search.

Facility Number: 05670



| DATABASE | STATUS | DISTANCE | ELEVATION | MAP ID |
|------------------|-----------------------------|--------------|---------------------|-----------|
| County-Others-FL | Listed | 0.1 miles NW | 8 ft | 463 |
| SITE NAME | | | MAPS | ID |
| Pater | Patent Construction Systems | | <u>1</u> , <u>3</u> | 00838-BRO |
| ADDRESS | | CITY | ZIP | |
| 1940 N 30TH RD | | | Hollywood | 33021 |
| DETAILS | | | | |

County: Broward

Website: http://dpep.broward.org/Enviros/default.aspx?PossePresentation=FacilityNumberSearch Go to this website and search using the facility number for more site information.

Responsible Agency: Pollution Prevention, Remediation and Air Quality Division of Broward County

Type: Hazardous Material Sites

URL: http://dpep.broward.org/Enviros/default.aspx?PossePresentation=FacilitiesAdvancedSearch URL Instructions: Go to URL, enter Facility Number under EPD Site Number and Click Search.

Facility Number: 00838

| DATABASE | STATUS | DISTANCE | ELEVATION | MAP ID |
|-----------------------|--------|--------------|-------------|--------------|
| HWM-FL | Listed | 0.1 miles NW | 8 ft | 463 |
| SITE NAME | | | MAPS | ID |
| Patent Scaffolding Co | | | <u>1, 3</u> | FLD984207035 |
| ADDRESS | | | CITY | ZIP |
| 1940 N 30th Rd | | | Hollywood | 33021 |



Status URL: Not Reported

Oculus URL: http://depedms.dep.state.fl.us/Oculus/servlet/login?action=login

Search URL Instructions: Go to URL, choose Catalog of Hazardous Waste, choose search by property, under property, look for Facility-Site ID, enter EPA

ID and search.

EPA ID: FLD984207035 Location ID: 133009 Site ID: 49397 Handler: CLO

District Office Code: SED
District Office: Southeast District

County: 6

Contact: Not Reported Phone: Not Reported OOIC: HANDL

Relation Feature: EXACT Facility Inspection Type: CLO-SV Last Inspection Date: 12/13/2011

Status: REVIEWED Datum: HARN

Collection Method: DPHO
Collection Name: HYDE_J
Collection Date: 1/13/2004
Collection Affiliate: DEP
Collection Program: HW
Coordinate Accuracy: 3
Map Source: 1999 doqs
Map Scale: 2745
Verification Method: DPHO

| DATABASE | STATUS | DISTANCE | ELEVATION | MAP ID |
|--------------------|--------|--------------|---------------------|--------------|
| RCRA-CESQG-US | Listed | 0.1 miles NW | 8 ft | 463 |
| SITE NAME | | | MAPS | ID |
| PATENT SCAFFOLDING | | | <u>1</u> , <u>3</u> | FLTMP9102722 |
| ADDRESS | | | CITY | ZIP |
| 1940 N 30TH RD | | | HOLLYWOOD | 330214401 |



Additional details may be found online using the following link:

http://oaspub.epa.gov/enviro/fii_query_dtl.disp_program_facility?pgm_sys_id_in=FLTMP9102722&pgm_sys_acrnm_in=RCRAINFO

Source Type: Emergency Generator Status Universe: CEG

Generator Status: Conditionally Exempt Small Quantity Generator

Active Site Indicator: H----In Handler Universes: Y In a Universe: Y Short Term Generator: Y

Short Term Generator: Y
Importer Activity: N
Mixed Waste Generator: N
Transporter Activity: N
Transfer Facility: N
Recycler Activity: N
Onsite Burner Exemption: N

Furnace Exemption: N Underground Injection Activity: N Receives Waste From Off-site: N

Universal Waste: N

Universal Waste Destination Facility: N Used Oil Universe: NNNNNNN

Federal Universal Waste: N

Active Site Federally Regulated TSDF: -----

Active Site Converter TSDF: ----Active Site State Regulated TSDF: ------

Federal Indicator: ---

Hazardous Secondary Material Indicator: N

| DATABASE | STATUS | DISTANCE | ELEVATION | MAP ID |
|-----------------------|--------|--------------|---------------------|--------------|
| RCRA-NON-US | Listed | 0.1 miles NW | 8 ft | 463 |
| SITE NAME | | | MAPS | ID |
| PATENT SCAFFOLDING CO | | | <u>1</u> , <u>3</u> | FLD984207035 |
| ADDRESS | | | CITY | ZIP |
| 1940 N 30TH RD | | | HOLLYWOOD | 33021 |



Additional details may be found online using the following link:

http://oaspub.epa.gov/enviro/fii_query_dtl.disp_program_facility?pgm_sys_id_in=FLD984207035&pgm_sys_acrnm_in=RCRAINFO

Source Type: Implementer Generator Status Universe: N Generator Status: Non-Generator

Active Site Indicator: ----

Owner Name: MANIA GONZALEZ

In Handler Universes: N In a Universe: N Short Term Generator: N

Importer Activity: N Mixed Waste Generator: N Transporter Activity: N Transfer Facility: N Recycler Activity: N

Onsite Burner Exemption: N Furnace Exemption: N

Underground Injection Activity: N Receives Waste From Off-site: N

Universal Waste: N

Universal Waste Destination Facility: N

Used Oil Universe: NNNNNNN Federal Universal Waste: N

Active Site Federally Regulated TSDF: -----Active Site Converter TSDF: -----

Active Site State Regulated TSDF: ------

Federal Indicator: ---More Details Link

| DATABASE | STATUS | DISTANCE | ELEVATION | MAP ID |
|-----------------------|--------|--------------|---------------------|---------|
| UST-FL | Listed | 0.1 miles NW | 8 ft | 463 |
| SITE NAME | | | MAPS | ID |
| PATENT SCAFFOLDING CO | | | <u>1</u> , <u>3</u> | 8628146 |
| ADDRESS | | | CITY | ZIP |
| 1940 N 30TH RD | | | HOLLYWOOD | 33021 |



Facility and Tank

Oculus URL: http://depedms.dep.state.fl.us/Oculus/servlet/login?action=login

URL Instructions: Go to URL, Choose catalog of Storage Tanks, choose Search by Property, under Property, look for Facility-Site ID, enter Facility Id and

Search.

Facility ID: 8628146

COUNTY: 6

Facility Status: CLOSED

Facility Type: C

Type Description: Fuel user/Non-retail

DEP CO: P

Score: Not Reported

Score Effective Date: Not Reported Score When Ranked: Not Reported

Operator: Not Reported Phone: Not Reported

Name Changed: Not Reported Address Changed: Not Reported

Section: Not Reported Township: Not Reported Range: Not Reported

Primary Related Party ID: Not Reported Primary RP Role: Not Reported

RP Begin Date: Not Reported
RP Name: Not Reported
RP Address1: Not Reported
RP Address2: Not Reported
RP City: Not Reported
RP State: Not Reported
More Details Link

| DATABASE | STATUS | DISTANCE | ELEVATION | MAP ID |
|------------------|--------|-------------|---------------------|-----------|
| County-Others-FL | Listed | 0.1 miles S | 5 ft | 464 |
| SITE NAME | | | MAPS | ID |
| Hallandale High | | | <u>1</u> , <u>3</u> | 00133-BRO |
| ADDRESS | | | CITY | ZIP |
| 720 NW 9TH AVE | | | Hallandale Beach | 33009 |



County: Broward

Website: http://dpep.broward.org/Enviros/default.aspx?PossePresentation=FacilityNumberSearch Go to this website and search using the facility number for more site information.

Responsible Agency: Pollution Prevention, Remediation and Air Quality Division of Broward County

Type: Hazardous Material Sites

URL: http://dpep.broward.org/Enviros/default.aspx?PossePresentation=FacilitiesAdvancedSearch URL Instructions: Go to URL, enter Facility Number under EPD Site Number and Click Search.

Facility Number: 00133

| DATABASE | STATUS | DISTANCE | ELEVATION | MAP ID |
|---------------------------------------|--------|-------------|-------------|--------------|
| HWM-FL | Listed | 0.1 miles S | 5 ft | 464 |
| SITE NAME | | | MAPS | ID |
| Broward County Hallandale High School | | | <u>1, 3</u> | FLD984201871 |
| ADDRESS | | | CITY | ZIP |
| 720 NW 9th Ave | | | Hallandale | 33009 |



Status URL:

https://fldeploc.dep.state.fl.us/www_rcra/reports/genhistory.asp?epaid=FLD984201871&name=Broward%20County%20Hallandale%20High%20School Oculus URL: http://depedms.dep.state.fl.us/Oculus/servlet/login?action=login

Search URL Instructions: Go to URL, choose Catalog of Hazardous Waste, choose search by property, under property, look for Facility-Site ID, enter EPA

ID and search.

EPA ID: FLD984201871 Location ID: 134747 Site ID: 34303 Handler: CES

District Office Code: SED District Office: Southeast District

County: 6

Contact: Mark Commiskey Phone: Not Reported OOIC: HANDL

Relation Feature: VICIN

Facility Inspection Type: Not Reported Last Inspection Date: Not Reported

Status: NOT REVIEWED

Datum: NAD83

Collection Method: ADDM
Collection Name: INITIAL LOAD
Collection Date: 10/18/1996
Collection Affiliate: DEP
Collection Program: HW
Coordinate Accuracy: 4
Map Source: Not Reported

Map Scale: 0

Verification Method: Not Reported

| DATABASE | STATUS | DISTANCE | ELEVATION | MAP ID |
|--------------------------------------|--------|-------------|-------------|---------|
| Lust-Other-FL | Listed | 0.1 miles S | 5 ft | 464 |
| SITE NAME | | | MAPS | ID |
| BROWARD CNTY SCHOOL BD-HALLANDALE HS | | | <u>1, 3</u> | 9047348 |
| ADDRESS | | | CITY | ZIP |
| 720 NW 9TH AVE | | | HALLANDALE | 33009 |



Discharge Information

Oculus URL: http://depedms.dep.state.fl.us/Oculus/servlet/login?action=login

URL Instructions: Go to URL, Choose catalog of Storage Tanks, choose Search by Property, under Property, look for Facility-Site ID, enter Facility Id and

Search.

Facility ID: 9047348 District: SED County Code: 6

County Name: BROWARD Facility Status: CLOSED

Facility Type: I

Facility Type Description: County Government Discharge Combined With: Not Reported

Discharge Date: 3/12/1987

Discharge Cleanup Status: NREQ - CLEANUP NOT REQUIRED

Discharge Cleanup Status Date: 3/7/2007 Cleanup Work Status: COMPLETED

Cleanup Required: N - NO CLEANUP REQUIRED

Information Source: E - EDI Other Source: Not Reported Eligibility Indicator: I - INELIGIBLE

Site Mgr: Not Reported

Site Mgr End Date: Not Reported Tank Office: Not Reported

Rank: 936

SCORE: Not Reported

Score Effective Date: 1/15/2002

| DATABASE | STATUS | DISTANCE | ELEVATION | MAP ID |
|---------------------------------------|--------|-------------|---------------------|--------------|
| RCRA-CESQG-US | Listed | 0.1 miles S | 5 ft | 464 |
| SITE NAME | | | MAPS | ID |
| BROWARD COUNTY HALLANDALE HIGH SCHOOL | | | <u>1</u> , <u>3</u> | FLD984201871 |
| ADDRESS | | | CITY | ZIP |
| 720 NW 9TH AVE | | | HALLANDALE | 330092141 |



Additional details may be found online using the following link:

http://oaspub.epa.gov/enviro/fii_query_dtl.disp_program_facility?pgm_sys_id_in=FLD984201871&pgm_sys_acrnm_in=RCRAINFO

Source Type: Notification Generator Status Universe: CEG

Generator Status: Conditionally Exempt Small Quantity Generator

Active Site Indicator: H----

Owner Name: MARK COMMISKEY

In Handler Universes: Y
In a Universe: Y
Short Term Generator: N

Importer Activity: N Mixed Waste Generator: N Transporter Activity: N Transfer Facility: N Recycler Activity: N

Onsite Burner Exemption: N Furnace Exemption: N

Underground Injection Activity: N Receives Waste From Off-site: N

Universal Waste: N

Universal Waste Destination Facility: N

Used Oil Universe: NNNNNNN Federal Universal Waste: N

Active Site Federally Regulated TSDF: -----

Active Site Converter TSDF: -----

Active Site State Regulated TSDF: ------Federal Indicator: ---

| DATABASE | STATUS | DISTANCE | ELEVATION | MAP ID |
|------------------------|--------|-------------|---------------------|-----------|
| County-Others-FL | Listed | 0.1 miles W | 4 ft | 465 |
| SITE NAME | | | MAPS | ID |
| Sook Paint & Body Shop | | | <u>1</u> , <u>3</u> | 03337-BRO |
| ADDRESS | | | CITY | ZIP |
| 2311 SW 31ST AVE | | | Pembroke Park | 33009 |



County: Broward

Website: http://dpep.broward.org/Enviros/default.aspx?PossePresentation=FacilityNumberSearch Go to this website and search using the facility number

for more site information.

Responsible Agency: Pollution Prevention, Remediation and Air Quality Division of Broward County

Type: Hazardous Material Sites

URL: http://dpep.broward.org/Enviros/default.aspx?PossePresentation=FacilitiesAdvancedSearch URL Instructions: Go to URL, enter Facility Number under EPD Site Number and Click Search.

Facility Number: 03337

Alternate Location: Not Reported

| DATABASE | STATUS | DISTANCE | ELEVATION | MAP ID |
|---------------------------|--------|---------------|---------------------|-----------|
| County-Others-FL | Listed | 0.11 miles W | 4 ft | 466 |
| SITE NAME | | | MAPS | ID |
| Aventura Automotive, Inc. | | | <u>1</u> , <u>3</u> | 07885-BRO |
| ADDRESS | | CITY | ZIP | |
| 3101 SW 25TH ST | | Pembroke Park | 33009 | |

DETAILS

County: Broward

Website: http://dpep.broward.org/Enviros/default.aspx?PossePresentation=FacilityNumberSearch Go to this website and search using the facility number for more site information.

Responsible Agency: Pollution Prevention, Remediation and Air Quality Division of Broward County

Type: Hazardous Material Sites

URL: http://dpep.broward.org/Enviros/default.aspx?PossePresentation=FacilitiesAdvancedSearch URL Instructions: Go to URL, enter Facility Number under EPD Site Number and Click Search.

Facility Number: 07885

| DATABASE | STATUS | DISTANCE | ELEVATION | MAP ID |
|-----------------|--------|--------------|------------------|--------------|
| RCRA-CESQG-US | Listed | 0.11 miles W | 4 ft | 466 |
| SITE NAME | | | MAPS | ID |
| PALM LABS | | | <u>1, 3</u> | FLT970058087 |
| ADDRESS | | | CITY | ZIP |
| 3101 SW 25TH ST | | | HALLANDALE BEACH | 330093096 |



Additional details may be found online using the following link:

http://oaspub.epa.gov/enviro/fii_query_dtl.disp_program_facility?pgm_sys_id_in=FLT970058087&pgm_sys_acrnm_in=RCRAINFO

Source Type: Emergency Generator Status Universe: CEG

Generator Status: Conditionally Exempt Small Quantity Generator

Active Site Indicator: H----In Handler Universes: Y In a Universe: Y Short Term Generator: Y

Short Term Generator: Y Importer Activity: N Mixed Waste Generator: N Transporter Activity: N Transfer Facility: N Recycler Activity: N Onsite Burner Exemption: N

Underground Injection Activity: N Receives Waste From Off-site: N

Universal Waste: N

Furnace Exemption: N

Universal Waste Destination Facility: N Used Oil Universe: NNNNNNN

Federal Universal Waste: N

Active Site Federally Regulated TSDF: -----

Active Site Converter TSDF: ----Active Site State Regulated TSDF: ------

Federal Indicator: ---

Hazardous Secondary Material Indicator: N

| DATABASE | STATUS | DISTANCE | ELEVATION | MAP ID |
|-------------------------|--------|---------------------|-----------|--------|
| AST2-FL | Listed | 0.11 miles S | 4 ft | 467 |
| SITE NAME | | | MAPS | ID |
| PEMBROKE PARK TOWN SWPS | | <u>1</u> , <u>3</u> | 9807063 | |
| ADDRESS | | CITY | ZIP | |
| 2150 S PARK RD | | PEMBROKE PARK | 33009 | |



Facility Information

URL: http://www.dep.state.fl.us/waste/categories/tanks/pages/first_inst.htm URL Instructions: Go to URL, Open First Portal, and Search in Cover Page Report.

Facility ID: 9807063 County: BROWARD

Facility Type: Local Government (H) DEP Contractor Owned: PND Facility Status: OPEN

Facility Determination: Double Wall (DW)

Total Number of Tanks: 1

Total Number of Single Walled Tanks: 0
Total Number of Double Walled Tanks: 1
Total Number of Aboveground Storage Tanks: 1
Number of AST Single Walled Tanks: 0
Number of AST Double Walled Tanks: 1
Total Number of Underground Storage Tanks: 0
Number of UST Single Walled Tanks: 0
Number of UST Double Walled Tanks: 0

Additional Tank Information Tank location: Aboveground

Alias: 1 Gallons: 1500

Content: Emerg Generator Diesel (G)

Install Date: 02/01/2005
Tank Status: In Service (U)
More Details Link

| DATABASE | STATUS | DISTANCE | ELEVATION | MAP ID |
|-------------------------|--------|--------------|---------------------|---------|
| AST-FL | Listed | 0.11 miles S | 4 ft | 467 |
| SITE NAME | | | MAPS | ID |
| PEMBROKE PARK TOWN SWPS | | | <u>1</u> , <u>3</u> | 9807063 |
| ADDRESS | | | CITY | ZIP |
| 2150 S PARK RD | | | PEMBROKE PARK | 33009 |



Facility and Tank

Oculus URL: http://depedms.dep.state.fl.us/Oculus/servlet/login?action=login

URL Instructions: Go to URL, Choose catalog of Storage Tanks, choose Search by Property, under Property, look for Facility-Site ID, enter Facility Id and

Search.

Facility ID: 9807063

County: 6

Facility Status: OPEN Facility Type: H

Type Description: Local Government

DEP CO: P

Score: Not Reported

Score Effective Date: Not Reported Score When Ranked: Not Reported

Operator: Not Reported Phone: Not Reported

Name Changed: Not Reported Address Changed: Not Reported

Section: Not Reported Township: Not Reported Range: Not Reported

Primary Related Party ID: Not Reported Primary RP Role: Not Reported

Primary RP Role: Not Reported RP Begin Date: Not Reported RP Name: Not Reported RP Address1: Not Reported RP Address2: Not Reported RP City: Not Reported RP State: Not Reported More Details Link

| DATABASE | STATUS | DISTANCE | ELEVATION | MAP ID |
|--|--------|--------------|---------------|--------------|
| County-AST-FL | Listed | 0.11 miles S | 4 ft | 467 |
| SITE NAME | | | MAPS | ID |
| Town of Pembroke Park-SW. P. SCarolina ST & P. | | | <u>1, 3</u> | 06609-01-BRO |
| ADDRESS | | | CITY | ZIP |
| 2150 S PARK RD | | | Pembroke Park | 33009 |



County: Broward

Responsible Agency: Pollution Prevention, Remediation and Air Quality Divisions of Broward County Website: http://dpep.broward.org/Enviros/default.aspx?PossePresentation=FacilitiesAdvancedSearch Website Instructions: Go to URL, under EPD Site Number enter Facility Number and Search.

Facility Number: 06609 DEP ID: 69807063

Alternate Location: Not Reported Tank Number: 06609-01

Install Date: 2/2/2005 8:07:30 PM

Tank Size: 1500 Construction: C. Steel

Content: G. Diesel; Emergency Generator

Status: U. In-Service Location: Above ground

| DATABASE | STATUS | DISTANCE | ELEVATION | MAP ID |
|------------------|--|--------------|---------------|-----------|
| County-Others-FL | Listed | 0.11 miles S | 4 ft | 467 |
| | SITE NAME | | | ID |
| Town of Pembro | Town of Pembroke Park-SW. P. SCarolina ST & P. | | | 06609-BRO |
| ADDRESS | | | CITY | ZIP |
| 2150 S PARK RD | | | Pembroke Park | 33009 |

DETAILS

County: Broward

Website: http://dpep.broward.org/Enviros/default.aspx?PossePresentation=FacilityNumberSearch Go to this website and search using the facility number for more site information.

Responsible Agency: Pollution Prevention, Remediation and Air Quality Division of Broward County

Type: Hazardous Material Sites

URL: http://dpep.broward.org/Enviros/default.aspx?PossePresentation=FacilitiesAdvancedSearch URL Instructions: Go to URL, enter Facility Number under EPD Site Number and Click Search.

Facility Number: 06609



| DATABASE | STATUS | DISTANCE | ELEVATION | MAP ID |
|----------------|-------------------------|--------------|---------------------|---------|
| ENF-Tanks-FL | Listed | 0.11 miles S | 4 ft | 467 |
| SITE NAME | | | MAPS | ID |
| РЕМВЯ | PEMBROKE PARK TOWN SWPS | | <u>1</u> , <u>3</u> | 9807063 |
| | ADDRESS | | CITY | ZIP |
| 2150 S PARK RD | | | PEMBROKE PARK | 33009 |
| DETAILS | | | | |

Facility ID: 9807063
County Name: Broward
Activity Office: TKBWNR
DEP Contractor Owned: N
Longitude: Not Reported
Latitude: Not Reported
Activity Name: Legacy

Activity Opened Date: 2/2/2005 Activity Closed Date: 9/26/2005 Evaluation Result: In Compliance Inspector Name: Unknown, User Underground Storage Tank (UST): 0 Aboveground Storage Tank (AST): 1 Mineral Acid Tank (MAT): Not Reported Project Description: Annual Compliance

Activity Name: Legacy Activity Opened Date: 5/3/2006 Activity Closed Date: 5/5/2006

Evaluation Result: Major Out of Compliance Inspector Name: Drice, Gabrielle K. Underground Storage Tank (UST): 0 Aboveground Storage Tank (AST): 1 Mineral Acid Tank (MAT): Not Reported Project Description: Annual Compliance

Activity Name: Letter

More Details Link



| DATABASE | STATUS | DISTANCE | ELEVATION | MAP ID |
|---------------------------------|----------------------------------|--------------|------------------|--------|
| Hist-SWF-FL | INACTIVE(I) | 0.12 miles E | 4 ft | 468 |
| | SITE NAME | | | ID |
| CITY OF HA | CITY OF HALLANDALE BEACH DDMS #1 | | | 99011 |
| ADDRESS | | | CITY | ZIP |
| FIELD BEHIND 1000 SW 3RD STREET | | | HALLANDALE BEACH | |

County: BROWARD District: SED

Section: Not Reported Township: Not Reported Range: Not Reported

Responsible Authority Name: Not Reported Responsible Authority Address: Not Reported Responsible Authority City: Not Reported Responsible Authority State: Not Reported Responsible Authority Zip: Not Reported Responsible Phone Number: Not Reported

Email Address: Not Reported Site Supervisor Name: Not Reported Site Supervisor Address: Not Reported Site Supervisor City: Not Reported Site Supervisor State: Not Reported Site Supervisor Zip: Not Reported

Site Supervisor Phone Number: Not Reported

Email Address1: Not Reported Land Owner Name: Not Reported Land Owner Address: Not Reported Land Owner City: Not Reported Land Owner State: Not Reported Land Owner Zip: Not Reported

Land Owner Phone Number: Not Reported Class Type: PROCESSING FACILITY

Class Description: DISASTER DEBRIS MANAGEMENT SITE



URL:

| DATABASE | STATUS | DISTANCE | ELEVATION | MAP ID |
|----------------------------------|-----------------------|--------------|---------------------|--------|
| SWF-FL | Nfa,No Further Action | 0.12 miles E | 4 ft | 468 |
| SITE NAME | | | MAPS | ID |
| CITY OF HALLANDALE BEACH DDMS #1 | | | <u>1</u> , <u>3</u> | 99011 |
| ADDRESS | | | CITY | ZIP |
| FIELD BEHIND 1000 SW 3RD STREET | | | HALLANDALE BEACH | 33009 |

DETAILS

Solid Waste Facilities URL Links

Test Site Inventory Report URL: https://fldeploc.dep.state.fl.us/www_wacs/Reports/SW_Testsite_Inventory_Options.asp?txtFacility=99011

 $Test\ Site\ Result\ URL:\ https://fldeploc.dep.state.fl.us/www_wacs/Reports/SW_Facility_Testsite_Results_Date.asp?txtFacility=990\,11$

Regulatory Comparison Report

https://fldeploc.dep.state.fl.us/www_wacs/Reports/SW_Facility_Testsite_Results_Analysis_Compliance_Main_2.asp?facilityid=99011 Facility Activities URL: https://fldeploc.dep.state.fl.us/www_wacs/Reports/SW_Facility_Activity.asp?wacsid=99011

GIS Map URL: http://ca.dep.state.fl.us/mapdirect/?focus=solidwaste&zoom=query&guerytype=swacs&gueryvalues=99011

 $Documents \ in \ OCULUS \ URL: \ https://fldeploc.dep.state.fl.us/WWW_WACS/REPORTS/SW_Facility_Docs.asp?wacsid=99011$

 $PA\ Permits\ URL:\ https://fldeploc.dep.state.fl.us/www_wacs/Reports/SW_Facility_PA_Permit_Inventory.asp?facilityid=99011$

Search URL: http://depedms.dep.state.fl.us/Oculus/servlet/login

Search URL Instructions: Go to URL, Click on Public Log in, Search by Solid Waste and Enter ID for Facility.

Solid Waste Facilities Information

County: BROWARD
District: SED
Facility ID: 99011
Section: Not Reported
Township: Not Reported
Range: Not Reported

Responsible Authority Name: Not Reported Responsible Authority Address: Not Reported Responsible Authority City: Not Reported Responsible Authority State: Not Reported Responsible Authority Zip: Not Reported Responsible Authority Phone Number: Responsible Authority Email Address: Site Supervisor Name: Not Reported



| DATABASE | STATUS | DISTANCE | ELEVATION | MAP ID |
|------------------|--------|--------------|---------------------|---------|
| AST-FL | Listed | 0.12 miles W | 5 ft | 469 |
| SITE NAME | | | MAPS | ID |
| FEDERATION PLAZA | | | <u>1</u> , <u>3</u> | 8943859 |
| ADDRESS | | | CITY | ZIP |
| 3081 TAFT ST | | | HOLLYWOOD | 33021 |

Facility and Tank

Oculus URL: http://depedms.dep.state.fl.us/Oculus/servlet/login?action=login

URL Instructions: Go to URL, Choose catalog of Storage Tanks, choose Search by Property, under Property, look for Facility-Site ID, enter Facility Id and

Search.

Facility ID: 8943859

County: 13

Facility Status: OPEN Facility Type: C

Type Description: Fuel user/Non-retail

DEP CO: P

Score: Not Reported

Score Effective Date: Not Reported Score When Ranked: Not Reported

Operator: Not Reported Phone: Not Reported

Name Changed: Not Reported Address Changed: Not Reported

Section: Not Reported Township: Not Reported Range: Not Reported

Primary Related Party ID: Not Reported

Primary RP Role: Not Reported RP Begin Date: Not Reported RP Name: Not Reported RP Address1: Not Reported RP Address2: Not Reported RP City: Not Reported RP State: Not Reported More Details Link



| DATABASE | STATUS | DISTANCE | ELEVATION | MAP ID |
|------------------|------------------|--------------|-----------|-----------|
| County-Others-FL | Listed | 0.12 miles W | 5 ft | 469 |
| | SITE NAME | | | ID |
| | Federation Plaza | | | 01965-BRO |
| ADDRESS | | CITY | ZIP | |
| 3081 TAFT ST | | Hollywood | 33021 | |

County: Broward

Website: http://dpep.broward.org/Enviros/default.aspx?PossePresentation=FacilityNumberSearch Go to this website and search using the facility number for more site information.

Responsible Agency: Pollution Prevention, Remediation and Air Quality Division of Broward County

Type: Hazardous Material Sites

URL: http://dpep.broward.org/Enviros/default.aspx?PossePresentation=FacilitiesAdvancedSearch URL Instructions: Go to URL, enter Facility Number under EPD Site Number and Click Search.

Facility Number: 01965

Alternate Location: Not Reported

| DATABASE | STATUS | DISTANCE | ELEVATION | MAP ID |
|---------------------|-------------------------------|--------------|-------------|-----------|
| County-Others-FL | Listed | 0.12 miles W | 12 ft | 470 |
| | SITE NAME | | | ID |
| Broward Cou | inty South Regional Courthous | se | <u>1, 3</u> | 01366-BRO |
| | ADDRESS | | | ZIP |
| 3550 HOLLYWOOD BLVD | | | Hollywood | 33021 |

DETAILS

County: Broward

Website: http://dpep.broward.org/Enviros/default.aspx?PossePresentation=FacilityNumberSearch Go to this website and search using the facility number for more site information.

Responsible Agency: Pollution Prevention, Remediation and Air Quality Division of Broward County

Type: Hazardous Material Sites

URL: http://dpep.broward.org/Enviros/default.aspx?PossePresentation=FacilitiesAdvancedSearch URL Instructions: Go to URL, enter Facility Number under EPD Site Number and Click Search.

Facility Number: 01366

Alternate Location: Not Reported

Copyright 2017 Environmental Record Search (ERS) All Rights Reserved



| DATABASE | STATUS | DISTANCE | ELEVATION | MAP ID |
|---------------------|--|--------------|-----------|--------------|
| County-UST-FL | Listed | 0.12 miles W | 12 ft | 470 |
| | SITE NAME | | | ID |
| Broward Cou | Broward County South Regional Courthouse | | | 01366-01-BRO |
| | ADDRESS | | | ZIP |
| 3550 HOLLYWOOD BLVD | | | Hollywood | 33021 |
| DETAILS | | | | |

County: Broward

Responsible Agency: Pollution Prevention, Remediation and Air Quality Divisions of Broward County Website: http://dpep.broward.org/Enviros/default.aspx?PossePresentation=FacilitiesAdvancedSearch Website Instructions: Go to URL, under EPD Site Number enter Facility Number and Search.

Facility Number: 01366 DEP ID: 69102330

Alternate Location: Not Reported Tank Number: 01366-01 Install Date: 7/1/1987 Tank Size: 550

Construction: E. Fiberglass

Content: G. Diesel; Emergency Generator

Status: U. In-Service Location: Underground

| DATABASE | STATUS | DISTANCE | ELEVATION | MAP ID |
|------------------------------------|-----------|--------------|---------------------|---------|
| ENF-Tanks-FL | Listed | 0.12 miles W | 12 ft | 470 |
| | SITE NAME | | | ID |
| BROWARD CNTY-S REGIONAL COURTHOUSE | | | <u>1</u> , <u>3</u> | 9102330 |
| ADDRESS | | | CITY | ZIP |
| 3550 HOLLYWOOD BLVD | | | HOLLYWOOD | 33021 |



Facility ID: 9102330 County Name: Broward Activity Office: TKSED DEP Contractor Owned: Y Longitude: -80.1794444444444

Latitude: 26.01

Activity Name: Electronic Communication

Activity Opened Date: 9/15/2011 Activity Closed Date: 9/15/2011 Evaluation Result: Satisfied Inspector Name: Rahrig, Teresa L.

Underground Storage Tank (UST): Not Reported Aboveground Storage Tank (AST): Not Reported

Mineral Acid Tank (MAT): Not Reported Project Description: Annual Compliance

Activity Name: Electronic Communication

Activity Opened Date: 9/15/2011 Activity Closed Date: 9/15/2011 Evaluation Result: Satisfied Inspector Name: Rahrig, Teresa L.

Underground Storage Tank (UST): Not Reported Aboveground Storage Tank (AST): Not Reported

Mineral Acid Tank (MAT): Not Reported Project Description: Annual Compliance

Activity Name: Legacy

More Details Link

| DATABASE | STATUS | DISTANCE | ELEVATION | MAP ID |
|------------------------------------|--------|--------------|---------------------|---------|
| Hist-ENF-Tanks-FL | Listed | 0.12 miles W | 12 ft | 470 |
| SITE NAME | | | MAPS | ID |
| Broward Cnty-S Regional Courthouse | | | <u>1</u> , <u>3</u> | 9102330 |
| ADDRESS | | | CITY | ZIP |
| 3550 HOLLYWOOD BLVD | | | HOLLYWOOD | 33021 |



Project Num and Description Details: 239606 Compliance Assurance
Hist-ENF-Tanks-FL ID: c615c7fb-830d-4a4a-85b7-211c255568d8
Activity Code Description Detail: TCI Tank Annual Compliance Inspection

Date Done Detail: 05-21-2004 Evaluation Detail: In-Compliance

Fac Name Detail: Broward Cnty-S Regional Courthouse

Hist-ENF-Tanks-FL ID: 65d3bca8-b0b9-4932-860a-b1e9467a18f2
Activity Code Description Detail: TCI Tank Annual Compliance Inspection

Date Done Detail: 06-09-2005 Evaluation Detail: In-Compliance

Fac Name Detail: Broward Cnty-S Regional Courthouse

| DATABASE | STATUS | DISTANCE | ELEVATION | MAP ID |
|------------------------------------|--------|--------------|-------------|---------|
| UST2-FL | Listed | 0.12 miles W | 12 ft | 470 |
| SITE NAME | | | MAPS | ID |
| BROWARD CNTY-S REGIONAL COURTHOUSE | | | <u>1, 3</u> | 9102330 |
| ADDRESS | | | CITY | ZIP |
| 3550 HOLLYWOOD BLVD | | | HOLLYWOOD | 33021 |



Facility Information

URL: http://www.dep.state.fl.us/waste/categories/tanks/pages/first_inst.htm URL Instructions: Go to URL, Open First Portal, and Search in Cover Page Report.

Facility ID: 9102330 County: BROWARD

Facility Type: County Government (I)
DEP Contractor Owned: DST

Facility Status: OPEN

Facility Determination: Double Wall (DW)

Total Number of Tanks: 1

Total Number of Single Walled Tanks: 0
Total Number of Double Walled Tanks: 1
Total Number of Aboveground Storage Tanks: 0
Number of AST Single Walled Tanks: 0
Number of AST Double Walled Tanks: 0
Total Number of Underground Storage Tanks: 1
Number of UST Single Walled Tanks: 0
Number of UST Double Walled Tanks: 1

Additional Tank Information Tank location: Underground

Alias: 1 Gallons: 550

Content: Emerg Generator Diesel (G)

Install Date: 07/01/1987
Tank Status: In Service (U)
More Details Link

| DATABASE | STATUS | DISTANCE | ELEVATION | MAP ID |
|------------------------------------|--------|--------------|---------------------|---------|
| UST-FL | Listed | 0.12 miles W | 12 ft | 470 |
| SITE NAME | | | MAPS | ID |
| BROWARD CNTY-S REGIONAL COURTHOUSE | | | <u>1</u> , <u>3</u> | 9102330 |
| ADDRESS | | | CITY | ZIP |
| 3550 HOLLYWOOD BLVD | | | HOLLYWOOD | 33021 |



Facility and Tank

Oculus URL: http://depedms.dep.state.fl.us/Oculus/servlet/login?action=login

URL Instructions: Go to URL, Choose catalog of Storage Tanks, choose Search by Property, under Property, look for Facility-Site ID, enter Facility Id and

Search.

Facility ID: 9102330 COUNTY: 6

Facility Status: OPEN Facility Type: I

Type Description: County Government

DEP CO: D

Score: Not Reported

Score Effective Date: Not Reported Score When Ranked: Not Reported

Operator: Not Reported Phone: Not Reported

Name Changed: Not Reported Address Changed: Not Reported

Section: Not Reported Township: Not Reported Range: Not Reported

Primary Related Party ID: Not Reported Primary RP Role: Not Reported RP Begin Date: Not Reported RP Name: Not Reported

RP Address1: Not Reported
RP Address2: Not Reported
RP City: Not Reported
RP State: Not Reported
More Details Link

| DATABASE | STATUS | DISTANCE | ELEVATION | MAP ID |
|------------------|------------------------|---------------|---------------------|-----------|
| County-Others-FL | Listed | 0.12 miles S | 5 ft | 471 |
| | SITE NAME | | | ID |
| Pal | Pan American Aromatics | | <u>1</u> , <u>3</u> | 00836-BRO |
| ADDRESS | | CITY | ZIP | |
| 1975 S PARK RD | | Pembroke Park | 33009 | |



County: Broward

Website: http://dpep.broward.org/Enviros/default.aspx?PossePresentation=FacilityNumberSearch Go to this website and search using the facility number

for more site information.

Responsible Agency: Pollution Prevention, Remediation and Air Quality Division of Broward County

Type: Hazardous Material Sites

URL: http://dpep.broward.org/Enviros/default.aspx?PossePresentation=FacilitiesAdvancedSearch URL Instructions: Go to URL, enter Facility Number under EPD Site Number and Click Search.

Facility Number: 00836

Alternate Location: Not Reported

| DATABASE | STATUS | DISTANCE | ELEVATION | MAP ID |
|-----------------------|--------|--------------|---------------|------------------|
| County-Others-FL | Listed | 0.12 miles S | 5 ft | 471 |
| SITE NAME | | | MAPS | ID |
| SUPREME REFRIGERATION | | | <u>1, 3</u> | APCF-0000231-MDD |
| ADDRESS | | | CITY | ZIP |
| 1975A S PARK RD | | | PEMBROKE PARK | 33009 |

DETAILS

County: Miami-Dade

Responsible Agency: Miami-Dade Regulatory and Economic Resources Department URL: http://derm.miamidade.gov/NetFYI/cgi/NetFYICgi.EXE?METHOD=ViewLogin

URL Instruction: Go to URL click accept, click library search, click permitted facilities, filter work type group, search by ID

Agency ID: APCF-0000231-MDD

Facility ID: Not Reported FOLIO: Not Reported Permitted?: YES File Number: 0 Permit Status Code: 7

Permit Status: Facility no longer needs a permit or facility closed

Facility Type: Stratospheric Ozone Protection

Phone Number: Not Reported X-Coordinate: Not Reported Y-Coordinate: Not Reported

Agency Provided Longitude: Not Reported Agency Provided Latitude: Not Reported



| STATUS | DISTANCE | ELEVATION | MAP ID |
|--------------------------|---|--|---|
| Listed | 0.12 miles N | 8 ft | 472 |
| SITE NAME | | | ID |
| PUBLIX SUPER MARKET #432 | | <u>1</u> , <u>3</u> | 9809054 |
| ADDRESS | | CITY | ZIP |
| 3251 HOLLYWOOD BLVD | | | 33021 |
| | Listed SITE NAME X SUPER MARKET #432 ADDRESS | Listed 0.12 miles N SITE NAME X SUPER MARKET #432 ADDRESS | Listed 0.12 miles N 8 ft SITE NAME MAPS X SUPER MARKET #432 1, 3 ADDRESS CITY |

Facility Information

 $\label{local-control} \begin{tabular}{ll} URL: http://www.dep.state.fl.us/waste/categories/tanks/pages/first_inst.htm \\ URL Instructions: Go to URL, Open First Portal, and Search in Cover Page Report. \\ \end{tabular}$

Facility ID: 9809054 County: BROWARD

Facility Type: Fuel user/Non-retail (C)

DEP Contractor Owned: CTY Facility Status: OPEN

Facility Determination: Double Wall (DW)

Total Number of Tanks: 1

Total Number of Single Walled Tanks: 0
Total Number of Double Walled Tanks: 1
Total Number of Aboveground Storage Tanks: 1
Number of AST Single Walled Tanks: 0
Number of AST Double Walled Tanks: 1

Total Number of Underground Storage Tanks: 0 Number of UST Single Walled Tanks: 0 Number of UST Double Walled Tanks: 0

Additional Tank Information Tank location: Aboveground

Alias: 1 Gallons: 1000

Content: Emerg Generator Diesel (G)

Install Date: 03/01/2007
Tank Status: In Service (U)
More Details Link



| DATABASE | STATUS | DISTANCE | ELEVATION | MAP ID |
|--------------------------|--------|--------------|---------------------|---------|
| AST-FL | Listed | 0.12 miles N | 8 ft | 472 |
| SITE NAME | | | MAPS | ID |
| PUBLIX SUPER MARKET #432 | | | <u>1</u> , <u>3</u> | 9809054 |
| ADDRESS | | | CITY | ZIP |
| 3251 HOLLYWOOD BLVD | | | HOLLYWOOD | 33021 |

Facility and Tank

Oculus URL: http://depedms.dep.state.fl.us/Oculus/servlet/login?action=login

URL Instructions: Go to URL, Choose catalog of Storage Tanks, choose Search by Property, under Property, look for Facility-Site ID, enter Facility Id and

Search.

Facility ID: 9809054

County: 6

Facility Status: OPEN Facility Type: C

Type Description: Fuel user/Non-retail

DEP CO: C

Score: Not Reported

Score Effective Date: Not Reported Score When Ranked: Not Reported

Operator: Not Reported Phone: Not Reported

Name Changed: Not Reported Address Changed: Not Reported

Section: Not Reported Township: Not Reported Range: Not Reported

Primary Related Party ID: Not Reported Primary RP Role: Not Reported

RP Begin Date: Not Reported
RP Begin Date: Not Reported
RP Name: Not Reported
RP Address1: Not Reported
RP Address2: Not Reported
RP City: Not Reported
RP State: Not Reported



| DATABASE | STATUS | DISTANCE | ELEVATION | MAP ID |
|---------------------|----------------------------------|--------------|---------------------|--------------|
| County-AST-FL | Listed | 0.12 miles N | 8 ft | 472 |
| | SITE NAME | | | ID |
| Publix | Publix Super Markets, Inc. #0432 | | <u>1</u> , <u>3</u> | 11616-01-BRO |
| | ADDRESS | | CITY | ZIP |
| 3251 HOLLYWOOD BLVD | | | Hollywood | 33021 |
| DETAILS | | | | |

County: Broward

Responsible Agency: Pollution Prevention, Remediation and Air Quality Divisions of Broward County Website: http://dpep.broward.org/Enviros/default.aspx?PossePresentation=FacilitiesAdvancedSearch Website Instructions: Go to URL, under EPD Site Number enter Facility Number and Search.

Facility Number: 11616 DEP ID: 69809054

Alternate Location: Not Reported Tank Number: 11616-01

Install Date: 3/26/2007 9:33:52 AM

Tank Size: 1000 Construction: C. Steel

Content: G. Diesel; Emergency Generator

Status: U. In-Service Location: Above ground

| DATABASE | STATUS | DISTANCE | ELEVATION | MAP ID |
|---------------------|--------|--------------|---------------------|-----------|
| County-Others-FL | Listed | 0.12 miles N | 8 ft | 472 |
| SITE NAME | | | MAPS | ID |
| Target #0877 | | | <u>1</u> , <u>3</u> | 04436-BRO |
| ADDRESS | | CITY | ZIP | |
| 3251 HOLLYWOOD BLVD | | | Hollywood | 33021 |



County: Broward

Website: http://dpep.broward.org/Enviros/default.aspx?PossePresentation=FacilityNumberSearch Go to this website and search using the facility number

for more site information.

Responsible Agency: Pollution Prevention, Remediation and Air Quality Division of Broward County

Type: Hazardous Material Sites

URL: http://dpep.broward.org/Enviros/default.aspx?PossePresentation=FacilitiesAdvancedSearch URL Instructions: Go to URL, enter Facility Number under EPD Site Number and Click Search.

Facility Number: 04436

Alternate Location: Not Reported

| DATABASE | STATUS | DISTANCE | ELEVATION | MAP ID |
|----------------------------------|--------|--------------|---------------------|-----------|
| County-Others-FL | Listed | 0.12 miles N | 8 ft | 472 |
| SITE NAME | | | MAPS | ID |
| Publix Super Markets, Inc. #0432 | | | <u>1</u> , <u>3</u> | 11616-BRO |
| ADDRESS | | | CITY | ZIP |
| 3251 HOLLYWOOD BLVD | | | Hollywood | 33021 |

DETAILS

County: Broward

Website: http://dpep.broward.org/Enviros/default.aspx?PossePresentation=FacilityNumberSearch Go to this website and search using the facility number for more site information.

Responsible Agency: Pollution Prevention, Remediation and Air Quality Division of Broward County

Type: Hazardous Material Sites

URL: http://dpep.broward.org/Enviros/default.aspx?PossePresentation=FacilitiesAdvancedSearch URL Instructions: Go to URL, enter Facility Number under EPD Site Number and Click Search.

Facility Number: 11616

Alternate Location: Not Reported

| DATABASE | STATUS | DISTANCE | ELEVATION | MAP ID |
|--------------------------|--------|--------------|-----------|--------|
| ENF-Tanks-FL | Listed | 0.12 miles N | 8 ft | 472 |
| SITE NAME | | | MAPS | ID |
| PUBLIX SUPER MARKET #432 | | <u>1, 3</u> | 9809054 | |
| ADDRESS | | CITY | ZIP | |
| 3251 HOLLYWOOD BLVD | | HOLLYWOOD | 33021 | |



Facility ID: 9809054
County Name: Broward
Activity Office: TKBWNR
DEP Contractor Owned: C
Longitude: Not Reported
Latitude: Not Reported

Activity Name: Phone Conversation Activity Opened Date: 8/30/2016 Activity Closed Date: 8/30/2016 Evaluation Result: Satisfied Inspector Name: Mangin, Tom

Underground Storage Tank (UST): Not Reported Aboveground Storage Tank (AST): Not Reported

Mineral Acid Tank (MAT): Not Reported Project Description: Annual Compliance

Activity Name: Site Inspection
Activity Opened Date: 8/29/2007
Activity Closed Date: 8/29/2007
Evaluation Result: In Compliance
Inspector Name: Gillespie, Dennis
Underground Storage Tank (UST): 0
Aboveground Storage Tank (AST): 1
Mineral Acid Tank (MAT): 0

Project Description: Annual Compliance

Activity Name: Site Inspection

More Details Link

| DATABASE | STATUS | DISTANCE | ELEVATION | MAP ID |
|---------------------|--------|--------------|---------------------|--------------|
| HWM-FL | Listed | 0.12 miles N | 8 ft | 472 |
| SITE NAME | | | MAPS | ID |
| Target #T-0877 | | | <u>1</u> , <u>3</u> | FLR000066753 |
| ADDRESS | | | CITY | ZIP |
| 3251 Hollywood Blvd | | | Hollywood | 33021 |



Status URL: https://fldeploc.dep.state.fl.us/www_rcra/reports/genhistory.asp?epaid=FLR000066753&name=Target%20

Oculus URL: http://depedms.dep.state.fl.us/Oculus/servlet/login?action=login

Search URL Instructions: Go to URL, choose Catalog of Hazardous Waste, choose search by property, under property, look for Facility-Site ID, enter EPA

ID and search.

EPA ID: FLR000066753 Location ID: 157236 Site ID: 56957 Handler: LQG

District Office Code: SED District Office: Southeast District

County: 6

Contact: Steve Musser Phone: Not Reported OOIC: HANDL

Relation Feature: CENTR Facility Inspection Type: LQG-CEI Last Inspection Date: 7/24/2015

Status: REVIEWED Datum: HARN

Collection Method: DPHO
Collection Name: THORNTON_A
Collection Date: 10/3/2006

Collection Affiliate: DEPARTMENT OF ENVIRONMENTAL PROTECTION

Collection Program: HW Coordinate Accuracy: 4 Map Source: 2004 doqqs Map Scale: 2559

Verification Method: DPHO
More Details Link

| DATABASE | STATUS | DISTANCE | ELEVATION | MAP ID |
|---------------------|--------|--------------|-------------|--------------|
| RCRA-LQG-US | Listed | 0.12 miles N | 8 ft | 472 |
| SITE NAME | | | MAPS | ID |
| TARGET #T-0877 | | | <u>1, 3</u> | FLR000066753 |
| ADDRESS | | | CITY | ZIP |
| 3251 HOLLYWOOD BLVD | | | HOLLYWOOD | 330216904 |



Additional details may be found online using the following link:

http://oaspub.epa.gov/enviro/fii_query_dtl.disp_program_facility?pgm_sys_id_in=FLR000066753&pgm_sys_acrnm_in=RCRAINFO

Source Type: Notification Generator Status Universe: LQG

Generator Status: Large Quantity Generator NAICS1: DISCOUNT DEPARTMENT STORES

Active Site Indicator: H----

Owner Name: DAYTON HUDSON CORP Operator Name: TARGET CORPORATION

In Handler Universes: Y

In a Universe: Y

Short Term Generator: N
Importer Activity: N
Mixed Waste Generator: N
Transporter Activity: N
Transfer Facility: N
Recycler Activity: N
Onsite Burner Exemption: N
Furnace Exemption: N

Underground Injection Activity: N Receives Waste From Off-site: N

Universal Waste: N

Universal Waste Destination Facility: N

Used Oil Universe: NNNNNNN Federal Universal Waste: N

Active Site Federally Regulated TSDF: -----

Active Site Converter TSDF: -----

| DATABASE | STATUS | DISTANCE | ELEVATION | MAP ID |
|------------------|-------------------------------|--------------|---------------------|-----------|
| County-Others-FL | Listed | 0.12 miles N | 7 ft | 473 |
| | SITE NAME | | | ID |
| New C | New Cingular Wireless EOES-20 | | <u>1</u> , <u>3</u> | 06122-BRO |
| ADDRESS | | CITY | ZIP | |
| 450 N PARK RD | | Hollywood | 33021 | |



County: Broward

Website: http://dpep.broward.org/Enviros/default.aspx?PossePresentation=FacilityNumberSearch Go to this website and search using the facility number

for more site information.

Responsible Agency: Pollution Prevention, Remediation and Air Quality Division of Broward County

Type: Hazardous Material Sites

URL: http://dpep.broward.org/Enviros/default.aspx?PossePresentation=FacilitiesAdvancedSearch URL Instructions: Go to URL, enter Facility Number under EPD Site Number and Click Search.

Facility Number: 06122

Alternate Location: Not Reported

| DATABASE | STATUS | DISTANCE | ELEVATION | MAP ID |
|------------------|--|--------------|-----------|-----------|
| County-Others-FL | Listed | 0.12 miles N | 7 ft | 473 |
| | SITE NAME | | | ID |
| Verizon Wire | Verizon Wireless - Cargo Properties Building | | | 05993-BRO |
| ADDRESS | | | CITY | ZIP |
| 450 N PARK RD | | | Hollywood | 33021 |

DETAILS

County: Broward

Website: http://dpep.broward.org/Enviros/default.aspx?PossePresentation=FacilityNumberSearch Go to this website and search using the facility number for more site information.

Responsible Agency: Pollution Prevention, Remediation and Air Quality Division of Broward County

Type: Hazardous Material Sites

URL: http://dpep.broward.org/Enviros/default.aspx?PossePresentation=FacilitiesAdvancedSearch URL Instructions: Go to URL, enter Facility Number under EPD Site Number and Click Search.

Facility Number: 05993

Alternate Location: Not Reported

| DATABASE | STATUS | DISTANCE | ELEVATION | MAP ID |
|--------------------------------------|--------|--------------|-----------|--------|
| County-Others-FL | Listed | 0.12 miles N | 7 ft | 473 |
| SITE NAME | | | MAPS | ID |
| Sprint MI60XC218-Union Planters Bank | | <u>1, 3</u> | 11088-BRO | |
| ADDRESS | | CITY | ZIP | |
| 450 N PARK RD | | Hollywood | 33021 | |



County: Broward

Website: http://dpep.broward.org/Enviros/default.aspx?PossePresentation=FacilityNumberSearch Go to this website and search using the facility number

for more site information.

Responsible Agency: Pollution Prevention, Remediation and Air Quality Division of Broward County

Type: Hazardous Material Sites

URL: http://dpep.broward.org/Enviros/default.aspx?PossePresentation=FacilitiesAdvancedSearch URL Instructions: Go to URL, enter Facility Number under EPD Site Number and Click Search.

Facility Number: 11088

Alternate Location: Not Reported

| DATABASE | STATUS | DISTANCE | ELEVATION | MAP ID |
|------------------|-----------------------|--------------|-----------|-----------|
| County-Others-FL | Listed | 0.12 miles N | 7 ft | 473 |
| | SITE NAME | | | ID |
| Re | Regions Bank Building | | | 01884-BRO |
| ADDRESS | | | CITY | ZIP |
| 450 N PARK RD | | | Hollywood | 33021 |

DETAILS

County: Broward

Website: http://dpep.broward.org/Enviros/default.aspx?PossePresentation=FacilityNumberSearch Go to this website and search using the facility number for more site information.

Responsible Agency: Pollution Prevention, Remediation and Air Quality Division of Broward County

Type: Hazardous Material Sites

URL: http://dpep.broward.org/Enviros/default.aspx?PossePresentation=FacilitiesAdvancedSearch URL Instructions: Go to URL, enter Facility Number under EPD Site Number and Click Search.

Facility Number: 01884

Alternate Location: Not Reported

| DATABASE | STATUS | DISTANCE | ELEVATION | MAP ID |
|--------------------------------|--------|---------------------|-----------|--------|
| AST-FL | Listed | 0.13 miles W | 10 ft | 474 |
| SITE NAME | | | MAPS | ID |
| HOLLYWOOD CITY-CENTRAL FUELING | | <u>1</u> , <u>3</u> | 8622377 | |
| ADDRESS | | | CITY | ZIP |
| 1600 S PARK RD | | HOLLYWOOD | 33021 | |



Facility and Tank

Oculus URL: http://depedms.dep.state.fl.us/Oculus/servlet/login?action=login

URL Instructions: Go to URL, Choose catalog of Storage Tanks, choose Search by Property, under Property, look for Facility-Site ID, enter Facility Id and

Search.

Facility ID: 8622377

County: 6

Facility Status: OPEN Facility Type: H

Type Description: Local Government

DEP CO: P Score: 11

Score Effective Date: 1/6/1998 Score When Ranked: Not Reported

Operator: VICTOR HINDS Phone: (954)967-4555 Name Changed: 4/12/1999 Address Changed: 3/4/2011

Section: 17 Township: 51 Range: 42

Primary Related Party ID: 10266
Primary RP Role: ACCOUNT OWNER

RP Begin Date: 7/12/2002 RP Name: HOLLYWOOD CITY RP Address1: PO BOX 229045

RP Address2: ATTN: JERMAINE EWING #119

RP City: HOLLYWOOD

RP State: FL

| DATABASE | STATUS | DISTANCE | ELEVATION | MAP ID |
|--------------------------------|--------|--------------|---------------------|--------------|
| CERCLIS-Archived-US | Listed | 0.13 miles W | 10 ft | 474 |
| SITE NAME | | | MAPS | ID |
| HOLLYWOOD INCINERATOR ASH DUMP | | | <u>1</u> , <u>3</u> | FLD981003452 |
| ADDRESS | | | CITY | ZIP |
| 1600 S PARK RD | | | HOLLYWOOD | 33024 |



Program and Facility Information

EPA ID: FLD981003452

Site ID: 401012 Region: 4

County: BROWARD

Street Address 2: Not Reported Congressional District: 14 FIPS Code: 12011

NPL Status: Not on the NPL

Federal Facility?: N

Non NPL Status: NFRAP-Site does not qualify for the NPL based on existing information

Agency Provided Latitude: Not Reported Agency Provided Longitude: Not Reported

Additional Information Site ID: 401012 Region Code: 4

Site Parent ID: Not Reported Parent Site Name: Not Reported

RAT Code: DS Action Code ID: 1

Action Short Name: DISCVRY Start Date: Not Reported Completion Date: 3/21/1985 Lead Type: EPA Fund Action Qualifier: Not Reported More Details Link

| DATABASE | STATUS | DISTANCE | ELEVATION | MAP ID |
|------------------|---------------------------|--------------|-----------|-----------|
| County-Others-FL | Listed | 0.13 miles W | 10 ft | 474 |
| | SITE NAME | | | ID |
| HOLLYV | HOLLYWOOD INCINERATOR & A | | | 0251B-BRO |
| ADDRESS | | | CITY | ZIP |
| 1600 S PARK RD | | | Hollywood | 33021 |



County: Broward

Responsible Agency: Pollution Prevention Remediation and Air Quality Division of Broward County

Report Type: Semi-Annual Inventory Report on Contaminated Locations

Site Number: 0251B Site Number Big: NF-0251B

Job ID: 16106434

DEP Facility Number: Not Reported

Program Type: NF

Facility Type: Not Reported Pollutant: Unknown Lead Agency: DEP

Active: Y

X-Coordinate: 926474.505650298 Y-Coordinate: 605314.348533585

Agency Provided Longitude: -80.1770614291 Agency Provided Latitude: -80.1770614291

| DATABASE | STATUS | DISTANCE | ELEVATION | MAP ID |
|------------------|---|--------------|-----------|-----------|
| County-Others-FL | Listed | 0.13 miles W | 10 ft | 474 |
| | SITE NAME | | | ID |
| Broward Cour | Broward County WWS Hollywood Interconnect | | | 01816-BRO |
| ADDRESS | | | CITY | ZIP |
| 1600 S PARK RD | | | Hollywood | 33021 |

DETAILS

County: Broward

Website: http://dpep.broward.org/Enviros/default.aspx?PossePresentation=FacilityNumberSearch Go to this website and search using the facility number for more site information.

Responsible Agency: Pollution Prevention, Remediation and Air Quality Division of Broward County

Type: Hazardous Material Sites

URL: http://dpep.broward.org/Enviros/default.aspx?PossePresentation=FacilitiesAdvancedSearch URL Instructions: Go to URL, enter Facility Number under EPD Site Number and Click Search.

Facility Number: 01816

Alternate Location: PEMBROKE RD & PARK RD

954-497-3616 (Jack)



| DATABASE | STATUS | DISTANCE | ELEVATION | MAP ID | |
|------------------|--------------------------------------|--------------|-----------|-----------|--|
| County-Others-FL | Listed | 0.13 miles W | 10 ft | 474 | |
| | SITE NAME | | | ID | |
| City of Ho | City of Hollywood - Fleet Management | | | 01312-BRO | |
| | ADDRESS | | | ZIP | |
| 1600 S PARK RD | | | Hollywood | 33021 | |
| | DETAILS | | | | |

County: Broward

Website: http://dpep.broward.org/Enviros/default.aspx?PossePresentation=FacilityNumberSearch Go to this website and search using the facility number for more site information.

Responsible Agency: Pollution Prevention, Remediation and Air Quality Division of Broward County

Type: Hazardous Material Sites

URL: http://dpep.broward.org/Enviros/default.aspx?PossePresentation=FacilitiesAdvancedSearch URL Instructions: Go to URL, enter Facility Number under EPD Site Number and Click Search.

Facility Number: 01312

Alternate Location: Not Reported

| DATABASE | STATUS | DISTANCE | ELEVATION | MAP ID |
|----------------|--------------------------------------|--------------|-----------|--------------|
| County-UST-FL | Listed | 0.13 miles W | 10 ft | 474 |
| SITE NAME | | | MAPS | ID |
| City of Ho | City of Hollywood - Fleet Management | | | 01312-06-BRO |
| ADDRESS | | | CITY | ZIP |
| 1600 S PARK RD | | | Hollywood | 33021 |



County: Broward

Responsible Agency: Pollution Prevention, Remediation and Air Quality Divisions of Broward County Website: http://dpep.broward.org/Enviros/default.aspx?PossePresentation=FacilitiesAdvancedSearch Website Instructions: Go to URL, under EPD Site Number enter Facility Number and Search.

Facility Number: 01312 DEP ID: 68622377

Alternate Location: Not Reported Tank Number: 01312-06 Install Date: 9/1/1987 Tank Size: 10000

Construction: E. Fiberglass Content: D. Vehicular Diesel Status: B. Removed From Site Location: Underground

| DATABASE | STATUS | DISTANCE | ELEVATION | MAP ID |
|----------------|--------------------------------------|--------------|-----------|--------------|
| County-UST-FL | Listed | 0.13 miles W | 10 ft | 474 |
| | SITE NAME | | | ID |
| City of Ho | City of Hollywood - Fleet Management | | | 01312-05-BRO |
| ADDRESS | | | CITY | ZIP |
| 1600 S PARK RD | | | Hollywood | 33021 |

DETAILS

County: Broward

Responsible Agency: Pollution Prevention, Remediation and Air Quality Divisions of Broward County Website: http://dpep.broward.org/Enviros/default.aspx?PossePresentation=FacilitiesAdvancedSearch Website Instructions: Go to URL, under EPD Site Number enter Facility Number and Search.

Facility Number: 01312 DEP ID: 68622377

Alternate Location: Not Reported Tank Number: 01312-05 Install Date: 9/1/1987 Tank Size: 10000

Construction: E. Fiberglass Content: B. Unleaded Gasoline Status: B. Removed From Site Location: Underground



| DATABASE | STATUS | DISTANCE | ELEVATION | MAP ID |
|----------------|--------------------------------------|--------------|-----------|--------------|
| County-UST-FL | Listed | 0.13 miles W | 10 ft | 474 |
| | SITE NAME | | | ID |
| City of Ho | City of Hollywood - Fleet Management | | | 01312-04-BRO |
| | ADDRESS | | | ZIP |
| 1600 S PARK RD | | | Hollywood | 33021 |
| DETAILS | | | | |

County: Broward

Responsible Agency: Pollution Prevention, Remediation and Air Quality Divisions of Broward County Website: http://dpep.broward.org/Enviros/default.aspx?PossePresentation=FacilitiesAdvancedSearch Website Instructions: Go to URL, under EPD Site Number enter Facility Number and Search.

Facility Number: 01312 DEP ID: 68622377

Alternate Location: Not Reported Tank Number: 01312-04 Install Date: 9/1/1987 Tank Size: 10000

Construction: E. Fiberglass Content: D. Vehicular Diesel Status: B. Removed From Site Location: Underground

| DATABASE | STATUS | DISTANCE | ELEVATION | MAP ID |
|--------------------------------------|-----------|--------------|---------------------|--------------|
| County-UST-FL | Listed | 0.13 miles W | 10 ft | 474 |
| | SITE NAME | | | ID |
| City of Hollywood - Fleet Management | | | <u>1</u> , <u>3</u> | 01312-03-BRO |
| ADDRESS | | | CITY | ZIP |
| 1600 S PARK RD | | | Hollywood | 33021 |



County: Broward

Responsible Agency: Pollution Prevention, Remediation and Air Quality Divisions of Broward County Website: http://dpep.broward.org/Enviros/default.aspx?PossePresentation=FacilitiesAdvancedSearch Website Instructions: Go to URL, under EPD Site Number enter Facility Number and Search.

Facility Number: 01312 DEP ID: 68622377

Alternate Location: Not Reported Tank Number: 01312-03 Install Date: 8/6/1997 Tank Size: 10000

Construction: E. Fiberglass Content: D. Vehicular Diesel Status: U. In-Service Location: Underground

| DATABASE | STATUS | DISTANCE | ELEVATION | MAP ID |
|----------------|--------------------------------------|--------------|-----------|--------------|
| County-UST-FL | Listed | 0.13 miles W | 10 ft | 474 |
| | SITE NAME | | | ID |
| City of Ho | City of Hollywood - Fleet Management | | | 01312-02-BRO |
| ADDRESS | | | CITY | ZIP |
| 1600 S PARK RD | | | Hollywood | 33021 |

DETAILS

County: Broward

Responsible Agency: Pollution Prevention, Remediation and Air Quality Divisions of Broward County Website: http://dpep.broward.org/Enviros/default.aspx?PossePresentation=FacilitiesAdvancedSearch Website Instructions: Go to URL, under EPD Site Number enter Facility Number and Search.

Facility Number: 01312 DEP ID: 68622377

Alternate Location: Not Reported Tank Number: 01312-02 Install Date: 8/6/1997

Tank Size: 10000 Construction: E. Fiberglass

Content: B. Unleaded Gasoline

Status: U. In-Service Location: Underground



| DATABASE | STATUS | DISTANCE | ELEVATION | MAP ID | |
|----------------|--------------------------------------|--------------|-----------|--------------|--|
| County-UST-FL | Listed | 0.13 miles W | 10 ft | 474 | |
| | SITE NAME | | | ID | |
| City of Ho | City of Hollywood - Fleet Management | | | 01312-01-BRO | |
| | ADDRESS | | | ZIP | |
| 1600 S PARK RD | | | Hollywood | 33021 | |
| DETAILS | | | | | |

County: Broward

Responsible Agency: Pollution Prevention, Remediation and Air Quality Divisions of Broward County Website: http://dpep.broward.org/Enviros/default.aspx?PossePresentation=FacilitiesAdvancedSearch Website Instructions: Go to URL, under EPD Site Number enter Facility Number and Search.

Facility Number: 01312 DEP ID: 68622377

Alternate Location: Not Reported Tank Number: 01312-01 Install Date: 8/6/1997 Tank Size: 10000

Construction: E. Fiberglass Content: B. Unleaded Gasoline

Status: U. In-Service Location: Underground

| DATABASE | STATUS | DISTANCE | ELEVATION | MAP ID |
|--------------------------------|--------|---------------------|-----------|--------|
| ENF-Tanks-FL | Listed | 0.13 miles W | 10 ft | 474 |
| SITE NAME | | | MAPS | ID |
| HOLLYWOOD CITY-CENTRAL FUELING | | <u>1</u> , <u>3</u> | 8622377 | |
| ADDRESS | | CITY | ZIP | |
| 1600 S PARK RD | | HOLLYWOOD | 33021 | |



Facility ID: 8622377
County Name: Broward
Activity Office: TKBWNR
DEP Contractor Owned: N
Longitude: -80.1769444444444
Latitude: 25.9969444444444
Activity Name: Legacy

Activity Opened Date: 2/19/1999 Activity Closed Date: 4/16/1999

Evaluation Result: Minor Out of Compliance

Inspector Name: Fields, Leslie Underground Storage Tank (UST): 3 Aboveground Storage Tank (AST): 0 Mineral Acid Tank (MAT): Not Reported Project Description: Annual Compliance

Activity Name: Legacy

Activity Opened Date: 2/25/1999
Activity Closed Date: 5/6/1999
Evaluation Result: In Compliance
Inspector Name: Canady, Abubakr K.
Underground Storage Tank (UST): 3
Aboveground Storage Tank (AST): 0
Mineral Acid Tank (MAT): Not Reported
Project Description: Annual Compliance

Activity Name: Legacy

More Details Link

| DATABASE | STATUS | DISTANCE | ELEVATION | MAP ID |
|--------------------------------|--------|---------------------|-----------|--------|
| Hist-ENF-Tanks-FL | Listed | 0.13 miles W | 10 ft | 474 |
| SITE NAME | | MAPS | ID | |
| Hollywood City-Central Fueling | | <u>1</u> , <u>3</u> | 8622377 | |
| ADDRESS | | CITY | ZIP | |
| 1600 S PARK RD | | HOLLYWOOD | 33021 | |



Project Num and Description Details: 221948 Compliance Assurance Hist-ENF-Tanks-FL ID: c14a9c15-f6e4-4635-abdd-9817151a59d4 Activity Code Description Detail: TCI Tank Annual Compliance Inspection

Date Done Detail: 04-12-2006 Evaluation Detail: In-Compliance

Fac Name Detail: Hollywood City-Central Fueling

Hist-ENF-Tanks-FL ID: c615c7fb-830d-4a4a-85b7-211c255568d8 Activity Code Description Detail: TCI Tank Annual Compliance Inspection

Date Done Detail: 01-22-2004 Evaluation Detail: In-Compliance

Fac Name Detail: Hollywood City-Central Fueling

Hist-ENF-Tanks-FL ID: 65d3bca8-b0b9-4932-860a-b1e9467a18f2 Activity Code Description Detail: TCI Tank Annual Compliance Inspection

Date Done Detail: 01-26-2005 Evaluation Detail: In-Compliance

Fac Name Detail: Hollywood City-Central Fueling

| DATABASE | STATUS | DISTANCE | ELEVATION | MAP ID |
|-----------------------------------|----------------------------------|---------------------|-----------|--------|
| Hist-SWF-FL | CLOSED, WITH GW MONITORING(K) | 0.13 miles W | 10 ft | 474 |
| SITE NAME | | | MAPS | ID |
| CITY OF HOLLYWOOD ASH INCINERATOR | | <u>1</u> , <u>3</u> | 53351 | |
| ADDRESS | | CITY | ZIP | |
| 1600 SOUTH PARK ROAD | | HOLLYWOOD | 33020 | |



County: BROWARD District: SED Section: 20 Township: 51S Range: 42E

Responsible Authority Name: CITY OF HOLLYWOOD Responsible Authority Address: P O BOX 2207 Responsible Authority City: HOLLYWOOD

Responsible Authority State: FL Responsible Authority Zip: 33022

Responsible Phone Number: Not Reported

Email Address: Not Reported
Site Supervisor Name: Not Reported
Site Supervisor Address: Not Reported
Site Supervisor City: Not Reported
Site Supervisor State: Not Reported
Site Supervisor Zip: Not Reported

Site Supervisor Phone Number: Not Reported

Email Address1: Not Reported

Land Owner Name: CITY OF HOLLYWOOD Land Owner Address: P O BOX 2207 Land Owner City: HOLLYWOOD

Land Owner State: FL Land Owner Zip: 33022

Land Owner Phone Number: Not Reported Class Type: PROCESSING FACILITY Class Description: INCINERATION

| DATABASE | STATUS | DISTANCE | ELEVATION | MAP ID |
|-------------------|-------------|---------------------|-----------|--------|
| Hist-SWF-FL | INACTIVE(I) | 0.13 miles W | 10 ft | 474 |
| SITE NAME | | MAPS | ID | |
| CITY OF HOLLYWOOD | | <u>1</u> , <u>3</u> | 95971 | |
| ADDRESS | | CITY | ZIP | |
| 1600 S PARK RD | | HOLLYWOOD | 33021 | |



County: BROWARD District: SED

Section: Not Reported Township: Not Reported Range: Not Reported

Responsible Authority Name: Not Reported Responsible Authority Address: Not Reported Responsible Authority City: Not Reported Responsible Authority State: Not Reported Responsible Authority Zip: Not Reported Responsible Phone Number: Not Reported

Email Address: Not Reported
Site Supervisor Name: Not Reported
Site Supervisor Address: Not Reported
Site Supervisor City: Not Reported
Site Supervisor State: Not Reported
Site Supervisor Zip: Not Reported

Site Supervisor Phone Number: Not Reported

Email Address1: Not Reported Land Owner Name: Not Reported Land Owner Address: Not Reported Land Owner City: Not Reported Land Owner State: Not Reported Land Owner Zip: Not Reported

Land Owner Phone Number: Not Reported Class Type: PROCESSING FACILITY Class Description: WASTE TIRE COLLECTOR

| DATABASE | STATUS | DISTANCE | ELEVATION | MAP ID |
|--------------------------------|--------|---------------------|-----------|--------|
| Lust-Closed-FL | Closed | 0.13 miles W | 10 ft | 474 |
| SITE NAME | | MAPS | ID | |
| HOLLYWOOD CITY-CENTRAL FUELING | | <u>1</u> , <u>3</u> | 8622377 | |
| ADDRESS | | CITY | ZIP | |
| 1600 S PARK RD | | HOLLYWOOD | 33021 | |



Discharge Information

Oculus URL: http://depedms.dep.state.fl.us/Oculus/servlet/login?action=login

URL Instructions: Go to URL, Choose catalog of Storage Tanks, choose Search by Property, under Property, look for Facility-Site ID, enter Facility Id and

Search.

Facility ID: 8622377 District: SED County Code: 6

County Name: BROWARD Facility Status: OPEN Facility Type: H

Facility Type Description: Local Government Discharge Combined With: Not Reported

Discharge Date: 10/2/1986

Discharge Cleanup Status: NFA - NFA COMPLETE

Discharge Cleanup Status Date: 1/11/1996 Cleanup Work Status: COMPLETED

Cleanup Required: R - CLEANUP REQUIRED

Information Source: E - EDI Other Source: Not Reported Eligibility Indicator: E - ELIGIBLE Site Mgr: VANLANDIN_DS Site Mgr End Date: 1/3/1996

Tank Office: PCLP6 - BROWARD CNTY ENVIRONMENTAL PROTECTION DEPT

Rank: Not Reported

SCORE: 11

Score Effective Date: 1/6/1998

Discharge Combined With: Not Reported

| DATABASE | STATUS | DISTANCE | ELEVATION | MAP ID |
|-----------------------------------|----------|---------------------|-----------|--------|
| SWF-FL | Inactive | 0.13 miles W | 10 ft | 474 |
| SITE NAME | | | MAPS | ID |
| CITY OF HOLLYWOOD ASH INCINERATOR | | <u>1</u> , <u>3</u> | 53351 | |
| ADDRESS | | CITY | ZIP | |
| 1600 SOUTH PARK ROAD | | HOLLYWOOD | 33020 | |



URL:

DETAILS

Solid Waste Facilities URL Links

Test Site Inventory Report URL: https://fldeploc.dep.state.fl.us/www_wacs/Reports/SW_Testsite_Inventory_Options.asp?txtFacility=53351

Test Site Result URL: https://fldeploc.dep.state.fl.us/www_wacs/Reports/SW_Facility_Testsite_Results_Date.asp?txtFacility=53351

Regulatory Comparison Report

 $https://fldeploc.dep.state.fl.us/www_wacs/Reports/SW_Facility_Testsite_Results_Analysis_Compliance_Main_2.asp?facilityid=53351$

Facility Activities URL: https://fldeploc.dep.state.fl.us/www_wacs/Reports/SW_Facility_Activity.asp?wacsid=53351
GIS Map URL: http://ca.dep.state.fl.us/mapdirect/?focus=solidwaste&zoom=query&querytype=swacs&queryvalues=53351

Documents in OCULUS URL: https://fldeploc.dep.state.fl.us/WWW_WACS/REPORTS/SW_Facility_Docs.asp?wacsid=53351

 $PA\ Permits\ URL:\ https://fldeploc.dep.state.fl.us/www_wacs/Reports/SW_Facility_PA_Permit_Inventory.asp?facilityid=53351$

Search URL: http://depedms.dep.state.fl.us/Oculus/servlet/login

Search URL Instructions: Go to URL, Click on Public Log in, Search by Solid Waste and Enter ID for Facility.

Solid Waste Facilities Information

County: BROWARD District: SED Facility ID: 53351 Section: 20 Township: 51S

Range: 42E

Responsible Authority Name: CITY OF HOLLYWOOD Responsible Authority Address: P O BOX 2207 Responsible Authority City: HOLLYWOOD

Responsible Authority State: FL Responsible Authority Zip: 33022 Responsible Authority Phone Number:

| DATABASE | STATUS | DISTANCE | ELEVATION | MAP ID |
|-------------------|--------|---------------------|-----------|--------|
| SWF-FL | Listed | 0.13 miles W | 10 ft | 474 |
| SITE NAME | | MAPS | ID | |
| CITY OF HOLLYWOOD | | <u>1</u> , <u>3</u> | 95971 | |
| ADDRESS | | CITY | ZIP | |
| 1600 S PARK RD | | HOLLYWOOD | 33021 | |



URL:

DETAILS

Solid Waste Facilities URL Links

Test Site Inventory Report URL: https://fldeploc.dep.state.fl.us/www_wacs/Reports/SW_Testsite_Inventory_Options.asp?txtFacility=95971

Test Site Result URL: https://fldeploc.dep.state.fl.us/www_wacs/Reports/SW_Facility_Testsite_Results_Date.asp?txtFacility=95971

Regulatory Comparison Report

https://fldeploc.dep.state.fl.us/www_wacs/Reports/SW_Facility_Testsite_Results_Analysis_Compliance_Main_2.asp?facilityid=95971

 $Facility\ Activities\ URL:\ https://fldeploc.dep.state.fl.us/www_wacs/Reports/SW_Facility_Activity.asp?wacsid=95971$

GIS Map URL: http://ca.dep.state.fl.us/mapdirect/?focus=solidwaste&zoom=query&querytype=swacs&queryvalues=95971

Documents in OCULUS URL: https://fldeploc.dep.state.fl.us/WWW_WACS/REPORTS/SW_Facility_Docs.asp?wacsid=95971

PA Permits URL: https://fldeploc.dep.state.fl.us/www_wacs/Reports/SW_Facility_PA_Permit_Inventory.asp?facilityid=95971

Search URL: http://depedms.dep.state.fl.us/Oculus/servlet/login

Search URL Instructions: Go to URL, Click on Public Log in, Search by Solid Waste and Enter ID for Facility.

Solid Waste Facilities Information

County: BROWARD
District: SED
Facility ID: 95971
Section: Not Reported
Township: Not Reported
Range: Not Reported

Responsible Authority Name: Not Reported
Responsible Authority Address: Not Reported
Responsible Authority City: Not Reported
Responsible Authority State: Not Reported
Responsible Authority Zip: Not Reported
Responsible Authority Phone Number:
Responsible Authority Email Address:
Site Supervisor Name: Not Reported

| DATABASE | STATUS | DISTANCE | ELEVATION | MAP ID |
|-----------------------------------|--------|---------------------|-----------|--------|
| SWLF-US | Listed | 0.13 miles W | 10 ft | 474 |
| SITE NAME | | MAPS | ID | |
| CITY OF HOLLYWOOD ASH INCINERATOR | | <u>1</u> , <u>3</u> | 3711 | |
| ADDRESS | | CITY | ZIP | |
| 1600 SOUTH PARK ROAD | | HOLLYWOOD | 33021 | |



Facility Object ID: 3711 Facility ID: 12661

FRS Registry ID: NOT AVAILABLE

Permit Number: 53351 County FIPS Code: 12011 Facility County: BROWARD Facility Country: USA

Facility Address 2: NOT AVAILABLE
Facility Zip Plus 4 Digits: NOT AVAILABLE

Facility Type: TRANSFER

Status: OPEN

Status Date: NOT AVAILABLE
Closed Date: NOT AVAILABLE
Owner Name: CITY OF HOLLYWOOD
Telephone Number: NOT AVAILABLE

NAICS Code: 562111

NAICS Description: WASTE TRANSFER STATIONS

Methodology Used to Validate Geospatial Location: IMAGERY/OTHER Date when Geospatial Location was Last Validated: 2015-10-16T00:00:00.000Z

Website: NOT AVAILABLE

Source: http://www.dep.state.fl.us/waste/categories/solid_waste/

Source Date: 10/14/2015

Agency Provided Latitude: 25.998198 Agency Provided Longitude: -80.177699

| DATABASE | STATUS | DISTANCE | ELEVATION | MAP ID |
|--------------------------------|--------|--------------|-----------|--------|
| UST2-FL | Listed | 0.13 miles W | 10 ft | 474 |
| SITE NAME | | MAPS | ID | |
| HOLLYWOOD CITY-CENTRAL FUELING | | <u>1, 3</u> | 8622377 | |
| ADDRESS | | CITY | ZIP | |
| 1600 S PARK RD | | HOLLYWOOD | 33021 | |



Facility Information

URL: http://www.dep.state.fl.us/waste/categories/tanks/pages/first_inst.htm URL Instructions: Go to URL, Open First Portal, and Search in Cover Page Report.

Facility ID: 8622377 County: BROWARD

Facility Type: Local Government (H) DEP Contractor Owned: PND

Facility Status: OPEN

Facility Determination: Double Wall (DW)

Total Number of Tanks: 3

Total Number of Single Walled Tanks: 0
Total Number of Double Walled Tanks: 3
Total Number of Aboveground Storage Tanks: 0
Number of AST Single Walled Tanks: 0
Number of AST Double Walled Tanks: 0
Total Number of Underground Storage Tanks: 3
Number of UST Single Walled Tanks: 0
Number of UST Double Walled Tanks: 3

Additional Tank Information Tank location: Underground

Alias: 12 Gallons: 10000

Content: Unleaded Gas (B)
Install Date: 07/01/1997
Tank Status: In Service (U)
More Details Link

| DATABASE | STATUS | DISTANCE | ELEVATION | MAP ID |
|--------------------------------|--------|--------------|---------------------|---------|
| UST-FL | Listed | 0.13 miles W | 10 ft | 474 |
| SITE NAME | | | MAPS | ID |
| HOLLYWOOD CITY-CENTRAL FUELING | | | <u>1</u> , <u>3</u> | 8622377 |
| ADDRESS | | | CITY | ZIP |
| 1600 S PARK RD | | | HOLLYWOOD | 33021 |



Facility and Tank

Oculus URL: http://depedms.dep.state.fl.us/Oculus/servlet/login?action=login

URL Instructions: Go to URL, Choose catalog of Storage Tanks, choose Search by Property, under Property, look for Facility-Site ID, enter Facility Id and

Search.

Facility ID: 8622377 COUNTY: 6 Facility Status: OPEN

Type Description: Local Government

DEP CO: P Score: 11

Facility Type: H

Score Effective Date: 1/6/1998 Score When Ranked: Not Reported

Operator: VICTOR HINDS Phone: (954)967-4555 Name Changed: 4/12/1999 Address Changed: 3/4/2011

Section: 17 Township: 51 Range: 42

Primary Related Party ID: 10266
Primary RP Role: ACCOUNT OWNER

RP Begin Date: 7/12/2002 RP Name: HOLLYWOOD CITY RP Address1: PO BOX 229045

RP Address2: ATTN: JERMAINE EWING #119

RP City: HOLLYWOOD

RP State: FL

| DATABASE | STATUS | DISTANCE | ELEVATION | MAP ID |
|---------------------|--------|--------------|---------------------|-------------|
| CF-FL | Listed | 0.13 miles S | 6 ft | 475 |
| SITE NAME | | | MAPS | ID |
| KELSEY PROPERTY | | | <u>1</u> , <u>3</u> | 00000000201 |
| ADDRESS | | | CITY | ZIP |
| 1983 - 1985 PARK RD | | | PEMBROKE PARK | |



Program Site ID: 000000000201 Name: KELSEY PROPERTY Program Area: State Funded HW

Office / District: SWD County: Broward

Offsite Contamination: Not Reported Project Manager: UNASSIGNED_STATE

Priority Score: Not Reported Remediation Status: Proposed Date Known Off-Site: Not Reported

Datum: Not Reported

Collection Method: Not Reported Program Eligible? (Y/N): Not Reported Program Ineligible? (Y/N): Not Reported

Agency Provided Longitude: 0 Agency Provided Latitude: 0

| DATABASE | STATUS | DISTANCE | ELEVATION | MAP ID |
|--------------------------|--------|--------------|---------------------|-----------|
| County-Others-FL | Listed | 0.13 miles S | 6 ft | 475 |
| SITE NAME | | | MAPS | ID |
| Care Auto Paint and Body | | | <u>1</u> , <u>3</u> | 04612-BRO |
| ADDRESS | | | CITY | ZIP |
| 1985 S PARK RD | | | Pembroke Park | 33009 |

DETAILS

County: Broward

Website: http://dpep.broward.org/Enviros/default.aspx?PossePresentation=FacilityNumberSearch Go to this website and search using the facility number for more site information.

Responsible Agency: Pollution Prevention, Remediation and Air Quality Division of Broward County

Type: Hazardous Material Sites

URL: http://dpep.broward.org/Enviros/default.aspx?PossePresentation=FacilitiesAdvancedSearch URL Instructions: Go to URL, enter Facility Number under EPD Site Number and Click Search.

Facility Number: 04612



| DATABASE | STATUS | DISTANCE | ELEVATION | MAP ID |
|------------------|--------------------------|---------------|---------------------|----------|
| County-Others-FL | Listed | 0.13 miles S | 6 ft | 475 |
| SITE NAME | | | MAPS | ID |
| ALL W | ALL WEATHER CONTROL, INC | | <u>1</u> , <u>3</u> | 3651-BRO |
| | ADDRESS | | CITY | ZIP |
| 1983 PARK RD | | Pembroke Park | 33009 | |
| DETAILS | | | | |

County: Broward

Responsible Agency: Pollution Prevention Remediation and Air Quality Division of Broward County

Report Type: Semi-Annual Inventory Report on Contaminated Locations

Site Number: 3651 Site Number Big: NF-3651 Job ID: 16173642

DEP Facility Number: Not Reported

Program Type: NF Facility Type: Other Pollutant: Organic Metals Lead Agency: DEP

Active: Y

X-Coordinate: 928539.300669101 Y-Coordinate: 604290.63829871

Agency Provided Longitude: -80.1707955571 Agency Provided Latitude: -80.1707955571

| DATABASE | STATUS | DISTANCE | ELEVATION | MAP ID |
|------------------------------|--------|---------------|---------------------|--------------|
| County-AST-FL | Listed | 0.14 miles W | 10 ft | 476 |
| SITE NAME | | | MAPS | ID |
| Local 10 - WPLG TV | | | <u>1</u> , <u>3</u> | 12115-01-BRO |
| ADDRESS | | CITY | ZIP | |
| 3401 W HALLANDALE BEACH BLVD | | Pembroke Park | 33023 | |



County: Broward

Responsible Agency: Pollution Prevention, Remediation and Air Quality Divisions of Broward County Website: http://dpep.broward.org/Enviros/default.aspx?PossePresentation=FacilitiesAdvancedSearch

Website Instructions: Go to URL, under EPD Site Number enter Facility Number and Search.

Facility Number: 12115 DEP ID: 69810993

Alternate Location: Not Reported Tank Number: 12115-01

Install Date: 2/6/2009 4:56:26 PM

Tank Size: 6000 Construction: C. Steel

Content: G. Diesel; Emergency Generator

Status: U. In-Service Location: Above ground

| DATABASE | STATUS | DISTANCE | ELEVATION | MAP ID |
|------------------------------|--------|---------------|---------------------|-----------|
| County-Others-FL | Listed | 0.14 miles W | 10 ft | 476 |
| SITE NAME | | | MAPS | ID |
| Local 10 - WPLG TV | | | <u>1</u> , <u>3</u> | 12115-BRO |
| ADDRESS | | | CITY | ZIP |
| 3401 W HALLANDALE BEACH BLVD | | Pembroke Park | 33023 | |

DETAILS

County: Broward

Website: http://dpep.broward.org/Enviros/default.aspx?PossePresentation=FacilityNumberSearch Go to this website and search using the facility number

for more site information.

Responsible Agency: Pollution Prevention, Remediation and Air Quality Division of Broward County

Type: Hazardous Material Sites

URL: http://dpep.broward.org/Enviros/default.aspx?PossePresentation=FacilitiesAdvancedSearch URL Instructions: Go to URL, enter Facility Number under EPD Site Number and Click Search.

Facility Number: 12115



| DATABASE | STATUS | DISTANCE | ELEVATION | MAP ID |
|----------------|---------------------------------|---------------|-----------|---------|
| UST-FL | Listed | 0.14 miles NW | -1 ft | 477 |
| SITE NAME | | | MAPS | ID |
| ORANGEBRO | ORANGEBROOK MOBILE HOME ESTATES | | | 8837935 |
| ADDRESS | | CITY | ZIP | |
| 1447 S PARK RD | | | HOLLYWOOD | 33021 |

Facility and Tank

Oculus URL: http://depedms.dep.state.fl.us/Oculus/servlet/login?action=login

URL Instructions: Go to URL, Choose catalog of Storage Tanks, choose Search by Property, under Property, look for Facility-Site ID, enter Facility Id and

Search.

Facility ID: 8837935 COUNTY: 6

Facility Status: CLOSED

Facility Type: C

Type Description: Fuel user/Non-retail

DEP CO: P

Score: Not Reported

Score Effective Date: Not Reported Score When Ranked: Not Reported

Operator: Not Reported Phone: Not Reported

Name Changed: Not Reported Address Changed: Not Reported

Section: Not Reported Township: Not Reported Range: Not Reported

Primary RP Role: Not Reported

Primary RP Role: Not Reported RP Begin Date: Not Reported RP Name: Not Reported RP Address1: Not Reported RP Address2: Not Reported RP City: Not Reported RP State: Not Reported More Details Link



| DATABASE | STATUS | DISTANCE | ELEVATION | MAP ID |
|------------------|---|--------------|---------------|-----------|
| County-Others-FL | Listed | 0.14 miles N | 7 ft | 478 |
| | SITE NAME | | | ID |
| Town of Pembi | Town of Pembroke Park -SW 25 ST. S.W. P. S. | | | 15366-BRO |
| | ADDRESS | | CITY | ZIP |
| 2500 S PARK RD | | | Pembroke Park | 33023 |

County: Broward

Website: http://dpep.broward.org/Enviros/default.aspx?PossePresentation=FacilityNumberSearch Go to this website and search using the facility number for more site information.

Responsible Agency: Pollution Prevention, Remediation and Air Quality Division of Broward County

Type: Hazardous Material Sites

URL: http://dpep.broward.org/Enviros/default.aspx?PossePresentation=FacilitiesAdvancedSearch URL Instructions: Go to URL, enter Facility Number under EPD Site Number and Click Search.

Facility Number: 15366

Alternate Location: Not Reported

| DATABASE | STATUS | DISTANCE | ELEVATION | MAP ID |
|------------------|----------------------------------|---------------|-------------|-----------|
| County-Others-FL | Listed | 0.14 miles N | 7 ft | 478 |
| | SITE NAME | | | ID |
| Tri Cour | Tri County Pump & Motor Co., LLC | | <u>1, 3</u> | 04150-BRO |
| | ADDRESS | | CITY | ZIP |
| 2500 S PARK RD | | Pembroke Park | 33009 | |

DETAILS

County: Broward

Website: http://dpep.broward.org/Enviros/default.aspx?PossePresentation=FacilityNumberSearch Go to this website and search using the facility number for more site information.

Responsible Agency: Pollution Prevention, Remediation and Air Quality Division of Broward County

Type: Hazardous Material Sites

URL: http://dpep.broward.org/Enviros/default.aspx?PossePresentation=FacilitiesAdvancedSearch URL Instructions: Go to URL, enter Facility Number under EPD Site Number and Click Search.

Facility Number: 04150



| DATABASE | STATUS | DISTANCE | ELEVATION | MAP ID | |
|--------------------|--------------------|--------------|---------------------|-----------|--|
| County-Others-FL | Listed | 0.14 miles N | 8 ft | 479 | |
| | SITE NAME | | | ID | |
| C | CVS Pharmacy #5142 | | <u>1</u> , <u>3</u> | 07898-BRO | |
| | ADDRESS | | CITY | ZIP | |
| 447 HOLLYWOOD MALL | | | Hollywood | 33021 | |
| | DETAILS | | | | |

County: Broward

Website: http://dpep.broward.org/Enviros/default.aspx?PossePresentation=FacilityNumberSearch Go to this website and search using the facility number for more site information.

Responsible Agency: Pollution Prevention, Remediation and Air Quality Division of Broward County

Type: Hazardous Material Sites

URL: http://dpep.broward.org/Enviros/default.aspx?PossePresentation=FacilitiesAdvancedSearch URL Instructions: Go to URL, enter Facility Number under EPD Site Number and Click Search.

Facility Number: 07898

| DATABASE | STATUS | DISTANCE | ELEVATION | MAP ID |
|--------------------|--------|--------------|-------------|--------------|
| HWM-FL | Listed | 0.14 miles N | 8 ft | 479 |
| SITE NAME | | | MAPS | ID |
| CVS Pharmacy #5142 | | | <u>1, 3</u> | FLR000184374 |
| ADDRESS | | | CITY | ZIP |
| 447 Hollywood Mall | | | Hollywood | 33021 |



Status URL: https://fldeploc.dep.state.fl.us/www_rcra/reports/genhistory.asp?epaid=FLR000184374&name=CVS%20Pharmacy%20

Oculus URL: http://depedms.dep.state.fl.us/Oculus/servlet/login?action=login

Search URL Instructions: Go to URL, choose Catalog of Hazardous Waste, choose search by property, under property, look for Facility-Site ID, enter EPA

ID and search.

EPA ID: FLR000184374 Location ID: 209999 Site ID: 103888 Handler: CES

District Office Code: SED
District Office: Southeast District

County: 6

Contact: Wendy Brant Phone: Not Reported OOIC: HANDL

Relation Feature: APPRX

Facility Inspection Type: Not Reported Last Inspection Date: Not Reported

Status: NOT REVIEWED

Datum: NAD83

Collection Method: ZIP4

Collection Name: FDEP ADDR VERIFICATION

Collection Date: 4/4/2012

Collection Affiliate: Florida Department of Environmental Protection

Collection Program: HW Coordinate Accuracy: 6 Map Source: Not Reported

Map Scale: 0

Verification Method: Not Reported

| DATABASE | STATUS | DISTANCE | ELEVATION | MAP ID |
|--------------------|--------|--------------|-------------|--------------|
| RCRA-CESQG-US | Listed | 0.14 miles N | 8 ft | 479 |
| SITE NAME | | | MAPS | ID |
| CVS PHARMACY #5142 | | | <u>1, 3</u> | FLR000184374 |
| ADDRESS | | | CITY | ZIP |
| 447 HOLLYWOOD MALL | | | HOLLYWOOD | 330216931 |



Additional details may be found online using the following link:

http://oaspub.epa.gov/enviro/fii_query_dtl.disp_program_facility?pgm_sys_id_in=FLR000184374&pgm_sys_acrnm_in=RCRAINFO

Source Type: Notification Generator Status Universe: CEG

Generator Status: Conditionally Exempt Small Quantity Generator

NAICS1: PHARMACIES AND DRUG STORES

Active Site Indicator: H----

Owner Name: WRI JT HOLLYWOOD HILLS I, LP

Operator Name: HOLIDAY CVS LLC

In Handler Universes: Y

In a Universe: Y

Short Term Generator: N
Importer Activity: N
Mixed Waste Generator: N
Transporter Activity: N
Transfer Facility: N
Recycler Activity: N
Onsite Burner Exemption: N
Furnace Exemption: N

Underground Injection Activity: N Receives Waste From Off-site: N

Universal Waste: N

Universal Waste Destination Facility: N

Used Oil Universe: NNNNNNN Federal Universal Waste: N

Active Site Federally Regulated TSDF: -----

Active Site Converter TSDF: -----

| DATABASE | STATUS | DISTANCE | ELEVATION | MAP ID |
|-----------------------|-------------------------------|---------------|---------------------|-----------|
| County-Others-FL | Listed | 0.14 miles N | 7 ft | 480 |
| | SITE NAME | | | ID |
| Elega | Elegance Finishing Shop, Inc. | | <u>1</u> , <u>3</u> | 00843-BRO |
| ADDRESS | | CITY | ZIP | |
| 3125 JOHN P CURCIE DR | | Pembroke Park | 33009 | |



County: Broward

Website: http://dpep.broward.org/Enviros/default.aspx?PossePresentation=FacilityNumberSearch Go to this website and search using the facility number for more site information.

Responsible Agency: Pollution Prevention, Remediation and Air Quality Division of Broward County

Type: Hazardous Material Sites

URL: http://dpep.broward.org/Enviros/default.aspx?PossePresentation=FacilitiesAdvancedSearch URL Instructions: Go to URL, enter Facility Number under EPD Site Number and Click Search.

Facility Number: 00843

Alternate Location: 9/18/03 HM renewal app shows no longer in Bay #2 & #4, now only in Bay #4. SD

| DATABASE | STATUS | DISTANCE | ELEVATION | MAP ID |
|-------------------------------|-----------|--------------|---------------------|-----------|
| County-Others-FL | Listed | 0.14 miles E | 11 ft | 481 |
| | SITE NAME | | | ID |
| Sprint MI03XC060-Center Court | | | <u>1</u> , <u>3</u> | 10468-BRO |
| ADDRESS | | | CITY | ZIP |
| 2450 HOLLYWOOD BLVD | | Hollywood | 33020 | |

DETAILS

County: Broward

Website: http://dpep.broward.org/Enviros/default.aspx?PossePresentation=FacilityNumberSearch Go to this website and search using the facility number for more site information.

Responsible Agency: Pollution Prevention, Remediation and Air Quality Division of Broward County

Type: Hazardous Material Sites

URL: http://dpep.broward.org/Enviros/default.aspx?PossePresentation=FacilitiesAdvancedSearch URL Instructions: Go to URL, enter Facility Number under EPD Site Number and Click Search.

Facility Number: 10468

| DATABASE | STATUS | DISTANCE | ELEVATION | MAP ID |
|---------------------|--------|--------------|---------------------|-----------|
| County-Others-FL | Listed | 0.14 miles W | 10 ft | 482 |
| SITE NAME | | | MAPS | ID |
| Walgreens #2443 | | | <u>1</u> , <u>3</u> | 03849-BRO |
| ADDRESS | | | CITY | ZIP |
| 3705 HOLLYWOOD BLVD | | | Hollywood | 33021 |



County: Broward

Website: http://dpep.broward.org/Enviros/default.aspx?PossePresentation=FacilityNumberSearch Go to this website and search using the facility number for more site information.

Responsible Agency: Pollution Prevention, Remediation and Air Quality Division of Broward County

Type: Hazardous Material Sites

URL: http://dpep.broward.org/Enviros/default.aspx?PossePresentation=FacilitiesAdvancedSearch URL Instructions: Go to URL, enter Facility Number under EPD Site Number and Click Search.

Facility Number: 03849

| DATABASE | STATUS | DISTANCE | ELEVATION | MAP ID |
|-----------------------|--------|--------------|---------------------|--------------|
| HWM-FL | Listed | 0.15 miles N | 7 ft | 483 |
| SITE NAME | | | MAPS | ID |
| City Trucking Inc | | | <u>1</u> , <u>3</u> | FLD982134280 |
| ADDRESS | | | CITY | ZIP |
| 3149 John P Curcie Dr | | | Pembroke Park | 33009 |



Status URL: Not Reported

Oculus URL: http://depedms.dep.state.fl.us/Oculus/servlet/login?action=login

Search URL Instructions: Go to URL, choose Catalog of Hazardous Waste, choose search by property, under property, look for Facility-Site ID, enter EPA

ID and search.

EPA ID: FLD982134280 Location ID: 133783 Site ID: 55309 Handler: CLO

District Office Code: SED
District Office: Southeast District

County: 6

Contact: Not Reported Phone: Not Reported OOIC: HANDL

Relation Feature: CENTR Facility Inspection Type: CLO-SV Last Inspection Date: 10/20/2011

Status: REVIEWED Datum: HARN

Collection Method: DPHO
Collection Name: HYDE_J
Collection Date: 12/30/2003
Collection Affiliate: DEP
Collection Program: HW
Coordinate Accuracy: 3
Map Source: 1999 doqs
Map Scale: 2414

Verification Method: DPHO More Details Link

| DATABASE | STATUS | DISTANCE | ELEVATION | MAP ID |
|----------------------|--------|--------------|------------------|--------------|
| HWM-FL | Listed | 0.15 miles N | 7 ft | 483 |
| SITE NAME | | | MAPS | ID |
| Fleet Truck Body Co | | | <u>1, 3</u> | FLD984249433 |
| ADDRESS | | | CITY | ZIP |
| 3149 John P Curci Dr | | | Hallandale Beach | 33009 |



Status URL: Not Reported

Oculus URL: http://depedms.dep.state.fl.us/Oculus/servlet/login?action=login

Search URL Instructions: Go to URL, choose Catalog of Hazardous Waste, choose search by property, under property, look for Facility-Site ID, enter EPA

ID and search.

EPA ID: FLD984249433 Location ID: 133600 Site ID: 35668 Handler: CLO

District Office Code: SED
District Office: Southeast District

County: 6

Contact: Not Reported Phone: Not Reported OOIC: HANDL

Relation Feature: CENTR Facility Inspection Type: CLO-SV Last Inspection Date: 10/22/2010

Status: REVIEWED Datum: HARN

Collection Method: DPHO
Collection Name: HYDE_J
Collection Date: 12/30/2003
Collection Affiliate: DEP
Collection Program: HW
Coordinate Accuracy: 3
Map Source: 1999 doqs
Map Scale: 2414

Verification Method: DPHO More Details Link

| DATABASE | STATUS | DISTANCE | ELEVATION | MAP ID |
|----------------------|--------|--------------|---------------------|--------------|
| RCRA-NON-US | Listed | 0.15 miles N | 7 ft | 483 |
| SITE NAME | | | MAPS | ID |
| FLEET TRUCK BODY CO | | | <u>1</u> , <u>3</u> | FLD984249433 |
| ADDRESS | | | CITY | ZIP |
| 3149 JOHN P CURCI DR | | | HALLANDALE BEACH | 33009 |



Additional details may be found online using the following link:

http://oaspub.epa.gov/enviro/fii_query_dtl.disp_program_facility?pgm_sys_id_in=FLD984249433&pgm_sys_acrnm_in=RCRAINFO

Source Type: Implementer Generator Status Universe: N Generator Status: Non-Generator Active Site Indicator: ----

Owner Name: ROMANO GEORGE

In Handler Universes: N In a Universe: N Short Term Generator: N

Importer Activity: N Mixed Waste Generator: N Transporter Activity: N Transfer Facility: N Recycler Activity: N

Onsite Burner Exemption: N Furnace Exemption: N

Underground Injection Activity: N Receives Waste From Off-site: N

Universal Waste: N

Universal Waste Destination Facility: N Used Oil Universe: NNNNNNN

Federal Universal Waste: N

Active Site Federally Regulated TSDF: -----Active Site Converter TSDF: -----

Active Site State Regulated TSDF: ------Federal Indicator: ---

| DATABASE | STATUS | DISTANCE | ELEVATION | MAP ID |
|-----------------------|--------|--------------|---------------------|--------------|
| RCRA-NON-US | Listed | 0.15 miles N | 7 ft | 483 |
| SITE NAME | | | MAPS | ID |
| CITY TRUCKING INC | | | <u>1</u> , <u>3</u> | FLD982134280 |
| ADDRESS | | | CITY | ZIP |
| 3149 JOHN P CURCIE DR | | | PEMBROKE PARK | 33009 |



Additional details may be found online using the following link:

http://oaspub.epa.gov/enviro/fii_query_dtl.disp_program_facility?pgm_sys_id_in=FLD982134280&pgm_sys_acrnm_in=RCRAINFO

Source Type: Implementer Generator Status Universe: N Generator Status: Non-Generator Active Site Indicator: -----

Owner Name: JASON TABASKY

In Handler Universes: N
In a Universe: N

Short Term Generator: N

Importer Activity: N Mixed Waste Generator: N Transporter Activity: N Transfer Facility: N Recycler Activity: N Onsite Burner Exemption: N

Onsite Burner Exemption: N
Furnace Exemption: N
Linderground Injection Activity

Underground Injection Activity: N Receives Waste From Off-site: N

Universal Waste: N

Universal Waste Destination Facility: N Used Oil Universe: NNNNNNN

Federal Universal Waste: N

Active Site Federally Regulated TSDF: -----Active Site Converter TSDF: -----

Active Site State Regulated TSDF: ------

Federal Indicator: --More Details Link

| DATABASE | STATUS | DISTANCE | ELEVATION | MAP ID |
|----------------------------------|--------|--------------|---------------------|--------------|
| HWM-FL | Listed | 0.15 miles S | 5 ft | 484 |
| SITE NAME | | | MAPS | ID |
| Patio Furniture Refurbishing Inc | | | <u>1</u> , <u>3</u> | FLD982090581 |
| ADDRESS | | | CITY | ZIP |
| 2099 S Park Rd | | | Hallandale | 33009 |



Status URL: Not Reported

Oculus URL: http://depedms.dep.state.fl.us/Oculus/servlet/login?action=login

Search URL Instructions: Go to URL, choose Catalog of Hazardous Waste, choose search by property, under property, look for Facility-Site ID, enter EPA

ID and search.

EPA ID: FLD982090581 Location ID: 134863 Site ID: 48237 Handler: NHR

District Office Code: SED District Office: Southeast District

County: 6

Contact: Not Reported Phone: Not Reported OOIC: HANDL

Relation Feature: CENTR Facility Inspection Type: -Last Inspection Date: 8/12/1986

Status: REVIEWED Datum: NAD83

Collection Method: DPHO Collection Name: KNAUSS_E Collection Date: 8/21/2007

Collection Affiliate: DEPARTMENT OF ENVIRONMENTAL PROTECTION

Collection Program: HW Coordinate Accuracy: 3 Map Source: 2004 DOQQS Map Scale: 24000

Verification Method: DPHO More Details Link

| DATABASE | STATUS | DISTANCE | ELEVATION | MAP ID |
|----------------------------------|--------|--------------|---------------------|--------------|
| RCRA-NON-US | Listed | 0.15 miles S | 5 ft | 484 |
| SITE NAME | | | MAPS | ID |
| PATIO FURNITURE REFURBISHING INC | | | <u>1</u> , <u>3</u> | FLD982090581 |
| ADDRESS | | | CITY | ZIP |
| 2099 S PARK RD | | | HALLANDALE | 33009 |



Additional details may be found online using the following link:

 $http://oaspub.epa.gov/enviro/fii_query_dtl.disp_program_facility?pgm_sys_id_in=FLD982090581\&pgm_sys_acrnm_in=RCRAINFO$

Source Type: Notification Generator Status Universe: N Generator Status: Non-Generator Active Site Indicator: ----Owner Name: NON NOTIFIER

In Handler Universes: N

In a Universe: N Short Term Generator: N

Importer Activity: N Mixed Waste Generator: N Transporter Activity: N Transfer Facility: N Recycler Activity: N

Onsite Burner Exemption: N
Furnace Exemption: N

Underground Injection Activity: N Receives Waste From Off-site: N

Universal Waste: N

Universal Waste Destination Facility: N

Used Oil Universe: NNNNNNN Federal Universal Waste: N

Active Site Federally Regulated TSDF: -----Active Site Converter TSDF: -----

Active Site State Regulated TSDF: -----

Federal Indicator: --More Details Link

| DATABASE | STATUS | DISTANCE | ELEVATION | MAP ID |
|-----------------------|-------------|---------------|---------------------|--------|
| Hist-SWF-FL | INACTIVE(I) | 0.15 miles NE | 7 ft | 485 |
| SITE NAME | | | MAPS | ID |
| HALLANDALE BEACH DDMS | | | <u>1</u> , <u>3</u> | 98078 |
| ADDRESS | | | CITY | ZIP |
| 720 NW 2 STREET | | | HALLANDALE BEACH | |



County: BROWARD District: SED

Section: Not Reported Township: Not Reported Range: Not Reported

Responsible Authority Name: Not Reported Responsible Authority Address: Not Reported Responsible Authority City: Not Reported Responsible Authority State: Not Reported Responsible Authority Zip: Not Reported Responsible Phone Number: Not Reported

Email Address: Not Reported
Site Supervisor Name: Not Reported
Site Supervisor Address: Not Reported
Site Supervisor City: Not Reported
Site Supervisor State: Not Reported
Site Supervisor Zip: Not Reported

Site Supervisor Phone Number: Not Reported

Email Address1: Not Reported Land Owner Name: Not Reported Land Owner Address: Not Reported Land Owner City: Not Reported Land Owner State: Not Reported Land Owner Zip: Not Reported

Land Owner Phone Number: Not Reported Class Type: PROCESSING FACILITY

Class Description: DISASTER DEBRIS MANAGEMENT SITE

| DATABASE | STATUS | DISTANCE | ELEVATION | MAP ID |
|-----------------------|----------|------------------|---------------------|--------|
| SWF-FL | Inactive | 0.15 miles NE | 7 ft | 485 |
| SITE NAME | | | MAPS | ID |
| HALLANDALE BEACH DDMS | | | <u>1</u> , <u>3</u> | 98078 |
| ADDRESS | | | CITY | ZIP |
| 720 NW 2 STREET | | HALLANDALE BEACH | 33009 | |



URL:

DETAILS

Solid Waste Facilities URL Links

Test Site Inventory Report URL: https://fldeploc.dep.state.fl.us/www wacs/Reports/SW Testsite Inventory Options.asp?txtFacility=98078

Test Site Result URL: https://fldeploc.dep.state.fl.us/www wacs/Reports/SW Facility Testsite Results Date.asp?txtFacility=98078

Comparison Report

https://fldeploc.dep.state.fl.us/www_wacs/Reports/SW_Facility_Testsite_Results_Analysis_Compliance_Main_2.asp?facilityid=98078 Facility Activities URL: https://fldeploc.dep.state.fl.us/www_wacs/Reports/SW_Facility_Activity.asp?wacsid=98078

GIS Map URL: http://ca.dep.state.fl.us/mapdirect/?focus=solidwaste&zoom=query&querytype=swacs&queryvalues=98078 Documents in OCULUS URL: https://fldeploc.dep.state.fl.us/WWW WACS/REPORTS/SW Facility Docs.asp?wacsid=98078 PA Permits URL: https://fldeploc.dep.state.fl.us/www_wacs/Reports/SW_Facility_PA_Permit_Inventory.asp?facilityid=98078

Search URL: http://depedms.dep.state.fl.us/Oculus/servlet/login

Search URL Instructions: Go to URL, Click on Public Log in, Search by Solid Waste and Enter ID for Facility.

Solid Waste Facilities Information

County: BROWARD District: SED Facility ID: 98078 Section: Not Reported Township: Not Reported Range: Not Reported

Responsible Authority Name: Not Reported Responsible Authority Address: Not Reported Responsible Authority City: Not Reported Responsible Authority State: Not Reported Responsible Authority Zip: Not Reported Responsible Authority Phone Number: Responsible Authority Email Address: Site Supervisor Name: Not Reported

| DATABASE | STATUS | DISTANCE | ELEVATION | MAP ID |
|------------------------------|--------|--------------|---------------------|------------------|
| County-Others-FL | Listed | 0.15 miles N | 5 ft | 486 |
| SITE NAME | | | MAPS | ID |
| REEVE AIR CONDITIONING, INC. | | | <u>1</u> , <u>3</u> | APCF-0001270-MDD |
| ADDRESS | | | CITY | ZIP |
| 2501 S PARK RD | | | HALLANDALE | 33009 |



County: Miami-Dade

Responsible Agency: Miami-Dade Regulatory and Economic Resources Department URL: http://derm.miamidade.gov/NetFYI/cgi/NetFYICgi.EXE?METHOD=ViewLogin

URL Instruction: Go to URL click accept, click library search, click permitted facilities, filter work type group, search by ID

Agency ID: APCF-0001270-MDD

Facility ID: Not Reported FOLIO: Not Reported Permitted?: YES File Number: 0 Permit Status Code: 5 Permit Status: Permit Issued

Facility Type: Stratospheric Ozone Protection

Phone Number: Not Reported X-Coordinate: Not Reported Y-Coordinate: Not Reported

Agency Provided Longitude: Not Reported Agency Provided Latitude: Not Reported

| DATABASE | STATUS | DISTANCE | ELEVATION | MAP ID |
|----------------------------|--------|--------------|---------------------|--------------|
| HWM-FL | Listed | 0.15 miles W | 10 ft | 487 |
| SITE NAME | | | MAPS | ID |
| Moto Zone | | | <u>1</u> , <u>3</u> | FLR000017525 |
| ADDRESS | | | CITY | ZIP |
| 3520 W Hallandale Bch Blvd | | | Stuart | 34994 |



Status URL: Not Reported

Oculus URL: http://depedms.dep.state.fl.us/Oculus/servlet/login?action=login

Search URL Instructions: Go to URL, choose Catalog of Hazardous Waste, choose search by property, under property, look for Facility-Site ID, enter EPA

ID and search.

EPA ID: FLR000017525 Location ID: 133891 Site ID: 37312 Handler: CLO

District Office Code: SED
District Office: Southeast District

County: 6

Contact: Not Reported Phone: Not Reported OOIC: HANDL

Relation Feature: VICIN

Facility Inspection Type: CLO-SV Last Inspection Date: 6/1/2010 Status: NOT REVIEWED

Datum: NAD83

Collection Method: ADDM
Collection Name: INITIAL LOAD
Collection Date: 10/18/1996
Collection Affiliate: DEP
Collection Program: HW
Coordinate Accuracy: 4
Map Source: Not Reported

Map Scale: 0

Verification Method: Not Reported

| DATABASE | STATUS | DISTANCE | ELEVATION | MAP ID |
|----------------------------|--------|--------------|---------------------|--------------|
| RCRA-NON-US | Listed | 0.15 miles W | 10 ft | 487 |
| SITE NAME | | | MAPS | ID |
| MOTO ZONE | | | <u>1</u> , <u>3</u> | FLR000017525 |
| ADDRESS | | | CITY | ZIP |
| 3520 W HALLANDALE BCH BLVD | | | STUART | 34994 |



Additional details may be found online using the following link:

http://oaspub.epa.gov/enviro/fii_query_dtl.disp_program_facility?pgm_sys_id_in=FLR000017525&pgm_sys_acrnm_in=RCRAINFO

Source Type: Implementer Generator Status Universe: N Generator Status: Non-Generator

NAICS1: MOTORCYCLE, ATV, AND ALL OTHER MOTOR VEHICLE DEALERS

Active Site Indicator: -----

Owner Name: GEORGE RANNEY

In Handler Universes: N
In a Universe: N

Short Term Generator: N Importer Activity: N Mixed Waste Generator: N Transporter Activity: N Transfer Facility: N Recycler Activity: N Onsite Burner Exemption: N

Furnace Exemption: N Underground Injection Activity: N Receives Waste From Off-site: N

Universal Waste: N

Universal Waste Destination Facility: N

Used Oil Universe: NNNNNNN Federal Universal Waste: N

Active Site Federally Regulated TSDF: -----

Active Site Converter TSDF: ----Active Site State Regulated TSDF: ------

| DATABASE | STATUS | DISTANCE | ELEVATION | MAP ID |
|------------------------------|--------|--------------|---------------------|------------------|
| County-Others-FL | Listed | 0.16 miles E | 6 ft | 488 |
| SITE NAME | | | MAPS | ID |
| TOTAL APPLIANCE & A/C REPAIR | | | <u>1</u> , <u>3</u> | APCF-0000155-MDD |
| ADDRESS | | | CITY | ZIP |
| 1015 SW 10 AVE | | | HALLLANDALE | 33009 |



County: Miami-Dade

URL Instruction: Go to URL click accept, click library search, click permitted facilities, filter work type group, search by ID

Agency ID: APCF-0000155-MDD

Facility ID: Not Reported FOLIO: Not Reported Permitted?: YES File Number: 0 Permit Status Code: 7

Permit Status: Facility no longer needs a permit or facility closed

Facility Type: Stratospheric Ozone Protection

Phone Number: Not Reported X-Coordinate: Not Reported Y-Coordinate: Not Reported

Agency Provided Longitude: Not Reported Agency Provided Latitude: Not Reported

| DATABASE | STATUS | DISTANCE | ELEVATION | MAP ID |
|------------------|--|--------------|---------------------|-----------|
| County-Others-FL | Listed | 0.16 miles E | 6 ft | 488 |
| | SITE NAME | | | ID |
| Total Appliand | Total Appliance & Air Conditioning Repairs, Inc. | | <u>1</u> , <u>3</u> | 00595-BRO |
| ADDRESS | | CITY | ZIP | |
| 1015 SW 10TH AVE | | | Hallandale Beach | 33009 |

DETAILS

County: Broward

Website: http://dpep.broward.org/Enviros/default.aspx?PossePresentation=FacilityNumberSearch Go to this website and search using the facility number

for more site information.

 $\label{eq:Responsible Agency: Pollution Prevention, Remediation and Air Quality \ Division \ of \ Broward \ County$

Type: Hazardous Material Sites

URL: http://dpep.broward.org/Enviros/default.aspx?PossePresentation=FacilitiesAdvancedSearch URL Instructions: Go to URL, enter Facility Number under EPD Site Number and Click Search.

Facility Number: 00595



| DATABASE | STATUS | DISTANCE | ELEVATION | MAP ID | | | |
|------------------|------------------------|---------------|---------------------|-----------|--|--|--|
| County-Others-FL | Listed | 0.16 miles NE | 7 ft | 489 | | | |
| | SITE NAME | | | ID | | | |
| С | Dovetail Designs, Inc. | | <u>1</u> , <u>3</u> | 04403-BRO | | | |
| | ADDRESS | | CITY | ZIP | | | |
| 709 NW 2ND ST | | | Hallandale Beach | 33009 | | | |
| | | DETAILS | | | | | |

County: Broward

Website: http://dpep.broward.org/Enviros/default.aspx?PossePresentation=FacilityNumberSearch Go to this website and search using the facility number for more site information.

Responsible Agency: Pollution Prevention, Remediation and Air Quality Division of Broward County

Type: Hazardous Material Sites

URL: http://dpep.broward.org/Enviros/default.aspx?PossePresentation=FacilitiesAdvancedSearch URL Instructions: Go to URL, enter Facility Number under EPD Site Number and Click Search.

Facility Number: 04403

| DATABASE | STATUS | DISTANCE | ELEVATION | MAP ID |
|-------------------------|--------|---------------|-------------|--------------|
| HWM-FL | Listed | 0.16 miles NW | 6 ft | 490 |
| SITE NAME | | | MAPS | ID |
| Aircraft Technology Inc | | | <u>1, 3</u> | FLR000064287 |
| ADDRESS | | | CITY | ZIP |
| 3069 Taft St | | | Hollywood | 33021 |



Status URL: Not Reported

Oculus URL: http://depedms.dep.state.fl.us/Oculus/servlet/login?action=login

Search URL Instructions: Go to URL, choose Catalog of Hazardous Waste, choose search by property, under property, look for Facility-Site ID, enter EPA

ID and search.

EPA ID: FLR000064287 Location ID: 157029 Site ID: 47121 Handler: NHR

District Office Code: SED District Office: Southeast District

County: 6

Contact: Not Reported Phone: Not Reported OOIC: HANDL

Relation Feature: CENTR Facility Inspection Type: -Last Inspection Date: 6/6/2002

Status: REVIEWED Datum: HARN

Collection Method: DPHO
Collection Name: HARRIS_J
Collection Date: 9/26/2003
Collection Affiliate: DEP
Collection Program: HW
Coordinate Accuracy: 4
Map Source: 1994 doqs
Map Scale: 4000

Verification Method: DPHO More Details Link

| DATABASE | STATUS | DISTANCE | ELEVATION | MAP ID |
|-------------------------|--------|---------------|---------------------|--------------|
| RCRA-NON-US | Listed | 0.16 miles NW | 6 ft | 490 |
| SITE NAME | | | MAPS | ID |
| AIRCRAFT TECHNOLOGY INC | | | <u>1</u> , <u>3</u> | FLR000064287 |
| ADDRESS | | | CITY | ZIP |
| 3069 TAFT ST | | | HOLLYWOOD | 33021 |



Additional details may be found online using the following link:

http://oaspub.epa.gov/enviro/fii_query_dtl.disp_program_facility?pgm_sys_id_in=FLR000064287&pgm_sys_acrnm_in=RCRAINFO

Source Type: Notification Generator Status Universe: N Generator Status: Non-Generator

NAICS1: ALL OTHER MISCELLANEOUS WASTE MANAGEMENT SERVICES

Active Site Indicator: -----

Owner Name: HEICO AEROSPACE HOLDING CORP Operator Name: AIRCRAFT TECHNOLOGY INC

In Handler Universes: N In a Universe: N

Short Term Generator: N Importer Activity: N Mixed Waste Generator: N Transporter Activity: N Transfer Facility: N Recycler Activity: N Onsite Burner Exemption: N Furnace Exemption: N

Underground Injection Activity: N Receives Waste From Off-site: N

Universal Waste: N

Universal Waste Destination Facility: N

Used Oil Universe: NNNNNNN Federal Universal Waste: N

Active Site Federally Regulated TSDF: -----

Active Site Converter TSDF: -----

| DATABASE | STATUS | DISTANCE | ELEVATION | MAP ID |
|------------------|--------|--------------|---------------------|--------------|
| RCRA-CESQG-US | Listed | 0.16 miles N | 4 ft | 491 |
| SITE NAME | | | MAPS | ID |
| STINGER PRODUCTS | | | <u>1</u> , <u>3</u> | FLTMP8801636 |
| ADDRESS | | | CITY | ZIP |
| 3169 SW 25TH ST | | | HALLANDALE BEACH | 330093071 |



Additional details may be found online using the following link:

http://oaspub.epa.gov/enviro/fii_query_dtl.disp_program_facility?pgm_sys_id_in=FLTMP8801636&pgm_sys_acrnm_in=RCRAINFO

Source Type: Emergency Generator Status Universe: CEG

Generator Status: Conditionally Exempt Small Quantity Generator

Active Site Indicator: H----In Handler Universes: Y In a Universe: Y Short Term Generator: Y

Short Term Generator: Y
Importer Activity: N
Mixed Waste Generator: N
Transporter Activity: N
Transfer Facility: N
Recycler Activity: N
Onsite Burner Exemption: N

Underground Injection Activity: N Receives Waste From Off-site: N

Universal Waste: N

Furnace Exemption: N

Universal Waste Destination Facility: N Used Oil Universe: NNNNNNN

Federal Universal Waste: N

Active Site Federally Regulated TSDF: -----

Active Site Converter TSDF: ----Active Site State Regulated TSDF: ------

Federal Indicator: ---

Hazardous Secondary Material Indicator: N

| DATABASE | STATUS | DISTANCE | ELEVATION | MAP ID |
|----------------------|--------|--------------|---------------------|-----------|
| County-Others-FL | Listed | 0.16 miles W | 10 ft | 492 |
| SITE NAME | | | MAPS | ID |
| A J Sparkle Cleaners | | | <u>1</u> , <u>3</u> | 01180-BRO |
| ADDRESS | | | CITY | ZIP |
| 3735 HOLLYWOOD BLVD | | | Hollywood | 33021 |



County: Broward

Website: http://dpep.broward.org/Enviros/default.aspx?PossePresentation=FacilityNumberSearch Go to this website and search using the facility number for more site information.

Responsible Agency: Pollution Prevention, Remediation and Air Quality Division of Broward County

Type: Hazardous Material Sites

URL: http://dpep.broward.org/Enviros/default.aspx?PossePresentation=FacilitiesAdvancedSearch URL Instructions: Go to URL, enter Facility Number under EPD Site Number and Click Search.

Facility Number: 01180

| DATABASE | STATUS | DISTANCE | ELEVATION | MAP ID |
|----------------------|--------|--------------|---------------------|--------------|
| HWM-FL | Listed | 0.16 miles W | 10 ft | 492 |
| SITE NAME | | | MAPS | ID |
| A J Sparkle Cleaners | | | <u>1</u> , <u>3</u> | FLR000011130 |
| ADDRESS | | | CITY | ZIP |
| 3735 Hollywood Blvd | | | Hollywood | 33021 |



Status URL: https://fldeploc.dep.state.fl.us/www_rcra/reports/genhistory.asp?epaid=FLR000011130&name=A%20J%20Sparkle%20Cleaners

Oculus URL: http://depedms.dep.state.fl.us/Oculus/servlet/login?action=login

Search URL Instructions: Go to URL, choose Catalog of Hazardous Waste, choose search by property, under property, look for Facility-Site ID, enter EPA

ID and search.

EPA ID: FLR000011130 Location ID: 135069 Site ID: 41915 Handler: CES

District Office Code: SED District Office: Southeast District

County: 6

Contact: Rajnikant Vanmali Phone: Not Reported OOIC: HANDL Relation Feature: EXACT

Facility Inspection Type: Not Reported

Last Inspection Date: Not Reported

Status: REVIEWED Datum: HARN

Collection Method: DPHO
Collection Name: HYDE_J
Collection Date: 1/13/2004
Collection Affiliate: DEP
Collection Program: HW
Coordinate Accuracy: 3
Map Source: 1999 doqs
Map Scale: 2198

Verification Method: DPHO More Details Link

| DATABASE | STATUS | DISTANCE | ELEVATION | MAP ID |
|----------------------------------|--------|--------------|-------------|--------------|
| RCRA-NON-US | Listed | 0.16 miles W | 10 ft | 492 |
| SITE NAME | | | MAPS | ID |
| FLORIDA DEP DSCP D099 #069500520 | | | <u>1, 3</u> | FLR000047142 |
| ADDRESS | | | CITY | ZIP |
| 3735 HOLLYWOOD BLVD # DC | | | HOLLYWOOD | 33021 |



Additional details may be found online using the following link:

http://oaspub.epa.gov/enviro/fii_query_dtl.disp_program_facility?pgm_sys_id_in=FLR000047142&pgm_sys_acrnm_in=RCRAINFO

Source Type: Implementer Generator Status Universe: N Generator Status: Non-Generator

Active Site Indicator: -----

Owner Name: ECHION REAL ESTATE DEVELOPERS

In Handler Universes: N
In a Universe: N
Short Term Generator: N

Importer Activity: N
Mixed Waste Generator: N
Transporter Activity: N
Transfer Facility: N
Recycler Activity: N

Onsite Burner Exemption: N
Furnace Exemption: N

Underground Injection Activity: N Receives Waste From Off-site: N

Universal Waste: N

Universal Waste Destination Facility: N Used Oil Universe: NNNNNNN

Federal Universal Waste: N

Active Site Federally Regulated TSDF: -----

Active Site Converter TSDF: ----Active Site State Regulated TSDF: ------

Federal Indicator: --More Details Link

| DATABASE | STATUS | DISTANCE | ELEVATION | MAP ID |
|----------------------|--------|--------------|---------------------|--------------|
| RCRA-SQG-US | Listed | 0.16 miles W | 10 ft | 492 |
| SITE NAME | | | MAPS | ID |
| A J SPARKLE CLEANERS | | | <u>1</u> , <u>3</u> | FLR000011130 |
| ADDRESS | | | CITY | ZIP |
| 3735 HOLLYWOOD BLVD | | | HOLLYWOOD | 330216810 |



Additional details may be found online using the following link:

http://oaspub.epa.gov/enviro/fii_query_dtl.disp_program_facility?pgm_sys_id_in=FLR000011130&pgm_sys_acrnm_in=RCRAINFO

Source Type: Notification

Generator Status Universe: SQG

Generator Status: Small Quantity Generator

Active Site Indicator: H----

Owner Name: RAJNIKANT VANMALI

In Handler Universes: Y
In a Universe: Y

Short Term Generator: N Importer Activity: N Mixed Waste Generator: N Transporter Activity: N

Transfer Facility: N Recycler Activity: N Onsite Burner Exemption: N

Furnace Exemption: N

Underground Injection Activity: N Receives Waste From Off-site: N

Universal Waste: N

Universal Waste Destination Facility: N

Used Oil Universe: NNNNNNN Federal Universal Waste: N

Active Site Federally Regulated TSDF: -----

Active Site Converter TSDF: -----

Active Site State Regulated TSDF: ------

Federal Indicator: --More Details Link

| DATABASE | STATUS | DISTANCE | ELEVATION | MAP ID |
|---------------------------------------|--------|--------------|---------------------|---------|
| UST-FL | Listed | 0.17 miles S | 4 ft | 493 |
| SITE NAME | | | MAPS | ID |
| BROWARD CNTY SCHOOL BD-ADULT COMM CEN | | | <u>1</u> , <u>3</u> | 9100220 |
| ADDRESS | | CITY | ZIP | |
| 1000 SW 3RD ST | | HALLANDALE | 33009 | |



Facility and Tank

Oculus URL: http://depedms.dep.state.fl.us/Oculus/servlet/login?action=login

URL Instructions: Go to URL, Choose catalog of Storage Tanks, choose Search by Property, under Property, look for Facility-Site ID, enter Facility Id and

Search.

Facility ID: 9100220 COUNTY: 6

Facility Status: OPEN Facility Type: I

Type Description: County Government

DEP CO: P

Score: Not Reported

Score Effective Date: Not Reported Score When Ranked: Not Reported

Operator: Not Reported Phone: Not Reported

Name Changed: Not Reported Address Changed: Not Reported

Section: Not Reported Township: Not Reported Range: Not Reported

Primary Related Party ID: Not Reported Primary RP Role: Not Reported

RP Begin Date: Not Reported
RP Name: Not Reported
RP Address1: Not Reported
RP Address2: Not Reported
RP City: Not Reported
RP State: Not Reported
More Details Link

| DATABASE | STATUS | DISTANCE | ELEVATION | MAP ID |
|----------------------------------|--------|---------------|---------------------|---------|
| CF-FL | Listed | 0.17 miles NW | 6 ft | 494 |
| SITE NAME | | | MAPS | ID |
| RINKER MATERIALS-HOLLYWOOD STEEL | | | <u>1</u> , <u>3</u> | 8736420 |
| ADDRESS | | | CITY | ZIP |
| 1954 N 30TH RD | | | HOLLYWOOD | 33021 |



Program Site ID: 8736420

Name: RINKER MATERIALS-HOLLYWOOD STEEL

Program Area: Petroleum Office / District: PCLP6 County: BROWARD Offsite Contamination: U Project Manager: Not Reported

Priority Score: 29

Remediation Status: WAITING
Date Known Off-Site: Not Reported

Datum: HARN

Collection Method: DPHO Program Eligible? (Y/N): Y

Program Ineligible? (Y/N): Not Reported Agency Provided Longitude: -80.1693100833333 Agency Provided Latitude: 26.0320390833333

| DATABASE | STATUS | DISTANCE | ELEVATION | MAP ID |
|--------------------------|--------|---------------|---------------------|----------|
| County-Others-FL | Listed | 0.17 miles NW | 6 ft | 494 |
| SITE NAME | | | MAPS | ID |
| MACK INDUSTRIES INC, HOL | | | <u>1</u> , <u>3</u> | 1540-BRO |
| ADDRESS | | CITY | ZIP | |
| 1954 N 30TH RD | | Hollywood | 33021 | |



County: Broward

Responsible Agency: Pollution Prevention Remediation and Air Quality Division of Broward County

Report Type: Semi-Annual Inventory Report on Contaminated Locations

Site Number: 1540 Site Number Big: SF-1540 Job ID: 16143335

JOD ID: 10143335

DEP Facility Number: 68736420

Program Type: FDEP Facility Type: Fuel Facility Pollutant: Petroleum Lead Agency: BCEPD

Active: Y

X-Coordinate: 928648.412555741 Y-Coordinate: 618263.688620609

Agency Provided Longitude: -80.1701932095 Agency Provided Latitude: -80.1701932095

| DATABASE | STATUS | DISTANCE | ELEVATION | MAP ID |
|---------------------|-----------|---------------------|-----------|--------|
| County-Others-FL | Listed | 0.17 miles NW | 6 ft | 494 |
| | SITE NAME | | | ID |
| Classic/Prime, Inc. | | <u>1</u> , <u>3</u> | 02737-BRO | |
| ADDRESS | | CITY | ZIP | |
| 1954 N 30TH RD | | Hollywood | 33021 | |

DETAILS

County: Broward

Website: http://dpep.broward.org/Enviros/default.aspx?PossePresentation=FacilityNumberSearch Go to this website and search using the facility number for more site information.

Responsible Agency: Pollution Prevention, Remediation and Air Quality Division of Broward County

Type: Hazardous Material Sites

URL: http://dpep.broward.org/Enviros/default.aspx?PossePresentation=FacilitiesAdvancedSearch URL Instructions: Go to URL, enter Facility Number under EPD Site Number and Click Search.

Facility Number: 02737



| DATABASE | STATUS | DISTANCE | ELEVATION | MAP ID |
|----------------------------------|--------|---------------|---------------------|---------|
| Lust-Open-FL | Open | 0.17 miles NW | 6 ft | 494 |
| SITE NAME | | | MAPS | ID |
| RINKER MATERIALS-HOLLYWOOD STEEL | | | <u>1</u> , <u>3</u> | 8736420 |
| ADDRESS | | CITY | ZIP | |
| 1954 N 30TH RD | | | HOLLYWOOD | 33021 |

Discharge Information

Oculus URL: http://depedms.dep.state.fl.us/Oculus/servlet/login?action=login

URL Instructions: Go to URL, Choose catalog of Storage Tanks, choose Search by Property, under Property, look for Facility-Site ID, enter Facility Id and

Search.

Facility ID: 8736420 District: SED County Code: 6

County Name: BROWARD Facility Status: CLOSED

Facility Type: C

Facility Type Description: Fuel user/Non-retail Discharge Combined With: Not Reported

Discharge Date: 12/1/1988

Discharge Cleanup Status: RAP - RAP ONGOING Discharge Cleanup Status Date: 4/15/1993

Cleanup Work Status: INACTIVE

Cleanup Required: R - CLEANUP REQUIRED

Information Source: E - EDI Other Source: Not Reported Eligibility Indicator: E - ELIGIBLE

Site Mgr: ELLER_VA

Site Mgr End Date: Not Reported

Tank Office: PCTM6 - PETROLEUM CLEANUP TEAM 6

Rank: 6077 SCORE: 29

Score Effective Date: 7/9/2004



| DATABASE | STATUS | DISTANCE | ELEVATION | MAP ID |
|----------------|--------|---------------|---------------------|--------------|
| RCRA-CESQG-US | Listed | 0.17 miles NW | 6 ft | 494 |
| SITE NAME | | | MAPS | ID |
| HOLLYWOOD | | | <u>1</u> , <u>3</u> | FLTMP8801590 |
| ADDRESS | | | CITY | ZIP |
| 1954 N 30TH RD | | | HOLLYWOOD | 330214401 |

Additional details may be found online using the following link:

 $http://oaspub.epa.gov/enviro/fii_query_dtl.disp_program_facility?pgm_sys_id_in=FLTMP8801590\&pgm_sys_acrnm_in=RCRAINFO$

Source Type: Emergency Generator Status Universe: CEG

Generator Status: Conditionally Exempt Small Quantity Generator

Active Site Indicator: H----In Handler Universes: Y In a Universe: Y

Short Term Generator: Y
Importer Activity: N
Mixed Waste Generator: N
Transporter Activity: N
Transfer Facility: N
Recycler Activity: N
Onsite Burner Exemption: N
Furnace Exemption: N

Underground Injection Activity: N Receives Waste From Off-site: N

Universal Waste: N

Universal Waste Destination Facility: N Used Oil Universe: NNNNNNN

Federal Universal Waste: N

Active Site Federally Regulated TSDF: -----

Active Site Converter TSDF: -----

Active Site State Regulated TSDF: ------

Federal Indicator: ---

Hazardous Secondary Material Indicator: N



| DATABASE | STATUS | DISTANCE | ELEVATION | MAP ID |
|----------------|----------------------------------|---------------|-----------|---------|
| UST-FL | Listed | 0.17 miles NW | 6 ft | 494 |
| SITE NAME | | | MAPS | ID |
| RINKER MAT | RINKER MATERIALS-HOLLYWOOD STEEL | | | 8736420 |
| ADDRESS | | | CITY | ZIP |
| 1954 N 30TH RD | | | HOLLYWOOD | 33021 |

Facility and Tank

Oculus URL: http://depedms.dep.state.fl.us/Oculus/servlet/login?action=login

URL Instructions: Go to URL, Choose catalog of Storage Tanks, choose Search by Property, under Property, look for Facility-Site ID, enter Facility Id and

Search.

Facility ID: 8736420 COUNTY: 6

Facility Status: CLOSED

Facility Type: C

Type Description: Fuel user/Non-retail

DEP CO: P Score: 29

Score Effective Date: 7/9/2004 Score When Ranked: 29 Operator: MICHAEL BALLARD Phone: (954)987-0203 Name Changed: Not Reported

Address Changed: Not Reported

Section: 8 Township: 51S Range: 42E

Primary Related Party ID: 18304 Primary RP Role: ACCOUNT OWNER

RP Begin Date: 7/20/1988

RP Name: RINKER MATERIALS OF FL INC RP Address1: 1501 BELVEDERE RD

RP Address2: ATTN: JEFFREY PORTER-PERMIT

RP City: WEST PALM BCH

RP State: FL



| DATABASE | STATUS | DISTANCE | ELEVATION | MAP ID |
|----------------|--------|--------------|---------------------|--------------|
| RCRA-CESQG-US | Listed | 0.17 miles N | 6 ft | 495 |
| SITE NAME | | | MAPS | ID |
| API USA, INC. | | | <u>1</u> , <u>3</u> | FLT110083292 |
| ADDRESS | | | CITY | ZIP |
| 2557 PARK LANE | | | PEMBROKE PARK | 33009 |

Additional details may be found online using the following link:

 $http://oaspub.epa.gov/enviro/fii_query_dtl.disp_program_facility?pgm_sys_id_in=FLT110083292\&pgm_sys_acrnm_in=RCRAINFO$

Source Type: Emergency Generator Status Universe: CEG

Generator Status: Conditionally Exempt Small Quantity Generator

Active Site Indicator: H----In Handler Universes: Y In a Universe: Y

Short Term Generator: Y
Importer Activity: N
Mixed Waste Generator: N
Transporter Activity: N
Transfer Facility: N
Recycler Activity: N
Onsite Burner Exemption: N
Furnace Exemption: N

Underground Injection Activity: N Receives Waste From Off-site: N

Universal Waste: N

Universal Waste Destination Facility: N Used Oil Universe: NNNNNN

Federal Universal Waste: N

Active Site Federally Regulated TSDF: -----

Active Site Converter TSDF: -----

Active Site State Regulated TSDF: ------

Federal Indicator: ---

Hazardous Secondary Material Indicator: N



| DATABASE | STATUS | DISTANCE | ELEVATION | MAP ID |
|------------------|-------------------|---------------|-----------|------------------|
| County-Others-FL | Listed | 0.17 miles NE | 11 ft | 496 |
| | SITE NAME | | | ID |
| F | R.B.T.M. SERVICES | | | APCF-0002244-MDD |
| ADDRESS | | CITY | ZIP | |
| 2528 PLUNKETT ST | | HOLLYWOOD | 33020 | |

County: Miami-Dade

Responsible Agency: Miami-Dade Regulatory and Economic Resources Department URL: http://derm.miamidade.gov/NetFYI/cgi/NetFYICgi.EXE?METHOD=ViewLogin

URL Instruction: Go to URL click accept, click library search, click permitted facilities, filter work type group, search by ID

Agency ID: APCF-0002244-MDD

Facility ID: Not Reported FOLIO: Not Reported Permitted?: YES File Number: 0 Permit Status Code: 7

Permit Status: Facility no longer needs a permit or facility closed

Facility Type: Stratospheric Ozone Protection

Phone Number: Not Reported X-Coordinate: Not Reported Y-Coordinate: Not Reported

Agency Provided Longitude: Not Reported Agency Provided Latitude: Not Reported

| DATABASE | STATUS | DISTANCE | ELEVATION | MAP ID |
|---------------|------------------------------------|--------------|-----------|---------|
| Lust-Other-FL | Listed | 0.18 miles E | 4 ft | 497 |
| | SITE NAME | | | ID |
| BROWARD CN | BROWARD CNTY SCHOOL BD-OAKRIDGE ES | | | 9047371 |
| | ADDRESS | | | ZIP |
| | 1507 N 28TH AVE | | | 33020 |



Discharge Information

Oculus URL: http://depedms.dep.state.fl.us/Oculus/servlet/login?action=login

URL Instructions: Go to URL, Choose catalog of Storage Tanks, choose Search by Property, under Property, look for Facility-Site ID, enter Facility Id and

Search.

Facility ID: 9047371 District: SED County Code: 6

County Name: BROWARD Facility Status: OPEN Facility Type: I

Facility Type Description: County Government Discharge Combined With: Not Reported

Discharge Date: 3/12/1987

Discharge Cleanup Status: NREQ - CLEANUP NOT REQUIRED

Discharge Cleanup Status Date: 3/7/2007 Cleanup Work Status: COMPLETED

Cleanup Required: N - NO CLEANUP REQUIRED

Information Source: E - EDI Other Source: Not Reported Eligibility Indicator: I - INELIGIBLE

Site Mgr: Not Reported

Site Mgr End Date: Not Reported Tank Office: Not Reported

Rank: 6077

SCORE: Not Reported

Score Effective Date: 2/27/2002

| DATABASE | STATUS | DISTANCE | ELEVATION | MAP ID |
|------------------------------------|--------|--------------|---------------------|---------|
| UST-FL | Listed | 0.18 miles E | 4 ft | 497 |
| SITE NAME | | | MAPS | ID |
| BROWARD CNTY SCHOOL BD-OAKRIDGE ES | | | <u>1</u> , <u>3</u> | 9047371 |
| ADDRESS | | | CITY | ZIP |
| 1507 N 28TH AVE | | | HOLLYWOOD | 33020 |



Facility and Tank

Oculus URL: http://depedms.dep.state.fl.us/Oculus/servlet/login?action=login

URL Instructions: Go to URL, Choose catalog of Storage Tanks, choose Search by Property, under Property, look for Facility-Site ID, enter Facility Id and

Search.

Facility ID: 9047371 COUNTY: 6 Facility Status: OPEN

Facility Type: I

Type Description: County Government

DEP CO: P

Score: Not Reported

Score Effective Date: 2/27/2002 Score When Ranked: 29 Operator: Not Reported Phone: (954)765-6390 Name Changed: Not Reported Address Changed: Not Reported

Section: 9 Township: 51S Range: 42E

Primary Related Party ID: 2784 Primary RP Role: ACCOUNT OWNER

RP Begin Date: 5/20/1994

RP Name: BROWARD CNTY SCHOOL BD

RP Address1: 600 SE THIRD AVE RP Address2: Not Reported RP City: FORT LAUDERDALE

RP State: FL

| DATABASE | STATUS | DISTANCE | ELEVATION | MAP ID |
|------------------|---------------------------------|--------------|------------|------------------|
| County-Others-FL | Listed | 0.18 miles E | 8 ft | 498 |
| | SITE NAME | | | ID |
| SCORPION | SCORPION INSTALLATION & SERVICE | | | APCF-0002089-MDD |
| ADDRESS | | | CITY | ZIP |
| 631 SW 1 ST | | | HALLANDALE | 33009 |



County: Miami-Dade

URL Instruction: Go to URL click accept, click library search, click permitted facilities, filter work type group, search by ID

Agency ID: APCF-0002089-MDD

Facility ID: Not Reported FOLIO: Not Reported Permitted?: YES File Number: 0 Permit Status Code: 7

Permit Status: Facility no longer needs a permit or facility closed

Facility Type: Stratospheric Ozone Protection

Phone Number: Not Reported X-Coordinate: Not Reported Y-Coordinate: Not Reported

Agency Provided Longitude: Not Reported Agency Provided Latitude: Not Reported

| DATABASE | STATUS | DISTANCE | ELEVATION | MAP ID |
|------------------|--------|--------------|---------------------|---------------|
| County-Others-FL | Listed | 0.18 miles S | 3 ft | 499 |
| SITE NAME | | | MAPS | ID |
| CARLOS G. ZUBATA | | | <u>1</u> , <u>3</u> | 11199-ENF-MDD |
| ADDRESS | | | CITY | ZIP |
| 1835 NE 211 TER | | | MIAMI | |



County: Miami-Dade

Responsible Agency: Miami-Dade Regulatory and Economic Resources Department

Note: This ID has been assigned by ERS

URL: http://derm.miamidade.gov/NetFYI/cgi/NetFYICgi.EXE?METHOD=ViewLogin

URL Instruction: Go to URL click accept, click library search, click permitted facilities, filter work type group, search by ID

Facility Type: Enforcement FOLIO: 3.01233054e+012

Division Enforcement Officer: Not Reported

Case Type Code: TREE
Case Type: Trees
Case Status Code: O
Case Status: Open
Case Status Level Code: T
Case Status Level: Ticket Issued
Case Status Date: 10/28/2013

| DATABASE | STATUS | DISTANCE | ELEVATION | MAP ID |
|------------------------|--------|---------------------|-----------|--------|
| AST-FL | Listed | 0.18 miles W | 14 ft | 500 |
| SITE NAME | | | MAPS | ID |
| BANASZAK CONCRETE CORP | | <u>1</u> , <u>3</u> | 9300390 | |
| ADDRESS | | CITY | ZIP | |
| 3523 PEMBROKE RD | | HOLLYWOOD | 33021 | |



Facility and Tank

Oculus URL: http://depedms.dep.state.fl.us/Oculus/servlet/login?action=login

URL Instructions: Go to URL, Choose catalog of Storage Tanks, choose Search by Property, under Property, look for Facility-Site ID, enter Facility Id and

Search.

Facility ID: 9300390

County: 6

Facility Status: CLOSED

Facility Type: C

Type Description: Fuel user/Non-retail

DEP CO: P

Score: Not Reported

Score Effective Date: Not Reported Score When Ranked: Not Reported

Operator: Not Reported Phone: Not Reported

Name Changed: Not Reported Address Changed: Not Reported

Section: Not Reported Township: Not Reported Range: Not Reported

Primary Related Party ID: Not Reported

Primary RP Role: Not Reported RP Begin Date: Not Reported RP Name: Not Reported RP Address1: Not Reported RP Address2: Not Reported RP City: Not Reported RP State: Not Reported More Details Link

| DATABASE | STATUS | DISTANCE | ELEVATION | MAP ID |
|-------------------------|--------|--------------|---------------------|--------------|
| County-AST-FL | Listed | 0.18 miles W | 14 ft | 500 |
| SITE NAME | | | MAPS | ID |
| Banaszak Concrete Corp. | | | <u>1</u> , <u>3</u> | 01574-02-BRO |
| ADDRESS | | | CITY | ZIP |
| 3523 PEMBROKE RD | | | Hollywood | 33021 |



County: Broward

Responsible Agency: Pollution Prevention, Remediation and Air Quality Divisions of Broward County Website: http://dpep.broward.org/Enviros/default.aspx?PossePresentation=FacilitiesAdvancedSearch Website Instructions: Go to URL, under EPD Site Number enter Facility Number and Search.

Facility Number: 01574 DEP ID: 69300390

Alternate Location: Not Reported Tank Number: 01574-02 Install Date: 12/1/1985 Tank Size: 1400

Construction: Y. Polyethylene Content: Y. Unknown Substance

Status: 1. Installation / Modification; Out-of-Service

Location: Above ground

| DATABASE | STATUS | DISTANCE | ELEVATION | MAP ID |
|-------------------------|--------|--------------|-------------|--------------|
| County-AST-FL | Listed | 0.18 miles W | 14 ft | 500 |
| SITE NAME | | | MAPS | ID |
| Banaszak Concrete Corp. | | | <u>1, 3</u> | 01574-01-BRO |
| ADDRESS | | | CITY | ZIP |
| 3523 PEMBROKE RD | | Hollywood | 33021 | |

DETAILS

County: Broward

Responsible Agency: Pollution Prevention, Remediation and Air Quality Divisions of Broward County Website: http://dpep.broward.org/Enviros/default.aspx?PossePresentation=FacilitiesAdvancedSearch Website Instructions: Go to URL, under EPD Site Number enter Facility Number and Search.

Facility Number: 01574 DEP ID: 69300390

Alternate Location: Not Reported Tank Number: 01574-01

I ank Number: 015/4-01
Install Date: 12/1/1985
Tank Size: 1000
Construction: C. Steel
Content: D. Vehicular Diesel
Status: B. Removed From Site
Location: Above ground



| DATABASE | STATUS | DISTANCE | ELEVATION | MAP ID |
|------------------|-------------------------|--------------|-----------|-----------|
| County-Others-FL | Listed | 0.18 miles W | 14 ft | 500 |
| | SITE NAME | | | ID |
| Bar | Banaszak Concrete Corp. | | | 01574-BRO |
| | ADDRESS | | | ZIP |
| 3523 PEMBROKE RD | | | Hollywood | 33021 |
| DETAILS | | | | |

County: Broward

Website: http://dpep.broward.org/Enviros/default.aspx?PossePresentation=FacilityNumberSearch Go to this website and search using the facility number for more site information.

Responsible Agency: Pollution Prevention, Remediation and Air Quality Division of Broward County

Type: Hazardous Material Sites

URL: http://dpep.broward.org/Enviros/default.aspx?PossePresentation=FacilitiesAdvancedSearch URL Instructions: Go to URL, enter Facility Number under EPD Site Number and Click Search.

Facility Number: 01574

| DATABASE | STATUS | DISTANCE | ELEVATION | MAP ID |
|------------------|------------------------|--------------|-----------|---------|
| ENF-Tanks-FL | Listed | 0.18 miles W | 14 ft | 500 |
| SITE NAME | | | MAPS | ID |
| BANAS | BANASZAK CONCRETE CORP | | | 9300390 |
| ADDRESS | | CITY | ZIP | |
| 3523 PEMBROKE RD | | HOLLYWOOD | 33021 | |



Facility ID: 9300390
County Name: Broward
Activity Office: TKBWNR
DEP Contractor Owned: N
Longitude: -80.178611111111
Latitude: 25.995277777778
Activity Name: Legacy

Activity Opened Date: 3/9/2000
Activity Closed Date: 3/17/2000
Evaluation Result: In Compliance
Inspector Name: Zawodny, Lillian
Underground Storage Tank (UST): 0
Aboveground Storage Tank (AST): 1
Mineral Acid Tank (MAT): Not Reported
Project Description: Annual Compliance

Activity Name: Legacy

Activity Opened Date: 11/3/2000 Activity Closed Date: 11/14/2000

Evaluation Result: Minor Out of Compliance

Inspector Name: Schwartz, Marilyn Underground Storage Tank (UST): 0 Aboveground Storage Tank (AST): 1 Mineral Acid Tank (MAT): Not Reported Project Description: Annual Compliance

Activity Name: Legacy

More Details Link

| DATABASE | STATUS | DISTANCE | ELEVATION | MAP ID |
|------------------------------|--------|--------------|---------------------|-----------|
| County-Others-FL | Listed | 0.18 miles E | 5 ft | 501 |
| SITE NAME | | | MAPS | ID |
| Winsted Thermographers, Inc. | | | <u>1</u> , <u>3</u> | 02808-BRO |
| ADDRESS | | CITY | ZIP | |
| 917 SW 10TH ST | | | Hallandale Beach | 33009 |



County: Broward

Website: http://dpep.broward.org/Enviros/default.aspx?PossePresentation=FacilityNumberSearch Go to this website and search using the facility number for more site information.

Responsible Agency: Pollution Prevention, Remediation and Air Quality Division of Broward County

Type: Hazardous Material Sites

URL: http://dpep.broward.org/Enviros/default.aspx?PossePresentation=FacilitiesAdvancedSearch URL Instructions: Go to URL, enter Facility Number under EPD Site Number and Click Search.

Facility Number: 02808

| DATABASE | STATUS | DISTANCE | ELEVATION | MAP ID |
|----------------------------|--------|--------------|---------------------|--------------|
| HWM-FL | Listed | 0.18 miles E | 5 ft | 501 |
| SITE NAME | | | MAPS | ID |
| Winsted Thermographers Inc | | | <u>1</u> , <u>3</u> | FLD982109944 |
| ADDRESS | | | CITY | ZIP |
| 917 Sw 10th | | | Hallandale | 33009 |



Status URL: https://fldeploc.dep.state.fl.us/www_rcra/reports/genhistory.asp?epaid=FLD982109944&name=Winsted%20Thermographers%20Inc

Oculus URL: http://depedms.dep.state.fl.us/Oculus/servlet/login?action=login

Search URL Instructions: Go to URL, choose Catalog of Hazardous Waste, choose search by property, under property, look for Facility-Site ID, enter EPA

ID and search.

EPA ID: FLD982109944 Location ID: 134059 Site ID: 36243 Handler: CES

District Office Code: SED District Office: Southeast District

County: 6

Contact: Ron Jacobowitz Phone: Not Reported OOIC: HANDL

Relation Feature: VICIN

Facility Inspection Type: CESQG-FOLL Last Inspection Date: 4/12/2012 Status: NOT REVIEWED

Datum: NAD83

Collection Method: ADDM
Collection Name: INITIAL LOAD
Collection Date: 10/18/1996
Collection Affiliate: DEP
Collection Program: HW
Coordinate Accuracy: 4
Map Source: Not Reported

Map Scale: 0

Verification Method: Not Reported

| DATABASE | STATUS | DISTANCE | ELEVATION | MAP ID |
|----------------------------|--------|--------------|---------------------|--------------|
| RCRA-CESQG-US | Listed | 0.18 miles E | 5 ft | 501 |
| SITE NAME | | | MAPS | ID |
| WINSTED THERMOGRAPHERS INC | | | <u>1</u> , <u>3</u> | FLD982109944 |
| ADDRESS | | | CITY | ZIP |
| 917 SW 10TH | | | HALLANDALE | 330090000 |



Additional details may be found online using the following link:

http://oaspub.epa.gov/enviro/fii_query_dtl.disp_program_facility?pgm_sys_id_in=FLD982109944&pgm_sys_acrnm_in=RCRAINFO

Source Type: Implementer Generator Status Universe: CEG

Generator Status: Conditionally Exempt Small Quantity Generator NAICS1: COMMERCIAL PRINTING (EXCEPT SCREEN AND BOOKS)

Active Site Indicator: H----

Owner Name: RON JACOBOWITZ

In Handler Universes: Y
In a Universe: Y

Short Term Generator: N Importer Activity: N Mixed Waste Generator: N Transporter Activity: N Transfer Facility: N Recycler Activity: N Onsite Burner Exemption: N Furnace Exemption: N

Underground Injection Activity: N Receives Waste From Off-site: N

Universal Waste: N

Universal Waste Destination Facility: N

Used Oil Universe: NNNNNNN Federal Universal Waste: N

Active Site Federally Regulated TSDF: -----

Active Site Converter TSDF: ----Active Site State Regulated TSDF: ------

| DATABASE | STATUS | DISTANCE | ELEVATION | MAP ID |
|--|-----------|--------------|---------------------|-----------|
| County-Others-FL | Listed | 0.18 miles E | 4 ft | 502 |
| | SITE NAME | | | ID |
| City of Hallandale Beach - L.S. # 13 (Wastewater) | | | <u>1</u> , <u>3</u> | 13236-BRO |
| ADDRESS | | | CITY | ZIP |
| 912 SW 8TH ST | | | Hallandale Beach | 33009 |



County: Broward

Website: http://dpep.broward.org/Enviros/default.aspx?PossePresentation=FacilityNumberSearch Go to this website and search using the facility number for more site information.

Responsible Agency: Pollution Prevention, Remediation and Air Quality Division of Broward County

Type: Hazardous Material Sites

URL: http://dpep.broward.org/Enviros/default.aspx?PossePresentation=FacilitiesAdvancedSearch URL Instructions: Go to URL, enter Facility Number under EPD Site Number and Click Search.

Facility Number: 13236

| DATABASE | STATUS | DISTANCE | ELEVATION | MAP ID |
|------------------|--------|--------------|---------------------|---------|
| AST-FL | Listed | 0.19 miles E | 11 ft | 503 |
| SITE NAME | | | MAPS | ID |
| HAL'S TOWING | | | <u>1</u> , <u>3</u> | 9047513 |
| ADDRESS | | | CITY | ZIP |
| 2437 PEMBROKE RD | | | HOLLYWOOD | 33020 |



Facility and Tank

Oculus URL: http://depedms.dep.state.fl.us/Oculus/servlet/login?action=login

URL Instructions: Go to URL, Choose catalog of Storage Tanks, choose Search by Property, under Property, look for Facility-Site ID, enter Facility Id and

Search.

Facility ID: 9047513

County: 6

Facility Status: CLOSED

Facility Type: C

Type Description: Fuel user/Non-retail

DEP CO: P

Score: Not Reported

Score Effective Date: Not Reported Score When Ranked: Not Reported

Operator: HAL KUSHNER Phone: (305)925-3371 Name Changed: 7/9/1998 Address Changed: Not Reported

Section: Not Reported Township: Not Reported Range: Not Reported

Primary Related Party ID: 12270 Primary RP Role: ACCOUNT OWNER

RP Begin Date: 5/20/1994 RP Name: KUSHNER INC

RP Address1: 2437 PEMBROKE RD RP Address2: Not Reported RP City: HOLLYWOOD

RP State: FL

| DATABASE | STATUS | DISTANCE | ELEVATION | MAP ID |
|-----------------------|--------|--------------|-------------|--------------|
| County-AST-FL | Listed | 0.19 miles E | 11 ft | 503 |
| SITE NAME | | | MAPS | ID |
| HTS Towing & Recovery | | | <u>1, 3</u> | 04106-01-BRO |
| ADDRESS | | | CITY | ZIP |
| 2437 PEMBROKE RD | | | Hollywood | 33020 |



County: Broward

Responsible Agency: Pollution Prevention, Remediation and Air Quality Divisions of Broward County Website: http://dpep.broward.org/Enviros/default.aspx?PossePresentation=FacilitiesAdvancedSearch

Website Instructions: Go to URL, under EPD Site Number enter Facility Number and Search.

Facility Number: 04106 DEP ID: 69047513

Alternate Location: Not Reported Tank Number: 04106-01 Install Date: 8/8/1989 Tank Size: 1000 Construction: C. Steel

Content: D. Vehicular Diesel Status: B. Removed From Site Location: Above ground

| DATABASE | STATUS | DISTANCE | ELEVATION | MAP ID |
|------------------|-----------------------|--------------|-----------|-----------|
| County-Others-FL | Listed | 0.19 miles E | 11 ft | 503 |
| | SITE NAME | | | ID |
| нт | HTS Towing & Recovery | | | 04106-BRO |
| ADDRESS | | CITY | ZIP | |
| 2437 PEMBROKE RD | | Hollywood | 33020 | |

DETAILS

County: Broward

Website: http://dpep.broward.org/Enviros/default.aspx?PossePresentation=FacilityNumberSearch Go to this website and search using the facility number

for more site information.

Responsible Agency: Pollution Prevention, Remediation and Air Quality Division of Broward County

Type: Hazardous Material Sites

URL: http://dpep.broward.org/Enviros/default.aspx?PossePresentation=FacilitiesAdvancedSearch URL Instructions: Go to URL, enter Facility Number under EPD Site Number and Click Search.

Facility Number: 04106



| DATABASE | STATUS | DISTANCE | ELEVATION | MAP ID |
|------------------|--------|--------------|---------------------|---------|
| Lust-Other-FL | Listed | 0.19 miles E | 11 ft | 503 |
| SITE NAME | | | MAPS | ID |
| HAL'S TOWING | | | <u>1</u> , <u>3</u> | 9047513 |
| ADDRESS | | CITY | ZIP | |
| 2437 PEMBROKE RD | | | HOLLYWOOD | 33020 |

Discharge Information

Oculus URL: http://depedms.dep.state.fl.us/Oculus/servlet/login?action=login

URL Instructions: Go to URL, Choose catalog of Storage Tanks, choose Search by Property, under Property, look for Facility-Site ID, enter Facility Id and Search.

Facility ID: 9047513

District: SED County Code: 6

County Name: BROWARD Facility Status: CLOSED

Facility Type: C

Facility Type Description: Fuel user/Non-retail Discharge Combined With: Not Reported

Discharge Date: 12/27/1988

Discharge Cleanup Status: NREQ - CLEANUP NOT REQUIRED

Discharge Cleanup Status Date: 4/23/2001 Cleanup Work Status: COMPLETED

Cleanup Required: N - NO CLEANUP REQUIRED

Information Source: E - EDI Other Source: Not Reported Eligibility Indicator: I - INELIGIBLE

Site Mgr: Not Reported

Site Mgr End Date: Not Reported Tank Office: Not Reported Rank: Not Reported SCORE: Not Reported

Score Effective Date: Not Reported



| DATABASE | STATUS | DISTANCE | ELEVATION | MAP ID | |
|------------------|---|-------------|---------------|-----------|--|
| County-Others-FL | Listed | 0.2 miles N | 8 ft | 504 | |
| | SITE NAME | | | ID | |
| U.S. Technolo | U.S. Technology & Science-Real Estate Corp. | | | 01690-BRO | |
| | ADDRESS | | | ZIP | |
| 3133 SW 25TH ST | | | Pembroke Park | 33009 | |
| | DETAILS | | | | |

County: Broward

Website: http://dpep.broward.org/Enviros/default.aspx?PossePresentation=FacilityNumberSearch Go to this website and search using the facility number for more site information.

Responsible Agency: Pollution Prevention, Remediation and Air Quality Division of Broward County

Type: Hazardous Material Sites

URL: http://dpep.broward.org/Enviros/default.aspx?PossePresentation=FacilitiesAdvancedSearch URL Instructions: Go to URL, enter Facility Number under EPD Site Number and Click Search.

Facility Number: 01690

| DATABASE | STATUS | DISTANCE | ELEVATION | MAP ID |
|------------------------------|--------|------------------|-------------|--------------|
| HWM-FL | Listed | 0.2 miles N | 8 ft | 504 |
| SITE NAME | | | MAPS | ID |
| Aluminum Marine Products Inc | | | <u>1, 3</u> | FLD982170250 |
| ADDRESS | | CITY | ZIP | |
| 3133 SW 25th St | | Hallandale Beach | 33009 | |



Status URL: Not Reported

Oculus URL: http://depedms.dep.state.fl.us/Oculus/servlet/login?action=login

Search URL Instructions: Go to URL, choose Catalog of Hazardous Waste, choose search by property, under property, look for Facility-Site ID, enter EPA

ID and search.

EPA ID: FLD982170250 Location ID: 134557 Site ID: 49678 Handler: CLO

District Office Code: SED District Office: Southeast District

County: 6

Contact: Not Reported Phone: Not Reported OOIC: HANDL

Relation Feature: CENTR Facility Inspection Type: CLO-SV Last Inspection Date: 4/23/2010

Status: REVIEWED Datum: NAD83

Collection Method: DPHO Collection Name: KNAUSS_E Collection Date: 8/22/2007

Collection Affiliate: DEPARTMENT OF ENVIRONMENTAL PROTECTION

Collection Program: HW Coordinate Accuracy: 3 Map Source: 2004 DOQQS Map Scale: 24000

Verification Method: DPHO More Details Link

| DATABASE | STATUS | DISTANCE | ELEVATION | MAP ID |
|------------------------------|--------|-------------|---------------------|--------------|
| RCRA-NON-US | Listed | 0.2 miles N | 8 ft | 504 |
| SITE NAME | | | MAPS | ID |
| ALUMINUM MARINE PRODUCTS INC | | | <u>1</u> , <u>3</u> | FLD982170250 |
| ADDRESS | | | CITY | ZIP |
| 3133 SW 25TH ST | | | HALLANDALE BEACH | 33009 |



Additional details may be found online using the following link:

http://oaspub.epa.gov/enviro/fii_query_dtl.disp_program_facility?pgm_sys_id_in=FLD982170250&pgm_sys_acrnm_in=RCRAINFO

Source Type: Implementer Generator Status Universe: N Generator Status: Non-Generator

Active Site Indicator: -----

Owner Name: BRUCE HARRISON

In Handler Universes: N
In a Universe: N
Short Term Generator: N

Importer Activity: N
Mixed Waste Generator: N
Transporter Activity: N
Transfer Facility: N
Recycler Activity: N
Onsite Burner Exemption: N

Onsite Burner Exemption: N Furnace Exemption: N

Underground Injection Activity: N Receives Waste From Off-site: N

Universal Waste: N

Universal Waste Destination Facility: N Used Oil Universe: NNNNNNN

Federal Universal Waste: N

Active Site Federally Regulated TSDF: -----

Active Site Converter TSDF: ----Active Site State Regulated TSDF: ------

Federal Indicator: --More Details Link

| DATABASE | STATUS | DISTANCE | ELEVATION | MAP ID |
|----------------------|--------|---------------------|-----------|--------|
| SWF-FL | Listed | 0.2 miles E | 11 ft | 505 |
| SITE NAME | | | MAPS | ID |
| MICHAEL WEATHERSPOON | | <u>1</u> , <u>3</u> | 101689 | |
| ADDRESS | | CITY | ZIP | |
| 604 NW 10TH STREET | | HALLANDALE | 33009 | |



URL:

DETAILS

Solid Waste Facilities URL Links

 $Test\ Site\ Inventory\ Report\ URL:\ https://fldeploc.dep.state.fl.us/www_wacs/Reports/SW_Testsite_Inventory_Options.asp?txtFacility=101689$

 $Test\ Site\ Result\ URL:\ https://fldeploc.dep.state.fl.us/www_wacs/Reports/SW_Facility_Testsite_Results_Date.asp?txtFacility=101689$

egulatory Comparison Report

https://fldeploc.dep.state.fl.us/www_wacs/Reports/SW_Facility_Testsite_Results_Analysis_Compliance_Main_2.asp?facilityid=101689

Facility Activities URL: https://fildeploc.dep.state.fl.us/www_wacs/Reports/SW_Facility_Activity.asp?wacsid=101689

GIS Map URL: http://ca.dep.state.fl.us/mapdirect/?focus=solidwaste&zoom=query&querytype=swacs&queryvalues=101689
Documents in OCULUS URL: https://fldeploc.dep.state.fl.us/WWW_WACS/REPORTS/SW_Facility_Docs.asp?wacsid=101689
PA Permits URL: https://fldeploc.dep.state.fl.us/www_wacs/Reports/SW_Facility_PA_Permit_Inventory.asp?facilityid=101689

Search URL: http://depedms.dep.state.fl.us/Oculus/servlet/login

Search URL Instructions: Go to URL, Click on Public Log in, Search by Solid Waste and Enter ID for Facility.

Solid Waste Facilities Information

County: BROWARD
District: SED
Facility ID: 101689
Section: Not Reported
Township: Not Reported
Range: Not Reported

Responsible Authority Name: Not Reported Responsible Authority Address: Not Reported Responsible Authority City: Not Reported Responsible Authority State: Not Reported Responsible Authority Zip: Not Reported Responsible Authority Phone Number: Responsible Authority Email Address: Site Supervisor Name: Not Reported

| DATABASE | STATUS | DISTANCE | ELEVATION | MAP ID |
|----------------------|--------|-------------|---------------------|----------|
| WTC-FL | Listed | 0.2 miles E | 11 ft | 505 |
| SITE NAME | | | MAPS | ID |
| MICHAEL WEATHERSPOON | | | <u>1</u> , <u>3</u> | 00101689 |
| ADDRESS | | CITY | ZIP | |
| 604 NW 10TH STREET | | HALLANDALE | 33009 | |



Facility Information

Oculus URL: http://depedms.dep.state.fl.us/Oculus/servlet/login?action=login

Oculus URL Instructions: Go to URL, choose catalog of Waste Cleanup, choose Search by Property, under Property, look for Facility-Site ID, Enter WACS

ID and Search. Facility ID: 00101689 County: BROWARD

DBA: MIKE'S AFFORDABLE MOBILE TIRE SERVICE

Issued Date: 4/30/2015 Type of Collector: FOR HIRE

Contact: UNITED STATES CORPORATION AGENTS, INC

Phone: 9543254677

Issued Date: 2/21/2014 Type of Collector: FOR HIRE

Contact: UNITED STATES CORPORATION AGENTS, INC

Phone: 9543254677

Waste Collection Information Facility ID: 00101689 GMS ID: Not Reported

District: SED

Report Date: 12/31/2014

Waste Code - Description: 161- WASTE TIRES COLLECTED

Amount: 100 Unit: TON

| DATABASE | STATUS | DISTANCE | ELEVATION | MAP ID |
|-------------------|--------|---------------------|-----------|--------|
| County-Others-FL | Listed | 0.21 miles E | 6 ft | 506 |
| SITE NAME | | | MAPS | ID |
| Sunset Club Lease | | <u>1</u> , <u>3</u> | 01370-BRO | |
| ADDRESS | | CITY | ZIP | |
| 2727 JOHNSON ST | | Hollywood | 33020 | |



County: Broward

Website: http://dpep.broward.org/Enviros/default.aspx?PossePresentation=FacilityNumberSearch Go to this website and search using the facility number for more site information.

Responsible Agency: Pollution Prevention, Remediation and Air Quality Division of Broward County

Type: Hazardous Material Sites

URL: http://dpep.broward.org/Enviros/default.aspx?PossePresentation=FacilitiesAdvancedSearch URL Instructions: Go to URL, enter Facility Number under EPD Site Number and Click Search.

Facility Number: 01370

| DATABASE | STATUS | DISTANCE | ELEVATION | MAP ID |
|-------------------------------------|-----------|--------------|---------------------|--------|
| Hist-SWF-FL | ACTIVE(A) | 0.21 miles S | 10 ft | 507 |
| | SITE NAME | | | ID |
| CITY OF HALLANDALE TRANSFER STATION | | | <u>1</u> , <u>3</u> | 53302 |
| ADDRESS | | | CITY | ZIP |
| 609 NW 8TH AVENUE | | HALLANDALE | 33009 | |



County: BROWARD District: SED Section: 21 Township: 51S Range: 42E

Responsible Authority Name: SALVATORE SCHILLACI Responsible Authority Address: 630 NW 2 STREET

Responsible Authority City: HALLANDALE

Responsible Authority State: FL Responsible Authority Zip: 33009 Responsible Phone Number: 9544571604

Email Address: Not Reported

Site Supervisor Name: SALVATORE SCHILLACI

Site Supervisor Address: Not Reported Site Supervisor City: Not Reported Site Supervisor State: Not Reported Site Supervisor Zip: Not Reported

Site Supervisor Phone Number: 9544571604

Email Address1: Not Reported Land Owner Name: Not Reported Land Owner Address: Not Reported Land Owner City: Not Reported Land Owner State: Not Reported Land Owner Zip: Not Reported

Land Owner Phone Number: Not Reported Class Type: PROCESSING FACILITY Class Description: TRANSFER STATION

| DATABASE | STATUS | DISTANCE | ELEVATION | MAP ID |
|-------------------------------------|--------|---------------------|-----------|--------|
| SWF-FL | Active | 0.21 miles S | 10 ft | 507 |
| SITE NAME | | | MAPS | ID |
| CITY OF HALLANDALE TRANSFER STATION | | <u>1</u> , <u>3</u> | 53302 | |
| ADDRESS | | CITY | ZIP | |
| 609 NW 8TH AVENUE | | HALLANDALE | 33009 | |



URL:

DETAILS

Solid Waste Facilities URL Links

Test Site Inventory Report URL: https://fldeploc.dep.state.fl.us/www_wacs/Reports/SW_Testsite_Inventory_Options.asp?txtFacility=53302

Test Site Result URL: https://fldeploc.dep.state.fl.us/www_wacs/Reports/SW_Facility_Testsite_Results_Date.asp?txtFacility=53302

Regulatory Comparison Report

https://fldeploc.dep.state.fl.us/www_wacs/Reports/SW_Facility_Testsite_Results_Analysis_Compliance_Main_2.asp?facilityid=53302

 $Facility\ Activities\ URL:\ https://fldeploc.dep.state.fl.us/www_wacs/Reports/SW_Facility_Activity.asp?wacsid=53302$

GIS Map URL: http://ca.dep.state.fl.us/mapdirect/?focus=solidwaste&zoom=query&querytype=swacs&queryvalues=53302 Documents in OCULUS URL: https://fldeploc.dep.state.fl.us/WWW_WACS/REPORTS/SW_Facility_Docs.asp?wacsid=53302 PA Permits URL: https://fldeploc.dep.state.fl.us/www_wacs/Reports/SW_Facility_PA_Permit_Inventory.asp?facilityid=53302

Search URL: http://depedms.dep.state.fl.us/Oculus/servlet/login

Search URL Instructions: Go to URL, Click on Public Log in, Search by Solid Waste and Enter ID for Facility.

Solid Waste Facilities Information

County: BROWARD District: SED Facility ID: 53302 Section: 21 Township: 51S Range: 42E

Responsible Authority Name: SALVATORE SCHILLACI Responsible Authority Address: 630 NW 2 STREET

Responsible Authority City: HALLANDALE

Responsible Authority State: FL Responsible Authority Zip: 33009

Responsible Authority Phone Number: 9544571604

| DATABASE | STATUS | DISTANCE | ELEVATION | MAP ID |
|-------------------------------------|--------|--------------|---------------------|--------|
| SWLF-US | Listed | 0.21 miles S | 10 ft | 507 |
| SITE NAME | | | MAPS | ID |
| CITY OF HALLANDALE TRANSFER STATION | | | <u>1</u> , <u>3</u> | 3675 |
| ADDRESS | | | CITY | ZIP |
| 609 NW 8TH AVENUE | | | HALLANDALE | 33009 |



Facility Object ID: 3675 Facility ID: 12660

FRS Registry ID: NOT AVAILABLE

Permit Number: 53302 County FIPS Code: 12011 Facility County: BROWARD Facility Country: USA

Facility Address 2: NOT AVAILABLE
Facility Zip Plus 4 Digits: NOT AVAILABLE

Facility Type: TRANSFER

Status: OPEN

Status Date: NOT AVAILABLE Closed Date: NOT AVAILABLE Owner Name: SALVATORE SCHILLACI Telephone Number: (954) 457-1604

NAICS Code: 562111

NAICS Description: WASTE TRANSFER STATIONS

Methodology Used to Validate Geospatial Location: IMAGERY/OTHER Date when Geospatial Location was Last Validated: 2015-10-16T00:00:00.000Z

Website: NOT AVAILABLE

Source: http://www.dep.state.fl.us/waste/categories/solid_waste/

Source Date: 10/14/2015

Agency Provided Latitude: 25.991906 Agency Provided Longitude: -80.160345

| DATABASE | STATUS | DISTANCE | ELEVATION | MAP ID |
|------------------|--------------------------|---------------|-------------|-----------|
| County-Others-FL | Listed | 0.21 miles N | 5 ft | 508 |
| | SITE NAME | | | ID |
| All | Allied Building Products | | <u>1, 3</u> | 07172-BRO |
| | ADDRESS | | CITY | ZIP |
| 2435 SW 32ND AVE | | Pembroke Park | 33023 | |



County: Broward

Website: http://dpep.broward.org/Enviros/default.aspx?PossePresentation=FacilityNumberSearch Go to this website and search using the facility number for more site information.

Responsible Agency: Pollution Prevention, Remediation and Air Quality Division of Broward County

Type: Hazardous Material Sites

URL: http://dpep.broward.org/Enviros/default.aspx?PossePresentation=FacilitiesAdvancedSearch URL Instructions: Go to URL, enter Facility Number under EPD Site Number and Click Search.

Facility Number: 07172

| DATABASE | STATUS | DISTANCE | ELEVATION | MAP ID |
|----------------------------------|--------|--------------|---------------------|---------|
| AST2-FL | Listed | 0.21 miles W | 4 ft | 509 |
| SITE NAME | | | MAPS | ID |
| HOLLYWOOD CITY LIFT STATION W-27 | | | <u>1</u> , <u>3</u> | 8622367 |
| ADDRESS | | CITY | ZIP | |
| 3145 ARTHUR ST | | HOLLYWOOD | 33021 | |



Facility Information

URL: http://www.dep.state.fl.us/waste/categories/tanks/pages/first_inst.htm URL Instructions: Go to URL, Open First Portal, and Search in Cover Page Report.

Facility ID: 8622367 County: BROWARD

Facility Type: Local Government (H) DEP Contractor Owned: PND Facility Status: OPEN

Facility Determination: Double Wall (DW)

Total Number of Tanks: 1

Total Number of Single Walled Tanks: 0
Total Number of Double Walled Tanks: 1
Total Number of Aboveground Storage Tanks: 1
Number of AST Single Walled Tanks: 0
Number of AST Double Walled Tanks: 1
Total Number of Underground Storage Tanks: 0
Number of UST Single Walled Tanks: 0
Number of UST Double Walled Tanks: 0

Additional Tank Information Tank location: Aboveground

Alias: 7 Gallons: 1000

Content: Emerg Generator Diesel (G)

Install Date: 10/01/1990
Tank Status: In Service (U)
More Details Link

| DATABASE | STATUS | DISTANCE | ELEVATION | MAP ID |
|----------------------------------|--------|---------------------|-----------|--------|
| AST-FL | Listed | 0.21 miles W | 4 ft | 509 |
| SITE NAME | | | MAPS | ID |
| HOLLYWOOD CITY LIFT STATION W-27 | | <u>1</u> , <u>3</u> | 8622367 | |
| ADDRESS | | CITY | ZIP | |
| 3145 ARTHUR ST | | HOLLYWOOD | 33021 | |



Facility and Tank

Oculus URL: http://depedms.dep.state.fl.us/Oculus/servlet/login?action=login

URL Instructions: Go to URL, Choose catalog of Storage Tanks, choose Search by Property, under Property, look for Facility-Site ID, enter Facility Id and

Search.

Facility ID: 8622367

County: 6

Facility Status: OPEN Facility Type: H

Type Description: Local Government

DEP CO: P

Score: Not Reported

Score Effective Date: Not Reported Score When Ranked: Not Reported

Operator: Not Reported Phone: Not Reported

Name Changed: Not Reported Address Changed: Not Reported

Section: Not Reported Township: Not Reported Range: Not Reported

Primary Related Party ID: Not Reported Primary RP Role: Not Reported

RP Role: Not Reported
RP Begin Date: Not Reported
RP Name: Not Reported
RP Address1: Not Reported
RP Address2: Not Reported
RP City: Not Reported
RP State: Not Reported
More Details Link

| DATABASE | STATUS | DISTANCE | ELEVATION | MAP ID |
|-----------------------------|-----------|---------------------|--------------|--------|
| County-AST-FL | Listed | 0.21 miles W | 4 ft | 509 |
| | SITE NAME | | | ID |
| City of Hollywood - LS W-27 | | <u>1</u> , <u>3</u> | 02113-01-BRO | |
| ADDRESS | | CITY | ZIP | |
| 3145 ARTHUR ST | | Hollywood | 33021 | |



County: Broward

Responsible Agency: Pollution Prevention, Remediation and Air Quality Divisions of Broward County Website: http://dpep.broward.org/Enviros/default.aspx?PossePresentation=FacilitiesAdvancedSearch

Website Instructions: Go to URL, under EPD Site Number enter Facility Number and Search.

Facility Number: 02113 DEP ID: 68622367

Alternate Location: Not Reported Tank Number: 02113-01 Install Date: 12/18/1990 Tank Size: 1000 Construction: C. Steel

Content: G. Diesel; Emergency Generator

Status: U. In-Service Location: Above ground

| DATABASE | STATUS | DISTANCE | ELEVATION | MAP ID |
|------------------|-----------------------------|--------------|---------------------|-----------|
| County-Others-FL | Listed | 0.21 miles W | 4 ft | 509 |
| | SITE NAME | | | ID |
| City (| City of Hollywood - LS W-27 | | <u>1</u> , <u>3</u> | 02113-BRO |
| ADDRESS | | CITY | ZIP | |
| 3145 ARTHUR ST | | Hollywood | 33021 | |

DETAILS

County: Broward

Website: http://dpep.broward.org/Enviros/default.aspx?PossePresentation=FacilityNumberSearch Go to this website and search using the facility number

for more site information.

Responsible Agency: Pollution Prevention, Remediation and Air Quality Division of Broward County

Type: Hazardous Material Sites

URL: http://dpep.broward.org/Enviros/default.aspx?PossePresentation=FacilitiesAdvancedSearch URL Instructions: Go to URL, enter Facility Number under EPD Site Number and Click Search.

Facility Number: 02113



| DATABASE | STATUS | DISTANCE | ELEVATION | MAP ID |
|----------------|----------------------------------|--------------|-------------|---------|
| ENF-Tanks-FL | Listed | 0.21 miles W | 4 ft | 509 |
| | SITE NAME | | | ID |
| HOLLYWO | HOLLYWOOD CITY LIFT STATION W-27 | | <u>1, 3</u> | 8622367 |
| ADDRESS | | CITY | ZIP | |
| 3145 ARTHUR ST | | | HOLLYWOOD | 33021 |
| DETAILO | | | | |

Facility ID: 8622367
County Name: Broward
Activity Office: TKBWNR
DEP Contractor Owned: N
Longitude: -80.172777777778
Latitude: 26.02222222222
Activity Name: Legacy

Activity Opened Date: 11/5/1999 Activity Closed Date: 11/23/1999

Evaluation Result: Minor Out of Compliance

Inspector Name: Unknown, User Underground Storage Tank (UST): 0 Aboveground Storage Tank (AST): 1 Mineral Acid Tank (MAT): Not Reported Project Description: Annual Compliance

Activity Name: Legacy
Activity Opened Date: 9/1/2000
Activity Closed Date: 9/29/2000
Evaluation Result: In Compliance
Inspector Name: Schwartz, Marilyn
Underground Storage Tank (UST): 0
Aboveground Storage Tank (AST): 1
Mineral Acid Tank (MAT): Not Reported
Project Description: Annual Compliance

Activity Name: Legacy
More Details Link



| DATABASE | STATUS | DISTANCE | ELEVATION | MAP ID |
|----------------------------------|--------|---------------------|-----------|--------|
| Hist-ENF-Tanks-FL | Listed | 0.21 miles W | 4 ft | 509 |
| SITE NAME | | MAPS | ID | |
| Hollywood City Lift Station W-27 | | <u>1</u> , <u>3</u> | 8622367 | |
| ADDRESS | | CITY | ZIP | |
| 3145 ARTHUR ST | | HOLLYWOOD | 33021 | |

Project Num and Description Details: 232163 Compliance Assurance Hist-ENF-Tanks-FL ID: c14a9c15-f6e4-4635-abdd-9817151a59d4 Activity Code Description Detail: TCI Tank Annual Compliance Inspection

Date Done Detail: 01-31-2006 Evaluation Detail: In-Compliance

Fac Name Detail: Hollywood City Lift Station W-27

Hist-ENF-Tanks-FL ID: c615c7fb-830d-4a4a-85b7-211c255568d8
Activity Code Description Detail: TCI Tank Annual Compliance Inspection

Date Done Detail: 04-02-2004 Evaluation Detail: In-Compliance

Fac Name Detail: Hollywood City Lift Station W-27

Hist-ENF-Tanks-FL ID: c615c7fb-830d-4a4a-85b7-211c255568d8 Activity Code Description Detail: TCI Tank Annual Compliance Inspection

Date Done Detail: 12-15-2004 Evaluation Detail: In-Compliance

Fac Name Detail: Hollywood City Lift Station W-27

Hist-ENF-Tanks-FL ID: 0d15d7e6-8418-4edc-aa05-9cbc575746c2 Activity Code Description Detail: TCI Tank Annual Compliance Inspection

Date Done Detail: 02-25-2003 Evaluation Detail: In-Compliance

Fac Name Detail: Hollywood City Lift Station W-27

| DATABASE | STATUS | DISTANCE | ELEVATION | MAP ID |
|----------------------------------|--------|---------------------|-----------|--------|
| UST-FL | Listed | 0.21 miles W | 4 ft | 509 |
| SITE NAME | | MAPS | ID | |
| HOLLYWOOD CITY LIFT STATION W-27 | | <u>1</u> , <u>3</u> | 8622367 | |
| ADDRESS | | CITY | ZIP | |
| 3145 ARTHUR ST | | HOLLYWOOD | 33021 | |



Facility and Tank

Oculus URL: http://depedms.dep.state.fl.us/Oculus/servlet/login?action=login

URL Instructions: Go to URL, Choose catalog of Storage Tanks, choose Search by Property, under Property, look for Facility-Site ID, enter Facility Id and

Search.

Facility ID: 8622367 COUNTY: 6 Facility Status: OPEN

Facility Status: OPEN Facility Type: H

Type Description: Local Government

DEP CO: P

Score: Not Reported

Score Effective Date: Not Reported Score When Ranked: Not Reported

Operator: Not Reported Phone: Not Reported

Name Changed: Not Reported Address Changed: Not Reported

Section: Not Reported Township: Not Reported Range: Not Reported

Primary Related Party ID: Not Reported Primary RP Role: Not Reported

RP Role: Not Reported
RP Begin Date: Not Reported
RP Name: Not Reported
RP Address1: Not Reported
RP Address2: Not Reported
RP City: Not Reported
RP State: Not Reported
More Details Link

| DATABASE | STATUS | DISTANCE | ELEVATION | MAP ID |
|--|--------|---------------------|-----------|--------|
| AST-FL | Listed | 0.22 miles S | 5 ft | 510 |
| SITE NAME | | | MAPS | ID |
| HOLLYWOOD CITY-ORANGEBROOK GOLF COURSE | | <u>1</u> , <u>3</u> | 8944879 | |
| ADDRESS | | CITY | ZIP | |
| 400 ENTRADA DR | | HOLLYWOOD | 33021 | |



Facility and Tank

Oculus URL: http://depedms.dep.state.fl.us/Oculus/servlet/login?action=login

URL Instructions: Go to URL, Choose catalog of Storage Tanks, choose Search by Property, under Property, look for Facility-Site ID, enter Facility Id and

Search.

Facility ID: 8944879

County: 6

Facility Status: OPEN Facility Type: H

Type Description: Local Government

DEP CO: P

Score: Not Reported

Score Effective Date: Not Reported Score When Ranked: Not Reported

Operator: Not Reported Phone: Not Reported

Name Changed: Not Reported Address Changed: Not Reported

Section: Not Reported Township: Not Reported Range: Not Reported

Primary Related Party ID: Not Reported Primary RP Role: Not Reported

RP Begin Date: Not Reported
RP Name: Not Reported
RP Address1: Not Reported
RP Address2: Not Reported
RP City: Not Reported
RP State: Not Reported
More Details Link

| DATABASE | STATUS | DISTANCE | ELEVATION | MAP ID |
|--------------------------|--------|--------------|-----------|--------|
| County-Others-FL | Listed | 0.22 miles S | 5 ft | 510 |
| SITE NAME | | MAPS | ID | |
| Orangebrook Country Club | | <u>1, 3</u> | 01360-BRO | |
| ADDRESS | | CITY | ZIP | |
| 400 ENTRADA ST | | Hollywood | 33021 | |



County: Broward

Website: http://dpep.broward.org/Enviros/default.aspx?PossePresentation=FacilityNumberSearch Go to this website and search using the facility number for more site information.

Responsible Agency: Pollution Prevention, Remediation and Air Quality Division of Broward County

Type: Hazardous Material Sites

URL: http://dpep.broward.org/Enviros/default.aspx?PossePresentation=FacilitiesAdvancedSearch URL Instructions: Go to URL, enter Facility Number under EPD Site Number and Click Search.

Facility Number: 01360

Alternate Location: ENTRADA DR

| DATABASE | STATUS | DISTANCE | ELEVATION | MAP ID |
|--|--------|--------------|---------------------|---------|
| UST-FL | Listed | 0.22 miles S | 5 ft | 510 |
| SITE NAME | | | MAPS | ID |
| HOLLYWOOD CITY-ORANGEBROOK GOLF COURSE | | | <u>1</u> , <u>3</u> | 8944879 |
| ADDRESS | | | CITY | ZIP |
| 400 ENTRADA DR | | | HOLLYWOOD | 33021 |



Facility and Tank

Oculus URL: http://depedms.dep.state.fl.us/Oculus/servlet/login?action=login

URL Instructions: Go to URL, Choose catalog of Storage Tanks, choose Search by Property, under Property, look for Facility-Site ID, enter Facility Id and

Search.

Facility ID: 8944879 COUNTY: 6

Facility Status: OPEN Facility Type: H

Type Description: Local Government

DEP CO: P

Score: Not Reported

Score Effective Date: Not Reported Score When Ranked: Not Reported

Operator: Not Reported Phone: Not Reported

Name Changed: Not Reported Address Changed: Not Reported

Section: Not Reported Township: Not Reported Range: Not Reported

Primary Related Party ID: Not Reported Primary RP Role: Not Reported

RP Begin Date: Not Reported
RP Name: Not Reported
RP Address1: Not Reported
RP Address2: Not Reported
RP City: Not Reported
RP State: Not Reported
More Details Link

| DATABASE | STATUS | DISTANCE | ELEVATION | MAP ID |
|------------------|------------------------------------|--------------|-----------|---------|
| Lust-Other-FL | Listed | 0.22 miles N | 10 ft | 511 |
| | SITE NAME | | | ID |
| BROWARD CI | BROWARD CNTY SCHOOL BD-COLBERT E S | | | 9047325 |
| ADDRESS | | CITY | ZIP | |
| 2701 PLUNKETT ST | | | HOLLYWOOD | 33020 |



Discharge Information

Oculus URL: http://depedms.dep.state.fl.us/Oculus/servlet/login?action=login

URL Instructions: Go to URL, Choose catalog of Storage Tanks, choose Search by Property, under Property, look for Facility-Site ID, enter Facility Id and

Search.

Facility ID: 9047325 District: SED County Code: 6

County Name: BROWARD Facility Status: OPEN Facility Type: I

Facility Type Description: County Government Discharge Combined With: Not Reported

Discharge Date: 3/12/1987

Discharge Cleanup Status: NREQ - CLEANUP NOT REQUIRED

Discharge Cleanup Status Date: 3/7/2007 Cleanup Work Status: COMPLETED

Cleanup Required: N - NO CLEANUP REQUIRED

Information Source: E - EDI Other Source: Not Reported Eligibility Indicator: I - INELIGIBLE

Site Mgr: Not Reported

Site Mgr End Date: Not Reported Tank Office: Not Reported

Rank: 2150

SCORE: Not Reported

Score Effective Date: 10/1/2001

| DATABASE | STATUS | DISTANCE | ELEVATION | MAP ID |
|------------------------------------|--------|--------------|---------------------|---------|
| UST-FL | Listed | 0.22 miles N | 10 ft | 511 |
| SITE NAME | | | MAPS | ID |
| BROWARD CNTY SCHOOL BD-COLBERT E S | | | <u>1</u> , <u>3</u> | 9047325 |
| ADDRESS | | | CITY | ZIP |
| 2701 PLUNKETT ST | | | HOLLYWOOD | 33020 |



Facility and Tank

Oculus URL: http://depedms.dep.state.fl.us/Oculus/servlet/login?action=login

URL Instructions: Go to URL, Choose catalog of Storage Tanks, choose Search by Property, under Property, look for Facility-Site ID, enter Facility Id and

Search.

Facility ID: 9047325 COUNTY: 6

Facility Status: OPEN Facility Type: I

Type Description: County Government

DEP CO: P

Score: Not Reported

Score Effective Date: 10/1/2001 Score When Ranked: 59

Operator: BROWARD CNTY SCHOOL BD

Phone: (954)765-6390 Name Changed: Not Reported Address Changed: Not Reported

Section: 21 Township: 51S Range: 42E

Primary Related Party ID: 2784 Primary RP Role: ACCOUNT OWNER

RP Begin Date: 5/20/1994

RP Name: BROWARD CNTY SCHOOL BD RP Address1: 600 SE THIRD AVE

RP Address1: 600 SE THIRD A RP Address2: Not Reported RP City: FORT LAUDERDALE

RP State: FL

| DATABASE | STATUS | DISTANCE | ELEVATION | MAP ID |
|------------------------|---------------------------------------|---------------|-----------|--------------|
| County-Others-FL | Listed | 0.22 miles SW | 13 ft | 512 |
| | SITE NAME | | | ID |
| OJUS DUMP YO | OJUS DUMP YOUTH COMPLEX & MAINTENANCE | | | 11221-CS-MDD |
| ADDRESS | | | CITY | ZIP |
| Not Reported by Agency | | | | |



County: Miami-Dade

Responsible Agency: Miami-Dade Regulatory and Economic Resources Department

Note: This ID has been assigned by ERS

URL: http://derm.miamidade.gov/NetFYI/cgi/NetFYICgi.EXE?METHOD=ViewLogin

URL Instruction: Go to URL click accept, click library search, click permitted facilities, filter work type group, search by ID

Facility Type: Contaminated Sites

Work Group: SW
Work Number: 1179
File Number: 12839
DEP Number: Not Reported
FOLIO: 3.0123200001e+012
State Class Code: Not Reported
State Class: Not Reported
Eligibility: Not Reported

State Rank, A higher number indicates higher cleanup priority: 0

Phase Code: 5

Phase Description: CONTAMINATION RECOVERY SYSTEM OPERATING

Phase Type: F

Phase Type Description: SITES THAT HAVE DOCUMENTED OFF-SITE CONTAMINATION

Name of the Well Field: Not Reported

The theoretical time for groundwater to reach a production well: Not Reported

UTM Easting: 929036 UTM Northing: 595849

Agency Provided Longitude: -80.16945 Agency Provided Latitude: 25.97054

| DATABASE | STATUS | DISTANCE | ELEVATION | MAP ID |
|------------------------|-------------------------------------|---------------|-----------|--------------|
| County-Others-FL | Listed | 0.22 miles SW | 13 ft | 512 |
| | SITE NAME | | | ID |
| IVES ESTATE | IVES ESTATES PARK (OJUS) MONITORING | | | 11222-CS-MDD |
| ADDRESS | | | CITY | ZIP |
| Not Reported by Agency | | | | |



County: Miami-Dade

Responsible Agency: Miami-Dade Regulatory and Economic Resources Department

Note: This ID has been assigned by ERS

URL: http://derm.miamidade.gov/NetFYI/cgi/NetFYICgi.EXE?METHOD=ViewLogin

URL Instruction: Go to URL click accept, click library search, click permitted facilities, filter work type group, search by ID

Facility Type: Contaminated Sites

Work Group: SW
Work Number: 1179
File Number: 12839
DEP Number: Not Reported
FOLIO: 3.0123200001e+012
State Class Code: Not Reported
State Class: Not Reported
Eligibility: Not Reported

State Rank, A higher number indicates higher cleanup priority: 0

Phase Code: 6

Phase Description: NATURAL ATTENUATION MONITORING PLAN APPROVED

Phase Type: F

Phase Type Description: SITES THAT HAVE DOCUMENTED OFF-SITE CONTAMINATION

Name of the Well Field: Not Reported

The theoretical time for groundwater to reach a production well: Not Reported

UTM Easting: 929036 UTM Northing: 595849

Agency Provided Longitude: -80.16945 Agency Provided Latitude: 25.97054

| DATABASE | STATUS | DISTANCE | ELEVATION | MAP ID |
|------------------------|--|---------------|-----------|--------------|
| County-Others-FL | Listed | 0.22 miles SW | 14 ft | 513 |
| | SITE NAME | | | ID |
| OJUS DUMP-AMN | OJUS DUMP-AMMONIA BOUNDARY REMEDIATION | | | 11164-CS-MDD |
| ADDRESS | | | CITY | ZIP |
| Not Reported by Agency | | | | |



County: Miami-Dade

Responsible Agency: Miami-Dade Regulatory and Economic Resources Department

Note: This ID has been assigned by ERS

URL: http://derm.miamidade.gov/NetFYI/cgi/NetFYICgi.EXE?METHOD=ViewLogin

URL Instruction: Go to URL click accept, click library search, click permitted facilities, filter work type group, search by ID

Facility Type: Contaminated Sites

Work Group: SW
Work Number: 1179
File Number: 12839
DEP Number: Not Reported
FOLIO: 3.0123200001e+012
State Class Code: Not Reported
State Class: Not Reported
Eligibility: Not Reported

State Rank, A higher number indicates higher cleanup priority: 0

Phase Code: 5

Phase Description: CONTAMINATION RECOVERY SYSTEM OPERATING

Phase Type: F

Phase Type Description: SITES THAT HAVE DOCUMENTED OFF-SITE CONTAMINATION

Name of the Well Field: Not Reported

The theoretical time for groundwater to reach a production well: Not Reported

UTM Easting: 929036 UTM Northing: 595849

Agency Provided Longitude: -80.16945 Agency Provided Latitude: 25.97054

| DATABASE | STATUS | DISTANCE | ELEVATION | MAP ID |
|------------------|---|--------------|---------------|-----------|
| County-Others-FL | Listed | 0.22 miles N | 6 ft | 514 |
| | SITE NAME | | | ID |
| Town of Pembroke | Town of Pembroke Park-SW. P. SPk. Rd. & S.W. 24 St. | | | 07540-BRO |
| ADDRESS | | | CITY | ZIP |
| 2400 S PARK RD | | | Pembroke Park | 33009 |



County: Broward

Website: http://dpep.broward.org/Enviros/default.aspx?PossePresentation=FacilityNumberSearch Go to this website and search using the facility number

for more site information.

Responsible Agency: Pollution Prevention, Remediation and Air Quality Division of Broward County

Type: Hazardous Material Sites

URL: http://dpep.broward.org/Enviros/default.aspx?PossePresentation=FacilitiesAdvancedSearch URL Instructions: Go to URL, enter Facility Number under EPD Site Number and Click Search.

Facility Number: 07540

Alternate Location: Not Reported

| DATABASE | STATUS | DISTANCE | ELEVATION | MAP ID |
|------------------|---|--------------|-----------|-----------|
| County-Others-FL | Listed | 0.23 miles E | 10 ft | 515 |
| | SITE NAME | | | ID |
| Pembroke Rece | Pembroke Reconditioning & Storage Corporation | | | 16813-BRO |
| ADDRESS | | | CITY | ZIP |
| 2425 PEMBROKE RD | | | Hollywood | 33020 |

DETAILS

County: Broward

Website: http://dpep.broward.org/Enviros/default.aspx?PossePresentation=FacilityNumberSearch Go to this website and search using the facility number for more site information.

Responsible Agency: Pollution Prevention, Remediation and Air Quality Division of Broward County

Type: Hazardous Material Sites

URL: http://dpep.broward.org/Enviros/default.aspx?PossePresentation=FacilitiesAdvancedSearch URL Instructions: Go to URL, enter Facility Number under EPD Site Number and Click Search.

Facility Number: 16813

Alternate Location: Not Reported

| DATABASE | STATUS | DISTANCE | ELEVATION | MAP ID |
|------------------|----------------------------|--------------|-------------|-----------|
| County-Others-FL | Listed | 0.23 miles E | 10 ft | 515 |
| | SITE NAME | | | ID |
| Euro | Euro Caribbean Auto Center | | <u>1, 3</u> | 14708-BRO |
| ADDRESS | | CITY | ZIP | |
| 2425 PEMBROKE RD | | Hollywood | 33020 | |



County: Broward

Website: http://dpep.broward.org/Enviros/default.aspx?PossePresentation=FacilityNumberSearch Go to this website and search using the facility number

for more site information.

Responsible Agency: Pollution Prevention, Remediation and Air Quality Division of Broward County

Type: Hazardous Material Sites

URL: http://dpep.broward.org/Enviros/default.aspx?PossePresentation=FacilitiesAdvancedSearch URL Instructions: Go to URL, enter Facility Number under EPD Site Number and Click Search.

Facility Number: 14708

Alternate Location: Not Reported

| DATABASE | STATUS | DISTANCE | ELEVATION | MAP ID |
|------------------|----------------|--------------|---------------------|---------------|
| County-Others-FL | Listed | 0.23 miles W | 6 ft | 516 |
| | SITE NAME | | | ID |
| В | BOYLAN RAYMOND | | <u>1</u> , <u>3</u> | 24075-ENF-MDD |
| ADDRESS | | CITY | ZIP | |
| 715 N 32 AVE | | HOLLYWOOD | | |

DETAILS

County: Miami-Dade

Responsible Agency: Miami-Dade Regulatory and Economic Resources Department

Note: This ID has been assigned by ERS

URL: http://derm.miamidade.gov/NetFYI/cgi/NetFYICgi.EXE?METHOD=ViewLogin

URL Instruction: Go to URL click accept, click library search, click permitted facilities, filter work type group, search by ID

Facility Type: Enforcement FOLIO: Not Reported

Division Enforcement Officer: RAMDIJ

Case Type Code: AIR[M]
Case Type: Mobile Air Source

Case Status Code: C Case Status: Closed Case Status Level Code: CA

Case Status Level: Consent Agreement, Executed

Case Status Date: 10/19/1990



| DATABASE | STATUS | DISTANCE | ELEVATION | MAP ID |
|------------------|------------------------|--------------|---------------------|-----------|
| County-Others-FL | Listed | 0.23 miles W | 14 ft | 517 |
| | SITE NAME | | | ID |
| Ве | Best Automotive Repair | | <u>1</u> , <u>3</u> | 05116-BRO |
| ADDRESS | | CITY | ZIP | |
| 3625 PEMBROKE RD | | Hollywood | 33021 | |

County: Broward

Website: http://dpep.broward.org/Enviros/default.aspx?PossePresentation=FacilityNumberSearch Go to this website and search using the facility number for more site information.

Responsible Agency: Pollution Prevention, Remediation and Air Quality Division of Broward County

Type: Hazardous Material Sites

URL: http://dpep.broward.org/Enviros/default.aspx?PossePresentation=FacilitiesAdvancedSearch URL Instructions: Go to URL, enter Facility Number under EPD Site Number and Click Search.

Facility Number: 05116

Alternate Location: Not Reported

| DATABASE | STATUS | DISTANCE | ELEVATION | MAP ID |
|------------------|-----------------|--------------|-------------|-----------|
| County-Others-FL | Listed | 0.23 miles W | 14 ft | 517 |
| | SITE NAME | | | ID |
| | Auto Tech Japan | | <u>1, 3</u> | 07668-BRO |
| ADDRESS | | | CITY | ZIP |
| 3625 PEMBROKE RD | | Hollywood | 33021 | |

DETAILS

County: Broward

Website: http://dpep.broward.org/Enviros/default.aspx?PossePresentation=FacilityNumberSearch Go to this website and search using the facility number for more site information.

Responsible Agency: Pollution Prevention, Remediation and Air Quality Division of Broward County

Type: Hazardous Material Sites

URL: http://dpep.broward.org/Enviros/default.aspx?PossePresentation=FacilitiesAdvancedSearch URL Instructions: Go to URL, enter Facility Number under EPD Site Number and Click Search.

Facility Number: 07668

Alternate Location: Not Reported



| DATABASE | STATUS | DISTANCE | ELEVATION | MAP ID |
|-------------------------|-----------|---------------------|--------------|--------|
| HWM-FL | Listed | 0.23 miles W | 14 ft | 517 |
| | SITE NAME | | | ID |
| Best Automotive Repair | | <u>1</u> , <u>3</u> | FLD108974809 | |
| ADDRESS | | CITY | ZIP | |
| 3625 Pembroke Rd Ste C9 | | | Hollywood | 33021 |

Status URL: https://fldeploc.dep.state.fl.us/www_rcra/reports/genhistory.asp?epaid=FLD108974809&name=Best%20Automotive%20Repair

Oculus URL: http://depedms.dep.state.fl.us/Oculus/servlet/login?action=login

Search URL Instructions: Go to URL, choose Catalog of Hazardous Waste, choose search by property, under property, look for Facility-Site ID, enter EPA

ID and search.

EPA ID: FLD108974809 Location ID: 133552 Site ID: 60346 Handler: CES

District Office Code: SED
District Office: Southeast District

County: 6

Contact: Rose Cyr Phone: Not Reported OOIC: HANDL

Relation Feature: VICIN

Facility Inspection Type: CESQG-CEI; UOG-CEI

Last Inspection Date: 6/7/2011

Status: REVIEWED Datum: NAD83

Collection Method: DPHO Collection Name: WHITAKER_G Collection Date: 6/21/2011

Collection Affiliate: DEPARTMENT OF ENVIRONMENTAL PROTECTION

Collection Program: HW Coordinate Accuracy: 3 Map Source: 2004_DOQQ Map Scale: 24000

Verification Method: DPHO More Details Link



| STATUS | DISTANCE | ELEVATION | MAP ID |
|-------------------------|---|--|--|
| Listed | 0.23 miles W | 14 ft | 517 |
| SITE NAME | | | ID |
| BEST AUTOMOTIVE REPAIR | | <u>1</u> , <u>3</u> | FLD108974809 |
| ADDRESS | | CITY | ZIP |
| 3625 PEMBROKE RD STE C9 | | | 330218267 |
| | Listed SITE NAME AUTOMOTIVE REPAIR ADDRESS | Listed 0.23 miles W SITE NAME AUTOMOTIVE REPAIR ADDRESS | Listed 0.23 miles W 14 ft SITE NAME MAPS AUTOMOTIVE REPAIR 1, 3 ADDRESS CITY |

Additional details may be found online using the following link:

 $http://oaspub.epa.gov/enviro/fii_query_dtl.disp_program_facility?pgm_sys_id_in=FLD108974809\&pgm_sys_acrnm_in=RCRAINFO$

Source Type: Implementer Generator Status Universe: CEG

Generator Status: Conditionally Exempt Small Quantity Generator

NAICS1: GENERAL AUTOMOTIVE REPAIR

Active Site Indicator: H----Owner Name: ROSE CYR In Handler Universes: Y In a Universe: Y

In a Universe: Y
Short Term Generator: N
Importer Activity: N
Mixed Waste Generator: N
Transporter Activity: N
Transfer Facility: N
Recycler Activity: N
Onsite Burner Exemption: N
Furnace Exemption: N

Underground Injection Activity: N Receives Waste From Off-site: N

Universal Waste: N

Universal Waste Destination Facility: N

Used Oil Universe: NNNNNNN Federal Universal Waste: N

Active Site Federally Regulated TSDF: -----

Active Site Converter TSDF: ----Active Site State Regulated TSDF: ------



| DATABASE | STATUS | DISTANCE | ELEVATION | MAP ID |
|---------------------|-------------------------------|--------------|---------------------|----------------|
| County-Others-FL | Closed | 0.25 miles W | 9 ft | 518 |
| | SITE NAME | | | ID |
| 3801 F | 3801 Hollywood Boulevard, LLC | | <u>1</u> , <u>3</u> | NOV14-0032-BRO |
| ADDRESS | | CITY | ZIP | |
| 3801 HOLLYWOOD BLVD | | Hollywood | 33021 | |

County: Broward

Responsible Agency: Pollution Prevention, Remediation and Air Quality Division of Broward County

Type: NOV Sites

URL: http://dpep.broward.org/Enviros/default.aspx?PossePresentation=FacilitiesAdvancedSearch URL Instructions: Go to URL and enter File Number under EPD Site Number and click search.

File Number: NOV14-0032

Closest Major Intersection: Not Reported

Violation: 07/17/2006 Date Completed: 3/10/2015

Customer: 3801 Hollywood Boulevard, LLC

Code Section: 27-27(a)(2) General violations and prohibitions.

Status: Closed

Customer: 3801 Hollywood Boulevard, LLC

Code Section: 27-23(b) Failure to Comply with Final Order

Status: Closed

| DATABASE | STATUS | DISTANCE | ELEVATION | MAP ID |
|---------------|---|------------------|---------------------|--------------|
| County-AST-FL | Listed | 0.25 miles NE | 8 ft | 519 |
| | SITE NAME | | | ID |
| City of Hal | City of Hallandale Beach - Public Works | | <u>1</u> , <u>3</u> | 05583-05-BRO |
| ADDRESS | | CITY | ZIP | |
| 630 NW 2ND ST | | Hallandale Beach | 33009 | |



County: Broward

Responsible Agency: Pollution Prevention, Remediation and Air Quality Divisions of Broward County Website: http://dpep.broward.org/Enviros/default.aspx?PossePresentation=FacilitiesAdvancedSearch

Website Instructions: Go to URL, under EPD Site Number enter Facility Number and Search.

Facility Number: 05583 DEP ID: 68622375

Alternate Location: Not Reported Tank Number: 05583-05 Install Date: Not Reported Tank Size: 10000 Construction: C. Steel

Content: G. Diesel; Emergency Generator

Status: U. In-Service Location: Above ground

| DATABASE | STATUS | DISTANCE | ELEVATION | MAP ID |
|------------------|---|------------------|---------------------|-----------|
| County-Others-FL | Listed | 0.25 miles NE | 8 ft | 519 |
| | SITE NAME | | | ID |
| City of Hal | City of Hallandale Beach - Public Works | | <u>1</u> , <u>3</u> | 05583-BRO |
| ADDRESS | | CITY | ZIP | |
| 630 NW 2ND ST | | Hallandale Beach | 33009 | |

DETAILS

County: Broward

Website: http://dpep.broward.org/Enviros/default.aspx?PossePresentation=FacilityNumberSearch Go to this website and search using the facility number

for more site information.

Responsible Agency: Pollution Prevention, Remediation and Air Quality Division of Broward County

Type: Hazardous Material Sites

URL: http://dpep.broward.org/Enviros/default.aspx?PossePresentation=FacilitiesAdvancedSearch URL Instructions: Go to URL, enter Facility Number under EPD Site Number and Click Search.

Facility Number: 05583

Alternate Location: Not Reported



| DATABASE | STATUS | DISTANCE | ELEVATION | MAP ID | |
|---------------|---|---------------|------------------|--------------|--|
| County-UST-FL | Listed | 0.25 miles NE | 8 ft | 519 | |
| | SITE NAME | | | ID | |
| City of Hal | City of Hallandale Beach - Public Works | | | 05583-03-BRO | |
| | ADDRESS | | | ZIP | |
| 630 NW 2ND ST | | | Hallandale Beach | 33009 | |
| | DETAILS | | | | |

County: Broward

Responsible Agency: Pollution Prevention, Remediation and Air Quality Divisions of Broward County Website: http://dpep.broward.org/Enviros/default.aspx?PossePresentation=FacilitiesAdvancedSearch Website Instructions: Go to URL, under EPD Site Number enter Facility Number and Search.

Facility Number: 05583 DEP ID: 68622375

Alternate Location: Not Reported Tank Number: 05583-03 Install Date: 4/20/1987 Tank Size: 10000

Construction: E. Fiberglass Content: D. Vehicular Diesel Status: U. In-Service Location: Underground

| DATABASE | STATUS | DISTANCE | ELEVATION | MAP ID |
|---|-----------|---------------|---------------------|--------------|
| County-UST-FL | Listed | 0.25 miles NE | 8 ft | 519 |
| | SITE NAME | | | ID |
| City of Hallandale Beach - Public Works | | | <u>1</u> , <u>3</u> | 05583-02-BRO |
| ADDRESS | | | CITY | ZIP |
| 630 NW 2ND ST | | | Hallandale Beach | 33009 |



County: Broward

Responsible Agency: Pollution Prevention, Remediation and Air Quality Divisions of Broward County Website: http://dpep.broward.org/Enviros/default.aspx?PossePresentation=FacilitiesAdvancedSearch Website Instructions: Go to URL, under EPD Site Number enter Facility Number and Search.

Facility Number: 05583 DEP ID: 68622375

Alternate Location: Not Reported Tank Number: 05583-02 Install Date: 4/20/1987 Tank Size: 10000

Construction: E. Fiberglass
Content: B. Unleaded Gasoline

Status: U. In-Service Location: Underground

| DATABASE | STATUS | DISTANCE | ELEVATION | MAP ID |
|---------------|---|---------------|------------------|--------------|
| County-UST-FL | Listed | 0.25 miles NE | 8 ft | 519 |
| | SITE NAME | | | ID |
| City of Hall | City of Hallandale Beach - Public Works | | | 05583-01-BRO |
| ADDRESS | | | CITY | ZIP |
| 630 NW 2ND ST | | | Hallandale Beach | 33009 |

DETAILS

County: Broward

Responsible Agency: Pollution Prevention, Remediation and Air Quality Divisions of Broward County Website: http://dpep.broward.org/Enviros/default.aspx?PossePresentation=FacilitiesAdvancedSearch Website Instructions: Go to URL, under EPD Site Number enter Facility Number and Search.

Facility Number: 05583 DEP ID: 68622375

Alternate Location: Not Reported Tank Number: 05583-01 Install Date: 4/20/1987

Tank Size: 10000

Construction: E. Fiberglass
Content: B. Unleaded Gasoline

Status: U. In-Service Location: Underground



| DATABASE | STATUS | DISTANCE | ELEVATION | MAP ID | |
|---------------|---|---------------|------------------|--------------|--|
| County-UST-FL | Listed | 0.25 miles NE | 8 ft | 519 | |
| | SITE NAME | | | ID | |
| City of Hal | City of Hallandale Beach - Public Works | | | 05583-04-BRO | |
| | ADDRESS | | | ZIP | |
| 630 NW 2ND ST | | | Hallandale Beach | 33009 | |
| | DETAILS | | | | |

County: Broward

Responsible Agency: Pollution Prevention, Remediation and Air Quality Divisions of Broward County Website: http://dpep.broward.org/Enviros/default.aspx?PossePresentation=FacilitiesAdvancedSearch Website Instructions: Go to URL, under EPD Site Number enter Facility Number and Search.

Facility Number: 05583 DEP ID: 68622375

Alternate Location: Not Reported Tank Number: 05583-04 Install Date: Not Reported Tank Size: 1000 Construction: C. Steel Content: Not Reported Status: B. Removed From Site Location: Underground

| DATABASE | STATUS | DISTANCE | ELEVATION | MAP ID |
|---------------|---------------------------------------|---------------|------------|---------|
| ENF-Tanks-FL | Listed | 0.25 miles NE | 8 ft | 519 |
| | SITE NAME | | | ID |
| HALLANDALE | HALLANDALE CITY - PUBLIC WORKS GARAGE | | | 8622375 |
| ADDRESS | | | CITY | ZIP |
| 630 NW 2ND ST | | | HALLANDALE | 33009 |



Facility ID: 8622375 County Name: Broward Activity Office: TKBWNR DEP Contractor Owned: C Longitude: -80.1369444444445 Latitude: 25.987222222222

Activity Name: Electronic Communication Activity Opened Date: 9/30/2016 Activity Closed Date: 9/30/2016 Evaluation Result: Satisfied

Inspector Name: Koenig, Eduardo J.

Underground Storage Tank (UST): Not Reported Aboveground Storage Tank (AST): Not Reported

Mineral Acid Tank (MAT): Not Reported Project Description: Annual Compliance

Activity Name: Legacy Activity Opened Date: 7/9/1999 Activity Closed Date: 7/19/1999

Evaluation Result: Minor Out of Compliance

Inspector Name: Younes, Ali H.
Underground Storage Tank (UST): 3
Aboveground Storage Tank (AST): 0
Mineral Acid Tank (MAT): Not Reported
Project Description: Annual Compliance

Activity Name: Legacy

More Details Link

| DATABASE | STATUS | DISTANCE | ELEVATION | MAP ID |
|---------------------------------------|-----------|---------------|---------------------|---------|
| Hist-ENF-Tanks-FL | Listed | 0.25 miles NE | 8 ft | 519 |
| | SITE NAME | | MAPS | ID |
| Hallandale City - Public Works Garage | | | <u>1</u> , <u>3</u> | 8622375 |
| ADDRESS | | | CITY | ZIP |
| 630 NW 2ND ST | | | HALLANDALE | 33009 |



Project Num and Description Details: 212131 Compliance Assurance Hist-ENF-Tanks-FL ID: c14a9c15-f6e4-4635-abdd-9817151a59d4 Activity Code Description Detail: TCI Tank Annual Compliance Inspection

Date Done Detail: 03-28-2006 Evaluation Detail: In-Compliance

Fac Name Detail: Hallandale City - Public Works Garage

Hist-ENF-Tanks-FL ID: c615c7fb-830d-4a4a-85b7-211c255568d8
Activity Code Description Detail: TCI Tank Annual Compliance Inspection

Date Done Detail: 05-28-2004 Evaluation Detail: In-Compliance

Fac Name Detail: Hallandale City - Public Works Garage

Hist-ENF-Tanks-FL ID: 0d15d7e6-8418-4edc-aa05-9cbc575746c2 Activity Code Description Detail: TCR Tank Compliance Re-Inspection

Date Done Detail: 06-06-2003 Evaluation Detail: In-Compliance

Fac Name Detail: Hallandale City - Public Works Garage

Hist-ENF-Tanks-FL ID: 0d15d7e6-8418-4edc-aa05-9cbc575746c2 Activity Code Description Detail: NCLI Non-Compliance Letter Issued

Date Done Detail: 04-22-2003 Evaluation Detail: Not Reported

Fac Name Detail: Hallandale City - Public Works Garage

Hist-ENF-Tanks-FL ID: 65d3bca8-b0b9-4932-860a-b1e9467a18f2 Activity Code Description Detail: TCI Tank Annual Compliance Inspection

| DATABASE | STATUS | DISTANCE | ELEVATION | MAP ID |
|--------------------------|-------------|---------------------|-----------|--------|
| Hist-SWF-FL | INACTIVE(I) | 0.25 miles NE | 8 ft | 519 |
| | SITE NAME | | MAPS | ID |
| CITY OF HALLANDALE BEACH | | <u>1</u> , <u>3</u> | 95652 | |
| ADDRESS | | CITY | ZIP | |
| 630 NW 2ND STREET | | HALLANDALE BEACH | 33009 | |



County: BROWARD District: SED

Section: Not Reported Township: Not Reported Range: Not Reported

Responsible Authority Name: Not Reported Responsible Authority Address: Not Reported Responsible Authority City: Not Reported Responsible Authority State: Not Reported Responsible Authority Zip: Not Reported Responsible Phone Number: Not Reported

Email Address: Not Reported
Site Supervisor Name: Not Reported
Site Supervisor Address: Not Reported
Site Supervisor City: Not Reported
Site Supervisor State: Not Reported
Site Supervisor Zip: Not Reported

Site Supervisor Phone Number: Not Reported

Email Address1: Not Reported Land Owner Name: Not Reported Land Owner Address: Not Reported Land Owner City: Not Reported Land Owner State: Not Reported Land Owner Zip: Not Reported

Land Owner Phone Number: Not Reported Class Type: PROCESSING FACILITY Class Description: WASTE TIRE COLLECTOR

| DATABASE | STATUS | DISTANCE | ELEVATION | MAP ID |
|---------------------|--------|---------------|---------------------|--------------|
| HWM-FL | Listed | 0.25 miles NE | 8 ft | 519 |
| SITE NAME | | | MAPS | ID |
| Hallandale, City Of | | | <u>1</u> , <u>3</u> | FLR000036244 |
| ADDRESS | | | CITY | ZIP |
| 630 NW 2nd St | | | Hallandale Beach | 33009 |



Status URL: https://fldeploc.dep.state.fl.us/www_rcra/reports/genhistory.asp?epaid=FLR000036244&name=Hallandale,%20City%20Of

Oculus URL: http://depedms.dep.state.fl.us/Oculus/servlet/login?action=login

Search URL Instructions: Go to URL, choose Catalog of Hazardous Waste, choose search by property, under property, look for Facility-Site ID, enter EPA

ID and search.

EPA ID: FLR000036244 Location ID: 154655 Site ID: 49000 Handler: CES

District Office Code: SED District Office: Southeast District

County: 6

Contact: Hal Elsasser Phone: Not Reported OOIC: HANDL

Relation Feature: EXACT

Facility Inspection Type: Not Reported Last Inspection Date: Not Reported

Status: REVIEWED Datum: WGS84

Collection Method: DGPS
Collection Name: HYDE_J
Collection Date: 12/30/2003
Collection Affiliate: DEP
Collection Program: HW
Coordinate Accuracy: 3
Map Source: 1999 doqs
Map Scale: 3867

Verification Method: DPHO More Details Link

| DATABASE | STATUS | DISTANCE | ELEVATION | MAP ID |
|---------------------|--------|---------------|------------------|--------------|
| RCRA-CESQG-US | Listed | 0.25 miles NE | 8 ft | 519 |
| SITE NAME | | | MAPS | ID |
| HALLANDALE, CITY OF | | | <u>1, 3</u> | FLR000036244 |
| ADDRESS | | | CITY | ZIP |
| 630 NW 2ND ST | | | HALLANDALE BEACH | 330094000 |



Additional details may be found online using the following link:

http://oaspub.epa.gov/enviro/fii_query_dtl.disp_program_facility?pgm_sys_id_in=FLR000036244&pgm_sys_acrnm_in=RCRAINFO

Source Type: Notification Generator Status Universe: CEG

Generator Status: Conditionally Exempt Small Quantity Generator

Active Site Indicator: H----

Owner Name: CITY OF HALLANDALE

In Handler Universes: Y
In a Universe: Y
Short Term Generator: N

Importer Activity: N
Mixed Waste Generator: N
Transporter Activity: N
Transfer Facility: N
Recycler Activity: N

Onsite Burner Exemption: N
Furnace Exemption: N

Underground Injection Activity: N Receives Waste From Off-site: N

Universal Waste: N

Universal Waste Destination Facility: N Used Oil Universe: NNNNNNN

Federal Universal Waste: N

Active Site Federally Regulated TSDF: -----

Active Site Converter TSDF: ----Active Site State Regulated TSDF: ------

Federal Indicator: ---

| DATABASE | STATUS | DISTANCE | ELEVATION | MAP ID |
|----------------------------------|--------|---------------|---------------------|--------------|
| RCRA-CESQG-US | Listed | 0.25 miles NE | 8 ft | 519 |
| SITE NAME | | | MAPS | ID |
| HALLANDALE WATER PRODUCTION DEPT | | | <u>1</u> , <u>3</u> | FLT970058954 |
| ADDRESS | | | CITY | ZIP |
| 630 NW 2ND ST | | | HALLANDALE BEACH | 330094000 |



Additional details may be found online using the following link:

http://oaspub.epa.gov/enviro/fii_query_dtl.disp_program_facility?pgm_sys_id_in=FLT970058954&pgm_sys_acrnm_in=RCRAINFO

Source Type: Emergency Generator Status Universe: CEG

Generator Status: Conditionally Exempt Small Quantity Generator

Active Site Indicator: H----In Handler Universes: Y In a Universe: Y Short Term Generator: Y

Short Term Generator: Y
Importer Activity: N
Mixed Waste Generator: N
Transporter Activity: N
Transfer Facility: N
Recycler Activity: N
Onsite Burner Exemption: N

Underground Injection Activity: N Receives Waste From Off-site: N

Universal Waste: N

Furnace Exemption: N

Universal Waste Destination Facility: N Used Oil Universe: NNNNNNN

Federal Universal Waste: N

Active Site Federally Regulated TSDF: -----

Active Site Converter TSDF: ----Active Site State Regulated TSDF: ------

Federal Indicator: ---

Hazardous Secondary Material Indicator: N

| DATABASE | STATUS | DISTANCE | ELEVATION | MAP ID |
|--------------------------|--------|---------------|---------------------|--------|
| SWF-FL | Listed | 0.25 miles NE | 8 ft | 519 |
| SITE NAME | | | MAPS | ID |
| CITY OF HALLANDALE BEACH | | | <u>1</u> , <u>3</u> | 95652 |
| ADDRESS | | | CITY | ZIP |
| 630 NW 2ND STREET | | | HALLANDALE | 33009 |



URL:

DETAILS

Solid Waste Facilities URL Links

Test Site Inventory Report URL: https://fldeploc.dep.state.fl.us/www_wacs/Reports/SW_Testsite_Inventory_Options.asp?txtFacility=95652

Test Site Result URL: https://fideploc.dep.state.fl.us/www_wacs/Reports/SW_Facility_Testsite_Results_Date.asp?txtFacility=95652

Regulatory Comparison Report

https://fldeploc.dep.state.fl.us/www_wacs/Reports/SW_Facility_Testsite_Results_Analysis_Compliance_Main_2.asp?facilityid=95652

Facility Activities URL: https://fldeploc.dep.state.fl.us/www_wacs/Reports/SW_Facility_Activity.asp?wacsid=95652 GIS Map URL: http://ca.dep.state.fl.us/mapdirect/?focus=solidwaste&zoom=query&querytype=swacs&queryvalues=95652

 $Documents \ in \ OCULUS \ URL: \ https://fldeploc.dep.state.fl.us/WWW_WACS/REPORTS/SW_Facility_Docs.asp?wacsid=95652$

PA Permits URL: https://fldeploc.dep.state.fl.us/www_wacs/Reports/SW_Facility_PA_Permit_Inventory.asp?facilityid=95652

Search URL: http://depedms.dep.state.fl.us/Oculus/servlet/login

Search URL Instructions: Go to URL, Click on Public Log in, Search by Solid Waste and Enter ID for Facility.

Solid Waste Facilities Information

County: BROWARD
District: SED
Facility ID: 95652
Section: Not Reported
Township: Not Reported
Range: Not Reported

Responsible Authority Name: Not Reported Responsible Authority Address: Not Reported Responsible Authority City: Not Reported Responsible Authority State: Not Reported Responsible Authority Zip: Not Reported Responsible Authority Phone Number: Responsible Authority Email Address: Site Supervisor Name: Not Reported

| DATABASE | STATUS | DISTANCE | ELEVATION | MAP ID |
|---------------------------------------|--------|---------------|---------------------|---------|
| UST2-FL | Listed | 0.25 miles NE | 8 ft | 519 |
| SITE NAME | | | MAPS | ID |
| HALLANDALE CITY - PUBLIC WORKS GARAGE | | | <u>1</u> , <u>3</u> | 8622375 |
| ADDRESS | | | CITY | ZIP |
| 630 NW 2ND ST | | | HALLANDALE | 33009 |



Facility Information

URL: http://www.dep.state.fl.us/waste/categories/tanks/pages/first_inst.htm URL Instructions: Go to URL, Open First Portal, and Search in Cover Page Report.

Facility ID: 8622375 County: BROWARD

Facility Type: Local Government (H) DEP Contractor Owned: CTY Facility Status: OPEN

Facility Determination: Double Wall (DW)

Number of UST Double Walled Tanks: 3

Total Number of Tanks: 3

Total Number of Single Walled Tanks: 0
Total Number of Double Walled Tanks: 3
Total Number of Aboveground Storage Tanks: 0
Number of AST Single Walled Tanks: 0
Number of AST Double Walled Tanks: 0
Total Number of Undergro

Additional Tank Information Tank location: Underground

Alias: 1R1 Gallons: 10000

Content: Unleaded Gas (B)
Install Date: 04/01/1987
Tank Status: In Service (U)
More Details Link

| DATABASE | STATUS | DISTANCE | ELEVATION | MAP ID |
|---------------------------------------|--------|---------------|---------------------|---------|
| UST-FL | Listed | 0.25 miles NE | 8 ft | 519 |
| SITE NAME | | | MAPS | ID |
| HALLANDALE CITY - PUBLIC WORKS GARAGE | | | <u>1</u> , <u>3</u> | 8622375 |
| ADDRESS | | | CITY | ZIP |
| 630 NW 2ND ST | | | HALLANDALE | 33009 |



Facility and Tank

Oculus URL: http://depedms.dep.state.fl.us/Oculus/servlet/login?action=login

URL Instructions: Go to URL, Choose catalog of Storage Tanks, choose Search by Property, under Property, look for Facility-Site ID, enter Facility Id and

Search.

Facility ID: 8622375 COUNTY: 6

Facility Status: OPEN Facility Type: H

Type Description: Local Government

DEP CO: C

Score: Not Reported

Score Effective Date: Not Reported Score When Ranked: Not Reported

Operator: Not Reported Phone: Not Reported

Name Changed: Not Reported Address Changed: Not Reported

Section: Not Reported Township: Not Reported Range: Not Reported

Primary Related Party ID: Not Reported Primary RP Role: Not Reported RP Begin Date: Not Reported

RP Begin Date: Not Reported RP Name: Not Reported RP Address1: Not Reported RP Address2: Not Reported RP City: Not Reported RP State: Not Reported More Details Link

| DATABASE | STATUS | DISTANCE | ELEVATION | MAP ID |
|--------------------------|--------|---------------|---------------------|----------|
| WTC-FL | Listed | 0.25 miles NE | 8 ft | 519 |
| SITE NAME | | | MAPS | ID |
| CITY OF HALLANDALE BEACH | | | <u>1</u> , <u>3</u> | 00095652 |
| ADDRESS | | | CITY | ZIP |
| 630 NW 2ND STREET | | | HALLANDALE | 33009 |



Facility Information

Oculus URL: http://depedms.dep.state.fl.us/Oculus/servlet/login?action=login

Oculus URL Instructions: Go to URL, choose catalog of Waste Cleanup, choose Search by Property, under Property, look for Facility-Site ID, Enter WACS

ID and Search. Facility ID: 00095652 County: BROWARD DBA: Not Reported Issued Date: 5/6/2015

Type of Collector: GOVERNMENT Contact: JAMES SIMMONS Phone: 9544571612

Waste Collection Information Facility ID: 00095652 GMS ID: Not Reported District: SED

Report Date: 12/31/2012

Waste Code - Description: 161- WASTE TIRES COLLECTED

Amount: 80 Unit: TON

Report Date: 12/31/2011

Waste Code - Description: 161- WASTE TIRES COLLECTED

Amount: 21.31 Unit: TON

Report Date: 12/31/2010 More Details Link

| DATABASE | STATUS | DISTANCE | ELEVATION | MAP ID |
|---------------------------|-------------|--------------|---------------------|--------|
| Hist-SWF-FL | INACTIVE(I) | 0.25 miles W | 13 ft | 520 |
| SITE NAME | | | MAPS | ID |
| A & B TIRES SERVICE, INC. | | | <u>1</u> , <u>3</u> | 97228 |
| ADDRESS | | | CITY | ZIP |
| 3675 PEMBROKE ROAD | | | HOLLYWOOD | 33021 |



County: BROWARD District: SED

Section: Not Reported Township: Not Reported Range: Not Reported

Responsible Authority Name: Not Reported Responsible Authority Address: Not Reported Responsible Authority City: Not Reported Responsible Authority State: Not Reported Responsible Authority Zip: Not Reported Responsible Phone Number: Not Reported

Email Address: Not Reported
Site Supervisor Name: Not Reported
Site Supervisor Address: Not Reported
Site Supervisor City: Not Reported
Site Supervisor State: Not Reported
Site Supervisor Zip: Not Reported

Site Supervisor Phone Number: Not Reported

Email Address1: Not Reported Land Owner Name: Not Reported Land Owner Address: Not Reported Land Owner City: Not Reported Land Owner State: Not Reported Land Owner Zip: Not Reported

Land Owner Phone Number: Not Reported Class Type: PROCESSING FACILITY Class Description: WASTE TIRE COLLECTOR

| DATABASE | STATUS | DISTANCE | ELEVATION | MAP ID |
|---------------------------|--------|--------------|---------------------|--------|
| SWF-FL | Listed | 0.25 miles W | 13 ft | 520 |
| SITE NAME | | | MAPS | ID |
| A & B TIRES SERVICE, INC. | | | <u>1</u> , <u>3</u> | 97228 |
| ADDRESS | | | CITY | ZIP |
| 3675 PEMBROKE ROAD | | | HOLLYWOOD | 33021 |



URL:

DETAILS

Solid Waste Facilities URL Links

Test Site Inventory Report URL: https://fldeploc.dep.state.fl.us/www_wacs/Reports/SW_Testsite_Inventory_Options.asp?txtFacility=97228

Test Site Result URL: https://fldeploc.dep.state.fl.us/www_wacs/Reports/SW_Facility_Testsite_Results_Date.asp?txtFacility=97228

Regulatory Comparison Report

https://fldeploc.dep.state.fl.us/www_wacs/Reports/SW_Facility_Testsite_Results_Analysis_Compliance_Main_2.asp?facilityid=97228

 $Facility\ Activities\ URL:\ https://fldeploc.dep.state.fl.us/www_wacs/Reports/SW_Facility_Activity.asp?wacsid=97228$

GIS Map URL: http://ca.dep.state.fl.us/mapdirect/?focus=solidwaste&zoom=query&querytype=swacs&queryvalues=97228

Documents in OCULUS URL: https://fldeploc.dep.state.fl.us/WWW_WACS/REPORTS/SW_Facility_Docs.asp?wacsid=97228

PA Permits URL: https://fldeploc.dep.state.fl.us/www_wacs/Reports/SW_Facility_PA_Permit_Inventory.asp?facilityid=97228

Search URL: http://depedms.dep.state.fl.us/Oculus/servlet/login

Search URL Instructions: Go to URL, Click on Public Log in, Search by Solid Waste and Enter ID for Facility.

Solid Waste Facilities Information

County: BROWARD
District: SED
Facility ID: 97228
Section: Not Reported
Township: Not Reported
Range: Not Reported

Responsible Authority Name: Not Reported Responsible Authority Address: Not Reported Responsible Authority City: Not Reported Responsible Authority State: Not Reported Responsible Authority Zip: Not Reported Responsible Authority Phone Number: Responsible Authority Email Address: Site Supervisor Name: Not Reported

| DATABASE | STATUS | DISTANCE | ELEVATION | MAP ID |
|---------------------------|----------------------------|---------------|---------------|-----------|
| NPL-R4-US | Currently on the Final NPL | 0.25 miles SW | N/A | A2 |
| SITE NAME | | | MAPS | ID |
| PETROLEUM PRODUCTS CORP. | | | <u>6</u> | 68 |
| ADDRESS | | | CITY | ZIP |
| 14000 BLOCK PEMBROKE ROAD | | | PEMBROKE PARK | 33024 |



NPL Status: Currently on the Final NPL

Site ID: FLD980798698

Cerclis ID: NA FEMA region: 04 Federal Facility (Y/N): N Site Description: Not Reported

County: BROWARD
Doc Type: Not Reported
Doc Name: Not Reported
Doc Accuracy: Not Reported
Boundary Type: Not Reported

Author: Not Reported Create Date: 5/1/2012 Update Date: 5/1/2012

| DATABASE | STATUS | DISTANCE | ELEVATION | MAP ID |
|------------------|--------|--------------|---------------------|---------|
| Lust-Closed-FL | Closed | 0.26 miles E | 10 ft | 521 |
| SITE NAME | | | MAPS | ID |
| KING GAS | | | <u>1</u> , <u>3</u> | 9201242 |
| ADDRESS | | | CITY | ZIP |
| 2401 PEMBROKE RD | | | HOLLYWOOD | 33020 |



Discharge Information

Oculus URL: http://depedms.dep.state.fl.us/Oculus/servlet/login?action=login

URL Instructions: Go to URL, Choose catalog of Storage Tanks, choose Search by Property, under Property, look for Facility-Site ID, enter Facility Id and

Search.

Facility ID: 9201242 District: SED County Code: 6

County Name: BROWARD Facility Status: CLOSED

Facility Type: A

Facility Type Description: Retail Station Discharge Combined With: Not Reported

Discharge Date: 4/8/1992

Discharge Cleanup Status: NFA - NFA COMPLETE

Discharge Cleanup Status Date: 6/6/1994 Cleanup Work Status: COMPLETED Cleanup Required: R - CLEANUP REQUIRED

Information Source: A - ABANDONED TANK RESTORATION

Other Source: Not Reported Eligibility Indicator: E - ELIGIBLE

Site Mgr: Not Reported

Site Mgr End Date: Not Reported Tank Office: Not Reported Rank: Not Reported

SCORE: 77

Score Effective Date: 11/4/1997

| DATABASE | STATUS | DISTANCE | ELEVATION | MAP ID |
|------------------------------|--------|--------------|---------------------|---------|
| ENF-Tanks-FL | Listed | 0.26 miles W | 4 ft | 522 |
| SITE NAME | | | MAPS | ID |
| WESTWIND CONTRACTING INC | | | <u>1</u> , <u>3</u> | 9804132 |
| ADDRESS | | | CITY | ZIP |
| 3501 W HALLANDALE BEACH BLVD | | | PEMBROKE PARK | 33023 |



Facility ID: 9804132 County Name: Broward Activity Office: TKBWNR DEP Contractor Owned: N Longitude: -80.178055555556 Latitude: 25.985555555556 Activity Name: Legacy

Activity Opened Date: 8/15/2001 Activity Closed Date: 9/6/2001 Evaluation Result: In Compliance Inspector Name: Younes, Ali H. Underground Storage Tank (UST): 0 Aboveground Storage Tank (AST): 2 Mineral Acid Tank (MAT): Not Reported Project Description: Annual Compliance

Activity Name: Legacy

Activity Opened Date: 2/18/2003
Activity Closed Date: 2/24/2003
Evaluation Result: In Compliance
Inspector Name: Schwartz, Marilyn
Underground Storage Tank (UST): 0
Aboveground Storage Tank (AST): 2
Mineral Acid Tank (MAT): Not Reported
Project Description: Annual Compliance

Activity Name: Legacy

More Details Link

| DATABASE | STATUS | DISTANCE | ELEVATION | MAP ID |
|----------------------------|--------|---------------|---------------------|------------|
| CF-FL | Listed | 0.27 miles W | 10 ft | 523 |
| SITE NAME | | | MAPS | ID |
| SUNSHINE #66 | | | <u>1</u> , <u>3</u> | 8502110 |
| ADDRESS | | | CITY | ZIP |
| 3700 HALLANDALE BEACH BLVD | | PEMBROKE PARK | 33023 | |



Program Site ID: 8502110 Name: SUNSHINE #66 Program Area: Petroleum Office / District: PCLP6 County: BROWARD Offsite Contamination: U Project Manager: Not Reported

Priority Score: 10

Remediation Status: WAITING
Date Known Off-Site: Not Reported

Datum: HARN

Collection Method: DPHO Program Eligible? (Y/N): Y

Program Ineligible? (Y/N): Not Reported Agency Provided Longitude: -80.1793950833333 Agency Provided Latitude: 25.9842019444444

| DATABASE | STATUS | DISTANCE | ELEVATION | MAP ID |
|----------------------------|--------|--------------|---------------------|------------|
| ENF-Tanks-FL | Listed | 0.27 miles W | 10 ft | 523 |
| SITE NAME | | | MAPS | ID |
| SUNSHINE #66 | | | <u>1</u> , <u>3</u> | 8502110 |
| ADDRESS | | | CITY | ZIP |
| 3700 HALLANDALE BEACH BLVD | | | PEMBROKE PARK | 33023 |



Facility ID: 8502110
County Name: Broward
Activity Office: TKBWNR
DEP Contractor Owned: N
Longitude: -80.179722222222
Latitude: 25.983888888889

Activity Name: Emergency Preparedness Information

Activity Opened Date: 9/27/2006 Activity Closed Date: 9/27/2006 Evaluation Result: Satisfied Inspector Name: Mardis, Faye H.

Underground Storage Tank (UST): Not Reported Aboveground Storage Tank (AST): Not Reported

Mineral Acid Tank (MAT): Not Reported Project Description: Annual Compliance

Activity Name: Emergency Preparedness Information

Activity Opened Date: 2/14/2007 Activity Closed Date: 2/14/2007 Evaluation Result: Satisfied Inspector Name: Mardis, Faye H.

Underground Storage Tank (UST): Not Reported Aboveground Storage Tank (AST): Not Reported

Mineral Acid Tank (MAT): Not Reported Project Description: Annual Compliance

Activity Name: Emergency Preparedness Information

| DATABASE | STATUS | DISTANCE | ELEVATION | MAP ID |
|----------------------------|--------|---------------|---------------------|------------|
| Hist-ENF-Tanks-FL | Listed | 0.27 miles W | 10 ft | 523 |
| SITE NAME | | | MAPS | ID |
| Sunshine #66 | | | <u>1</u> , <u>3</u> | 8502110 |
| ADDRESS | | CITY | ZIP | |
| 3700 HALLANDALE BEACH BLVD | | PEMBROKE PARK | 33023 | |



Project Num and Description Details: 204140 Compliance Assurance Hist-ENF-Tanks-FL ID: c14a9c15-f6e4-4635-abdd-9817151a59d4 Activity Code Description Detail: TCR Tank Compliance Re-Inspection

Date Done Detail: 01-11-2006 Evaluation Detail: In-Compliance Fac Name Detail: Sunshine #66

Hist-ENF-Tanks-FL ID: c14a9c15-f6e4-4635-abdd-9817151a59d4

Activity Code Description Detail: CWOE Compliance W/O Formal Enforcement Action

Date Done Detail: 01-11-2006 Evaluation Detail: Not Reported Fac Name Detail: Sunshine #66

Hist-ENF-Tanks-FL ID: c615c7fb-830d-4a4a-85b7-211c255568d8

Activity Code Description Detail: LTR Letter

Date Done Detail: 01-12-2004 Evaluation Detail: Not Reported Fac Name Detail: Sunshine #66

Hist-ENF-Tanks-FL ID: c615c7fb-830d-4a4a-85b7-211c255568d8

Activity Code Description Detail: CWOE Compliance W/O Formal Enforcement Action

Date Done Detail: 01-12-2004 Evaluation Detail: Not Reported Fac Name Detail: Sunshine #66

Hist-ENF-Tanks-FL ID: 0d15d7e6-8418-4edc-aa05-9cbc575746c2

Activity Code Description Detail: LTR Letter

| DATABASE | STATUS | DISTANCE | ELEVATION | MAP ID |
|----------------------------|--------|---------------|---------------------|------------|
| Lust-Open-FL | Open | 0.27 miles W | 10 ft | 523 |
| SITE NAME | | | MAPS | ID |
| SUNSHINE #66 | | | <u>1</u> , <u>3</u> | 8502110 |
| ADDRESS | | CITY | ZIP | |
| 3700 HALLANDALE BEACH BLVD | | PEMBROKE PARK | 33023 | |



Discharge Information

Oculus URL: http://depedms.dep.state.fl.us/Oculus/servlet/login?action=login

URL Instructions: Go to URL, Choose catalog of Storage Tanks, choose Search by Property, under Property, look for Facility-Site ID, enter Facility Id and

Search.

Facility ID: 8502110 District: SED County Code: 6

County Name: BROWARD Facility Status: OPEN Facility Type: A

Facility Type Description: Retail Station
Discharge Combined With: Not Reported

Discharge Date: 3/2/1994

Discharge Cleanup Status: SA - SA ONGOING Discharge Cleanup Status Date: 8/22/1994

Cleanup Work Status: INACTIVE

Cleanup Required: R - CLEANUP REQUIRED Information Source: D - DISCHARGE NOTIFICATION

Other Source: Not Reported
Eligibility Indicator: E - ELIGIBLE
Site Mgr: Not Reported

Site Mgr End Date: Not Reported Tank Office: Not Reported

Rank: 11086 SCORE: 10

Score Effective Date: 5/3/2012

| DATABASE | STATUS | DISTANCE | ELEVATION | MAP ID |
|-----------------|--------|---------------|---------------------|---------|
| Lust-Closed-FL | Closed | 0.27 miles NW | 8 ft | 524 |
| SITE NAME | | | MAPS | ID |
| MAY PLUMBING CO | | | <u>1</u> , <u>3</u> | 8841442 |
| ADDRESS | | CITY | ZIP | |
| 1251 S PARK RD | | | HOLLYWOOD | 33021 |



Discharge Information

Oculus URL: http://depedms.dep.state.fl.us/Oculus/servlet/login?action=login

URL Instructions: Go to URL, Choose catalog of Storage Tanks, choose Search by Property, under Property, look for Facility-Site ID, enter Facility Id and

Search.

Facility ID: 8841442 District: SED County Code: 6

County Name: BROWARD Facility Status: CLOSED

Facility Type: C

Facility Type Description: Fuel user/Non-retail Discharge Combined With: Not Reported

Discharge Date: 8/25/1987

Discharge Cleanup Status: NFA - NFA COMPLETE Discharge Cleanup Status Date: 7/31/1992

Cleanup Work Status: COMPLETED

Cleanup Required: R - CLEANUP REQUIRED

Information Source: E - EDI Other Source: Not Reported Eligibility Indicator: E - ELIGIBLE

Site Mgr: Not Reported

Site Mgr End Date: Not Reported Tank Office: Not Reported Rank: Not Reported

SCORE: 11

Score Effective Date: 11/4/1997

| DATABASE | STATUS | DISTANCE | ELEVATION | MAP ID |
|---------------------------|--------|---------------|---------------------|---------|
| ENF-Tanks-FL | Listed | 0.29 miles NE | 9 ft | 525 |
| SITE NAME | | | MAPS | ID |
| HALLANDALE CITY WATER PLT | | | <u>1</u> , <u>3</u> | 8627690 |
| ADDRESS | | | CITY | ZIP |
| 215 NW 6TH AVE | | | HALLANDALE | 33009 |



Facility ID: 8627690 County Name: Broward Activity Office: TKBWNR DEP Contractor Owned: C Longitude: -80.1611111111111 Latitude: 25.988888888888

Activity Name: Electronic Communication Activity Opened Date: 9/30/2016 Activity Closed Date: 9/30/2016 Evaluation Result: Satisfied

Inspector Name: Koenig, Eduardo J.

Underground Storage Tank (UST): Not Reported Aboveground Storage Tank (AST): Not Reported

Mineral Acid Tank (MAT): Not Reported Project Description: Annual Compliance

Activity Name: Legacy

Activity Opened Date: 8/31/1999 Activity Closed Date: 9/10/1999

Evaluation Result: Minor Out of Compliance

Inspector Name: Halsey, Jeff Underground Storage Tank (UST): 0 Aboveground Storage Tank (AST): 2 Mineral Acid Tank (MAT): Not Reported Project Description: Annual Compliance

Activity Name: Legacy

More Details Link

| DATABASE | STATUS | DISTANCE | ELEVATION | MAP ID |
|--|--------|-------------|---------------------|---------|
| ENF-Tanks-FL | Listed | 0.3 miles W | 7 ft | 526 |
| SITE NAME | | | MAPS | ID |
| SPRINT COMM CO LP-PEMBROKE PK CABLE HEAD | | | <u>1</u> , <u>3</u> | 9802437 |
| ADDRESS | | | CITY | ZIP |
| 3924 PEMBROKE RD | | | PEMBROKE PARK | 33023 |



Facility ID: 9802437 County Name: Broward Activity Office: TKBWNR DEP Contractor Owned: N Longitude: -80.18055555556 Latitude: 25.995277777778 Activity Name: Legacy

Activity Opened Date: 1/12/2000
Activity Closed Date: 2/1/2000
Evaluation Result: In Compliance
Inspector Name: Zawodny, Lillian
Underground Storage Tank (UST): 0
Aboveground Storage Tank (AST): 1
Mineral Acid Tank (MAT): Not Reported
Project Description: Annual Compliance

Activity Name: Legacy

Activity Opened Date: 12/7/2000
Activity Closed Date: 12/20/2000
Evaluation Result: In Compliance
Inspector Name: Schwartz, Marilyn
Underground Storage Tank (UST): 0
Aboveground Storage Tank (AST): 1
Mineral Acid Tank (MAT): Not Reported
Project Description: Annual Compliance

Activity Name: Legacy

More Details Link

| DATABASE | STATUS | DISTANCE | ELEVATION | MAP ID |
|------------------|---------------|--------------|---------------------|------------|
| Hist-SWF-FL | REGISTERED(R) | 0.3 miles NE | 8 ft | 527 |
| SITE NAME | | | MAPS | ID |
| CLIFFORD HARVEY | | | <u>1</u> , <u>3</u> | 96241 |
| ADDRESS | | | CITY | ZIP |
| 2414 WILEY COURT | | | HOLLYWOOD | 33020 |



County: BROWARD District: SED

Section: Not Reported Township: Not Reported Range: Not Reported

Responsible Authority Name: Not Reported
Responsible Authority Address: Not Reported
Responsible Authority City: Not Reported
Responsible Authority State: Not Reported
Responsible Authority Zip: Not Reported
Responsible Phone Number: Not Reported
Email Address: ERSAHARVEY42@YAHOO.COM

Site Supervisor Name: Not Reported Site Supervisor Address: Not Reported Site Supervisor City: Not Reported Site Supervisor State: Not Reported Site Supervisor Zip: Not Reported

Site Supervisor Phone Number: Not Reported

Email Address1: Not Reported Land Owner Name: Not Reported Land Owner Address: Not Reported Land Owner City: Not Reported Land Owner State: Not Reported Land Owner Zip: Not Reported

Land Owner Phone Number: Not Reported Class Type: PROCESSING FACILITY Class Description: WASTE TIRE COLLECTOR

| DATABASE | STATUS | DISTANCE | ELEVATION | MAP ID |
|------------------|--------|--------------|---------------------|------------|
| SWF-FL | Listed | 0.3 miles NE | 8 ft | 527 |
| SITE NAME | | | MAPS | ID |
| CLIFFORD HARVEY | | | <u>1</u> , <u>3</u> | 96241 |
| ADDRESS | | | CITY | ZIP |
| 2414 WILEY COURT | | | HOLLYWOOD | 33020 |



URL:

DETAILS

Solid Waste Facilities URL Links

Test Site Inventory Report URL: https://fldeploc.dep.state.fl.us/www_wacs/Reports/SW_Testsite_Inventory_Options.asp?txtFacility=96241

Test Site Result URL: https://fldeploc.dep.state.fl.us/www_wacs/Reports/SW_Facility_Testsite_Results_Date.asp?txtFacility=96241

Regulatory Comparison Report

https://fldeploc.dep.state.fl.us/www_wacs/Reports/SW_Facility_Testsite_Results_Analysis_Compliance_Main_2.asp?facilityid=96241

Facility Activities URL: https://fldeploc.dep.state.fl.us/www_wacs/Reports/SW_Facility_Activity.asp?wacsid=96241

GIS Map URL: http://ca.dep.state.fl.us/mapdirect/?focus=solidwaste&zoom=query&querytype=swacs&queryvalues=96241

Documents in OCULUS URL: https://fldeploc.dep.state.fl.us/WWW_WACS/REPORTS/SW_Facility_Docs.asp?wacsid=96241

PA Permits URL: https://fldeploc.dep.state.fl.us/www_wacs/Reports/SW_Facility_PA_Permit_Inventory.asp?facilityid=96241

Search URL: http://depedms.dep.state.fl.us/Oculus/servlet/login

Search URL Instructions: Go to URL, Click on Public Log in, Search by Solid Waste and Enter ID for Facility.

Solid Waste Facilities Information

County: BROWARD
District: SED
Facility ID: 96241
Section: Not Reported
Township: Not Reported
Range: Not Reported

Responsible Authority Name: Not Reported Responsible Authority Address: Not Reported Responsible Authority City: Not Reported Responsible Authority State: Not Reported Responsible Authority Zip: Not Reported Responsible Authority Phone Number:

Responsible Authority Email Address: ERSAHARVEY42@YAHOO.COM

Site Supervisor Name: Not Reported

| DATABASE | STATUS | DISTANCE | ELEVATION | MAP ID |
|------------------|--------|--------------|---------------------|------------|
| WTC-FL | Listed | 0.3 miles NE | 8 ft | 527 |
| SITE NAME | | | MAPS | ID |
| CLIFFORD HARVEY | | | <u>1</u> , <u>3</u> | 00096241 |
| ADDRESS | | | CITY | ZIP |
| 2414 WILEY COURT | | | HOLLYWOOD | 33020 |



Facility Information

Oculus URL: http://depedms.dep.state.fl.us/Oculus/servlet/login?action=login

Oculus URL Instructions: Go to URL, choose catalog of Waste Cleanup, choose Search by Property, under Property, look for Facility-Site ID, Enter WACS

ID and Search.

Facility ID: 00096241 County: BROWARD DBA: Not Reported Issued Date: 2/29/2016 Type of Collector: FOR HIRE Contact: CLIFFORD HARVEY

Phone: 9549230257

Issued Date: 4/15/2015 Type of Collector: FOR HIRE Contact: CLIFFORD HARVEY

Phone: 9549230257

Issued Date: 4/4/2014 Type of Collector: FOR HIRE Contact: CLIFFORD HARVEY

Phone: 9549230257

Waste Collection Information Facility ID: 00096241 GMS ID: Not Reported

District: SED

Report Date: 12/31/2015 <u>More Details Link</u>

| DATABASE | STATUS | DISTANCE | ELEVATION | MAP ID |
|------------------------------------|-------------|-------------|---------------------|------------|
| Hist-SWF-FL | INACTIVE(I) | 0.3 miles N | 7 ft | 528 |
| SITE NAME | | | MAPS | ID |
| FDOT SHERIDAN STREET PARK AND RIDE | | | <u>1</u> , <u>3</u> | 98981 |
| ADDRESS | | | CITY | ZIP |
| 2900 SHERIDAN STREET | | | Hollywood | 33021 |



County: BROWARD District: SED

Section: Not Reported Township: Not Reported Range: Not Reported

Responsible Authority Name: Not Reported Responsible Authority Address: Not Reported Responsible Authority City: Not Reported Responsible Authority State: Not Reported Responsible Authority Zip: Not Reported Responsible Phone Number: Not Reported

Email Address: Not Reported Site Supervisor Name: Not Reported Site Supervisor Address: Not Reported Site Supervisor City: Not Reported Site Supervisor State: Not Reported Site Supervisor Zip: Not Reported

Site Supervisor Phone Number: Not Reported

Email Address1: Not Reported Land Owner Name: Not Reported Land Owner Address: Not Reported Land Owner City: Not Reported Land Owner State: Not Reported Land Owner Zip: Not Reported

Land Owner Phone Number: Not Reported Class Type: PROCESSING FACILITY

Class Description: DISASTER DEBRIS MANAGEMENT SITE

| DATABASE | STATUS | DISTANCE | ELEVATION | MAP ID |
|------------------------------------|----------|-------------|---------------------|------------|
| SWF-FL | Inactive | 0.3 miles N | 7 ft | 528 |
| SITE NAME | | | MAPS | ID |
| FDOT SHERIDAN STREET PARK AND RIDE | | | <u>1</u> , <u>3</u> | 98981 |
| ADDRESS | | | CITY | ZIP |
| 2900 SHERIDAN STREET | | | Hollywood | 33021 |



URL:

DETAILS

Solid Waste Facilities URL Links

 $Test\ Site\ Inventory\ Report\ URL:\ https://fldeploc.dep.state.fl.us/www_wacs/Reports/SW_Testsite_Inventory_Options.asp?txtFacility=98981$

Test Site Result URL: https://fldeploc.dep.state.fl.us/www_wacs/Reports/SW_Facility_Testsite_Results_Date.asp?txtFacility=98981

Regulatory Comparison Report

https://fldeploc.dep.state.fl.us/www_wacs/Reports/SW_Facility_Testsite_Results_Analysis_Compliance_Main_2.asp?facilityid=98981

 $Facility\ Activities\ URL:\ https://fldeploc.dep.state.fl.us/www_wacs/Reports/SW_Facility_Activity.asp?wacsid=98981$

GIS Map URL: http://ca.dep.state.fl.us/mapdirect/?focus=solidwaste&zoom=query&querytype=swacs&queryvalues=98981

Documents in OCULUS URL: https://fldeploc.dep.state.fl.us/WWW_WACS/REPORTS/SW_Facility_Docs.asp?wacsid=98981

PA Permits URL: https://fldeploc.dep.state.fl.us/www_wacs/Reports/SW_Facility_PA_Permit_Inventory.asp?facilityid=98981

Search URL: http://depedms.dep.state.fl.us/Oculus/servlet/login

Search URL Instructions: Go to URL, Click on Public Log in, Search by Solid Waste and Enter ID for Facility.

Solid Waste Facilities Information

County: BROWARD
District: SED
Facility ID: 98981
Section: Not Reported
Township: Not Reported
Range: Not Reported

Responsible Authority Name: Not Reported Responsible Authority Address: Not Reported Responsible Authority City: Not Reported Responsible Authority State: Not Reported Responsible Authority Zip: Not Reported Responsible Authority Phone Number: Responsible Authority Email Address: Site Supervisor Name: Not Reported

| DATABASE | STATUS | DISTANCE | ELEVATION | MAP ID |
|------------------|--------|--------------|---------------------|---------|
| Lust-Closed-FL | Closed | 0.32 miles E | 9 ft | 529 |
| SITE NAME | | | MAPS | ID |
| FRIENDLY GARAGE | | | <u>1</u> , <u>3</u> | 8841698 |
| ADDRESS | | | CITY | ZIP |
| 2311 PEMBROKE RD | | | HOLLYWOOD | 33020 |



Discharge Information

Oculus URL: http://depedms.dep.state.fl.us/Oculus/servlet/login?action=login

URL Instructions: Go to URL, Choose catalog of Storage Tanks, choose Search by Property, under Property, look for Facility-Site ID, enter Facility Id and

Search.

Facility ID: 8841698 District: SED County Code: 6

County Name: BROWARD Facility Status: CLOSED

Facility Type: C

Facility Type Description: Fuel user/Non-retail Discharge Combined With: Not Reported

Discharge Date: 8/29/1988

Discharge Cleanup Status: SRCR - SRCR COMPLETE

Discharge Cleanup Status Date: 2/9/2004 Cleanup Work Status: COMPLETED Cleanup Required: R - CLEANUP REQUIRED

Information Source: E - EDI Other Source: Not Reported Eligibility Indicator: E - ELIGIBLE Site Mgr: MCFARLANE_S Site Mgr End Date: 2/9/2004

Tank Office: PCLP6 - BROWARD CNTY ENVIRONMENTAL PROTECTION DEPT

Rank: Not Reported

SCORE: 60

Score Effective Date: 9/21/1998

| DATABASE | STATUS | DISTANCE | ELEVATION | MAP ID |
|---------------------------------------|--------|--------------|---------------------|---------|
| Lust-Other-FL | Listed | 0.33 miles E | 8 ft | 530 |
| SITE NAME | | | MAPS | ID |
| BROWARD CNTY SCHOOL BD-HALLANDALE E S | | | <u>1</u> , <u>3</u> | 9047347 |
| ADDRESS | | | CITY | ZIP |
| 120 SW 4TH AVE | | | HALLANDALE | 33009 |



Discharge Information

Oculus URL: http://depedms.dep.state.fl.us/Oculus/servlet/login?action=login

URL Instructions: Go to URL, Choose catalog of Storage Tanks, choose Search by Property, under Property, look for Facility-Site ID, enter Facility Id and

Search.

Facility ID: 9047347 District: SED County Code: 6

County Name: BROWARD Facility Status: OPEN Facility Type: I

Facility Type Description: County Government Discharge Combined With: Not Reported

Discharge Date: 3/12/1987

Discharge Cleanup Status: NREQ - CLEANUP NOT REQUIRED

Discharge Cleanup Status Date: 3/7/2007 Cleanup Work Status: COMPLETED

Cleanup Required: N - NO CLEANUP REQUIRED

Information Source: E - EDI Other Source: Not Reported Eligibility Indicator: I - INELIGIBLE

Site Mgr: Not Reported

Site Mgr End Date: Not Reported Tank Office: Not Reported

Rank: 6077

SCORE: Not Reported

Score Effective Date: 1/15/2002

| DATABASE | STATUS | DISTANCE | ELEVATION | MAP ID |
|-------------------------------------|-----------------------------|--------------|---------------------|--------|
| Hist-SWF-FL | NFA,NO FURTHER ACTION(F) | 0.34 miles S | 8 ft | 531 |
| SITE NAME | | | MAPS | ID |
| WASHINGTON STREET DUMP | | | <u>1</u> , <u>3</u> | 99360 |
| ADDRESS | | | CITY | ZIP |
| EAST OF 35 AVE AT WASHINGTON STREET | | | HOLLYWOOD | |



County: BROWARD District: SED

Section: Not Reported Township: Not Reported Range: Not Reported

Responsible Authority Name: Not Reported Responsible Authority Address: Not Reported Responsible Authority City: Not Reported Responsible Authority State: Not Reported Responsible Authority Zip: Not Reported Responsible Phone Number: Not Reported

Email Address: Not Reported
Site Supervisor Name: Not Reported
Site Supervisor Address: Not Reported
Site Supervisor City: Not Reported
Site Supervisor State: Not Reported
Site Supervisor Zip: Not Reported

Site Supervisor Phone Number: Not Reported

Email Address1: Not Reported Land Owner Name: Not Reported Land Owner Address: Not Reported Land Owner City: Not Reported Land Owner State: Not Reported Land Owner Zip: Not Reported

Land Owner Phone Number: Not Reported Class Type: GENERAL DISPOSAL Class Description: OLD DUMP

More Details Link

| DATABASE | STATUS | DISTANCE | ELEVATION | MAP ID |
|-------------------------------------|-----------------------|--------------|---------------------|--------|
| SWF-FL | Nfa,No Further Action | 0.34 miles S | 8 ft | 531 |
| SITE NAME | | | MAPS | ID |
| WASHINGTON STREET DUMP | | | <u>1</u> , <u>3</u> | 99360 |
| ADDRESS | | | CITY | ZIP |
| EAST OF 35 AVE AT WASHINGTON STREET | | | HOLLYWOOD | |



URL:

DETAILS

Solid Waste Facilities URL Links

Test Site Inventory Report URL: https://fldeploc.dep.state.fl.us/www_wacs/Reports/SW_Testsite_Inventory_Options.asp?txtFacility=99360

Test Site Result URL: https://fldeploc.dep.state.fl.us/www_wacs/Reports/SW_Facility_Testsite_Results_Date.asp?txtFacility=99360

Regulatory Comparison Report

https://fldeploc.dep.state.fl.us/www_wacs/Reports/SW_Facility_Testsite_Results_Analysis_Compliance_Main_2.asp?facilityid=99360

Facility Activities URL: https://fldeploc.dep.state.fl.us/www_wacs/Reports/SW_Facility_Activity.asp?wacsid=99360

GIS Map URL: http://ca.dep.state.fl.us/mapdirect/?focus=solidwaste&zoom=query&querytype=swacs&queryvalues=99360

Documents in OCULUS URL: https://fldeploc.dep.state.fl.us/WWW_WACS/REPORTS/SW_Facility_Docs.asp?wacsid=99360

PA Permits URL: https://fldeploc.dep.state.fl.us/www_wacs/Reports/SW_Facility_PA_Permit_Inventory.asp?facilityid=99360

Search URL: http://depedms.dep.state.fl.us/Oculus/servlet/login

Search URL Instructions: Go to URL, Click on Public Log in, Search by Solid Waste and Enter ID for Facility.

Solid Waste Facilities Information

County: BROWARD
District: SED
Facility ID: 99360
Section: Not Reported
Township: Not Reported
Range: Not Reported

Responsible Authority Name: Not Reported Responsible Authority Address: Not Reported Responsible Authority City: Not Reported Responsible Authority State: Not Reported Responsible Authority Zip: Not Reported Responsible Authority Phone Number: Responsible Authority Email Address: Site Supervisor Name: Not Reported

| DATABASE | STATUS | DISTANCE | ELEVATION | MAP ID |
|----------------------------|--------|--------------|---------------------|---------|
| ENF-Tanks-FL | Listed | 0.35 miles W | 10 ft | 532 |
| SITE NAME | | | MAPS | ID |
| INTERNATIONAL PRINTING | | | <u>1</u> , <u>3</u> | 9500041 |
| ADDRESS | | | CITY | ZIP |
| 3799 W HALLANDALE BCH BLVD | | | PEMBROKE PARK | 33023 |



Facility ID: 9500041
County Name: Broward
Activity Office: TKBWNR
DEP Contractor Owned: N
Longitude: -80.181111111111
Latitude: 25.984444444444
Activity Name: Legacy

Activity Opened Date: 12/20/2002 Activity Closed Date: 1/6/2003

Evaluation Result: Major Out of Compliance

Inspector Name: Younes, Ali H.
Underground Storage Tank (UST): 1
Aboveground Storage Tank (AST): 0
Mineral Acid Tank (MAT): Not Reported
Project Description: Annual Compliance

Activity Name: Legacy

Activity Opened Date: 1/14/2003
Activity Closed Date: 1/24/2003
Evaluation Result: In Compliance
Inspector Name: Schwartz, Marilyn
Underground Storage Tank (UST): 1
Aboveground Storage Tank (AST): 0
Mineral Acid Tank (MAT): Not Reported
Project Description: Annual Compliance

| DATABASE | STATUS | DISTANCE | ELEVATION | MAP ID |
|----------------------------|--------|--------------|---------------------|---------|
| Hist-ENF-Tanks-FL | Listed | 0.35 miles W | 10 ft | 532 |
| SITE NAME | | | MAPS | ID |
| International Printing | | | <u>1</u> , <u>3</u> | 9500041 |
| ADDRESS | | | CITY | ZIP |
| 3799 W HALLANDALE BCH BLVD | | | PEMBROKE PARK | 33023 |



Project Num and Description Details: 222989 Compliance Assurance Hist-ENF-Tanks-FL ID: 0d15d7e6-8418-4edc-aa05-9cbc575746c2 Activity Code Description Detail: WLI Warning Letter Issued

Date Done Detail: 12-31-2002 Evaluation Detail: Not Reported Fac Name Detail: International Printing

Hist-ENF-Tanks-FL ID: 0d15d7e6-8418-4edc-aa05-9cbc575746c2 Activity Code Description Detail: TXI Tank Closure Inspection

Date Done Detail: 01-14-2003 Evaluation Detail: In-Compliance Fac Name Detail: International Printing

Hist-ENF-Tanks-FL ID: 0d15d7e6-8418-4edc-aa05-9cbc575746c2

Activity Code Description Detail: CWOE Compliance W/O Formal Enforcement Action

Date Done Detail: 01-14-2003 Evaluation Detail: Not Reported Fac Name Detail: International Printing

| DATABASE | STATUS | DISTANCE | ELEVATION | MAP ID |
|---|--------|--------------|---------------------|--------|
| Controls-FL | Listed | 0.36 miles W | 9 ft | 533 |
| SITE NAME | | | MAPS | ID |
| STEVE'S TRANSMISSIONS OF HOLLYWOOD, INC | | | <u>1</u> , <u>3</u> | 24 |
| ADDRESS | | | CITY | ZIP |
| 3803 WEST HALLANDALE BEACH BOULEVARD | | | HOLLYWOOD | 33023 |



Facility and Location Information

Oculus URL: http://depedms.dep.state.fl.us/Oculus/servlet/login?action=login

Oculus URL Instructions: Go to URL, choose catalog of Waste Cleanup, choose Search by Property, under Property, look for Facility-Site ID, Enter Facility

ID and Search.

Institutional Control Registry Database Site ID: 24

Foreign Key Site ID: Not Reported Foreign Key System ID: Not Reported

County Name: BROWARD

Site ID: 9802887 Section: 30 Township: 50S Range: 41E

Book Number: 43376 Page Number: 186 Parcel ID: 514230030831

GIS Acquisition Method: DPHO-DIGITAL ARIAL PHOTOGRAPHY WITH GROUND CONTROL

Legal Description: lot 22, block4, Hyde Park 2nd section

Comments: Not Reported Latitude DMS: 25 59 5.61 Longitude DMS: 80 10 52.05

Area: Not Reported Length: Not Reported

Mechanism Information
Date Order Issued: 3/5/2007

Date Institutional Control Recorded: 1/4/2007 Date Institutional Control Amended: Not Reported

| DATABASE | STATUS | DISTANCE | ELEVATION | MAP ID |
|---|--------|--------------|---------------------|---------|
| HIST-ICR-FL | Listed | 0.36 miles W | 9 ft | 533 |
| SITE NAME | | | MAPS | ID |
| STEVE'S TRANSMISSIONS OF HOLLYWOOD, INC | | | <u>1</u> , <u>3</u> | 9802887 |
| ADDRESS | | | CITY | ZIP |
| 3803 WEST HALLANDALE BEACH BOULEVARD | | | HOLLYWOOD | 33023 |



Oculus URL: http://depedms.dep.state.fl.us/Oculus/servlet/login?action=login

Oculus URL Instructions: Go to URL, choose catalog of Waste Cleanup, choose Search by Property, under Property, look for Facility-Site ID, Enter Facility ID and Search.

Site ID: 9802887
Foreign Key Site ID: 0
Foreign Key System ID: 0

Institutional Control Registry Database Site ID: 24

County Name: BROWARD

Section: 30 Township: 50S Range: 41E Book Number: 4

Book Number: 43376 Page Number: 186 Parcel ID: 514230030831

Lat/Long Acquisition Method: DPHO-DIGITAL ARIAL PHOTOGRAPHY WITH GROUND CONTROL

Legal Description: lot 22, block4, Hyde Park 2nd section

Comments: Not Reported Source Database Name: STCM

FK Mech1: 37
FK ICRSIT1: 24
Latitude Degree: 25
Latitude Minutes: 59
Latitude Seconds: 5.61
Longitude Degree: 80
Longitude Minutes: 10
Longitude Seconds: 52.05
Latitude: 25.984888999999
Longitude: -80.1811189999999
More Details Link

| DATABASE | STATUS | DISTANCE | ELEVATION | MAP ID |
|------------------------------|--------|--------------|---------------------|---------|
| Lust-Other-FL | Listed | 0.36 miles W | 9 ft | 533 |
| SITE NAME | | | MAPS | ID |
| HOLLY HILL TRANSMISSIONS | | | <u>1</u> , <u>3</u> | 9802887 |
| ADDRESS | | | CITY | ZIP |
| 3803 W HALLANDALE BEACH BLVD | | | HOLLYWOOD | 33023 |



Discharge Information

Oculus URL: http://depedms.dep.state.fl.us/Oculus/servlet/login?action=login

URL Instructions: Go to URL, Choose catalog of Storage Tanks, choose Search by Property, under Property, look for Facility-Site ID, enter Facility Id and

Facility ID: 9802887 District: SED County Code: 6

County Name: BROWARD Facility Status: CLOSED

Facility Type: Q

Facility Type Description: Emergency Response Spill Site

Discharge Combined With: Not Reported

Discharge Date: 2/11/2000

Discharge Cleanup Status: NFAC - NO FURTHER ACTION WITH CONDITIONS

Discharge Cleanup Status Date: 3/5/2007 Cleanup Work Status: COMPLETED Cleanup Required: R - CLEANUP REQUIRED

Information Source: Z - OTHER

Other Source: PROPERTY ASSESSMENT RPT

Eligibility Indicator: I - INELIGIBLE Site Mgr: VANLANDIN_DS Site Mgr End Date: 3/5/2007

Tank Office: PCLP6 - BROWARD CNTY ENVIRONMENTAL PROTECTION DEPT

Rank: 6077 SCORE: 29

Score Effective Date: 8/20/2002

| DATABASE | STATUS | DISTANCE | ELEVATION | MAP ID |
|----------------------|--------|--------------|---------------------|---------|
| ENF-Tanks-FL | Listed | 0.39 miles W | 9 ft | 534 |
| SITE NAME | | | MAPS | ID |
| WILSON TRUCKING CORP | | | <u>1</u> , <u>3</u> | 8502480 |
| ADDRESS | | | CITY | ZIP |
| 3811 PEMBROKE RD | | | HOLLYWOOD | 33021 |



Facility ID: 8502480
County Name: Broward
Activity Office: TKBWNR
DEP Contractor Owned: N
Longitude: -80.181666666667
Latitude: 25.994444444444
Activity Name: Legacy

Activity Opened Date: 3/10/1997 Activity Closed Date: 6/3/1997

Evaluation Result: Minor Out of Compliance

Inspector Name: Younes, Ali H.

Underground Storage Tank (UST): Not Reported Aboveground Storage Tank (AST): Not Reported

Mineral Acid Tank (MAT): Not Reported Project Description: Annual Compliance

Activity Name: Legacy

Activity Opened Date: 10/22/1999 Activity Closed Date: 11/10/1999

Evaluation Result: Major Out of Compliance

Inspector Name: Unknown, User Underground Storage Tank (UST): 1 Aboveground Storage Tank (AST): 0 Mineral Acid Tank (MAT): Not Reported Project Description: Annual Compliance

Activity Name: Legacy

More Details Link

| DATABASE | STATUS | DISTANCE | ELEVATION | MAP ID |
|----------------------|--------|--------------|---------------------|---------|
| Hist-ENF-Tanks-FL | Listed | 0.39 miles W | 9 ft | 534 |
| SITE NAME | | | MAPS | ID |
| Wilson Trucking Corp | | | <u>1</u> , <u>3</u> | 8502480 |
| ADDRESS | | | CITY | ZIP |
| 3811 PEMBROKE RD | | | HOLLYWOOD | 33021 |



Project Num and Description Details: 204148 Compliance Assurance Hist-ENF-Tanks-FL ID: c615c7fb-830d-4a4a-85b7-211c255568d8 Activity Code Description Detail: TCI Tank Annual Compliance Inspection

Date Done Detail: 07-15-2004 Evaluation Detail: In-Compliance Fac Name Detail: Wilson Trucking Corp

Hist-ENF-Tanks-FL ID: 0d15d7e6-8418-4edc-aa05-9cbc575746c2 Activity Code Description Detail: TCI Tank Annual Compliance Inspection

Date Done Detail: 07-08-2003 Evaluation Detail: In-Compliance Fac Name Detail: Wilson Trucking Corp

Hist-ENF-Tanks-FL ID: 65d3bca8-b0b9-4932-860a-b1e9467a18f2 Activity Code Description Detail: TCI Tank Annual Compliance Inspection

Date Done Detail: 09-21-2005 Evaluation Detail: In-Compliance Fac Name Detail: Wilson Trucking Corp

| DATABASE | STATUS | DISTANCE | ELEVATION | MAP ID |
|-----------------------|-----------------------------|---------------|---------------------|--------|
| Hist-SWF-FL | NFA,NO FURTHER ACTION(F) | 0.41 miles SE | 7 ft | 535 |
| SITE NAME | | | MAPS | ID |
| HALLANDALE BEACH DUMP | | | <u>1</u> , <u>3</u> | 99353 |
| ADDRESS | | | CITY | ZIP |
| 700 NW 7 STREET | | | HALLANDALE BEACH | |



County: BROWARD District: SED

Section: Not Reported Township: Not Reported Range: Not Reported

Responsible Authority Name: Not Reported Responsible Authority Address: Not Reported Responsible Authority City: Not Reported Responsible Authority State: Not Reported Responsible Authority Zip: Not Reported Responsible Phone Number: Not Reported

Email Address: Not Reported
Site Supervisor Name: Not Reported
Site Supervisor Address: Not Reported
Site Supervisor City: Not Reported
Site Supervisor State: Not Reported
Site Supervisor Zip: Not Reported

Site Supervisor Phone Number: Not Reported

Email Address1: Not Reported Land Owner Name: Not Reported Land Owner Address: Not Reported Land Owner City: Not Reported Land Owner State: Not Reported Land Owner Zip: Not Reported

Land Owner Phone Number: Not Reported Class Type: GENERAL DISPOSAL Class Description: OLD DUMP

| DATABASE | STATUS | DISTANCE | ELEVATION | MAP ID |
|-----------------------|-----------------------|---------------|---------------------|--------|
| SWF-FL | Nfa,No Further Action | 0.41 miles SE | 7 ft | 535 |
| SITE NAME | | | MAPS | ID |
| HALLANDALE BEACH DUMP | | | <u>1</u> , <u>3</u> | 99353 |
| ADDRESS | | | CITY | ZIP |
| 700 NW 7 STREET | | | HALLANDALE BEACH | |



URL:

DETAILS

Solid Waste Facilities URL Links

Test Site Inventory Report URL: https://fldeploc.dep.state.fl.us/www_wacs/Reports/SW_Testsite_Inventory_Options.asp?txtFacility=99353

Test Site Result URL: https://fideploc.dep.state.fl.us/www_wacs/Reports/SW_Facility_Testsite_Results_Date.asp?txtFacility=99353

Regulatory Comparison Report

 $https://fldeploc.dep.state.fl.us/www_wacs/Reports/SW_Facility_Testsite_Results_Analysis_Compliance_Main_2.asp?facilityid=99353$

Facility Activities URL: https://fldeploc.dep.state.fl.us/www_wacs/Reports/SW_Facility_Activity.asp?wacsid=99353 GIS Map URL: http://ca.dep.state.fl.us/mapdirect/?focus=solidwaste&zoom=query&querytype=swacs&queryvalues=99353

Documents in OCULUS URL: https://fldeploc.dep.state.fl.us/WWW_WACS/REPORTS/SW_Facility_Docs.asp?wacsid=99353

PA Permits URL: https://fldeploc.dep.state.fl.us/www_wacs/Reports/SW_Facility_PA_Permit_Inventory.asp?facilityid=99353

Search URL: http://depedms.dep.state.fl.us/Oculus/servlet/login

Search URL Instructions: Go to URL, Click on Public Log in, Search by Solid Waste and Enter ID for Facility.

Solid Waste Facilities Information

County: BROWARD
District: SED
Facility ID: 99353
Section: Not Reported
Township: Not Reported
Range: Not Reported

Responsible Authority Name: Not Reported Responsible Authority Address: Not Reported Responsible Authority City: Not Reported Responsible Authority State: Not Reported Responsible Authority Zip: Not Reported Responsible Authority Phone Number: Responsible Authority Email Address: Site Supervisor Name: Not Reported

| DATABASE | STATUS | DISTANCE | ELEVATION | MAP ID |
|-----------------------------------|----------------------------------|---------------|---------------------|--------|
| Hist-SWF-FL | CLOSED, WITH GW MONITORING(K) | 0.44 miles SW | 7 ft | 536 |
| SITE NAME | | | MAPS | ID |
| CITY OF NORTH MIAMI BEACH OJUS LF | | | <u>1</u> , <u>3</u> | 57134 |
| ADDRESS | | | CITY | ZIP |
| 20735 NE 16TH AVE @NE 214TH ST | | | N MIAMI BEACH | 33179 |



County: MIAMI-DADE

District: SED Section: 32 Township: 51S Range: 42E

Responsible Authority Name: CITY OF MIAMI BEACH Responsible Authority Address: 1130 WASHINGTON AVE

Responsible Authority City: MIAMI BEACH

Responsible Authority State: FL Responsible Authority Zip: 33139 Responsible Phone Number: 3056737620

Email Address: Not Reported
Site Supervisor Name: Not Reported
Site Supervisor Address: Not Reported
Site Supervisor City: Not Reported
Site Supervisor State: Not Reported
Site Supervisor Zip: Not Reported

Site Supervisor Phone Number: Not Reported

Email Address1: Not Reported

Land Owner Name: CITY OF MIAMI BEACH Land Owner Address: 1130 WASHINGTON AVE

Land Owner City: MIAMI BEACH

Land Owner State: FL Land Owner Zip: 33139

Land Owner Phone Number: Not Reported Class Type: GENERAL DISPOSAL Class Description: CLASS I LANDFILL

| DATABASE | STATUS | DISTANCE | ELEVATION | MAP ID |
|-----------------------------------|-------------------------------|---------------|---------------------|--------|
| SWF-FL | Closed, With Gw Monitoring | 0.44 miles SW | 7 ft | 536 |
| SITE NAME | | | MAPS | ID |
| CITY OF NORTH MIAMI BEACH OJUS LF | | | <u>1</u> , <u>3</u> | 57134 |
| ADDRESS | | | CITY | ZIP |
| 20735 NE 16TH AVE @NE 214TH ST | | | N MIAMI BEACH | 33179 |



URL:

DETAILS

Solid Waste Facilities URL Links

Test Site Inventory Report URL: https://fldeploc.dep.state.fl.us/www_wacs/Reports/SW_Testsite_Inventory_Options.asp?txtFacility=57134

Test Site Result URL: https://fldeploc.dep.state.fl.us/www_wacs/Reports/SW_Facility_Testsite_Results_Date.asp?txtFacility=57134
Regulatory
Comparison
Report

https://fldeploc.dep.state.fl.us/www_wacs/Reports/SW_Facility_Testsite_Results_Analysis_Compliance_Main_2.asp?facilityid=57134

Facility Activities URL: https://fldeploc.dep.state.fl.us/www_wacs/Reports/SW_Facility_Activity.asp?wacsid=57134

GIS Map URL: http://ca.dep.state.fl.us/mapdirect/?focus=solidwaste&zoom=query&querytype=swacs&queryvalues=57134 Documents in OCULUS URL: https://fldeploc.dep.state.fl.us/WWW_WACS/REPORTS/SW_Facility_Docs.asp?wacsid=57134

 $PA\ Permits\ URL:\ https://fldeploc.dep.state.fl.us/www_wacs/Reports/SW_Facility_PA_Permit_Inventory.asp?facilityid=57134$

Search URL: http://depedms.dep.state.fl.us/Oculus/servlet/login

Search URL Instructions: Go to URL, Click on Public Log in, Search by Solid Waste and Enter ID for Facility.

Solid Waste Facilities Information

County: MIAMI-DADE

District: SED Facility ID: 57134 Section: 32 Township: 51S Range: 42E

Responsible Authority Name: CITY OF MIAMI BEACH Responsible Authority Address: 1130 WASHINGTON AVE

Responsible Authority City: MIAMI BEACH

Responsible Authority State: FL Responsible Authority Zip: 33139

Responsible Authority Phone Number: 3056737620

Responsible Authority Email Address: Site Supervisor Name: Not Reported

| DATABASE | STATUS | DISTANCE | ELEVATION | MAP ID |
|------------------|--------|--------------|---------------------|---------|
| ENF-Tanks-FL | Listed | 0.44 miles W | 7 ft | 537 |
| SITE NAME | | | MAPS | ID |
| RACETRAC #102 | | | <u>1</u> , <u>3</u> | 9809471 |
| ADDRESS | | | CITY | ZIP |
| 3996 PEMBROKE RD | | | PEMBROKE PARK | 33021 |



Facility ID: 9809471
County Name: Broward
Activity Office: TKBWNR
DEP Contractor Owned: N
Longitude: Not Reported
Latitude: Not Reported

Activity Name: Emergency Preparedness Information

Activity Opened Date: 1/24/2008 Activity Closed Date: 1/24/2008 Evaluation Result: Satisfied Inspector Name: Mangin, Tom

Underground Storage Tank (UST): Not Reported Aboveground Storage Tank (AST): Not Reported

Mineral Acid Tank (MAT): Not Reported Project Description: Annual Compliance

Activity Name: Emergency Preparedness Information

Activity Opened Date: 2/19/2008 Activity Closed Date: 2/19/2008 Evaluation Result: Satisfied Inspector Name: Mangin, Tom

Underground Storage Tank (UST): Not Reported Aboveground Storage Tank (AST): Not Reported

Mineral Acid Tank (MAT): Not Reported Project Description: Annual Compliance

Activity Name: Emergency Preparedness Information

| DATABASE | STATUS | DISTANCE | ELEVATION | MAP ID |
|------------------|--------|--------------|---------------------|---------|
| Lust-Closed-FL | Closed | 0.44 miles W | 7 ft | 537 |
| SITE NAME | | | MAPS | ID |
| RACETRAC #102 | | | <u>1</u> , <u>3</u> | 9809471 |
| ADDRESS | | | CITY | ZIP |
| 3996 PEMBROKE RD | | | PEMBROKE PARK | 33021 |



Discharge Information

Oculus URL: http://depedms.dep.state.fl.us/Oculus/servlet/login?action=login

URL Instructions: Go to URL, Choose catalog of Storage Tanks, choose Search by Property, under Property, look for Facility-Site ID, enter Facility Id and

Search.

Facility ID: 9809471 District: SED County Code: 6

County Name: BROWARD Facility Status: OPEN Facility Type: A

Facility Type Description: Retail Station Discharge Combined With: Not Reported

Discharge Date: 8/29/2007

Discharge Cleanup Status: SRCR - SRCR COMPLETE

Discharge Cleanup Status Date: 7/1/2010 Cleanup Work Status: COMPLETED Cleanup Required: R - CLEANUP REQUIRED Information Source: C - CLOSURE REPORT

Other Source: Not Reported Eligibility Indicator: I - INELIGIBLE Site Mgr: MELLACHERUVU_SX Site Mgr End Date: 7/1/2010

Tank Office: PCLP6 - BROWARD CNTY ENVIRONMENTAL PROTECTION DEPT

Rank: Not Reported

SCORE: 29

Score Effective Date: 7/1/2009

| DATABASE | STATUS | DISTANCE | ELEVATION | MAP ID |
|-------------------|--------|---------------|---------------------|---------|
| ENF-Tanks-FL | Listed | 0.45 miles NE | 3 ft | 538 |
| SITE NAME | | | MAPS | ID |
| CHEVRON-MASTERGAS | | | <u>1</u> , <u>3</u> | 8502641 |
| ADDRESS | | | CITY | ZIP |
| 2730 SHERIDAN ST | | | HOLLYWOOD | 33020 |



Facility ID: 8502641 County Name: Broward Activity Office: TKBWNR DEP Contractor Owned: N Longitude: -80.1638888888889

Latitude: 26.0325

Activity Name: Discharge Reporting Activity Opened Date: 11/22/2010 Activity Closed Date: 12/27/2010 Evaluation Result: Satisfied Inspector Name: Gomez, Alfred E.

Underground Storage Tank (UST): Not Reported Aboveground Storage Tank (AST): Not Reported

Mineral Acid Tank (MAT): Not Reported

Project Description: Discharge

Activity Name: Document Management

Activity Opened Date: 8/6/2008 Activity Closed Date: 7/20/2010 Evaluation Result: Complete Inspector Name: Gomez, Alfred E.

Underground Storage Tank (UST): Not Reported Aboveground Storage Tank (AST): Not Reported

Mineral Acid Tank (MAT): Not Reported

Project Description: Discharge

Activity Name: Electronic Communication

| DATABASE | STATUS | DISTANCE | ELEVATION | MAP ID |
|-------------------|--------------------------------------|---------------|---------------------|---------|
| Hist-ENF-Tanks-FL | Listed | 0.45 miles NE | 3 ft | 538 |
| | SITE NAME | | | ID |
| Genesis B | Genesis Business Usa Llc Dba Chevron | | <u>1</u> , <u>3</u> | 8502641 |
| ADDRESS | | | CITY | ZIP |
| 2730 SHERIDAN ST | | | HOLLYWOOD | 33020 |



Project Num and Description Details: 209900 Compliance Assurance Hist-ENF-Tanks-FL ID: c14a9c15-f6e4-4635-abdd-9817151a59d4

Activity Code Description Detail: CWOE Compliance W/O Formal Enforcement Action

Date Done Detail: 01-10-2006 Evaluation Detail: Not Reported

Fac Name Detail: Genesis Business Usa Llc Dba Chevron

Hist-ENF-Tanks-FL ID: c14a9c15-f6e4-4635-abdd-9817151a59d4 Activity Code Description Detail: TCR Tank Compliance Re-Inspection

Date Done Detail: 01-10-2006 Evaluation Detail: In-Compliance

Fac Name Detail: Genesis Business Usa Llc Dba Chevron

Hist-ENF-Tanks-FL ID: c615c7fb-830d-4a4a-85b7-211c255568d8
Activity Code Description Detail: NCLI Non-Compliance Letter Issued

Date Done Detail: 10-19-2004 Evaluation Detail: Not Reported

Fac Name Detail: Genesis Business Usa Llc Dba Chevron

Hist-ENF-Tanks-FL ID: c615c7fb-830d-4a4a-85b7-211c255568d8 Activity Code Description Detail: TCI Tank Annual Compliance Inspection

Date Done Detail: 10-19-2004

Evaluation Detail: Minor Out-of-Compliance

Fac Name Detail: Genesis Business Usa Llc Dba Chevron

Hist-ENF-Tanks-FL ID: c615c7fb-830d-4a4a-85b7-211c255568d8

Activity Code Description Detail: CWOE Compliance W/O Formal Enforcement Action

| DATABASE | STATUS | DISTANCE | ELEVATION | MAP ID |
|-------------------|--------|---------------|---------------------|---------|
| Lust-Closed-FL | Closed | 0.45 miles NE | 3 ft | 538 |
| SITE NAME | | | MAPS | ID |
| CHEVRON-MASTERGAS | | | <u>1</u> , <u>3</u> | 8502641 |
| ADDRESS | | | CITY | ZIP |
| 2730 SHERIDAN ST | | | HOLLYWOOD | 33020 |



Discharge Information

Oculus URL: http://depedms.dep.state.fl.us/Oculus/servlet/login?action=login

URL Instructions: Go to URL, Choose catalog of Storage Tanks, choose Search by Property, under Property, look for Facility-Site ID, enter Facility Id and

Search.

Facility ID: 8502641 District: SED County Code: 6

County Name: BROWARD Facility Status: OPEN Facility Type: A

Facility Type Description: Retail Station Discharge Combined With: Not Reported

Discharge Date: 11/19/2010

Discharge Cleanup Status: SRCR - SRCR COMPLETE

Discharge Cleanup Status Date: 5/22/2012 Cleanup Work Status: COMPLETED Cleanup Required: R - CLEANUP REQUIRED Information Source: D - DISCHARGE NOTIFICATION

Other Source: Not Reported Eligibility Indicator: I - INELIGIBLE

Site Mgr: GOMOLKA_J Site Mgr End Date: 5/22/2012

Tank Office: PCLP6 - BROWARD CNTY ENVIRONMENTAL PROTECTION DEPT

Rank: 8533

SCORE: Not Reported

Score Effective Date: Not Reported

Discharge Combined With: Not Reported

| DATABASE | STATUS | DISTANCE | ELEVATION | MAP ID |
|-----------------------------|--------|--------------|---------------------|---------|
| ENF-Tanks-FL | Listed | 0.45 miles N | 16 ft | 539 |
| SITE NAME | | | MAPS | ID |
| CEMEX - HOLLYWOOD READY-MIX | | | <u>1</u> , <u>3</u> | 8622330 |
| ADDRESS | | | CITY | ZIP |
| 3080 SHERIDAN ST | | | HOLLYWOOD | 33021 |



Facility ID: 8622330
County Name: Broward
Activity Office: TKBWNR
DEP Contractor Owned: N
Longitude: -80.1719444444444

Latitude: 26.0325 Activity Name: Legacy

Activity Opened Date: 11/10/1999
Activity Closed Date: 12/13/1999
Evaluation Result: In Compliance
Inspector Name: Unknown, User
Underground Storage Tank (UST): 2
Aboveground Storage Tank (AST): 0
Mineral Acid Tank (MAT): Not Reported
Project Description: Annual Compliance

Activity Name: Legacy Activity Opened Date: 1/9/2001 Activity Closed Date: 1/12/2001

Evaluation Result: Minor Out of Compliance

Inspector Name: Younes, Ali H.
Underground Storage Tank (UST): 2
Aboveground Storage Tank (AST): 0
Mineral Acid Tank (MAT): Not Reported
Project Description: Annual Compliance

Activity Name: Legacy

More Details Link

| DATABASE | STATUS | DISTANCE | ELEVATION | MAP ID |
|-----------------------------|--------|--------------|---------------------|---------|
| Hist-ENF-Tanks-FL | Listed | 0.45 miles N | 16 ft | 539 |
| SITE NAME | | | MAPS | ID |
| Cemex - Hollywood Ready-Mix | | | <u>1</u> , <u>3</u> | 8622330 |
| ADDRESS | | | CITY | ZIP |
| 3080 SHERIDAN ST | | | HOLLYWOOD | 33021 |



Project Num and Description Details: 212124 Compliance Assurance Hist-ENF-Tanks-FL ID: 0d15d7e6-8418-4edc-aa05-9cbc575746c2 Activity Code Description Detail: TCI Tank Annual Compliance Inspection

Date Done Detail: 12-09-2003 Evaluation Detail: In-Compliance

Fac Name Detail: Cemex - Hollywood Ready-Mix

| DATABASE | STATUS | DISTANCE | ELEVATION | MAP ID |
|-----------------------------|--------|--------------|---------------------|---------|
| Lust-Closed-FL | Closed | 0.45 miles N | 16 ft | 539 |
| SITE NAME | | | MAPS | ID |
| CEMEX - HOLLYWOOD READY-MIX | | | <u>1</u> , <u>3</u> | 8622330 |
| ADDRESS | | | CITY | ZIP |
| 3080 SHERIDAN ST | | | HOLLYWOOD | 33021 |



Discharge Information

Oculus URL: http://depedms.dep.state.fl.us/Oculus/servlet/login?action=login

URL Instructions: Go to URL, Choose catalog of Storage Tanks, choose Search by Property, under Property, look for Facility-Site ID, enter Facility Id and

Search.

Facility ID: 8622330 District: SED County Code: 6

County Name: BROWARD Facility Status: OPEN Facility Type: C

Facility Type Description: Fuel user/Non-retail Discharge Combined With: Not Reported

Discharge Date: 12/1/1988

Discharge Cleanup Status: SRCR - SRCR COMPLETE

Discharge Cleanup Status Date: 6/6/2006 Cleanup Work Status: COMPLETED Cleanup Required: R - CLEANUP REQUIRED

Information Source: E - EDI Other Source: Not Reported Eligibility Indicator: E - ELIGIBLE Site Mgr: VANLANDIN_DS Site Mgr End Date: 6/6/2006

Tank Office: PCLP6 - BROWARD CNTY ENVIRONMENTAL PROTECTION DEPT

Rank: 8533 SCORE: 10

Score Effective Date: 11/4/1997

| DATABASE | STATUS | DISTANCE | ELEVATION | MAP ID |
|----------------------------------|--------|---------------|---------------------|---------|
| ENF-Tanks-FL | Listed | 0.46 miles NW | 10 ft | 540 |
| SITE NAME | | | MAPS | ID |
| MEMORIAL REGIONAL HOSPITAL SOUTH | | | <u>1</u> , <u>3</u> | 9300360 |
| ADDRESS | | | CITY | ZIP |
| 3600 WASHINGTON ST | | | HOLLYWOOD | 33021 |



Facility ID: 9300360
County Name: Broward
Activity Office: TKBWNR
DEP Contractor Owned: N
Longitude: -80.17555555556
Latitude: 26.0044444444444
Activity Name: Legacy

Activity Opened Date: 3/6/2000
Activity Closed Date: 3/17/2000
Evaluation Result: In Compliance
Inspector Name: Zawodny, Lillian
Underground Storage Tank (UST): 0
Aboveground Storage Tank (AST): 2
Mineral Acid Tank (MAT): Not Reported
Project Description: Annual Compliance

Activity Name: Legacy

Activity Opened Date: 11/3/2000
Activity Closed Date: 11/28/2000
Evaluation Result: In Compliance
Inspector Name: Schwartz, Marilyn
Underground Storage Tank (UST): 0
Aboveground Storage Tank (AST): 2
Mineral Acid Tank (MAT): Not Reported
Project Description: Annual Compliance

Activity Name: Legacy

More Details Link

| DATABASE | STATUS | DISTANCE | ELEVATION | MAP ID |
|----------------------------|--------|--------------|---------------------|---------|
| CF-FL | Listed | 0.46 miles W | 8 ft | 541 |
| SITE NAME | | | MAPS | ID |
| CIRCLE K #8526 | | | <u>1</u> , <u>3</u> | 8731972 |
| ADDRESS | | | CITY | ZIP |
| 3990 W HALLANDALE BCH BLVD | | | PEMBROKE PARK | 33023 |



Program Site ID: 8731972 Name: CIRCLE K #8526 Program Area: Petroleum Office / District: PCLP6 County: BROWARD Offsite Contamination: U Project Manager: Not Reported

Priority Score: 10

Remediation Status: WAITING
Date Known Off-Site: Not Reported

Datum: HARN

Collection Method: DPHO Program Eligible? (Y/N): Y

Program Ineligible? (Y/N): Not Reported Agency Provided Longitude: -80.1825219722222 Agency Provided Latitude: 25.9842306944444

| DATABASE | STATUS | DISTANCE | ELEVATION | MAP ID |
|----------------------------|--------|--------------|---------------------|---------|
| ENF-Tanks-FL | Listed | 0.46 miles W | 8 ft | 541 |
| SITE NAME | | | MAPS | ID |
| K-FOOD MART | | | <u>1</u> , <u>3</u> | 8840242 |
| ADDRESS | | | CITY | ZIP |
| 3990 W HALLANDALE BCH BLVD | | | PEMBROKE PARK | 33023 |



Facility ID: 8840242 County Name: Broward Activity Office: TKBWNR DEP Contractor Owned: N Longitude: -80.1844444444445 Latitude: 25.983888888889

Activity Name: Document Management Activity Opened Date: 4/23/2010 Activity Closed Date: 4/23/2010 Evaluation Result: Complete Inspector Name: Gomez, Alfred E.

Underground Storage Tank (UST): Not Reported Aboveground Storage Tank (AST): Not Reported

Mineral Acid Tank (MAT): Not Reported

Project Description: Incident

Activity Name: Document Management Activity Opened Date: 5/18/2010 Activity Closed Date: 5/18/2010 Evaluation Result: Complete Inspector Name: Gomez, Alfred E.

Underground Storage Tank (UST): Not Reported Aboveground Storage Tank (AST): Not Reported

Mineral Acid Tank (MAT): Not Reported

Project Description: Incident

Activity Name: Document Management

| DATABASE | STATUS | DISTANCE | ELEVATION | MAP ID |
|----------------------------|--------|--------------|---------------------|---------|
| Hist-ENF-Tanks-FL | Listed | 0.46 miles W | 8 ft | 541 |
| SITE NAME | | | MAPS | ID |
| K-Food Mart | | | <u>1</u> , <u>3</u> | 8840242 |
| ADDRESS | | | CITY | ZIP |
| 3990 W HALLANDALE BCH BLVD | | | PEMBROKE PARK | 33023 |



Project Num and Description Details: 214126 Compliance Assurance Hist-ENF-Tanks-FL ID: c615c7fb-830d-4a4a-85b7-211c255568d8 Activity Code Description Detail: TCI Tank Annual Compliance Inspection

Date Done Detail: 08-13-2004 Evaluation Detail: In-Compliance Fac Name Detail: K-Food Mart

Hist-ENF-Tanks-FL ID: 65d3bca8-b0b9-4932-860a-b1e9467a18f2 Activity Code Description Detail: TCI Tank Annual Compliance Inspection

Date Done Detail: 09-13-2005

Evaluation Detail: Minor Out-of-Compliance

Fac Name Detail: K-Food Mart

Hist-ENF-Tanks-FL ID: 65d3bca8-b0b9-4932-860a-b1e9467a18f2 Activity Code Description Detail: TIN Tank Installation - Final Inspection

Date Done Detail: 08-23-2005 Evaluation Detail: In-Compliance Fac Name Detail: K-Food Mart

Hist-ENF-Tanks-FL ID: 0d15d7e6-8418-4edc-aa05-9cbc575746c2 Activity Code Description Detail: TCI Tank Annual Compliance Inspection

Date Done Detail: 08-19-2003 Evaluation Detail: In-Compliance Fac Name Detail: K-Food Mart

Hist-ENF-Tanks-FL ID: 65d3bca8-b0b9-4932-860a-b1e9467a18f2 Activity Code Description Detail: NCLI Non-Compliance Letter Issued

| DATABASE | STATUS | DISTANCE | ELEVATION | MAP ID |
|----------------------------|--------|--------------|---------------------|---------|
| Lust-Open-FL | Open | 0.46 miles W | 8 ft | 541 |
| SITE NAME | | | MAPS | ID |
| CIRCLE K #8526 | | | <u>1</u> , <u>3</u> | 8731972 |
| ADDRESS | | | CITY | ZIP |
| 3990 W HALLANDALE BCH BLVD | | | PEMBROKE PARK | 33023 |



Discharge Information

Oculus URL: http://depedms.dep.state.fl.us/Oculus/servlet/login?action=login

URL Instructions: Go to URL, Choose catalog of Storage Tanks, choose Search by Property, under Property, look for Facility-Site ID, enter Facility Id and

Search.

Facility ID: 8731972 District: SED County Code: 6

County Name: BROWARD Facility Status: CLOSED

Facility Type: C

Facility Type Description: Fuel user/Non-retail Discharge Combined With: Not Reported

Discharge Date: 12/28/1986

Discharge Cleanup Status: SA - SA ONGOING Discharge Cleanup Status Date: 8/5/2016

Cleanup Work Status: ACTIVE

Cleanup Required: R - CLEANUP REQUIRED

Information Source: E - EDI Other Source: Not Reported Eligibility Indicator: E - ELIGIBLE

Site Mgr: HINTON_T

Site Mgr End Date: Not Reported

Tank Office: PCTM6 - PETROLEUM CLEANUP TEAM 6

Rank: 8533 SCORE: 10

Score Effective Date: 9/25/2012

| DATABASE | STATUS | DISTANCE | ELEVATION | MAP ID |
|------------------|--------|--------------|---------------------|---------|
| Lust-Closed-FL | Closed | 0.46 miles N | 8 ft | 542 |
| SITE NAME | | | MAPS | ID |
| SHELL-LUCYS | | | <u>1</u> , <u>3</u> | 8501783 |
| ADDRESS | | | CITY | ZIP |
| 2851 SHERIDAN ST | | | HOLLYWOOD | 33020 |



Discharge Information

Oculus URL: http://depedms.dep.state.fl.us/Oculus/servlet/login?action=login

URL Instructions: Go to URL, Choose catalog of Storage Tanks, choose Search by Property, under Property, look for Facility-Site ID, enter Facility Id and

Search.

Facility ID: 8501783 District: SED County Code: 6

County Name: BROWARD Facility Status: CLOSED

Facility Type: A

Facility Type Description: Retail Station Discharge Combined With: Not Reported

Discharge Date: 5/9/1988

Discharge Cleanup Status: SRCR - SRCR COMPLETE

Discharge Cleanup Status Date: 11/4/1994 Cleanup Work Status: COMPLETED Cleanup Required: R - CLEANUP REQUIRED

Information Source: E - EDI

Other Source: Not Reported
Eligibility Indicator: E - ELIGIBLE

Site Mgr: Not Reported

Site Mgr End Date: Not Reported Tank Office: Not Reported Rank: Not Reported

SCORE: 12

Score Effective Date: 11/4/1997

| DATABASE | STATUS | DISTANCE | ELEVATION | MAP ID |
|--------------------------------|--------|--------------|---------------------|---------|
| ENF-Tanks-FL | Listed | 0.46 miles N | 9 ft | 543 |
| SITE NAME | | | MAPS | ID |
| SHELL-FIRST COAST ENERGY #1819 | | | <u>1</u> , <u>3</u> | 8627708 |
| ADDRESS | | | CITY | ZIP |
| 2600 N 29TH AVE | | | HOLLYWOOD | 33020 |



Facility ID: 8627708
County Name: Broward
Activity Office: TKBWNR
DEP Contractor Owned: N
Longitude: -80.1652777777778
Latitude: 26.0341666666667

Activity Name: Emergency Preparedness Information

Activity Opened Date: 9/19/2006 Activity Closed Date: 9/19/2006 Evaluation Result: Satisfied Inspector Name: Mangin, Tom

Underground Storage Tank (UST): Not Reported Aboveground Storage Tank (AST): Not Reported

Mineral Acid Tank (MAT): Not Reported Project Description: Annual Compliance

Activity Name: Emergency Preparedness Information

Activity Opened Date: 2/12/2007 Activity Closed Date: 2/12/2007 Evaluation Result: Satisfied Inspector Name: Mangin, Tom

Underground Storage Tank (UST): Not Reported Aboveground Storage Tank (AST): Not Reported

Mineral Acid Tank (MAT): Not Reported Project Description: Annual Compliance

Activity Name: Emergency Preparedness Information

| DATABASE | STATUS | DISTANCE | ELEVATION | MAP ID |
|--------------------------------|--------|--------------|---------------------|---------|
| Hist-ENF-Tanks-FL | Listed | 0.46 miles N | 9 ft | 543 |
| SITE NAME | | | MAPS | ID |
| Shell-First Coast Energy #1819 | | | <u>1</u> , <u>3</u> | 8627708 |
| ADDRESS | | | CITY | ZIP |
| 2600 N 29TH AVE | | HOLLYWOOD | 33020 | |



Project Num and Description Details: 230280 Compliance Assurance Hist-ENF-Tanks-FL ID: c615c7fb-830d-4a4a-85b7-211c255568d8 Activity Code Description Detail: TCI Tank Annual Compliance Inspection

Date Done Detail: 07-14-2004 Evaluation Detail: In-Compliance

Fac Name Detail: Shell-First Coast Energy #1819

Hist-ENF-Tanks-FL ID: 0d15d7e6-8418-4edc-aa05-9cbc575746c2 Activity Code Description Detail: TDI Tank Discharge Investigation

Date Done Detail: 07-17-2003 Evaluation Detail: In-Compliance

Fac Name Detail: Shell-First Coast Energy #1819

Hist-ENF-Tanks-FL ID: 0d15d7e6-8418-4edc-aa05-9cbc575746c2

Activity Code Description Detail: CWOE Compliance W/O Formal Enforcement Action

Date Done Detail: 08-22-2003 Evaluation Detail: Not Reported

Fac Name Detail: Shell-First Coast Energy #1819

Hist-ENF-Tanks-FL ID: 0d15d7e6-8418-4edc-aa05-9cbc575746c2 Activity Code Description Detail: NCLI Non-Compliance Letter Issued

Date Done Detail: 07-17-2003 Evaluation Detail: Not Reported

Fac Name Detail: Shell-First Coast Energy #1819

Hist-ENF-Tanks-FL ID: 0d15d7e6-8418-4edc-aa05-9cbc575746c2

Activity Code Description Detail: DCCR Discharge Confirmed - 770 Cu Required

| DATABASE | STATUS | DISTANCE | ELEVATION | MAP ID |
|--------------------------------|--------|--------------|---------------------|---------|
| Lust-Closed-FL | Closed | 0.46 miles N | 9 ft | 543 |
| SITE NAME | | | MAPS | ID |
| SHELL-FIRST COAST ENERGY #1819 | | | <u>1</u> , <u>3</u> | 8627708 |
| ADDRESS | | | CITY | ZIP |
| 2600 N 29TH AVE | | | HOLLYWOOD | 33020 |



Discharge Information

Oculus URL: http://depedms.dep.state.fl.us/Oculus/servlet/login?action=login

URL Instructions: Go to URL, Choose catalog of Storage Tanks, choose Search by Property, under Property, look for Facility-Site ID, enter Facility Id and

Facility ID: 8627708

District: SED
County Code: 6

County Name: BROWARD Facility Status: OPEN Facility Type: A

Facility Type Description: Retail Station
Discharge Combined With: Not Reported

Discharge Date: 6/6/2003

Discharge Cleanup Status: SRCR - SRCR COMPLETE

Discharge Cleanup Status Date: 6/18/2014 Cleanup Work Status: COMPLETED Cleanup Required: R - CLEANUP REQUIRED Information Source: D - DISCHARGE NOTIFICATION

Other Source: Not Reported Eligibility Indicator: I - INELIGIBLE

Site Mgr: JAIRAM_S

Site Mgr End Date: 6/19/2014

Tank Office: PCLP6 - BROWARD CNTY ENVIRONMENTAL PROTECTION DEPT

Rank: 4871 SCORE: 30

Score Effective Date: 8/27/2004

| DATABASE | STATUS | DISTANCE | ELEVATION | MAP ID |
|---------------------|--------|---------------|---------------------|--------------|
| CERCLIS-Archived-US | Listed | 0.47 miles SW | 7 ft | 544 |
| SITE NAME | | | MAPS | ID |
| OJUS LANDFILL | | | <u>1</u> , <u>3</u> | FLD981477946 |
| ADDRESS | | | CITY | ZIP |
| 20735 NE 16TH AVE. | | | MIAMI | 33139 |



Program and Facility Information

EPA ID: FLD981477946

Site ID: 404312 Region: 4

County: MIAMI-DADE

Street Address 2: Not Reported Congressional District: 18 FIPS Code: 12086

NPL Status: Not on the NPL

Federal Facility?: N

Non NPL Status: NFRAP-Site does not qualify for the NPL based on existing information

Agency Provided Latitude: Not Reported Agency Provided Longitude: Not Reported

Additional Information Site ID: 404312 Region Code: 4

Site Parent ID: Not Reported Parent Site Name: Not Reported

RAT Code: VS Action Code ID: 1

Action Short Name: ARCH SITE Start Date: Not Reported Completion Date: 5/2/1988 Lead Type: EPA In-House Action Qualifier: Not Reported More Details Link

| DATABASE | STATUS | DISTANCE | ELEVATION | MAP ID |
|----------------------------------|-------------|---------------|---------------------|--------|
| Hist-SWF-FL | INACTIVE(I) | 0.47 miles NE | 11 ft | 545 |
| | SITE NAME | | | ID |
| LINCOLN PARK DEBRIS STAGING AREA | | | <u>1</u> , <u>3</u> | 98082 |
| ADDRESS | | | CITY | ZIP |
| LINCOLN STREET & N. 24TH AVENUE | | | HOLLYWOOD | |



County: BROWARD District: SED

Section: Not Reported Township: Not Reported Range: Not Reported

Responsible Authority Name: Not Reported Responsible Authority Address: Not Reported Responsible Authority City: Not Reported Responsible Authority State: Not Reported Responsible Authority Zip: Not Reported Responsible Phone Number: Not Reported

Email Address: Not Reported
Site Supervisor Name: Not Reported
Site Supervisor Address: Not Reported
Site Supervisor City: Not Reported
Site Supervisor State: Not Reported
Site Supervisor Zip: Not Reported

Site Supervisor Phone Number: Not Reported

Email Address1: Not Reported Land Owner Name: Not Reported Land Owner Address: Not Reported Land Owner City: Not Reported Land Owner State: Not Reported Land Owner Zip: Not Reported

Land Owner Phone Number: Not Reported Class Type: PROCESSING FACILITY

Class Description: DISASTER DEBRIS MANAGEMENT SITE

| DATABASE | STATUS | DISTANCE | ELEVATION | MAP ID |
|----------------------------------|-----------------------|---------------|---------------------|--------|
| SWF-FL | Nfa,No Further Action | 0.47 miles NE | 11 ft | 545 |
| SITE NAME | | | MAPS | ID |
| LINCOLN PARK DEBRIS STAGING AREA | | | <u>1</u> , <u>3</u> | 98082 |
| ADDRESS | | | CITY | ZIP |
| LINCOLN STREET & N. 24TH AVENUE | | | HOLLYWOOD | 33020 |



URL:

DETAILS

Solid Waste Facilities URL Links

Test Site Inventory Report URL: https://fldeploc.dep.state.fl.us/www wacs/Reports/SW Testsite Inventory Options.asp?txtFacility=98082

Test Site Result URL: https://fideploc.dep.state.fl.us/www wacs/Reports/SW Facility Testsite Results Date.asp?txtFacility=98082

Comparison Report

https://fldeploc.dep.state.fl.us/www_wacs/Reports/SW_Facility_Testsite_Results_Analysis_Compliance_Main_2.asp?facilityid=98082 Facility Activities URL: https://fldeploc.dep.state.fl.us/www_wacs/Reports/SW_Facility_Activity.asp?wacsid=98082

GIS Map URL: http://ca.dep.state.fl.us/mapdirect/?focus=solidwaste&zoom=query&querytype=swacs&queryvalues=98082 Documents in OCULUS URL: https://fldeploc.dep.state.fl.us/WWW WACS/REPORTS/SW Facility Docs.asp?wacsid=98082 PA Permits URL: https://fldeploc.dep.state.fl.us/www_wacs/Reports/SW_Facility_PA_Permit_Inventory.asp?facilityid=98082

Search URL: http://depedms.dep.state.fl.us/Oculus/servlet/login

Search URL Instructions: Go to URL, Click on Public Log in, Search by Solid Waste and Enter ID for Facility.

Solid Waste Facilities Information

County: BROWARD District: SED Facility ID: 98082 Section: Not Reported Township: Not Reported Range: Not Reported

Responsible Authority Name: Not Reported Responsible Authority Address: Not Reported Responsible Authority City: Not Reported Responsible Authority State: Not Reported Responsible Authority Zip: Not Reported Responsible Authority Phone Number: Responsible Authority Email Address: Site Supervisor Name: Not Reported

| DATABASE | STATUS | DISTANCE | ELEVATION | MAP ID |
|--------------------|--------|--------------|---------------------|---------|
| Lust-Closed-FL | Closed | 0.47 miles N | 4 ft | 546 |
| SITE NAME | | | MAPS | ID |
| EXXON #5355-STEVES | | | <u>1</u> , <u>3</u> | 8502129 |
| ADDRESS | | | CITY | ZIP |
| 2801 SHERIDAN ST | | | HOLLYWOOD | 33020 |



Discharge Information

Oculus URL: http://depedms.dep.state.fl.us/Oculus/servlet/login?action=login

URL Instructions: Go to URL, Choose catalog of Storage Tanks, choose Search by Property, under Property, look for Facility-Site ID, enter Facility Id and

Search.

Facility ID: 8502129 District: SED County Code: 6

County Name: BROWARD Facility Status: CLOSED

Facility Type: A

Facility Type Description: Retail Station Discharge Combined With: Not Reported

Discharge Date: 11/20/1986

Discharge Cleanup Status: NFA - NFA COMPLETE Discharge Cleanup Status Date: 11/19/1993 Cleanup Work Status: COMPLETED

Cleanup Required: R - CLEANUP REQUIRED

Information Source: E - EDI Other Source: Not Reported Eligibility Indicator: E - ELIGIBLE

Site Mgr: Not Reported

Site Mgr End Date: Not Reported Tank Office: Not Reported Rank: Not Reported

SCORE: 10

Score Effective Date: 11/4/1997

| DATABASE | STATUS | DISTANCE | ELEVATION | MAP ID |
|---------------------------|--------|---------------|---------------------|---------|
| CF-FL | Listed | 0.49 miles NE | 3 ft | 547 |
| SITE NAME | | | MAPS | ID |
| FL DEPT OF TRANSPORTATION | | | <u>1</u> , <u>3</u> | 8502135 |
| ADDRESS | | CITY | ZIP | |
| 2729 SHERIDAN ST | | | HOLLYWOOD | 33020 |



Program Site ID: 8502135

Name: FL DEPT OF TRANSPORTATION

Program Area: Petroleum Office / District: PCLP6 County: BROWARD Offsite Contamination: U

Project Manager: SINGLETON_D

Priority Score: 30

Remediation Status: ACTIVE
Date Known Off-Site: Not Reported

Datum: HARN

Collection Method: DPHO Program Eligible? (Y/N): Y

Program Ineligible? (Y/N): Not Reported Agency Provided Longitude: -80.163013 Agency Provided Latitude: 26.0334675277778

| DATABASE | STATUS | DISTANCE | ELEVATION | MAP ID |
|---------------------------|--------|---------------|---------------------|---------|
| Lust-Closed-FL | Closed | 0.49 miles NE | 3 ft | 547 |
| SITE NAME | | | MAPS | ID |
| FL DEPT OF TRANSPORTATION | | | <u>1</u> , <u>3</u> | 8502135 |
| ADDRESS | | | CITY | ZIP |
| 2729 SHERIDAN ST | | | HOLLYWOOD | 33020 |



Discharge Information

Oculus URL: http://depedms.dep.state.fl.us/Oculus/servlet/login?action=login

URL Instructions: Go to URL, Choose catalog of Storage Tanks, choose Search by Property, under Property, look for Facility-Site ID, enter Facility Id and

Search.

Facility ID: 8502135 District: SED County Code: 6

County Name: BROWARD Facility Status: CLOSED

Facility Type: A

Facility Type Description: Retail Station Discharge Combined With: Not Reported

Discharge Date: 2/2/1993

Discharge Cleanup Status: NFA - NFA COMPLETE

Discharge Cleanup Status Date: 4/13/2016 Cleanup Work Status: COMPLETED

Cleanup Required: R - CLEANUP REQUIRED Information Source: I - PLIRP (INSURANCE)

Other Source: Not Reported Eligibility Indicator: E - ELIGIBLE Site Mgr: SINGLETON_D Site Mgr End Date: 4/13/2016

Tank Office: PCLP6 - BROWARD CNTY ENVIRONMENTAL PROTECTION DEPT

Rank: 4871 SCORE: 30

Score Effective Date: 6/24/2004

| DATABASE | STATUS | DISTANCE | ELEVATION | MAP ID |
|---------------------------------|---------------|-------------|---------------------|--------|
| Hist-SWF-FL | REGISTERED(R) | 0.5 miles S | 8 ft | 548 |
| SITE NAME | | | MAPS | ID |
| FLORIDA DEPT. OF TRANSPORTATION | | | <u>1</u> , <u>3</u> | 95834 |
| ADDRESS | | | CITY | ZIP |
| 1773 NE 205TH STREET | | | MIAMI | 33179 |



County: MIAMI-DADE

District: SED

Section: Not Reported Township: Not Reported Range: Not Reported

Responsible Authority Name: Not Reported Responsible Authority Address: Not Reported Responsible Authority City: Not Reported Responsible Authority State: Not Reported Responsible Authority Zip: Not Reported Responsible Phone Number: Not Reported

Email Address: Not Reported
Site Supervisor Name: Not Reported
Site Supervisor Address: Not Reported
Site Supervisor City: Not Reported
Site Supervisor State: Not Reported
Site Supervisor Zip: Not Reported

Site Supervisor Phone Number: Not Reported

Email Address1: Not Reported Land Owner Name: Not Reported Land Owner Address: Not Reported Land Owner City: Not Reported Land Owner State: Not Reported Land Owner Zip: Not Reported

Land Owner Phone Number: Not Reported Class Type: PROCESSING FACILITY Class Description: WASTE TIRE COLLECTOR

| DATABASE | STATUS | DISTANCE | ELEVATION | MAP ID |
|------------------|--------|-------------|---------------------|---------|
| Lust-Closed-FL | Closed | 0.5 miles S | 8 ft | 548 |
| SITE NAME | | | MAPS | ID |
| GORY ROOF TILE | | | <u>1</u> , <u>3</u> | 8732314 |
| ADDRESS | | | CITY | ZIP |
| 1773 NE 205TH ST | | | NORTH MIAMI BEACH | 33179 |



Discharge Information

Oculus URL: http://depedms.dep.state.fl.us/Oculus/servlet/login?action=login

URL Instructions: Go to URL, Choose catalog of Storage Tanks, choose Search by Property, under Property, look for Facility-Site ID, enter Facility Id and

Search.

Facility ID: 8732314 District: SED County Code: 13

County Name: MIAMI-DADE Facility Status: CLOSED

Facility Type: C

Facility Type Description: Fuel user/Non-retail Discharge Combined With: Not Reported

Discharge Date: 5/21/1985

Discharge Cleanup Status: SRCR - SRCR COMPLETE

Discharge Cleanup Status Date: 9/24/2007 Cleanup Work Status: COMPLETED Cleanup Required: R - CLEANUP REQUIRED

Information Source: E - EDI Other Source: Not Reported Eligibility Indicator: E - ELIGIBLE Site Mgr: BECKWITH_JC Site Mgr End Date: 9/24/2007

Tank Office: PCLP13 - MIAMI-DADE COUNTY DEPT OF REGULATORY & ECON RESOUR

Rank: 7728 SCORE: 10

Score Effective Date: 9/15/2006

| DATABASE | STATUS | DISTANCE | ELEVATION | MAP ID |
|---------------------------------|--------|-------------|---------------------|--------|
| SWF-FL | Listed | 0.5 miles S | 8 ft | 548 |
| SITE NAME | | | MAPS | ID |
| FLORIDA DEPT. OF TRANSPORTATION | | | <u>1</u> , <u>3</u> | 95834 |
| ADDRESS | | | CITY | ZIP |
| 1773 NE 205TH STREET | | | MIAMI | 33179 |



URL:

DETAILS

Solid Waste Facilities URL Links

Test Site Inventory Report URL: https://fldeploc.dep.state.fl.us/www_wacs/Reports/SW_Testsite_Inventory_Options.asp?txtFacility=95834

Test Site Result URL: https://fideploc.dep.state.fl.us/www wacs/Reports/SW Facility Testsite Results Date.asp?txtFacility=95834

Comparison Report

https://fldeploc.dep.state.fl.us/www_wacs/Reports/SW_Facility_Testsite_Results_Analysis_Compliance_Main_2.asp?facilityid=95834 Facility Activities URL: https://fldeploc.dep.state.fl.us/www_wacs/Reports/SW_Facility_Activity.asp?wacsid=95834

GIS Map URL: http://ca.dep.state.fl.us/mapdirect/?focus=solidwaste&zoom=query&querytype=swacs&queryvalues=95834 Documents in OCULUS URL: https://fldeploc.dep.state.fl.us/WWW WACS/REPORTS/SW Facility Docs.asp?wacsid=95834 PA Permits URL: https://fldeploc.dep.state.fl.us/www_wacs/Reports/SW_Facility_PA_Permit_Inventory.asp?facilityid=95834

Search URL: http://depedms.dep.state.fl.us/Oculus/servlet/login

Search URL Instructions: Go to URL, Click on Public Log in, Search by Solid Waste and Enter ID for Facility.

Solid Waste Facilities Information

County: MIAMI-DADE

District: SED Facility ID: 95834 Section: Not Reported Township: Not Reported Range: Not Reported

Responsible Authority Name: Not Reported Responsible Authority Address: Not Reported Responsible Authority City: Not Reported Responsible Authority State: Not Reported Responsible Authority Zip: Not Reported Responsible Authority Phone Number:

Responsible Authority Email Address: MELISSA.FIDDES@DOT.STATE.FL.US

Site Supervisor Name: Not Reported

| DATABASE | STATUS | DISTANCE | ELEVATION | MAP ID |
|---------------------------------|--------|-------------|---------------------|----------|
| WTC-FL | Listed | 0.5 miles S | 8 ft | 548 |
| SITE NAME | | | MAPS | ID |
| FLORIDA DEPT. OF TRANSPORTATION | | | <u>1</u> , <u>3</u> | 00095834 |
| ADDRESS | | | CITY | ZIP |
| 1773 NE 205TH STREET | | | MIAMI | 33179 |



Facility Information

Oculus URL: http://depedms.dep.state.fl.us/Oculus/servlet/login?action=login

Oculus URL Instructions: Go to URL, choose catalog of Waste Cleanup, choose Search by Property, under Property, look for Facility-Site ID, Enter WACS

ID and Search.
Facility ID: 00095834
County: MIAMI-DADE
DBA: FLORIDA DOT - MIAMI
Issued Date: 3/30/2016

Type of Collector: GOVERNMENT Contact: MELISSA FIDDES

Phone: 3056407138

Issued Date: 3/9/2015

Type of Collector: GOVERNMENT Contact: MELISSA FIDDES Phone: 3056407138

Issued Date: 4/3/2014

Type of Collector: GOVERNMENT Contact: MELISSA FIDDES Phone: 3056407138

Waste Collection Information Facility ID: 00095834 GMS ID: Not Reported

District: SED

Report Date: 12/31/2014

More Details Link

| DATABASE | STATUS | DISTANCE | ELEVATION | MAP ID |
|---|--------|-------------|---------------------|---------|
| ENF-Tanks-FL | Listed | 0.5 miles N | 11 ft | 549 |
| SITE NAME | | | MAPS | ID |
| MEMORIAL REGIONAL-S BROWARD HOSPITAL DIST | | | <u>1</u> , <u>3</u> | 8625860 |
| ADDRESS | | | CITY | ZIP |
| 3501 JOHNSON ST | | | HOLLYWOOD | 33021 |



Facility ID: 8625860 County Name: Broward Activity Office: TKBWNR DEP Contractor Owned: N

Longitude: -80.18

Latitude: 26.0186111111111 Activity Name: Legacy

Activity Opened Date: 8/27/1999 Activity Closed Date: 9/1/1999 Evaluation Result: In Compliance Inspector Name: Halsey, Jeff Underground Storage Tank (UST): 2 Aboveground Storage Tank (AST): 0 Mineral Acid Tank (MAT): Not Reported Project Description: Annual Compliance

Activity Name: Legacy

Activity Opened Date: 11/2/2000 Activity Closed Date: 11/29/2000

Evaluation Result: Minor Out of Compliance

Inspector Name: Schwartz, Marilyn Underground Storage Tank (UST): 2 Aboveground Storage Tank (AST): 0 Mineral Acid Tank (MAT): Not Reported Project Description: Annual Compliance

Activity Name: Legacy More Details Link

| DATABASE | STATUS | DISTANCE | ELEVATION | MAP ID |
|---|-----------|---------------------|-----------|--------|
| Hist-ENF-Tanks-FL | Listed | 0.5 miles N | 11 ft | 549 |
| | SITE NAME | | | ID |
| Memorial Regional-S Broward Hospital Dist | | <u>1</u> , <u>3</u> | 8625860 | |
| ADDRESS | | | CITY | ZIP |
| 3501 JOHNSON ST | | HOLLYWOOD | 33021 | |



Project Num and Description Details: 212650 Compliance Assurance Hist-ENF-Tanks-FL ID: c615c7fb-830d-4a4a-85b7-211c255568d8 Activity Code Description Detail: TCI Tank Annual Compliance Inspection

Date Done Detail: 01-14-2004 Evaluation Detail: In-Compliance

Fac Name Detail: Memorial Regional-S Broward Hospital Dist

Hist-ENF-Tanks-FL ID: 65d3bca8-b0b9-4932-860a-b1e9467a18f2
Activity Code Description Detail: TCI Tank Annual Compliance Inspection

Date Done Detail: 07-22-2005 Evaluation Detail: In-Compliance

Fac Name Detail: Memorial Regional-S Broward Hospital Dist

Hist-ENF-Tanks-FL ID: 65d3bca8-b0b9-4932-860a-b1e9467a18f2 Activity Code Description Detail: TCI Tank Annual Compliance Inspection

Date Done Detail: 02-08-2005 Evaluation Detail: In-Compliance

Fac Name Detail: Memorial Regional-S Broward Hospital Dist

| DATABASE | STATUS | DISTANCE | ELEVATION | MAP ID |
|---------------------------------|--------|---------------------|-----------|------------|
| ENF-Tanks-FL | Listed | 0.51 miles N | 9 ft | 550 |
| SITE NAME | | | MAPS | ID |
| JOE DIMAGGIO CHILDRENS HOSPITAL | | <u>1</u> , <u>3</u> | 9812154 | |
| ADDRESS | | CITY | ZIP | |
| 1005 N 35TH AVE | | | HOLLYWOOD | 33021 |



Facility ID: 9812154
County Name: Broward
Activity Office: TKBWNR
DEP Contractor Owned: N
Longitude: Not Reported
Latitude: Not Reported
Activity Name: Letter

Activity Opened Date: 7/8/2011 Activity Closed Date: 7/8/2011 Evaluation Result: Satisfied

 $In spector\ Name:\ Koenig,\ Eduardo\ J.$

Underground Storage Tank (UST): Not Reported Aboveground Storage Tank (AST): Not Reported

Mineral Acid Tank (MAT): Not Reported Project Description: Non-Compliance

Activity Name: Phone Conversation Activity Opened Date: 11/1/2016 Activity Closed Date: 11/1/2016 Evaluation Result: Satisfied Inspector Name: Mangin, Tom

Underground Storage Tank (UST): Not Reported Aboveground Storage Tank (AST): Not Reported

Mineral Acid Tank (MAT): Not Reported Project Description: Annual Compliance

Activity Name: Record Document

| DATABASE | STATUS | DISTANCE | ELEVATION | MAP ID |
|------------------|---|--------------|-----------|---------|
| ENF-Tanks-FL | Listed | 0.52 miles W | 9 ft | 551 |
| | SITE NAME | | | ID |
| BROWARD SHERI | BROWARD SHERIFFS OFFICE FIRE RESCUE STA #27 | | | 8732763 |
| ADDRESS | | | CITY | ZIP |
| 2610 SW 40TH AVE | | WEST PARK | 33023 | |



Facility ID: 8732763 County Name: Broward Activity Office: TKSED DEP Contractor Owned: Y Longitude: -80.183888888888 Latitude: 25.9869444444444

Activity Name: Document Management Activity Opened Date: 3/1/2010 Activity Closed Date: 3/1/2010 Evaluation Result: Complete Inspector Name: Gomez, Alfred E.

Underground Storage Tank (UST): Not Reported Aboveground Storage Tank (AST): Not Reported

Mineral Acid Tank (MAT): Not Reported

Project Description: Incident

Activity Name: Document Management Activity Opened Date: 3/23/2010 Activity Closed Date: 3/23/2010 Evaluation Result: Complete Inspector Name: Gomez, Alfred E.

Underground Storage Tank (UST): Not Reported Aboveground Storage Tank (AST): Not Reported

Mineral Acid Tank (MAT): Not Reported

Project Description: Incident

Activity Name: Electronic Communication

| DATABASE | STATUS | DISTANCE | ELEVATION | MAP ID |
|-------------------|---|--------------|---------------------|---------|
| Hist-ENF-Tanks-FL | Listed | 0.52 miles W | 9 ft | 551 |
| | SITE NAME | | | ID |
| Broward She | Broward Sheriffs Office Fire Rescue Sta #27 | | <u>1</u> , <u>3</u> | 8732763 |
| ADDRESS | | CITY | ZIP | |
| 2610 SW 40TH AVE | | WEST PARK | 33023 | |



Project Num and Description Details: 239607 Compliance Assurance Hist-ENF-Tanks-FL ID: c14a9c15-f6e4-4635-abdd-9817151a59d4

Activity Code Description Detail: LTR Letter

Date Done Detail: 01-24-2006 Evaluation Detail: Not Reported

Fac Name Detail: Broward Sheriffs Office Fire Rescue Sta #27

Hist-ENF-Tanks-FL ID: c14a9c15-f6e4-4635-abdd-9817151a59d4

Activity Code Description Detail: CWOE Compliance W/O Formal Enforcement Action

Date Done Detail: 01-24-2006 Evaluation Detail: Not Reported

Fac Name Detail: Broward Sheriffs Office Fire Rescue Sta #27

Hist-ENF-Tanks-FL ID: c14a9c15-f6e4-4635-abdd-9817151a59d4 Activity Code Description Detail: TXI Tank Closure Inspection

Date Done Detail: 01-19-2006

Evaluation Detail: Minor Out-of-Compliance

Fac Name Detail: Broward Sheriffs Office Fire Rescue Sta #27

Hist-ENF-Tanks-FL ID: c14a9c15-f6e4-4635-abdd-9817151a59d4 Activity Code Description Detail: NCLI Non-Compliance Letter Issued

Date Done Detail: 01-19-2006 Evaluation Detail: Not Reported

Fac Name Detail: Broward Sheriffs Office Fire Rescue Sta #27

Hist-ENF-Tanks-FL ID: c615c7fb-830d-4a4a-85b7-211c255568d8
Activity Code Description Detail: TCI Tank Annual Compliance Inspection

| DATABASE | STATUS | DISTANCE | ELEVATION | MAP ID |
|------------------------|--------|---------------------|-----------|--------|
| ENF-Tanks-FL | Listed | 0.58 miles E | 9 ft | 552 |
| SITE NAME | | | MAPS | ID |
| FIRESTONE #1826-004340 | | <u>1</u> , <u>3</u> | 8733233 | |
| ADDRESS | | CITY | ZIP | |
| 106 N DIXIE HWY | | HOLLYWOOD | 33020 | |



Facility ID: 8733233
County Name: Broward
Activity Office: TKBWNR
DEP Contractor Owned: N
Longitude: -80.1583333333333
Latitude: 26.012777777778
Activity Name: Legacy

Activity Opened Date: 4/13/1999
Activity Closed Date: 5/4/1999
Evaluation Result: In Compliance
Inspector Name: Fields, Leslie
Underground Storage Tank (UST): 0
Aboveground Storage Tank (AST): 0
Mineral Acid Tank (MAT): Not Reported
Project Description: Annual Compliance

| DATABASE | STATUS | DISTANCE | ELEVATION | MAP ID |
|--|--------|---------------------|-----------|--------|
| ENF-Tanks-FL | Listed | 0.59 miles SW | 7 ft | 553 |
| SITE NAME | | | MAPS | ID |
| FL DEPT OF TRANSPORTATION-N DADE MAINT | | <u>1</u> , <u>3</u> | 8622161 | |
| ADDRESS | | CITY | ZIP | |
| 1773 NE 205TH TERRACE | | NORTH MIAMI BEACH | 33179 | |



Facility ID: 8622161 County Name: Miami-Dade Activity Office: TKDERM DEP Contractor Owned: N Longitude: -80.1688888888889

Latitude: 25.965

Activity Name: Electronic Communication Activity Opened Date: 5/26/2015 Activity Closed Date: 5/26/2015

Evaluation Result: Satisfied

Inspector Name: De Zayas, Alejandro G Underground Storage Tank (UST): Not Reported Aboveground Storage Tank (AST): Not Reported

Mineral Acid Tank (MAT): Not Reported Project Description: Annual Compliance

Activity Name: Emergency Preparedness Information

Activity Opened Date: 2/17/2015 Activity Closed Date: 2/17/2015 Evaluation Result: Satisfied

Inspector Name: De Zayas, Alejandro G Underground Storage Tank (UST): Not Reported Aboveground Storage Tank (AST): Not Reported

Mineral Acid Tank (MAT): Not Reported Project Description: Annual Compliance

Activity Name: Legacy
More Details Link

| DATABASE | STATUS | DISTANCE | ELEVATION | MAP ID |
|--|--------|---------------------|-------------------|--------|
| Hist-ENF-Tanks-FL | Listed | 0.59 miles SW | 7 ft | 553 |
| SITE NAME | | | MAPS | ID |
| FI Dept Of Transportation-N Dade Maint | | <u>1</u> , <u>3</u> | 8622161 | |
| ADDRESS | | | CITY | ZIP |
| 1773 NE 205TH TERRACE | | | NORTH MIAMI BEACH | 33179 |



Project Num and Description Details: 223519 Compliance Assurance Hist-ENF-Tanks-FL ID: 88c4e550-b5e3-4385-9f4c-a4f688803df4 Activity Code Description Detail: NCLI Non-Compliance Letter Issued

Date Done Detail: 04-16-2004 Evaluation Detail: Not Reported

Fac Name Detail: FI Dept Of Transportation-N Dade Maint

Hist-ENF-Tanks-FL ID: 88c4e550-b5e3-4385-9f4c-a4f688803df4

Activity Code Description Detail: CRLE Case Referred To Local Enforcement Authority

Date Done Detail: 04-16-2004 Evaluation Detail: Not Reported

Fac Name Detail: FI Dept Of Transportation-N Dade Maint

Hist-ENF-Tanks-FL ID: 88c4e550-b5e3-4385-9f4c-a4f688803df4
Activity Code Description Detail: TCI Tank Annual Compliance Inspection

Date Done Detail: 04-16-2004

Evaluation Detail: Significant Out-of-Compliance

Fac Name Detail: FI Dept Of Transportation-N Dade Maint

Hist-ENF-Tanks-FL ID: 88c4e550-b5e3-4385-9f4c-a4f688803df4

Activity Code Description Detail: RRBD Response Received By Department

Date Done Detail: 11-03-2004 Evaluation Detail: Not Reported

Fac Name Detail: FI Dept Of Transportation-N Dade Maint

Hist-ENF-Tanks-FL ID: 88c4e550-b5e3-4385-9f4c-a4f688803df4
Activity Code Description Detail: TCR Tank Compliance Re-Inspection

| DATABASE | STATUS | DISTANCE | ELEVATION | MAP ID |
|-----------------------------|-----------|-------------|---------------------|---------|
| ENF-Tanks-FL | Listed | 0.6 miles N | 11 ft | 554 |
| | SITE NAME | | | ID |
| MEMORIAL MEDICAL OFFICE CTR | | | <u>1</u> , <u>3</u> | 9701011 |
| ADDRESS | | CITY | ZIP | |
| 1150 N 35TH AVE | | | HOLLYWOOD | 33021 |



Facility ID: 9701011 County Name: Broward Activity Office: TKBWNR DEP Contractor Owned: N Longitude: Not Reported Latitude: Not Reported

Activity Name: Electronic Communication Activity Opened Date: 3/24/2015 Activity Closed Date: 3/24/2015 Evaluation Result: Satisfied Inspector Name: Mangin, Tom

Underground Storage Tank (UST): Not Reported Aboveground Storage Tank (AST): Not Reported

Mineral Acid Tank (MAT): Not Reported Project Description: Non-Compliance

Activity Name: Legacy Activity Opened Date: 4/7/2003 Activity Closed Date: 9/26/2005

Evaluation Result: Minor Out of Compliance

Inspector Name: Unknown, User Underground Storage Tank (UST): 0 Aboveground Storage Tank (AST): 1 Mineral Acid Tank (MAT): Not Reported Project Description: Annual Compliance

Activity Name: Legacy

More Details Link

| DATABASE | STATUS | DISTANCE | ELEVATION | MAP ID |
|------------------------|--------|--------------|---------------------|---------|
| ENF-Tanks-FL | Listed | 0.6 miles NE | 3 ft | 555 |
| SITE NAME | | | MAPS | ID |
| CUMBERLAND FARMS #1412 | | | <u>1</u> , <u>3</u> | 9803973 |
| ADDRESS | | CITY | ZIP | |
| 2526 SHERIDAN ST | | | HOLLYWOOD | 33020 |



Facility ID: 9803973 County Name: Broward Activity Office: TKBWNR DEP Contractor Owned: N Longitude: -80.159166666667 Latitude: 26.032777777778

Activity Name: Document Management Activity Opened Date: 11/9/2009 Activity Closed Date: 11/9/2009 Evaluation Result: Complete Inspector Name: Drice, Gabrielle K.

Underground Storage Tank (UST): Not Reported Aboveground Storage Tank (AST): Not Reported

Mineral Acid Tank (MAT): Not Reported

Project Description: Discharge

Activity Name: Document Management Activity Opened Date: 3/2/2010 Activity Closed Date: 3/2/2010 Evaluation Result: Complete Inspector Name: Gomez, Alfred E.

Underground Storage Tank (UST): Not Reported Aboveground Storage Tank (AST): Not Reported

Mineral Acid Tank (MAT): Not Reported

Project Description: Closure

Activity Name: Document Management

| DATABASE | STATUS | DISTANCE | ELEVATION | MAP ID |
|------------------------|-----------|---------------------|-----------|--------|
| Hist-ENF-Tanks-FL | Listed | 0.6 miles NE | 3 ft | 555 |
| | SITE NAME | | | ID |
| Cumberland Farms #1412 | | <u>1</u> , <u>3</u> | 9803973 | |
| ADDRESS | | CITY | ZIP | |
| 2526 SHERIDAN ST | | HOLLYWOOD | 33020 | |



Project Num and Description Details: 250127 Compliance Assurance Hist-ENF-Tanks-FL ID: c615c7fb-830d-4a4a-85b7-211c255568d8

Activity Code Description Detail: CWOE Compliance W/O Formal Enforcement Action

Date Done Detail: 02-25-2004 Evaluation Detail: Not Reported

Fac Name Detail: Cumberland Farms #1412

Hist-ENF-Tanks-FL ID: c615c7fb-830d-4a4a-85b7-211c255568d8

Activity Code Description Detail: LTR Letter

Date Done Detail: 02-25-2004 Evaluation Detail: Not Reported

Fac Name Detail: Cumberland Farms #1412

Hist-ENF-Tanks-FL ID: c615c7fb-830d-4a4a-85b7-211c255568d8
Activity Code Description Detail: TCI Tank Annual Compliance Inspection

Date Done Detail: 01-30-2004

Evaluation Detail: Minor Out-of-Compliance Fac Name Detail: Cumberland Farms #1412

Hist-ENF-Tanks-FL ID: c615c7fb-830d-4a4a-85b7-211c255568d8 Activity Code Description Detail: NCLI Non-Compliance Letter Issued

Date Done Detail: 01-30-2004 Evaluation Detail: Not Reported

Fac Name Detail: Cumberland Farms #1412

Hist-ENF-Tanks-FL ID: 0d15d7e6-8418-4edc-aa05-9cbc575746c2 Activity Code Description Detail: TCI Tank Annual Compliance Inspection

| DATABASE | STATUS | DISTANCE | ELEVATION | MAP ID |
|---|-----------|---------------------|-----------|--------|
| ENF-Tanks-FL | Listed | 0.62 miles NW | 6 ft | 556 |
| | SITE NAME | | | ID |
| FIVE STAR PREMIER RESIDENCES OF HOLLYWOOD | | <u>1</u> , <u>3</u> | 9810984 | |
| ADDRESS | | CITY | ZIP | |
| 2480 NORTH PARK RD | | HOLLYWOOD | 33021 | |



Facility ID: 9810984
County Name: Broward
Activity Office: TKBWNR
DEP Contractor Owned: N
Longitude: Not Reported
Latitude: Not Reported
Activity Name: Site Inspection
Activity Opened Date: 9/16/2009
Activity Closed Date: 9/16/2009
Evaluation Result: In Compliance
Inspector Name: Koenig, Eduardo J.
Underground Storage Tank (UST): 0
Aboveground Storage Tank (AST): 1
Mineral Acid Tank (MAT): 0

Project Description: Annual Compliance

Activity Name: Site Inspection
Activity Opened Date: 8/17/2010
Activity Closed Date: 8/17/2010
Evaluation Result: In Compliance
Inspector Name: Koenig, Eduardo J.
Underground Storage Tank (UST): 0
Aboveground Storage Tank (AST): 1
Mineral Acid Tank (MAT): 0

Project Description: Annual Compliance

Activity Name: Site Inspection More Details Link

| DATABASE | STATUS | DISTANCE | ELEVATION | MAP ID |
|------------------|--------|---------------|---------------------|---------|
| ENF-Tanks-FL | Listed | 0.63 miles NE | 5 ft | 557 |
| SITE NAME | | | MAPS | ID |
| BP-SHERIDAN #605 | | | <u>1</u> , <u>3</u> | 9807841 |
| ADDRESS | | CITY | ZIP | |
| 2547 SHERIDAN ST | | HOLLYWOOD | 33020 | |



Facility ID: 9807841 County Name: Broward Activity Office: TKBWNR DEP Contractor Owned: N Longitude: Not Reported Latitude: Not Reported

Activity Name: Document Management Activity Opened Date: 7/19/2010 Activity Closed Date: 7/20/2010 Evaluation Result: Complete Inspector Name: Gomez, Alfred E.

Underground Storage Tank (UST): Not Reported Aboveground Storage Tank (AST): Not Reported

Mineral Acid Tank (MAT): Not Reported

Project Description: Incident

Activity Name: Document Management Activity Opened Date: 3/7/2016 Activity Closed Date: 3/7/2016 Evaluation Result: Complete Inspector Name: Wicke, Charles J.

Underground Storage Tank (UST): Not Reported Aboveground Storage Tank (AST): Not Reported

Mineral Acid Tank (MAT): Not Reported Project Description: Annual Compliance

Activity Name: Emergency Preparedness Information

| DATABASE | STATUS | DISTANCE | ELEVATION | MAP ID |
|-------------------|--------|---------------------|-----------|--------|
| Hist-ENF-Tanks-FL | Listed | 0.63 miles NE | 5 ft | 557 |
| SITE NAME | | | MAPS | ID |
| Bp-Sheridan #605 | | <u>1</u> , <u>3</u> | 9807841 | |
| ADDRESS | | CITY | ZIP | |
| 2547 SHERIDAN ST | | HOLLYWOOD | 33020 | |



Project Num and Description Details: 297238 Compliance Assurance Hist-ENF-Tanks-FL ID: c14a9c15-f6e4-4635-abdd-9817151a59d4 Activity Code Description Detail: TIN Tank Installation - Final Inspection

Date Done Detail: 04-04-2006 Evaluation Detail: In-Compliance Fac Name Detail: Bp-Sheridan #605

| DATABASE | STATUS | DISTANCE | ELEVATION | MAP ID |
|-----------------------|--------|---------------------|-----------|--------|
| ENF-Tanks-FL | Listed | 0.64 miles SW | 10 ft | 558 |
| SITE NAME | | | MAPS | ID |
| 7 ELEVEN STORE #34367 | | <u>1</u> , <u>3</u> | 8505000 | |
| ADDRESS | | CITY | ZIP | |
| 1550 IVES DAIRY RD | | NORTH MIAMI BEACH | 33162 | |



Facility ID: 8505000
County Name: Miami-Dade
Activity Office: TKDERM
DEP Contractor Owned: N
Longitude: -80.170555555556
Latitude: 25.9641666666667
Activity Name: Discharge Reporting
Activity Opened Date: 3/17/2009
Activity Closed Date: 3/19/2013
Evaluation Result: Satisfied
Inspector Name: Kong, Tricia

Underground Storage Tank (UST): Not Reported Aboveground Storage Tank (AST): Not Reported

Mineral Acid Tank (MAT): Not Reported

Project Description: Discharge

Activity Name: Document Management Activity Opened Date: 3/17/2009 Activity Closed Date: 2/5/2010 Evaluation Result: Complete Inspector Name: Kong, Tricia

Underground Storage Tank (UST): Not Reported Aboveground Storage Tank (AST): Not Reported

Mineral Acid Tank (MAT): Not Reported

Project Description: Discharge

Activity Name: Document Management

| DATABASE | STATUS | DISTANCE | ELEVATION | MAP ID |
|-----------------------|-----------|---------------------|-----------|--------|
| Hist-ENF-Tanks-FL | Listed | 0.64 miles SW | 10 ft | 558 |
| | SITE NAME | | | ID |
| 7 Eleven Store #34367 | | <u>1</u> , <u>3</u> | 8505000 | |
| ADDRESS | | CITY | ZIP | |
| 1550 IVES DAIRY RD | | NORTH MIAMI BEACH | 33162 | |



Project Num and Description Details: 210092 Compliance Assurance Hist-ENF-Tanks-FL ID: 8419e50c-20fb-4053-8dc9-aef9023adea1 Activity Code Description Detail: TCR Tank Compliance Re-Inspection

Date Done Detail: 04-17-2006

Evaluation Detail: Minor Out-of-Compliance Fac Name Detail: 7 Eleven Store #34367

Hist-ENF-Tanks-FL ID: 8419e50c-20fb-4053-8dc9-aef9023adea1 Activity Code Description Detail: TDI Tank Discharge Investigation

Date Done Detail: 03-15-2006 Evaluation Detail: Not Reported

Fac Name Detail: 7 Eleven Store #34367

Hist-ENF-Tanks-FL ID: 8419e50c-20fb-4053-8dc9-aef9023adea1
Activity Code Description Detail: TCI Tank Annual Compliance Inspection

Date Done Detail: 03-27-2006

Evaluation Detail: Minor Out-of-Compliance Fac Name Detail: 7 Eleven Store #34367

Hist-ENF-Tanks-FL ID: 8419e50c-20fb-4053-8dc9-aef9023adea1 Activity Code Description Detail: NCLI Non-Compliance Letter Issued

Date Done Detail: 03-27-2006 Evaluation Detail: Not Reported

Fac Name Detail: 7 Eleven Store #34367

Hist-ENF-Tanks-FL ID: d283a444-f337-4acd-a74b-61873dfede8a Activity Code Description Detail: TCR Tank Compliance Re-Inspection

| DATABASE | STATUS | DISTANCE | ELEVATION | MAP ID |
|-----------------|------------------------------|--------------|---------------------|---------|
| ENF-Tanks-FL | Listed | 0.65 miles N | 10 ft | 559 |
| | SITE NAME | | | ID |
| HOLLYWO | HOLLYWOOD HILLS NURSING HOME | | <u>1</u> , <u>3</u> | 9700600 |
| ADDRESS | | CITY | ZIP | |
| 1200 N 35TH AVE | | HOLLYWOOD | 33020 | |



Facility ID: 9700600 County Name: Broward Activity Office: TKBWNR DEP Contractor Owned: N Longitude: -80.1513888888889

Latitude: 25.9975 Activity Name: Legacy

Activity Opened Date: 2/15/1999
Activity Closed Date: 9/26/2005
Evaluation Result: In Compliance
Inspector Name: Unknown, User
Underground Storage Tank (UST): 1
Aboveground Storage Tank (AST): 0
Mineral Acid Tank (MAT): Not Reported
Project Description: Annual Compliance

Activity Name: Legacy

Activity Opened Date: 2/18/1999
Activity Closed Date: 9/26/2005
Evaluation Result: In Compliance
Inspector Name: Unknown, User
Underground Storage Tank (UST): 1
Aboveground Storage Tank (AST): 1
Mineral Acid Tank (MAT): Not Reported
Project Description: Annual Compliance

Activity Name: Legacy

More Details Link

| DATABASE | STATUS | DISTANCE | ELEVATION | MAP ID |
|------------------------|---------------------------------------|--------------|-----------|-----------|
| Brownfield-FL | Listed | 0.66 miles W | N/A | A3 |
| SITE NAME | | | MAPS | ID |
| Hollywood | Hollywood Incinerator Ash Dump (HIAD) | | <u>6</u> | 237 |
| ADDRESS | | CITY | ZIP | |
| Not Reported by Agency | | HOLLYWOOD | | |



Username: MCCLAIN_B Date Stamp: 8/15/2011

Source: The City Commission of the City of Hollywood

Method: SHP

Area ID: BF061102000

Area Name: Hollywood Incinerator Ash Dump (HIAD)

County: BROWARD District: Southeast

Acreage: 30.7220663256999 RESOLUTION: R-2011-199 RESOLUTI_1: 7/13/2011 LATITUDE: 25.9989 LONGITUDE: -80.1787

| DATABASE | STATUS | DISTANCE | ELEVATION | MAP ID |
|-------------------|--------|---------------------|-----------|--------|
| ENF-Tanks-FL | Listed | 0.66 miles SE | 7 ft | 560 |
| SITE NAME | | | MAPS | ID |
| GARIC AUTOBODY CO | | <u>1</u> , <u>3</u> | 9808107 | |
| ADDRESS | | CITY | ZIP | |
| 513 N DIXIE HWY | | HALLANDALE | 33009 | |



Facility ID: 9808107
County Name: Broward
Activity Office: TKBWNR
DEP Contractor Owned: N
Longitude: Not Reported
Latitude: Not Reported

Activity Name: Issue Document Activity Opened Date: 9/15/2006 Activity Closed Date: 9/15/2006 Evaluation Result: Satisfied Inspector Name: Gomez, Alfred E.

Underground Storage Tank (UST): Not Reported Aboveground Storage Tank (AST): Not Reported

Mineral Acid Tank (MAT): Not Reported

Project Description: Discharge

Activity Name: Record Document Activity Opened Date: 9/15/2006 Activity Closed Date: 9/15/2006 Evaluation Result: Satisfied Inspector Name: Gomez, Alfred E.

Underground Storage Tank (UST): Not Reported Aboveground Storage Tank (AST): Not Reported

Mineral Acid Tank (MAT): Not Reported

Project Description: Discharge

| DATABASE | STATUS | DISTANCE | ELEVATION | MAP ID | |
|-------------------|-------------------|---------------|-------------|---------|--|
| Hist-ENF-Tanks-FL | Listed | 0.66 miles SE | 7 ft | 560 | |
| | SITE NAME | | | ID | |
| | Garic Autobody Co | | <u>1, 3</u> | 9808107 | |
| | ADDRESS | | CITY | ZIP | |
| 513 N DIXIE HWY | | HALLANDALE | 33009 | | |
| DETAILS | | | | | |

Project Num and Description Details: 298244 Compliance Assurance Hist-ENF-Tanks-FL ID: c14a9c15-f6e4-4635-abdd-9817151a59d4 Activity Code Description Detail: TXI Tank Closure Inspection

Date Done Detail: 05-10-2006 Evaluation Detail: In-Compliance Fac Name Detail: Garic Autobody Co



| STATUS | DISTANCE | ELEVATION | MAP ID |
|---------------------|----------------------------------|--|---|
| Listed | 0.7 miles W | 9 ft | 561 |
| SITE NAME | | | ID |
| HOLLYWOOD SHELL | | <u>1</u> , <u>3</u> | 8502132 |
| ADDRESS | | CITY | ZIP |
| 4550 HOLLYWOOD BLVD | | HOLLYWOOD | 33021 |
| | SITE NAME OLLYWOOD SHELL ADDRESS | Listed 0.7 miles W SITE NAME OLLYWOOD SHELL ADDRESS | Listed 0.7 miles W 9 ft SITE NAME MAPS OLLYWOOD SHELL 1, 3 ADDRESS CITY |

Facility ID: 8502132 County Name: Broward Activity Office: TKBWNR DEP Contractor Owned: N Longitude: -80.190277777778 Latitude: 26.010555555556

Activity Name: Electronic Communication Activity Opened Date: 12/30/2014 Activity Closed Date: Not Reported Evaluation Result: Not Reported Inspector Name: Gomez, Alfred E.

Underground Storage Tank (UST): Not Reported Aboveground Storage Tank (AST): Not Reported

Mineral Acid Tank (MAT): Not Reported Project Description: Non-Compliance

Activity Name: Electronic Communication Activity Opened Date: 12/30/2014 Activity Closed Date: Not Reported Evaluation Result: Not Reported Inspector Name: Gomez, Alfred E.

Underground Storage Tank (UST): Not Reported Aboveground Storage Tank (AST): Not Reported

Mineral Acid Tank (MAT): Not Reported Project Description: Non-Compliance

Activity Name: Emergency Preparedness Information



| STATUS | DISTANCE | ELEVATION | MAP ID |
|---------------------|-----------------------------------|---|--|
| Listed | 0.7 miles W | 9 ft | 561 |
| SITE NAME | | | ID |
| Hollywood Shell | | <u>1</u> , <u>3</u> | 8502132 |
| ADDRESS | | CITY | ZIP |
| 4550 HOLLYWOOD BLVD | | HOLLYWOOD | 33021 |
| | SITE NAME Hollywood Shell ADDRESS | Listed 0.7 miles W SITE NAME Hollywood Shell ADDRESS | Listed 0.7 miles W 9 ft SITE NAME MAPS Hollywood Shell 1, 3 ADDRESS CITY |

Project Num and Description Details: 209827 Compliance Assurance Hist-ENF-Tanks-FL ID: c14a9c15-f6e4-4635-abdd-9817151a59d4 Activity Code Description Detail: TCI Tank Annual Compliance Inspection

Date Done Detail: 01-04-2006 Evaluation Detail: In-Compliance Fac Name Detail: Hollywood Shell

Hist-ENF-Tanks-FL ID: c615c7fb-830d-4a4a-85b7-211c255568d8
Activity Code Description Detail: TCI Tank Annual Compliance Inspection

Date Done Detail: 12-07-2004

Evaluation Detail: Minor Out-of-Compliance

Fac Name Detail: Hollywood Shell

Hist-ENF-Tanks-FL ID: c615c7fb-830d-4a4a-85b7-211c255568d8 Activity Code Description Detail: NCLI Non-Compliance Letter Issued

Date Done Detail: 12-07-2004 Evaluation Detail: Not Reported Fac Name Detail: Hollywood Shell

Hist-ENF-Tanks-FL ID: 0d15d7e6-8418-4edc-aa05-9cbc575746c2 Activity Code Description Detail: TCI Tank Annual Compliance Inspection

Date Done Detail: 02-19-2003 Evaluation Detail: In-Compliance Fac Name Detail: Hollywood Shell

Hist-ENF-Tanks-FL ID: 0d15d7e6-8418-4edc-aa05-9cbc575746c2 Activity Code Description Detail: TCI Tank Annual Compliance Inspection



| DATABASE | STATUS | DISTANCE | ELEVATION | MAP ID |
|--------------------|-----------|---------------------|------------|--------|
| ENF-Tanks-FL | Listed | 0.71 miles E | 8 ft | 562 |
| | SITE NAME | | | ID |
| BP HALLENDALE #588 | | <u>1</u> , <u>3</u> | 8502749 | |
| ADDRESS | | CITY | ZIP | |
| 200 E PEMBROKE RD | | | HALLANDALE | 33009 |
| DETAILS | | | | |

Facility ID: 8502749 County Name: Broward Activity Office: TKBWNR DEP Contractor Owned: N Longitude: -80.145

Latitude: 25.9963888888889

Activity Name: Document Management Activity Opened Date: 10/7/2014 Activity Closed Date: 10/7/2014 Evaluation Result: Complete Inspector Name: Mangin, Tom

Underground Storage Tank (UST): Not Reported Aboveground Storage Tank (AST): Not Reported

Mineral Acid Tank (MAT): Not Reported Project Description: Annual Compliance

Activity Name: Document Management Activity Opened Date: 10/7/2014 Activity Closed Date: 10/7/2014 Evaluation Result: Complete Inspector Name: Mangin, Tom

Underground Storage Tank (UST): Not Reported Aboveground Storage Tank (AST): Not Reported

Mineral Acid Tank (MAT): Not Reported Project Description: Annual Compliance

Activity Name: Document Management



| DATABASE | STATUS | DISTANCE | ELEVATION | MAP ID | |
|-------------------|--------------------|--------------|------------|---------|--|
| Hist-ENF-Tanks-FL | Listed | 0.71 miles E | 8 ft | 562 | |
| SITE NAME | | | MAPS | ID | |
| | Bp Hallendale #588 | | | 8502749 | |
| ADDRESS | | | CITY | ZIP | |
| 200 E PEMBROKE RD | | | HALLANDALE | 33009 | |
| | | | | | |

Project Num and Description Details: 227706 Compliance Assurance Hist-ENF-Tanks-FL ID: c615c7fb-830d-4a4a-85b7-211c255568d8

Activity Code Description Detail: CWOE Compliance W/O Formal Enforcement Action

Date Done Detail: 07-16-2004 Evaluation Detail: Not Reported Fac Name Detail: Bp Hallendale #588

Hist-ENF-Tanks-FL ID: c615c7fb-830d-4a4a-85b7-211c255568d8
Activity Code Description Detail: TCI Tank Annual Compliance Inspection

Date Done Detail: 07-08-2004

Evaluation Detail: Minor Out-of-Compliance Fac Name Detail: Bp Hallendale #588

Hist-ENF-Tanks-FL ID: c615c7fb-830d-4a4a-85b7-211c255568d8 Activity Code Description Detail: NCLI Non-Compliance Letter Issued

Date Done Detail: 07-08-2004 Evaluation Detail: Not Reported Fac Name Detail: Bp Hallendale #588

Hist-ENF-Tanks-FL ID: c615c7fb-830d-4a4a-85b7-211c255568d8 Activity Code Description Detail: TCR Tank Compliance Re-Inspection

Date Done Detail: 07-16-2004 Evaluation Detail: In-Compliance Fac Name Detail: Bp Hallendale #588

Hist-ENF-Tanks-FL ID: 65d3bca8-b0b9-4932-860a-b1e9467a18f2 Activity Code Description Detail: TCI Tank Annual Compliance Inspection



| DATABASE | STATUS | DISTANCE | ELEVATION | MAP ID |
|-------------------|-----------------------------|--------------|-----------|---------|
| ENF-Tanks-FL | Listed | 0.71 miles N | 8 ft | 563 |
| SITE NAME | | | MAPS | ID |
| AMERICA | AMERICAN WHIRLPOOL PRODUCTS | | | 9201066 |
| ADDRESS | | | CITY | ZIP |
| 3050 N 29TH COURT | | | HOLLYWOOD | |
| DETAILS | | | | |

Facility ID: 9201066
County Name: Broward
Activity Office: TKBWNR
DEP Contractor Owned: N
Longitude: -80.1527777777778
Latitude: 26.027777777778
Activity Name: Site Inspection
Activity Opened Date: 8/18/2006
Activity Closed Date: 8/30/2006
Evaluation Result: In Compliance
Inspector Name: Mardis, Faye H.
Underground Storage Tank (UST): 0
Aboveground Storage Tank (AST): 1
Mineral Acid Tank (MAT): 0

Mineral Acid Tank (MAT): 0 Project Description: Closure

| DATABASE | STATUS | DISTANCE | ELEVATION | MAP ID |
|-------------------------|--------|---------------|---------------------|---------|
| Hist-ENF-Tanks-FL | Listed | 0.73 miles NE | 10 ft | 564 |
| SITE NAME | | | MAPS | ID |
| Master Craft Automotive | | | <u>1</u> , <u>3</u> | 9806980 |
| ADDRESS | | | CITY | ZIP |
| 800 N DIXIE HWY | | | HOLLYWOOD | 33020 |



Project Num and Description Details: 284688 Compliance Assurance Hist-ENF-Tanks-FL ID: 65d3bca8-b0b9-4932-860a-b1e9467a18f2 Activity Code Description Detail: TXI Tank Closure Inspection

Date Done Detail: 01-11-2005 Evaluation Detail: In-Compliance

Fac Name Detail: Master Craft Automotive

Hist-ENF-Tanks-FL ID: 65d3bca8-b0b9-4932-860a-b1e9467a18f2

Activity Code Description Detail: DCCR Discharge Confirmed - 770 Cu Required

Date Done Detail: 01-11-2005 Evaluation Detail: Not Reported

Fac Name Detail: Master Craft Automotive

Hist-ENF-Tanks-FL ID: 65d3bca8-b0b9-4932-860a-b1e9467a18f2
Activity Code Description Detail: DRFR Discharge Report Form Received

Date Done Detail: 01-14-2005 Evaluation Detail: Not Reported

Fac Name Detail: Master Craft Automotive

Hist-ENF-Tanks-FL ID: 65d3bca8-b0b9-4932-860a-b1e9467a18f2 Activity Code Description Detail: TDI Tank Discharge Investigation

Date Done Detail: 01-11-2005 Evaluation Detail: In-Compliance

Fac Name Detail: Master Craft Automotive

| DATABASE | STATUS | DISTANCE | ELEVATION | MAP ID |
|------------------------------|------------------|--------------|----------------|---------|
| ENF-Tanks-FL | Listed | 0.73 miles W | 8 ft | 565 |
| SITE NAME | | | MAPS | ID |
| L | LOCAL 10-WPLG TV | | | 9810993 |
| ADDRESS | | | CITY | ZIP |
| 3401 W HALLANDALE BEACH BLVD | | | PEMBROKE PINES | 33023 |



Facility ID: 9810993
County Name: Broward
Activity Office: TKBWNR
DEP Contractor Owned: N
Longitude: Not Reported
Latitude: Not Reported
Activity Name: Letter

Activity Opened Date: 10/13/2009 Activity Closed Date: 10/13/2009 Evaluation Result: Satisfied Inspector Name: Mangin, Tom

Underground Storage Tank (UST): Not Reported Aboveground Storage Tank (AST): Not Reported

Mineral Acid Tank (MAT): Not Reported Project Description: Non-Compliance

Activity Name: Record Document Activity Opened Date: 3/4/2009 Activity Closed Date: 3/4/2009 Evaluation Result: Satisfied Inspector Name: Mangin, Tom

Underground Storage Tank (UST): Not Reported Aboveground Storage Tank (AST): Not Reported

Mineral Acid Tank (MAT): Not Reported Project Description: Non-Compliance

Activity Name: Record Document

| DATABASE | STATUS | DISTANCE | ELEVATION | MAP ID |
|-----------------------------------|--------|---------------|---------------------|---------|
| ENF-Tanks-FL | Listed | 0.75 miles SW | 8 ft | 566 |
| SITE NAME | | | MAPS | ID |
| HILLCREST HEALTH CARE & REHAB CTR | | | <u>1</u> , <u>3</u> | 9806529 |
| ADDRESS | | | CITY | ZIP |
| 4200 WASHINGTON ST | | | HOLLYWOOD | 33021 |



Facility ID: 9806529
County Name: Broward
Activity Office: TKBWNR
DEP Contractor Owned: N
Longitude: Not Reported
Latitude: Not Reported
Activity Name: Legacy

Activity Opened Date: 3/22/2006 Activity Closed Date: 4/5/2006 Evaluation Result: In Compliance Inspector Name: Drice, Gabrielle K. Underground Storage Tank (UST): 0 Aboveground Storage Tank (AST): 1 Mineral Acid Tank (MAT): Not Reported Project Description: Annual Compliance

Activity Name: Letter

Activity Opened Date: 10/18/2011 Activity Closed Date: 10/18/2011 Evaluation Result: Satisfied Inspector Name: Koenig, Eduardo J.

Underground Storage Tank (UST): Not Reported

Aboveground Storage Tank (AST): Not Reported

Mineral Acid Tank (MAT): Not Reported Project Description: Non-Compliance

Activity Name: Letter

More Details Link

| DATABASE | STATUS | DISTANCE | ELEVATION | MAP ID |
|-----------------------|--------|--------------|---------------------|---------|
| ENF-Tanks-FL | Listed | 0.77 miles N | 7 ft | 567 |
| SITE NAME | | | MAPS | ID |
| UNITED PARCEL SERVICE | | | <u>1</u> , <u>3</u> | 8625855 |
| ADDRESS | | | CITY | ZIP |
| 3101 N 29TH AVE | | | HOLLYWOOD | 33020 |



Facility ID: 8625855 County Name: Broward Activity Office: TKBWNR DEP Contractor Owned: N Longitude: -80.165277777778

Latitude: 26.0375 Activity Name: Legacy

Activity Opened Date: 9/20/1999
Activity Closed Date: 9/30/1999
Evaluation Result: In Compliance
Inspector Name: Unknown, User
Underground Storage Tank (UST): 1
Aboveground Storage Tank (AST): 0
Mineral Acid Tank (MAT): Not Reported
Project Description: Annual Compliance

Activity Name: Legacy

Activity Opened Date: 11/7/2000
Activity Closed Date: 11/14/2000
Evaluation Result: In Compliance
Inspector Name: Schwartz, Marilyn
Underground Storage Tank (UST): 1
Aboveground Storage Tank (AST): 0
Mineral Acid Tank (MAT): Not Reported
Project Description: Annual Compliance

Activity Name: Legacy

More Details Link

| DATABASE | STATUS | DISTANCE | ELEVATION | MAP ID |
|-----------------------|--------|--------------|---------------------|---------|
| Hist-ENF-Tanks-FL | Listed | 0.77 miles N | 7 ft | 567 |
| SITE NAME | | | MAPS | ID |
| United Parcel Service | | | <u>1</u> , <u>3</u> | 8625855 |
| ADDRESS | | | CITY | ZIP |
| 3101 N 29TH AVE | | | HOLLYWOOD | 33020 |



Project Num and Description Details: 230451 Compliance Assurance Hist-ENF-Tanks-FL ID: c14a9c15-f6e4-4635-abdd-9817151a59d4 Activity Code Description Detail: TCI Tank Annual Compliance Inspection

Date Done Detail: 02-02-2006 Evaluation Detail: In-Compliance Fac Name Detail: United Parcel Service

Hist-ENF-Tanks-FL ID: c615c7fb-830d-4a4a-85b7-211c255568d8 Activity Code Description Detail: TCI Tank Annual Compliance Inspection

Date Done Detail: 12-06-2004 Evaluation Detail: In-Compliance Fac Name Detail: United Parcel Service

Hist-ENF-Tanks-FL ID: c615c7fb-830d-4a4a-85b7-211c255568d8

Activity Code Description Detail: CWOE Compliance W/O Formal Enforcement Action

Date Done Detail: 01-14-2004
Evaluation Detail: Not Reported
Fac Name Detail: United Parcel Service

Hist-ENF-Tanks-FL ID: c615c7fb-830d-4a4a-85b7-211c255568d8 Activity Code Description Detail: TCR Tank Compliance Re-Inspection

Date Done Detail: 01-14-2004 Evaluation Detail: In-Compliance Fac Name Detail: United Parcel Service

Hist-ENF-Tanks-FL ID: 0d15d7e6-8418-4edc-aa05-9cbc575746c2 Activity Code Description Detail: NCLI Non-Compliance Letter Issued

| DATABASE | STATUS | DISTANCE | ELEVATION | MAP ID |
|------------------|--------|---------------|---------------------|---------|
| ENF-Tanks-FL | Listed | 0.78 miles SW | 8 ft | 568 |
| SITE NAME | | | MAPS | ID |
| ROOFS BY CHERRY | | | <u>1</u> , <u>3</u> | 9806982 |
| ADDRESS | | | CITY | ZIP |
| 3901 SW 40TH AVE | | | HOLLYWOOD | 33023 |



Facility ID: 9806982
County Name: Broward
Activity Office: TKBWNR
DEP Contractor Owned: N
Longitude: Not Reported
Latitude: Not Reported
Activity Name: Legacy

Activity Opened Date: 11/12/2004 Activity Closed Date: 9/26/2005

Evaluation Result: Major Out of Compliance

Inspector Name: Unknown, User Underground Storage Tank (UST): 1 Aboveground Storage Tank (AST): 0 Mineral Acid Tank (MAT): Not Reported Project Description: Annual Compliance

Activity Name: Legacy

Activity Opened Date: 12/15/2004 Activity Closed Date: 10/12/2005 Evaluation Result: Not Reported Inspector Name: Younes, Ali H.

Underground Storage Tank (UST): Not Reported Aboveground Storage Tank (AST): Not Reported

Mineral Acid Tank (MAT): Not Reported Project Description: Annual Compliance

Activity Name: Legacy

More Details Link

| DATABASE | STATUS | DISTANCE | ELEVATION | MAP ID |
|-------------------|--------|---------------|---------------------|---------|
| Hist-ENF-Tanks-FL | Listed | 0.78 miles SW | 8 ft | 568 |
| SITE NAME | | | MAPS | ID |
| Roofs By Cherry | | | <u>1</u> , <u>3</u> | 9806982 |
| ADDRESS | | | CITY | ZIP |
| 3901 SW 40TH AVE | | | HOLLYWOOD | 33023 |



Project Num and Description Details: 283967 Compliance Assurance Hist-ENF-Tanks-FL ID: c615c7fb-830d-4a4a-85b7-211c255568d8

Activity Code Description Detail: TXP Tank Closure - Post Notification Inspection

Date Done Detail: 12-15-2004

Evaluation Detail: Minor Out-of-Compliance

Fac Name Detail: Roofs By Cherry

Hist-ENF-Tanks-FL ID: c615c7fb-830d-4a4a-85b7-211c255568d8

Activity Code Description Detail: FC Facility Closed

Date Done Detail: 12-15-2004 Evaluation Detail: Not Reported Fac Name Detail: Roofs By Cherry

Hist-ENF-Tanks-FL ID: c615c7fb-830d-4a4a-85b7-211c255568d8 Activity Code Description Detail: TCI Tank Annual Compliance Inspection

Date Done Detail: 11-12-2004

Evaluation Detail: Significant Out-of-Compliance

Fac Name Detail: Roofs By Cherry

Hist-ENF-Tanks-FL ID: 65d3bca8-b0b9-4932-860a-b1e9467a18f2

Activity Code Description Detail: FR File Review

Date Done Detail: 10-07-2005 Evaluation Detail: Not Reported Fac Name Detail: Roofs By Cherry

Hist-ENF-Tanks-FL ID: 65d3bca8-b0b9-4932-860a-b1e9467a18f2
Activity Code Description Detail: NCLI Non-Compliance Letter Issued

| DATABASE | STATUS | DISTANCE | ELEVATION | MAP ID |
|----------------------------|--------|---------------|---------------------|---------|
| ENF-Tanks-FL | Listed | 0.79 miles NW | 5 ft | 569 |
| SITE NAME | | | MAPS | ID |
| 7-ELEVEN FOOD STORE #34836 | | | <u>1</u> , <u>3</u> | 8501904 |
| ADDRESS | | | CITY | ZIP |
| 3451 SHERIDAN ST | | | HOLLYWOOD | 33021 |



Facility ID: 8501904 County Name: Broward Activity Office: TKBWNR DEP Contractor Owned: N Longitude: -80.1763888888889 Latitude: 26.033333333333333

Activity Name: Document Management Activity Opened Date: 9/2/2014 Activity Closed Date: 9/2/2014 Evaluation Result: Complete Inspector Name: Mangin, Tom

Underground Storage Tank (UST): Not Reported Aboveground Storage Tank (AST): Not Reported

Mineral Acid Tank (MAT): Not Reported Project Description: Annual Compliance

Activity Name: Document Management

Activity Opened Date: 9/2/2014 Activity Closed Date: 9/2/2014 Evaluation Result: Complete Inspector Name: Mangin, Tom

Underground Storage Tank (UST): Not Reported Aboveground Storage Tank (AST): Not Reported

Mineral Acid Tank (MAT): Not Reported Project Description: Annual Compliance

Activity Name: Document Management

| DATABASE | STATUS | DISTANCE | ELEVATION | MAP ID |
|----------------------------|--------|---------------|---------------------|---------|
| Hist-ENF-Tanks-FL | Listed | 0.79 miles NW | 5 ft | 569 |
| SITE NAME | | | MAPS | ID |
| 7-Eleven Food Store #34836 | | | <u>1</u> , <u>3</u> | 8501904 |
| ADDRESS | | | CITY | ZIP |
| 3451 SHERIDAN ST | | | HOLLYWOOD | 33021 |



Project Num and Description Details: 231385 Compliance Assurance Hist-ENF-Tanks-FL ID: c615c7fb-830d-4a4a-85b7-211c255568d8 Activity Code Description Detail: TCI Tank Annual Compliance Inspection

Date Done Detail: 10-07-2004 Evaluation Detail: In-Compliance

Fac Name Detail: 7-Eleven Food Store #34836

Hist-ENF-Tanks-FL ID: 0d15d7e6-8418-4edc-aa05-9cbc575746c2 Activity Code Description Detail: TCI Tank Annual Compliance Inspection

Date Done Detail: 08-22-2003 Evaluation Detail: In-Compliance

Fac Name Detail: 7-Eleven Food Store #34836

Hist-ENF-Tanks-FL ID: 65d3bca8-b0b9-4932-860a-b1e9467a18f2 Activity Code Description Detail: TCI Tank Annual Compliance Inspection

Date Done Detail: 09-15-2005 Evaluation Detail: In-Compliance

Fac Name Detail: 7-Eleven Food Store #34836

| DATABASE | STATUS | DISTANCE | ELEVATION | MAP ID |
|-------------------------|-----------|-------------|---------------------|---------|
| ENF-Tanks-FL | Listed | 0.8 miles N | 6 ft | 570 |
| | SITE NAME | | MAPS | ID |
| CVS REGIONAL OFFICE #64 | | | <u>1</u> , <u>3</u> | 8627593 |
| ADDRESS | | CITY | ZIP | |
| 3300 N 28TH TER | | | HOLLYWOOD | 33020 |



Facility ID: 8627593
County Name: Broward
Activity Office: TKBWNR
DEP Contractor Owned: N
Longitude: -80.164222222222
Latitude: 26.038805555556
Activity Name: Legacy

Activity Opened Date: 3/12/2002 Activity Closed Date: 4/1/2002

Evaluation Result: Major Out of Compliance

Inspector Name: Schwartz, Marilyn Underground Storage Tank (UST): 0 Aboveground Storage Tank (AST): 1 Mineral Acid Tank (MAT): Not Reported Project Description: Annual Compliance

Activity Name: Legacy
Activity Opened Date: 4/1/2002
Activity Closed Date: 6/19/2002
Evaluation Result: Not Reported
Inspector Name: Younes, Ali H.
Underground Storage Tank (UST): 2
Aboveground Storage Tank (AST): 0
Mineral Acid Tank (MAT): Not Reported
Project Description: Annual Compliance

Activity Name: Legacy

More Details Link

| DATABASE | STATUS | DISTANCE | ELEVATION | MAP ID |
|-------------------------|-----------|-------------|---------------------|---------|
| Hist-ENF-Tanks-FL | Listed | 0.8 miles N | 6 ft | 570 |
| | SITE NAME | | | ID |
| Cvs Regional Office #64 | | | <u>1</u> , <u>3</u> | 8627593 |
| ADDRESS | | | CITY | ZIP |
| 3300 N 28TH TER | | | HOLLYWOOD | 33020 |



Project Num and Description Details: 256455 Compliance Assurance Hist-ENF-Tanks-FL ID: c615c7fb-830d-4a4a-85b7-211c255568d8 Activity Code Description Detail: TCI Tank Annual Compliance Inspection

Date Done Detail: 08-13-2004

Evaluation Detail: Minor Out-of-Compliance Fac Name Detail: Cvs Regional Office #64

Hist-ENF-Tanks-FL ID: c615c7fb-830d-4a4a-85b7-211c255568d8 Activity Code Description Detail: TCR Tank Compliance Re-Inspection

Date Done Detail: 11-05-2004 Evaluation Detail: In-Compliance

Fac Name Detail: Cvs Regional Office #64

Hist-ENF-Tanks-FL ID: c615c7fb-830d-4a4a-85b7-211c255568d8

Activity Code Description Detail: CWOE Compliance W/O Formal Enforcement Action

Date Done Detail: 11-05-2004 Evaluation Detail: Not Reported

Fac Name Detail: Cvs Regional Office #64

Hist-ENF-Tanks-FL ID: c615c7fb-830d-4a4a-85b7-211c255568d8 Activity Code Description Detail: NCLI Non-Compliance Letter Issued

Date Done Detail: 08-13-2004 Evaluation Detail: Not Reported

Fac Name Detail: Cvs Regional Office #64

Hist-ENF-Tanks-FL ID: 65d3bca8-b0b9-4932-860a-b1e9467a18f2 Activity Code Description Detail: TCI Tank Annual Compliance Inspection

| DATABASE | STATUS | DISTANCE | ELEVATION | MAP ID |
|-----------------|--------|-------------|---------------------|---------|
| ENF-Tanks-FL | Listed | 0.8 miles N | 5 ft | 571 |
| SITE NAME | | | MAPS | ID |
| 3250 BLDG CORP | | | <u>1</u> , <u>3</u> | 9501891 |
| ADDRESS | | | CITY | ZIP |
| 3250 N 29TH AVE | | HOLLYWOOD | 33020 | |



Facility ID: 9501891 County Name: Broward Activity Office: TKBWNR DEP Contractor Owned: N Longitude: -80.166666666667 Latitude: 26.0391666666667 Activity Name: Legacy

Activity Opened Date: 3/3/2000 Activity Closed Date: 4/4/2000

Evaluation Result: Minor Out of Compliance

Inspector Name: Zawodny, Lillian Underground Storage Tank (UST): 0 Aboveground Storage Tank (AST): 1 Mineral Acid Tank (MAT): Not Reported Project Description: Annual Compliance

Activity Name: Legacy

Activity Opened Date: 3/27/2000
Activity Closed Date: 4/7/2000
Evaluation Result: Not Reported
Inspector Name: Gomez, Alfred E.
Underground Storage Tank (UST): 0
Aboveground Storage Tank (AST): 0
Mineral Acid Tank (MAT): Not Reported
Project Description: Annual Compliance

Activity Name: Legacy

More Details Link

| DATABASE | STATUS | DISTANCE | ELEVATION | MAP ID |
|-------------------|--------|---------------------|-----------|--------|
| Hist-ENF-Tanks-FL | Listed | 0.8 miles N | 5 ft | 571 |
| SITE NAME | | | MAPS | ID |
| 3250 Bldg Corp | | <u>1</u> , <u>3</u> | 9501891 | |
| ADDRESS | | CITY | ZIP | |
| 3250 N 29TH AVE | | HOLLYWOOD | 33020 | |



Project Num and Description Details: 216179 Compliance Assurance Hist-ENF-Tanks-FL ID: c615c7fb-830d-4a4a-85b7-211c255568d8 Activity Code Description Detail: NCLI Non-Compliance Letter Issued

Date Done Detail: 10-04-2004 Evaluation Detail: Not Reported Fac Name Detail: 3250 Bldg Corp

Hist-ENF-Tanks-FL ID: c615c7fb-830d-4a4a-85b7-211c255568d8
Activity Code Description Detail: TCI Tank Annual Compliance Inspection

Date Done Detail: 10-04-2004

Evaluation Detail: Minor Out-of-Compliance

Fac Name Detail: 3250 Bldg Corp

Hist-ENF-Tanks-FL ID: c615c7fb-830d-4a4a-85b7-211c255568d8 Activity Code Description Detail: TCR Tank Compliance Re-Inspection

Date Done Detail: 10-05-2004 Evaluation Detail: In-Compliance Fac Name Detail: 3250 Bldg Corp

Hist-ENF-Tanks-FL ID: c615c7fb-830d-4a4a-85b7-211c255568d8

Activity Code Description Detail: CWOE Compliance W/O Formal Enforcement Action

Date Done Detail: 10-05-2004 Evaluation Detail: Not Reported Fac Name Detail: 3250 Bldg Corp

Hist-ENF-Tanks-FL ID: 65d3bca8-b0b9-4932-860a-b1e9467a18f2
Activity Code Description Detail: NCLI Non-Compliance Letter Issued

| DATABASE | STATUS | DISTANCE | ELEVATION | MAP ID |
|--------------------------------------|-----------|---------------------|-----------|--------|
| ENF-Tanks-FL | Listed | 0.84 miles NW | 4 ft | 572 |
| | SITE NAME | | | ID |
| BROWARD CNTY-TOPEEKEEGEE YUGNEE PARK | | <u>1</u> , <u>3</u> | 8841545 | |
| ADDRESS | | CITY | ZIP | |
| 3300 N PARK RD | | HOLLYWOOD | 33021 | |



Facility ID: 8841545 County Name: Broward Activity Office: TKSED DEP Contractor Owned: Y Longitude: -80.17555555556 Latitude: 26.037777777778

Activity Name: Document Management Activity Opened Date: 11/4/2014 Activity Closed Date: 11/4/2014 Evaluation Result: Complete Inspector Name: Gomez, Alfred E.

Underground Storage Tank (UST): Not Reported Aboveground Storage Tank (AST): Not Reported

Mineral Acid Tank (MAT): Not Reported

Project Description: Incident

Activity Name: Electronic Communication

Activity Opened Date: 3/9/2010 Activity Closed Date: 3/9/2010 Evaluation Result: Satisfied Inspector Name: Rahrig, Teresa L.

Underground Storage Tank (UST): Not Reported Aboveground Storage Tank (AST): Not Reported

Mineral Acid Tank (MAT): Not Reported Project Description: Annual Compliance

Activity Name: Electronic Communication

| DATABASE | STATUS | DISTANCE | ELEVATION | MAP ID |
|-------------------|--------------------------------------|---------------|---------------------|---------|
| Hist-ENF-Tanks-FL | Listed | 0.84 miles NW | 4 ft | 572 |
| | SITE NAME | | | ID |
| Broward Cr | Broward Cnty-Topeekeegee Yugnee Park | | <u>1</u> , <u>3</u> | 8841545 |
| ADDRESS | | CITY | ZIP | |
| 3300 N PARK RD | | HOLLYWOOD | 33021 | |



Project Num and Description Details: 239835 Compliance Assurance Hist-ENF-Tanks-FL ID: c615c7fb-830d-4a4a-85b7-211c255568d8 Activity Code Description Detail: TCI Tank Annual Compliance Inspection

Date Done Detail: 05-20-2004 Evaluation Detail: In-Compliance

Fac Name Detail: Broward Cnty-Topeekeegee Yugnee Park

Hist-ENF-Tanks-FL ID: 65d3bca8-b0b9-4932-860a-b1e9467a18f2 Activity Code Description Detail: TCI Tank Annual Compliance Inspection

Date Done Detail: 06-08-2005 Evaluation Detail: In-Compliance

Fac Name Detail: Broward Cnty-Topeekeegee Yugnee Park

Hist-ENF-Tanks-FL ID: 0d15d7e6-8418-4edc-aa05-9cbc575746c2 Activity Code Description Detail: IRFR Incident Report Form Received

Date Done Detail: 06-05-2003 Evaluation Detail: Not Reported

Fac Name Detail: Broward Cnty-Topeekeegee Yugnee Park

Hist-ENF-Tanks-FL ID: 0d15d7e6-8418-4edc-aa05-9cbc575746c2 Activity Code Description Detail: TCI Tank Annual Compliance Inspection

Date Done Detail: 12-14-2003 Evaluation Detail: In-Compliance

Fac Name Detail: Broward Cnty-Topeekeegee Yugnee Park

| DATABASE | STATUS | DISTANCE | ELEVATION | MAP ID |
|----------------------|--------|---------------|-----------|--------|
| ENF-Tanks-FL | Listed | 0.86 miles SW | 8 ft | 573 |
| SITE NAME | | | MAPS | ID |
| BUONO EXPRESS OF USA | | <u>1, 3</u> | 8502856 | |
| ADDRESS | | CITY | ZIP | |
| 4090 SW 40TH AVE | | PEMBROKE PARK | 33023 | |



Facility ID: 8502856 County Name: Broward Activity Office: TKBWNR DEP Contractor Owned: N Longitude: -80.182777777778

Latitude: 25.975 Activity Name: Legacy

Activity Opened Date: 12/11/1998 Activity Closed Date: 12/14/1998

Evaluation Result: Minor Out of Compliance

Inspector Name: Fields, Leslie

Underground Storage Tank (UST): Not Reported Aboveground Storage Tank (AST): Not Reported

Mineral Acid Tank (MAT): Not Reported Project Description: Annual Compliance

Activity Name: Legacy

Activity Opened Date: 5/19/1999 Activity Closed Date: 5/25/1999

Evaluation Result: Major Out of Compliance

Inspector Name: Fields, Leslie Underground Storage Tank (UST): 6 Aboveground Storage Tank (AST): 0 Mineral Acid Tank (MAT): Not Reported Project Description: Annual Compliance

Activity Name: Legacy

More Details Link

| DATABASE | STATUS | DISTANCE | ELEVATION | MAP ID |
|------------------|--------|---------------------|-----------|--------|
| ENF-Tanks-FL | Listed | 0.86 miles SW | 9 ft | 574 |
| SITE NAME | | | MAPS | ID |
| HILLCREST APTS | | <u>1</u> , <u>3</u> | 9700074 | |
| ADDRESS | | | CITY | ZIP |
| 901 HILLCREST DR | | HOLLYWOOD | 33021 | |



Facility ID: 9700074
County Name: Broward
Activity Office: TKBWNR
DEP Contractor Owned: N
Longitude: -80.189722222222
Latitude: 26.0013888888889
Activity Name: Legacy

Activity Opened Date: 6/11/2001 Activity Closed Date: 6/20/2001 Evaluation Result: In Compliance Inspector Name: Schwartz, Marilyn Underground Storage Tank (UST): 1 Aboveground Storage Tank (AST): 0 Mineral Acid Tank (MAT): Not Reported Project Description: Annual Compliance

Activity Name: Legacy

Activity Opened Date: 4/25/2002 Activity Closed Date: 5/13/2002 Evaluation Result: In Compliance Inspector Name: Schwartz, Marilyn Underground Storage Tank (UST): 1 Aboveground Storage Tank (AST): 0 Mineral Acid Tank (MAT): Not Reported Project Description: Annual Compliance

Activity Name: Legacy

More Details Link

| DATABASE | STATUS | DISTANCE | ELEVATION | MAP ID |
|-------------------|--------|---------------------|-----------|--------|
| Hist-ENF-Tanks-FL | Listed | 0.86 miles SW | 9 ft | 574 |
| SITE NAME | | | MAPS | ID |
| Hillcrest Apts | | <u>1</u> , <u>3</u> | 9700074 | |
| ADDRESS | | CITY | ZIP | |
| 901 HILLCREST DR | | HOLLYWOOD | 33021 | |



Project Num and Description Details: 249327 Compliance Assurance Hist-ENF-Tanks-FL ID: 0d15d7e6-8418-4edc-aa05-9cbc575746c2 Activity Code Description Detail: TCI Tank Annual Compliance Inspection

Date Done Detail: 06-09-2003 Evaluation Detail: In-Compliance Fac Name Detail: Hillcrest Apts

| DATABASE | STATUS | DISTANCE | ELEVATION | MAP ID |
|-----------------------|--------|---------------|---------------------|---------|
| ENF-Tanks-FL | Listed | 0.86 miles SW | 10 ft | 575 |
| SITE NAME | | | MAPS | ID |
| HILLCREST EAST NO. 20 | | | <u>1</u> , <u>3</u> | 9812107 |
| ADDRESS | | | CITY | ZIP |
| 919 HILLCREST DR | | | HOLLYWOOD | 33021 |



Facility ID: 9812107 County Name: Broward Activity Office: TKBWNR DEP Contractor Owned: N Longitude: Not Reported Latitude: Not Reported

Activity Name: Document Management Activity Opened Date: 8/16/2010 Activity Closed Date: 8/16/2010 Evaluation Result: Complete Inspector Name: Gomez, Alfred E.

Underground Storage Tank (UST): Not Reported Aboveground Storage Tank (AST): Not Reported

Mineral Acid Tank (MAT): Not Reported

Project Description: Closure

Activity Name: Letter

Activity Opened Date: 8/16/2010 Activity Closed Date: 8/16/2010 Evaluation Result: Satisfied Inspector Name: Gomez, Alfred E.

Underground Storage Tank (UST): Not Reported Aboveground Storage Tank (AST): Not Reported

Mineral Acid Tank (MAT): Not Reported

Project Description: Closure

Activity Name: Site Inspection More Details Link

| DATABASE | STATUS | DISTANCE | ELEVATION | MAP ID |
|-------------------|--------|---------------|---------------------|---------|
| ENF-Tanks-FL | Listed | 0.87 miles NE | 11 ft | 576 |
| SITE NAME | | | MAPS | ID |
| GULFSTREAM GARAGE | | | <u>1</u> , <u>3</u> | 8501864 |
| ADDRESS | | | CITY | ZIP |
| 1190 N DIXIE HWY | | | HOLLYWOOD | 33020 |



Facility ID: 8501864
County Name: Broward
Activity Office: TKBWNR
DEP Contractor Owned: N
Longitude: -80.1466666666667
Latitude: 26.0236111111111

Activity Name: Emergency Preparedness Information

Activity Opened Date: 9/20/2006 Activity Closed Date: 9/20/2006 Evaluation Result: Satisfied Inspector Name: Mangin, Tom

Underground Storage Tank (UST): Not Reported Aboveground Storage Tank (AST): Not Reported

Mineral Acid Tank (MAT): Not Reported Project Description: Annual Compliance

Activity Name: Emergency Preparedness Information

Activity Opened Date: 2/12/2007 Activity Closed Date: 2/12/2007 Evaluation Result: Satisfied Inspector Name: Mangin, Tom

Underground Storage Tank (UST): Not Reported Aboveground Storage Tank (AST): Not Reported

Mineral Acid Tank (MAT): Not Reported Project Description: Annual Compliance

Activity Name: Emergency Preparedness Information

| DATABASE | STATUS | DISTANCE | ELEVATION | MAP ID |
|-------------------|-----------|---------------------|-----------|--------|
| Hist-ENF-Tanks-FL | Listed | 0.87 miles NE | 11 ft | 576 |
| | SITE NAME | | | ID |
| Gulfstream Garage | | <u>1</u> , <u>3</u> | 8501864 | |
| ADDRESS | | CITY | ZIP | |
| 1190 N DIXIE HWY | | HOLLYWOOD | 33020 | |



Project Num and Description Details: 209793 Compliance Assurance Hist-ENF-Tanks-FL ID: c14a9c15-f6e4-4635-abdd-9817151a59d4 Activity Code Description Detail: TCI Tank Annual Compliance Inspection

Date Done Detail: 04-10-2006 Evaluation Detail: In-Compliance Fac Name Detail: Gulfstream Garage

Hist-ENF-Tanks-FL ID: c615c7fb-830d-4a4a-85b7-211c255568d8
Activity Code Description Detail: NCLI Non-Compliance Letter Issued

Date Done Detail: 04-09-2004 Evaluation Detail: Not Reported Fac Name Detail: Gulfstream Garage

Hist-ENF-Tanks-FL ID: c615c7fb-830d-4a4a-85b7-211c255568d8
Activity Code Description Detail: TCI Tank Annual Compliance Inspection

Date Done Detail: 04-09-2004

Evaluation Detail: Minor Out-of-Compliance Fac Name Detail: Gulfstream Garage

Hist-ENF-Tanks-FL ID: c615c7fb-830d-4a4a-85b7-211c255568d8

Activity Code Description Detail: CWOE Compliance W/O Formal Enforcement Action

Date Done Detail: 04-12-2004 Evaluation Detail: Not Reported Fac Name Detail: Gulfstream Garage

Hist-ENF-Tanks-FL ID: c615c7fb-830d-4a4a-85b7-211c255568d8 Activity Code Description Detail: TCR Tank Compliance Re-Inspection

| DATABASE | STATUS | DISTANCE | ELEVATION | MAP ID |
|-------------------------------|-----------|---------------------|-----------|--------|
| ENF-Tanks-FL | Listed | 0.87 miles SW | 9 ft | 577 |
| | SITE NAME | | | ID |
| 7-ELEVEN FOOD STORE #24640-34 | | <u>1</u> , <u>3</u> | 8503567 | |
| ADDRESS | | CITY | ZIP | |
| 1000 NE 215TH ST | | MIAMI | 33179 | |



Facility ID: 8503567 County Name: Miami-Dade Activity Office: TKDERM DEP Contractor Owned: N Longitude: -80.182222222222 Latitude: 25.972777777778

Activity Name: Electronic Communication Activity Opened Date: 12/10/2012 Activity Closed Date: 12/10/2012 Evaluation Result: Satisfied Inspector Name: Dashtaki, Kelly X.

Underground Storage Tank (UST): Not Reported Aboveground Storage Tank (AST): Not Reported

Mineral Acid Tank (MAT): Not Reported Project Description: Annual Compliance

Activity Name: Electronic Communication Activity Opened Date: 8/11/2016 Activity Closed Date: 8/11/2016 Evaluation Result: Satisfied

Inspector Name: De Zayas, Alejandro G Underground Storage Tank (UST): Not Reported Aboveground Storage Tank (AST): Not Reported

Mineral Acid Tank (MAT): Not Reported Project Description: Annual Compliance

Activity Name: Electronic Communication

| DATABASE | STATUS | DISTANCE | ELEVATION | MAP ID |
|-------------------------------|-----------|---------------------|-----------|--------|
| Hist-ENF-Tanks-FL | Listed | 0.87 miles SW | 9 ft | 577 |
| | SITE NAME | | | ID |
| 7-Eleven Food Store #24640-34 | | <u>1</u> , <u>3</u> | 8503567 | |
| ADDRESS | | CITY | ZIP | |
| 1000 NE 215TH ST | | MIAMI | 33179 | |



Project Num and Description Details: 219962 Compliance Assurance Hist-ENF-Tanks-FL ID: 8419e50c-20fb-4053-8dc9-aef9023adea1 Activity Code Description Detail: TCI Tank Annual Compliance Inspection

Date Done Detail: 03-28-2006 Evaluation Detail: In-Compliance

Fac Name Detail: 7-Eleven Food Store #24640-34

Hist-ENF-Tanks-FL ID: d283a444-f337-4acd-a74b-61873dfede8a

Activity Code Description Detail: RRBD Response Received By Department

Date Done Detail: 04-08-2005 Evaluation Detail: Not Reported

Fac Name Detail: 7-Eleven Food Store #24640-34

Hist-ENF-Tanks-FL ID: d283a444-f337-4acd-a74b-61873dfede8a

Activity Code Description Detail: CWOE Compliance W/O Formal Enforcement Action

Date Done Detail: 04-08-2005 Evaluation Detail: Not Reported

Fac Name Detail: 7-Eleven Food Store #24640-34

Hist-ENF-Tanks-FL ID: d283a444-f337-4acd-a74b-61873dfede8a Activity Code Description Detail: NCLI Non-Compliance Letter Issued

Date Done Detail: 03-29-2005 Evaluation Detail: Not Reported

Fac Name Detail: 7-Eleven Food Store #24640-34

Hist-ENF-Tanks-FL ID: d283a444-f337-4acd-a74b-61873dfede8a

Activity Code Description Detail: CRLE Case Referred To Local Enforcement Authority

| DATABASE | STATUS | DISTANCE | ELEVATION | MAP ID |
|--------------------------|--------|---------------------|-----------|--------|
| ENF-Tanks-FL | Listed | 0.89 miles E | 7 ft | 578 |
| SITE NAME | | | MAPS | ID |
| ICON OFFICE BUILDING LLC | | <u>1</u> , <u>3</u> | 9813634 | |
| ADDRESS | | CITY | ZIP | |
| 1847 TYLER ST | | HOLLYWOOD | 33020 | |



Facility ID: 9813634
County Name: Broward
Activity Office: TKBWNR
DEP Contractor Owned: N
Longitude: Not Reported
Latitude: Not Reported

Activity Name: Document Management Activity Opened Date: 4/18/2013 Activity Closed Date: 4/18/2013 Evaluation Result: Complete Inspector Name: Gomez, Alfred E.

Underground Storage Tank (UST): Not Reported Aboveground Storage Tank (AST): Not Reported

Mineral Acid Tank (MAT): Not Reported

Project Description: Discharge

Activity Name: Document Management Activity Opened Date: 4/18/2013 Activity Closed Date: 4/18/2013 Evaluation Result: Complete Inspector Name: Gomez, Alfred E.

Underground Storage Tank (UST): Not Reported Aboveground Storage Tank (AST): Not Reported

Mineral Acid Tank (MAT): Not Reported

Project Description: Discharge

Activity Name: Document Management

| DATABASE | STATUS | DISTANCE | ELEVATION | MAP ID |
|---------------------|--------|-------------|---------------------|---------|
| ENF-Tanks-FL | Listed | 0.9 miles E | 6 ft | 579 |
| SITE NAME | | | MAPS | ID |
| SUBWAY/SVC-FORMER | | | <u>1</u> , <u>3</u> | 9807633 |
| ADDRESS | | CITY | ZIP | |
| 1830 S YOUNG CIRCLE | | HOLLYWOOD | 33020 | |



Facility ID: 9807633
County Name: Broward
Activity Office: TKBWNR
DEP Contractor Owned: N
Longitude: Not Reported
Latitude: Not Reported

Activity Name: Issue Document Activity Opened Date: 11/27/2007 Activity Closed Date: 11/27/2007 Evaluation Result: Satisfied Inspector Name: Gomez, Alfred E.

Underground Storage Tank (UST): Not Reported Aboveground Storage Tank (AST): Not Reported

Mineral Acid Tank (MAT): Not Reported

Project Description: Closure

Activity Name: TCAR

Activity Opened Date: 11/27/2007 Activity Closed Date: 11/27/2007 Evaluation Result: Satisfied Inspector Name: Gomez, Alfred E.

Underground Storage Tank (UST): Not Reported Aboveground Storage Tank (AST): Not Reported

Mineral Acid Tank (MAT): Not Reported

Project Description: Closure

| DATABASE | STATUS | DISTANCE | ELEVATION | MAP ID |
|---------------------|--------|---------------------|-----------|--------|
| Hist-ENF-Tanks-FL | Listed | 0.9 miles E | 6 ft | 579 |
| SITE NAME | | | MAPS | ID |
| Subway/Svc-Former | | <u>1</u> , <u>3</u> | 9807633 | |
| ADDRESS | | CITY | ZIP | |
| 1830 S YOUNG CIRCLE | | HOLLYWOOD | 33020 | |



Project Num and Description Details: 292267 Discharge Project Hist-ENF-Tanks-FL ID: 65d3bca8-b0b9-4932-860a-b1e9467a18f2

Activity Code Description Detail: SRRV Analytical Sample Results Reviewed

Date Done Detail: 08-31-2005 Evaluation Detail: Not Reported Fac Name Detail: Subway/Svc-Former

Hist-ENF-Tanks-FL ID: 65d3bca8-b0b9-4932-860a-b1e9467a18f2

Activity Code Description Detail: DCCR Discharge Confirmed - 770 Cu Required

Date Done Detail: 09-26-2005 Evaluation Detail: Not Reported Fac Name Detail: Subway/Svc-Former

| DATABASE | STATUS | DISTANCE | ELEVATION | MAP ID |
|------------------------|------------------------------|---------------|------------------|--------|
| Brownfield-FL | Listed | 0.91 miles SE | N/A | A4 |
| | SITE NAME | | | ID |
| Harbo | Harbour Cove Brownfield Area | | | 236 |
| ADDRESS | | | CITY | ZIP |
| Not Reported by Agency | | | HALLANDALE BEACH | |

DETAILS

Username: CLARKE_C Date Stamp: 7/11/2007 Source: Broward County

Method: shp

Area ID: BF060401000

Area Name: Harbour Cove Brownfield Area

County: BROWARD
District: Southeast
Acreage: 7.18176
RESOLUTION: 2004-18
RESOLUTI_1: 6/15/2004
LATITUDE: 25.9863352652999
LONGITUDE: -80.1601298973999



| DATABASE | STATUS | DISTANCE | ELEVATION | MAP ID |
|-------------------|--------|--------------|---------------------|---------|
| ENF-Tanks-FL | Listed | 0.92 miles E | 8 ft | 580 |
| SITE NAME | | | MAPS | ID |
| KINDRED HOSPITAL | | | <u>1</u> , <u>3</u> | 9400330 |
| ADDRESS | | CITY | ZIP | |
| 1859 VAN BUREN ST | | HOLLYWOOD | 33020 | |

Facility ID: 9400330
County Name: Broward
Activity Office: TKBWNR
DEP Contractor Owned: N
Longitude: -80.145277777778
Latitude: 26.009722222222
Activity Name: Engineering Request
Activity Opened Date: 8/23/2007
Activity Closed Date: 12/1/2009
Evaluation Result: Satisfied
Inspector Name: Mangin, Tom

Underground Storage Tank (UST): Not Reported Aboveground Storage Tank (AST): Not Reported

Mineral Acid Tank (MAT): Not Reported Project Description: Annual Compliance

Activity Name: Legacy

Activity Opened Date: 9/13/1999 Activity Closed Date: 9/27/1999

Evaluation Result: Minor Out of Compliance

Inspector Name: Unknown, User Underground Storage Tank (UST): 1 Aboveground Storage Tank (AST): 0 Mineral Acid Tank (MAT): Not Reported Project Description: Annual Compliance

Activity Name: Legacy

More Details Link



| DATABASE | STATUS | DISTANCE | ELEVATION | MAP ID |
|-------------------|--------|---------------------|-----------|--------|
| Hist-ENF-Tanks-FL | Listed | 0.92 miles E | 8 ft | 580 |
| SITE NAME | | | MAPS | ID |
| Kindred Hospital | | <u>1</u> , <u>3</u> | 9400330 | |
| ADDRESS | | CITY | ZIP | |
| 1859 VAN BUREN ST | | HOLLYWOOD | 33020 | |

Project Num and Description Details: 215954 Compliance Assurance Hist-ENF-Tanks-FL ID: c615c7fb-830d-4a4a-85b7-211c255568d8 Activity Code Description Detail: TCI Tank Annual Compliance Inspection

Date Done Detail: 10-14-2004 Evaluation Detail: In-Compliance Fac Name Detail: Kindred Hospital

Hist-ENF-Tanks-FL ID: 0d15d7e6-8418-4edc-aa05-9cbc575746c2 Activity Code Description Detail: TCI Tank Annual Compliance Inspection

Date Done Detail: 12-11-2003 Evaluation Detail: In-Compliance Fac Name Detail: Kindred Hospital

Hist-ENF-Tanks-FL ID: 65d3bca8-b0b9-4932-860a-b1e9467a18f2
Activity Code Description Detail: TCI Tank Annual Compliance Inspection

Date Done Detail: 07-27-2005 Evaluation Detail: In-Compliance Fac Name Detail: Kindred Hospital

| DATABASE | STATUS | DISTANCE | ELEVATION | MAP ID |
|---------------------------------|--------|--------------|---------------------|---------|
| ENF-Tanks-FL | Listed | 0.96 miles E | 7 ft | 581 |
| SITE NAME | | | MAPS | ID |
| RADIUS PROJECT MASTER ASSOC INC | | | <u>1</u> , <u>3</u> | 9813381 |
| ADDRESS | | | CITY | ZIP |
| 1830 RADIUS DR | | | HOLLYWOOD | 33020 |



Facility ID: 9813381 County Name: Broward Activity Office: TKBWNR DEP Contractor Owned: N Longitude: Not Reported Latitude: Not Reported

Activity Name: Electronic Communication Activity Opened Date: 8/21/2014 Activity Closed Date: 8/21/2014 Evaluation Result: Satisfied Inspector Name: Mangin, Tom

Underground Storage Tank (UST): Not Reported Aboveground Storage Tank (AST): Not Reported

Mineral Acid Tank (MAT): Not Reported Project Description: Non-Compliance

Activity Name: Enforcement Referral Activity Opened Date: 3/26/2014 Activity Closed Date: 3/26/2014 Evaluation Result: Accepted Inspector Name: Gomez, Alfred E.

Underground Storage Tank (UST): Not Reported Aboveground Storage Tank (AST): Not Reported

Mineral Acid Tank (MAT): Not Reported Project Description: Enforcement

Activity Name: Letter

More Details Link

| DATABASE | STATUS | DISTANCE | ELEVATION | MAP ID |
|----------------------|--------|--------------|---------------------|---------|
| ENF-Tanks-FL | Listed | 0.96 miles E | 5 ft | 582 |
| SITE NAME | | | MAPS | ID |
| MOBIL-HALLANDALE BCH | | | <u>1</u> , <u>3</u> | 8502180 |
| ADDRESS | | | CITY | ZIP |
| 26 S FEDERAL HWY | | | HALLANDALE | 33009 |



Facility ID: 8502180 County Name: Broward Activity Office: TKBWNR DEP Contractor Owned: N Longitude: -80.1508333333333 Latitude: 25.98333333333333

Activity Name: Document Management Activity Opened Date: 3/2/2010 Activity Closed Date: 3/2/2010 Evaluation Result: Complete Inspector Name: Gomez, Alfred E.

Underground Storage Tank (UST): Not Reported Aboveground Storage Tank (AST): Not Reported

Mineral Acid Tank (MAT): Not Reported

Project Description: Closure

Activity Name: Document Management Activity Opened Date: 10/10/2016 Activity Closed Date: 10/25/2016 Evaluation Result: Satisfied Inspector Name: Gomez, Alfred E.

Underground Storage Tank (UST): Not Reported Aboveground Storage Tank (AST): Not Reported

Mineral Acid Tank (MAT): Not Reported

Project Description: Incident

Activity Name: Document Management

| DATABASE | STATUS | DISTANCE | ELEVATION | MAP ID |
|----------------------|--------|--------------|---------------------|---------|
| Hist-ENF-Tanks-FL | Listed | 0.96 miles E | 5 ft | 582 |
| SITE NAME | | | MAPS | ID |
| Mobil-Hallandale Bch | | | <u>1</u> , <u>3</u> | 8502180 |
| ADDRESS | | CITY | ZIP | |
| 26 S FEDERAL HWY | | HALLANDALE | 33009 | |



Project Num and Description Details: 218931 Compliance Assurance Hist-ENF-Tanks-FL ID: c14a9c15-f6e4-4635-abdd-9817151a59d4 Activity Code Description Detail: TCI Tank Annual Compliance Inspection

Date Done Detail: 02-01-2006 Evaluation Detail: In-Compliance Fac Name Detail: Mobil-Hallandale Bch

Hist-ENF-Tanks-FL ID: c615c7fb-830d-4a4a-85b7-211c255568d8 Activity Code Description Detail: TCI Tank Annual Compliance Inspection

Date Done Detail: 02-24-2004 Evaluation Detail: In-Compliance Fac Name Detail: Mobil-Hallandale Bch

Hist-ENF-Tanks-FL ID: 0d15d7e6-8418-4edc-aa05-9cbc575746c2 Activity Code Description Detail: TCI Tank Annual Compliance Inspection

Date Done Detail: 03-10-2003
Evaluation Detail: In-Compliance
Fac Name Detail: Mobil-Hallandale Bch

Hist-ENF-Tanks-FL ID: 65d3bca8-b0b9-4932-860a-b1e9467a18f2 Activity Code Description Detail: TCI Tank Annual Compliance Inspection

Date Done Detail: 02-04-2005 Evaluation Detail: In-Compliance Fac Name Detail: Mobil-Hallandale Bch

| DATABASE | STATUS | DISTANCE | ELEVATION | MAP ID |
|-------------------|--------|--------------|---------------------|---------|
| ENF-Tanks-FL | Listed | 0.96 miles E | 6 ft | 583 |
| SITE NAME | | | MAPS | ID |
| KELLEY CHEVROLET | | | <u>1</u> , <u>3</u> | 9047141 |
| ADDRESS | | CITY | ZIP | |
| 601 N FEDERAL HWY | | HALLANDALE | 33009 | |



Facility ID: 9047141
County Name: Broward
Activity Office: TKBWNR
DEP Contractor Owned: N
Longitude: -80.2252777777778
Latitude: 26.266666666667
Activity Name: Discharge Reporting
Activity Opened Date: 11/16/2011
Activity Closed Date: 12/5/2011
Evaluation Result: Satisfied
Inspector Name: Gomez, Alfred E.

Underground Storage Tank (UST): Not Reported Aboveground Storage Tank (AST): Not Reported

Mineral Acid Tank (MAT): Not Reported

Project Description: Discharge

Activity Name: Site Inspection
Activity Opened Date: 11/18/2011
Activity Closed Date: 11/18/2011
Evaluation Result: In Compliance
Inspector Name: Mangin, Tom
Underground Storage Tank (UST): 0
Aboveground Storage Tank (AST): 0

Mineral Acid Tank (MAT): 0
Project Description: Discharge

| DATABASE | STATUS | DISTANCE | ELEVATION | MAP ID |
|--------------------|--------|--------------|-------------|---------|
| Hist-ENF-Tanks-FL | Listed | 0.97 miles E | 5 ft | 584 |
| SITE NAME | | | MAPS | ID |
| Angies Grove | | | <u>1, 3</u> | 9806770 |
| ADDRESS | | | CITY | ZIP |
| 1328 S FEDERAL HWY | | | HOLLYWOOD | 33020 |

DETAILS

Project Num and Description Details: 281288 Compliance Assurance Hist-ENF-Tanks-FL ID: c615c7fb-830d-4a4a-85b7-211c255568d8 Activity Code Description Detail: TXI Tank Closure Inspection

Date Done Detail: 08-04-2004 Evaluation Detail: In-Compliance Fac Name Detail: Angies Grove



| DATABASE | STATUS | DISTANCE | ELEVATION | MAP ID | | |
|--------------------------------------|--------|--------------|---------------------|---------|--|--|
| ENF-Tanks-FL | Listed | 0.98 miles E | 5 ft | 585 | | |
| SITE NAME | | | MAPS | ID | | |
| MARDI GRAS RACETRACK & GAMING CENTER | | | <u>1</u> , <u>3</u> | 8838120 | | |
| ADDRESS | | | CITY | ZIP | | |
| 831 N FEDERAL HWY | | | HALLANDALE | 33009 | | |
| DETAIL C | | | | | | |

Facility ID: 8838120 County Name: Broward Activity Office: TKBWNR DEP Contractor Owned: N Longitude: -80.144722222222 Latitude: 26.3333333333333333

Activity Name: Electronic Communication Activity Opened Date: 11/19/2014 Activity Closed Date: 11/19/2014 Evaluation Result: Satisfied Inspector Name: Mangin, Tom

Underground Storage Tank (UST): Not Reported Aboveground Storage Tank (AST): Not Reported

Mineral Acid Tank (MAT): Not Reported Project Description: Non-Compliance

Activity Name: Letter

Activity Opened Date: 5/20/2009 Activity Closed Date: 5/20/2009 Evaluation Result: Satisfied Inspector Name: Mangin, Tom

Underground Storage Tank (UST): Not Reported Aboveground Storage Tank (AST): Not Reported

Mineral Acid Tank (MAT): Not Reported Project Description: Non-Compliance

Activity Name: Letter

More Details Link



| DATABASE | STATUS | DISTANCE | ELEVATION | MAP ID | | |
|---|--------|--------------|---------------------|---------|--|--|
| ENF-Tanks-FL | Listed | 0.99 miles E | 6 ft | 586 | | |
| SITE NAME | | | MAPS | ID | | |
| HALLANDALE CITY- CITY HALL MUNICIPAL BLDG | | | <u>1</u> , <u>3</u> | 9811417 | | |
| ADDRESS | | | CITY | ZIP | | |
| 400 S FEDERAL HWY | | | HALLANDALE | 33009 | | |
| DETAILS | | | | | | |

Facility ID: 9811417
County Name: Broward
Activity Office: TKBWNR
DEP Contractor Owned: N
Longitude: Not Reported
Latitude: Not Reported
Activity Name: Letter

Activity Opened Date: 5/28/2009 Activity Closed Date: 5/28/2009 Evaluation Result: Satisfied Inspector Name: Mangin, Tom

Underground Storage Tank (UST): Not Reported Aboveground Storage Tank (AST): Not Reported

Mineral Acid Tank (MAT): Not Reported Project Description: Non-Compliance

Activity Name: Letter

Activity Opened Date: 10/16/2013 Activity Closed Date: 10/16/2013 Evaluation Result: Satisfied Inspector Name: Wicke, Charles J.

Underground Storage Tank (UST): Not Reported Aboveground Storage Tank (AST): Not Reported

Mineral Acid Tank (MAT): Not Reported Project Description: Non-Compliance

Activity Name: Record Document



| DATABASE | STATUS | DISTANCE | ELEVATION | MAP ID |
|------------------------|--------|---------------------|-----------|--------|
| ENF-Tanks-FL | Listed | 0.99 miles E | 5 ft | 587 |
| SITE NAME | | MAPS | ID | |
| AHMED CHEVRON #0202671 | | <u>1</u> , <u>3</u> | 8502228 | |
| ADDRESS | | CITY | ZIP | |
| 1625 S FEDERAL HWY | | HOLLYWOOD | 33020 | |

Facility ID: 8502228 County Name: Broward Activity Office: TKBWNR DEP Contractor Owned: C Longitude: -80.161944444444 Latitude: 25.9966666666667

Activity Name: Electronic Communication

Activity Opened Date: 5/3/2016 Activity Closed Date: 5/3/2016 Evaluation Result: Satisfied Inspector Name: Wicke, Charles J.

Underground Storage Tank (UST): Not Reported Aboveground Storage Tank (AST): Not Reported

Mineral Acid Tank (MAT): Not Reported Project Description: Non-Compliance

Activity Name: Emergency Preparedness Information

Activity Opened Date: 9/21/2006 Activity Closed Date: 9/21/2006 Evaluation Result: Satisfied Inspector Name: Mangin, Tom

Underground Storage Tank (UST): Not Reported Aboveground Storage Tank (AST): Not Reported

Mineral Acid Tank (MAT): Not Reported Project Description: Annual Compliance

Activity Name: Emergency Preparedness Information



| DATABASE | STATUS | DISTANCE | ELEVATION | MAP ID |
|------------------------|--------|---------------------|-----------|--------|
| Hist-ENF-Tanks-FL | Listed | 0.99 miles E | 5 ft | 587 |
| SITE NAME | | MAPS | ID | |
| Ahmed Chevron #0202671 | | <u>1</u> , <u>3</u> | 8502228 | |
| ADDRESS | | CITY | ZIP | |
| 1625 S FEDERAL HWY | | HOLLYWOOD | 33020 | |

Project Num and Description Details: 209839 Compliance Assurance Hist-ENF-Tanks-FL ID: c14a9c15-f6e4-4635-abdd-9817151a59d4 Activity Code Description Detail: TCI Tank Annual Compliance Inspection

Date Done Detail: 01-12-2006 Evaluation Detail: In-Compliance

Fac Name Detail: Ahmed Chevron #0202671

Hist-ENF-Tanks-FL ID: c615c7fb-830d-4a4a-85b7-211c255568d8 Activity Code Description Detail: NCLI Non-Compliance Letter Issued

Date Done Detail: 11-05-2004 Evaluation Detail: Not Reported

Fac Name Detail: Ahmed Chevron #0202671

Hist-ENF-Tanks-FL ID: c615c7fb-830d-4a4a-85b7-211c255568d8

Activity Code Description Detail: CWOE Compliance W/O Formal Enforcement Action

Date Done Detail: 11-15-2004 Evaluation Detail: Not Reported

Fac Name Detail: Ahmed Chevron #0202671

Hist-ENF-Tanks-FL ID: c615c7fb-830d-4a4a-85b7-211c255568d8
Activity Code Description Detail: TCI Tank Annual Compliance Inspection

Date Done Detail: 11-05-2004

Evaluation Detail: Minor Out-of-Compliance Fac Name Detail: Ahmed Chevron #0202671

Hist-ENF-Tanks-FL ID: c615c7fb-830d-4a4a-85b7-211c255568d8

Activity Code Description Detail: LTR Letter



| DATABASE | STATUS | DISTANCE | ELEVATION | MAP ID |
|------------------|---------|---------------------|-----------|--------|
| ENF-Tanks-FL | Listed | 0.99 miles E | 4 ft | 588 |
| SITE NAME | | MAPS | ID | |
| SUNSHINE #372 | | <u>1</u> , <u>3</u> | 8502064 | |
| | ADDRESS | | CITY | ZIP |
| 15 N FEDERAL HWY | | HALLANDALE | 33009 | |

Facility ID: 8502064 County Name: Broward Activity Office: TKBWNR DEP Contractor Owned: N Longitude: -80.1508333333333 Latitude: 25.9841666666667

Activity Name: Emergency Preparedness Information

Activity Opened Date: 9/20/2006 Activity Closed Date: 9/20/2006 Evaluation Result: Satisfied Inspector Name: Mangin, Tom

Underground Storage Tank (UST): Not Reported Aboveground Storage Tank (AST): Not Reported

Mineral Acid Tank (MAT): Not Reported Project Description: Annual Compliance

Activity Name: Emergency Preparedness Information

Activity Opened Date: 2/13/2007 Activity Closed Date: 2/13/2007 Evaluation Result: Satisfied Inspector Name: Mangin, Tom

Underground Storage Tank (UST): Not Reported Aboveground Storage Tank (AST): Not Reported

Mineral Acid Tank (MAT): Not Reported Project Description: Annual Compliance

Activity Name: Emergency Preparedness Information



| DATABASE | STATUS | DISTANCE | ELEVATION | MAP ID |
|-------------------|---------|---------------------|-----------|--------|
| Hist-ENF-Tanks-FL | Listed | 0.99 miles E | 4 ft | 588 |
| SITE NAME | | MAPS | ID | |
| Sunshine #372 | | <u>1</u> , <u>3</u> | 8502064 | |
| | ADDRESS | | CITY | ZIP |
| 15 N FEDERAL HWY | | HALLANDALE | 33009 | |

Project Num and Description Details: 209815 Compliance Assurance Hist-ENF-Tanks-FL ID: c615c7fb-830d-4a4a-85b7-211c255568d8 Activity Code Description Detail: TCI Tank Annual Compliance Inspection

Date Done Detail: 09-28-2004 Evaluation Detail: In-Compliance Fac Name Detail: Sunshine #372

Hist-ENF-Tanks-FL ID: 0d15d7e6-8418-4edc-aa05-9cbc575746c2 Activity Code Description Detail: TCI Tank Annual Compliance Inspection

Date Done Detail: 11-24-2003 Evaluation Detail: In-Compliance Fac Name Detail: Sunshine #372

Hist-ENF-Tanks-FL ID: 65d3bca8-b0b9-4932-860a-b1e9467a18f2 Activity Code Description Detail: TCI Tank Annual Compliance Inspection

Date Done Detail: 09-29-2005 Evaluation Detail: In-Compliance Fac Name Detail: Sunshine #372

| DATABASE | STATUS | DISTANCE | ELEVATION | MAP ID |
|-----------------------------------|--------|---------------------|-----------|--------|
| ENF-Tanks-FL | Listed | 1 miles E | 3 ft | 589 |
| SITE NAME | | MAPS | ID | |
| ACTUAL GAS STATION & AUTO REPAIRS | | <u>1</u> , <u>3</u> | 8502750 | |
| ADDRESS | | CITY | ZIP | |
| 126 N FEDERAL HWY | | HALLANDALE | 33009 | |



Facility ID: 8502750
County Name: Broward
Activity Office: TKBWNR
DEP Contractor Owned: N
Longitude: -80.142222222222
Latitude: 25.9866666666667

Activity Name: Emergency Preparedness Information

Activity Opened Date: 9/20/2006 Activity Closed Date: 9/20/2006 Evaluation Result: Satisfied Inspector Name: Mangin, Tom

Underground Storage Tank (UST): Not Reported Aboveground Storage Tank (AST): Not Reported

Mineral Acid Tank (MAT): Not Reported Project Description: Annual Compliance

Activity Name: Emergency Preparedness Information

Activity Opened Date: 2/13/2007 Activity Closed Date: 2/13/2007 Evaluation Result: Satisfied Inspector Name: Mangin, Tom

Underground Storage Tank (UST): Not Reported Aboveground Storage Tank (AST): Not Reported

Mineral Acid Tank (MAT): Not Reported Project Description: Annual Compliance

Activity Name: Emergency Preparedness Information

| DATABASE | STATUS | DISTANCE | ELEVATION | MAP ID |
|----------------------|--------|---------------------|-----------|--------|
| Hist-ENF-Tanks-FL | Listed | 1 miles E | 3 ft | 589 |
| SITE NAME | | MAPS | ID | |
| Tel-Aviv Holding Inc | | <u>1</u> , <u>3</u> | 8502750 | |
| ADDRESS | | CITY | ZIP | |
| 126 N FEDERAL HWY | | HALLANDALE | 33009 | |



Project Num and Description Details: 204156 Compliance Assurance Hist-ENF-Tanks-FL ID: c14a9c15-f6e4-4635-abdd-9817151a59d4 Activity Code Description Detail: TCI Tank Annual Compliance Inspection

Date Done Detail: 04-25-2006 Evaluation Detail: In-Compliance Fac Name Detail: Tel-Aviv Holding Inc

Hist-ENF-Tanks-FL ID: c615c7fb-830d-4a4a-85b7-211c255568d8 Activity Code Description Detail: TCR Tank Compliance Re-Inspection

Date Done Detail: 06-04-2004 Evaluation Detail: In-Compliance Fac Name Detail: Tel-Aviv Holding Inc

Hist-ENF-Tanks-FL ID: c615c7fb-830d-4a4a-85b7-211c255568d8

Activity Code Description Detail: CWOE Compliance W/O Formal Enforcement Action

Date Done Detail: 06-04-2004 Evaluation Detail: Not Reported Fac Name Detail: Tel-Aviv Holding Inc

Hist-ENF-Tanks-FL ID: c615c7fb-830d-4a4a-85b7-211c255568d8 Activity Code Description Detail: TCI Tank Annual Compliance Inspection

Date Done Detail: 04-06-2004

Evaluation Detail: Minor Out-of-Compliance Fac Name Detail: Tel-Aviv Holding Inc

Hist-ENF-Tanks-FL ID: c615c7fb-830d-4a4a-85b7-211c255568d8 Activity Code Description Detail: NCLI Non-Compliance Letter Issued

More Details Link

| DATABASE | STATUS | DISTANCE | ELEVATION | MAP ID |
|---------------------------------|--------|--------------|-----------|-----------|
| MiamiDadeLF-FL | Listed | 1.74 miles S | N/A | A5 |
| SITE NAME | | MAPS | ID | |
| OJUS DUMP / CITY OF MIAMI BEACH | | <u>6</u> | 22 | |
| ADDRESS | | CITY | ZIP | |
| Not Reported by Agency | | | | |
| DETAILS | | | | |

Permit Number: 1179 Permit Type: SW

Comments: Solid waste site/ Has methane issues



| DATABASE | STATUS | DISTANCE | ELEVATION | MAP ID |
|------------------------------|---------|--------------|-----------|-----------|
| Brownfield-FL | Listed | 2.41 miles N | N/A | A6 |
| SITE NAME | | MAPS | ID | |
| Liberia / Oakwood Hills Area | | <u>6</u> | 234 | |
| | ADDRESS | | CITY | ZIP |
| Not Reported by Agency | | HOLLYWOOD | | |

Username: CLARKE_C Date Stamp: 10/28/2002 Source: City of Hollywood

Method: paper Area ID: BF060202000

Area Name: Liberia / Oakwood Hills Area

County: BROWARD District: Southeast

Acreage: 183.312259999999 RESOLUTION: R-2003-340 RESOLUTI_1: 9/18/2002 LATITUDE: 26.0391227785 LONGITUDE: -80.1543468166999

| DATABASE | STATUS | DISTANCE | ELEVATION | MAP ID |
|----------------------------|--------|--------------|-----------|-----------|
| Brownfield-FL | Listed | 2.56 miles N | N/A | A7 |
| SITE NAME | | MAPS | ID | |
| Dania Beach Brownfeld Area | | <u>6</u> | 235 | |
| ADDRESS | | CITY | ZIP | |
| Not Reported by Agency | | DANIA BEACH | | |



Username: MCCLAIN_B Date Stamp: 4/30/2009 Source: City of Dania Beach

Method: paper

Area ID: BF060801000

Area Name: Dania Beach Brownfeld Area

County: BROWARD
District: Southeast
Acreage: 1386.029973
RESOLUTION: 2008-227
RESOLUTI_1: 12/9/2008
LATITUDE: 26.0507009003999
LONGITUDE: -80.146256116

| DATABASE | STATUS | DISTANCE | ELEVATION | MAP ID |
|------------------------|-----------|---------------|-----------|-----------|
| Brownfield-FL | Listed | 2.74 miles S | N/A | A8 |
| | SITE NAME | | MAPS | ID |
| | Ojus | | <u>6</u> | 259 |
| | ADDRESS | | CITY | ZIP |
| Not Reported by Agency | | MIAMI GARDENS | | |

DETAILS

Username: WILLIAMS_CA
Date Stamp: 7/30/2008
Source: MIAMI-DADE COUNTY

Method: PAPER
Area ID: BF130842000
Area Name: Ojus
County: MIAMI-DADE
District: Southeast

Acreage: 522.160807230999 RESOLUTION: R-149-08 RESOLUTI_1: 7/11/2008 LATITUDE: 25.9509150320999 LONGITUDE: -80.1732290154999



RECORDS SOURCES SEARCHED

AST2-FL

Aboveground Storage Tanks Category: State/Tribal UST

Description: This database contains aboveground storage tanks reported by the Florida Department of

Environmental Protection.

Agency: Florida Department of Environmental Protection

Phone Number: 8502458705 Date last updated: 12/19/2016 Date last checked: 12/12/2016 Distance searched: 0.25 miles

Sites:

PEMBROOK RADIO TOWER-WKIS MapID: 3 Listed HOLLYWOOD CITY-POLICE GARAGE MapID: 2 Listed MapID: 5 Listed CONROY, SIMBERG, GANNON, KREVANS & ABEL, PA HOLLYWOOD CITY -FIRE ST#31 MapID: 4 Listed MCNICOL MIDDLE SCHOOL MapID: 6 Listed HALLANDALE BEACH CITY I-95 PUMP STAT MapID: 1 Listed HOLLYWOOD CITY-CITY HALL MapID: 406 Listed HOLLYWOOD CITY WATER TREATMENT PLANT MapID: 413 Listed SENECA INDUSTRIAL PARK MapID: 424 Listed TROPICAL ROOFING PRODUCTS CORP MapID: 431 Listed CLEAR CHANNEL RADIO-TRNTY TWR LOCATION MapID: 454 Listed MapID: 457 AMERICAN AMBULANCE Listed PEMBROKE PARK TOWN SWPS MapID: 467 Listed PUBLIX SUPER MARKET #432 MapID: 472 Listed **HOLLYWOOD CITY LIFT STATION W-27** MapID: 509 Listed

AST-FL

Underground Storage Tanks
Category: State/Tribal UST

Description: This database contains aboveground storage tanks reported by the Florida Department of

Environmental Protection.

Agency: Florida Department of Environmental Protection

Phone Number: 8502458705 Date last updated: 12/21/2016 Date last checked: 12/15/2016 Distance searched: 0.25 miles

Sites:

HALLANDALE BEACH CITY I-95 PUMP STAT MapID: 12 Listed PEMBROOK RADIO TOWER-WKIS MapID: 8 Listed TEXACO-PEMBROKE ROYAL MapID: 9 Listed

800-377-2430 www.RecCheck.com Page 994 2104680573



| HOLLYWOOD CITY-POLICE GARAGE | MapID: <u>11</u> Listed |
|--|-----------------------------|
| CONROY, SIMBERG, GANNON, KREVANS & ABEL, | PA MapID: 7 Listed |
| HOLLYWOOD CITY -FIRE ST#31 | MapID: 13 Listed |
| MCNICOL MIDDLE SCHOOL | MapID: <u>10</u> Listed |
| HOLLYWOOD CITY-CITY HALL | MapID: <u>406</u> Listed |
| HOLLYWOOD CITY WATER TREATMENT PLANT | MapID: <u>413</u> Listed |
| SHORELINE FOUNDATIONS INC | MapID: <u>423</u> Listed |
| SENECA INDUSTRIAL PARK | MapID: <u>424</u> Listed |
| COCA-COLA REFRESHMENTS USA INC | MapID: <u>441</u> Listed |
| CLEAR CHANNEL RADIO-TRNTY TWR LOCATION | MapID: <u>454</u> Listed |
| AMERICAN AMBULANCE | MapID: <u>457</u> Listed |
| PEMBROKE PARK TOWN SWPS | MapID: <u>467</u> Listed |
| FEDERATION PLAZA | MapID: <u>469</u> Listed |
| PUBLIX SUPER MARKET #432 | MapID: <u>472</u> Listed |
| HOLLYWOOD CITY-CENTRAL FUELING | MapID: <u>474</u> Listed |
| BANASZAK CONCRETE CORP | MapID: <u>500</u> Listed |
| HAL'S TOWING | MapID: <u>503</u> Listed |
| HOLLYWOOD CITY LIFT STATION W-27 | MapID: <u>509</u> Listed |
| HOLLYWOOD CITY-ORANGEBROOK GOLF COURS | SE MapID: <u>510</u> Listed |

BF-FL

Brownfield Sites

Category: State/Tribal Brownfield

Description: This database contains a listing of Brownfield Sites listed in Florida.

Agency: Florida Department of Environmental Protection

Phone Number: 8502458705

Date last updated: 12/19/2016

Date last checked: 12/12/2016

Distance searched: 0.5 miles

Sites:

Harbour Cove Associates MapID: 14 BF-FL

BF-US

A Listing of Brownfields Sites Category: Federal Brownfield

Description: This database contains a listing of Brownfields sites listed under the "Cleanups in My

Community" program maintained by EPA.

Agency: United States Environmental Protection Agency

Phone Number: 2025662777 Date last updated: 1/9/2017 Date last checked: 12/28/2016 Distance searched: 0.5 miles

Sites:

800-377-2430 <u>www.RecCheck.com</u> Page 995 2104680573



None Found

Brownfield-FL

Brownfield Site/Contamination Boundaries

Category: State/Tribal Brownfield

Description: This database contains the property and or contamination plumes of the Florida brownfield

sites.

Agency: Florida Department of Environmental Protection

Phone Number: 8502458705

Date last updated: 2/10/2017

Date last checked: 1/9/2017

Distance searched: 1 mile

Sites:

Hollywood Incinerator Ash Dump (HIAD)

Harbour Cove Brownfield Area

Listed

MapID: A3

Listed

MapID: A4

Listed

MapID: A6

Listed

Dania Beach Brownfeld Area

Ojus

MapID: A7

Listed

MapID: A7

Listed

MapID: A8

Listed

CERCLIS-Archived-US

CERCLIS sites that have been archived Category: Federal CERCLIS NFRAP

Description: The Superfund Enterprise Management System (SEMS). The reports produced by SEMS contain information on the assessment and remediation of current and archived hazardous waste sites. The archived designation means that to the best of EPA's knowledge, assessment at a site has been completed and that EPA has determined no further steps will be taken to list this site on the National Priorities List (NPL), unless information indicates that this decision was not appropriate or other considerations require a recommendation for listing at a later time. Information provided to the previous CERCLIS Legacy System has been added to the details of the sites.

Agency: United States Environmental Protection Agency

Phone Number: 8004249346 Date last updated: 1/13/2017 Date last checked: 1/10/2017 Distance searched: 0.5 miles

Sites:

HOLLYWOOD INCINERATOR ASH DUMP MapID: 474 Listed OJUS LANDFILL MapID: 544 Listed

CERCLIS-US

Comprehensive Environmental Response, Compensation, and Liability Information System Category: Federal CERCLIS

800-377-2430 <u>www.RecCheck.com</u> Page 996 2104680573



Description: The Superfund Enterprise Management System (SEMS). The reports produced by SEMS contain information on the assessment and remediation of current hazardous waste sites. Information provided to the previous CERCLIS Legal System has been added to the details of the sites.

Agency: United States Environmental Protection Agency

Phone Number: 8004249346 Date last updated: 1/13/2017 Date last checked: 1/10/2017 Distance searched: 0.5 miles

Sites: None Found

CF-FL

Contaminated Facilities

Category: State/Tribal CERCLIS Equivalent

Description: This database contains a listing of Sites where the presence of free product or any contaminant in surface water, groundwater, soil, sediment, or upon the land, are found in quantities or concentrations that exceed state regulations or in quantities or concentrations that may result in contaminated sediment. This subset also includes leaking underground storage tanks. This subset of sites are those that have not yet been updated as having been closed, and now have a status of Case Open.

Agency: Florida Department of Environmental Protection

Phone Number: 8502458705 Date last updated: 7/25/2016 Date last checked: 7/25/2016 Distance searched: 0.5 miles

Sites:

| Oitos. | | |
|----------------------------------|-------------------|--------|
| FLOWERS BAKING CO | MapID: <u>22</u> | Listed |
| BRAKE & MUFFLER AUTHORITY | MapID: <u>23</u> | Listed |
| SHELL-FIRST COAST ENERGY #3828 | MapID: <u>21</u> | Listed |
| MOBIL-HOLLYWOOD BLVD | MapID: <u>24</u> | Listed |
| DAVO AUTO CENTER | MapID: <u>18</u> | Listed |
| SUNOCO #0613-9968 | MapID: <u>17</u> | Listed |
| SHELL-FIRST COAST ENERGY #3829 | MapID: <u>16</u> | Listed |
| HOLLYWOOD CLEANERS - FORMER | MapID: <u>15</u> | Listed |
| HB 1000-18 LLC | MapID: <u>19</u> | Listed |
| HALLANDALE BEACH U-GAS | MapID: <u>20</u> | Listed |
| MARVINS CLEANERS | MapID: <u>402</u> | Listed |
| SUNSHINE #165 | MapID: <u>421</u> | Listed |
| CHEVRON #202665 | MapID: <u>436</u> | Listed |
| COCA-COLA REFRESHMENTS USA INC | MapID: <u>441</u> | Listed |
| PETROLEUM PRODUCTS CORP | MapID: <u>450</u> | Listed |
| PETROLEUM PRODUCTS CORP | MapID: <u>450</u> | Listed |
| KELSEY PROPERTY | MapID: <u>475</u> | Listed |
| RINKER MATERIALS-HOLLYWOOD STEEL | MapID: <u>494</u> | Listed |
| SUNSHINE #66 | MapID: <u>523</u> | Listed |
| CIRCLE K #8526 | MapID: <u>541</u> | Listed |
| FL DEPT OF TRANSPORTATION | MapID: <u>547</u> | Listed |
| | | |

800-377-2430 www.RecCheck.com Page 997 2104680573



Controls-FL

Institutional Controls and Engineering Controls

Category: State/Tribal Inst/Eng Controls

Description: This database contains a listing of sites listed in the department's Institutional Controls Registry (ICR). Information includes control type, contaminant, and date control was recorded. Engineering

controls are also in data if available.

Agency: Florida Department of Environmental Protection

Phone Number: 8502458705

Date last updated: 12/19/2016

Date last checked: 12/8/2016

Distance searched: 0.5 miles

Sites:

HARBOUR COVE ASSOCIATES MapID: 27 Listed SHORELINE FOUNDATIONS MapID: 25 Listed GALLO MARBLE ENTERPRISES INC MapID: 26 Listed STEVE'S TRANSMISSIONS OF HOLLYWOOD, INC MapID: 533 Listed

Controls-RCRA-US

Federal RCRA with Controls

Category: Federal Inst/Eng Controls

Description: This database contains RCRA facilities that have Inst/Eng Controls placed on them as

identified by the EPA.

Agency: United States Environmental Protection Agency

Phone Number: 8004249346 Date last updated: 1/9/2017 Date last checked: 1/4/2017 Distance searched: 0.5 miles

Sites:

None Found

Controls-US

Controls List

Category: Federal Inst/Eng Controls

Description: This database contains a listing of Voluntary Action Program Sites with Engineering Controls and/or Institutional Controls placed on them and were identified by the Environmental Protection Agency.

Agency: United States Environmental Protection Agency

Phone Number: 8004249346
Date last updated: 9/13/2016
Date last checked: 1/31/2017
Distance searched: 0.5 miles

Sites:

800-377-2430 <u>www.RecCheck.com</u> Page 998 2104680573



None Found

County-AST-FL

Aboveground Storage Tanks Category: State/Tribal UST

Description: This database contains Aboveground Storage Tanks reported by county agencies in Florida.

The following is contact information for the respective counties:

Broward: (954) 519-1260

Agency: Local County Agencies Phone Number: 7146698096 Date last updated: 11/30/2016 Date last checked: 11/18/2016 Distance searched: 0.25 miles

Sites:

| Sites. | | |
|---|-------------------|--------|
| McNicol Middle School | MapID: <u>30</u> | Listed |
| City Of Hollywood-Fire Station #31 | MapID: <u>33</u> | Listed |
| WKIS Main Transmitter Plant | MapID: <u>31</u> | Listed |
| City of Hollywood, Police Evidence Storage Facility | MapID: <u>28</u> | Listed |
| City of Hallandale I-95 Pump Station | MapID: <u>32</u> | Listed |
| City of Hollywood - Water Treatment Plant | MapID: <u>29</u> | Listed |
| Venture Corporate Center | MapID: <u>34</u> | Listed |
| City of Hollywood - City Hall | MapID: <u>406</u> | Listed |
| City of Hollywood - City Hall | MapID: <u>406</u> | Listed |
| City of Hollywood - Water Treatment Plant | MapID: <u>413</u> | Listed |
| City of Hollywood - WTP | MapID: <u>413</u> | Listed |
| City of Hollywood - WTP | MapID: <u>413</u> | Listed |
| City of Hollywood - Water Treatment Plant | MapID: <u>413</u> | Listed |
| City of Hollywood - WTP | MapID: <u>413</u> | Listed |
| City of Hollywood - Water Treatment Plant | MapID: <u>413</u> | Listed |
| City of Hollywood - Water Treatment Plant | MapID: <u>413</u> | Listed |
| City of Hollywood - Water Treatment Plant | MapID: <u>413</u> | Listed |
| City of Hollywood - WTP | MapID: <u>413</u> | Listed |
| City of Hollywood - Water Treatment Plant | MapID: <u>413</u> | Listed |
| City of Hollywood - Water Treatment Plant | MapID: <u>413</u> | Listed |
| City of Hollywood - Water Treatment Plant | MapID: <u>413</u> | Listed |
| City of Hollywood - WTP | MapID: <u>413</u> | Listed |
| City of Hollywood - WTP | MapID: <u>413</u> | Listed |
| City of Hollywood - WTP | MapID: <u>413</u> | Listed |
| City of Hollywood - Water Treatment Plant | MapID: <u>413</u> | Listed |
| City of Hollywood - WTP | MapID: <u>413</u> | Listed |
| City of Hollywood - Water Treatment Plant | MapID: <u>413</u> | Listed |
| City of Hollywood - WTP | MapID: <u>413</u> | Listed |
| City of Hollywood - WTP | MapID: <u>413</u> | Listed |
| City of Hollywood - WTP | MapID: <u>413</u> | Listed |
| City of Hollywood - WTP | MapID: <u>413</u> | Listed |
| | | |

800-377-2430 <u>www.RecCheck.com</u> Page 999 2104680573



| Seneca - Building D | MapID: 424 Listed | |
|--|--------------------------|--|
| Tropical Asphalt Products Corporation | MapID: <u>431</u> Listed | |
| Tropical Asphalt Products Corporation | MapID: <u>431</u> Listed | |
| Tropical Asphalt Products Corporation | MapID: <u>431</u> Listed | |
| Tropical Asphalt Products Corporation | MapID: <u>431</u> Listed | |
| Tropical Asphalt Products Corporation | MapID: <u>431</u> Listed | |
| Tropical Asphalt Products Corporation | MapID: <u>431</u> Listed | |
| Tropical Asphalt Products Corporation | MapID: 431 Listed | |
| Tropical Asphalt Products Corporation | MapID: 431 Listed | |
| Tropical Asphalt Products Corporation | MapID: 431 Listed | |
| Tropical Asphalt Products Corporation | MapID: 431 Listed | |
| Tropical Asphalt Products Corporation | MapID: 431 Listed | |
| Tropical Asphalt Products Corporation | MapID: 431 Listed | |
| Tropical Asphalt Products Corporation | MapID: 431 Listed | |
| Tropical Asphalt Products Corporation | MapID: 431 Listed | |
| Tropical Asphalt Products Corporation | MapID: <u>431</u> Listed | |
| Coca-Cola Enterprises, Inc. | MapID: 441 Listed | |
| Clear Channel Radio / Trinity Tower Location | MapID: 454 Listed | |
| American Ambulance | MapID: 457 Listed | |
| Town of Pembroke Park-SW. P. SCarolina ST & P. | MapID: <u>467</u> Listed | |
| Publix Super Markets, Inc. #0432 | MapID: <u>472</u> Listed | |
| Local 10 - WPLG TV | MapID: <u>476</u> Listed | |
| Banaszak Concrete Corp. | MapID: 500 Listed | |
| Banaszak Concrete Corp. | MapID: 500 Listed | |
| HTS Towing & Recovery | MapID: <u>503</u> Listed | |
| City of Hollywood - LS W-27 | MapID: <u>509</u> Listed | |
| City of Hallandale Beach - Public Works | MapID: <u>519</u> Listed | |
| | | |

County-Landfills-FL

Florida Landfills

Category: State/Tribal Landfill/Solid Waste

Description: This database contains landfills reported by the county agencies in Florida. The following is

contact information for the respective counties:

Palm Beach: 561-640-4000 Agency: Local County Agencies Phone Number: 7146698096 Date last updated: 10/22/2015 Date last checked: 10/6/2015 Distance searched: 0.5 miles

Sites:

None Found

County-Others-FL Various County Files



Category: State/Tribal ASTM Other

Description: This database contains facilities reported by county agencies in Florida. The following is

contact information for the respective counties:

Alachua: (352) 264-6806 Miami-Dade: (305) 372-6789 Broward: (954) 519-1260

Agency: Local County Agencies
Phone Number: 7146698096
Date last updated: 12/1/2016
Date last checked: 11/18/2016
Distance searched: 0.25 miles

Sites:

| Finishing Touch Paint & Body Shop Corp., The | MapID: <u>98</u> | Listed |
|--|-------------------|------------|
| Racetrac Station #491 | MapID: <u>47</u> | Listed |
| Westar | MapID: <u>48</u> | Listed |
| Advanced Systems, Inc. | MapID: <u>54</u> | Listed |
| Brake Kingdom | MapID: <u>66</u> | Listed |
| Cycle Race Tek, Inc. | MapID: <u>88</u> | Listed |
| Hallandale Auto Center, Inc. | MapID: <u>46</u> | Listed |
| Miami Herald Publishing Company | MapID: <u>45</u> | Listed |
| T-Mobile USA, Inc - Omid Corp | MapID: <u>50</u> | Listed |
| Speed Injected, Inc. | MapID: <u>69</u> | Listed |
| Global Supply Company, Inc. | MapID: <u>36</u> | Listed |
| T-Mobile USA, Inc - Omnipoint Switch Office | MapID: <u>106</u> | Listed |
| Goodyear Tire & Rubber Company #2544 | MapID: <u>65</u> | Listed |
| James Lanier Education Center | MapID: <u>126</u> | Listed |
| Megacenter Hallandale-SPEC SPACE | MapID: <u>58</u> | Listed |
| Florida Waterproofing Supply, Inc. | MapID: <u>77</u> | Listed |
| Hardee's Tire | MapID: <u>43</u> | Listed |
| Stevens Auto Service Center | MapID: <u>70</u> | Listed |
| Florida State Recycling Center | MapID: <u>76</u> | Listed |
| Mercedes Service Center | MapID: <u>74</u> | Listed |
| T-Mobile - 6MD1459C | MapID: <u>73</u> | Listed |
| World Best Dry Cleaning Services | MapID: <u>71</u> | Listed |
| Hunter Photographic Services, Inc. | MapID: <u>62</u> | Listed |
| Budget Equipment Rental | MapID: <u>44</u> | Listed |
| Family Tire Distributors | MapID: <u>59</u> | Listed |
| Sunshine #30030 | MapID: <u>61</u> | Listed |
| 3101 Realty Corp. | MapID: <u>38</u> | NOV Issued |
| Hollywood Woodwork, Inc. | MapID: <u>72</u> | Listed |
| Richard Danvers Automotive, Inc. | MapID: <u>63</u> | Listed |
| MetroPCS (MIA628SW220) T-Mobile Hallandale | MapID: <u>83</u> | Listed |
| CITGO DAVID | MapID: <u>87</u> | Listed |
| Kosher Motors | MapID: <u>56</u> | Listed |
| Kandyland Kustom's LLC | MapID: <u>40</u> | Listed |
| Fine Decorators, Inc. | MapID: <u>67</u> | Listed |
| Gifted Touch Body Shop, LLC | MapID: <u>55</u> | Listed |

800-377-2430 <u>www.RecCheck.com</u> Page 1001 2104680573



| T-Mobile - 6FB1169B | MapID: <u>75</u> | Listed |
|---|-------------------|-------------|
| Complete Auto Body Repairs, Inc. | MapID: <u>57</u> | Listed |
| Racetrac Petroleum, Inc. | MapID: <u>37</u> | |
| | • | |
| AAA AIR CONDITIONING & REFRIGERATION, INC. | MapID: <u>127</u> | |
| Advance Auto Parts #9479 | MapID: <u>86</u> | |
| Environmental Consulting & Technology, Inc. | MapID: <u>89</u> | Closed |
| Doors Unlimited, Inc. | MapID: 64 | Listed |
| Electrohydraulic Machinery Company | MapID: <u>104</u> | |
| | MapID: 102 | |
| Butch Stokes Automotive, Inc. | | |
| HALLANDALE SWITCH FACILIT | MapID: <u>101</u> | |
| GALLO MARBLE ENTERPRISES | MapID: <u>100</u> | |
| CRANE CAMS INC | MapID: <u>51</u> | Listed |
| SHELL PAL CAP | MapID: <u>96</u> | |
| Hollywood Woodwork, Inc. | MapID: <u>94</u> | |
| · · · · · · · · · · · · · · · · · · · | • | |
| MetroPCS (MIA431SW105) | MapID: <u>91</u> | |
| Sprint Nextel FL 1666-Sunset & I-95 | MapID: <u>113</u> | |
| SLM ENGINEERING, INC. | MapID: <u>124</u> | Listed |
| COMFORT COOL, INC. | MapID: <u>118</u> | Listed |
| AMOCO #497 | MapID: <u>114</u> | |
| ECOL #9827 | MapID: <u>139</u> | |
| CHEVRON | MapID: <u>103</u> | |
| | • | |
| SHELL RADERSTORF'S | MapID: <u>80</u> | |
| Former Aristocrat Cleaners | MapID: <u>92</u> | |
| FLOWERS BAKING CO | MapID: <u>117</u> | Listed |
| DAVO AUTO CENTER | MapID: <u>82</u> | Listed |
| SHELL PAL CAP | MapID: <u>108</u> | Listed |
| Platinum Autocollision Center Corp. | MapID: <u>125</u> | |
| 3325 Hollywood Boulevard Building | MapID: <u>41</u> | |
| • | • | |
| Copo Paint & Body Shop, Inc. | MapID: <u>53</u> | |
| Orkin Exterminating Company | MapID: <u>42</u> | |
| SEGUNDO R. MIRABAL | MapID: <u>60</u> | Listed |
| Signtex Imaging of Florida | MapID: <u>85</u> | Listed |
| Fastcat Marine | MapID: <u>90</u> | Listed |
| Champion Collision & Refinishing | MapID: <u>105</u> | |
| Ital-Auto Services, Inc. | MapID: <u>78</u> | Listed |
| ALASKA BREEZE CORP. | • | |
| | MapID: <u>68</u> | Listed |
| Sprint MI73XC058-Lone Pine/Hallandale | MapID: <u>123</u> | Listed |
| Father & Sons Moving & Storage | MapID: <u>131</u> | Listed |
| Hollywood Animal Hospital, P.A. | MapID: <u>81</u> | Listed |
| Orion Pembroke | MapID: <u>132</u> | Listed |
| New Cingular Wireless #22567 Presidents FL65 | MapID: <u>138</u> | Listed |
| Golden Hands of Pembroke, Inc. | MapID: <u>49</u> | Listed |
| | • | |
| City Of Hollywood-Fire Station #31 | MapID: <u>140</u> | Listed |
| Mechanic Masters, Inc. | MapID: <u>141</u> | Listed |
| Amin's Auto Center, Inc. | MapID: <u>122</u> | Listed |
| Hollywood, Police Dept | MapID: <u>79</u> | Listed |
| City of Hollywood, Police Evidence Storage Facility | MapID: <u>95</u> | Listed |
| , i j 111, 1110 = 1110 = 110 oto oto oto oto | - I · <u></u> | |



| City of Hallandale I-95 Pump Station | MapID: <u>119</u> | Listed |
|--|-------------------|--------|
| Sungraf, Inc. | MapID: <u>39</u> | Listed |
| Pacific Coast Services, LLC | MapID: <u>35</u> | Listed |
| Hallandale Complete Auto, Inc. | MapID: <u>128</u> | |
| Hallandale Artificial Kidney Center | MapID: <u>135</u> | |
| McNicol Middle School | MapID: <u>111</u> | |
| Auto Clinic of South Florida | MapID: <u>111</u> | Listed |
| Partners Petroleum Hallandale Beach Corp. | MapID: <u>84</u> | |
| Pembroke Auto & Truck Service, Inc. | MapID: <u>110</u> | |
| | MapID: <u>109</u> | |
| Microfilm Depot, The | | |
| Great Bear Auto Center | MapID: 116 | |
| WKIS Main Transmitter Plant | MapID: <u>112</u> | |
| Venture Corporate Center | MapID: <u>99</u> | |
| Michel Auto Repairs, Inc. | MapID: <u>52</u> | Listed |
| Marathon- Hollywood #590 | MapID: <u>93</u> | |
| Davis Tours & Bus Charter | MapID: <u>107</u> | |
| Amerika - OJ Gas Corporation | MapID: <u>115</u> | |
| Amoco, Hallandale | MapID: <u>130</u> | |
| Just Rite Cleaners/World Best Dry Cleaners | MapID: <u>120</u> | |
| Pembroke Park Shell (Giant #177) | MapID: <u>137</u> | Listed |
| KBF of South Florida, Inc. | MapID: <u>146</u> | Listed |
| Microfilm Depot, The | MapID: <u>145</u> | Listed |
| Euro International Mfg., Inc. | MapID: <u>144</u> | Listed |
| FCE #3826 | MapID: <u>143</u> | Listed |
| FCE #3824 | MapID: <u>142</u> | Listed |
| A & B Recycling, Inc. | MapID: <u>129</u> | Listed |
| Brake And Muffler Authority | MapID: <u>136</u> | Listed |
| Shell, Iste, IncFCE #3828 | MapID: <u>133</u> | |
| FCE #3829 - Shell Gascom, Inc | MapID: <u>134</u> | |
| New Cingular Wireless EOEX | MapID: <u>121</u> | |
| Mark's Body Shop, Inc. | MapID: <u>397</u> | |
| Bob's Barricades | MapID: <u>398</u> | |
| Marc Industries, Inc. | MapID: <u>398</u> | Listed |
| Electro Hydraulic Machinery Company | MapID: <u>399</u> | Listed |
| Interstate Batteries | MapID: <u>400</u> | Listed |
| 7-Eleven Store #25077 | MapID: <u>400</u> | Listed |
| Marvin's Cleaners | MapID: <u>401</u> | Listed |
| | • | |
| MARVINS CLEANERS | MapID: 402 | Listed |
| MARVINS CLEANERS | MapID: <u>402</u> | Listed |
| El Camino Auto Service | MapID: <u>404</u> | Listed |
| A Florida Radiator Service, Inc. | MapID: <u>405</u> | Listed |
| Eurodreams, Inc. | MapID: <u>405</u> | Listed |
| Chuck's Paint & Body Shop, Inc. | MapID: <u>405</u> | Listed |
| Carlos D Caprirolo | MapID: <u>405</u> | Listed |
| Osborne Automotive | MapID: <u>405</u> | Listed |
| City of Hollywood - City Hall | MapID: <u>406</u> | Listed |
| MetroPCS (FL801SW502) Hollywood City Hall | MapID: <u>406</u> | Listed |
| | | |



| Bird Depot, Inc. | MapID: <u>407</u> | Listed |
|---|--|--------|
| Tan Printing, Inc. | MapID: <u>408</u> | Listed |
| Asphalt Seal Coating Products | MapID: <u>409</u> | Listed |
| Heico Aerospace Corporation | MapID: <u>411</u> | Listed |
| City of Hollywood - Water Treatment Plant | MapID: <u>413</u> | Listed |
| Jiffy Lube #0634 | MapID: <u>416</u> | Listed |
| Pembroke Park Recycling & Transfer | MapID: <u>418</u> | Listed |
| Town of Pembroke Park MLS | MapID: <u>419</u> | Listed |
| AMOCO OIL CO | MapID: <u>421</u> | Listed |
| Marathon #165 | MapID: <u>421</u> | Listed |
| AMO Group, Inc. | MapID: <u>421</u> | Closed |
| Filpak, Inc. | MapID: <u>422</u> | Listed |
| SHORELINE FOUNDATION INC | MapID: <u>423</u> | Listed |
| SHORELINE FOUNTAINS INC | MapID: 423 | Listed |
| Cusano's Bakery | MapID: <u>424</u> | Listed |
| Seneca - Building D | MapID: <u>424</u> | Listed |
| Xtreme Bumper To Bumper | MapID: <u>425</u> | Listed |
| Cottman Transmission | MapID: <u>426</u> | Listed |
| Prestige Mercedes Services, Inc. | MapID: <u>426</u> | Listed |
| U-Fix-It of Pembroke Park, Inc. | MapID: <u>426</u> | Listed |
| Gold Coast Chemical Products | MapID: <u>420</u> | Listed |
| Tropical Asphalt Products Corporation | MapID: <u>427</u> | Listed |
| TDI Millwork, Inc. | MapID: <u>431</u> | Listed |
| MRI of South Broward | MapID: <u>434</u> | Listed |
| EXXON #4-5278 DYER'S | MapID: <u>434</u> | Listed |
| Pro Wash and Car Detailing | MapID: <u>436</u> | Listed |
| Courthouse Chevron | MapID: <u>436</u> | Listed |
| South Park Marathon/South Park Auto Repair | • | Listed |
| RJ Transmission Center | MapID: <u>437</u> MapID: <u>440</u> | |
| | | Listed |
| Coca-Cola Enterprises, Inc. | MapID: <u>441</u> | |
| Town of Pembroke Park Lift Station #19 | MapID: <u>441</u> | Listed |
| COCA-COLA BOTTLING | MapID: 441 | |
| A. F. Petti, M.D., P.A., F.A.C.S. | MapID: <u>442</u> | Listed |
| Wilkirk, LLC | MapID: <u>444</u> | Listed |
| SPARKLE CORPORATION | MapID: 445 | Listed |
| Coca-Cola Refreshments USA, Inc. Seneca | MapID: 446 | Listed |
| Environmental Products of Florida Corporation | MapID: <u>447</u> | Listed |
| SeaKing, Inc. | MapID: <u>449</u> | Listed |
| PETROLEUM PRODUCTS CORP | MapID: <u>450</u> | Listed |
| PETROLEUM PRODUCTS CORP | MapID: <u>450</u> | Listed |
| Mark's Auto Body Shop, Inc. | MapID: <u>451</u> | Listed |
| DESIGN REFRIGERATION & A/C COMPANY | MapID: <u>453</u> | Listed |
| Clear Channel Radio / Trinity Tower Location | MapID: <u>454</u> | Listed |
| Sprint Nextel FL 1832-Pembroke Park | MapID: <u>454</u> | Listed |
| City of Hallandale - Johnson Park | MapID: <u>455</u> | Listed |
| Interstate Batteries of Fort Lauderdale | MapID: <u>456</u> | Listed |
| American Ambulance | MapID: <u>457</u> | Listed |



| Atlantic Generator Service | MapID: <u>458</u> | Listed |
|---|---------------------|--------|
| City of Hollywood, David Park Tennis Center | MapID: <u>459</u> | Listed |
| New Cingular Wireless #16087 Orangebrook | MapID: <u>460</u> | Listed |
| HD Supply Facilities Maintenance | MapID: <u>461</u> | Listed |
| Anchor Towing & Marine Transport of Brow., Inc. | MapID: <u>462</u> | Closed |
| Anchor Towing & Marine Transport of Brow., Inc. | MapID: <u>462</u> | Listed |
| Patent Construction Systems | MapID: <u>463</u> | Listed |
| Hallandale High | MapID: <u>464</u> | Listed |
| • | • | |
| Sook Paint & Body Shop | MapID: 465 | Listed |
| Aventura Automotive, Inc. | MapID: <u>466</u> | Listed |
| Town of Pembroke Park-SW. P. SCarolina ST & P. | MapID: <u>467</u> | Listed |
| Federation Plaza | MapID: <u>469</u> | Listed |
| Broward County South Regional Courthouse | MapID: <u>470</u> | Listed |
| Pan American Aromatics | MapID: <u>471</u> | Listed |
| SUPREME REFRIGERATION | MapID: <u>471</u> | Listed |
| Target #0877 | MapID: <u>472</u> | Listed |
| Publix Super Markets, Inc. #0432 | MapID: <u>472</u> | Listed |
| New Cingular Wireless EOES-20 | MapID: <u>473</u> | Listed |
| Verizon Wireless - Cargo Properties Building | MapID: <u>473</u> | Listed |
| Sprint MI60XC218-Union Planters Bank | MapID: <u>473</u> | Listed |
| Regions Bank Building | MapID: <u>473</u> | Listed |
| HOLLYWOOD INCINERATOR & A | MapID: <u>474</u> | Listed |
| Broward County WWS Hollywood Interconnect | MapID: <u>474</u> | Listed |
| City of Hollywood - Fleet Management | MapID: <u>474</u> | Listed |
| Care Auto Paint and Body | MapID: <u>475</u> | Listed |
| ALL WEATHER CONTROL, INC | MapID: <u>475</u> | Listed |
| Local 10 - WPLG TV | MapID: <u>476</u> | Listed |
| Town of Pembroke Park -SW 25 ST. S.W. P. S. | MapID: <u>478</u> | Listed |
| Tri County Pump & Motor Co., LLC | MapID: <u>478</u> | Listed |
| · · · · · · · · · · · · · · · · · · · | | |
| CVS Pharmacy #5142 | MapID: <u>479</u> | Listed |
| Elegance Finishing Shop, Inc. | MapID: 480 | Listed |
| Sprint MI03XC060-Center Court | MapID: <u>481</u> | Listed |
| Walgreens #2443 | MapID: <u>482</u> | Listed |
| REEVE AIR CONDITIONING, INC. | MapID: <u>486</u> | Listed |
| TOTAL APPLIANCE & A/C REPAIR | MapID: <u>488</u> | Listed |
| Total Appliance & Air Conditioning Repairs, Inc. | MapID: <u>488</u> | Listed |
| Dovetail Designs, Inc. | MapID: <u>489</u> | Listed |
| A J Sparkle Cleaners | MapID: <u>492</u> | Listed |
| MACK INDUSTRIES INC, HOL | MapID: <u>494</u> | Listed |
| Classic/Prime, Inc. | MapID: <u>494</u> | Listed |
| R.B.T.M. SERVICES | MapID: <u>496</u> | Listed |
| SCORPION INSTALLATION & SERVICE | MapID: <u>498</u> | Listed |
| CARLOS G. ZUBATA | MapID: <u>499</u> | Listed |
| Banaszak Concrete Corp. | MapID: <u>500</u> | Listed |
| Winsted Thermographers, Inc. | MapID: <u>501</u> | Listed |
| City of Hallandale Beach - L.S. # 13 (Wastewater) | MapID: <u>502</u> | Listed |
| HTS Towing & Recovery | MapID: <u>503</u> | Listed |
| The forming a recovery | 1414pib. <u>303</u> | LIGIOU |



| U.S. Technology & Science-Real Estate Corp. | MapID: <u>504</u> | Listed |
|---|---------------------|------------|
| Sunset Club Lease | MapID: <u>506</u> | Listed |
| Allied Building Products | MapID: <u>508</u> | Listed |
| City of Hollywood - LS W-27 | MapID: <u>509</u> | Listed |
| Orangebrook Country Club | MapID: <u>510</u> | Listed |
| OJUS DUMP YOUTH COMPLEX & MAINTENANCE | MapID: <u>512</u> | Listed |
| IVES ESTATES PARK (OJUS) MONITORING | MapID: <u>512</u> | Listed |
| OJUS DUMP-AMMONIA BOUNDARY REMEDIATION | l MapID: <u>513</u> | Listed |
| Town of Pembroke Park-SW. P. SPk. Rd. & S.W. 24 | St. MapID: | 514 Listed |
| Pembroke Reconditioning & Storage Corporation | MapID: <u>515</u> | Listed |
| Euro Caribbean Auto Center | MapID: <u>515</u> | Listed |
| BOYLAN RAYMOND | MapID: <u>516</u> | Listed |
| Best Automotive Repair | MapID: <u>517</u> | Listed |
| Auto Tech Japan | MapID: <u>517</u> | Listed |
| 3801 Hollywood Boulevard, LLC | MapID: <u>518</u> | Closed |
| City of Hallandale Beach - Public Works | MapID: <u>519</u> | Listed |
| | | |

County-UST-FL

Underground Storage Tanks Category: State/Tribal UST

Description: This database contains Underground Storage Tanks reported by county agencies in Florida.

The following is contact information for the respective counties:

Broward: (954) 519-1260 Miami-Dade: (305)-372-6789 Agency: Local County Agencies Phone Number: 7146698096 Date last updated: 11/30/2016 Date last checked: 11/18/2016 Distance searched: 0.25 miles

Sites:

| <u>52</u> Listed |
|------------------|
| <u>51</u> Listed |
| 58 Listed |
| 54 Listed |
| 53 Listed |
| <u>12</u> Listed |
| <u>1</u> Listed |
| 53 Listed |
| 53 Listed |
| <u>12</u> Listed |
| 77 Listed |
| <u>19</u> Listed |
| <u>11</u> Listed |
| <u>12</u> Listed |
| 72 Listed |
| |

800-377-2430 <u>www.RecCheck.com</u> Page 1006 2104680573



2104680573

| James Lanier Education Center | MapID: <u>173</u> | Listed |
|---|---------------------|--------|
| WKIS Main Transmitter Plant | MapID: <u>174</u> | Listed |
| Partners Petroleum Hallandale Beach Corp. | MapID: <u>175</u> | Listed |
| Partners Petroleum Hallandale Beach Corp. | MapID: <u>175</u> | Listed |
| Marathon- Hollywood #590 | MapID: <u>176</u> | Listed |
| Amoco, Hallandale | MapID: <u>186</u> | Listed |
| Marathon- Hollywood #590 | MapID: <u>180</u> | Listed |
| Amoco, Hallandale | MapID: <u>161</u> | Listed |
| Amoco, Hallandale | MapID: <u>166</u> | Listed |
| Amoco, Hallandale | MapID: <u>164</u> | Listed |
| Marathon- Hollywood #590 | MapID: <u>182</u> | Listed |
| Marathon- Hollywood #590 | MapID: <u>185</u> | Listed |
| Amoco, Hallandale | MapID: <u>184</u> | Listed |
| Amoco, Hallandale | MapID: <u>184</u> | Listed |
| Amoco, Hallandale | MapID: <u>184</u> | Listed |
| City of Hollywood, Police Evidence Storage Facility | MapID: <u>154</u> | Listed |
| Amoco, Hallandale | MapID: <u>184</u> | Listed |
| Amoco, Hallandale | MapID: <u>184</u> | Listed |
| FCE #3824 | · — | Listed |
| FCE #3824 | MapID: 189 | |
| | MapID: 160 | Listed |
| FCE #3829 - Shell Gascom, Inc | MapID: 169 | Listed |
| Shell, Iste, IncFCE #3828 | MapID: <u>199</u> | Listed |
| FCE #3829 - Shell Gascom, Inc | MapID: <u>169</u> | Listed |
| FCE #3829 - Shell Gascom, Inc | MapID: <u>191</u> | Listed |
| Shell, Iste, IncFCE #3828 | MapID: <u>188</u> | Listed |
| Shell, Iste, IncFCE #3828 | MapID: <u>188</u> | Listed |
| FCE #3829 - Shell Gascom, Inc | MapID: <u>169</u> | Listed |
| FCE #3826 | MapID: <u>200</u> | Listed |
| FCE #3826 | MapID: <u>200</u> | Listed |
| Racetrac Station #491 | MapID: <u>148</u> | Listed |
| Shell, Iste, IncFCE #3828 | MapID: <u>165</u> | Listed |
| Racetrac Station #491 | MapID: <u>197</u> | Listed |
| FCE #3824 | MapID: <u>189</u> | Listed |
| FCE #3824 | MapID: <u>189</u> | Listed |
| Pembroke Park Shell (Giant #177) | MapID: <u>193</u> | Listed |
| FCE #3826 | MapID: <u>190</u> | Listed |
| Pembroke Park Shell (Giant #177) | MapID: <u>195</u> | Listed |
| Pembroke Park Shell (Giant #177) | MapID: 195 | Listed |
| FCE #3826 | MapID: <u>198</u> | Listed |
| FCE #3824 | MapID: <u>194</u> | Listed |
| FCE #3824 | MapID: <u>192</u> | Listed |
| FCE #3824 | MapID: <u>194</u> | Listed |
| Pacific Coast Services, LLC | MapID: <u>196</u> | Listed |
| Westar | MapID: <u>153</u> | Listed |
| Amoco, Hallandale | MapID: <u>133</u> | Listed |
| Amoco, Hallandale | MapID: <u>170</u> | Listed |
| Amoco, Hallandale | MapID: <u>160</u> | Listed |
| Amoo, Hallandale | ועומאוט. <u>101</u> | LISIGU |

800-377-2430



| Pacific Coast Services, LLC | MapID: <u>159</u> Listed |
|--|---------------------------------------|
| Pacific Coast Services, LLC | MapID: <u>156</u> Listed |
| Shell, Iste, IncFCE #3828 | MapID: <u>167</u> Listed |
| Amerika - OJ Gas Corporation | MapID: <u>168</u> Listed |
| Westar | MapID: <u>155</u> Listed |
| Westar | MapID: <u>157</u> Listed |
| Westar | MapID: <u>147</u> Listed |
| FCE #3829 - Shell Gascom, Inc | MapID: <u>169</u> Listed |
| Westar | MapID: <u>160</u> Listed |
| Westar | MapID: <u>151</u> Listed |
| Westar | MapID: <u>149</u> Listed |
| FCE #3829 - Shell Gascom, Inc | MapID: <u>169</u> Listed |
| FCE #3829 - Shell Gascom, Inc | MapID: 169 Listed |
| Westar | MapID: 183 Listed |
| FCE #3826 | MapID: 200 Listed |
| FCE #3826 | MapID: 200 Listed |
| Racetrac Station #491 | MapID: 181 Listed |
| Westar | MapID: 155 Listed |
| 7-Eleven Store #25077 | MapID: 401 Listed |
| 7-Eleven Store #25077 | MapID: 401 Listed |
| 7-Eleven Store #25077 | MapID: 401 Listed |
| 7-Eleven Store #25077 | MapID: 401 Listed |
| 7-Eleven Store #25077 | MapID: 401 Listed |
| 7-Eleven Store #25077 | MapID: 401 Listed |
| 7-Eleven Store #25077 7-Eleven Store #25077 | MapID: 401 Listed MapID: 401 Listed |
| | · |
| City of Hollywood - Water Treatment Plant | · · · · · · · · · · · · · · · · · · · |
| City of Hollywood - Water Treatment Plant | MapID: 413 Listed |
| Marathon #165 | MapID: 421 Listed |
| Marathon #165 | MapID: 421 Listed |
| Marathon #165 | MapID: <u>421</u> Listed |
| Marathon #165 | MapID: 421 Listed |
| Courthouse Chevron | MapID: 436 Listed |
| Courthouse Chevron | MapID: 436 Listed |
| Courthouse Chevron | MapID: <u>436</u> Listed |
| Courthouse Chevron | MapID: <u>436</u> Listed |
| Courthouse Chevron | MapID: <u>436</u> Listed |
| Courthouse Chevron | MapID: <u>436</u> Listed |
| Courthouse Chevron | MapID: <u>436</u> Listed |
| South Park Marathon/South Park Auto Repair | MapID: <u>437</u> Listed |
| South Park Marathon/South Park Auto Repair | MapID: <u>437</u> Listed |
| South Park Marathon/South Park Auto Repair | MapID: <u>437</u> Listed |
| South Park Marathon/South Park Auto Repair | MapID: <u>437</u> Listed |
| Wilkirk, LLC | MapID: <u>444</u> Listed |
| Broward County South Regional Courthouse | MapID: <u>470</u> Listed |
| City of Hollywood - Fleet Management | MapID: 474 Listed |
| City of Hollywood - Fleet Management | MapID: 474 Listed |
| City of Hollywood - Fleet Management | MapID: 474 Listed |
| 800-377-2430 <u>www.RecCheck.com</u> | Page 1008 2104680573 |



| City of Hollywood - Fleet Management | MapID: <u>474</u> | Listed |
|---|-------------------|--------|
| City of Hollywood - Fleet Management | MapID: <u>474</u> | Listed |
| City of Hollywood - Fleet Management | MapID: <u>474</u> | Listed |
| City of Hallandale Beach - Public Works | MapID: <u>519</u> | Listed |
| City of Hallandale Beach - Public Works | MapID: <u>519</u> | Listed |
| City of Hallandale Beach - Public Works | MapID: <u>519</u> | Listed |
| City of Hallandale Beach - Public Works | MapID: <u>519</u> | Listed |
| | | |

Debris-US

Debris Sites

Category: Federal Solid Waste

Description: This database contains the Torres Martinez Reservation Illegal dump sites reported by the

United States Environmental Protection Agency.

Agency: United States Environmental Protection Agency

Phone Number: 8004249346

Date last updated: Historical Database

Date last checked: N/A
Distance searched: 0.5 miles

Sites:

None Found

Del-HWS-FL

Delisted Superfund and State Funded Sites Category: State/Tribal CERCLIS Equivalent

Description: This database contains sites identified as

Federal and State Funded Waste Cleanup Sites that have been cleaned up as reported by the Florida

Department of Environmental Protection.

Agency: Florida Department of Environmental Protection

Phone Number: 8502458961
Date last updated: 12/19/2016
Date last checked: 12/13/2016
Distance searched: 0.5 miles

Sites:

None Found

Delisted-NPL-US

Delisted NPL Sites

Category: Federal Delisted NPL

Description: The Superfund Enterprise Management System (SEMS). The reports produced by SEMS contain information on the assessment and remediation of current hazardous waste sites. This database contains a listing of Delisted NPL sites. These are facilities that have been removed from the NPL list. The EPA may delete a final NPL site if it determines that no further response is required to protect human health or the environment.



Agency: United States Environmental Protection Agency

Phone Number: 8004249346
Date last updated: 1/13/2017
Date last checked: 1/10/2017
Distance searched: 1 mile

Sites:

None Found

ENF-Tanks-FL

Compliance and Enforcement Activity Category: State/Tribal ASTM Other

Description: This database contains the compliance and enforcement activity on tank facilities as reported

by the Florida Department of Environmental Protection. **Agency:** Florida Department of Environmental Protection

Phone Number: 8502452118

Date last updated: 12/19/2016

Date last checked: 12/9/2016

Distance searched: 1 mile

Sites:

| MapID: <u>218</u> | Listed |
|-------------------|---|
| MapID: <u>219</u> | Listed |
| MapID: <u>203</u> | Listed |
| MapID: <u>209</u> | Listed |
| MapID: <u>202</u> | Listed |
| MapID: <u>222</u> | Listed |
| MapID: <u>213</u> | Listed |
| MapID: <u>210</u> | Listed |
| MapID: <u>214</u> | Listed |
| MapID: <u>211</u> | Listed |
| MapID: <u>212</u> | Listed |
| MapID: <u>215</u> | Listed |
| MapID: <u>207</u> | Listed |
| MapID: <u>206</u> | Listed |
| PA MapID: | 208 Listed |
| MapID: <u>204</u> | Listed |
| MapID: <u>201</u> | Listed |
| MapID: <u>217</u> | Listed |
| MapID: <u>205</u> | Listed |
| MapID: <u>221</u> | Listed |
| MapID: <u>220</u> | Listed |
| MapID: <u>216</u> | Listed |
| MapID: <u>401</u> | Listed |
| MapID: <u>406</u> | Listed |
| MapID: <u>413</u> | Listed |
| MapID: <u>421</u> | Listed |
| MapID: <u>424</u> | Listed |
| | MapID: 219 MapID: 203 MapID: 209 MapID: 202 MapID: 213 MapID: 211 MapID: 214 MapID: 211 MapID: 211 MapID: 212 MapID: 215 MapID: 207 MapID: 206 PA MapID: 206 PA MapID: 201 MapID: 201 MapID: 201 MapID: 201 MapID: 201 MapID: 201 MapID: 217 MapID: 205 MapID: 221 MapID: 221 MapID: 221 MapID: 220 MapID: 221 MapID: 221 MapID: 221 MapID: 221 MapID: 221 MapID: 2401 MapID: 406 MapID: 413 MapID: 421 |

800-377-2430 <u>www.RecCheck.com</u> Page 1010 2104680573



| OLIEVIDONI IIOOOOOE | MID 406 | I to to all |
|--|--|--|
| CHEVRON #202665 | MapID: <u>436</u> | Listed |
| SUNOCO-SOUTH PARK | MapID: <u>437</u> | Listed |
| COCA-COLA REFRESHMENTS USA INC | MapID: <u>441</u> | Listed |
| CLEAR CHANNEL RADIO-TRNTY TWR LOCATION | MapID: <u>454</u> | Listed |
| AMERICAN AMBULANCE | MapID: <u>457</u> | Listed |
| | | |
| PEMBROKE PARK TOWN SWPS | MapID: <u>467</u> | |
| BROWARD CNTY-S REGIONAL COURTHOUSE | MapID: <u>470</u> | Listed |
| PUBLIX SUPER MARKET #432 | MapID: <u>472</u> | Listed |
| HOLLYWOOD CITY-CENTRAL FUELING | MapID: <u>474</u> | Listed |
| BANASZAK CONCRETE CORP | MapID: <u>500</u> | Listed |
| | | |
| HOLLYWOOD CITY LIFT STATION W-27 | MapID: <u>509</u> | Listed |
| HALLANDALE CITY - PUBLIC WORKS GARAGE | MapID: <u>519</u> | Listed |
| WESTWIND CONTRACTING INC | MapID: <u>522</u> | Listed |
| SUNSHINE #66 | MapID: <u>523</u> | Listed |
| HALLANDALE CITY WATER PLT | MapID: <u>525</u> | Listed |
| SPRINT COMM CO LP-PEMBROKE PK CABLE HEAI | MapID: <u>526</u> | Listed |
| | | |
| INTERNATIONAL PRINTING | MapID: <u>532</u> | Listed |
| WILSON TRUCKING CORP | MapID: <u>534</u> | Listed |
| RACETRAC #102 | MapID: <u>537</u> | Listed |
| CHEVRON-MASTERGAS | MapID: <u>538</u> | Listed |
| CEMEX - HOLLYWOOD READY-MIX | MapID: <u>539</u> | Listed |
| MEMORIAL REGIONAL HOSPITAL SOUTH | MapID: <u>540</u> | Listed |
| K-FOOD MART | | Listed |
| | MapID: <u>541</u> | |
| SHELL-FIRST COAST ENERGY #1819 | MapID: <u>543</u> | Listed |
| | • | |
| MEMORIAL REGIONAL-S BROWARD HOSPITAL DIS | ST MapID: | <u>549</u> Listed |
| MEMORIAL REGIONAL-S BROWARD HOSPITAL DIS JOE DIMAGGIO CHILDRENS HOSPITAL | • | <u>549</u> Listed |
| | ST MapID: MapID: <u>550</u> | 549 Listed Listed |
| JOE DIMAGGIO CHILDRENS HOSPITAL BROWARD SHERIFFS OFFICE FIRE RESCUE STA : | ST MapID: MapID: <u>550</u> #27 MapID: | 549 ListedListed551 Listed |
| JOE DIMAGGIO CHILDRENS HOSPITAL BROWARD SHERIFFS OFFICE FIRE RESCUE STA F FIRESTONE #1826-004340 | ST MapID: MapID: <u>550</u> #27 MapID: MapID: <u>552</u> | 549 Listed Listed 551 Listed Listed |
| JOE DIMAGGIO CHILDRENS HOSPITAL BROWARD SHERIFFS OFFICE FIRE RESCUE STA F FIRESTONE #1826-004340 FL DEPT OF TRANSPORTATION-N DADE MAINT | MapID: 550 #27 MapID: 552 MapID: 552 MapID: 553 | 549 Listed Listed 551 Listed Listed Listed |
| JOE DIMAGGIO CHILDRENS HOSPITAL BROWARD SHERIFFS OFFICE FIRE RESCUE STA F FIRESTONE #1826-004340 FL DEPT OF TRANSPORTATION-N DADE MAINT MEMORIAL MEDICAL OFFICE CTR | MapID: 550 #27 MapID: 552 MapID: 552 MapID: 553 MapID: 554 | 549 Listed Listed 551 Listed Listed Listed Listed Listed |
| JOE DIMAGGIO CHILDRENS HOSPITAL BROWARD SHERIFFS OFFICE FIRE RESCUE STAR FIRESTONE #1826-004340 FL DEPT OF TRANSPORTATION-N DADE MAINT MEMORIAL MEDICAL OFFICE CTR CUMBERLAND FARMS #1412 | MapID: 550 #27 MapID: 552 MapID: 552 MapID: 553 MapID: 554 MapID: 555 | 549 Listed Listed 551 Listed Listed Listed Listed Listed Listed Listed |
| JOE DIMAGGIO CHILDRENS HOSPITAL BROWARD SHERIFFS OFFICE FIRE RESCUE STAR FIRESTONE #1826-004340 FL DEPT OF TRANSPORTATION-N DADE MAINT MEMORIAL MEDICAL OFFICE CTR CUMBERLAND FARMS #1412 FIVE STAR PREMIER RESIDENCES OF HOLLYWOO | MapID: 550 #27 MapID: 552 MapID: 552 MapID: 553 MapID: 554 MapID: 555 DD MapID: | 549 Listed Listed 551 Listed Listed Listed Listed Listed Listed Listed |
| JOE DIMAGGIO CHILDRENS HOSPITAL BROWARD SHERIFFS OFFICE FIRE RESCUE STAR FIRESTONE #1826-004340 FL DEPT OF TRANSPORTATION-N DADE MAINT MEMORIAL MEDICAL OFFICE CTR CUMBERLAND FARMS #1412 | MapID: 550 #27 MapID: 552 MapID: 552 MapID: 553 MapID: 554 MapID: 555 DD MapID: | 549 Listed Listed 551 Listed Listed Listed Listed Listed Listed Listed |
| JOE DIMAGGIO CHILDRENS HOSPITAL BROWARD SHERIFFS OFFICE FIRE RESCUE STAR FIRESTONE #1826-004340 FL DEPT OF TRANSPORTATION-N DADE MAINT MEMORIAL MEDICAL OFFICE CTR CUMBERLAND FARMS #1412 FIVE STAR PREMIER RESIDENCES OF HOLLYWOO | MapID: 550 #27 MapID: 552 MapID: 552 MapID: 553 MapID: 554 MapID: 555 DD MapID: MapID: 557 | 549 Listed Listed 551 Listed Listed Listed Listed Listed Listed Listed 556 Listed Listed |
| JOE DIMAGGIO CHILDRENS HOSPITAL BROWARD SHERIFFS OFFICE FIRE RESCUE STAR FIRESTONE #1826-004340 FL DEPT OF TRANSPORTATION-N DADE MAINT MEMORIAL MEDICAL OFFICE CTR CUMBERLAND FARMS #1412 FIVE STAR PREMIER RESIDENCES OF HOLLYWOOD BP-SHERIDAN #605 7 ELEVEN STORE #34367 | MapID: 550 #27 MapID: 550 #27 MapID: 552 MapID: 553 MapID: 554 MapID: 555 DD MapID: MapID: 557 MapID: 557 MapID: 558 | 549 Listed Listed 551 Listed Listed Listed Listed Listed Listed Listed 556 Listed Listed Listed Listed |
| JOE DIMAGGIO CHILDRENS HOSPITAL BROWARD SHERIFFS OFFICE FIRE RESCUE STAR FIRESTONE #1826-004340 FL DEPT OF TRANSPORTATION-N DADE MAINT MEMORIAL MEDICAL OFFICE CTR CUMBERLAND FARMS #1412 FIVE STAR PREMIER RESIDENCES OF HOLLYWOOD BP-SHERIDAN #605 7 ELEVEN STORE #34367 HOLLYWOOD HILLS NURSING HOME | MapID: 550 #27 MapID: 550 #27 MapID: 552 MapID: 553 MapID: 554 MapID: 555 D MapID: 557 MapID: 558 MapID: 558 MapID: 559 | 549 Listed Listed 551 Listed Listed Listed Listed Listed Listed Listed 556 Listed Listed Listed Listed Listed Listed Listed Listed Listed |
| JOE DIMAGGIO CHILDRENS HOSPITAL BROWARD SHERIFFS OFFICE FIRE RESCUE STAR FIRESTONE #1826-004340 FL DEPT OF TRANSPORTATION-N DADE MAINT MEMORIAL MEDICAL OFFICE CTR CUMBERLAND FARMS #1412 FIVE STAR PREMIER RESIDENCES OF HOLLYWOOD BP-SHERIDAN #605 7 ELEVEN STORE #34367 HOLLYWOOD HILLS NURSING HOME GARIC AUTOBODY CO | MapID: 550 #27 MapID: 550 #27 MapID: 552 MapID: 553 MapID: 554 MapID: 555 DD MapID: 557 MapID: 558 MapID: 559 MapID: 560 | 549 Listed Listed 551 Listed Listed Listed Listed Listed Listed S56 Listed |
| JOE DIMAGGIO CHILDRENS HOSPITAL BROWARD SHERIFFS OFFICE FIRE RESCUE STAR FIRESTONE #1826-004340 FL DEPT OF TRANSPORTATION-N DADE MAINT MEMORIAL MEDICAL OFFICE CTR CUMBERLAND FARMS #1412 FIVE STAR PREMIER RESIDENCES OF HOLLYWOOD BP-SHERIDAN #605 7 ELEVEN STORE #34367 HOLLYWOOD HILLS NURSING HOME GARIC AUTOBODY CO HOLLYWOOD SHELL | MapID: 550 #27 MapID: 550 #27 MapID: 552 MapID: 553 MapID: 554 MapID: 555 D MapID: 557 MapID: 558 MapID: 559 MapID: 560 MapID: 561 | 549 Listed Listed 551 Listed |
| JOE DIMAGGIO CHILDRENS HOSPITAL BROWARD SHERIFFS OFFICE FIRE RESCUE STAR FIRESTONE #1826-004340 FL DEPT OF TRANSPORTATION-N DADE MAINT MEMORIAL MEDICAL OFFICE CTR CUMBERLAND FARMS #1412 FIVE STAR PREMIER RESIDENCES OF HOLLYWOOD BP-SHERIDAN #605 7 ELEVEN STORE #34367 HOLLYWOOD HILLS NURSING HOME GARIC AUTOBODY CO HOLLYWOOD SHELL BP HALLENDALE #588 | MapID: 550 #27 MapID: 550 #27 MapID: 552 MapID: 553 MapID: 554 MapID: 555 D MapID: 557 MapID: 558 MapID: 559 MapID: 560 MapID: 561 MapID: 562 | 549 Listed Listed 551 Listed |
| JOE DIMAGGIO CHILDRENS HOSPITAL BROWARD SHERIFFS OFFICE FIRE RESCUE STAR FIRESTONE #1826-004340 FL DEPT OF TRANSPORTATION-N DADE MAINT MEMORIAL MEDICAL OFFICE CTR CUMBERLAND FARMS #1412 FIVE STAR PREMIER RESIDENCES OF HOLLYWOOD BP-SHERIDAN #605 7 ELEVEN STORE #34367 HOLLYWOOD HILLS NURSING HOME GARIC AUTOBODY CO HOLLYWOOD SHELL | MapID: 550 #27 MapID: 550 #27 MapID: 552 MapID: 553 MapID: 554 MapID: 555 D MapID: 557 MapID: 558 MapID: 559 MapID: 560 MapID: 561 MapID: 562 MapID: 563 | 549 Listed Listed 551 Listed |
| JOE DIMAGGIO CHILDRENS HOSPITAL BROWARD SHERIFFS OFFICE FIRE RESCUE STAR FIRESTONE #1826-004340 FL DEPT OF TRANSPORTATION-N DADE MAINT MEMORIAL MEDICAL OFFICE CTR CUMBERLAND FARMS #1412 FIVE STAR PREMIER RESIDENCES OF HOLLYWOOD BP-SHERIDAN #605 7 ELEVEN STORE #34367 HOLLYWOOD HILLS NURSING HOME GARIC AUTOBODY CO HOLLYWOOD SHELL BP HALLENDALE #588 | MapID: 550 #27 MapID: 550 #27 MapID: 552 MapID: 553 MapID: 554 MapID: 555 D MapID: 557 MapID: 558 MapID: 559 MapID: 560 MapID: 561 MapID: 562 MapID: 563 | 549 Listed Listed 551 Listed |
| JOE DIMAGGIO CHILDRENS HOSPITAL BROWARD SHERIFFS OFFICE FIRE RESCUE STAR FIRESTONE #1826-004340 FL DEPT OF TRANSPORTATION-N DADE MAINT MEMORIAL MEDICAL OFFICE CTR CUMBERLAND FARMS #1412 FIVE STAR PREMIER RESIDENCES OF HOLLYWOOD BP-SHERIDAN #605 7 ELEVEN STORE #34367 HOLLYWOOD HILLS NURSING HOME GARIC AUTOBODY CO HOLLYWOOD SHELL BP HALLENDALE #588 AMERICAN WHIRLPOOL PRODUCTS | MapID: 550 MapID: 550 #27 MapID: 552 MapID: 553 MapID: 554 MapID: 555 D MapID: 555 D MapID: 557 MapID: 558 MapID: 559 MapID: 560 MapID: 561 MapID: 562 MapID: 563 MapID: 563 MapID: 565 | Listed |
| JOE DIMAGGIO CHILDRENS HOSPITAL BROWARD SHERIFFS OFFICE FIRE RESCUE STAR FIRESTONE #1826-004340 FL DEPT OF TRANSPORTATION-N DADE MAINT MEMORIAL MEDICAL OFFICE CTR CUMBERLAND FARMS #1412 FIVE STAR PREMIER RESIDENCES OF HOLLYWOOD BP-SHERIDAN #605 7 ELEVEN STORE #34367 HOLLYWOOD HILLS NURSING HOME GARIC AUTOBODY CO HOLLYWOOD SHELL BP HALLENDALE #588 AMERICAN WHIRLPOOL PRODUCTS LOCAL 10-WPLG TV HILLCREST HEALTH CARE & REHAB CTR | MapID: 550 MapID: 550 #27 MapID: 552 MapID: 553 MapID: 554 MapID: 555 D MapID: 557 MapID: 558 MapID: 559 MapID: 560 MapID: 561 MapID: 562 MapID: 563 MapID: 565 MapID: 565 MapID: 565 MapID: 565 MapID: 565 | Listed |
| JOE DIMAGGIO CHILDRENS HOSPITAL BROWARD SHERIFFS OFFICE FIRE RESCUE STAR FIRESTONE #1826-004340 FL DEPT OF TRANSPORTATION-N DADE MAINT MEMORIAL MEDICAL OFFICE CTR CUMBERLAND FARMS #1412 FIVE STAR PREMIER RESIDENCES OF HOLLYWOO BP-SHERIDAN #605 7 ELEVEN STORE #34367 HOLLYWOOD HILLS NURSING HOME GARIC AUTOBODY CO HOLLYWOOD SHELL BP HALLENDALE #588 AMERICAN WHIRLPOOL PRODUCTS LOCAL 10-WPLG TV HILLCREST HEALTH CARE & REHAB CTR UNITED PARCEL SERVICE | MapID: 550 #27 MapID: 550 #27 MapID: 552 MapID: 553 MapID: 554 MapID: 555 D MapID: 557 MapID: 558 MapID: 559 MapID: 560 MapID: 561 MapID: 562 MapID: 563 MapID: 565 MapID: 566 MapID: 566 MapID: 567 | Listed |
| JOE DIMAGGIO CHILDRENS HOSPITAL BROWARD SHERIFFS OFFICE FIRE RESCUE STAR FIRESTONE #1826-004340 FL DEPT OF TRANSPORTATION-N DADE MAINT MEMORIAL MEDICAL OFFICE CTR CUMBERLAND FARMS #1412 FIVE STAR PREMIER RESIDENCES OF HOLLYWOO BP-SHERIDAN #605 7 ELEVEN STORE #34367 HOLLYWOOD HILLS NURSING HOME GARIC AUTOBODY CO HOLLYWOOD SHELL BP HALLENDALE #588 AMERICAN WHIRLPOOL PRODUCTS LOCAL 10-WPLG TV HILLCREST HEALTH CARE & REHAB CTR UNITED PARCEL SERVICE ROOFS BY CHERRY | MapID: 550 #27 MapID: 550 #27 MapID: 552 MapID: 553 MapID: 554 MapID: 555 D MapID: 557 MapID: 558 MapID: 558 MapID: 560 MapID: 561 MapID: 562 MapID: 563 MapID: 565 MapID: 566 MapID: 567 MapID: 568 | Listed |
| JOE DIMAGGIO CHILDRENS HOSPITAL BROWARD SHERIFFS OFFICE FIRE RESCUE STAR FIRESTONE #1826-004340 FL DEPT OF TRANSPORTATION-N DADE MAINT MEMORIAL MEDICAL OFFICE CTR CUMBERLAND FARMS #1412 FIVE STAR PREMIER RESIDENCES OF HOLLYWOOD BP-SHERIDAN #605 7 ELEVEN STORE #34367 HOLLYWOOD HILLS NURSING HOME GARIC AUTOBODY CO HOLLYWOOD SHELL BP HALLENDALE #588 AMERICAN WHIRLPOOL PRODUCTS LOCAL 10-WPLG TV HILLCREST HEALTH CARE & REHAB CTR UNITED PARCEL SERVICE ROOFS BY CHERRY 7-ELEVEN FOOD STORE #34836 | MapID: 550 #27 MapID: 550 #27 MapID: 552 MapID: 553 MapID: 554 MapID: 555 D MapID: 557 MapID: 558 MapID: 559 MapID: 560 MapID: 561 MapID: 562 MapID: 563 MapID: 565 MapID: 565 MapID: 566 MapID: 567 MapID: 568 MapID: 568 MapID: 569 | Listed |
| JOE DIMAGGIO CHILDRENS HOSPITAL BROWARD SHERIFFS OFFICE FIRE RESCUE STAR FIRESTONE #1826-004340 FL DEPT OF TRANSPORTATION-N DADE MAINT MEMORIAL MEDICAL OFFICE CTR CUMBERLAND FARMS #1412 FIVE STAR PREMIER RESIDENCES OF HOLLYWOO BP-SHERIDAN #605 7 ELEVEN STORE #34367 HOLLYWOOD HILLS NURSING HOME GARIC AUTOBODY CO HOLLYWOOD SHELL BP HALLENDALE #588 AMERICAN WHIRLPOOL PRODUCTS LOCAL 10-WPLG TV HILLCREST HEALTH CARE & REHAB CTR UNITED PARCEL SERVICE ROOFS BY CHERRY 7-ELEVEN FOOD STORE #34836 CVS REGIONAL OFFICE #64 | MapID: 550 #27 MapID: 550 #27 MapID: 552 MapID: 553 MapID: 554 MapID: 555 D MapID: 555 D MapID: 557 MapID: 558 MapID: 559 MapID: 560 MapID: 561 MapID: 562 MapID: 563 MapID: 565 MapID: 565 MapID: 566 MapID: 567 MapID: 568 MapID: 569 MapID: 570 | Listed |
| JOE DIMAGGIO CHILDRENS HOSPITAL BROWARD SHERIFFS OFFICE FIRE RESCUE STARE FIRESTONE #1826-004340 FL DEPT OF TRANSPORTATION-N DADE MAINT MEMORIAL MEDICAL OFFICE CTR CUMBERLAND FARMS #1412 FIVE STAR PREMIER RESIDENCES OF HOLLYWOOD BP-SHERIDAN #605 7 ELEVEN STORE #34367 HOLLYWOOD HILLS NURSING HOME GARIC AUTOBODY CO HOLLYWOOD SHELL BP HALLENDALE #588 AMERICAN WHIRLPOOL PRODUCTS LOCAL 10-WPLG TV HILLCREST HEALTH CARE & REHAB CTR UNITED PARCEL SERVICE ROOFS BY CHERRY 7-ELEVEN FOOD STORE #34836 CVS REGIONAL OFFICE #64 3250 BLDG CORP | MapID: 550 #27 MapID: 550 #27 MapID: 552 MapID: 553 MapID: 554 MapID: 555 D MapID: 557 MapID: 557 MapID: 558 MapID: 560 MapID: 561 MapID: 562 MapID: 563 MapID: 565 MapID: 565 MapID: 566 MapID: 568 MapID: 569 MapID: 569 MapID: 570 MapID: 571 | Listed |
| JOE DIMAGGIO CHILDRENS HOSPITAL BROWARD SHERIFFS OFFICE FIRE RESCUE STAR FIRESTONE #1826-004340 FL DEPT OF TRANSPORTATION-N DADE MAINT MEMORIAL MEDICAL OFFICE CTR CUMBERLAND FARMS #1412 FIVE STAR PREMIER RESIDENCES OF HOLLYWOO BP-SHERIDAN #605 7 ELEVEN STORE #34367 HOLLYWOOD HILLS NURSING HOME GARIC AUTOBODY CO HOLLYWOOD SHELL BP HALLENDALE #588 AMERICAN WHIRLPOOL PRODUCTS LOCAL 10-WPLG TV HILLCREST HEALTH CARE & REHAB CTR UNITED PARCEL SERVICE ROOFS BY CHERRY 7-ELEVEN FOOD STORE #34836 CVS REGIONAL OFFICE #64 | MapID: 550 #27 MapID: 550 #27 MapID: 552 MapID: 553 MapID: 554 MapID: 555 D MapID: 555 D MapID: 557 MapID: 558 MapID: 559 MapID: 560 MapID: 561 MapID: 562 MapID: 563 MapID: 565 MapID: 565 MapID: 566 MapID: 567 MapID: 568 MapID: 569 MapID: 570 | Listed |



| BUONO EXPRESS OF USA | MapID: <u>573</u> | Listed |
|---|-------------------|--------|
| HILLCREST APTS | MapID: <u>574</u> | Listed |
| HILLCREST EAST NO. 20 | MapID: <u>575</u> | Listed |
| GULFSTREAM GARAGE | MapID: <u>576</u> | Listed |
| 7-ELEVEN FOOD STORE #24640-34 | MapID: <u>577</u> | Listed |
| ICON OFFICE BUILDING LLC | MapID: <u>578</u> | Listed |
| SUBWAY/SVC-FORMER | MapID: <u>579</u> | Listed |
| KINDRED HOSPITAL | MapID: <u>580</u> | Listed |
| RADIUS PROJECT MASTER ASSOC INC | MapID: <u>581</u> | Listed |
| MOBIL-HALLANDALE BCH | MapID: <u>582</u> | Listed |
| KELLEY CHEVROLET | MapID: <u>583</u> | Listed |
| MARDI GRAS RACETRACK & GAMING CENTER | MapID: <u>585</u> | Listed |
| HALLANDALE CITY- CITY HALL MUNICIPAL BLDG | MapID: <u>586</u> | Listed |
| AHMED CHEVRON #0202671 | MapID: <u>587</u> | Listed |
| SUNSHINE #372 | MapID: <u>588</u> | Listed |
| ACTUAL GAS STATION & AUTO REPAIRS | MapID: <u>589</u> | Listed |
| | | |

ERNS-US

Emergency Response Notification System

Category: Federal ERNS

Description: The primary function of the National Response Center is to serve as the sole national point of contact for reporting all oil, chemical, radiological, biological, and etiological discharges into the environment anywhere in the United States and its territories. This database contains a listing of discharge locations.

Agency: National Response Center

Phone Number: 8004248802 Date last updated: 3/9/2017 Date last checked: 1/10/2017 Distance searched: 0.063 miles

Sites:

| Name and provided by Assessed Course | Man ID: 004 | امامانا |
|---|-------------------|---------|
| Name not provided by Agency/Source | MapID: <u>224</u> | Listed |
| NEXT DOOR TO THE BELOW ADDRESS | MapID: <u>223</u> | Listed |
| Name not provided by Agency/Source | MapID: <u>413</u> | Listed |
| CITY OF HOLLYWOOD WATER TREATMENT PLANT | MapID: <u>413</u> | Listed |
| Name not provided by Agency/Source | MapID: <u>417</u> | Listed |
| Name not provided by Agency/Source | MapID: <u>417</u> | Listed |
| LAKESIDE BUSINESS PARK | MapID: <u>427</u> | Listed |
| Name not provided by Agency/Source | MapID: <u>428</u> | Listed |
| UNKNOWN SHEEN INCIDENT | MapID: <u>433</u> | Listed |
| Name not provided by Agency/Source | MapID: <u>441</u> | Listed |

FEMA-UST-US

FEMA Underground Storage Tanks



Category: Federal UST

Description: This database contains Federal Emergency Management Agency (FEMA) owned and

operated underground storage tanks. The report was published in 2006.

Agency: United States Environmental Protection Agency

Phone Number: 7036037165

Date last updated: Historical Database

Date last checked: N/A

Distance searched: 0.25 miles

Sites:

None Found

FFTANKS-FL

Federal Facilities Tanks
Category: State/Tribal UST

Description: This database contains Underground Storage Tanks that are located on Federal Facilities as

reported by the Florida Department of Environmental Protection.

Agency: Florida Department of Environmental Protection

Phone Number: 8502458841 Date last updated: 3/10/2017 Date last checked: 3/2/2017 Distance searched: 0.25 miles

Sites:

None Found

FTTS-ENF-US

FIFRA/TSCA Tracking System (FTTS) Enforcement Actions

Category: Federal ASTM Other

Description: The FIFRA/TSCA Tracking System (FTTS) is a regional system used to track compliance activities such as inspections, case review, enforcement actions taken, samples collected, and pesticide grants and cooperative agreement information. The compliance monitoring and enforcement activities are tracked from the time an inspector conducts (or schedules) an inspection until the time the case is closed or the enforcement action is settled. Specific legal citations include, but are not limited to: Federal Insecticide, Fungicide and Rodenticide Act (FIFRA), Toxic Substances Control Act (TSCA), and Emergency Planning and Community Right-to-Know Act (EPCRA).

Agency: United States Environmental Protection Agency

Phone Number: 2025642501

Date last updated: Historical Database

Date last checked: N/A

Distance searched: 0.063 miles

Sites:

SUPERIOR CLEANING SUPPLY ENTERPRISES, INC. MapID: 420 Listed

GWC-FL



Groundwater Contamination Areas

Category: State/Tribal ASTM Other

Description: The Ground Water Contamination Areas GIS layer is a statewide map showing the boundaries of delineated areas of known groundwater contamination pursuant to Chapter 62-524, F.A.C., New Potable Water Well Permitting In Delineated Areas. 38 Florida counties have been delineated primarily for the agricultural pesticide ethylene dibromide (EDB), and to a much lesser extent, volatile organic and petroleum contaminants. However, it does not represent all known sources of groundwater contamination for the state of Florida.

Agency: Florida Department of Environmental Protection

Phone Number: 8502458651 Date last updated: 1/12/2017 Date last checked: 1/12/2017 Distance searched: 1 mile

Sites:

Name not provided by Agency/Source MapID: A1 Listed

HillsboroughLF-FL

Hillsborough County Landfills Category: State/Tribal Solid Waste

Description: This database contains Hillsborough County odl permitted landfills and dump sites. Note, not

all sites are inlouded in this database.

Agency: Environmental Protection Commission of Hillsborough County

Phone Number: 8136272600 Date last updated: 12/12/2016 Date last checked: 12/12/2016 Distance searched: 1 mile

Sites:

None Found

Hist-Dumps-US

Dumps Inventory of 1985 Category: Federal Solid Waste

Description: This database contains Dumps as reported on the Inventory of Open Dumps from 1985. This

report was published by the Office of Solid Waste, EPA.

Agency: Environmental Protection Agency

Phone Number: 2025660200

Date last updated: Historical Database

Date last checked: N/A

Distance searched: 0.5 miles

Sites:

None Found

Hist-ENF-Tanks-FL



Enforcement Actions Data

Category: State/Tribal ASTM Other

Description: This database contains enforcement action data for past years as reported by the Florida

Department of Environmental Protection.

Agency: Florida Department of Environmental Protection

Phone Number: 8502452118

Date last updated: Historical Database

Date last checked: N/A
Distance searched: 1 mile

Sites: Suppose #0613-9968

| Jiles. | | |
|---|-------------------|--------|
| Sunoco #0613-9968 | MapID: <u>235</u> | Listed |
| Hb 1000-18 Llc | MapID: <u>236</u> | Listed |
| Five Brothers Llc | MapID: <u>228</u> | Listed |
| Shell-First Coast Energy #3826 | MapID: <u>238</u> | Listed |
| Shell-First Coast Energy #3824 | MapID: <u>240</u> | Listed |
| Sunshine #30030 | MapID: <u>239</u> | Listed |
| Hallandale Beach U-Gas | MapID: <u>234</u> | Listed |
| Shell-First Coast Energy #3829 | MapID: <u>230</u> | Listed |
| Shell-First Coast Energy #3828 | MapID: <u>241</u> | Listed |
| Hollywood City-Police Garage | MapID: <u>232</u> | Listed |
| Pembrook Radio Tower-Wkis | MapID: <u>233</u> | Listed |
| Orion Pembroke Llc | MapID: <u>226</u> | Listed |
| Brake & Muffler Authority | MapID: <u>229</u> | Listed |
| Giant #177 | MapID: <u>231</u> | Listed |
| Raywood Enterprises Llc | MapID: <u>237</u> | Listed |
| Bp Hollywood #590 | MapID: <u>225</u> | Listed |
| Racetrac #491 | MapID: <u>227</u> | Listed |
| 7-Eleven Food Store #25077-33 | MapID: <u>401</u> | Listed |
| Hollywood City Water Treatment Plant | MapID: <u>413</u> | Listed |
| Marathon Johnson St | MapID: <u>421</u> | Listed |
| Chevron #202665 | MapID: <u>436</u> | Listed |
| Sunoco-South Park | MapID: <u>437</u> | Listed |
| Coca-Cola Refreshments Usa Inc | MapID: <u>441</u> | Listed |
| Broward Cnty-S Regional Courthouse | MapID: <u>470</u> | Listed |
| Hollywood City-Central Fueling | MapID: <u>474</u> | Listed |
| Hollywood City Lift Station W-27 | MapID: <u>509</u> | Listed |
| Hallandale City - Public Works Garage | MapID: <u>519</u> | Listed |
| Sunshine #66 | MapID: <u>523</u> | Listed |
| International Printing | MapID: <u>532</u> | Listed |
| Wilson Trucking Corp | MapID: <u>534</u> | Listed |
| Genesis Business Usa Llc Dba Chevron | MapID: <u>538</u> | Listed |
| Cemex - Hollywood Ready-Mix | MapID: <u>539</u> | Listed |
| K-Food Mart | MapID: <u>541</u> | Listed |
| Shell-First Coast Energy #1819 | MapID: <u>543</u> | Listed |
| Memorial Regional-S Broward Hospital Dist | MapID: <u>549</u> | Listed |
| Broward Sheriffs Office Fire Rescue Sta #27 | MapID: <u>551</u> | Listed |
| FI Dept Of Transportation-N Dade Maint | MapID: <u>553</u> | Listed |
| | | |



| Cumberland Farms #1412 | MapID: <u>555</u> | Listed |
|--------------------------------------|-------------------|--------|
| Bp-Sheridan #605 | MapID: <u>557</u> | Listed |
| 7 Eleven Store #34367 | MapID: <u>558</u> | Listed |
| Garic Autobody Co | MapID: <u>560</u> | Listed |
| Hollywood Shell | MapID: <u>561</u> | |
| Bp Hallendale #588 | MapID: <u>562</u> | Listed |
| Master Craft Automotive | MapID: <u>564</u> | Listed |
| United Parcel Service | MapID: <u>567</u> | Listed |
| Roofs By Cherry | MapID: <u>568</u> | Listed |
| 7-Eleven Food Store #34836 | MapID: <u>569</u> | |
| Cvs Regional Office #64 | MapID: <u>570</u> | Listed |
| 3250 Bldg Corp | MapID: <u>571</u> | Listed |
| Broward Cnty-Topeekeegee Yugnee Park | MapID: <u>572</u> | Listed |
| Hillcrest Apts | MapID: <u>574</u> | Listed |
| Gulfstream Garage | MapID: <u>576</u> | Listed |
| 7-Eleven Food Store #24640-34 | MapID: <u>577</u> | Listed |
| Subway/Svc-Former | MapID: <u>579</u> | Listed |
| Kindred Hospital | MapID: <u>580</u> | |
| Mobil-Hallandale Bch | MapID: <u>582</u> | Listed |
| Angies Grove | MapID: <u>584</u> | Listed |
| Ahmed Chevron #0202671 | MapID: <u>587</u> | Listed |
| Sunshine #372 | MapID: <u>588</u> | |
| Tel-Aviv Holding Inc | MapID: <u>589</u> | |
| | | |

Hist-FL

Previously Listed Florida Sites

Category: ERS Supplemental Govt Sources

Description: ERS has compiled records that have been previously listed in other agency databases. When ERS updates an agency database, if there is a record that was in the older version but the record is not found in the newer version, it is put into this database. The site may have been completely removed, or there was a significant change in the record such as Name, ID, or Address. The information from the old listing is preserved in this database along with which database it was originally in, It is also possible that it was moved from one database to another such as a LUST Open site receiving closure and now being listed in the LUST Closed database.

Agency: Environmental Record Search (ERS)

Phone Number: 8003772430

Date last updated: Historical Database

Date last checked: N/A

Distance searched: 0.063 miles

Sites:

BP HOLLYWOOD #590 MapID: 249 Name Changed SUNOCO #0613-9968 MapID: 246 Address Changed HALLANDALE BEACH U-GAS MapID: 244 Address Changed RAYWOOD ENTERPRISES LLC MapID: 243 Name Changed FIRST COAST ENERGY #3826 MapID: 245 Name Changed

800-377-2430 www.RecCheck.com Page 1016 2104680573



| FIRST COAST ENERGY #3828 | MapID: <u>247</u> | Name Changed |
|--------------------------|-------------------|--------------|
| FIRST COAST ENERGY #3824 | MapID: <u>242</u> | Name Changed |
| FIRST COAST ENERGY #3829 | MapID: <u>248</u> | Name Changed |
| MARATHON JOHNSON ST | MapID: <u>421</u> | Name Changed |
| SUNOCO-SOUTH PARK | MapID: <u>437</u> | Name Changed |

Hist-ICR-FL

Institutional Controls and Engineering Controls

Category: State/Tribal Inst/Eng Controls

Description: This database contains a historical listing of sites from the Florida Department of Environmental Protection's Institutional Controls Registry (ICR). These were sites that were reported with

Institutional Controls from 1997 to 2005.

Agency: Florida Department of Environmental Protection

Phone Number: 8502458705

Date last updated: Historical Database

Date last checked: N/A
Distance searched: 0.5 miles

Sites:

HARBOUR COVE ASSOCIATES MapID: 250 Listed SHORELINE FOUNDATIONS MapID: 252 Listed GALLO MARBLE ENTERPRISES INC MapID: 251 Listed STEVE'S TRANSMISSIONS OF HOLLYWOOD, INC MapID: 533 Listed

Hist-ICR-FL

Institutional Controls and Engineering Controls

Category: State/Tribal Inst/Eng Controls

Description: This database contains a historical listing of sites from the Florida Department of Environmental Protection's Institutional Controls Registry (ICR). These were sites that were reported with

Institutional Controls from 1997 to 2005.

Agency: Florida Department of Environmental Protection

Phone Number: 8502458705

Date last updated: Historical Database

Date last checked: N/A

Distance searched: 0.5 miles

Sites:

HARBOUR COVE ASSOCIATES MapID: 250 Listed SHORELINE FOUNDATIONS MapID: 252 Listed GALLO MARBLE ENTERPRISES INC MapID: 251 Listed STEVE'S TRANSMISSIONS OF HOLLYWOOD, INC MapID: 533 Listed

Hist-SWF-FL



Solid Waste Facilities

Category: State/Tribal Landfill/Solid Waste

Description: This database contains a listing of Solid Waste Facilities as reported by the Florida Department of Environmental Protection. Some sites included on this data set are not included on the

SWF-FL database.

Agency: Florida Department of Environmental Protection

Phone Number: 8502458705

Date last updated: Historical Database

Date last checked: N/A Distance searched: 0.5 miles

Sites:

KING TIRES INC MapID: 253 INACTIVE(I)

ANSIN BLVD DUMP MapID: 254 CLOSED, NO GW MONITORING(J)

MapID: <u>418</u> PEMBROKE PARK RECYCLING AND TRANSFER ACTIVE(A)

NFA,NO FURTHER ACTION(F) DAVID PARK DUMP MapID: 459

INACTIVE(I) CITY OF HALLANDALE BEACH DDMS #1 MapID: 468

CITY OF HOLLYWOOD ASH INCINERATOR MapID: 474 CLOSED. WITH **GW**

MONITORING(K)

CITY OF HOLLYWOOD MapID: 474 INACTIVE(I) HALLANDALE BEACH DDMS MapID: 485 INACTIVE(I)

CITY OF HALLANDALE TRANSFER STATION MapID: 507 ACTIVE(A) CITY OF HALLANDALE BEACH MapID: 519 INACTIVE(I)

MapID: 520 A & B TIRES SERVICE, INC. INACTIVE(I) MapID: <u>527</u> **CLIFFORD HARVEY** REGISTERED(R)

FDOT SHERIDAN STREET PARK AND RIDE MapID: <u>528</u> INACTIVE(I)

MapID: 531 WASHINGTON STREET DUMP NFA,NO FURTHER ACTION(F) NFA,NO FURTHER ACTION(F) HALLANDALE BEACH DUMP MapID: 535 MapID: 536 CLOSED, WITH GW

CITY OF NORTH MIAMI BEACH OJUS LF

MONITORING(K)

LINCOLN PARK DEBRIS STAGING AREA MapID: 545 INACTIVE(I) FLORIDA DEPT. OF TRANSPORTATION MapID: <u>548</u> REGISTERED(R)

Hist-US-EC

Engineering Controls Sites List Category: Federal Inst/Eng Controls

Description: This database contains a listing of Voluntary Action Program Sites with Engineering Controls

placed on them and were identified by the Environmental Protection Agency.

Agency: Environmental Protection Agency

Phone Number: 8004249346

Date last updated: Historical Database

Date last checked: N/A Distance searched: 0.5 miles

Sites:

None Found



Hist-US-IC

Sites with Institutional Controls
Category: Federal Inst/Eng Controls

Description: This database contains a listing of Voluntary Action Program Sites with Institutional Controls

placed on them and were identified by the Environmental Protection Agency.

Agency: Environmental Protection Agency

Phone Number: 8004249346

Date last updated: Historical Database

Date last checked: N/A Distance searched: 0.5 miles

Sites:

None Found

HMIS-US

Hazardous Materials Information System

Category: Federal Emergency Release Reports

Description: Data includes spills, releases, or other incidents involving hazardous materials in commerce during the course of transportation. All modes of transportation are included except pipeline and bulk marine transportation. Data represent a census of all incidents reportable to the U.S. Department of Transportation This database contains a listing of spills. (DOT). U.S. federal regulations require all spills meeting the following criteria to be reported, in writing, to DOT's Office of Hazardous Materials Safety.

Agency: US Department of Transportation Pipeline and Hazardous Materials Safety Administration

Phone Number: 2023664433 Date last updated: 1/23/2017 Date last checked: 1/4/2017 Distance searched: 0.063 miles

Sites:

UNIVAR USA INC. MapID: 431 Listed FLEET TRANSPORT CO INC MapID: 431 Listed

HWM-FL

Hazardous Waste Management

Category: State/Tribal RCRA Equivalent

Description: This database contains hazardous waste handler sites as reported by the Florida Department

of Environmental Protection.

Agency: Florida Department of Environmental Protection.

Phone Number: 8502458705 Date last updated: 1/6/2017 Date last checked: 3/9/2017 Distance searched: 0.25 miles

Sites:

Sherwin Williams Co MapID: 265 Listed Hollywood Woodwork Inc MapID: 274 Listed

800-377-2430 <u>www.RecCheck.com</u> Page 1019 2104680573



| Hunter Photographic Services | MapID: <u>261</u> | Listed |
|--|-------------------|--------|
| Goodyear Tire Co | MapID: <u>275</u> | Listed |
| Shell Service Center | MapID: <u>259</u> | Listed |
| Shell Oil Co | MapID: <u>263</u> | |
| BP #79214 | MapID: <u>258</u> | Listed |
| Shell Oil Company | MapID: <u>260</u> | Listed |
| | | |
| Fineline Marine Interiors | MapID: <u>277</u> | Listed |
| Exxon Co USA #44893 | MapID: <u>269</u> | Listed |
| Shell Oil Co | MapID: <u>264</u> | Listed |
| Copo Auto Body Shop | MapID: <u>266</u> | Listed |
| Sungraf Inc | MapID: <u>280</u> | Listed |
| Microfilm Depot Inc | MapID: <u>262</u> | Listed |
| Kandyland Kustom Paint & Body Shop | MapID: <u>276</u> | Listed |
| Pride French Cleaners | MapID: <u>267</u> | Listed |
| | | |
| Hollywood Mall Cleaners | MapID: <u>256</u> | Listed |
| Jaguar Marine | MapID: <u>279</u> | Listed |
| B W Recycling | MapID: <u>271</u> | |
| Florida Waterproof | MapID: <u>257</u> | Listed |
| Custom Craft | MapID: <u>255</u> | Listed |
| Jimi Mitchell Designs | MapID: <u>273</u> | Listed |
| Amoco Service Station #497 | MapID: <u>278</u> | Listed |
| Hallandale Complete Auto Inc | MapID: <u>272</u> | Listed |
| Print Shop | MapID: <u>270</u> | Listed |
| Wendy's Hallandale | MapID: <u>268</u> | Listed |
| | • | |
| Metal Technology Group Inc | MapID: <u>281</u> | Listed |
| Marvins Cleaners | MapID: <u>402</u> | Listed |
| Florida DEP DSCP D061 #069501066 | MapID: <u>402</u> | Listed |
| Hollywood, City Of | MapID: <u>406</u> | Listed |
| Heico Aerospace Corp | MapID: <u>411</u> | Listed |
| Service Station Maintenance | MapID: <u>412</u> | Listed |
| Choice Recycling Services of Broward Inc | MapID: <u>418</u> | Listed |
| Choice Recycling Services of Broward Inc | MapID: <u>418</u> | Listed |
| Amoco Service Station #1982 | MapID: <u>421</u> | |
| Mike Hunter Inc | MapID: <u>423</u> | |
| | • | |
| Transportation Safety | MapID: <u>423</u> | |
| Gold Coast Chemical Products | MapID: <u>427</u> | Listed |
| Care Auto Body Inc | MapID: <u>429</u> | Listed |
| Chevron #202665 | MapID: <u>436</u> | Listed |
| Creme De Coconuts | MapID: <u>438</u> | Listed |
| Coca Cola Bottling Company Of Miami | MapID: <u>441</u> | Listed |
| W C Paint DIV | MapID: 443 | Listed |
| Sparkle Parts Inc | MapID: <u>445</u> | Listed |
| Laviano's Marine Service | MapID: <u>445</u> | Listed |
| Environmental Products of Florida | MapID: <u>443</u> | Listed |
| Glori Alan Industries Inc | • | |
| | MapID: <u>450</u> | Listed |
| Pembroke Park Warehouse | MapID: <u>450</u> | |
| Tycoon (FDOT Nor) Corp | MapID: <u>452</u> | Listed |
| | | |



| Atlantic Generator Service Inc | MapID: <u>458</u> | Listed |
|---------------------------------------|-------------------|--------|
| HD Supply Facilities Maintenance Ltd | MapID: <u>461</u> | Listed |
| Patent Scaffolding Co | MapID: <u>463</u> | Listed |
| Broward County Hallandale High School | MapID: <u>464</u> | Listed |
| Target #T-0877 | MapID: <u>472</u> | Listed |
| CVS Pharmacy #5142 | MapID: <u>479</u> | Listed |
| City Trucking Inc | MapID: <u>483</u> | Listed |
| Fleet Truck Body Co | MapID: <u>483</u> | Listed |
| Patio Furniture Refurbishing Inc | MapID: <u>484</u> | Listed |
| Moto Zone | MapID: <u>487</u> | Listed |
| Aircraft Technology Inc | MapID: <u>490</u> | Listed |
| A J Sparkle Cleaners | MapID: <u>492</u> | Listed |
| Winsted Thermographers Inc | MapID: <u>501</u> | Listed |
| Aluminum Marine Products Inc | MapID: <u>504</u> | Listed |
| Best Automotive Repair | MapID: <u>517</u> | Listed |
| Hallandale, City Of | MapID: <u>519</u> | Listed |
| | | |

HWS-FL

Hazardous Waste Sites

Category: State/Tribal CERCLIS Equivalent

Description: This database contains sites identified

Federal and State Superfund Waste Cleanup Sites that have are active or proposed as reported by the

Florida Department of Environmental Protection.

Agency: Florida Department of Environmental Protection

Phone Number: 8502458961 Date last updated: 12/19/2016 Date last checked: 12/13/2016 Distance searched: 0.5 miles

Sites:

Petroleum Products Corp MapID: <u>450</u> Listed

LIENS-US

Federal LIEN Sites

Category: Federal Inst/Eng Controls

Description: This database contains sites that have had Federal Liens filed on them as reported by the

EPA.

Agency: United States Environmental Protection Agency

Phone Number: 8004249346

Date last updated: 12/20/2016

Date last checked: 12/20/2016

Distance searched: 0.063 miles

Sites:

None Found

800-377-2430 <u>www.RecCheck.com</u> Page 1021 2104680573



Lust-Closed-FL

Leaking Underground Storage Tanks, Closed Cases

Category: State/Tribal LUST

Description: This database contains leaking underground storage tank cases as reported by the Florida

Department of Environmental Protection.

Agency: Florida Department of Environmental Protection

Phone Number: 8502458705 Date last updated: 12/21/2016 Date last checked: 12/15/2016 Distance searched: 0.5 miles

Sites:

| Sites. | | |
|--|-------------------|--------|
| CHEVRON #47255 | MapID: <u>295</u> | Closed |
| SHELL-FIRST COAST ENERGY #3826 | MapID: <u>283</u> | Closed |
| MOBIL #03 A28 | MapID: <u>284</u> | Closed |
| SUNSHINE #30030 | MapID: <u>299</u> | Closed |
| PEMBROOK RADIO TOWER-WKIS | MapID: <u>290</u> | Closed |
| STEVENS AUTO SVC CTR | MapID: <u>298</u> | Closed |
| MOBIL-HOLLYWOOD BLVD | MapID: <u>296</u> | Closed |
| SHELL-FIRST COAST ENERGY #3824 | MapID: <u>297</u> | Closed |
| CHEVRON | MapID: <u>287</u> | Closed |
| HOLLYWOOD CITY-POLICE GARAGE | MapID: <u>293</u> | Closed |
| TEXACO-PEMBROKE ROYAL | MapID: <u>285</u> | Closed |
| FIVE BROTHERS LLC | MapID: <u>294</u> | Closed |
| GALLO MARBLE ENTERPRISES INC | MapID: <u>282</u> | Closed |
| MESSINGSCHLAGER PROPERTIES | MapID: <u>292</u> | Closed |
| APRIL PROPERTIES LLC | MapID: <u>286</u> | Closed |
| RACETRAC #491 | MapID: <u>289</u> | Closed |
| ENERGY DISPATCH LLC TANKER TRUCK SPILL | MapID: <u>291</u> | Closed |
| BROWARD CNTY SCHOOL BD-S AREA ED CTR | MapID: <u>288</u> | Closed |
| 7-ELEVEN FOOD STORE #25077-33 | MapID: <u>401</u> | Closed |
| 95 WAREHOUSE LTD | MapID: <u>405</u> | Closed |
| SOUTH PARK MARATHON | MapID: <u>437</u> | Closed |
| COCA-COLA REFRESHMENTS USA INC | MapID: <u>441</u> | Closed |
| SEARS ROEBUCK & CO | MapID: <u>448</u> | Closed |
| HOLLYWOOD CITY-CENTRAL FUELING | MapID: <u>474</u> | Closed |
| KING GAS | MapID: <u>521</u> | Closed |
| MAY PLUMBING CO | MapID: <u>524</u> | Closed |
| FRIENDLY GARAGE | MapID: <u>529</u> | Closed |
| RACETRAC #102 | MapID: <u>537</u> | Closed |
| CHEVRON-MASTERGAS | MapID: <u>538</u> | Closed |
| CEMEX - HOLLYWOOD READY-MIX | MapID: <u>539</u> | Closed |
| SHELL-LUCYS | MapID: <u>542</u> | Closed |
| SHELL-FIRST COAST ENERGY #1819 | MapID: <u>543</u> | Closed |
| EXXON #5355-STEVES | MapID: <u>546</u> | Closed |
| FL DEPT OF TRANSPORTATION | MapID: <u>547</u> | Closed |
| | | |



GORY ROOF TILE MapID: 548 Closed

Lust-Open-FL

Leaking Underground Storage Tanks, Open Cases

Category: State/Tribal LUST

Description: This database contains leaking underground storage tank cases as reported by the Florida

Department of Environmental Protection.

Agency: Florida Department of Environmental Protection

Phone Number: 8502458705 Date last updated: 12/21/2016 Date last checked: 12/15/2016 Distance searched: 0.5 miles

Sites:

| MOBIL-HOLLYWOOD BLVD | MapID: <u>305</u> | Open |
|-------------------------------------|-------------------|------|
| SHELL-FIRST COAST ENERGY #3829 | MapID: <u>306</u> | Open |
| SHELL-FIRST COAST ENERGY #3828 | MapID: <u>303</u> | Open |
| HALLANDALE BEACH U-GAS | MapID: <u>301</u> | Open |
| HB 1000-18 LLC | MapID: <u>307</u> | Open |
| DAVO AUTO CENTER | MapID: <u>300</u> | Open |
| RE INVESTMENT SOURCE HALLANDALE LLC | MapID: <u>304</u> | Open |
| FLOWERS BAKING CO | MapID: <u>302</u> | Open |
| SUNSHINE #165 | MapID: <u>421</u> | Open |
| CHEVRON #202665 | MapID: <u>436</u> | Open |
| COCA-COLA REFRESHMENTS USA INC | MapID: <u>441</u> | Open |
| RINKER MATERIALS-HOLLYWOOD STEEL | MapID: <u>494</u> | Open |
| SUNSHINE #66 | MapID: <u>523</u> | Open |
| CIRCLE K #8526 | MapID: <u>541</u> | Open |

Lust-Other-FL

Leaking Underground Storage Tanks

Category: State/Tribal LUST

Description: This database contains leaking underground storage tank cases as reported by the Florida Department of Environmental Protection. Sites identified on this database are either NFA with conditions,

cleanup not required, or have been withdrawn from cleanup program.

Agency: Florida Department of Environmental Protection

Phone Number: 8502458705

Date last updated: 12/21/2016

Date last checked: 12/15/2016

Distance searched: 0.5 miles

Sites:

SHELL-FIRST COAST ENERGY #3826 MapID: 308 Listed TEXACO #021-313-FISK'S MapID: 309 Listed SHORELINE FOUNDATIONS INC MapID: 423 Listed

800-377-2430 <u>www.RecCheck.com</u> Page 1023 2104680573



| BROWARD CNTY SCHOOL BD-MCNICHOL MS | MapID: <u>435</u> | Listed |
|---------------------------------------|-------------------|--------|
| BROWARD CNTY SCHOOL BD-HALLANDALE HS | MapID: <u>464</u> | Listed |
| BROWARD CNTY SCHOOL BD-OAKRIDGE ES | MapID: <u>497</u> | Listed |
| HAL'S TOWING | MapID: <u>503</u> | Listed |
| BROWARD CNTY SCHOOL BD-COLBERT E S | MapID: <u>511</u> | Listed |
| BROWARD CNTY SCHOOL BD-HALLANDALE E S | MapID: <u>530</u> | Listed |
| HOLLY HILL TRANSMISSIONS | MapID: <u>533</u> | Listed |
| | | |

Manifest2-RI

Hazardous Waste Manifest

Category: State/Tribal RCRA Equivalent

Description: The Rhode Island Department of Environmental Management, Hazardous Waste Manifest System lists sites from all over the country, not just Rhode Island. To be thorough, ERS has searched the data subset that may includes listings on or near the subject site that are listed in the Rhode Island

Department of Environmental Management, Hazardous Waste Manifest System.

Agency: Rhode Island Department of Environmental Management

Phone Number: 4012222797

Date last updated: 2/19/2016

Date last checked: 2/19/2016

Distance searched: 0.063 miles

Sites:

None Found

Manifest-NY

Hazardous Waste Manifest

Category: State/Tribal RCRA Equivalent

Description: This database contains the hazardous manifest system reported by the New York

Department of Conservation.

Agency: New York State Department of Environmental Conservation

Phone Number: 5184028730

Date last updated: 12/14/2016

Date last checked: 1/19/2017

Distance searched: 0.063 miles

Sites:

AMOCO #497 MapID: 310 Listed

MiamiDadeLF-FL

Miami Dade Landfill Boundaries Category: State/Tribal Solid Waste

Description: This database contains the boundaries of the Miami Dade County landfills.

Agency: Miami Dade County **Phone Number:** 3053752960

800-377-2430 <u>www.RecCheck.com</u> Page 1024 2104680573



Date last updated: 1/13/2017 Date last checked: 1/13/2017 Distance searched: 1 mile

Sites:

OJUS DUMP / CITY OF MIAMI BEACH MapID: A5 Listed

NPL-R4-US

NPL Region 4 Site Boundaries

Category: Federal NPL

Description: This database contains the boundaries of the NPL sites within the specified EPA region.

Agency: Environmental Protection Agency

Phone Number: 4045629900 Date last updated: 8/24/2016 Date last checked: 8/24/2016 Distance searched: 1 mile

Sites:

PETROLEUM PRODUCTS CORP. MapID: A2 Currently on the Final NPL

NPL-US

National Priorities List Category: Federal NPL

Description: The National Priorities List is the list of national priorities among the known releases or threatened releases of hazardous substances, pollutants, or contaminants throughout the United States and its territories. The NPL is intended primarily to guide the EPA in determining which sites warrant further investigation. This database contains a listing of NPL sites.

Agency: United States Environmental Protection Agency

Phone Number: 8004249346
Date last updated: 1/13/2017
Date last checked: 1/10/2017
Distance searched: 1 mile

Sites:

None Found

PADS-US

PCB Registration Database System Category: Federal ASTM Other

Description: This database contains a listing of generators, transporters, commercial storers and/or

brokers and disposers of PCB's who are required to notify the EPA of such activities.

Agency: United States Environmental Protection Agency

Phone Number: 2025660500 Date last updated: 3/10/2017 Date last checked: 3/10/2017

800-377-2430 <u>www.RecCheck.com</u> Page 1025 2104680573



Distance searched: 0.063 miles

Sites:

None Found

PCB-US

PCB Transformers

Category: Federal ASTM Other

Description: PCB Transformer Registration Database. This database indicates the best known current

status of registered PCB transformers

Agency: United States Environmental Protection Agency

Phone Number: 7033088404 Date last updated: 1/6/2017 Date last checked: 1/6/2017 Distance searched: 0.25 miles

Sites:

None Found

Proposed NPL Site

Proposed NPL Sites
Category: Federal NPL

Description: The EPA provides information on the assessment and remediation of current hazardous

waste sites. The site in this database have been proposed for the NPL list.

Agency: United States Environmental Protection Agency

Phone Number: 8004249346

Date last updated: 1/13/2017

Date last checked: 1/10/2017

Distance searched: 1 mile

Sites:

None Found

RCRA-CESQG-US

Resource Conservation and Recovery Act, Conditionally Exempt Small Quantity Generators

Category: Federal RCRA Generators

Description: The primary goals of RCRA are to: Protect human health and the environment from the potential hazards of waste disposal. Conserve energy and natural resources. Reduce the amount of waste generated. Ensure that wastes are managed in an environmentally sound manner. This database contains a listing of Conditionally Exempt Small Quantity Generators.

Agency: United States Environmental Protection Agency

Phone Number: 8004249346 Date last updated: 1/20/2017 Date last checked: 2/1/2017 Distance searched: 0.25 miles

Sites:

EXXON CHEMICAL COMPANY MapID: 316 Listed

800-377-2430 <u>www.RecCheck.com</u> Page 1026 2104680573



| CITY HALL SHELL | MapID: <u>322</u> | Listed |
|--|-------------------|--------|
| JIMI MITCHELL DESIGNS | MapID: <u>313</u> | Listed |
| CUSTOM CRAFT | MapID: <u>315</u> | Listed |
| FLORIDA WATERPROOFING SUPPLY | MapID: <u>318</u> | Listed |
| HALLANDALE COMPLETE AUTO INC | MapID: <u>314</u> | Listed |
| COMKE INC | MapID: <u>324</u> | Listed |
| PRIDE FRENCH CLEANERS | MapID: <u>312</u> | Listed |
| ALL WEATHER CONTROL | MapID: <u>317</u> | Listed |
| KELSEY GROUP | MapID: <u>321</u> | Listed |
| FLORIDA WATERPROOF | MapID: <u>323</u> | Listed |
| FDOT DIST IV, HOLLYWOOD RAIL STATION | MapID: <u>319</u> | Listed |
| HARDEE'S TIRE COMPANY | MapID: <u>311</u> | Listed |
| MUFFLER AUTHORITY | MapID: <u>320</u> | Listed |
| B W RECYCLING | MapID: <u>325</u> | Listed |
| AUTOMOTIVE ART STORE | MapID: <u>402</u> | Listed |
| FLORIDA DEP DSCP D061 #069501066 | MapID: <u>402</u> | Listed |
| KELSEY GROUP | MapID: <u>410</u> | Listed |
| HOLLYWOOD WTP, CITY OF | MapID: <u>413</u> | Listed |
| FILPAK | MapID: <u>414</u> | Listed |
| SUN PRINTING CO | MapID: <u>415</u> | Listed |
| V PONTE & SONS L C | MapID: <u>418</u> | Listed |
| CHOICE RECYCLING SERVICES OF BROWARD INC | | Listed |
| ROYAL CARIBBEAN LOGISTICS CENTER | MapID: <u>424</u> | Listed |
| SWERDLOW REAL ESTATE GROUP | MapID: <u>439</u> | Listed |
| LAVIANO'S MARINE SERVICE | MapID: <u>445</u> | Listed |
| ENVIRONMENTAL PRODUCTS OF FLORIDA | MapID: <u>447</u> | Listed |
| SEARS ROEBUCK & CO | MapID: <u>448</u> | Listed |
| SEARS UNIT 1255 | MapID: <u>448</u> | Listed |
| TARGET STORE #877A | MapID: <u>448</u> | Listed |
| HD SUPPLY FACILITIES MAINTENANCE LTD | MapID: <u>461</u> | Listed |
| PATENT SCAFFOLDING | MapID: <u>463</u> | Listed |
| BROWARD COUNTY HALLANDALE HIGH SCHOOL | MapID: 464 | Listed |
| PALM LABS | MapID: <u>466</u> | Listed |
| CVS PHARMACY #5142 | MapID: 479 | Listed |
| STINGER PRODUCTS | MapID: <u>491</u> | Listed |
| HOLLYWOOD | MapID: <u>494</u> | Listed |
| API USA, INC. | MapID: <u>495</u> | Listed |
| WINSTED THERMOGRAPHERS INC | MapID: <u>501</u> | Listed |
| BEST AUTOMOTIVE REPAIR | MapID: <u>517</u> | Listed |
| HALLANDALE, CITY OF | MapID: 519 | Listed |
| HALLANDALE WATER PRODUCTION DEPT | MapID: 519 | Listed |
| | | |

RCRA-COR-US

Resource Conservation and Recovery Act - Corrective Actions Category: Federal RCRA CORRACTS

800-377-2430 <u>www.RecCheck.com</u> Page 1027 2104680573



Description: The primary goals of RCRA are to: Protect human health and the environment from the potential hazards of waste disposal. Conserve energy and natural resources. Reduce the amount of waste generated. Ensure that wastes are managed in an environmentally sound manner.

EPA estimates that between 50 and 70 percent of all TSDFs have some degree of environmental contamination requiring detailed investigation and perhaps cleanup. Under a program entitled Corrective Action, EPA has the statutory authority to require permitted and interim status TSDFs to clean up hazardous waste contamination. This database contains a listing of sites that have had corrective action.

Agency: United States Environmental Protection Agency

Phone Number: 8004249346 Date last updated: 1/20/2017 Date last checked: 2/1/2017 Distance searched: 1 mile

Sites:

None Found

RCRA-LQG-US

Resource Conservation and Recovery Act, Large Quantity Generators

Category: Federal RCRA Generators

Description: The primary goals of RCRA are to: Protect human health and the environment from the potential hazards of waste disposal. Conserve energy and natural resources. Reduce the amount of waste generated. Ensure that wastes are managed in an environmentally sound manner. This database contains

a listing of Large Quantity Generators.

Agency: United States Environmental Protection Agency

Phone Number: 8004249346 Date last updated: 1/20/2017 Date last checked: 2/1/2017 Distance searched: 0.25 miles

Sites:

TARGET #T-0877 MapID: 472 Listed

RCRA-NON-US

Resource Conservation and Recovery Act

Category: Federal RCRA Generators

Description: The primary goals of RCRA are to: Protect human health and the environment from the potential hazards of waste disposal. Conserve energy and natural resources. Reduce the amount of waste generated. Ensure that wastes are managed in an environmentally sound manner. This database contains a listing of RCRA Non-Hazardous generators.

Agency: United States Environmental Protection Agency

Phone Number: 8004249346 Date last updated: 1/20/2017 Date last checked: 2/1/2017 Distance searched: 0.25 miles

Sites:

HUNTER PHOTOGRAPHIC SERVICES MapID: 337 Listed

Page 1028 800-377-2430 www.RecCheck.com 2104680573



| SHELL OIL COMPANY | MapID: <u>332</u> | Listed |
|------------------------------------|-------------------|--------|
| EXXON CO USA #44893 | MapID: <u>331</u> | Listed |
| SUNGRAF INC | MapID: <u>326</u> | Listed |
| BP #79214 | MapID: <u>334</u> | Listed |
| METAL TECHNOLOGY GROUP INC | MapID: <u>336</u> | Listed |
| AMOCO SERVICE STATION #497 | MapID: <u>340</u> | Listed |
| FINELINE MARINE INTERIORS | MapID: <u>339</u> | Listed |
| PRINT SHOP | MapID: <u>335</u> | Listed |
| SHELL SERVICE CENTER | MapID: <u>330</u> | Listed |
| HOLLYWOOD MALL CLEANERS | MapID: <u>338</u> | Listed |
| KANDYLAND KUSTOM PAINT & BODY SHOP | MapID: <u>328</u> | Listed |
| SHELL OIL CO | MapID: <u>329</u> | Listed |
| WENDY'S HALLANDALE | MapID: <u>327</u> | Listed |
| JAGUAR MARINE | MapID: <u>333</u> | Listed |
| MARVINS CLEANERS | MapID: <u>402</u> | |
| SERVICE STATION MAINTENANCE | MapID: <u>412</u> | |
| AMOCO SERVICE STATION #1982 | MapID: <u>421</u> | Listed |
| MIKE HUNTER INC | MapID: <u>423</u> | Listed |
| TRANSPORTATION SAFETY | MapID: <u>423</u> | |
| GOLD COAST CHEMICAL PRODUCTS | MapID: <u>427</u> | Listed |
| CARE AUTO BODY INC | MapID: <u>429</u> | Listed |
| CREME DE COCONUTS | MapID: <u>438</u> | Listed |
| W C PAINT DIV | MapID: <u>443</u> | Listed |
| SPARKLE PARTS INC | MapID: <u>445</u> | Listed |
| GLORI ALAN INDUSTRIES INC | MapID: <u>450</u> | Listed |
| PEMBROKE PARK WAREHOUSE | MapID: <u>450</u> | Listed |
| ATLANTIC GENERATOR SERVICE INC | MapID: <u>458</u> | Listed |
| PATENT SCAFFOLDING CO | MapID: <u>463</u> | Listed |
| FLEET TRUCK BODY CO | MapID: <u>483</u> | Listed |
| CITY TRUCKING INC | MapID: <u>483</u> | Listed |
| PATIO FURNITURE REFURBISHING INC | MapID: <u>484</u> | Listed |
| MOTO ZONE | MapID: <u>487</u> | Listed |
| AIRCRAFT TECHNOLOGY INC | MapID: <u>490</u> | |
| FLORIDA DEP DSCP D099 #069500520 | MapID: <u>492</u> | |
| ALUMINUM MARINE PRODUCTS INC | MapID: <u>504</u> | Listed |

RCRA-SQG-US

Resource Conservation and Recovery Act, Small Quantity Generators

Category: Federal RCRA Generators

Description: The primary goals of RCRA are to: Protect human health and the environment from the potential hazards of waste disposal. Conserve energy and natural resources. Reduce the amount of waste generated. Ensure that wastes are managed in an environmentally sound manner. This database contains a listing of Small Quantity Generators.

Agency: United States Environmental Protection Agency

Phone Number: 8004249346

800-377-2430 <u>www.RecCheck.com</u> Page 1029 2104680573



Date last updated: 1/20/2017 Date last checked: 2/1/2017 Distance searched: 0.25 miles

Sites:

HOLLYWOOD WOODWORK INC

HEICO AEROSPACE CORP

COCA COLA BOTTLING COMPANY OF MIAMI

A J SPARKLE CLEANERS

MapID: 341

MapID: 411

Listed

MapID: 441

MapID: 492

Listed

RCRA-TSD-US

Resource Conservation and Recovery Act - Treatment, Storage, and Disposal sites

Category: Federal RCRA non-CORRACTS TSD

Description: The primary goals of RCRA are to: Protect human health and the environment from the potential hazards of waste disposal. Conserve energy and natural resources. Reduce the amount of waste generated. Ensure that wastes are managed in an environmentally sound manner.

This database contains a listing of Treatment, Storage and Disposal Facilities - Facilities that receive hazardous waste from generators or other facilities for treatment, storage or disposal of waste are known as TSDFs.

Agency: United States Environmental Protection Agency

Phone Number: 8004249346 Date last updated: 1/20/2017 Date last checked: 2/1/2017 Distance searched: 0.5 miles

Sites:

None Found

SAA-Agreements-US

Sites with Superfund Alternative Approach Agreements

Category: Federal ASTM Other

Description: This database contains sites that have a Superfund Alternative agreement. The Superfund alternative (SA) approach uses the same investigation and cleanup process and standards that are used for sites listed on the NPL. The SA approach is an alternative to listing a site on the NPL; it is not an alternative to Superfund or the Superfund process.

Agency: United States Environmental Protection Agency

Phone Number: 2025645110 Date last updated: 1/16/2017 Date last checked: 1/9/2017 Distance searched: 1 mile

Sites:

None Found

SFA-FL

State Funded Cleanup Sites - Active



Category: State/Tribal ASTM Other

Description: This database contains sites that are reported as listed in the State-Funded cleanup program which is designed to address sites where there are no viable responsible parties; the site poses an imminent hazard; and, the site does not qualify for Superfund or is a low priority for EPA. Remediation efforts are triggered when a Florida Dept. of Environmental Protection District Office requests adoption of a site for state-funded cleanup.

Agency: Florida Department of Environment Protection

Phone Number: 8502458927 Date last updated: 12/20/2016 Date last checked: 12/13/2016 Distance searched: 0.5 miles

Sites:

None Found

Spills-FL

Florida Spills

Category: Emergency Release Reports

Description: This database contains Spills reported by the Florida Department of Environmental

Protection.

Agency: Florida Department of Environmental Protection

Phone Number: 8502458705 Date last updated: 12/19/2016 Date last checked: 3/8/2017 Distance searched: 0.063 miles

Sites:

None Found

SWF-FL

Solid Waste Facilities

Category: State/Tribal Landfill/Solid Waste

Description: This database contains a listing of Solid Waste Facilities as reported by the Florida

Department of Environmental Protection.

Agency: Florida Department of Environmental Protection

Phone Number: 8502458705 Date last updated: 12/20/2016 Date last checked: 12/9/2016 Distance searched: 0.5 miles

Sites:

KING TIRES INC MapID: 343 Listed

ANSIN BLVD DUMP MapID: <u>342</u> Closed, No Gw Monitoring

PEMBROKE PARK RECYCLING AND TRANSFER MapID: 418 Active

DAVID PARK DUMP

CITY OF HALLANDALE BEACH DDMS #1

MapID: 459

MapID: 468

MapID: 468

Nfa,No Further Action

CITY OF HOLLYWOOD ASH INCINERATOR MapID: 474 Inactive CITY OF HOLLYWOOD MapID: 474 Listed

800-377-2430 www.RecCheck.com Page 1031 2104680573



| HALLANDALE BEACH DDMS | MapID: <u>485</u> | Inactive |
|-------------------------------------|-------------------|----------------------------|
| MICHAEL WEATHERSPOON | MapID: <u>505</u> | Listed |
| CITY OF HALLANDALE TRANSFER STATION | MapID: <u>507</u> | Active |
| CITY OF HALLANDALE BEACH | MapID: <u>519</u> | Listed |
| A & B TIRES SERVICE, INC. | MapID: <u>520</u> | Listed |
| CLIFFORD HARVEY | MapID: <u>527</u> | Listed |
| FDOT SHERIDAN STREET PARK AND RIDE | MapID: <u>528</u> | Inactive |
| WASHINGTON STREET DUMP | MapID: <u>531</u> | Nfa,No Further Action |
| HALLANDALE BEACH DUMP | MapID: <u>535</u> | Nfa,No Further Action |
| CITY OF NORTH MIAMI BEACH OJUS LF | MapID: <u>536</u> | Closed, With Gw Monitoring |
| LINCOLN PARK DEBRIS STAGING AREA | MapID: <u>545</u> | Nfa,No Further Action |
| FLORIDA DEPT. OF TRANSPORTATION | MapID: <u>548</u> | Listed |
| | | |

SWLF-US

Solid Waste Facilities

Category: Federal Solid Waste

Description: This dataset represents verified locations of ACTIVE permitted Municipal Solid Waste facilities as well as ACTIVE permitted Construction and Demolition waste facilities. It is not intended to be a comprehensive inventory of all permitted solid waste facilities. Specifically excluded from this collection are facilities that accept hazardous waste, industrial waste facilities, waste collection/transfer sites and other specialty waste facilities.

Agency: Oak Ridge National Laboratory, GIST

Phone Number: 8652413976 Date last updated: 1/16/2017 Date last checked: 1/5/2017 Distance searched: 0.5 miles

Sites:

CITY OF HOLLYWOOD ASH INCINERATOR MapID: <u>474</u> Listed CITY OF HALLANDALE TRANSFER STATION MapID: <u>507</u> Listed

SWRCY-FL

Recycler Database

Category: State/Tribal ASTM Other

Description: This database contains a listing of operational Recycling Centers registered through the

Florida Department of Environmental Protection.

Agency: Florida Department of Environmental Protection

Phone Number: 8502458707 Date last updated: 12/20/2016 Date last checked: 12/9/2016 Distance searched: 0.5 miles

Sites:

None Found



Tribal-BF-US

Tribal Brownfields

Category: Federal Brownfield

Description: This database contains a listing of Brownfields on Native American Land identified by the United States Environmental Protection Agency. The data was pulled from the old ECHO database and no

longer available.

Agency: United States Environmental Protection Agency

Phone Number: 8004249346

Date last updated: Historical Database

Date last checked: N/A Distance searched: 0.5 miles

Sites:

None Found

Tribal-LUST-Closed-Reg4

Tribal Leaking Underground Storage Tanks

Category: Federal LUST

Description: This database contains a listing of Leaking Underground Storage Tanks on Native American

Land identified by the United States Environmental Protection Agency in Region 4.

Agency: United States Environmental Protection Agency

Phone Number: 8004249346 Date last updated: 1/26/2017 Date last checked: 12/16/2016 Distance searched: 0.5 miles

Sites:

None Found

Tribal-LUST-Open-Reg4

Tribal Leaking Underground Storage Tanks

Category: Federal LUST

Description: This database contains a listing of Leaking Underground Storage Tanks on Native American

Land identified by the United States Environmental Protection Agency in Region 4.

Agency: United States Environmental Protection Agency

Phone Number: 8004249346 Date last updated: 1/26/2017 Date last checked: 12/16/2016 Distance searched: 0.5 miles

Sites:

None Found

Tribal-ODI-US

Tribal Open Dump Sites

Category: Federal Solid Waste



Description: This database contains a listing of Open Dump Sites on Native American Land identified by

the Indian Health Service Agency: Indian Health Service Phone Number: 3014431046 Date last updated: 8/30/2016 Date last checked: 1/5/2017 Distance searched: 0.5 miles

Sites:

None Found

Tribal-UST-Reg4

Tribal Underground Storage Tanks

Category: Federal UST

Description: This database contains a listing of Underground Storage Tanks on Native American Land

identified by the United States Environmental Protection Agency in Region 4.

Agency: United States Environmental Protection Agency

Phone Number: 8004249346

Date last updated: 1/26/2017

Date last checked: 12/16/2016

Distance searched: 0.25 miles

Sites:

None Found

Tribal-VCP-US

Tribal VCP

Category: Federal Tribal VCP

Description: This database contains voluntary cleanup sites located in tribal land as reported by the

United States Environmental Protection Agency.

Agency: United States Environmental Protection Agency

Phone Number: 8004249346 Date last updated: 8/29/2016 Date last checked: 1/31/2017 Distance searched: 0.5 miles

Sites:

None Found

UST2-FL

Underground Storage Tanks
Category: State/Tribal UST

Description: This database contains underground storage tanks reported by the Florida Department of

Environmental Protection.

Agency: Florida Department of Environmental Protection

Phone Number: 8502458705 **Date last updated:** 12/19/2016

800-377-2430 <u>www.RecCheck.com</u> Page 1034 2104680573



Date last checked: 12/12/2016 Distance searched: 0.25 miles

Sites:

Listed **GIANT #177** MapID: 354 MARATHON-HOLLYWOOD #590 MapID: 356 Listed MapID: 347 PACIFIC COAST SERVICES LLC Listed RACETRAC #491 MapID: 345 Listed FIVE BROTHERS LLC MapID: 346 Listed MapID: 344 SHELL-FIRST COAST ENERGY #3829 Listed SUNOCO #0613-9968 MapID: 355 Listed SHELL-FIRST COAST ENERGY #3828 MapID: 353 Listed SHELL-FIRST COAST ENERGY #3826 MapID: 352 Listed HALLANDALE BEACH U-GAS MapID: 350 Listed SHELL-FIRST COAST ENERGY #3824 MapID: 349 Listed SUNSHINE #30030 MapID: 348 Listed HOLLYWOOD CITY-POLICE GARAGE MapID: 351 Listed ORION PEMBROKE LLC MapID: 357 Listed 7-ELEVEN FOOD STORE #25077-33 MapID: 401 Listed HOLLYWOOD CITY WATER TREATMENT PLANT MapID: 413 Listed SUNSHINE #165 MapID: 421 Listed MapID: 436 CHEVRON #202665 Listed MapID: 437 SOUTH PARK MARATHON Listed BROWARD CNTY-S REGIONAL COURTHOUSE MapID: 470 Listed HOLLYWOOD CITY-CENTRAL FUELING MapID: 474 Listed HALLANDALE CITY - PUBLIC WORKS GARAGE MapID: 519 Listed

<u>UST-FL</u>

Underground Storage Tanks Category: State/Tribal UST

Description: This database contains underground storage tanks reported by the Florida Department of

Environmental Protection.

Agency: Florida Department of Environmental Protection

Phone Number: 8502458705 Date last updated: 12/21/2016 Date last checked: 12/15/2016 Distance searched: 0.25 miles

Sites:

CHEVRON #47255 MapID: 374 Listed MapID: <u>359</u> CHEVRON Listed HARDEE TIRE CO INC MapID: 392 Listed **BROWARD ROOFING SUPPLY** MapID: 365 Listed MapID: 369 TEXACO #021-313-FISK'S Listed MESSINGSCHLAGER PROPERTIES MapID: <u>370</u> Listed SHELL-FIRST COAST ENERGY #3824 MapID: 373 Listed STEVENS AUTO SVC CTR MapID: 364 Listed

800-377-2430 www.RecCheck.com Page 1035 2104680573



| GALLO MARBLE ENTERPRISES INC | MapID: <u>376</u> | Listed |
|--------------------------------------|--|--------|
| ITALIAN HOAGIE | MapID: <u>372</u> | Listed |
| HOLLYWOOD CITY-POLICE GARAGE | MapID: <u>387</u> | Listed |
| TEXACO-PEMBROKE ROYAL | MapID: <u>358</u> | Listed |
| FLOWERS BAKING CO | MapID: <u>360</u> | Listed |
| APRIL PROPERTIES LLC | MapID: <u>367</u> | Listed |
| PEMBROOK RADIO TOWER-WKIS | MapID: <u>394</u> | Listed |
| ORION PEMBROKE LLC | MapID: <u>381</u> | Listed |
| MARATHON-HOLLYWOOD #590 | MapID: <u>377</u> | Listed |
| SEARS #1255 | MapID: <u>390</u> | Listed |
| BROWARD CNTY SCHOOL BD-S AREA ED CTR | MapID: <u>384</u> | Listed |
| MOBIL #03 A28 | MapID: <u>371</u> | Listed |
| ALL WEATHER CONTROL INC | MapID: <u>371</u> MapID: <u>378</u> | Listed |
| RE INVESTMENT SOURCE HALLANDALE LLC | | Listed |
| | MapID: 363 | |
| GIANT #177 | MapID: 382 | Listed |
| IMPERIAL MARINE EQUIPMENT | MapID: 385 | Listed |
| PACIFIC COAST SERVICES LLC | MapID: <u>361</u> | Listed |
| HALLANDALE BEACH U-GAS | MapID: <u>386</u> | Listed |
| SHELL-FIRST COAST ENERGY #3826 | MapID: <u>380</u> | Listed |
| RACETRAC #491 | MapID: <u>362</u> | Listed |
| HB 1000-18 LLC | MapID: <u>379</u> | Listed |
| WEDGEWOOD HOLDINGS INC | MapID: <u>391</u> | Listed |
| SHELL-FIRST COAST ENERGY #3828 | MapID: <u>393</u> | Listed |
| SUNSHINE #30030 | MapID: <u>383</u> | Listed |
| ORKIN EXTERMINATING CO INC | MapID: <u>366</u> | Listed |
| DAVO AUTO CENTER | MapID: <u>368</u> | Listed |
| FIVE BROTHERS LLC | MapID: <u>388</u> | Listed |
| MOBIL-HOLLYWOOD BLVD | MapID: <u>389</u> | Listed |
| SHELL-FIRST COAST ENERGY #3829 | MapID: <u>375</u> | Listed |
| 7-ELEVEN FOOD STORE #25077-33 | MapID: <u>401</u> | Listed |
| WINN DIXIE MARKET PLACE | MapID: <u>403</u> | Listed |
| 95 WAREHOUSE LTD | MapID: <u>405</u> | Listed |
| HOLLYWOOD CITY WATER TREATMENT PLANT | MapID: <u>413</u> | Listed |
| JIFFY LUBE #634 | MapID: <u>416</u> | Listed |
| SUNSHINE #165 | MapID: <u>421</u> | Listed |
| SHORELINE FOUNDATIONS INC | MapID: <u>423</u> | Listed |
| HOLIDAY MOBILE ESTATES | MapID: 430 | Listed |
| BROWARD CNTY SCHOOL BD-MCNICHOL MS | MapID: <u>435</u> | Listed |
| CHEVRON #202665 | MapID: <u>436</u> | Listed |
| SOUTH PARK MARATHON | MapID: <u>437</u> | Listed |
| COCA-COLA REFRESHMENTS USA INC | MapID: <u>441</u> | Listed |
| PETER PAUL APARTMENTS LTD | MapID: <u>444</u> | Listed |
| SEARS ROEBUCK & CO | MapID: <u>448</u> | Listed |
| PATENT SCAFFOLDING CO | MapID: <u>448</u> MapID: <u>463</u> | Listed |
| BROWARD CNTY-S REGIONAL COURTHOUSE | MapID: <u>403</u> | Listed |
| HOLLYWOOD CITY-CENTRAL FUELING | MapID: <u>470</u> MapID: <u>474</u> | Listed |
| | | |
| ORANGEBROOK MOBILE HOME ESTATES | MapID: <u>477</u> | Listed |



BROWARD CNTY SCHOOL BD-ADULT COMM CEN MapID: 493 Listed RINKER MATERIALS-HOLLYWOOD STEEL MapID: 494 Listed BROWARD CNTY SCHOOL BD-OAKRIDGE ES MapID: 497 Listed **HOLLYWOOD CITY LIFT STATION W-27** MapID: 509 Listed HOLLYWOOD CITY-ORANGEBROOK GOLF COURSE MapID: 510 Listed BROWARD CNTY SCHOOL BD-COLBERT E S MapID: 511 Listed HALLANDALE CITY - PUBLIC WORKS GARAGE MapID: 519 Listed

VCP-FL

Closed Voluntary Cleanup Sites

Category: State/Tribal Voluntary Cleanup Sites

Description: This database contains closed voluntary cleanup program sites reported by the Florida

Department of Environmental Protection.

Agency: Florida Department of Environmental Protection.

Phone Number: 8502458705

Date last updated: 11/25/2016

Date last checked: 3/9/2017

Distance searched: 0.5 miles

Sites:

HARBOUR COVE APARTMENTS BROWNFIELD SITEMapID: 395 CLOSED

VCP-Open-FL

Open Voluntary Cleanup Sites

Category: State/Tribal Voluntary Cleanup Sites

Description: This database contains open voluntary cleanup program sites reported by the Florida

Department of Environmental Protection.

Agency: Florida Department of Environmental Protection.

Phone Number: 8502458705 Date last updated: 11/25/2016 Date last checked: 3/9/2017 Distance searched: 0.5 miles

Sites:

None Found

WDS-MI

Waste Data System

Category: State/Tribal ASTM Other

Description: The Waste Data System (WDS) tracks activities at sites regulated by the Solid Waste, Scrap

Tire, Hazardous Waste, and Liquid Industrial Waste programs.

Agency: Michigan Department of Environmental Quality

Phone Number: 5173354035 **Date last updated:** 12/19/2016

800-377-2430 <u>www.RecCheck.com</u> Page 1037 2104680573



Date last checked: 12/12/2016 Distance searched: 0.5 miles

Sites:

KELSEY GROUP MapID: 396 Listed SOUTH PARK SERVICE MapID: 437 Listed

WTC-FL

Waste Tire Collection

Category: State/Tribal ASTM Other

Description: This database contains a listing of Solid Waste Facilities in Florida that collect waste tires.

Agency: Florida Department of Environmental Protection

Phone Number: 8502458705 Date last updated: 11/18/2016 Date last checked: 3/9/2017 Distance searched: 0.5 miles

Sites:

MICHAEL WEATHERSPOON MapID: 505 Listed CITY OF HALLANDALE BEACH MapID: 519 Listed CLIFFORD HARVEY MapID: 527 Listed FLORIDA DEPT. OF TRANSPORTATION MapID: 548 Listed

WTP-FL

Waste Tire Processors

Category: State/Tribal ASTM Other

Description: This database contains a listing of registered Waste Tire Processors.

Agency: Florida Department of Environmental Protection

Phone Number: 8502458735

Date last updated: 12/20/2016

Date last checked: 12/9/2016

Distance searched: 0.5 miles

Sites:

None Found



UN-MAPPABLE OCCURRENCES

The following occurrences were not mapped primarily due to incomplete or inaccurate address information. All of the following occurrences were determined to share the same zip code as the area searched. General status information is given with each occurrence along with any address information entered by the agency responsible for the list.

| ID | Facility Name | Address | Database | Status |
|---------------------------------|---------------|---------|----------|--------|
| No "un-mapped" sites requested. | | | | |



DISCLAIMER, LIMITS AND LIABILITIES

All of the data presented in this report was garnered from public information maintained by governmental agencies. *Environmental Record Search (ERS)* cannot ensure that the data, which has been entered and maintained by others, is complete and/or accurate. Any, and all omissions, errors, negligence, accidentally or otherwise within the data received by *ERS* is assumed to be caused by others and *ERS* cannot and does not assume, take, or acknowledge any liability whatsoever for their respective data. The extrapolation of the mapped locations is based solely on the accuracy of the data provided by others. Prior to relying completely on any <u>mapped</u> location within this report, its accuracy should be verified using other means such as further documentation or a field visit. *ERS* makes no representation, warranty or guaranty, express or implied regarding the accuracy of the data entered and maintained by others or the suitability of the data received from others in this report for a certain task or interpretation.

The data presented in this report should only be interpreted by an experienced environmental professional, as per EPA definition, that completely understands the potential inaccuracy of the data derived from others, the possible existence of contaminated occurrences that have not been listed, and the possibility that the governmental database misrepresents the actual status of an occurrence or listing. Prior to relying completely on any of the data within this report, an environmental professional should verify the accuracy of the information presented unless one of ERS's Environmental Professionals has interpreted the data and/or report.

It is important that the reader and/or end user of this information realize that the data gathered has not been verified for its accuracy or completeness in any way by *ERS*. With billions of records, this is an impossible task for any Company. As much as possible, the data is presented unchanged and unaltered to represent the actual data produced by these agencies. This insures the integrity of the data for the end user.

ERS does however stand behind its representation of the data, any manually plotted occurrences, any risk determinations and all other items directly under its control. This report does comply (as far as the data is reasonably ascertainable as outlined in both the following standards) with section 8.2.1 of ASTM 1527-13 – Standard Environmental Record Sources and EPA's 40 CFR Part 312, All Appropriate Inquiries. **ERS** does ensure that the data is accurately reproduced from the original source. **ERS** backs the reporting of the data with \$3,000,000 of General and Environmental Professional Liability (errors and omissions) Insurance!

The *ERS* logo, name, report design, presentation, maps, tables, etc., are the exclusive property of *ERS* and its parent company and affiliates. Except as provided below, information or images contained in this report may not be reproduced or distributed in whole or in part by any means without the prior written permission from *ERS*. United States and international copyright laws protect any and all reports produced by *ERS*.

The person or entity that purchased this report may make up to five (5) copies of the entire report or any part of it for archival purposes or to include as part of another report. All copyright information must remain intact and not be modified in any way.

Environmental Record Search (ERS) and their respective products/reports (i.e. RecCheck, LenderCheck, Environmental Screen, etc.) as well as their respective business operations, are **NOT** associated in any way with nor related to, First American Commercial Real Estate, Inc. (FACRES) and/or the First American Family of Companies.

Maps throughout this report were created using ArcGIS® software by ESRI. ArcGIS® and ArcMap™ are the intellectual property of ESRI and are used herein under license. Copyright © ESRI. All rights reserved. For more information about ESRI® software, please visit www.esri.com. Topographic imagery used in maps throughout this report are Copyright © 2011 National Geographic Society. Street and aerial "hybrid" imagery used in maps throughout this report are Copyright © 2010 Microsoft Corporation and its data suppliers.



